

Appendix D2: Preconstruction Avifauna Assessment





environmental impact assessments



Environmental Impact Assessment (EIA) Report Proposed De Rust PV1 and PV2 Solar Energy Facilities (SEFs) Southwest of Pofadder Northern Cape Province

May 2023

Prepared For

EnergyTeam

Enviro-Insight CC

Sam Laurence (*Pr. Sci. Nat.*) AE van Wyk (*Cand. Sci. Nat.*) info@enviro-insight.co.za





Professional Team

The technical team responsible for the pre-construction monitoring surveys and impact assessment reporting:

Author	Qualification	SACNASP	Role in project
Sam Laurence	MSc Zoology Cand.	Pr. Sci. Nat. – 400450/13	Lead avifauna specialist, Field observer,
			Report compilation
AE Van Wyk	BSc Hons Zoology	Cand. Sci. Nat. – 125266	Field technician
Lucas Namanye	Dip Ed.	-	Field technician

Specialist Declaration

I, Sam Laurence *Pr. Sci. Nat.*, declare that the work presented in this report is our own and has not been influenced in any way by the developer or the EAP. At no point has the developer asked us as specialists to manipulate the results in order to make it more favourable for the proposed development. We consider ourselves bound to the rules and ethics of the South African Council for Natural Scientific Professions (SACNASP) and the EIA Regulations (2014, as amended). I have the necessary qualifications and expertise (*Pr. Sci. Nat. Zoological Science*) in developing this specialist report.

Sam Laurence Pr. Sci. Nat.







TABLE OF CONTENTS

LI	IST OF FIGURES		
LI	ST OF T	TABLES	7
GI	LOSSA	RY AND ACRONYMS	9
1	Intro	oduction and Project Background	11
	1.1	Scope of Work	12
	1.2	Study Area	12
	1.3	Study Limitations & Considerations	13
2	Legi	islative Framework	14
	2.1	National environmental screening tool and Environmental Theme Protocols	14
	2.1.1	1 Screening Report	14
	2.2	Renewable Energy Development Zone	16
	2.3	BIRDS AND SOLAR ENERGY BEST-PRACTICE GUIDELINES (2017)	17
3	Meth	hods	18
	3.1	GIS	18
	3.2	Desktop and Literature Survey	18
	3.3	Preconstruction Bird Monitoring Survey Design	19
	3.3.1	1 Vantage Points	20
	3.3.2	2 Walked Transects	21
	3.3.3	3 Driven Transects	21
	3.3.4	4 Wetlands	22
	3.3.5	5 Specialist Nest Survey	22
	3.3.6	6 Incidental Observations of Priority Species	23
	3.4	Species of Conservation Concern	23
	3.4.1	1 Flagship species for the region	24
	3.5	Sensitive Habitat Delineation & SEI	24
	3.6	Impact Assessment	25





4	Res	ults	29
	4.1	Regional Vegetation	29
	4.2	Protected Areas and Important Bird Areas	32
	4.3	Critical Biodiversity Areas (CBA)	34
	4.4	Description of Major Bird Habitats	36
	4.4.1	1 Aquatic Features	38
	4.4.2	2 Sandy Grassland and Shrublands	39
	4.4.3	3 Koppies and Ridges	40
	4.4.4	Powerline Infrastructure	41
	4.5	Observed and Expected Avifauna	42
	4.5.	1 Total species composition and abundance	42
	4.5.2	2 Priority species	42
	4.5.3	3 Nest Survey	51
	4.6	Preconstruction Monitoring main results	54
	4.6.	1 Walked and Driven Transect Counts	54
	4.6.2	2 Vantage Points	54
	4.6.3	3 Focal Sites	55
	4.6.4	4 Combined Species Summary	55
	4.7	Avifauna Sensitivity	58
	4.7.1	1 General	58
	4.7.2	2 Martial Eagle Nest Sites	59
	4.7.3	3 White-backed Vultures	61
	4.8	SITE ECOLOGICAL IMPORTANCE (SEI)	63
	4.8.1	1 SEI Discussion	65
	4.8.2	2 High SEI	65
	4.8.3	3 Medium SEI	66
5	Pote	ential Impacts	67







ļ	5.1	Background to Anticipated Impacts	67
	5.1.1	Construction Phase	71
	5.1.1	Operations Phase	72
ļ	5.2	Cumulative Impacts	
	5.2.1		
ļ	5.3	General Mitigation of Impacts	
	5.3.1		
	5.3.2	Summary of Proposed Mitigation Measures	80
ļ	5.4	Species Specific Risk Analysis and Recommended Mitigations	81
	5.4.1	Ludwig's Bustard	81
	5.4.1	Martial Eagles and Nest Site	82
	5.4.2	Large and Medium Raptors	84
	5.4.3	Red Lark	84
6	Mon	toring Requirements	85
7	Cond	clusions	87
8	Profe	essional Opinion	87
	8.1.1	Project Footprint Summary	87
	8.1.2	Cumulative Impact Summary	88
9	Refe	rences	89
10	Арре	endix	90
	10.1	APPENDIX 1: Expected Avifauna Species List	90
	10.2	APPENDIX 2: NON-PRIORITY SPECIES CONTACT DATA PER SEASON (WALKED TRANSECT)	94
	10.3	APPENDIX 3: NON-PRIORITY SPECIES CONTACT DATA PER SEASON (VANTAGE POINT)	96
	10.4	APPENDIX 4: SACNASP Qualification	98





LIST OF FIGURES

Figure 1-1: Location of the proposed De Rust solar panel array (as well as turbine) infrastructure layouts in relation to the proposed De Rust SEF
Figure 2-1: Environmental Screening Tool animal sensitivity theme map the proposed PV 1 De Rust SEF
Figure 2-2: Environmental Screening Tool animal sensitivity theme map the proposed PV 2 De Rust SEF
Figure 3-1: The proposed De Rust SEF in relation to the SABAP2 pentads
Figure 3-2: Avifauna survey sites and specialist coverage (GPS tracks as well as field of view) for the proposed De Rust SEF.
Figure 4-1: The proposed De Rust Solar Energy Facility (SEF boundary) in relation to major vegetation types (SANBI, 2018) and aquatic habitats
Figure 4-2: The proposed De Rust Solar Energy Facility (SEF boundary) in relation to the terrain elevation and aquatic habitats.
Figure 4-3: The proposed De Rust SEF in relation to the adjacent Protected Areas and Important Bird Areas (IBAs)
Figure 4-4: The proposed De Rust SEFs in relation to the Northern Cape Critical Biodiversity Areas (2016)35
Figure 4-5: Avifaunal Habitats for the De Rust combined SEFs and PA
Figure 4-6: White-backed Vulture observed roosting directly within the proposed De Rust SEF PAOI
Figure 4-7: Martial Eagle observed within the proposed De Rust SEF PAOI46
Figure 4-8: Double-banded Courser observed within the proposed De Rust SEF PAOI
Figure 4-9: Karoo Korhaan observed within the proposed De Rust SEF PA
Figure 4-10: Jackal Buzzard observed within the proposed De Rust SEF PAOI
Figure 4-11: Booted Eagle observed within the proposed De Rust SEF PAOI
Figure 4-12: Breeding Lanner Falcon utilising the abandoned Martial Eagle Nest observed adjacent to the proposed De Rust SEF PAOI
Figure 4-13: Fledged Lanner Falcon chicks utilising the abandoned Martial Eagle Nest observed adjacent to the proposed De Rust SEF PA
Figure 4-14: Avifauna Sensitivity Buffers with preferred solar infrastructure placement for the proposed De Rust SEF
Figure 4-15: Martial Eagle Nest Buffers
Figure 4-16: Guidelines for interpreting SEI in the context of the proposed development activities, reproduced from SANBI (2020)





Figure 4-17: The De Rust Combined Project Area Site Ecological Importance (SEI).	65
Figure 5-1. Renewable Energy EIA Applications surrounding the proposed De Rust SEF	76
Figure 5-2: Seemingly abandoned eastern Martial Eagle Nest	83
Figure 5-3: Western active Martial Eagle nest	83
Figure 5-4: Red lark (Calendulauda burra) distribution map (BirdLife International, 2021 ^b)	84

LIST OF TABLES

Table 1-1: Project Description for the De Rust Solar PV 1 and PV 2	11
Table 3-1: Avifauna monitoring sampling period for the proposed De Rust SEF	20
Table 3-2: Geographic locations of the seven Vantage Points surveyed.	20
Table 3-3: Walk transect lengths and total length	21
Table 3-4: Drive transects lengths and total length	22
Table 3-5: Status of Impacts	26
Table 3-6: Consolidated Table of Aspects and Impacts Scoring	27
Table 3-7: Significance Assessment Matrix	28
Table 3-8: Positive and Negative Impact Mitigation Ratings.	29
Table 4-1: Avifaunal Habitats and Area with in the proposed De Rust SEF PA.	36
Table 4-2: Priority avifauna species list for the Project Area of Influence	43
Table 4-3: Summary of avifauna species of conservation concern of known distribution (SABAP2, 2021), previously record or adjacent to the Project Area	
Table 4-4: Priority species observation summary data and kilometric abundances for the Walk and Driven transects perfo over four seasons	
Table 4-5: Per season priority species recorded during Walked Transects (WT), Vantage Points (VP) and Drive Transects	` '
Table 4-6: Evaluation of Site Ecological Importance (SEI) of avifauna habitats in the project area. BI = Biodiversity Importa	ance.
Table 5-1: Habitat loss and fragmentation impacts.	67
Table 5-2: Flush-related collision fatality with fences and other infrastructure.	68





Table 5-3: Disturbance of flight/migratory pathways. 68
Table 5-4: Disturbance due to lights, noise, machinery movements and maintenance operations
Table 5-5: Attraction of some bird species due to the development of a SEF with associated infrastructure such as, perches, nest and shade opportunities. 70
Table 5-6: Contamination of soils due to chemical spills
Table 5-7: Consolidation table of impacts due to habitat destruction during construction phase
Table 5-8: Consolidation table of impacts due to the destruction or disturbance of bird nests during the construction phase71
Table 5-9: Consolidation table of impacts from bird fatalities (infrastructure collision) during the operational phase
Table 5-10: Consolidation table of impacts from bird fatalities (powerline and fence collision) during the operational phase73
Table 5-11: Impacts due to disruption of bird migratory pathways during the operational phase
Table 5-12: The attraction of some bird species due to the development of a SEF with associated infrastructure such as, perches, nest and shade opportunities. 74
Table 5-13: Chemical pollution: Chemicals being used to keep the PV panels clean from dust (suppressants) etc
Table 5-14: Spatial summary of approved renewable developments in the region. 78
Table 5-15: The Cumulative impact of the project and other projects in the area



GLOSSARY AND ACRONYMS

AI	Artificial Intelligence	
BA	Basic Assessment	
BARESG	Bird and Renewable Energy Specialist Group	
CITES	Convention on International Trade in Endangered Species	
Cumulative impact	Impacts on a species, ecosystem or resource as a result of the sum of actions in the past, present and foreseeable future, from multiple WEFs or a WEF in combination with other developments.	
CWAC	Coordinated Waterbird Counts, a programme of bird censuses at a number of South African wetlands. See http://cwac.adu.org.za for more information.	
DT	Drive Transect	
ESKOM	Electricity Supply Commission (ESCOM), established in 1923.	
Environmental Impact Assessment (EIA)		
GIS	Geographic Information Systems	
GN	Conoral Nation	
	General Notice	
IBA	Important Bird and Biodiversity Area. Part of a global network of sites that are critical for the long- term viability of bird populations. Now known as Important Bird and Biodiversity Areas.	
IBA IBA	Important Bird and Biodiversity Area. Part of a global network of sites that are critical for the long-	
	Important Bird and Biodiversity Area. Part of a global network of sites that are critical for the long- term viability of bird populations. Now known as Important Bird and Biodiversity Areas.	
IBA	Important Bird and Biodiversity Area. Part of a global network of sites that are critical for the long- term viability of bird populations. Now known as Important Bird and Biodiversity Areas. Important Bird Area	
IBA IUCN	Important Bird and Biodiversity Area. Part of a global network of sites that are critical for the long- term viability of bird populations. Now known as Important Bird and Biodiversity Areas. Important Bird Area International Union for Conservation of Nature The area where birds are at risk of colliding with turbine blades. The area of the circle or volume of	
IBA IUCN Rotor swept area	Important Bird and Biodiversity Area. Part of a global network of sites that are critical for the long- term viability of bird populations. Now known as Important Bird and Biodiversity Areas. Important Bird Area International Union for Conservation of Nature The area where birds are at risk of colliding with turbine blades. The area of the circle or volume of the sphere swept by the turbine blades.	





Preconstruction Phase	The period prior to the construction of a solar energy facility		
REF	Renewable Energy Facility (Wind and/or Solar)		
Solar Energy related Priority species	Threatened or rare birds (in particular those unique to the region and especially those which are possibly susceptible to solar energy impacts), which occur in the given development area at relatively high densities or have high levels of activity in the area. These species should be the primary (but not the sole) focus of all subsequent monitoring and assessment.		
SABAP	The Southern African Bird Atlas Project. A project in which data on bird distribution and relative abundance are collected by volunteers. There have been two SABAP projects; i.e. SABAP1 (completed in 1991) and SABAP2 (started in 2007 and on-going). See <u>http://sabap2.adu.org.za</u> for more information.		
SACNASP	South African Council for Natural Scientific Professions		
SANBI	South African National Biodiversity Institute		
SCC	Species of Conservation Concern		
SEA	Strategic Environmental Assessment		
SEF	Solar energy facility. A power plant that uses solar radiation to generate electricity, also colloquially known as a solar farm		
STC	Strategic Transmission Corridors		
TOPS	Threatened or Protected Species Regulations		
REDZ	Renewable Energy Development Zones		
VP	Vantage point		
WT	Walking Transect		





1 INTRODUCTION AND PROJECT BACKGROUND

Enviro-Insight CC was commissioned by EnergyTeam (Pty) Ltd to conduct a pre-construction avifaunal survey for a proposed solar energy facility (SEF) and associated infrastructure which is comprised of the De Rust PV 1 and the De Rust PV 2, collectively referred to as the De Rust SEF. This SEF consists of two separate projects (individually submitted for environmental authorisation). Both projects are addressed in this report with data collected concurrently and able to be applied to both projects as a collective data set. Additional infrastructure includes a network of roads between panel infrastructure footprints. This report serves as a pre-construction assessment of the avifaunal activity and bird species present in the Project Area (PA) and Project Area of Influence (PAOI) of the proposed De Rust SEF. The proposed specifications of the project are shown as Table 1-1.

Component	Description / Dimensions
Project Name	De Rust Solar PV 1 and PV 2
Province	Northern Cape
Farm portion	Portion 1 of the Farm Samoep 147
Extent (ha)	PV1: 449 hectares PV2: 461 hectares
21-digit Surveyor General code	C0360000000014700001
Contracted capacity of the facility (MW)	240 MW (Maximum)
Cabling	Underground up to 1m deep
Capacity of onsite substation	33/132kV (100mX100M)
Grid connection	Korana Substation
Width of internal roads	up to 8 m
Proximity to grid connection	+-10km approximately
	Construction period laydown footprint (temporary): \pm 6 ha
Laydown areas	Temporary hardstand area (boom erection, storage and assembly area): \pm 12 ha
	O&M Area: 1.1ha

Table 1-1: Project Description for the De Rust Solar PV 1 and PV 2





1.1 SCOPE OF WORK

The main objective is to fully understand and successfully mitigate the possible negative impacts of solar energy production (and associated infrastructure) on the avifauna within the De Rust Project Area of Influence/s (PAOI). This report will provide baseline information to assess avifauna habitat use in a pre-construction (impact) scenario and evaluate the potential impact of the Project SEFs on avifauna (such as collision mortality, displacement due to disturbance, barrier effects and habitat loss).

1.2 STUDY AREA

As the data collection was conducted concurrently for both the proposed SEF and WEF, the study area is described for both of the Renewable Energy Facilities (REFs). The proposed De Rust SEF boundary in is located 13 km south-south-east of Pofadder and 47 km east of Aggeneys in the Khâi-Ma Local Municipality in the Northern Cape Province of South Africa. It is accessed from the R358 from Pofadder, which bisects the PA (defined as the boundary shown in (Figure 1-1). The minimum convex hull of the preferred panel infrastructure placement (B), with an 87.5 m buffer (to account for rotor sweep), covers an area of *ca.* 7,731 ha. The only land use in the area is sheep ranching due to the lack of rainfall and nearby permanent water sources, and several occupied farm smallholdings are present within or near to the Project Area (PA) known as the infrastructure footprint. The closest existing REF is the Kangnas WEF, which is situated approximately 85 km west-south-west of the proposed De Rust SEF PA (the current project). As stated, the pre-construction data acquisition for the proposed De Rust SEF was carried out in conjunction with that for the proposed De Rust Wind Energy Facility (WEF), which resulted in an overlap of datasets and geospatial data analysis, which is why Figure 1-1 shows the combined SEF and WEF in relation to each other.





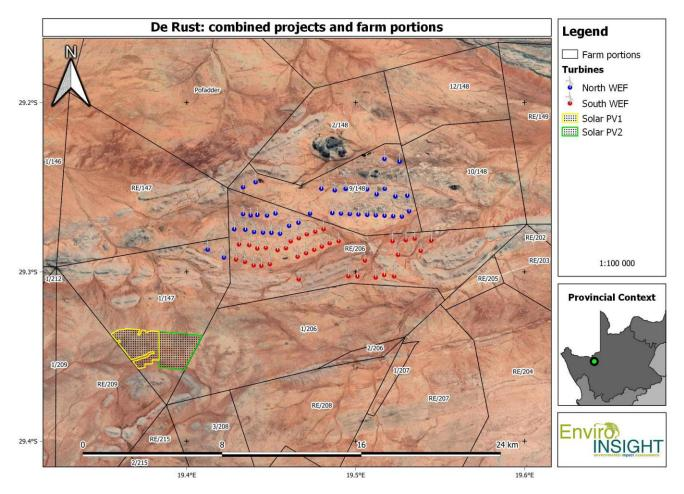


Figure 1-1: Location of the proposed De Rust solar panel array (as well as turbine) infrastructure layouts in relation to the proposed De Rust SEF.

1.3 STUDY LIMITATIONS & CONSIDERATIONS

- It is assumed that all third-party information acquired is correct (e.g., GIS data, existing facility fatality data and the prescribed scope of work);
- There is still limited information available on the environmental effects of Solar Energy Facilities in South Africa.
- While sampling effort was conducted as recommended in the guidelines, to achieve statistically powerful results it would need to be increased beyond practical possibilities. The data was therefore interpreted using a precautionary approach.
- Walk Transects (WTs), Drive Transects (DTs) and Vantage Point (VP) surveys (carried out for the concurrent WEF but
 utilising a cross pollination of data) are only conducted during daylight. Therefore, any bird movement occurring at night
 was recorded under *ad hoc* conditions. Some waterbirds and night migrants are known to make regular flights and
 migration movements at night.





2 LEGISLATIVE FRAMEWORK

2.1 NATIONAL ENVIRONMENTAL SCREENING TOOL AND ENVIRONMENTAL THEME PROTOCOLS

2.1.1 Screening Report

The Minister of Environment, Forestry and Fisheries, gave notice that the submission of a report generated from the national web-based environmental screening tool¹, as contemplated in Regulation 16(1)(b)(v) of the Environmental Impact Assessment Regulations, 2014, published under Government Notice No. R982 in Government Gazette No. 38282 of 4 December 2014, as amended, will be compulsory from 4 October 2019 when submitting an application for environmental authorisation in terms of regulation 19 and regulation 21 of the Environmental Impact Assessment Regulations, 2014.

In addition, a set of protocols that an applicant needs to adhere to in the Environmental Authorisation (EA) process were developed and on 20 March 2020 the Minister of Forestry, Fisheries and the Environment gazetted the Protocols for national implementation purposes. The gazette '*Procedures to be followed for the Assessment and Minimum Criteria for Reporting of Identified Environmental Themes in terms of Section 24(5)(a) and (h) of the National Environmental Management Act (1998) when Applying for Environmental Authorisation', has protocols that have been developed for environmental themes which include agriculture, avifauna, biodiversity (Terrestrial and Aquatic Biodiversity), noise, defence and civil aviation.*

The protocols set requirements for the assessment and reporting of environmental impacts of activities requiring EA. The higher the sensitivity rating of the features on the proposed site as identified by the screening tool report, the more rigorous the assessment and reporting requirements. bird species sensitive to solar energy developments.

Based on the environmental screening tool reports generated on 03/02/2021, (Figure 2-1, Figure 2-2), the Animal Combined Sensitivity Theme is indicated as a combination of Medium and **High** sensitivity in areas that are said to contain the following Sensitivity Feature(s).

- High Aves-Cursorius rufus (Burchell's Courser)
- High Aves-Neotis Iudwigii (Ludwig's Bustard)
- High Aves-Falco biarmicus (Lanner Falcon)
- High Aves-Aquila verreauxii (Verreaux's Eagle)
- Medium Aves-Neotis Iudwigii (Ludwig's Bustard)
- Medium Aves-Sagittarius serpentarius (Secretary Bird)
- Medium Aves-Aquila verreauxii (Verreaux's Eagle)

Due to the coarse spatial scale of the tool and the presence of other Species of Conservation Concern (SCC), the overall theme was treated as High Sensitivity. The Screening Report clearly ignored the consistent and seemingly high (regional) density of Martial Eagles *Polemaetus bellicosus*.

¹ https://screening.environment.gov.za/screeningtool/#/pages/welcome





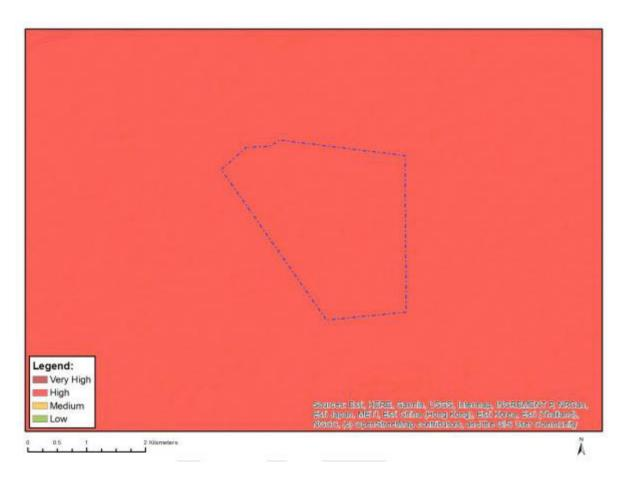


Figure 2-1: Environmental Screening Tool animal sensitivity theme map the proposed PV 1 De Rust SEF.





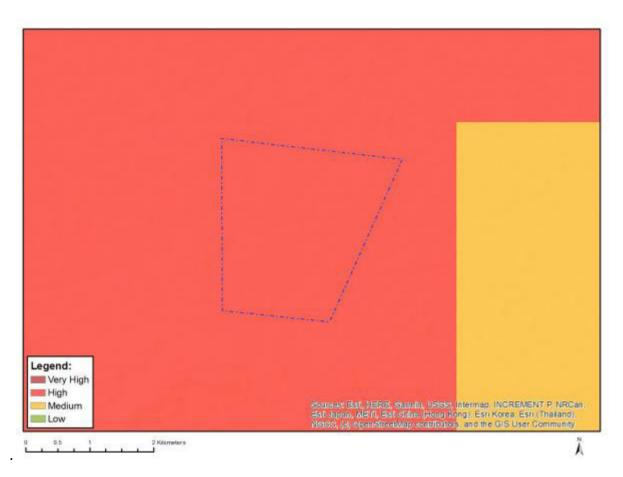


Figure 2-2: Environmental Screening Tool animal sensitivity theme map the proposed PV 2 De Rust SEF.

2.2 RENEWABLE ENERGY DEVELOPMENT ZONE

On 17 February 2016, Cabinet approved the Renewable Energy Development Zones (REDZs) for large scale solar and associated Strategic Transmission Corridors (STC) which support areas where long term electricity grid will be developed. The procedure to be followed in applying for EA for a large-scale project in a REDZ or in a Power Corridor was formally gazetted on 16 February 2018 in GN113 and GN114. On 17 July 2020, Minister Barbara Dallas Creecy, published Government Gazette 43528, Notice 786 for consultation with the intention to identify three additional Renewable Energy Development Zones to the eight Renewable Energy Development Zones published under Government Notice No. 114 in Government Gazette No. 41445 of 16 February 2018. REDZs are also aligned with the powerline corridors that were identified in the Electricity Grid Infrastructure SEA completed in 2016 and gazetted as powerline corridors in February 2018. In this way, the combination of the REDZs and power corridors provides strategic guidance to ESKOM on where to prioritise investment in grid infrastructure. The project is not located within Renewable Energy Development Zones (REDZ) and accordingly, a full EIA process and not a Basic Assessment (BA) was followed.





2.3 BIRDS AND SOLAR ENERGY BEST-PRACTICE GUIDELINES (2017)

The "Best-Practice Guidelines for assessing and monitoring the impact of solar energy facilities on birds in southern Africa" (Jenkins et al., 2017) are followed in order to fulfil the outlined requirements.

As per Appendix 2 - *Minimum requirements for avifaunal impact assessment*, an avifaunal impact assessment for a SEF should follow a two-tier process:

- Scoping report- process to identify issues that are likely to be important in the impact assessment process and to define the scope of work required in the assessment (e.g. timing, spatial extent and data collection methodologies). Largely based on desktop analysis of available data, but preferably also informed by a brief site visit.
- Preliminary assessment This is part of the planning for the EIA application, giving an overview on the biological context, likely impacts and potential red flags to the development, identifying alternatives and determining the appropriate assessment regime.
- 3. **In-depth Study** Could including structured and repeated data collection on which to base the impact assessment report and provide a baseline against which post-construction monitoring can be compared.
- 4. **Impact assessment** Informed by the data collected during the preliminary assessment.





3 METHODS

3.1 GIS

Existing data layers were incorporated into a GIS to establish how the proposed SEF layout and associated activities interact with important terrestrial entities. Emphasis was placed on the following spatial datasets:

- Vegetation Map of South Africa, Lesotho and Swaziland (SANBI, 2018);
- NFEPA wetlands and rivers (CSIR 2011);
- Important Bird Areas (IBAs) (Marnewick *et al.*, 2015); and
- GIS layers provided by the client.

All mapping was performed using open-source GIS software (QGIS²).

3.2 DESKTOP AND LITERATURE SURVEY

Prior to the initiation of field surveys, a desktop survey was conducted to consider the best information available, in order to provide a better evaluation of all conditions present within the study area. An initial literature review was undertaken to assess which bird species could potentially occur in the vicinity of the proposed SEF using data from the second South African Bird Atlas Project (SABAP 2³; [SABAP2, 2021]). SABAP 2 records were developed based on records per pentad (i.e., 5' X 5'). A list of species potentially occurring was developed from SABAP 2 data for the pentads within which the study area falls (2910_1915, 2910_1920, 2910_1925, 2910_1930, 2910_1935, 2915_1915, 2915_1920, 2915_1925, 2915_1930, 2915_1935, 2920_1915, 2920_1920, 2920_1925, 2920_1930, 2920_1935, 2925_1915, 2925_1920, 2925_1925, 2925_1930, 2925_1935, (Figure 3-1). The expected species list (Appendix 1) is therefore based on an area larger than the actual study area and was therefore subsequently refined. This approach was adopted to ensure that all species potentially occurring within the study area, whether resident, nomadic, or migratory, are identified. Species were considered sensitive because of their abundance, flight characteristics, ecological role, population trend and conservation status. A preliminary list of focal species impacts for this study area was compiled based on existing Avifaunal Environmental Impact Assessment and post-construction fatality monitoring reports for similar projects in the region the area and supplemented with sensitive species identified in the previous steps.

The following main literature sources have been consulted for the avifauna study:

- Information relating to avifauna species of conservation concern (SCC) was obtained from Taylor *et al.* (2015) and the IUCN Red List of threatened species (IUCN, 2022);
- del Hoyo *et al.* (1992) and Hockey *et al.* (2005) were consulted for general information on the life history attributes of relevant bird species;
- Distributional data (apart from those obtained during the surveys) was sourced from the Southern Africa Bird Atlas Project (SABAP 2, 2021), del Hoyo *et al.* (1992) and Sinclair & Ryan (2010); and

³ http://sabap2.birdmap.africa/



² http://ggis.osgeo.org/en/site/





 Nomenclature and taxonomy followed the IOC World Bird Names unless otherwise specified (see www.worldbirdnames.org; Gill & Donsker, 2019);

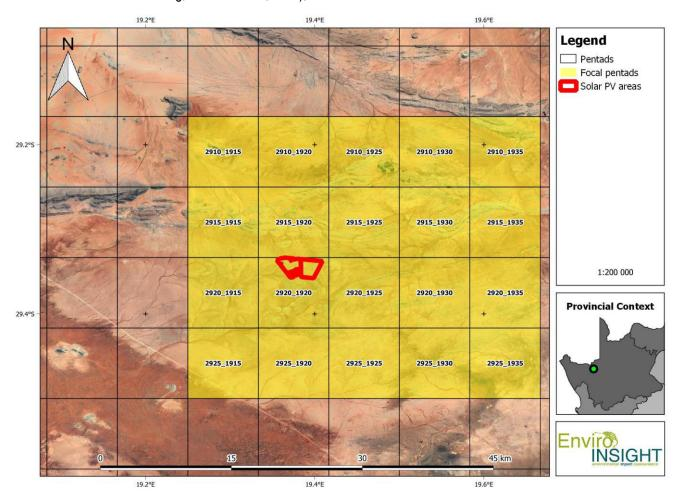


Figure 3-1: The proposed De Rust SEF in relation to the SABAP2 pentads.

3.3 PRECONSTRUCTION BIRD MONITORING SURVEY DESIGN

They proposed study area is classified as a Regime 2 based on the size of the study area (>150 ha), high avifaunal sensitivity and type of technology that will be used for the proposed project. The avifaunal sensitivity was determined based on the number of priority species occurring, or potentially present, within or around the study area, the regional or globally threat status of these species, avifaunal habitat found in the area, population of priority species, bird movement corridor and proximity to Important Bird and Critical Biodiversity Areas. The field surveys were arranged so that the study area and control sites were surveyed for a total of 12 months (covering four seasons) and were completed in September 2022. However, further supplementary data collection took place in January/ April 2023 which yielded more data regarding avifauna within the PA and PAOI. This complies with the requirements of the Best Practice Guidelines available at the time (Jenkins *et al.* 2015). The preconstruction monitoring programme has included a total of five visits to the PA, with a further two surveys within an immediately adjoining survey area for another application, resulting in seven (7) surveys undertaken within the PAOI, covering the study area through a fourteen-



month period that included the spring, summer, autumn and winter seasons of the (non-calendar) year. The surveys conducted per season/ dates are summarised in Table 3-1 below.

Date	Season	Methodology applied
October 2021	Spring	VP, DT, WT, WB, NE
January 2022	Summer	VP, DT, WT, WB, NE
May 2022	Autumn	VP, DT, WT, WB, NE
August 2022	Winter	VP, DT, WT, WB, NE
January 2023	Summer	Supplementary data collection
April 2023 Late Summer		Supplementary data collection

Table 3-1: Avifauna monitoring sampling period for the proposed De Rust SEF

* VP – Vantage points; WT – Walked transects; DT – Drive transects; NE – Nest searches, inspection and monitoring; WB – Water body inspections.

3.3.1 Vantage Points

Six vantage points (VPs) within the PAOI were identified based on the preliminary desktop and scoping survey for the proposed De Rust WEF and SEF, and one identified as the control area, to record the flight altitude and patterns of priority species (totalling seven VPs). These sampling points were positioned at strategic locations within the PAOI and set up to allow the visual coverage of the POAI and its immediate surroundings (Figure 3-2). VP surveys were conducted accordingly to the most recent recommendation from the best practice guidelines at the time (Jenkins *et al.* 2015). Each location was surveyed for a minimum of 12 hours of observation per season divided through the early morning, midday and late afternoon times of day (Jenkins *et al.* 2015). For more information on each VP, refer to Table 3-2.

The Vantage Point data collection provided the richest observations of priority species during the surveys. To gain understanding of the risk to each priority species, observed flight heights were divided into three categories: Low 0-50 m, Medium 50-150 m and High >150 m.

Vantage	Locat	ion
Point —	Latitude	Longitude
1	29°15'00.3"S	19°30'30.2"E
2	29°16'58.2"S	19°33'42.3"E
3	29°15'36.9"S	19°26'53.0"E
4	29°17'26.4"S	19°28'23.8"E





5	29°20'18.8"S	19°23'27.2"E
6	29°18'00.0"S	19°25'17.3"E
Control	29°13'36.0"S	19°33'18.6"E

3.3.2 Walked Transects

This method is utilised to monitor all birds, especially less obvious smaller bird species within the major habitat types within a study area. Transects were positioned at varying distances away from the proposed panel arrays (see Figure 3-2) to maximise the comparative value of the data which will be compared with the surveys from the post-construction phase results.

Seven linear transects ranging from 2 km to 3.4 km in length (14 km total), six located in the PAOI and one within the control area, were walked in order to characterize the passerine and small bird communities (Table 3-3). These transects are representative of the biotopes present within the study area. To avoid pseudo-replication, transects were located at a minimum distance of 400 m apart from one another (Sutherland, 2006). Each transect was conducted by one expert bird observer at a time (more than one observer for all transects were used), who recorded all bird contacts (both seen and heard) by walking slowly along the predetermined transect. Observations were made on both the left and right side of the predetermined transect. Birds were only recorded (seen or heard) within a fixed maximum width of between 150 to 200 m on either side if the transect line. The same transects were repeated in every season. Surveys started after sunrise and were performed throughout the day to account for temporal variation in bird activity.

As a general rule, transects were not walked in adverse conditions, such as heavy rain, strong winds or thick mist. During the surveys, no adverse conditions were recorded that precluded successful analysis. The combined (across season) Index of Kilometric Abundance (IKA = birds/km) was calculated for each priority species observed.

Name	length (m)
WT1	2005
WT2	2227
WT3	1789
WT4	1698
WT5	1506
WT6	1512
WT Control	3356
Total	14093

Table 3-3: Walk transect lengths and total length.

3.3.3 Driven Transects

Large terrestrial birds (e.g., korhaans, bustards) and most raptors cannot be adequately surveyed using walked transects. Populations of such birds should be estimated on each visit to the PA by means of road counts (vehicle-based sampling; best applied for relatively large proposed WEF/SEFs, especially those with good networks of roads and tracks).





Road counts of large terrestrial birds and raptors require that one or a number of driven transects be executed (depending on site size, terrain and infrastructure), comprising one or a number of set routes, limited by the existing roadways but as far as possible directed to include a representative cross section of habitats within the PAOI.

These transects were driven at a constant and slow speed (\pm 15 km/h), and all sightings of large terrestrial birds and raptors were recorded in terms of the same data-capture protocols used for walked transects (above), and in general compliance with the road-count protocols described for large terrestrial species (Young *et al.*, 2003) and raptors (Malan, 2009). Seven drive transects were identified in the PA and one drive transect in the control area with a combined total length of 26.984 km (Figure 3-2; Table 3-4). One observer travelling slowly in a vehicle recorded all species on both sides of the drive transect. The observer stopped at regular intervals (every 100 to 300 m) to scan the surrounding environment with binoculars. The combined (across season) Index of Kilometric Abundance (IKA = birds/km) was calculated for each priority species observed.

Name	length (m)
DT1	3802
DT2	3137
DT3	4128
DT4	5147
DT5	3957
DT6	3497
DT Control	3316
Total	26984

3.3.4 Wetlands

Prior to the initiation of the preconstruction monitoring campaign, the main water bodies (including wetlands) present within the PA were identified on a Geographical Information System (GIS) by using 1:50 000 topographic maps and aerial photos. Several significant water bodies were identified on and surrounding the PA. These identified and mapped water bodies were surveyed to determine their level of utilisation by water birds. Due to seasonality, the birds were only surveyed during periods with some prevailing inundation or rainfall. Some drainage lines within the greater PAOI were inundated during the 2021 spring surveys and were observed accordingly.

3.3.5 Specialist Nest Survey

Any habitats within the PAOI of the proposed SEF, or equivalent habitats around the PA, deemed likely to support nest sites of key raptor and other species of conservation concern (SCC), including power lines, stands of large trees, marshes and drainage lines, were surveyed. All potential breeding sites, once identified fully, were mapped, and checked during each survey to confirm occupancy, and all evidence of breeding and the outcomes of such activity, where possible, recorded.





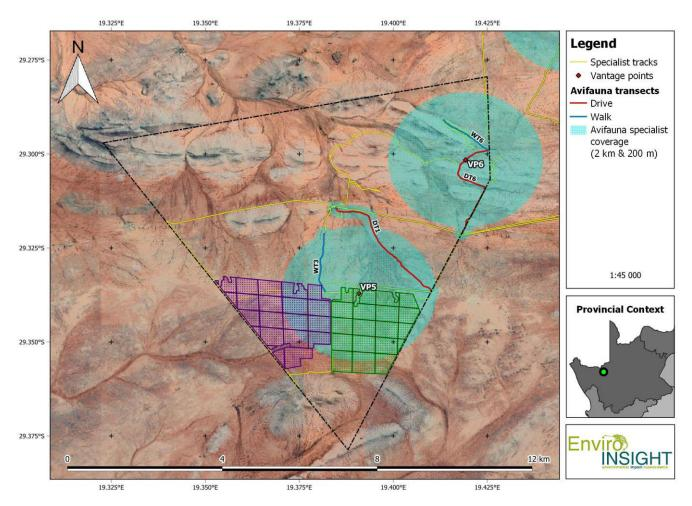


Figure 3-2: Avifauna survey sites and specialist coverage (GPS tracks as well as field of view) for the proposed De Rust SEF.

3.3.6 Incidental Observations of Priority Species

All other sightings of priority species (and particularly those suggestive of breeding or important feeding or roosting sites or flight paths) in the PA and control site as well as within the PAOI were recorded, along with additional relevant information such as habitat type, abundance, habits and weather data. These observations were used as complementary data to characterise the bird community and its utilisation of the PA, as recommended by the Best Practice Guidelines (Jenkins *et al.*, 2015).

3.4 SPECIES OF CONSERVATION CONCERN

The Red List of threatened species generated by the IUCN (http://www.iucnredlist.org/) provided the global conservation status of avifauna. However, Taylor *et al.* (2015) produced a regional conservation status assessment following the IUCN criteria which was used for this report. The first three categories i.e., Critically Endangered, Endangered and Vulnerable, are collectively called 'threatened' species or Species of Conservation Concern (SCC).





The conservation status categories defined by the IUCN, which are considered here to represent SCC, are defined as follows:

- Critically Endangered (CR) Critically Endangered refers to species facing immediate threat of extinction in the wild.
- Endangered (EN) Endangered species are those facing a very high risk of extinction in the wild within the foreseeable future.
- Vulnerable (VU) Vulnerable species are those facing a high risk of extinction in the wild in the medium-term.
- **Near Threatened (NT)** any indigenous species which does not qualify for Critically Endangered, Endangered or Vulnerable now, but is close to qualifying for or is likely to qualify for a threatened category in the near future.

The National Environmental Management: Biodiversity Act (Act 10 of 2004) (NEMBA) provides for listing threatened or protected ecosystems, in one of four categories: critically endangered (CR), endangered (EN), vulnerable (VU) or protected. NEMBA also deals with endangered, threatened and otherwise controlled species, under the Threatened or Protected Species Regulations (ToPS). A ToPS permit is required for any activities involving the removal or destruction of any ToPS-listed species.

Protected species: any species which is of such high conservation value or national importance that it requires national protection. Species listed in this category include, among others, species listed in terms of the Convention on International Trade in Endangered Species of Wild Fauna and Flora (CITES).

3.4.1 Flagship species for the region

Flagship species are defined as species that may be highly conspicuous, readily identifiable, of high conservation value (SCC), of high tourism value or are endemic to the region. The Northern Cape is home to the South African (and Northern Cape Province) endemic Red Lark. The Red Lark is a highly range-restricted species that occurs on red dune (Nama Grassland as defined by the habitat delineation) habitat that provides a variety of sandy substrate and vegetation requirements, including annual grasses, perennial grasses and sparse woody vegetation. This species is currently poorly represented within existing protected areas across its range and is threatened by habitat loss and fragmentation primarily through intensive stock farming activities and most recently, renewable energy developments. This province hosts significant populations of arid-adapted large terrestrial birds which have been recorded (and are expected) within the PAOI such as Kori Bustard, Ludwig's Bustard and Karoo Korhaan. Additional "flagship" bird species include Martial Eagle, Verreaux's Eagle, Secretary Bird, with increasingly frequent incursions within the PAOI from species such as White-backed and Lappet-faced Vulture (sightings).

3.5 SENSITIVE HABITAT DELINEATION & SEI

Habitat delineation will be cross pollinated to apply sensitivity ratings which are subsequently used to drive buffering and mitigation recommendations for the PA and PAOI. The SEI is also derived from the habitat delineation and follows the SEI specific methodology which provided layered richness of interpretation in order to both mitigate impacts from a habitat and species-specific point of view.





3.6 IMPACT ASSESSMENT

Once a potential impact has been determined it is necessary to identify which project activity will cause the impact, the probability of occurrence of the impact, and its magnitude and extent (spatial and temporal). This information is important for evaluating the significance of the impact, and for defining mitigation and monitoring strategies. Direct and indirect implications of the impacts identified during the specialist investigations were assessed in terms of five standard rating scales to determine their significance.

The rating system used for assessing impacts (or when specific impacts cannot be identified, the broader term issue should apply) is based on six criteria, namely:

- Status of impacts determines whether the potential impact is positive (positive gain to the environment), negative (negative impact on the environment), or neutral (i.e. no perceived cost or benefit to the environment). Take note that a positive impact will have a low score value as the impact is considered favourable to the environment;
- **Spatial extent** of impacts determines the spatial scale of the impact on a scale of localised to global effect. Many impacts are significant only within the immediate vicinity of the site or within the surrounding community, whilst others may be significant at a local or regional level. Potential impact is expressed numerically on a scale of 1 (site-specific) to 5 (global);
- **Duration** of impacts refers to the length of time that the aspect may cause a change either positively or negatively on the environment. Potential impact is expressed numerically on a scale of 1 (project duration) to 5 (permanent);
- **Frequency of the activity** The frequency of the activity refers to how regularly the activity takes place. The more frequent an activity, the more potential there is for a related impact to occur.
- Severity of impacts quantifies the impact in terms of the magnitude of the effect on the baseline environment, and includes consideration of the following factors:
 - The reversibility of the impact;
 - The sensitivity of the receptor to the stressor;
 - o The impact duration, its permanency and whether it increases or decreases with time;
 - o Whether the aspect is controversial or would set a precedent;
 - o The threat to environmental and health standards and objectives;
- Probability of impacts quantifies the impact in terms of the likelihood of the impact occurring on a percentage scale of <5% (improbable) to >95% (definite).
- Confidence The degree of confidence in predictions based on available information and specialist knowledge:
 - o Low;
 - $\circ \quad \text{Medium; or} \quad$
 - \circ High.

In addition, each impact needs to be assessed in terms of reversibility and irreplaceability as indicated below:

- **Reversibility** of the Impacts the extent to which the impacts/risks are reversible assuming that the project has reached the end of its life cycle (decommissioning phase):
 - High reversibility of impacts (impact is highly reversible at end of project life i.e. this is the most favourable assessment for the environment);
 - Moderate reversibility of impacts;







- Low reversibility of impacts; or
- Impacts are non-reversible (impact is permanent, i.e. this is the least favourable assessment for the environment).
- Irreplaceability of Receiving Environment/Resource Loss caused by impacts/risks the degree to which the impact causes irreplaceable loss of resources assuming that the project has reached the end of its life cycle (decommissioning phase):
 - High irreplaceability of resources (project will destroy unique resources that cannot be replaced, i.e. this is the least favourable assessment for the environment);
 - Moderate irreplaceability of resources;
 - o Low irreplaceability of resources; or
 - Resources are replaceable (the affected resource is easy to replace/rehabilitate, i.e. this is the most favourable assessment for the environment).

Table 3-5: Status of Impacts

Rating	Description	Quantitative Rating
Positive	A benefit to the receiving environment (positive impact)	+
Neutral	No determined cost or benefit to the receiving environment	Ν
Negative	At cost to the receiving environment (negative impact)	-

Determination of Impact Significance

The information presented above in terms of identifying and describing the aspects and impacts is summarised in below in Table 3-6 and significance is assigned with supporting rational.





Table 3-6: Consolidated Table of Aspects and Impacts Scoring

Spatial Scale	Rating	Duration		Rating	Severit	у	Rating	
Activity specific	1	One day to one r	nonth	1	Insignificant/non-ł	narmful	1	
Area specific	2	One month to on	ie year	2	Small/potentially h	narmful	2	
Whole site/plant/mine	3	One year to ten y	ears	3	Significant/slightly	/ harmful	3	
Regional/neighbouring areas	4	Life of operation		4	Great/harmful		4	
National	5	Post closure		5	Disastrous/extrem harmful	nely	5	
Frequency of Activity		Rating		Probability	of Impact	Rati	ng	
Annually / Once-off		1	Almost	never/almo	st impossible	1		
6 monthly		2	Very se	eldom/highly	unlikely	2		
Monthly		3	Infrequ	ent/unlikely	/seldom	3		
Weekly		4	Often/r	egularly/like	ly/possible	4		
Daily / Regularly		5	Daily/hi	ghly likely/o	lefinitely	5		
Significance Rati	ng of Impa	acts			Timing			
Very Low (1-25)								
Low (26-50)			Pre-co	onstruction				
Low – Medium (51-75)				Construction				
Medium – High (76-100)			Operation					
High (101-125)				Decor	nmissioning			
Very High (126-15	50)							
		Adjusted Sigr	nificance	Rating				

Significance was classified according to the following:

- Low: it will not have an influence on the decision;
- Medium: it should have an influence on the decision unless it is appropriately mitigated;
- **High:** it will have an influence on the decision unless it is appropriately mitigated. Alternative options including rehabilitation and/or offset mitigation should be investigated if avoidance and minimisation mitigation measures are not considered feasible or effective enough.





• Very High: it would influence the decision regardless of any possible mitigation. Alternative options including rehabilitation and/or offset should be investigated.

The environmental significance rating is an attempt to evaluate the importance of a particular impact, the consequence and likelihood of which is assessed by the relevant specialist. The description and assessment of the aspects and impacts is presented in a consolidated table with the significance of the impact assigned using the process and matrix detailed below.

The sum of the first three criteria (spatial scope, duration and severity) provides a collective score for the consequence of each impact. The sum of the last two criteria (frequency of activity and frequency of impact) determines the likelihood of the impact occurring. The product of consequence and likelihood leads to the assessment of the significance of the impact (Significance = Consequence X Likelihood), shown in the significance matrix below in Table 3-7.

	Consequence (Severity + Spatial Scope + Duration)														
of	1	2	3	4	5	6	7	8	9	10	11	12	13	14	15
Probability of	2	4	6	8	10	12	14	16	08	20	22	24	26	28	30
robal	3	6	9	12	15	18	21	24	27	30	33	36	39	42	45
ت + م	4	8	12	16	20	24	28	32	36	40	44	48	52	56	60
Likelihood (Frequency of Activity + Impact)	5	10	15	20	25	30	35	40	45	50	55	60	65	70	75
Lik of Ac	6	12	18	24	30	36	42	48	54	60	66	72	78	84	90
incy .	7	14	21	28	35	42	49	56	63	70	77	84	91	98	105
edne	8	16	24	32	40	48	56	64	72	80	88	96	104	112	120
(Fr	9	18	27	36	45	54	63	72	81	90	99	108	117	126	135
	10	20	30	40	50	60	70	80	90	100	110	120	130	140	150

Table 3-7: Significance Assessment Matrix.





Table 3-8: Positive and Negative Impact Mitigation Ratings.

Colour Code	Significance Rating	Value	Negative Impact Management Recommendation	Positive Impact Management Recommendation			
	Very High	126-150	Avoidance – consider alternatives	Optimal contribution from Project			
	High	101-125	Avoidance as far as possible; implement strict mitigation measures to account for residual impacts	Positive contribution from Project with scope to improve			
	Medium-High	76-100	Where avoidance is not possible, consider strict mitigation measures	Moderate contribution from Project with scope to improve			
	Low-Medium	51-75	Mitigation measures to lower impacts and manage the project impacts appropriately	Improve on mitigation measures			
	Low	26-50	Appropriate mitigation measures to manage the project impacts	Improve on mitigation measures; consider alternatives to improve on			
	Very Low	1-25	Ensure impacts remain very low	Consider alternatives to improve on			

The model outcome is then assessed in terms of impact certainty and consideration of available information. Where a particular variable rationally requires weighting, or an additional variable requires consideration the model outcome is adjusted accordingly.

4 RESULTS

4.1 REGIONAL VEGETATION

The project area (PA) consists various vegetation types, with Bushmanland Arid Grassland and Aggeneys Gravel Vygieveld, covering the most area in the low-lying parts of the PA, Bushmanland Inselberg Shrubland and Namaqualand Klipkloppe Shrubland on the quartzite ridges/hills, and Bushmanland Basin Shrubland to the northwest near the dolerite outcrops (SANBI 2018; Figure 4-1). However, structural differences of vegetation between the vegetation types were not always obvious during site visits, except for the vegetation associated with the quartzite ridges/hills. Watercourses are typically poorly defined but usually have denser and larger bushes than the surrounding landscapes. There are no large/perennial streams or rivers close to the PA, but there are numerous small ephemeral watercourses, some with extensive alluvial plains, that drain towards the west, north and east. The PA has varied terrain, consisting of a relatively flat plain with small quartzite ridges and koppies that form linear hilly regions across the PA, with especially large hills in the southeast, and dolerite outcrops forming small to large conical koppies in the northeast (Figure 4-2). There are some rocky areas on the flats that are not associated with higher terrain, located in the northern central portion of the PA. The PA is situated in an arid region between the summer and winter rainfall zone, with rainfall being highly variable in the region. The nearby town of Pofadder receives most of its rainfall between





February and April (data from 1985⁴), and recent data (2009-2021) indicates that most rainfall occurs from October to March, with a mean annual rainfall of 135 mm⁵. The warmest months are October through to April with a mean daily maximum of 33 °C and minimum of 17°C (February) and winter maximum temperatures of 18 °C and minimum 2 °C (July⁶).

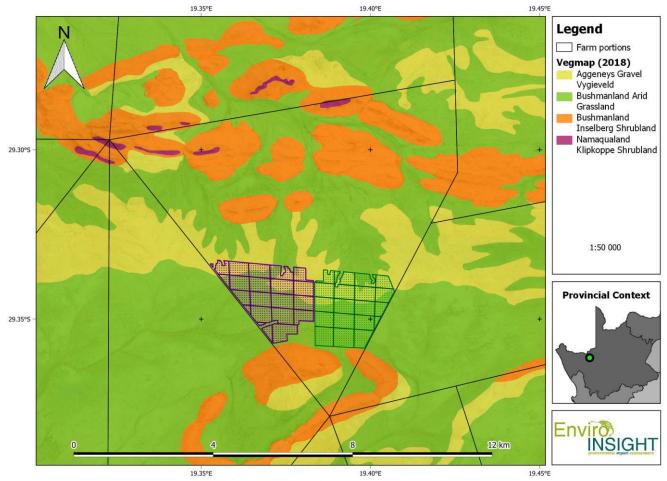


Figure 4-1: The proposed De Rust Solar Energy Facility (SEF boundary) in relation to major vegetation types (SANBI, 2018) and aquatic habitats.

⁶ https://www.meteoblue.com/



⁴ https://www.meteoblue.com/

⁵ https://wapor.apps.fao.org/



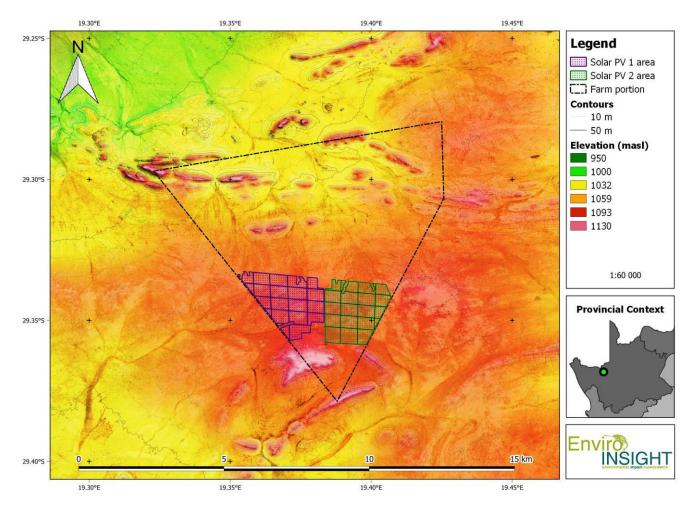


Figure 4-2: The proposed De Rust Solar Energy Facility (SEF boundary) in relation to the terrain elevation and aquatic habitats.





4.2 PROTECTED AREAS AND IMPORTANT BIRD AREAS

The proposed De Rust SEF is not located in an Important Bird Area (IBA) or protected area but is situated in-between the Gamsberg and the Mattheus Cat Conservation Area. Also situated near to the PAOI are the Haramoep Black Mountain IBA, the Bitterputs Conservation Area and the Marietjie van Niekerk Nature Reserve all being situated within a 90 km radius.

- The Bitterputs Conservation Area (SA036) is an arid landscape which consists of extensive sandy and gravel plains covered with sparse, perennial desert grassland. A few large salt pans are a unique habitat type in this IBA. The conservation area falls within the Bushmanland Bioregion and the Nama Karoo Biome. Three vegetation types are present: the Bushmanland Vloere (salt pans), Bushmanland Arid Grassland and Bushmanland Sandy Grassland. The ecosystem status for the entire area is Least Concern.
- The Haramoep Black Mountain IBA is characterised by large sand dunes following the course of the Koa River although dominated by the sparsely vegetated gravel plains that are prevalent in the region. The IBA falls within the Bushmanland Bioregion and three biomes (Desert, Nama Karoo and Succulent Karoo) are represented. Seven vegetation types are present, of which one is Endangered. One Endangered and two Vulnerable habitat units within these are considered irreplaceable. Approximately 90% of the land is natural and utilised for ranching and disturbance and overgrazing is prevalent.
- All of the IBAs (Mattheus Gat and Haramoep Black Mountain IBA) and many of the other surrounding nature reserves (Gamsberg, Marietije van Niekerk) provide habitat for both the globally threatened Red Lark (Calendulauda burra), which inhabits the red sand dunes and sandy plains where there is mixed cover of grasses and dwarf shrubs, and the near-threatened Sclater's Lark (Spizocorys sclateri). The sites also hold 16 of the 23 Namib-Karoo biome-restricted assemblage species and a host of other arid-zone birds. Other priority species, including globally threatened species, within these IBAs include Ludwig's Bustard (Neotis Iudwigii), Kori Bustard (Ardeotis kori), Karoo Korhaan (Eupodotis vigorsii), Secretarybird (Sagittarius serpentarius) and Lanner Falcon (Falco biarmicus). Restricted-range and biomerestricted species are Stark's Lark (Spizocorys starki), Karoo Long-billed Lark (Certhilauda subcoronata), Black-eared Sparrow-lark (Eremopterix australis), Tractrac Chat (Cercomela tractrac), Sickle-winged Chat (C. sinuate), Karoo Chat (C. schlegelii), Karoo Eremomela (Eremomela gregalis), Cinnamon-breasted Warbler (Euryptila subcinnamomea) and Black-headed Canary (Serinus alario).

There has been a c. 75% loss of optimal habitat for the Red Lark over the past 100 years. The disappearance of this species from ranches where dune grassland has been replaced by ephemerals is probably linked to the reduction in grass awns for nesting, shelter and invertebrate and plant foods. There is a serious threat from climate change and it is predicted that temperatures will increase and rainfall decrease sharply in arid areas such as Bushmanland. Locally resident endemic larks, in particular, are at risk. Increased CO₂ can lead to the increase of C3 plants (shrubs) at the expense of C4 plants (mainly grasses), causing a shift in vegetation diversity and structure and making the habitat unsuitable for some species. It is expected that the Red Lark will not meet the challenge of global warming (BirdLife International, 2021).

Currently no part of these IBAs are formally conserved and no conservation actions have been implemented. Bitterputs falls within the Central Astronomy Advantage Area, which has restrictions on activities that can take place in it. This could result in some protection for the IBA. The location of the IBAs in relation to the PA is shown in Figure 4-3.





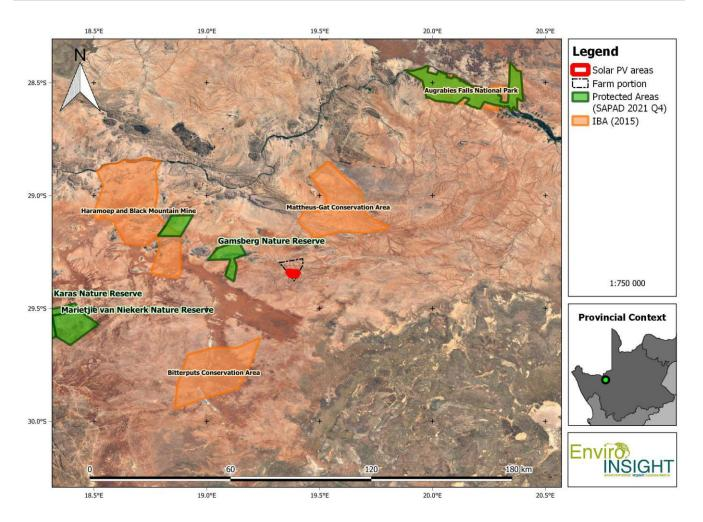


Figure 4-3: The proposed De Rust SEF in relation to the adjacent Protected Areas and Important Bird Areas (IBAs).





4.3 CRITICAL BIODIVERSITY AREAS (CBA)

The following CBA information has been extracted and mapped Verbatim from the Enviro-Insight Terrestrial Biodiversity survey conducted as part of the application process.

The Northern Cape CBA Map (2016) identifies biodiversity priority areas, called Critical Biodiversity Areas (CBAs) and Ecological Support Areas (ESAs), which, together with protected areas, are important for the persistence of a viable representative sample of all ecosystem types and species as well as the long-term ecological functioning of the landscape as a whole (Holness & Oosthuysen, 2016). Priorities from existing plans such as the Namakwa District Biodiversity Plan, the Succulent Karoo Ecosystem Plan, National Estuary Priorities, and the National Freshwater Ecosystem Priority Areas were incorporated. Targets for terrestrial ecosystems were based on established national targets, while targets used for other features were aligned with those used in other provincial planning processes.

Critical biodiversity areas (CBA's) are terrestrial and aquatic features in the landscape that are critical for retaining biodiversity and supporting continued ecosystem functioning and services. The primary purpose of CBA's is to inform land-use planning in order to promote sustainable development and protection of important natural habitat and landscapes. Biodiversity priority areas are described as follows:

- Critical biodiversity areas (CBA's) are areas of the landscape that need to be maintained in a natural or near-natural state to ensure the continued existence and functioning of species and ecosystems and the delivery of ecosystem services. In other words, if these areas are not maintained in a natural or near-natural state then biodiversity conservation targets cannot be met. Maintaining an area in a natural state can include a variety of biodiversity-compatible land uses and resource uses. For CBA's the impact on biodiversity of a change in land-use that results in a change from the desired ecological state is most significant locally at the point of impact through the direct loss of a biodiversity feature (e.g., loss of a populations or habitat). All FEPA prioritized wetlands and rivers have a minimum category of CBA1, while all FEPA prioritised wetland clusters have a minimum category of CBA2.
- Ecological support areas (ESA's) are areas that are not essential for meeting biodiversity representation targets/thresholds but which nevertheless play an important role in supporting the ecological functioning of critical biodiversity areas and/or in delivering ecosystem services that support socio-economic development, such as water provision, flood mitigation or carbon sequestration. The degree of restriction on land use and resource use in these areas may be lower than that recommended for critical biodiversity areas. For ESA's a change from the desired ecological state is most significant elsewhere in the landscape through the indirect loss of biodiversity due to a breakdown, interruption or loss of an ecological process pathway (e.g., removing corridor result in a population going extinct elsewhere or a new plantation locally results in a reduction in stream flow at the exit to the catchment which affects downstream biodiversity). All natural non-FEPA wetlands and larger rivers have a minimum category of ESA.

According to the CBA Map, the PA is mainly located in the category "CBA 2 and ESA" (Figure 4-4). The CBA2 is listed due to recorded presence of SCC as well as potential habitat for listed unknown threatened species. The ESA is due to the large expanses of sandy habitat (suitable for Red Larks) and other natural non-FEPA Wetlands.





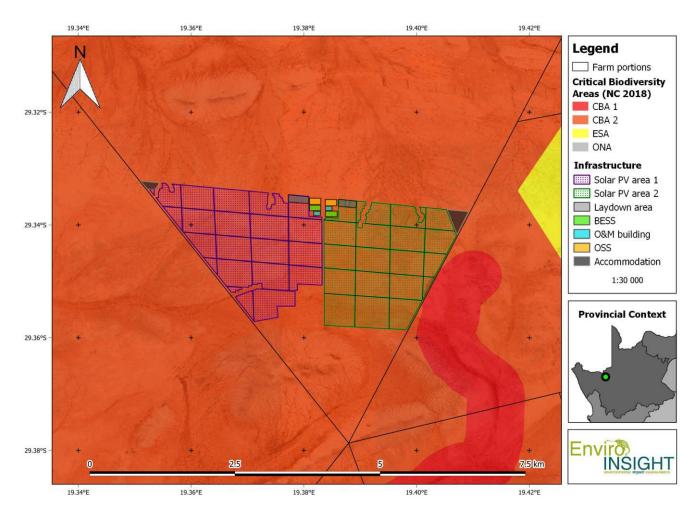


Figure 4-4: The proposed De Rust SEFs in relation to the Northern Cape Critical Biodiversity Areas (2016).





4.4 DESCRIPTION OF MAJOR BIRD HABITATS

The primary avifaunal habitats are described in tabular formats below with accompanying representative photographs. It must be noted that the habitats have been delineated (Figure 4-5) in accordance with the ecology of the prevailing avifaunal assemblages which may merge botanically divergent habitats and subsequently converted to sensitivity mapping. *In situ* habitat delineation can be viewed in the accompanying terrestrial ecology report while the designated avifaunal habitat sizes are shown as Table 4-1. The areas of the relevant habitats within the PA only are shown in Table 4-1. The sensitivity of these habitat types was evaluated according to "avifaunal value" which relates to species diversity, endemism and the presence of topographical features or primary habitat units with the intrinsic ability to sustain certain avifaunal assemblages (with specific reference to SCC), their food supply and breeding habits, with specific relation to solar energy infrastructure and activities. It is apparent throughout the PA that most of the habitats are capable of supporting a wide range of general avifaunal species and Red-Listed / SCC although some habitats are more generic in nature and therefore the presence/ absence of SCC is less easily predicted. Due to the high diversity and density of the below-mentioned SCC recorded during the survey, (including regionally and globally listed Endangered and Vulnerable birds), the PAOI as a whole is an area of avifaunal importance, and the impact assessment that follows prioritises avoidance mitigation and the monitoring of avifaunal SCC.

Name	SEI	area (m2)	proportion	percentage
Powerline buffer	High	735034.2	0.08124	8.124014
Aquatic features buffer	High	2077.563	0.00023	0.022962
Other	N/A	8251151	0.911964	91.19638
Koppies buffer	High	59410.64	0.006566	0.65664

Table 4-1: Avifaunal Habitats and Area with in the proposed De Rust SEF PA.





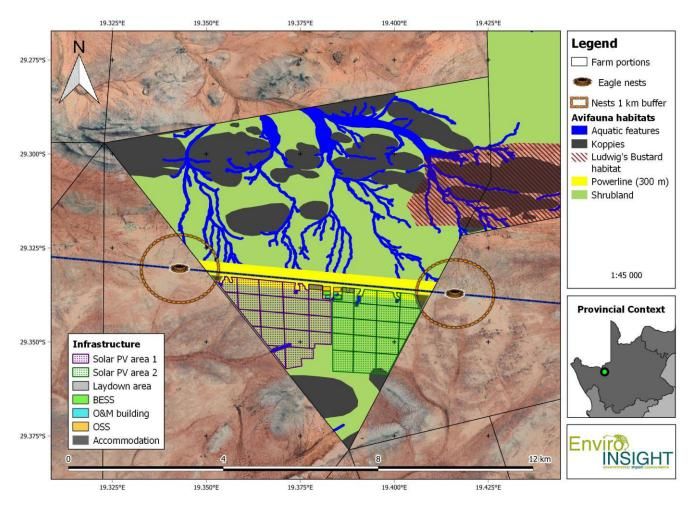


Figure 4-5: Avifaunal Habitats for the De Rust combined SEFs and PA





4.4.1 Aquatic Features

Photographs	Description
<section-header></section-header>	Classification: Ephemeral and endorheic drainage lines Hydrology: With avoidance, limited major hydrological impacts are expected from the development. Geomorphology: Channels varying in width and depth from large multi- channelled sandy gullies to shallow narrow channels with seasonally inundated pans with large surface areas (not within the direct PA). Vegetation: Vegetation varies depending on current levels of disturbance (especially biosphere effects around pans), channel width and depth, where larger deep-rooted trees line larger channels with lower shrub layers characterising smaller drainage line systems. Avifaunal Characteristics: Avifaunal assemblages differed depending on the classification of the pan and drainage line systems as well as the season. Most of the drainage line systems are seasonally ephemeral or dry while the pans inundate seasonally. Thus, most of the bird associations are linked to the prevailing vegetation and soil types within the delineated drainage line habitats or standing water. In summary, drainage lines with taller shrub and tree layers showed a much higher diversity of passerine species as well as sand- associates and ground-dwelling birds. SCC such as Ludwig's Bustard (<i>Neotis ludwigii</i>) can occur in varying but potentially great densities depending on the prevailing ecological conditions. The seasonal drainage lines and accompanying riparian shrubs act as linear dispersal corridors for terrestrial bird species. Much greater species
	diversity (as well as a unique composition) was observed in this habitat and therefore, these systems are classified to be of high avifaunal importance. The drainage lines, especially in association with ridges act as important flight corridors for bustards, passerines and raptors between foraging and roosting sites.



4.4.2 Sandy Grassland and Shrublands

Photographs	Description
	Classification: Shrubland Hydrology: No major hydrological impacts are expected from the development Geomorphology: Undulating semi-succulent karroid habitat with large extents of flat terrain. Vegetation: Vegetation varies depending on soil quality but is mostly comprised of karroid shrub interspersed with sandy grassy patches
	Avifaunal Characteristics: There is a localised high population density of small mammals/ ground birds such as rodents, springhares, hares and korhaans within the PAOI as well as the regional linkage to the drainage line habitats. The absence of these animals in high densities reduces the ecological importance of this habitat for avifauna. The shrubland habitats do not provide structural complexity allowing for a higher species diversity and often showed lower densities of avifauna due to the lack of specific prey species that are found within. However, the habitat vegetation provides suitable foraging habitat for the Ludwig's Bustard (<i>Neotis ludwigii</i>), Kori Bustard (<i>Ardeotis kori</i>) and Secretary bird (<i>Sagittarius serpentarius</i>) and thus maintains a medium sensitivity. The sandy grassland habitats show a reduced structural complexity and vegetation which provides for a more generic species diversity albeit often at high densities of individuals. The habitat for Red Lark (<i>Calendulauda burra</i>),
	Ludwig's Bustard (<i>Neotis ludwigi</i>), Kori Bustard (<i>Ardeotis kori</i>) and Secretary bird (<i>Sagittarius serpentarius</i>). Specifically, the habitat is characterised by a much-reduced rocky substrate and a higher prevalence of grassed red sand infusions which provides highly localized portions of optimal habitat for Red Larks.







4.4.3 Koppies and Ridges



Description

Classification: Koppies and Ridges

Hydrology: No major hydrological impacts are expected from the development although some ridges are associated with non-perennial watercourses and facultative wetlands.

Geomorphology: Undulating semi-succulent karroid habitat with large extents of connected and isolated ridges. The ridges are divided into quartz and dolerite based. **Vegetation:** Vegetation varies depending on soil quality but is mostly comprised of karroid shrub interspersed with grassy patches

Avifaunal Characteristics:

The localised high population densities of small mammals such as rodents, springhares and hares within the PAOI as well as the local linkage to the drainage line habitats, elevates the overall ecological importance of this habitat for avifauna. The rocky habitats provide structural complexity which often showed higher diversity and densities of avifauna due to the abundance of prey species that are found in this habitat. The habitat vegetation provides suitable foraging, roosting and breeding habitat for the Ludwig's Bustard (*Neotis Iudwigii*), Karoo Korhaan, Kori and Secretary bird (*Sagittarius serpentarius*).







4.4.4 Powerline Infrastructure

Photographs	Description
	Classification: Powerline Infrastructure Hydrology: No major hydrological impacts are expected from the development Geomorphology: The large powerline pylons have been placed on undulating vegetated habitat with large extents of flat terrain. Vegetation: Vegetation varies depending on soil quality but is mostly comprised of sandy grassland and karroid shrub. Avifaunal Characteristics: The Powerlines have proven to be important habitat for large raptors, especially Martial Eagle and White-backed Vultures, which nest frequently on the powerline pylon infrastructure and utilise the pylons to launch hunts from.





4.5 OBSERVED AND EXPECTED AVIFAUNA

4.5.1 Total species composition and abundance

The PA supports a medium to high diversity and abundance of avifauna, which is to be expected in an arid area with a high habitat diversity such as the Pofadder region. A total of 83 species were observed during the surveys, as shown in Appendix 1. This medium to high diversity is predominantly due to a number of factors including:

- High regional aridity which shows a high temporal variability (turnover) in species diversity between seasons;
- Diverse habitat types (with some highly sensitive habitat such as drainage lines and temporary pans within the PAOI);
- Climate change which is characterised by lower rainfall and increased temperatures but with stochastic high rainfall events (La Niña) as occurred during 2022;
- Powerline infrastructure bisecting the PA (raptor nesting habitat).

It must be noted that stochastic high rainfall events caused by the La Niña weather phenomenon (especially after the prolonged drought periods) and other atypical prevailing influences (persistent mild weather) may have influenced the local avifaunal assemblage densities which were often recorded as being very high.

4.5.2 **Priority species**

Table 4-2. A total of 19 priority species are expected to occur on and surrounding the PA, of which sixteen (16) were recorded during the surveys. It is clear from

Table 4-2 that numerous priority avifauna species occur within the PAOI and can be expected to interact with the proposed development. It is vital to consider the context within which these species were observed in the current study, as congregatory behaviour, nesting behaviour and foraging behaviour may differ from that at the adjacent existing REF facilities. Indeed, Van Rooyen (2020) suggests that displacement effects of a REF can be more significant than direct fatality for certain species, especially for habitat specific species such as Red Lark and Ludwig's Bustard. Consequently, all applicable data of priority species observed across monitoring seasons allowed for careful evaluation of potential impacts and application of suitable mitigation measures to reduce these impacts where possible. According to the literature, 14 IUCN threatened, and near-threatened species are known to occur in the region with nine species highly likely and six species confirmed during the completed surveys (

Table 4-2), representing a very high success rate given a single year study period. Of the expected species and according to Taylor *et al.* (2015), two of the species are Endangered, four of the species are Vulnerable and three are Near-Threatened. All relevant SCC are described in brief (Table 4-3). Three selected relevant species that are possibly susceptible to the proposed development were discussed below in greater detail, which include specific (Guideline-based) recommendations for monitoring and mitigation. Photographic evidence of SCC and Priority Species observed during the current study is provided in Figure 4-5, Figure 4-6, Figure 4-7, Figure 4-8 and Figure 4-9.

Table 4-2: Priority avifauna species list for the Project Area of Influence.





Common name	Scientific name	Global Status	Regional Status	South African Endemic	Current pre- construction monitoring
Bustard, Ludwig's	Neotis ludwigii	EN	EN		Х
Buzzard, Jackal	Buteo rufofuscus	LC	LC	Х	x
Courser, Burchell's	Cursorius rufus	LC	VU	Х	Х
Courser, Double- banded	Rhinoptilus africanus	LC	NT		Х
Eagle, Booted	Aquila pennatus	LC	LC		Х
Eagle, Martial	Polemaetus bellicosus	EN	EN		Х
Eagle, Verreaux's	Aquila verreauxii	LC	VU		
Eagle-owl, Spotted	Bubo africanus	LC	LC		X
Falcon, Lanner	Falco biarmicus	LC	VU		Х
Goshawk, Southern Pale Chanting	Melierax canorus	LC	LC	Х	Х
Kestrel, Greater	Falco rupicoloides	LC	LC		X
Kite, Black- winged	Elanus caeruleus	LC	LC		Х
Korhaan, Karoo	Eupodotis vigorsii	LC	NT	Х	Х
Korhaan, Southern Black	Afrotis afa	VU	VU		Х





Korhaan, Northern Black	Afrotis afraoides	LC	LC		Х
Lark, Red	Calendulauda burra	VU	VU		Х
Lark, Sclater's	Spizocorys sclateri	NT	NT		
Secretarybird	Sagittarius serpentarius	EN	VU		
Snake- Eagle, Black-chested	Circaetus pectoralis	LC	LC		Х
Vulture, White-backed	Gyps africanus	CR	CR		Х
23				4	17







Figure 4-6: White-backed Vulture observed roosting directly within the proposed De Rust SEF PAOI.







Figure 4-7: Martial Eagle observed within the proposed De Rust SEF PAOI.



Figure 4-8: Double-banded Courser observed within the proposed De Rust SEF PAOI.







Figure 4-9: Karoo Korhaan observed within the proposed De Rust SEF PA.



Figure 4-10: Jackal Buzzard observed within the proposed De Rust SEF PAOI.







Figure 4-11: Booted Eagle observed within the proposed De Rust SEF PAOI.





Table 4-3: Summary of avifauna species of conservation concern of known distribution (SABAP2, 2021), previously recorded in or adjacent to the Project Area.

Species	Global Conservation Status ⁷	National Conservation Status ⁸	Preferred Habitat	Potential likelihood of occurrence on study area and potential risk from the proposed De Rust SEF
Spizocorys sclateri (Sclater's lark)	Near Threatened	Near Threatened	Dry shrubland, karroid drainage lines and karoo shrubveld	Moderately Likely : High densities throughout the region but uncommon in the PAoi. The species is likely to be a breeding resident within or adjacent to the PA. A localised low flying passerine, it is not highly susceptible to SEF development activities but is threatened by habitat loss.
Calendulauda burra (Red Lark)	Vulnerable	Vulnerable	Red dune open shrubland/ grassy duneveld	Confirmed : Low densities throughout the region but locally common in the PA The species is a breeding resident within or adjacent to the PA. A localised low flying passerine, it is susceptible to SEF development activities due to its high display flights but is more threatened by habitat loss and climate change.
Aquila verreauxii (Verreaux's' Eagle)	-	Vulnerable	Mountainous areas or areas with prominent outcrops with a high prey density (e.g. hyrax).	Regionally confirmed, absent from PA : Frequent foraging resident throughout the PAOI but far less frequent within the PAs due to the large distances to the preferred mountainous habitats and a general lack of localised abundant prey. However, localised areas exhibiting high abundance of hyraxes and rock rabbits, such as the Koppies and Ridges habitat in the PA, should be considered as potential foraging habitat for this species. The species is susceptible to poisoning events and SEF facilities, with a low risk from the proposed activities, if avoidance mitigation is applied to the Koppies and Ridges habitat where this species may occasionally forage.
Polemaetus bellicosus (Martial Eagle)	Endangered	Endangered	Open bushveld, desert savannah and karoo with adequate roosting and foraging potential.	Confirmed: A breeding resident adjacent to the PA and regular foraging visitor dependent on adequate food supply and roosts. No breeding pair nesting within the proposed SEF PA was recorded, but frequent sightings in terms of foraging activity on the PA, with breeding taking place within the PAOI. At the end of the survey period, one of the resident eagles was killed and a new pair of young eagles have moved into the greater PAOI and may colonise areas in association with the

7 IUCN 2022 8 Taylor et al. 2015





Species	Global Conservation Status ⁷	National Conservation Status ⁸	Preferred Habitat	Potential likelihood of occurrence on study area and potential risk from the proposed De Rust SEF
				adjacent powerline infrastructure. Typically, the species is at a Moderate to High risk from SEF developments.
Falco biarmicus (Lanner Falcon)	-	Vulnerable	Varied, but prefers to breed in mountainous areas.	Confirmed: A fairly common foraging and breeding resident recorded in the current study and expected periodically to breed in the PA. Not highly vulnerable to the proposed SEF activities.
Neotis ludwigii (Ludwig's Bustard)	Endangered	Endangered	Primary upland grassland, desert savannah and karoo with foraging and roosting particularly on rocky/ hilly terrain.	Confirmed: High densities throughout the PA. The species is likely to be a breeding resident within or adjacent to the PA. A large bodied species, it is highly susceptible to indirect SEF development activities as shown by collision fatalities with the existing powerlines in the region.
Sagittarius serpentarius (Secretarybird)	Endangered	Vulnerable	Prefers open grassland or lightly wooded habitat although forages extensively in open karroid savannah.	Moderate to Highly Likely: Irregular low-density resident which is most likely at lower risk from the proposed development activities given its ground foraging habitats. Very limited nesting opportunities in the PA further reduces potential risk to this species from the proposed SEF.
<i>Eupodotis vigorsii</i> (Karoo Korhaan)	Near threatened	Near threatened	Karroid habitats, large saline pans and shallow impoundments.	Confirmed: Common resident occurring near areas with drainage lines (including ephemeral) and open areas. Individually susceptible to SEF development activities but as a species is considered at low risk.
Gyps africanus (White-backed Vulture)	Critically Endangered	Critically Endangered	Widespread species prefers open arid savanna or lightly wooded habitat although forages extensively in open karroid savannah. Roosts collectively in locations with tall trees and on powerline infrastructure.	Confirmed: Species observed roosting on the existing distribution line directly adjacent to the PA. The extent and frequency of the incursions are currently unknown with a need for further monitoring required.
Falco naumanni	Near Threatened	Least Concern	Widespread species prefers open grassland	Confirmed: Regular migrant of fluctuating seasonal density which is most likely at lower risk from the proposed





Species	Global Conservation Status ⁷	National Conservation Status ⁸	Preferred Habitat	Potential likelihood of occurrence on study area and potential risk from the proposed De Rust SEF
(Lesser Kestrel)			or lightly wooded habitat although forages extensively in open karroid savannah. Roosts collectively in locations with tall trees.	development activities due to most pressures occurring within breeding grounds and migration routes, which are absent from the PA.

4.5.3 Nest Survey

Nest sites were searched for during the surveys on all suitable sites which included windmills, trees, pylons, bridges and masts, representing the most potential roost and nesting sites for raptors. Water bodies and drainage lines showed potential for roost and nesting sites for multiple species, but the high degree of seasonality in the area may not guarantee successful breeding every year. During the survey and above average rainfall conditions was representative of optimal breeding habitat for water associated species. Highly significant breeding habitat was recorded during the survey and Ludwig's Bustard is considered a resident and likely to be breeding (mating) on site. This has been confirmed by the local resident who state that in optimal seasons, Ludwig's Bustard temporarily colonise and breed within the PAOI/ PA in numbers up to 130 individuals. Power line pylons were examined for raptor nesting sites to be discussed for Martial Eagles below. However, it is vital to understand that the abandoned large raptor (Martial Eagle) nests driving the site sensitivity analysis still hold significance given the potential for recolonisation as well the use of the nests by other priority species such as Lanner Falcons Figure 4-12 and Figure 4-13.








Figure 4-12: Breeding Lanner Falcon utilising the abandoned Martial Eagle Nest observed adjacent to the proposed De Rust SEF PAOI.







Figure 4-13: Fledged Lanner Falcon chicks utilising the abandoned Martial Eagle Nest observed adjacent to the proposed De Rust SEF PA.





4.6 PRECONSTRUCTION MONITORING MAIN RESULTS

4.6.1 Walked and Driven Transect Counts

During the walked transects, the total number of individual birds (per species) were recorded regardless of their priority status. Notable Priority Species recorded during walked transects included Martial Eagle, Ludwig's Bustards that were often flushed from foraging positions as well as Namaqua Sandgrouse, Double-banded Coursers, Lesser Kestrel, Northern Black Korhaans and Karoo Korhaans. The main focus of drive transects were the recording of large birds and raptors. Ludwig's Bustards, large to medium-sized raptors, korhaans and Red Lark were the most frequently recorded priority species. On some sample days, the observers returned at night and nocturnal priority species were recorded (such as owls, coursers and thick knees). In addition, avifauna data was collected concurrently by specialists during bat surveys.

For walked transects, a total of 590 individual bird contacts were recorded of which nine contacts and three species are classified as priority. For driven transects, a total of 554 individual bird contacts were recorded of which 15 contacts and 6 species are classified as priority. The summary data for priority species observations made from these transects as well as the calculated Index of Kilometric Abundance (IKA = birds/km) ware provided in Table 4-4. Detailed data for priority species observations made from these transects are provided in Table 4-5.

The combined priority and non-priority (1170 contacts over 41.1 km) IKA is 28.5 birds/km which is a moderate risk value. and represents the sparse, ecologically sub optimal habitat of the PAOI which can be affected through seasonal ecological changes caused by events such as drought or high rainfall events.

		Individuals	s Observed	Inde	Index of Kilometric Abundance (IKA)								
Common Name	Scientific Name	Drive 26.9 km	Walk 14.1 km	Drive	Walk	Drive & Walk Combined (41.1 km)							
Burchell's Courser	Cursorius rufus	2		0.074	0.000	0.002							
Double-banded Courser	Rhinoptilus africanus		1	0.000	0.071	0.002							
Greater Kestrel	Falco rupicoloides	3		0.111	0.000	0.003							
Karoo Korhaan	Eupodotis vigorsii	4	12	0.148	0.851	0.024							
Ludwig's Bustard	Neotis Iudwigii	2	3	0.074	0.213	0.007							
Northern Black Korhaan	Afrotis afraoides	3	7	0.111	0.497	0.015							
Pale Chanting Goshawk	Melierax canorus	1	1	0.037	0.071	0.003							
Red Lark	Calendulauda burra		1	0.000	0.071	0.002							
Total		15	25	0.556	1.774	0.057							

Table 4-4: Priority species observation summary data and kilometric abundances for the Walk and Driven transects performed over four seasons.

4.6.2 Vantage Points

Although not pertinent to minimum requirements for SEFs, the Vantage Point data collection provided the richest avifaunal observations with 5959 total contacts of which 149 were priority species (10 species in total). As the method was utilised, it is





deemed pertinent to discuss the results in conjunction with the proposed SEF and its potential impacts on the local avifaunal assemblages. A total of 189 hours of bird flight observation were completed at the seven Vantage Points in the PA during the year. Ten (10) priority species were recorded during VP watches in the REF (Table 4-5). Non-priority species observations per VP are provided in Appendix 3. In order to gain some understandings of which species are likely to be most at risk of collision, the collisions risk ratings are discussed below.

4.6.3 Focal Sites

The pan, drainage line and sandy grassland systems scattered throughout much of the PA contained a relatively high density (and higher diversity) of passerines, Ludwig's Bustards and Red Larks. All pylon infrastructure warranted special attention regarding foraging and breeding of priority species. Due to the fact that focal sites yielded data related to SCC, they are discussed specifically under Species Specific Risk Analysis and Recommendations.

4.6.4 Combined Species Summary

The following combined species summary utilises data from the combined SEF and WEF surveys which as mentioned, is necessary for the accurate description of the PAOI and the fact that the data was collected concurrently. Using the prescribed methodology, Ludwig's Bustards were recorded on 15 occasions with a total of 33 random. In total, they were recorded on 48 occasions (55 individuals). However, these data do not include the 32 Ludwig's Bustards killed on the Houmed distribution line which arguably translates to a total of 80 contacts with 87 individuals recorded. Due to its relative abundance and Endangered extinction risk status, the Ludwig's Bustard is a priority species of concern since it may be prone to collision at certain times (e.g., when commuting between roosting and feeding sites, following rainfall events, invertebrate outbreaks (locusts) or commuting after farming activities (such as provision of fodder) which increase food availability). For the majority of observations, Ludwig's Bustards were mostly observed close to drainage lines, adjacent to roadsides, and in adjacent livestock camps. On multiple occasions, the observers' presence flushed some birds (presumably breeding pairs). Flights were most often generally very low (less than 50 m height) and short distanced although on numerous occasions, individuals would take flight and leave the vicinity (+/- 2 km).

Red Larks were recorded 6 times (7 specimens although this is not an absolute count) of which only two display flights at 20 m height were recorded. The species is discussed in further detail below, but the presence of this species is considered to be of a low significance (SEF specific) of concern with the implications to be discussed within the Impact Analysis below.

Martial Eagles were observed on nine occasions during the survey period with a further two times during supplementary data collection, totalling 11 observations. A maximum of four individuals were observed with one having perished. Observations were recorded at or above 50 metres, especially given the existing nests and propensity of the local eagles to roost on pylons. Given the absence of an active nest within the PA, this species is considered to be a low density (foraging flights only) and the species is of lesser concern than for other developments in close proximity to an active nest. In the PAOI, it is a resident (moderate risk for SEFs specifically when considering associated infrastructure such as powerlines).





Table 4-5: Per season priority species recorded during Walked Transects (WT), Vantage Points (VP) and Drive Transects (DT).

	Drive Transects								Vantage Points									Walk T	ransects							
Season	Common Name	DT1	DT2	DT3	DT4	DT5	DT6	DT7	CDT	VP1	VP2	VP3	VP4	VP5	VP6	CVP	WT1	WT2	WT3	WT4	WT5	WT6	WT7	CWT	Random	Total
	Burchell's Courser																								7	7
	Double-banded Courser												1													1
	Greater Kestrel		1	1	1									2	1											6
	Jackal Buzzard																								1	1
	Karoo Korhaan			3							1	1	3			4						1			28	41
	Lanner Falcon																								3	3
Autumn	Ludwig's Bustard			2						2							3								20	27
	Martial Eagle																								3	3
	Northern Black Korhaan									3		2	6			2		2								15
	Pale Chanting Goshawk															1	1								2	4
	Peregrine Falcon																								1	1
	Red Lark												3											1		4
	Spotted Eagle-Owl																								2	2
	Autumn		1	6	1					5	1	3	13	2	1	7	4	2				1		1	67	115
	Double-banded Courser									1																1
	Greater Kestrel										1				1											2
	Karoo Korhaan									7		1	8	2	10	4	2			1				2	16	53
	Lanner Falcon																								3	3
Winter	Ludwig's Bustard																								13	13
	Martial Eagle													2												2
	Northern Black Korhaan	1		1						2			10			3	1	2								20
	Pale Chanting Goshawk															4									1	5
	Red Lark												2												1	3
	Winter	1		1						10	1	1	20	4	11	11	3	2		1				2	34	102
	Double-banded Courser											2			1		1									4
Spring	Greater Kestrel																								2	2
	Karoo Korhaan		1							2	4	8			1	2		3		1			1		18	41
	Lanner Falcon																								1	1
Env	virð) INSIGHT							56	6			env	ironr	nen	tal ir	npact	asse	ssm	ents							



	Martial Eagle						1															1
	Northern Black Korhaan								1												1	2
	Pale Chanting Goshawk																				2	2
	Spotted Eagle-Owl																				1	1
	Spring		1				3	4	11			2	2	1	3	1			1		25	54
	Black-chested Snake Eagle								1													1
	Burchell's Courser				2				1												8	11
	Double-banded Courser											1										1
	Karoo Korhaan						2		2	2		2	2				1				12	23
Summer	Ludwig's Bustard						5			2		1									7	15
	Martial Eagle																				3	3
	Northern Black Korhaan	1					1			7	3		1		1					1		15
	Pale Chanting Goshawk			1					1			1									2	5
	Red Lark									2												2
	Spotted Eagle-Owl																				2	2
	Summer	1		1	2		8		5	13	3	5	3		1		1			1	34	78
Total		2	2	8	3		26	6	20	46	9	19	23	8	8	2	1	1	1	4	160	349





4.7 AVIFAUNA SENSITIVITY

4.7.1 General

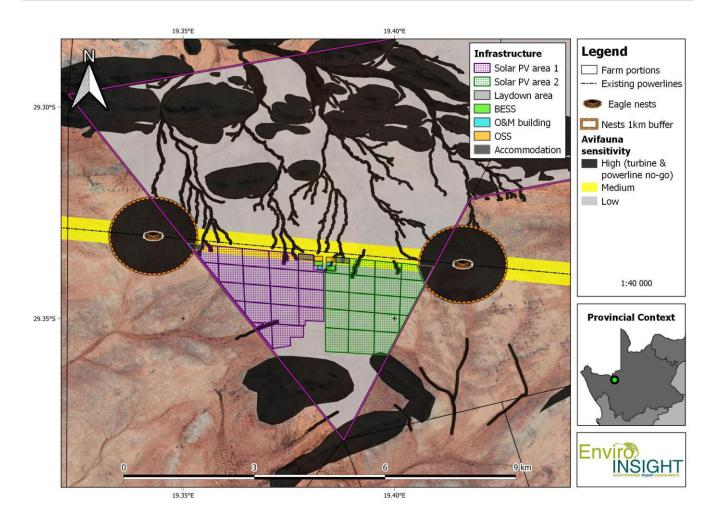
Delineated habitats and other important features for avifauna (e.g., eagle nests and powerline infrastructure) were evaluated in relation to the risk to priority species occurring in these habitats/features from the placement of SEF infrastructure (Figure 4-14). There is an important presence of a number (mainly seven) SCC and seventeen priority species in the PA (examples including Martial Eagle, Lanner Falcon, Ludwig's Bustard, Red Lark, Karoo Korhaan, Double-banded Courser and Burchell's Courser), recorded regularly and occurring relatively widespread through the proposed SEF area. In addition, there are several raptors utilising the PAOI, some of them priority species and/or of conservation concern, such as the Greater Kestrel, White-backed Vulture (frequency and extent unknown), Martial Eagle, Lanner Falcon, Pale-chanting Goshawk and Black-winged Kite.

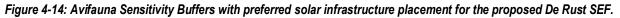
The placement of infrastructure on rocky ridges, in drainage lines and in patches of natural vegetation, which are vital to maintaining populations of habitat obligate sensitive species (such as Red Lark), would result in a high probability of displacement for such SCC. Consequently, avoidance mitigation is required for such habitats when siting panels. A 50 m buffer was applied around these habitat features and must be considered NO-GO where no panels and associated infrastructure may be located. A 200 m buffer was also applied around seasonally inundated watercourses in the PAOI, as these features function as flyways and attract birds under certain conditions and could be the only locations were certain sensitive species such as ducks, herons, storks and water birds are likely to occur. Buffered high sensitivity areas must be avoided by the developer where no panels and associated infrastructure may be located (Figure 4-14).

Several of the proposed panel positions and associated infrastructure coincide with areas currently demarcated as Medium sensitive features and consequently were subjected to the mitigation hierarchy. The layout was carefully re-evaluated in order to firstly avoid and secondly minimise negative interaction between SEF infrastructure and priority species such as Red Lark and Ludwig's Bustard. Finally, the presence of the Houmed Distribution line is a highly significant attractant for SCC and other priority species, with particular concern for the Martial Eagles which have been present and breeding within the PAOI for at least 30 years. The presence of this species warrants detailed discussion below.









4.7.2 Martial Eagle Nest Sites

IGHT

Utilising the interpretations stipulated above and in the <u>absence</u> of any mitigation measures, a preliminary buffer of 1 km is recommended as an exclusion area around the two known Martial Eagle nests, which were confirmed to be present after the completion of the 12-month pre-construction monitoring (Figure 4-14). There is currently no species-specific guideline for the Martial Eagle, and buffer areas around nest sites remains a scientifically contentious topic of discussion in the industry without rigorous scientific studies providing necessary guidance (for example, Murgatroyd *et al.*, 2021). The only published recommended buffer to implement around eagle nests in South Africa is for the Verreauxs' Eagle (Ralston-Paton, 2017), which dictates that a precautionary buffer of 3 km is recommended and may be reduced or increased based on the results of rigorous avifaunal surveys, but nest buffers should never be less than 1.5 km. A buffer of 3 km is deemed inadequate for Martial Eagles within between 1 km (unmitigated) being recommended.

A recent paper from Murgatroyd *et al.* (2021) indicated that by using predictive models to account for habitat use instead of simple buffers around a nest, a greater area of land can be made available for renewable energy development without increased



fatality risk to raptors. Accordingly, this tool can be used to provide robust guidance on solar panel infrastructure placement in a way which minimises the conflict between raptor species and the development of SEFs in South Africa as well as provide the basis for rigorous monitoring programs to be applied. It must be noted that the study species for this research was Verreaux's Eagle which was tracked at only four locations (not including the current habitat or region), and accordingly the interpretation of the results needs to be considered as species- and site-specific, even though the same principle can be extrapolated to other raptor species in various regions. The study recommended that nest buffers should never be <3.7 km radius, but also indicated that additional site-specific specialist input or mitigation methods might allow a limited amount of development for high-risk developments. Based on the data collected during the pre-construction monitoring (see above), the Martial Eagles (including the newly arrived pair) within the PAOI appeared to be foraging regularly over the proposed SEF development area (seen a total of 6 times, 3 times of which were of pairs). Breeding has been recorded within the PAOI a number of km to the west on the same Houmed powerline but will not influence the current SEF. At the conclusion of the survey and with data acquired from supplementary surveying in January, one of the nesting resident Martial Eagles has subsequently perished. In addition, and during this period, two Martial Eagles have (possibly) colonised the area, frequently roosting on the power line pylon infrastructure and foraging as far as VP 1. Although this will not affect solar panel infrastructure layout, the Cumulative Impact Assessment is significantly affected and there exists an ecological risk that this pair, or new pairs of eagles may come to occupy the territorial vacuum left as a result of the eagle fatality to the west, given the loss of territorial exclusion between the individuals.

Thus, the current survey, in accordance with the accepted methods shows widespread use of the proposed development footprint area by three different Martial Eagles. Although the specialists agree that sporadic monitoring information, as has been collected to date, is not a definitive substitute for robust telemetry-based home range data, a number of robust assumptions can be made.

- 1. The colonisation status of the new eagle pair is currently unknown;
- It is highly likely given the prey base and habitat suitability that Martial Eagles will continue to forage within the PAOI and likely replace the current territorial vacuum and indeed, any future territorial vacuums caused by fatalities/ mortality (Natural) and displacement;
- 3. A near-certain predicted outcome of the death of the individual is that a new pair will likely forage within the previous pair's defended territory. In addition, other eagles may (or may not) occupy existing nests or build a new nest within the Houmed Distribution line pylons;
- 4. The prescribed sensitive habitat buffering (Figure 4-14 and Figure 4-15Figure 4-14), are considered sufficient mitigation to prevent collision fatalities with panels and SEF infrastructure;
- 5. The loss of one of the eagles has increased the overall cumulative impact significance and stronger mitigation measures within the PAOI will be required.

As a general rule, all nesting raptors should be protected within the study area. Seen frequently, Lanner Falcon is most likely classified as a breeding resident within the PA and a regular coloniser of Martial Eagle nests. Local populations of llarge to medium raptors are under constant pressure from development due to modifications and alterations of their preferred foraging habitat and dispersal networks. It must be stated that although Martial Eagle rely on more ecologically "generic" habitats and are not bound by the ridge systems that define the presence and foraging of Verreaux's Eagle, the presence of the Houmed





distribution line as an attractant severely alters the current ecology due to its function as a nesting substrate, vantage point for hunting and infrastructure for roosting. Overall, the impacts of the development of Martial Eagle will be less severe than for WEFs, especially because nests were not located within the project area of influence.

Nest Specific Mitigations

Utilising the interpretations stipulated above and in the <u>absence</u> of any mitigation measures, a preliminary buffer of 1 km (Figure 4-15) is recommended as an exclusion zone of ALL project activities.

4.7.3 White-backed Vultures

White-backed Vultures are less predictable in their ecology and habits due to the fact that they are a low-density species although very widespread and with very generalist habitat requirements. The arrival of multiple individuals within the project footprint may represent the establishment of long-term residents. The primary impacts of a SEF relate to loss of foraging habitat and potential collision with new powerline infrastructure which requires detailed discussion.

The overall findings data reveal several risks in regard to the current study. Increased regional stress to obtain food as well as prevailing climate change will almost certainly modify the vultures' behaviour within the national population which may explain the distributional expansion into the De Rust area. Like with larger species such as Verreaux's Eagles, breeding adults become less successful in their reproductive success leading to increased post-hatchling mortalities (Anon 2012) and population stress. This is especially relevant in regard to the loss of habitat for the cumulative effects due to much reduced available prey as well as the increased disturbance levels. In regards to WEFs, proposed future development can likely threaten the long-term viability of vulture populations due to the risk of collisions. However, the effect on populations by SEFs is less certain.





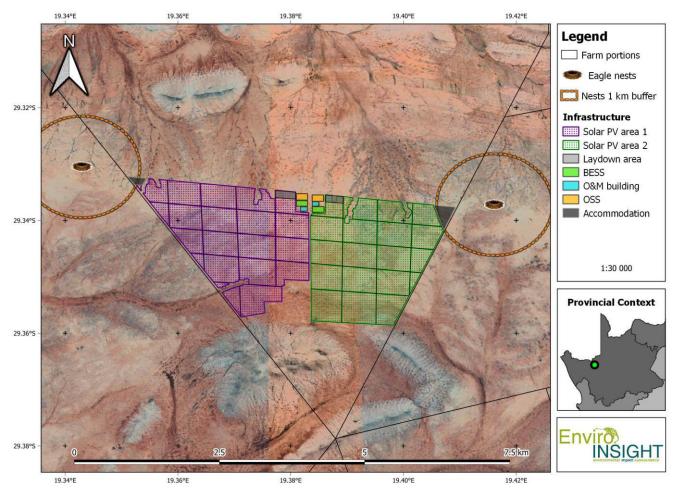


Figure 4-15: Martial Eagle Nest Buffers





4.8 SITE ECOLOGICAL IMPORTANCE (SEI)

As described in the species protocol guidelines (SANBI 2020), Site Ecological Importance (SEI) is a "standardised metric for identifying site-based ecological importance for species, in relation to a proposed project with a specific footprint and suite of anticipated activities". SEI allows for rapid spatial inspection and evaluation of impacts of a proposed development within the context of on-site habitats and SCC, and also facilitates integration of inputs from different specialist studies. SEI depends on the careful spatial delineation of habitat types and an understanding of their utilisation by SCC. The evaluation of SEI is presented in Table 4-6 with the guidelines for interpreting SEI shown in Figure 4-16

The final expression of the SEI delineation for the PA is shown in Figure 4-17.

Three habitats with High SEI are present in the PA where avoidance mitigation is recommended. Minimisation and restoration mitigation will be required for the Medium SEI habitats.

Habitat	Conservation Importance (CI)	Functional Integrity (FI)	Receptor Resilience (RR)	Site Ecological Importance (SEI)	SEF Site Sensitivity
Koppies and Ridges	High – Multiple confirmed or highly likely populations of SCC and where SCC of IUCN Vulnerable or Endangered are relatively dependent on the habitat for foraging and breeding (e.g. breeding leks for Ludwig's bustard).	High – Cumulatively lower area for any conservation status of SCC and as a foraging and breeding habitat, the ecosystem type is crucial with currently only minimal current negative ecological impacts.	Medium – Associated vegetation will recover slowly (~ more than 10 years) to restore > 75% of the original species composition and functionality. Alteration to the physical rock structure cannot recover.	HIGH (Bl = High)	HIGH (No Go)
Pans and Drainage Lines	High – Multiple confirmed or highly likely populations of SCC and where SCC of IUCN Near Threatened, Vulnerable or Endangered are relatively dependent on the habitat for migration. foraging and possibly breeding (Ludwig's Bustard Leks especially in association with Ridge Habitat).	High – Cumulatively medium (>100 ha) intact area for any conservation status of SCC. Currently only minimal negative ecological impacts.	Medium – Will recover slowly (~ more than 10 years) to restore > 75% of the original species composition and functionality.	HIGH (Bl = High)	HIGH (No Go)







Habitat	Conservation Importance (CI)	Functional Integrity (FI)	Receptor Resilience (RR)	Site Ecological Importance (SEI)	SEF Site Sensitivity
Open Shrublands and Sandy Grassland	Medium – Confirmed or highly likely populations of SCC and where SCC of IUCN Near Threatened, Vulnerable or Endangered are relatively dependent on the habitat for migration. foraging and possibly breeding. Habitat specific to Red Lark (IUCN VU).	Medium – Connected and classified as natural although not unmodified with relatively moderate level of current negative ecological impacts.	Medium – Will recover relatively rapidly, especially with "resting" and some minor ecological rehabilitation (~ more than 5 years) to restore > 75% of the original species composition and functionality.	MEDIUM (BI = Medium)	MEDIUM
Powerline Infrastructure (300 metre corridor either side)	High – Multiple confirmed or highly likely populations of SCC and where SCC of IUCN Near Threatened, Vulnerable or Endangered are relatively dependent on the habitat for breeding.	High – The linear transect traverses multiple habitat types and assuming a "corridor" or 100 metres either side of the powerlines, can be considered of high functional integrity as a breeding site for raptors. Although the pylon structure itself is considered to be artificial, the breeding habitat is highly functional.	Medium – Does not apply to the actual powerline infrastructure. Assuming a neutral evaluation.	HIGH (BI = High)	MEDIUM

Site ecological importance	Interpretation in relation to proposed development activities
Very high	Avoidance mitigation – no destructive development activities should be considered. Offset mitigation not accept- able/not possible (i.e. last remaining populations of species, last remaining good condition patches of ecosystems/ unique species assemblages). Destructive impacts for species/ecosystems where persistence target remains.
High	Avoidance mitigation wherever possible. Minimisation mitigation – changes to project infrastructure design to limit the amount of habitat impacted; limited development activities of low impact acceptable. Offset mitigation may be required for high impact activities.
Medium	Minimisation and restoration mitigation – development activities of medium impact acceptable followed by appropriate restoration activities.
Low	Minimisation and restoration mitigation – development activities of medium to high impact acceptable followed by appropriate restoration activities.
Very low	Minimisation mitigation – development activities of medium to high impact acceptable and restoration activities may not be required.

Figure 4-16: Guidelines for interpreting SEI in the context of the proposed development activities, reproduced from SANBI (2020).





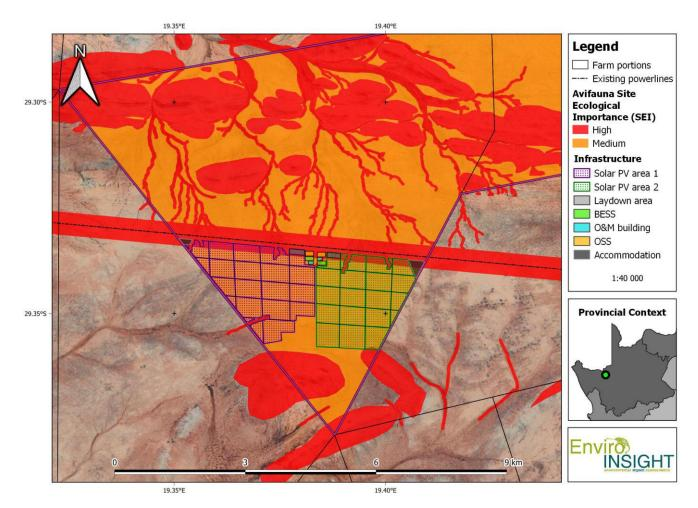


Figure 4-17: The De Rust Combined Project Area Site Ecological Importance (SEI).

4.8.1 SEI Discussion

Avifaunal importance relates to species diversity, endemism and the presence of topographical features or primary habitat units with the intrinsic ability to sustain avifaunal assemblages, their food supply as well as the density and diversity of SCC. Throughout the PA, much of the habitat is generic in their ability to support a high diversity of general avifaunal species, Red-Listed species and SCC. However, unique geographical or topographical features exist in significant proportions which would cause the areas targeted for development to be classified as a "No Go" development in regard to avifauna. Due to the high diversity of the above mentioned, Red-Listed species recorded during the survey, (including regionally and globally listed Endangered and Vulnerable birds), the region as a whole is considered to be an area of high avifaunal importance and activities should be managed in a holistic manner, prioritising mitigation and monitoring of avifauna SCC.

4.8.2 High SEI

Habitats with high avifauna sensitivities include the seasonal drainage lines and water sources:





- The seasonal drainage lines and accompanying vegetation are linear dispersal corridors for terrestrial and wetland
 associated bird species. A significantly high species diversity (as well as a unique composition) was observed in this
 habitat and therefore, these systems are assigned high avifaunal importance. The drainage lines act as important flight
 corridors for passerines and raptors between foraging and roosting sites. Ludwig's Bustard utilise the habitat on the
 upslopes of drainage lines for foraging and lekking (breeding).
- The surface water habitats (artificial dams) are vital in the landscape, primarily due to the very arid conditions prevailing within the region. Avifaunal species depend on an interconnected system of water features (artificial or otherwise) and, based on seasonality and prevailing climatic conditions, it is anticipated that these systems experience a frequent turnover of species over time (seasonally and long term). They often provide essential breeding habitat, foraging habitat and water resources for avifaunal species including large, bodied SCC such as korhaans and bustards.
- The rocky ridges, specifically the steeper koppies, act as prominent landmarks and foraging habitat for diurnal birds of prey. It also provides potential hunting habitat for all SCC eagles (especially Martial) which hunt prey common in these habitats.
- The powerline corridor due to the plethora of SCC persisting and depending on the habitat and buffer within the PAOI.

4.8.3 Medium SEI

Areas with medium avifaunal sensitivities include the Open Scrub Habitat and Sandy Grasslands:

- The open karoo habitats and Sandy grassland areas provide suitable foraging habitat for, Ludwig's Bustard and Red Larks but are very common in the landscape and are not a specific attractant for most SCC.
- The habitats are fairly resilient despite current disturbance and recovery is likely with adequate management and avoidance.





5 POTENTIAL IMPACTS

5.1 BACKGROUND TO ANTICIPATED IMPACTS

The effects of a SEF on birds are highly variable and depend on a wide range of factors including the design and specification of the development, the topography of the surrounding land, the habitats affected and the number and density of bird species present.

Typical potential impacts include (but are not necessarily limited to):

- Habitat loss (including foraging and breeding) and fragmentation due to displacement (avoidance of disturbance) (Table 5-1);
- Flush related collision fatality with fencing or other infrastructure (such as anchor cables) (Table 5-2);
- Disturbance of flight/migratory pathways (Table 5-3);
- Disturbance due to lights, noise, machinery movements and maintenance operations (Table 5-4); and
- Attraction of birds to the SEF.

Table 5-1: Habitat loss and fragmentation impacts.

Impact: Habitat loss and fragmentation

Access roads and solar panel infrastructure construction will necessitate the removal of foraging and roosting habitat, destruction or disturbance of bird breeding habitats, bird roosts and potentially sensitive avifaunal habitats such as migratory routes. The act of clearing vegetation will occur during the construction phase but the effects of habitat loss and fragmentation will persist for the lifespan of the facility.

Issue	Nature of impact	Extent	No-Go Areas
Habitat destruction due to construction of infrastructure.	Negative, especially species utilising watercourses for foraging and breeding, as well as migratory pathways.	Local	Koppies and Ridges, Pans and Drainage Lines

Description of expected significance of impact:

The relatively small operational footprint of the development may reduce the overall expected significance of the impact although the impact can potentially be high and long-lasting. However, if no-go areas are avoided and the necessary buffers against infrastructure applied, the impact should be medium to low. As far as possible all required roads must utilise and upgrade existing farm roads to avoid further destruction of habitat.

Gaps in knowledge and recommendations for further study

Areas that might be important for avifaunal activity, especially migratory pathways may change over time in response to infrastructure establishment and subsequent monitoring.





Table 5-2: Flush-related collision fatality with fences and other infrastructure.

Impact: Flight and flush related fatalities due to collision with fences and other infrastructure

This impact will occur during the construction and operational phase due to avifauna collision with fences or other infrastructure due to vehicles flushing birds. This will be especially relevant during times of migration or when there is an insect abundance (e.g. after heavy rains) when there is a higher abundance of avifauna in the area. Collision and electrocution with above-ground power transmission lines is seen as high risk. In some cases, collision can be associated with polarised light pollution and waterbird species mistaking large PV panels areas as wetlands or other waterbodies, a case known as the "lake effect" (as per Jenkins *et al.* 2017). The mitigation of these impacts will be addressed in the final EIA report with operational phase monitoring to be designed in the EMPr.

Issue	Nature of impact	Extent	No-Go Areas
Fatalities suffered due to collision with fence and other infrastructure.	Negative and especially relevant for large-bodied birds.	Local, but can be more extensive for species that migrate through the region and especially larger species based on the ground (bustards and korhaans).	Does not apply. Design-related mitigation measures.

Description of expected significance of impact:

The impact can potentially be highly significant and will persist during the life of project, but if design-mitigation is applied the significance can be minimised.

Gaps in knowledge and recommendations for further study:

Location of fences and other infrastructure in relation to planned roads as the individual panel array layouts may not yet be final

Table 5-3: Disturbance of flight/migratory pathways.

Solar panel arrays pla		•	migration can cause a large number of collision-related ale migration and seasonal migration.
Issue	Nature of impact	Extent	No-Go Areas
Disturbance of bird migration pathways.	Negative, but should be low if pathways are avoided.	Regional.	All drainage lines must be buffered by 100m and this buffer will be considered a No-Go Area for the placement of infrastructure (including solar panel





ſ		arrays)

Description of expected significance of impact:

This impact significance will be low if infrastructure is avoided in the drainage lines and their buffers.

Gaps in knowledge and recommendations for further study:

Spatial aspects of migration in birds can be unpredictable as well as times of the year when these events occur. It is also not established whether all birds will follow the exact same pathway year after year.

Table 5-4: Disturbance due to lights, noise, machinery movements and maintenance operations.

Impact: Disturbance due to lights, noise, machinery movements and maintenance operations

Can have a negative effect on avifauna behaviour by affecting foraging or breeding activity and flight paths used. Artificial lights can attract insects which will entice nocturnal species (nightjars etc) to feed in the area leading to a higher chance of fatalities due to collision. High noise levels could disturb breeding birds which could lead to abandonment of eggs or fledglings.

Issue	Nature of impact	Extent	No-Go Areas
Increased noise, lighting and disturbance (movements) during operation	Negative, but can be reduced to acceptable levels	Local	See Figure 4-14

Description of expected significance of impact:

This impact could be significant for breeding SCC, but easily reduced if noise and high intensity lights are not used, and only downward lighting is applied for all lights other than the compulsory civil aviation lighting. Noise levels must be kept within the accepted standards and machinery must be fitted with sound dampers, where required.

Gaps in knowledge and recommendations for further study:

In certain areas the use of artificial lights will be unavoidable, and these include areas where offices or operational and maintenance buildings will be constructed. Placement of these buildings is currently unknown, but it is recommended that these are constructed in areas away from watercourses and drainage lines, as per the No-Go mapping in Figure 4-14.





Table 5-5: Attraction of some bird species due to the development of a SEF with associated infrastructure such as, perches, nest and shade opportunities.

Impact:			
Issue	Nature of impact	Extent	No-Go Areas
species attracted to infrastructur panel and associated powerline waterbird species mistaking larg	ficance of impact: This impact coul re (e.g., pylons for grids) can subseq e collisions. In some cases, collision e PV panels areas as wetlands or oth ent of which is not adequately underst	uently breed in the v can be associated v er waterbodies, a cas	vicinity of impacts such as solar vith polarised light pollution and se known as the "lake effect" (as
infrastructure in birds can be un	nmendations for further study: Sp predictable as well as times of the ye all birds will follow the exact same s colonists.	ar when these even	ts occur (and for how long). It is

The above-described potential impacts are assessed with specific reference to priority species and selected non-priority species at high risk during either the Construction or Operation Phases.

Table 5-6: Contamination of soils due to chemical spills

Impact: Contamination of soil Cleaning of panels require spec	s due to chemical spills ialised chemicals. Spills may cause so	evere contamination	of soils and waterways.
Issue	Nature of impact	Extent	No-Go Areas
Increased soil and drainage line contamination	Negative, but can be reduced to acceptable levels	Local	See Figure 4-14
Description of expected signi	ficance of impact:		
This impact could be significant	for water dependent species.		
Gaps in knowledge and recon	nmendations for further study:		
Exact chemicals to be used. No	further surveys are recommended an	d spill mitigation sho	uld be used as per the EMPr.





5.1.1 Construction Phase

Impacts associated with the loss of bird foraging habitat due to construction activity (Table 5-7) can be mitigated by avoiding avifaunal specific sensitive areas and their associated buffers (Figure 4-14). The overall severity of the impact can be further reduced to being insignificant if minimisation mitigation is applied though selective use of previously disturbed areas such as existing roads.

	Without mitigation	With mitigation	
Extent	3	3	
Duration	3	2	
Magnitude	4	4	
Probability	5	4	
Frequency	3	1	
Significance	Medium-High (80)	Low (45)	
Status (positive or negative)	Negative	Negative	
Reversibility	Medium	Low	
Irreplaceable loss of resources?	No	No	
Can impacts be mitigated?	Yes		

Table 5-7: Consolidation table of impacts due to habitat destruction during construction phase.

Bird roosts varied from artificial structures such as pylons, windmills to the pan areas and impacts associated with the destruction or disturbance of such roosts (Table 5-8) can be mitigated by avoiding habitat features that could act as potential bird roosts as highlighted below. This impact can potentially be minimised further if temporal avoidance mitigation measures are applied so that intensive construction activities near known nests of SCC occur only outside of the breeding season (laying between May and July).

Table 5-8: Consolidation table of impacts due to the destruction or disturbance of bird nests during the construction phase.

	Without mitigation	With mitigation	
Extent	2	2	
Duration	3	3	
Magnitude	5	3	
Frequency	5	2	
Probability	5	3	
Significance	Medium-High (100)	Low (40)	
Status (positive or negative)	Negative	Negative	
Reversibility	Yes	Yes	





Irreplaceable loss of resources?	Potentially	No
Can impacts be mitigated?	Yes	

5.1.1 Operations Phase

Impacts due to bird fatalities during the operational phase are practically unavoidable for any WEF, but with the appropriate mitigation measures these impacts can be minimised. Although the overall bird activity (especially average flight heights) qualifies the proposed SEF boundary as a Low-Risk Area for bird/ panel/ powerline collisions in terms of numbers of collisions (not importance of species), there are certain times of the year (and day) when it appears that large flocks of birds (such as bustards and large birds of prey) move through the area. If mitigation measures are followed and sensitive areas avoided the current WEF will have a Low-Medium fatality impact on the local bird populations (Table 5-9). If automated shutdown on demand technology is applied, then the probability and magnitude of the impact will be further reduced as larger SCC will be exposed to a near zero risk of collision.

Nature: Bird fatalities during the operational phase		
	Without mitigation	With mitigation
Extent	4	4
Duration	4	4
Magnitude	4	3
Probability	4	3
Frequency	4	3
Significance	Medium-High (96)	Low-Medium (66)
Status (positive or negative)	Negative	Negative
Reversibility	No	No
Irreplaceable loss of resources?	Yes	Potentially
Can impacts be mitigated?	Partially	· ·

Table 5-9: Consolidation table of impacts from bird fatalities (infrastructure collision) during the operational phase.

It is likely that most of the avifaunal populations will be largely displaced from some of the project infrastructure and/ or be attracted to road verges due to increased forage availability (moisture collection). Significant risks are associated with the likelihood of project vehicles flushing birds into fencing (or other) infrastructure as well as collisions of large bodied species with fences and wire/cable strands (e.g. mast support cables). In all areas where service road intersects with semi natural or natural habitat, all fences constructed must be set back at least (strictly) 75 metres from the edge of every service road in order to allow for vulnerable species such as bustards and korhaans to obtain adequate height after being flushed by vehicle traffic. Alternatively, and where a 75 m buffer is not possible, new fences must be set back no more than 2 metres (directly adjacent) from the edge of service roads to prevent congregations of susceptible birds on road verges. This will limit the probability of vulnerable species foraging on road verge vegetation and subsequent fence collisions. Furthermore, all other wire/cable spans



must be clearly marked with visible buoys and/or coloured tape to increase visibility thereof.

Table 5-10: Consolidation table of impacts from bird fatalities (powerline and fence collision) during the operational phase.

	Without mitigation	With mitigation
Extent	3	3
Duration	4	4
Magnitude	4	2
Probability	4	3
Frequency	4	3
Significance	Medium-High (88)	Low-Medium (52)
Status (positive or negative)	Negative	Negative
Reversibility	No	No
Irreplaceable loss of resources?	Yes	Potentially
Can impacts be mitigated?	Partially	

Migratory pathways of birds are unpredictable and cannot be changed (directed). However, severity of the impacts can be reduced with appropriate mitigation measures. Very few discernible migratory flight pathways were able to be established which could be explained by the lack of distinguishing geographic features in the landscape, such as large rivers or a mountain range. However, the pylon habitats and southern koppie habitats represent a highly sensitive habitat features which could facilitate migration and therefore these areas have been buffered (see Figure 4-14 and Table 5-11). In addition, automated Shutdown on Demand technology must be placed in designated areas (see below). If these measures are strictly applied there could be an adequate avoidance of any migratory pathways and minimal impact during migratory events and indeed, flight events that occur daily.

Nature: Disruption of bird migratory pathways during the operational phase		
	Without mitigation	With mitigation
Extent	4	3
Duration	4	4
Magnitude	3	3
Probability	3	3
Frequency	4	2
Significance	Medium High (77)	Low-Medium (55)
Status (positive or negative)	Negative	Negative
Reversibility	No	Yes
Irreplaceable loss of resources?	Yes	No







Can impacts be mitigated?	Yes

The development of a WEF with associated infrastructure such as perches, nest and shade opportunities may attract birds which can cause both damage to the infrastructure through acidic defecation by certain species but also draw birds closer to infrastructure and increase the probability of the above-mentioned impacts. All potential habitat attractants should be eliminated so that avifaunal populations will not embed themselves within the infrastructure over time. This includes deterrents such bird diverters, perch deterrents.

Table 5-12: The attraction of some bird species due to the development of a SEF with associated infrastructure such as, perches, nest and shade opportunities.

Nature: The attraction of some bird species		
	Without mitigation	With mitigation
Extent	4	3
Duration	4	4
Magnitude	4	3
Probability	4	3
Frequency	5	3
Significance	High (108)	Low-Medium (60)
Status (positive or negative)	Negative	Negative
Reversibility	No	Yes
Irreplaceable loss of resources?	Yes	No
Can impacts be mitigated?	Yes	

Table 5-13: Chemical pollution: Chemicals being used to keep the PV panels clean from dust (suppressants) etc.

Nature: Chemical pollution: Chemicals being used to keep the PV panels clean from dust (suppressants) etc		
	Without mitigation	With mitigation
Extent	4	3
Duration	4	4
Magnitude	4	3
Probability	5	3
Frequency	5	2
Significance	High (120)	Low-Medium (55)
Status (positive or negative)	Negative	Negative
Reversibility	No	Yes
Irreplaceable loss of resources?	Yes	No
Can impacts be mitigated?	Yes	





Mitigation Measures

The application of strict chemical control protocols as per the EMPR.

5.2 CUMULATIVE IMPACTS

There are a number of proposed, approved and implemented renewable energy facilities within the PAOI (Figure 5-1) and any impacts anticipated from the proposed De Rust SEF will add to these existing impacts. As such, the results obtained during this pre-construction survey and from the subsequent impact analysis should be considered in conjunction with the impacts created by by the regional developments. The large amount of renewable energy development within the region, raises the possibility of significant cumulative impacts concerning collision risk, habitat loss and fragmentation and loss of suitable habitat for threatened species.

REAA Q3 (2022⁹) was used to assess the potential cumulative impacts. The De Rust SEF development is surrounded by four approved REF projects within a 30 km radius, 'Paulputs' to the north, and 'Namies', 'Poortjies' and 'Korana' to the west. There are also two approved solar PV projects, 'Paulputs PV1&2' to the north and Khai-Mai to the west, in addition to the proposed Red Sands PV area. Only the latest versions of approved and unique technologies are thus considered in the calculations below. The main cumulative impact anticipated from SEFs is the increased fatality of birds resulting from panel (and powerline) strikes. Assuming that the total areas represented by the SEFs developments will contain renewable infrastructure, Table 5-14 shows that the maximum transformed area from the REF development boundaries (REAA Q3, 2022) within a 30 km radius of the proposed development cluster is expected to amount to 9.2% (46 675 ha) of the total land area. The proposed De Rust SEF cluster itself only represents 2.1% of the 30 km radius area, indicating a small proportion of transformation in the regional context. The combined transformed area for SEF (including the proposed De Rust SEF cluster) is expected to represent 13.0% of the 30 km radius area.

⁹ https://egis.environment.gov.za/data_egis/data_download/current



ŚIGHT



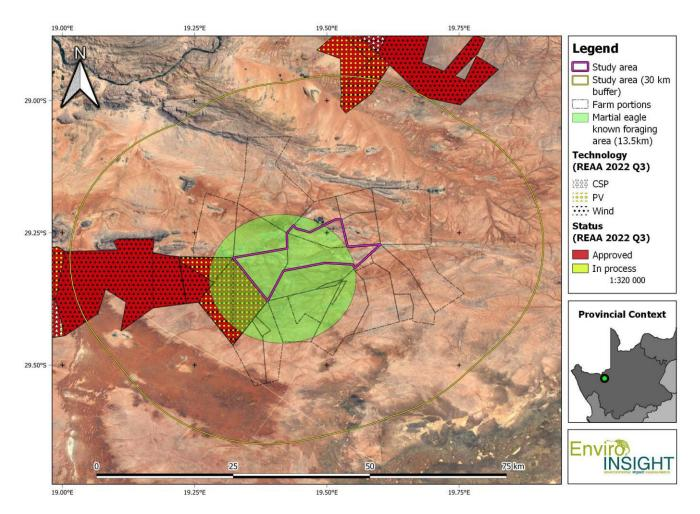


Figure 5-1. Renewable Energy EIA Applications surrounding the proposed De Rust SEF.

It is important to state that the current De Rust project is a hybrid project which will incorporate both WEF and SEF Infrastructure, not to mention the combination of Renewable Energy Facility infrastructure (approved and in process) within the PAOI. Solar PV projects do not result in highly significant incidences of bird fatality but the removal of vegetation in the footprint of the panels, heliostat mirrors or infrastructure is likely to reduce the foraging suitability for birds as well as other forms of migratory disruption. It is difficult to assess the cumulative impact when regarding interactions between impacts, for example, the reduced prey availability may deter birds foraging in the region and result in a lower fatality of birds by the REFs, but the overall reduction in competition from livestock (as the density of livestock will reduce) may increase the habitat quality within the PAOI, causing an inadvertent attractant and thus placing more birds (including SCC) in closer proximity to infrastructure such as panels and powerlines (causing direct fatality). This may or may not negatively affect regional bird populations, which, in combination with prolonged SEF (within the PA), fatality may result in near unacceptable losses, especially for SCC. Foraging areas are required to sustain bird populations in the region and the current proposed REF footprints (REAA Q3, 2022) amounts to potentially 4.6% (23 697 ha) of the total land area (calculated using farm portion boundaries), and the remaining habitat should provide ample foraging area for birds in the region.



However, not all of these areas will be transformed by the proposed developments and mitigation recommendations made below will ensure that the most sensitive habitats will be avoided by SEF infrastructure placement. Furthermore, since the avifauna SCC are expected to occur in the proposed development area both regularly and stochastically (nomadic) with a high likelihood of occurrence, significant cumulative impacts to avifauna SCC are therefore anticipated from the proposed development.

Cumulative Impacts for Vultures and Large Raptors colonising the area

Disturbance applies to the disruption of a foraging, breeding or roosting bird caused by human-induced activities for sensitive SCC such as large eagles and vultures. Since development and construction go hand in hand with high ambient levels and habitat loss, it is possible for bird species and bird individuals to be displaced from the surrounding environment. It is essentially true for large species that require extensive home ranges, and those species that are inherently shy or unobtrusive by nature (e.g. raptors). In addition, and in conjunction with other REFs in the area, disturbance may cause actual mortalities by flushing species into other infrastructure such as WEF turbines.

Displacement will be the response of large raptor and vulture species to the disturbance activity, for example when a bird changes its behaviour or takes flight by aborting its activity prior to the disturbance or being unsuccessful in completing its current activity (Ruddock & Whitfield 2007 as written for Verreaux's eagle). Reactions are likely to differ between species and between individuals of the same species (Rogers & Smith 1995; Rogers & Schwikert 2002). Reactions are also positively correlated to the magnitude and frequency of a particular disturbance event. For the proposed solar farm application as well as future applications, it is currently unknown to what degree these activities will affect the local raptor and vulture population (due to absence of long-term studies). It must be stated that many bird species will become accustomed, or have the ability to learn and adapt, to constant occurring disturbance events of low magnitude (e.g. vehicle noise), unless they are not directly affected (e.g. their physical habitat is left intact).

5.2.1 Summary of Impacts

The following impacts will be exacerbated through increased REFs development regionally;

- Habitat loss: The destruction of highly sensitive habitat (for example sandy substrates for Red Lark) will potentially
 increase. The Red Lark exists within a narrow ecological and distributional belt and loss of its ecologically specific
 habitat may be significant;
- Road-kills: Many birds are commonly killed on roads, especially nocturnal species such as Spotted Eagle-Owl and both resident Red Listed Courser species. Increased traffic to SEFs are likely to exacerbate this impact;
- Regional saturation of solar facilities: This has implications for several priority species, both in terms of lake effect, collision mortality from additional powerline infrastructure (see below) for some species, especially Bustards and Raptors, and displacement due to transformation of habitats.
- Powerlines: Numerous existing and new power lines are significant threats to large terrestrial priority species in the region as powerlines may kill significant numbers of all large terrestrial bird species, mostly through collision but also occasionally through electrocutions.
- Direct Mortality: Flushing of species into adjacent REF infrastructure such as turbines may cause direct mortality for larger SCC.





Overall, it is unlikely that any cumulative impact assessment will, under the current *status quo*, result in a fatal flaw for a proposed SEF. The best approach to address cumulative impacts is to consolidate available information and determine acceptable (predicted) fatalities for a given area and restrict the number of developments in that area, taking care to allow for unrestricted flyways between REFs. In addition, a landscape scale approach should be taken, where large areas of bird sensitivity should be identified (perhaps by BLSA) and set aside (under the NEMPA Act) as foraging and migration areas so that REFs may not be constructed in these zones.

Mitigation measures can help reduce fatalities, and if all neighbouring REFs practise effective bird mitigation measures then the cumulative impacts will be reduced. It is important for nearby REFs to communicate with one another regarding bird activity and fatality levels, as one REF may detect warning signs of peak bird activity (especially in relation to large influxes of nomadic SCC migrants such as Ludwig's Bustard), enabling other REFs to implement adaptive mitigation before excessive fatalities occur. It is therefore crucial that operating REFs make the post-construction monitoring data more available, to enable this approach. Combining monitoring datasets and analysis may also increase our understanding of bird activity across the region and assist in applying more strategically appropriate mitigation measures, or even to decline future proposed REFs in locations that become known as highly sensitive due to the ongoing data collection from post-construction monitoring.

Elements	Area (ha)	Proportion of total area
Total area of 30 km buffer surrounding (and including) the proposed De Rust SEF cluster.	507 807	100.0%
Total area of approved renewable energy projects within the 30 km buffer	65 960	13.0%
Solar CSP ¹⁰	0	0.0%
Solar PV	23 697	4.6%
Wind	56 774	11.2%

Table 5-14: Spatial summary of approved renewable developments in the region.

¹⁰ Combined solar PV and wind areas calculated separately per technology





Table 5-15: The Cumulative impact of the project and other projects in the area.

Nature: Cumulative impact of the project and other projects in the area		
	Overall impact of the proposed project considered in isolation	Cumulative impact of the project and other projects in the area
Extent	3	4
Duration	4	4
Magnitude	3	4
Probability	4	5
Frequency	4	5
Significance	Low-Medium (80)	High (120)
Status (positive or negative)	Negative	Negative
Reversibility	Yes	Yes
Irreplaceable loss of resources?	No	Possibly
Can impacts be mitigated?	Yes	Possibly

5.3 GENERAL MITIGATION OF IMPACTS

5.3.1 General

Due to the global demand for renewable energy, a strong research emphasis has been placed on describing and defining mitigation measures to negate or minimise the negative impacts associated with such facilities. In particular, much research is focused on bird-powerline/ panel collisions prevention/minimisation at solar energy facilities (see May *et al.*, 2015; Gartman *et al.*, 2016 a & b; May *et al.*, 2020; McClure *et al.*, 2021). New mitigation measures range from simple (e.g., by far the best mitigation option remains the first step of the mitigation hierarchy which is "avoidance".) to complex (retrofitting of panels to avoid Lake Effect Impacts, increasing placement of bird diverters and perch prevention devices). Consequently, all attempts will be made to avoid potential impacts arising from the proposed De Rust SEF through the application of necessary buffers for sensitive areas, where placement of panels and powerlines may not occur. Additional remaining impacts will be minimised through the application of known and previously tested mitigation measures.

Alternative additional mitigation measures may include change of the current land use to minimise attraction for priority species. Since development and construction go hand in hand with high ambient and stochastic noise levels (machinery) and habitat loss, it is possible for bird species and bird individuals to be displaced from the surrounding environment. It is essentially true for large species that require extensive home ranges, and those species that are inherently shy or unobtrusive by nature (e.g., raptors and vultures). Displacement will be the response of raptors to the disturbance activity, for example when a bird changes



its behaviour or takes flight by aborting its activity prior to the disturbance or being unsuccessful in completing its current activity (Ruddock & Whitfield 2007). Reactions are likely to differ between species and between individuals of the same species (Rogers & Smith 1995; Rogers & Schwikert 2002). Reactions are also positively correlated to the magnitude and frequency of a particular disturbance event. For the proposed SEF as well as the cumulative impacts, it cannot be predicted to a 100% confidence to what degree these activities will affect the Priority Species, but it must be stated that many bird species will become accustomed, or have the ability to learn and adapt, to constant occurring disturbance events of low magnitude (e.g. vehicle noise) unless they are directly affected (e.g. their physical habitat is affected). Collision with panels and associated infrastructure (including powerlines and fences situated near roads) is the most significant impact for the species in the region.

Set-back areas or buffer zones are allocated to sensitive or important habitat features to alleviate the effect of foraging and roosting habitat in particular which fortunately is considered of low significance in the PAOI. The choice of an appropriate setback distance is complex since different species and even different taxon groups demand different habitat types or home ranges to maintain a viable population in the long term.

5.3.2 Summary of Proposed Mitigation Measures

It is considered possible, through the application of appropriate mitigation measures, to restrict the impact on priority species from collisions with the panels and associated powerlines to a low level of significance. The following mitigation measures are proposed:

Habitat destruction: Apply necessary buffers for roost and foraging sites and other sensitive bird habitat features, avoiding the construction of solar panels, panel associated infrastructure and access roads in these areas. Roads must utilise or upgrade existing farm roads as far as possible.

Bird mortality: Avoid placement of panels near sensitive bird breeding and roosting habitats. The application of adaptive mitigation measures (e.g., retrofitting non-polarising white tape can be used around and/or across panels to minimise reflection), according to post-construction monitoring results (counted collisions of threatened species) must be informed by environmental correlates of avifaunal activity and/or collisions (EMPr). In addition, the addition of grazing sheep to the footprint may attract raptor SCC who may scavenge on dead lambs/ adult sheep or prey upon livestock. Strict carcass retrieval must be incorporated into the EMP where carcasses are removed and correctly disposed of within the same day of death. This will require constant monitoring of all sheep herds in the footprint.

Bird collisions with panels and powerlines: Use of parabolic (curved) mirrors is preferred instead of flat heliostats to reduce the likelihood of skyward reflection to minimise potential bird collisions. However the use of flat panels does not represent a fatal flaw. All powerlines must be flapped with appropriate diverters and no elevated powerlines are to cross drainage line habitats.

Avoidance: It is recommended that no development takes place in designated High sensitivity areas, except for access roads. Avoid impacts to natural and artificial wetlands and water bodies by implementing the appropriate buffer areas where no development may take place. This includes a buffer proposed around water points as they serve as focal points for bird activity.

General Mitigation Measures for Solar Energy

IGHT

• Formal post construction monitoring must be resumed once the SEF has been activated, as per the most recent edition



of the best practice guidelines (Jenkins *et al.* 2015). The exact scope and nature of the post-construction monitoring will be informed on an ongoing basis by the result of the monitoring through a process of an establishment of available new technology and adaptive management. The purpose of this would be to establish if and to what extent displacement of priority species has occurred through the altering of flight patterns post-construction, and to search for and identify carcasses at the points of SEF infrastructure (fatalities).

- Post-construction monitoring should be undertaken as per Jenkins *et al.* (2015). The exact scope, nature and frequency of the post-construction monitoring will be informed on an ongoing basis by the results of the monitoring through a process of adaptive management.
- Lighting of the SEF (for example security lights) should be kept to a minimum. Lights should be directed downwards (provided this complies with Civil Aviation Authority regulations).
- Essentially, all habitat attractants should be eliminated so that avifaunal populations will not embed themselves within the infrastructure over time. This includes bird diverters, perch deterrents and the application of Non-polarising white tape can be used around and/or across panels to minimise reflection which can attract aquatic birds and insects (food) as panels mimic reflective surfaces of waterbodies.
- The application of strict chemical control protocols as per the EMPR.

5.4 SPECIES SPECIFIC RISK ANALYSIS AND RECOMMENDED MITIGATIONS

Ultimately, it is suggested that the morphological and behavioural; characteristics of a given bird species traits of birds, especially those related to size, wing beat, manoeuvrability, flight pattern and hunting/ foraging behaviour, are known to influence the relative collision risk with structures such as power lines and solar panels. Larger bird species often need to use thermal and updrafts to gain altitude, particularly for long distance flights. Thermal updrafts (thermals) and orographic lift (slope updraft) will affect the relative risk per species. The relatively flat nature of the survey area dictates that the overall topography related risks are low, However, some higher risk species have been identified and described below.

5.4.1 Ludwig's Bustard

Ludwig's Bustards are globally and regionally listed as Endangered (BirdLife International 2012b and Taylor, *et. al.* 2015) which is cause for a significant evaluation of the species in relation to the proposed development. Actual counts were carried out during the pre-construction monitoring process although and monitoring data suggest that a permanent (albeit seasonal changes in density) population including breeding pairs persist for prolonged periods within the PA. Multiple and frequent sightings were recorded. The species is highly migratory and localised development may not represent a fatal flaw. However, the fact that sub-adults are encountered in the PAOI provides strong anecdotal evidence of residential breeding behaviour which may have significance ramifications for the Impact Assessment and Cumulative Impact Assessment.

It must be stated that some local landowners stated that Ludwig's bustards have increased in density over the last ten years within the region (sometimes numbering up to 130 congregated individuals) and within the Project footprint. By all accounts, 2022 showed a high density (87 observed individuals). A possible reason for this increase is that the species, as a nomad, may show localised and temporal increases as part of natural population dynamics due to climatic fluctuations. 2022 experienced a



highly unusual amount of rainfall over an extended period of time. This caused an activation of the seed bank within the PAOI and subsequently, a large amount of fodder and insects were available for avifaunal species including Ludwig's Bustard.

This species is almost certainly resident and at risk to the creation of large, panels in combination with non-marked powerlines may cause collision of birds which could significantly reduce local and regional populations. In addition, large-scale increases in fencing combined with a high volume of large maintenance trucks and other vehicles may cause drastic declines in bustard numbers due to flushing displacements, collisions and entanglements. The presence of this species must form a significant focal point of the mitigation measures.

On a final note, concerning monitoring of the species (and possible mitigations), it is vital to highlight that fact that as an Endangered species, Ludwig's bustard demands higher degrees of auditing and monitoring attention than other Red-Listed birds (a fact supported by multiple publications including Visser *et. al.* 2018 and Scott *et. al.* 2012). It is also vital to highlight that presence or absence over time for a nomadic species is difficult to predict and spatial/ temporal population reductions may or may not be development-induced. For example, another prolonged drought may all but exclude local colonisation which will be immediately reversed with the onset of more unusual heavy rains. Although it is highly feasible that the development may be directly responsible for local population reductions, comprehensive and continuous data collection is required to monitor the situation on site and apply appropriate mitigation measures and far more significant weighting and value should be applied to the Cumulative Impact Assessment.

5.4.1 Martial Eagles and Nest Site

Utilising the interpretations stipulated above and in the <u>absence</u> of any mitigation measures, a preliminary buffer of 1 km is recommended as an exclusion area around the one active and one (recently dormant) Martial Eagle nests adjacent to the footprint, which were confirmed after the completion of the 12-month pre-construction monitoring. A detailed discussion of this species is provided in 4.7.2 Martial Eagle Nest Sites. In addition, photographic evidence of each nest is provided in Figure 5-2 and Figure 5-3.







Figure 5-2: Seemingly abandoned eastern Martial Eagle Nest



Figure 5-3: Western active Martial Eagle nest.





5.4.2 Large and Medium Raptors

This group includes falcons (including IUCN VU Lanner Falcon), Kestrels and Kites. As a rule, all nesting raptors should be protected within the PA as many species represent Priority Species and if not, their nests are often colonised by Priority Species. Many raptor species are under constant pressure from development due to modifications and alterations of their preferred foraging and breeding habitats. This includes direct fatality as well as to the disruption of a foraging, breeding or roosting bird caused by SEF activities. Collision-caused fatalities of birds at SEFs create a 'green versus green' conflict between wildlife conservation and renewable energy. This conflict can be mitigated through several interventions, including informed application of diverter infrastructure (flappers, diverters) when birds are considered at increased risk of collision.

5.4.3 Red Lark

This species is highly range range-restricted (Figure 5-4) and is listed as IUCN Vulnerable (Taylor *et al.*, 2015). The species was observed infrequently during the assessment period and within a restricted habitat preference. Even though the species exhibits a specific breeding behaviour (display flights of up to 20 metres as described in Hockey *et. al.* 2005), it has been deemed to have a relatively low risk of collision and thus is not considered a fatal flaw to the project. However, care must be taken as some individuals from other REF developments near De Rust were observed displaying up to 60 metres (wind assisted). The species prefers the open sandy habitats, in particular open sandy karroid dunes and grassland, particularly on dune crests and dune side slopes. The species is considered as a regular, albeit low density breeding resident in the region. Avoidance-based mitigation is the primary mitigation measure and must be based upon the aforementioned delineated sensitivity. However as some SEF infrastructure falls within the delineated high sensitivity area for Red Lark and large-scale avoidance may not be possible, additional small-scale micro sighting may be required.

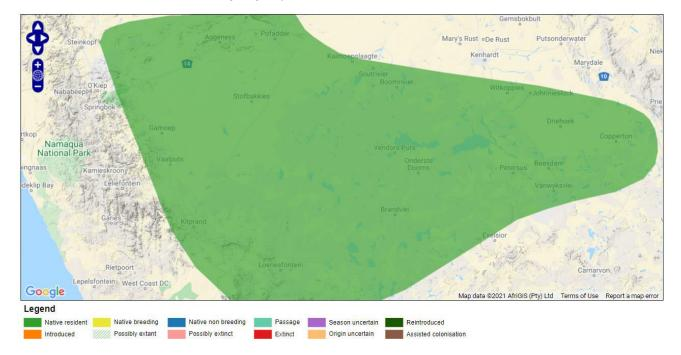


Figure 5-4: Red lark (Calendulauda burra) distribution map (BirdLife International, 2021^b).





6 MONITORING REQUIREMENTS

Post-construction monitoring as per the relevant guidelines at the time must be implemented.

The following outlines a general monitoring plan (EMPr) structure. This program can be carried out in conjunction with adjacent developments such as the De Rust WEF.

	Title: SCC community monitoring
Stressor	Project Activities, Micro Climatic Changes
Receptor(s)	Avifauna SCC diversity and densities in each habitat type.
Variables	Presence/absence of bird species of conservation concern, including observed breeding behaviour, proportion of SCC species present per sample site, species richness and densities.
Sampling Method	 Drive Transects (species lists) – all species seen to be recorded along set transects to be driven during dawn till pre 10 am; and Walked Transects (species lists) – all species heard and seen to be recorded along set transects to be walked at dawn chorus.
Sampling Frequency	Annual wet and dry season surveys; andContinuous observations by ECO.
Sampling Site(s)	As provided in EMPr with focus on drainage lines, koppies, nesting sites and 500 m buffer around the project footprint.
Change and Action Thresholds	Loss/decrease in any SCC parameter, unnatural decline (cannot be explained by stochastic weather changes) in species densities and/or richness. Similarly, positive changes (e,g, unusual presence in high densities of nomadic species such as Ludwig's Bustard or establishment of SCC breeding population such as Bustards, Large SCC Raptors and Secretary Bird) in species densities and/or richness that indicate disturbance. Rapid surveys of greater surrounding area should be conducted to attempt to determine cause of change detected.
Data Analysis	All variables acquired should be statistically and graphically compared to the available data and the original targeted baseline data. Photographs should be taken of as many SCC observed in the field.
Reporting requirements	Annual reporting presenting data analysis results and mapping indicating locations of change. Specific reporting on negative change detection not directly attributable to Project activities and their cause. All reporting to be accompanied by GIS shapefiles and any original photographs.

	TITLE: Fatality monitoring
Stressor(s)	Avifauna-panel and powerline collisions (incidents)
Receptor(s)	Avifauna community composition, density and distribution
Variables	Species, geographical location and date of every avifaunal fatality





Sampling Method	 For powerlines: Weekly surveys before dawn (prior to scavenger activity) by driving slowly along the servitudes and documenting each collision kill location and species (a georeferenced photograph as evidence is required). For panel sites: weekly inspection on foot of cleared areas for birds killed during the operation process. Location and species must be recorded (a georeferenced photograph as evidence is also required).
Sampling Frequency	Weekly for powerlines, weekly for panels
Sampling Site(s)	Along the entire powerline network on the PAOI. All operational panels.
Collision Action Thresholds	Collision frequency and intensity (#kills per species per unit time) will need to be assessed per species by specialist. However, any non-specific collision concentrations (> 10 kills per month clustering in a stretch of powerline or a specific area of panel infrastructure) must initiate investigation and corrective measures (including retrofitting of mitigation measures).
Data Analysis	Geospatial analysis of density and dispersion of avifaunal fatalities highlighting the core areas of fatalities so that corrective measures can be implemented. Time-series and trend analysis to accompany evaluation to inform on temporal fluctuations (e.g. seasonality) and steer adaptive management. Cumulative species-specific summary statistics to be calculated.
Reporting requirements	• Bi-annual reporting of faunal avifaunal fatalities associated with collision data highlighting locations where corrective measures are to be taken (if necessary).

	TITLE: Carcass monitoring
Stressor(s)	Avifauna- Livestock deaths (incidents)
Receptor(s)	Avifauna (large scavengers and raptors) community composition, density and distribution
Variables	Avifaunal species attracted, geographical location of every livestock fatality
Sampling Method	 Monitoring of livestock herds, especially during lambing/ birthing season A thermal drone with a large radius must patrol target areas during the night in order to pick up the heat signature of large-bodied animals in a state of decomposition.
Sampling Frequency	Three-times weekly for herds, daily during birthing season
Sampling Site(s)	General PAOI and livestock locations
Collision Action Thresholds	General and unusually high presence of large scavenging and predatory species (vultures and raptors)
Data Analysis	Geospatial analysis of density and dispersion of livestock fatalities highlighting the core areas of fatalities so that corrective measures can be implemented. Monitoring of increased species of scavengers and raptors, numbers of carcasses removed and destroyed
Reporting requirements	• Annual reporting of faunal livestock fatalities and numbers of carcasses located (including locations) associated with presence of vultures and large raptors.





7 CONCLUSIONS

The PA is located in a region dominated by natural and diverse koppies/ridge, drainage line, karroid and sandy grassland and shrubland karoo vegetation types. Several drainage lines and small farm dams can be found scattered across the PA with most being mostly dry with some seasonal flow/ inundation. The powerline infrastructure that traverses the PAOI is a significant habitat for Martial Eagles and other raptors.

Seventeen (17) priority species were recorded during the initial surveys, including White-backed Vulture, Kestrels, Pale-chanted Goshawk, Martial Eagle, Karoo Korhaan, Ludwig's Bustard, Lanner Falcon and Red Lark. Of these, the White-backed Vulture, Martial Eagle and Ludwig's Bustard were the most concerning large bird species. At the commencement of the survey, the PAOI was characterised by extremely atypical high rainfall in areas not normally associated with arid conditions. The onset of an extreme rainfall event (wet season) may have atypically transformed the PAOI where it is possible that increased densities (and perhaps diversity) of avifaunal assemblages may have been recorded due to an abundance of high forage value habitat that became temporarily available in the region. This increases the perceived concern regarding large nomadic species such as bustards, large wide-foraging raptors such as Martial Eagle and possibly Vultures seeking water sources within the PAOI, when typical arid conditions return over the next 12 months.

8 PROFESSIONAL OPINION

A final Professional Opinion is provided below.

8.1.1 Project Footprint Summary

- The addition of the proposed De Rust SEF does indicate potentially significant impacts (without mitigation) to the receiving environment via the risk to Priority Species (such as White-backed Vulture, Martial Eagle, Red Lark and Ludwig's Bustard) and need to be considered with provision made within the EMPr for this development.
- Although previous impact assessments and monitoring programs for existing local REFs indicated that not all impacts
 can be mitigated to acceptable levels, medium significance post-mitigation should be interpreted that more can be
 done to avoid critically important species-specific (especially Martial Eagle and Ludwig's Bustard impacts as is the case
 for the impacts discussed within this statement). This is mainly because impact assessments regarding solar energy
 developments have been poorly understood since their inception and the impacts (especially cumulative impacts) of
 solar developments may have highly significant consequences if mitigation and monitoring is not implemented
 correctly.
- Overall, it is still the opinion of the consultants that the impacts associated with REF projects are far preferable (from an environmental impact perspective) to extractive and/ or non-renewable alternatives. It must be related that this report must be considered in context with the greater EIA process which factors in economic desirability etc.
- In addition, while striving to maintain the highest standards of mitigation and monitoring as well as the commissioning of a highly detailed pre-construction micro siting assessment, developments such as the De Rust SEF should be encouraged within designated areas.





- The roosting of vultures and the presence of breeding Ludwig's Bustard, Martial Eagles and Red Lark within the PAOI
 are of particular concern. Avoidance mitigation must be implemented in conjunction with the aforementioned micro
 siting as well as technological applications such as perch diverters, flappers and possibly taping over solar panels in
 the case of Lake Effect impacts. Thus, the author will look to support Environmental Authorisation (EA) based upon
 the following conditions:
 - o All recommended No-Go buffering must be strictly adhered to;
 - Micro siting of panel placement must occur prior to construction and should be supervised by a specialist zoologist in order to mitigate habitat loss and collision risks for Red Lark;
 - o All recommended mitigation measures described above must be applied;
 - The EMPr must be updated every three years in order to revaluate the potential distributional population changes of species such as Martial Eagles and Vultures. Thus, technological mitigations such as monitoring, flapper and diverter technology may have to be re-positioned, re-calibrated and updated.

8.1.2 Cumulative Impact Summary

Since the immediate area comprising approved or pending REFs are expected to cumulatively result in a High impact significance to avifauna after the application of the recommended mitigation measures, and since the combined area will likely contribute significantly to the total land area in the region transformed by renewable energy projects, it is recommended that the development may proceed on condition that:

- All mitigation measures stipulated above are adhered to and captured in an Environmental Management Plan (EMP);
- The EMP must include the necessity for post-construction avifauna monitoring as stipulated in Jenkins et al., (2015);
- All updated mitigation recommendations issued post-construction (informed by monitoring) must be adhered to.





9 REFERENCES

BirdLife International. 2020. *Polemaetus bellicosus*. *The IUCN Red List of Threatened Species* 2020: e.T22696116A172287822. <u>https://dx.doi.org/10.2305/IUCN.UK.2020-3.RLTS.T22696116A172287822.en</u>.

BirdLife International (2021^a) Important Bird Areas factsheet: Bitterputs Conservation Area. Downloaded from <u>http://www.birdlife.org</u>.

BirdLife International (2021^b) Species factsheet: Calendulauda burra. Downloaded from http://www.birdlife.org.

BirdLife International (2021°) Species factsheet: Polemaetus bellicosus. Downloaded from http://www.birdlife.org

Del Hoyo, J., Elliott, A. AND Sargatal, J. 1992. Handbook of the birds of the world. 1992 – 2011 editions, Lynx Editions, Barcelona.

Drewitt, A.L. and Langston, R.H., 2006. Assessing the impacts of wind farms on birds. Ibis, 148, pp.29-42.

Gartman, V., Bulling, L., Dahmen, M., Geißler, G., & Köppel, J. (2016a). Mitigation measures for wildlife in wind energy development, consolidating the state of knowledge—part 1: planning and siting, construction. *Journal of Environmental Assessment Policy and Management*, 18(03), 1650013.

Gill, F. & Donsker, D. (Eds). 2019. IOC World Bird List (v9.2). doi: 10.14344/IOC.ML.9.2.

Harebottle, D.M, and Harrison, J.A. 1999. Coordinated Waterbird Counts (CWAC): Guidelines for the completion of the Site Data Collection Form. <u>http://cwac.birdmap.africa/forms.php</u>

Harrison, J.A., Allan, D.G., Underhill, L.G., Herremans, M., Tree, A.J., Parker, V., & Brown, C.J. (eds). (1997) *The Atlas of Southern African Birds*. BirdLife South Africa, Johannesburg.

Hockey P., Dean, W., Ryan, P., Maree S. & Brickman, B. (2005). *Roberts - Birds of Southern Africa* 7th ed. Trustees of the John Voelcker Bird Book Fun/ Africa Geographic Books. 1296 p.

Holness, S. & Oosthuysen, E. 2016. Critical Biodiversity Areas of the Northern Cape: Technical Report. DENC, Springbok.

IUCN. (2022) The IUCN Red List of Threatened Species. http://www.iucnredlist.org.

Jenkins, A.R., van Rooyen, C.S., Smallie, J.J., Harrison, J.A., Diamond, M., Smit-Robinson, H.A. & Ralston, S. (2015) Best-Practice Guidelines for Assessing and Monitoring the Impact of Wind-Energy Facilities on Birds in Southern Africa.

Malan, G. (2009) *Raptor Survey and Monitoring – a Field Guide for African Birds of Prey*. Briza Publications, Pretoria, South Africa.

Marnewick, M., Retief, E., Theron, N., Wright, D., & Anderson, T. (2015). Important Bird and Biodiversity Areas of South Africa. BirdLife South Africa. Johannesburg.

Mucina, L. & Rutherford, M.C. (eds). (2006, as amended). *The Vegetation of South Africa, Lesotho and Swaziland*. South African National Biodiversity Institute, Pretoria.

Ralston-Paton, S. (2017). Verreauxs' Eagle and Wind Farms: Guidelines for impact assessment, monitoring, and mitigation.





BirdLife South Africa Occasional papers, Johannesburg.

Ralston-Paton, S., Smallie J., Pearson A., and Ramalho R. (2017). Wind energy's impacts on birds in South Africa: A preliminary review of the results of operational monitoring at the first wind farms of the Renewable Energy Independent Power Producer Procurement Programme in South Africa. BirdLife South Africa Occasional Report Series No. 2. BirdLife South Africa, Johannesburg, South Africa.

Retief, E.F., Diamond, M., Anderson, M.D., Smit, H.A., Jenkins, A., Brooks, M. & Simmons, R. (2012). Avian Wind Farm Sensitivity Map for South Africa.

SABAP2 (South African Bird Atlas Project) (2021). Visited April 2021. http://vmus.adu.org.za/

Sinclair, I. & Ryan, P. 2010. Birds of Africa south of the Sahara: a comprehensive illustrative field guide. 2nd Ed. Struik Publishers. Cape Town.

South African National Biodiversity Institute. (2018) Beta Vegetation Map of South Africa, Lesotho and Swaziland (File Geodatabase) [File geodatabase] 2018. Available from the Biodiversity GIS website (http://bgis.sanbi.org/SpatialDataset/Detail/670).

Sutherland, W.J. 2006 Ecological Census Techniques: A Handbook. Cambridge University Press, New Jork.

Szurlej-Kielanska A, Pilacka LA (2022) Sustainable development of green energy-automated bird protection at wind farms. Glob J Zool 7(1): 019-023. DOI: https://dx.doi.org/10.17352/gjz.000024

Taylor, M.R., Peacock, F. & Wanless, R.M. (eds). (2015). *The 2015 Eskom Red Data Book of Birds of South Africa, Lesotho and Swaziland*. BirdLife South Africa, Johannesburg, South Africa.

Van Rooyen, C.(2020). Avifaunal operational monitoring at the Khobab Wind Farm: Year 1& 2. Chris Van Rooyen Consulting.

Young, D.J., Harrison, J., Navarro, R.A., Anderson, M.A. & Colahan, B.D. (eds). (2003) Big Birds on Farms: Mazda CAR Report 1993-2001. Avian Demography Unit, Cape Town. Young, D.J., Harrison, J., Navarro, R.A., Anderson, M.A. & Colahan, B.D. (eds). (2003) Big Birds on Farms: Mazda CAR Report 1993-2001. Avian Demography Unit, Cape Town.

10 APPENDIX

10.1 APPENDIX 1: EXPECTED AVIFAUNA SPECIES LIST

Avifauna recorded and predicted to potentially occur within the PA according to SABAP2.

	Common Name	Scientific Name	SABAP2	Observed
1	Acacia Pied Barbet	Tricholaema leucomelas	YES	YES
2	African Hoopoe	Upupa africana	NO	YES
3	African Palm Swift	Cypsiurus parvus	NO	YES
4	African Pipit	Anthus cinnamomeus	YES	YES
5	African Red-eyed Bulbul	Pycnonotus nigricans	YES	YES





	Common Name	Scientific Name	SABAP2	Observed
6	Alpine Swift	Tachymarptis melba	YES	NO
7	Ant-eating Chat	Myrmecocichla formicivora	YES	YES
8	Ashy Tit	Melaniparus cinerascens	YES	NO
9	Barn Swallow	Hirundo rustica	YES	NO
10	Black Stork	Ciconia nigra	YES	NO
11	Black-chested Prinia	Prinia flavicans	YES	YES
12	Black-chested Snake Eagle	Circaetus pectoralis	YES	YES
13	Black-eared Sparrow-Lark	Eremopterix australis	YES	YES
14	Black-headed Canary	Serinus alario	YES	NO
15	Blacksmith Lapwing	Vanellus armatus	YES	YES
16	Black-throated Canary	Crithagra atrogularis	YES	YES
17	Black-winged Stilt	Himantopus himantopus	YES	YES
18	Bokmakierie	Telophorus zeylonus	YES	YES
19	Booted Eagle	Hieraaetus pennatus	NO	YES
20	Bradfield's Swift	Apus bradfieldi	YES	NO
21	Brown-throated Martin	Riparia paludicola	YES	NO
22	Burchell's Courser	Cursorius rufus	YES	YES
23	Cape Bunting	Emberiza capensis	YES	NO
24	Cape Penduline Tit	Anthoscopus minutus	YES	YES
25	Cape Robin-Chat	Cossypha caffra	YES	NO
26	Cape Sparrow	Passer melanurus	YES	YES
27	Cape Teal	Anas capensis	YES	YES
28	Cape Turtle Dove	Streptopelia capicola	YES	YES
29	Cape Wagtail	Motacilla capensis	YES	NO
30	Capped Wheatear	Oenanthe pileata	YES	YES
31	Chat Flycatcher	Melaenornis infuscatus	YES	YES
32	Chestnut-vented Warbler	Curruca subcoerulea	YES	NO
33	Common Greenshank	Tringa nebularia	YES	NO
34	Common Ostrich	Struthio camelus	YES	NO
35	Common Quail	Coturnix coturnix	NO	YES
36	Common Swift	Apus apus	NO	YES
37	Desert Cisticola	Cisticola aridulus	YES	YES
38	Double-banded Courser	Rhinoptilus africanus	YES	YES
39	Dusky Sunbird	Cinnyris fuscus	YES	YES
40	Eastern Clapper Lark	Mirafra fasciolata	NO	YES
41	Egyptian Goose	Alopochen aegyptiaca	YES	YES
42	Fairy Flycatcher	Stenostira scita	YES	YES
43	Familiar Chat	Oenanthe familiaris	YES	YES
44	Fawn-colored Lark	Calendulauda africanoides	YES	NO
45	Greater Kestrel	Falco rupicoloides	YES	YES





	Common Name	Scientific Name	SABAP2	Observed
46	Greater Striped Swallow	Cecropis cucullata	YES	NO
47	Grey Tit	Melaniparus afer	YES	NO
48	Grey-backed Cisticola	Cisticola subruficapilla	YES	YES
49	Grey-backed Sparrow-Lark	Eremopterix verticalis	YES	YES
50	House Sparrow	Passer domesticus	YES	YES
51	Jackal Buzzard	Buteo rufofuscus	NO	YES
52	Karoo Chat	Emarginata schlegelii	YES	YES
53	Karoo Eremomela	Eremomela gregalis	YES	YES
54	Karoo Korhaan	Eupodotis vigorsii	YES	YES
55	Karoo Long-billed Lark	Certhilauda subcoronata	YES	YES
56	Karoo Prinia	Prinia maculosa	YES	NO
57	Karoo Scrub Robin	Cercotrichas coryphoeus	YES	YES
58	Karoo Thrush	Turdus smithi	YES	NO
59	Kittlitz's Plover	Charadrius pecuarius	YES	NO
60	Lanner Falcon	Falco biarmicus	YES	YES
61	Large-billed Lark	Galerida magnirostris	YES	YES
62	Lark-like Bunting	Emberiza impetuani	YES	YES
63	Laughing Dove	Spilopelia senegalensis	YES	YES
64	Layard's Warbler	Curruca layardi	YES	YES
65	Little Grebe	Tachybaptus ruficollis	YES	NO
66	Little Swift	Apus affinis	YES	YES
67	Long-billed Crombec	Sylvietta rufescens	YES	NO
68	Ludwig's Bustard	Neotis ludwigii	YES	YES
69	Martial Eagle	Polemaetus bellicosus	YES	YES
70	Mountain Wheatear	Myrmecocichla monticola	YES	YES
71	Namaqua Dove	Oena capensis	YES	YES
72	Namaqua Sandgrouse	Pterocles namaqua	YES	YES
73	Northern Black Korhaan	Afrotis afraoides	YES	YES
74	Pale Chanting Goshawk	Melierax canorus	YES	YES
75	Pale-winged Starling	Onychognathus nabouroup	YES	YES
76	Peregrine Falcon	Falco peregrinus	NO	YES
77	Pied Avocet	Recurvirostra avosetta	YES	YES
78	Pied Crow	Corvus albus	YES	YES
79	Pririt Batis	Batis pririt	YES	NO
80	Pygmy Falcon	Polihierax semitorquatus	YES	YES
81	Red Lark	Calendulauda burra	YES	YES
82	Red-billed Quelea	Quelea quelea	YES	YES
83	Red-billed Teal	Anas erythrorhyncha	NO	YES
84	Red-capped Lark	Calandrella cinerea	YES	YES
85	Red-faced Mousebird	Urocolius indicus	YES	NO





	Common Name	Scientific Name	SABAP2	Observed
86	Red-headed Finch	Amadina erythrocephala	YES	NO
87	Rock Kestrel	Falco rupicolus	YES	NO
88	Rock Martin	Ptyonoprogne fuligula	YES	YES
89	Rufous-eared Warbler	Malcorus pectoralis	YES	YES
90	Sabota Lark	Calendulauda sabota	YES	YES
91	Scaly-feathered Weaver	Sporopipes squamifrons	YES	YES
92	Sclater's Lark	Spizocorys sclateri	YES	NO
93	Short-toed Rock Thrush	Monticola brevipes	NO	YES
94	Sickle-winged Chat	Emarginata sinuata	YES	YES
95	Sociable Weaver	Philetairus socius	YES	YES
96	South African Shelduck	Tadorna cana	YES	YES
97	Southern Fiscal	Lanius collaris	YES	YES
98	Southern Grey-headed Sparrow	Passer diffusus	YES	NO
99	Southern Masked Weaver	Ploceus velatus	YES	NO
100	Speckled Pigeon	Columba guinea	YES	YES
101	Spike-heeled Lark	Chersomanes albofasciata	YES	YES
102	Spotted Eagle-Owl	Bubo africanus	YES	YES
103	Spotted Thick-knee	Burhinus capensis	YES	YES
104	Stark's Lark	Spizocorys starki	YES	YES
105	Three-banded Plover	Charadrius tricollaris	YES	YES
106	Tractrac Chat	Emarginata tractrac	YES	YES
107	Verreaux's Eagle	Aquila verreauxii	YES	NO
108	Wattled Starling	Creatophora cinerea	NO	YES
109	Western Bar Owl	Tyto alba	NO	YES
110	White-backed Mousebird	Colius colius	YES	NO
111	White-backed Vulture	Gyps africanus	YES	NO
112	White-browed Sparrow-Weaver	Plocepasser mahali	YES	NO
113	White-rumped Swift	Apus caffer	YES	YES
114	White-throated Canary	Crithagra albogularis	YES	NO
115	Yellow Canary	Crithagra flaviventris	YES	YES
116	Yellow-bellied Eremomela	Eremomela icteropygialis	YES	YES
Tota	l			83





10.2 APPENDIX 2: NON-PRIORITY SPECIES CONTACT DATA PER SEASON (WALKED TRANSECT)

Acacia Pied Barbet Tricholaema leucomelas 7 6 7 6 26 African Hoopoe Upupa africana 1 1 1 African Palm Swift Cypsirus parus 1 1 1 African Pilit Anthus cinnamomeus 15 5 20 African Red-eyed Bulbul Pycnonolus nigricans 2 1 3 Ant-eating Chat Myrmecocichla formic/vora 12 16 2 1 31 Black-bared Sparrow-Lark Eremopterix australis 80 13 1 1 22 Black-throated Canary Crithagra atrogularis 1 1 2 6 4 12 Black-throated Canary Crithagra atrogularis 1 1 2 7 6 26 7 Black-throateus pennatus 1 1 2 6 4 12 2 Borkmakierie Telophorus zeylonus 2 3 8 5 27 Cape Panduline Tit A				Sea	sons		
African Popoe Upupa africana 1 1 African Palm Switt Cypsiurus parvus 1 1 African Red-eyed Bulbul Pycnonotus nigricans 2 1 3 African Red-eyed Bulbul Pycnonotus nigricans 2 1 3 Black-chested Prinia Prinia flavicans 18 20 2 40 Black-chested Prinia Prinia flavicans 18 20 2 40 Black-chested Prinia Prinia flavicans 18 20 2 40 Black-throated Canary Crithagra atrogularis 1 1 216 2 1 21 Black-intoated Canary Crithagra atrogularis 1 1 1 22 3 3 8 Botate Eagle Hieraaetus pennatus 1 1 2 6 4 12 Cape Parduline Tit Anthoscopurs minutus 5 9 8 5 27 Cape Tourtle Dove Streptopelia capicola 4 4 4 4 4 4 4 6 24 16 12	Common Name	Scientific Name	Autumn	Winter	Spring	Summer	Total
African Pair Swift Cypsiurus parvus 1 1 African Pipit Anthus cinnamomeus 15 5 20 African Red-eyed Bulbul Pycnonotus nigricans 2 1 31 Black-dested Prinia Myrmecocichla formicivora 12 16 2 1 31 Black-eared Sparrow-Lark Eremopterix australis 80 134 1 1 21 Black-instead Prinia Arrina favicans 1 1 2 40 Black-instead Prinia Arrina favicans 1 1 2 40 Black-introated Canary Crithagra atrogularis 1 1 2 2 Black-winged Stilt Hieraaetus pennatus 1 1 2 2 Bormakierie Telophorus zeylonus 5 9 8 5 27 Cape Penduline Tit Anthescopus minutus 5 9 8 2 7 Cape Sparrow Passer melanurus 15 24 16 12 67 Cape Teal Anas capensis 5 9 8 5 <td>Acacia Pied Barbet</td> <td>Tricholaema leucomelas</td> <td>7</td> <td>6</td> <td>7</td> <td>6</td> <td>26</td>	Acacia Pied Barbet	Tricholaema leucomelas	7	6	7	6	26
African Pipit Arthus cinamomeus 15 5 20 African Red-eyed Bulbul Pycnonotus nigricans 2 1 3 Ant-eating Chat Myrmecocichla formicivora 12 16 2 1 31 Black-chested Prinia Prinia flavicans 18 20 2 400 Black-eared Sparrow-Lark Eremopterix australis 80 134 1 1 22 Black-entroated Canary Crithagra atrogularis 1 1 1 2 Black-winged Stift Himantopus himantopus 2 6 4 12 Bokmakierie Tolophorus zeylonus 2 3 3 8 Botde Eagle Hieraaelus pennatus 1 1 2 6 4 12 Cape Penduline Tit Arthoscopus minutus 5 9 8 5 27 Cape Sparrow Passer melanurus 15 24 16 12 67 Capped Wheatear Oenanthe pileata 4 4 4 14 14 Common Quail Coturnix coturnix </td <td>African Hoopoe</td> <td>Upupa africana</td> <td></td> <td></td> <td>1</td> <td></td> <td>1</td>	African Hoopoe	Upupa africana			1		1
African Red-eyed Bulbul Pycnonotus nigricans 2 1 3 Ant-eating Chat Myrmecocichla formicivora 12 16 2 1 31 Black-chested Prinia Prinia Prinia Paucians 18 20 2 40 Black-bested Prinia Prinia Prinia Paucians 18 20 2 40 Black-beared Sparrow-Lark Eremopterix australis 80 134 1 12 Black-throated Canary Crithagra atrogularis 1 1 2 6 4 12 Back-winged Stilt Himantopus himantopus 2 6 4 12 2 6 4 12 Back-winged Stilt Himantopus minutus 5 9 8 5 27 Cape Pauline Tit Antoscopus minutus 5 9 8 5 27 Cape Page Annos Passer melanurus 15 24 16 12 66 Cape Pauline Tit Antoscopus minutus 5 9 8 5 27 Cape Pauline Tit Antoscopus minutus 13 24	African Palm Swift	Cypsiurus parvus			1		1
Ant-eating Chat Myrmecocichia formicivora 12 16 2 1 31 Black-chested Prinia Prinia flavicans 18 20 2 40 Black-aered Sparrow-Lark Eremopterix australis 80 134 1 1 216 Black-wared Sparrow-Lark Eremopterix australis 80 134 1 1 216 Black-wared Sparrow-Lark Eremopterix australis 1 1 1 2 Black-winged Stilt Himantopus himantopus 2 6 4 12 Bokmakierie Telophorus zeylonus 2 3 3 8 Boted Eagle Hieraeetus pennatus 1 1 2 2 Cape Penduline Tit Anthoscopus minutus 5 9 8 5 27 Cape Teal Anas capensis 5 24 16 12 67 Cape Teal Anas capensis 13 24 20 11 68 Common Quail Coturnix coturis <td>African Pipit</td> <td>Anthus cinnamomeus</td> <td>15</td> <td>5</td> <td></td> <td></td> <td>20</td>	African Pipit	Anthus cinnamomeus	15	5			20
Black-chested Prinia Prinia flavicans 18 20 2 40 Black-eared Sparrow-Lark Eremopterix australis 80 134 1 1 216 Black-throated Canary Crithagra atrogularis 1 1 2 Black-throated Canary Crithagra atrogularis 2 3 3 8 Botted Eagle Hieraaetus pennatus 1 1 2 6 4 12 Cape Penduline Tit Anthoscopus minutus 5 9 8 5 27 Cape Tottle Dove Streptopelia capicola 4 4 4 2 Caped Wheatear Oenanthe pileata 4 5 19 24	African Red-eyed Bulbul	Pycnonotus nigricans	2	1			3
Black-eared Sparrow-Lark Eremopterix australis 80 134 1 1 216 Black-throated Canary Crithagra atrogularis 1 1 2 Black-winged Stilt Himantopus himantopus 2 6 4 12 Bokmakienie Telophorus zeylonus 2 3 3 8 Botded Eagle Hieraaetius pennatus 5 9 8 5 27 Cape Penduline Tit Anthoscopus minutus 5 9 8 5 27 Cape Sparrow Passer melanurus 15 24 16 12 67 Cape Tottle Dove Streptopelia capicola 4 4 24 20 11 68 Common Quail Coturnix coturnix 8 16 24	Ant-eating Chat	Myrmecocichla formicivora	12	16	2	1	31
Blacksmith LapwingVanellus armatus112Black-throated CanaryCrithagra atrogularis11Black-throated CanaryCrithagra atrogularis11Black-winged StiltHimantopus himantopus264BokmakierieTelophorus zeylonus233Boted EagleHieraaetus pennatus112Cape Penduline TitAnthoscopus minutus598527Cape SparrowPasser melanurus1524161267Cape TealAnas capensis55555Cape Turtle DoveStreptopelia capicola444Capped WheatearOenanthe pileata444Common QuailCoturnix coturnix81624Common SwiftApus apus1648164816481648Dusky SunbirdCisticola aridulus4151918Eastern Clapper LarkMirafra fasciolata336241011Grey-backed CisticolaCisticola ascila2212160111Grey-backed SparrowPasser domesticus44444444Common QuailCotisticola suburicapilla71311111111111111111111 <td>Black-chested Prinia</td> <td>Prinia flavicans</td> <td>18</td> <td>20</td> <td></td> <td>2</td> <td>40</td>	Black-chested Prinia	Prinia flavicans	18	20		2	40
Black-throated Canary Black-throated CanaryCrithagra atrogularis11Black-winged StiltHimantopus himantopus26412BokmakierieTelophorus zeylonus2338Boted EagleHieraaetus pennatus112Cape Penduline TitAntoscopus minutus598527Cape SparrowPasser melanurus1524161267Cape TealAnas capensis5-55Cape Turtle DoveStreptOpelia capicola444Capped WheatearOenanthe pileata4-4Common QuailCoturnix coturnix816-24Common SwiftApus apus-164816481648Desert CisticolaCisticola aridulus415191Dusky SunbirdCinnyris fuscus31191859Eastern Clapper LarkMirafra fasciolata33622EaytotherStenostira scita2-22Fariifiar ChatOenanthe familiaris1111Grey-backed CisticolaCisticola subruficapilla71311Grey-backed SparrowPasser domesticus444Common SwiftOenanthe familiaris111Grey-backed CisticolaCisticola subruficapilla71311Grey-back	Black-eared Sparrow-Lark	Eremopterix australis	80	134	1	1	216
Black-winged Stilt Himantopus himantopus 2 6 4 12 Bokmakierie Telophorus zeylonus 2 3 3 8 Bocted Eagle Hieraaetus pennatus 1 1 2 Cape Penduline Tit Anthoscopus minutus 5 9 8 5 27 Cape Sparrow Passer melanurus 15 24 16 12 67 Cape Teal Anas capensis 5 9 8 5 27 Cape Turtle Dove Streptopelia capicola - 4 4 Caped Wheatear Oenanthe pileata 4 - 4 Common Quail Coturnix coturnix 8 16 - 24 Common Swift Apus apus 1648 1648 1648 1648 1648 Desert Cisticola Cisticola aridulus 4 15 19 1 8 59 Eastern Clapper Lark Mirafra fasciolata 3 3 6 5 2	Blacksmith Lapwing	Vanellus armatus	1			1	2
Bokmakierie Telophorus zeylonus 2 3 3 8 Booted Eagle Hieraaetus pennatus 1 1 2 Cape Penduline Tit Anthoscopus minutus 5 9 8 5 27 Cape Sparrow Passer melanurus 15 24 16 12 67 Cape Tael Anas capensis 5 - 5 5 5 Cape Turtle Dove Streptopelia capicola - 4 4 Cappe Wheatear Oenanthe pileata 4 - 4 Common Quail Coturnix coturnix 8 16 - 24 Common Swift Apus apus - 1648 1648 1648 Desert Cisticola Cisticola aridulus 4 15 19 18 59 Eastern Clapper Lark Mirafra fasciolata 3 3 6 22 2 Familiar Chat Oenanthe familiaris 1 1 1 1 1648 59 164 <	Black-throated Canary	Crithagra atrogularis	1				1
Booted EagleHieraetus pennatus112Cape Penduline TitAnthoscopus minutus598527Cape SparrowPasser melanurus1524161267Cape TealAnas capensis5555Cape Turtle DoveStreptopelia capicola44Capped WheatearOenanthe pileata44Chat FlycatcherMelaenorris infuscatus1324201168Common QuailCoturnix coturnix81624Common SwiftApus apus164816481648Desert CisticolaCisticola aridulus41519Dusky SunbirdCinnyris fuscus311918Eastern Clapper LarkMirafra fasciolata336Egyptian GooseAlopochen aegyptiaca1111Grey-backed CisticolaCisticola subruficapilla71311Grey-backed Sparrow-LarkEremopterix verticalis58342321521160House SparrowPasser domesticus44444Karoo ChatEremoriela gregalis4444Karoo ChatGalerida magnirostris1788Lark-like BuntingEmberiza impetuani29930746125777Laughing DoveSpilopelia senegalensis2222Layard's Tit-Babb	Black-winged Stilt	Himantopus himantopus	2	6		4	12
Cape Penduline Tit Anthoscopus minutus 5 9 8 5 27 Cape Sparrow Passer melanurus 15 24 16 12 67 Cape Teal Anas capensis 5 5 5 5 Cape Turtle Dove Streptopelia capicola 4 4 Capped Wheatear Oenanthe pileata 4 4 Chat Flycatcher Melaenomis infuscatus 13 24 20 11 68 Common Quail Coturnix coturnix 8 16 24 24 Common Swift Apus apus 1648 1648 1648 1648 Desert Cisticola Cisticola aridulus 4 15 19 18 59 Eastern Clapper Lark Mirafra fasciolata 3 3 6 5 Egyptian Goose Alopochen aegyptiaca 1 4 5 Fainy Flycatcher Stenostira scita 2 2 160 House Sparrow Passer domesticus 4	Bokmakierie	Telophorus zeylonus	2	3		3	8
Cape Sparrow Passer melanurus 15 24 16 12 67 Cape Teal Anas capensis 5	Booted Eagle	Hieraaetus pennatus		1		1	2
Cape TealAnas capensis55Cape Turtle DoveStreptopelia capicola44Capped WheatearOenanthe pileata44Chat FlycatcherMelaenornis infuscatus1324201168Common QuailCoturnix coturnix81624Common SwiftApus apus164816481648Desert CisticolaCisticola aridulus41519Dusky SunbirdCinnyris fuscus311918Eastern Clapper LarkMirafra fasciolata336Egyptian GooseAlopochen aegyptiaca145Fairy FlycatcherStenostira scita222Familiar ChatOenanthe familiaris111Grey-backed CisticolaCisticola subruficapilla71311Grey-backed Sparrow-LarkEremopterix verticalis58342321521160House SparrowPasser domesticus4444Karoo ChatErmorela gregalis444Karoo Scrub RobinCerctrichas coryphoeus1111Lark-like BuntingEmberiza impetuani29930746125777Laughing DoveSpilopelia senegalensis2222Layard's Tit-BabblerCurruca layardi121212Layard's WarblerCurruca layardi1211	Cape Penduline Tit	Anthoscopus minutus	5	9	8	5	27
Cape Turtle DoveStreptopelia capicola44Capped WheatearOenanthe pileata44Chat FlycatcherMelaenornis infuscatus1324201168Common QuailCoturnix coturnix81624Common SwiftApus apus164816481648Desert CisticolaCisticola aridulus41519Dusky SunbirdCinnyris fuscus311918Eastern Clapper LarkMirafra fasciolata336Egyptian GooseAlopochen aegyptiaca145Fairy FlycatcherStenostira scita222Familiar ChatOenanthe familiaris111Grey-backed CisticolaCisticola subruficapilla71311Grey-backed Sparrow-LarkEremopterix verticalis58342321521160House SparrowPasser domesticus4444Karoo ChatEmarginata schlegelii96131341Karoo Scrub RobinCercotrichas coryphoeus1111Large-billed LarkGalerida magnirostris1718Lark-like BuntingEmberiza impetuani29930746125777Laughing DoveSpilopelia senegalensis2222Layard's Tit-BabblerCurruca layardi121212 <tr <td="">Layard's Warbler1<</tr>	Cape Sparrow	Passer melanurus	15	24	16	12	67
Capped WheatearOenanthe pileata44Chat FlycatcherMelaenornis infuscatus1324201168Common QuailCoturnix coturnix81624Common SwiftApus apus164816481648Desert CisticolaCisticola aridulus41519Dusky SunbirdCinnyris fuscus31191859Eastern Clapper LarkMirafra fasciolata3366Egyptian GooseAlopochen aegyptiaca1452Fairly FlycatcherStenostira scita222Familiar ChatOenanthe familiaris111Grey-backed CisticolaCisticola subruficapilla71311Grey-backed SparrowPasser domesticus444Karoo ChatErremorlea gregalis444Karoo ChatErremorlea gregalis111Lark-like BuntingEnctrichas coryphoeus111Lark-like BuntingEnberiza impetuani29930746125777Laughing DoveSpilopelia senegalensis2222Layard's Tit-BabblerCurruca layardi121212Layard's WarblerCurruca layardi1211	Cape Teal	Anas capensis	5				5
Chat Flycatcher Melaenorris infuscatus 13 24 20 11 68 Common Quail Coturnix coturnix 8 16 24 Common Swift Apus apus 1648 1648 1648 Desert Cisticola Cisticola aridulus 4 15 19 Dusky Sunbird Cinnyris fuscus 31 19 1 8 59 Eastern Clapper Lark Mirafra fasciolata 3 3 6 6 Egyptian Goose Alopochen aegyptiaca 1 4 5 5 Fairy Flycatcher Stenostira scita 2 2 2 2 Familiar Chat Oenanthe familiaris 1 1 1 1 Grey-backed Cisticola Cisticola subruficapilla 7 1 3 11 Grey-backed Sparrow-Lark Eremopterix verticalis 583 423 2 152 1160 House Sparrow Passer domesticus 4 4 4 4 4 4	Cape Turtle Dove	Streptopelia capicola				4	4
Common QuailCoturnix coturnix81624Common SwiftApus apus16481648Desert CisticolaCisticola aridulus41519Dusky SunbirdCinnyris fuscus31191859Eastern Clapper LarkMirafra fasciolata336Egyptian GooseAlopochen aegyptiaca145Fairy FlycatcherStenostira scita222Familiar ChatOenanthe familiaris111Grey-backed CisticolaCisticola subruficapilla71311Grey-backed Sparrow-LarkEremopterix verticalis58342321521160House SparrowPasser domesticus4444Karoo ChatEmarginata schlegelii96131341Karoo Scrub RobinCercotrichas coryphoeus1111Lark-like BuntingEmberiza impetuani29930746125777Laughing DoveSpilopelia senegalensis2222Layard's Tit-BabblerCurruca layardi1212121	Capped Wheatear	Oenanthe pileata	4				4
Common SwiftApus apus16481648Desert CisticolaCisticola aridulus41519Dusky SunbirdCinnyris fuscus31191859Eastern Clapper LarkMirafra fasciolata336Egyptian GooseAlopochen aegyptiaca145Fairy FlycatcherStenostira scita22Familiar ChatOenanthe familiaris111Grey-backed CisticolaCisticola subruficapilla71311Grey-backed Sparrow-LarkEremopterix verticalis58342321521160House SparrowPasser domesticus4444Karoo ChatErmaginata schlegelii96131341Karoo Scrub RobinCercotrichas coryphoeus1111Lark-like BuntingEmberiza impetuani29930746125777Laughing DoveSpilopelia senegalensis2222Layard's Tit-BabblerCurruca layardi121212Layard's WarblerCurruca layardi1211	Chat Flycatcher	Melaenornis infuscatus	13	24	20	11	68
Desert CisticolaCisticola aridulus41519Dusky SunbirdCinnyris fuscus31191859Eastern Clapper LarkMirafra fasciolata336Egyptian GooseAlopochen aegyptiaca145Fairy FlycatcherStenostira scita22Familiar ChatOenanthe familiaris111Grey-backed CisticolaCisticola subruficapilla71311Grey-backed Sparrow-LarkEremopterix verticalis58342321521160House SparrowPasser domesticus4444Karoo ChatEmarginata schlegelii96131341Karoo Scrub RobinCercotrichas coryphoeus1111Lark-like BuntingEmberiza impetuani29930746125777Laughing DoveSpilopelia senegalensis2222Layard's Tit-BabblerCurruca layardi1211	Common Quail	Coturnix coturnix	8	16			24
Dusky SunbirdCinnyris fuscus31191859Eastern Clapper LarkMirafra fasciolata336Egyptian GooseAlopochen aegyptiaca145Fairy FlycatcherStenostira scita22Familiar ChatOenanthe familiaris11Grey-backed CisticolaCisticola subruficapilla71311Grey-backed Sparrow-LarkEremopterix verticalis58342321521160House SparrowPasser domesticus4444Karoo ChatEmarginata schlegelii96131341Karoo Scrub RobinCercotrichas coryphoeus1111Lark-like BuntingEmberiza impetuani29930746125777Laughing DoveSpilopelia senegalensis2222Layard's Tit-BabblerCurruca layardi1211	Common Swift	Apus apus				1648	1648
Eastern Clapper LarkMirafra fasciolata336Egyptian GooseAlopochen aegyptiaca145Fairy FlycatcherStenostira scita22Familiar ChatOenanthe familiaris11Grey-backed CisticolaCisticola subruficapilla71311Grey-backed Sparrow-LarkEremopterix verticalis58342321521160House SparrowPasser domesticus444Karoo ChatEmarginata schlegelii96131341Karoo Long-billed LarkCerthilauda subcoronata1017102360Karoo Scrub RobinCercotrichas coryphoeus1111Large-billed LarkGalerida magnirostris1788Lark-like BuntingEmberiza impetuani29930746125777Laugard's Tit-BabblerCurruca layardi1211Layard's WarblerCurruca layardi1211	Desert Cisticola	Cisticola aridulus	4	15			19
Egyptian GooseAlopochen aegyptiaca145Fairy FlycatcherStenostira scita22Familiar ChatOenanthe familiaris11Grey-backed CisticolaCisticola subruficapilla71311Grey-backed Sparrow-LarkEremopterix verticalis58342321521160House SparrowPasser domesticus444Karoo ChatEmarginata schlegelii96131341Karoo Long-billed LarkCerthilauda subcoronata1017102360Karoo Scrub RobinCercotrichas coryphoeus1111Large-billed LarkGalerida magnirostris1788Lark-like BuntingEmberiza impetuani29930746125777Laugard's Tit-BabblerCurruca layardi1212121Layard's WarblerCurruca layardi1111	Dusky Sunbird	Cinnyris fuscus	31	19	1	8	59
Fairy FlycatcherStenostira scita22Familiar ChatOenanthe familiaris11Grey-backed CisticolaCisticola subruficapilla713Grey-backed Sparrow-LarkEremopterix verticalis5834232152House SparrowPasser domesticus44Karoo ChatEmarginata schlegelii961313Karoo Long-billed LarkCerthilauda subcoronata1017102360Karoo Scrub RobinCercotrichas coryphoeus1111Large-billed LarkGalerida magnirostris1782Lark-like BuntingEmberiza impetuani29930746125777Laughing DoveSpilopelia senegalensis2222Layard's Tit-BabblerCurruca layardi12111	Eastern Clapper Lark	Mirafra fasciolata		3		3	6
Familiar ChatOenanthe familiaris11Grey-backed CisticolaCisticola subruficapilla71311Grey-backed Sparrow-LarkEremopterix verticalis58342321521160House SparrowPasser domesticus444Karoo ChatEmarginata schlegelii96131341Karoo EremomelaEremomela gregalis444Karoo Long-billed LarkCerthilauda subcoronata1017102360Karoo Scrub RobinCercotrichas coryphoeus1111Large-billed LarkGalerida magnirostris1788Lark-like BuntingEmberiza impetuani29930746125777Laughing DoveSpilopelia senegalensis2222Layard's Tit-BabblerCurruca layardi121212Layard's WarblerCurruca layardi111	Egyptian Goose	Alopochen aegyptiaca	1			4	5
Grey-backed CisticolaCisticola subruficapilla71311Grey-backed Sparrow-LarkEremopterix verticalis58342321521160House SparrowPasser domesticus44Karoo ChatEmarginata schlegelii96131341Karoo ChatEremomela gregalis444Karoo Long-billed LarkCerthilauda subcoronata1017102360Karoo Scrub RobinCercotrichas coryphoeus1111Large-billed LarkGalerida magnirostris178Lark-like BuntingEmberiza impetuani29930746125777Laughing DoveSpilopelia senegalensis222Layard's Tit-BabblerCurruca layardi121212Layard's WarblerCurruca layardi111	Fairy Flycatcher	Stenostira scita	2				2
Grey-backed Sparrow-LarkEremopterix verticalis58342321521160House SparrowPasser domesticus44Karoo ChatEmarginata schlegelii96131341Karoo EremomelaEremomela gregalis444Karoo Long-billed LarkCerthilauda subcoronata1017102360Karoo Scrub RobinCercotrichas coryphoeus1111Large-billed LarkGalerida magnirostris178Lark-like BuntingEmberiza impetuani29930746125777Laughing DoveSpilopelia senegalensis222Layard's Tit-BabblerCurruca layardi1211	Familiar Chat	Oenanthe familiaris			1		1
House SparrowPasser domesticus44Karoo ChatEmarginata schlegelii96131341Karoo EremomelaEremomela gregalis44Karoo Long-billed LarkCerthilauda subcoronata1017102360Karoo Scrub RobinCercotrichas coryphoeus111Large-billed LarkGalerida magnirostris178Lark-like BuntingEmberiza impetuani29930746125777Laughing DoveSpilopelia senegalensis222Layard's Tit-BabblerCurruca layardi121212Layard's WarblerCurruca layardi111	Grey-backed Cisticola	Cisticola subruficapilla	7	1	3		11
Karoo ChatEmarginata schlegelii96131341Karoo EremomelaEremomela gregalis44Karoo Long-billed LarkCerthilauda subcoronata1017102360Karoo Scrub RobinCercotrichas coryphoeus111Large-billed LarkGalerida magnirostris178Lark-like BuntingEmberiza impetuani29930746125777Laughing DoveSpilopelia senegalensis222Layard's Tit-BabblerCurruca layardi121212Layard's WarblerCurruca layardi111	Grey-backed Sparrow-Lark	Eremopterix verticalis	583	423	2	152	1160
Karoo EremomelaEremomela gregalis44Karoo Long-billed LarkCerthilauda subcoronata1017102360Karoo Scrub RobinCercotrichas coryphoeus111Large-billed LarkGalerida magnirostris178Lark-like BuntingEmberiza impetuani29930746125Laughing DoveSpilopelia senegalensis222Layard's Tit-BabblerCurruca layardi121212Layard's WarblerCurruca layardi111	House Sparrow	Passer domesticus		4			4
Karoo Long-billed LarkCerthilauda subcoronata1017102360Karoo Scrub RobinCercotrichas coryphoeus111Large-billed LarkGalerida magnirostris178Lark-like BuntingEmberiza impetuani29930746125777Laughing DoveSpilopelia senegalensis222Layard's Tit-BabblerCurruca layardi121212Layard's WarblerCurruca layardi111	Karoo Chat	Emarginata schlegelii	9	6	13	13	41
Karoo Scrub RobinCercotrichas coryphoeus11Large-billed LarkGalerida magnirostris178Lark-like BuntingEmberiza impetuani29930746125777Laughing DoveSpilopelia senegalensis222Layard's Tit-BabblerCurruca layardi121212Layard's WarblerCurruca layardi111	Karoo Eremomela	Eremomela gregalis		4			4
Karoo Scrub RobinCercotrichas coryphoeus11Large-billed LarkGalerida magnirostris178Lark-like BuntingEmberiza impetuani29930746125777Laughing DoveSpilopelia senegalensis222Layard's Tit-BabblerCurruca layardi121212Layard's WarblerCurruca layardi111	Karoo Long-billed Lark	Certhilauda subcoronata	10	17	10	23	60
Large-billed LarkGalerida magnirostris178Lark-like BuntingEmberiza impetuani29930746125777Laughing DoveSpilopelia senegalensis222Layard's Tit-BabblerCurruca layardi121212Layard's WarblerCurruca layardi111	Karoo Scrub Robin	Cercotrichas coryphoeus	1				1
Lark-like BuntingEmberiza impetuani29930746125777Laughing DoveSpilopelia senegalensis222Layard's Tit-BabblerCurruca layardi121212Layard's WarblerCurruca layardi111	Large-billed Lark		1			7	8
Laughing DoveSpilopelia senegalensis22Layard's Tit-BabblerCurruca layardi1212Layard's WarblerCurruca layardi11	Lark-like Bunting	•	299	307	46		
Layard's Tit-BabblerCurruca layardi1212Layard's WarblerCurruca layardi11	•						
Layard's WarblerCurruca layardi11			12				
	-	-		1			
	Little Swift	Apus affinis				7	7







Mountain Wheatear	Myrmecocichla monticola	4	5	6	2	17
Namaqua Dove	Oena capensis	13	13	1	24	51
Namaqua Sandgrouse	Pterocles namaqua	549	650	105	105	1409
Pale-winged Starling	Onychognathus nabouroup	5			3	8
Pied Avocet	Recurvirostra avosetta		4			4
Pied Crow	Corvus albus	14	27	33	20	94
Pygmy Falcon	Polihierax semitorquatus	1				1
Red-billed Quelea	Quelea quelea	2			5	7
Red-billed Teal	Anas erythrorhyncha	2	1			3
Red-capped Lark	Calandrella cinerea				1	1
Rock Martin	Ptyonoprogne fuligula	1	1	1		3
Rufous-cheeked Nightjar	Caprimulgus rufigena				1	1
Rufous-eared Warbler	Malcorus pectoralis	26	28	12	19	85
Sabota Lark	Calendulauda sabota	13	14	2	7	36
Scaly-feathered Finch	Sporopipes squamifrons	2			2	4
Scaly-feathered Weaver	Sporopipes squamifrons		13			13
Short-toed Rock Thrush	Monticola brevipes	1				1
Sickle-winged Chat	Emarginata sinuata	5				5
Sociable Weaver	Philetairus socius		63	170	29	262
South African Shelduck	Tadorna cana	3	3			6
Southern Fiscal	Lanius collaris	5	1		2	8
Speckled Pigeon	Columba guinea	8	3	36		47
Spike-heeled Lark	Chersomanes albofasciata	57	79	106	49	291
Spotted Thick-knee	Burhinus capensis				1	1
Stark's Lark	Spizocorys starki	22	28	1	60	111
Three-banded Plover	Charadrius tricollaris				1	1
Tractrac Chat	Emarginata tractrac	8	5	14	4	31
Wattled Starling	Creatophora cinerea	2	29			31
Western Barn Owl	Tyto alba	1				1
White-rumped Swift	Apus caffer				50	50
Yellow Canary	Crithagra flaviventris	2		14	5	21
Yellow-bellied Eremomela	Eremomela icteropygialis	4	7	2	3	16
Total	72	1900	2041	635	2434	7010





10.3 APPENDIX 3: NON-PRIORITY SPECIES CONTACT DATA PER SEASON (VANTAGE POINT)

		Vantage Points							-
Common Name	Scientific Name	VP1	VP2	VP3	VP4	VP5	VP6	CVP	Total
Acacia Pied Barbet	Tricholaema leucomelas	1	11	1	6	1	1	2	23
African Hoopoe	Upupa africana		1						1
African Palm Swift	Cypsiurus parvus						1		1
African Pipit	Anthus cinnamomeus	3		3	1			3	10
Ant-eating Chat	Myrmecocichla formicivora	4	2	2	9		1	3	21
Black-chested Prinia	Prinia flavicans	6	10		5		6	3	30
Black-eared Sparrow-Lark	Eremopterix australis	9				11	2	96	118
Black-throated Canary	Crithagra atrogularis		1						1
Bokmakierie	Telophorus zeylonus		1	1	2	2	1		7
Booted Eagle	Hieraaetus pennatus		1						1
Cape Penduline Tit	Anthoscopus minutus	2	1		21		1	2	27
Cape Sparrow	Passer melanurus	11	5	2	21	2	1	6	48
Cape Turtle Dove	Streptopelia capicola		3						3
Capped Wheatear	Oenanthe pileata			3					3
Chat Flycatcher	Melaenornis infuscatus	9	2		24		4	6	45
Common Quail	Coturnix coturnix	3						5	8
Common Swift	Apus apus	1090	118	52	256	16	106	6	1644
Desert Cisticola	Cisticola aridulus	1	1		6		3	6	17
Dusky Sunbird	Cinnyris fuscus	3	15	9	12	4	4	1	48
Eastern Clapper Lark	Mirafra fasciolata				5			1	6
Egyptian Goose	Alopochen aegyptiaca							2	2
Fairy Flycatcher	Stenostira scita		1						1
Grey-backed Cisticola	Cisticola subruficapilla		6						6
Grey-backed Sparrow-Lark	Eremopterix verticalis	168	2	125	218	57	19	324	913
House Sparrow	Passer domesticus				4				4
Karoo Chat	Emarginata schlegelii	1	9	2	1	2	5		20
Karoo Eremomela	Eremomela gregalis				2				2
Karoo Long-billed Lark	Certhilauda subcoronata	3	15	10		5	15	4	52
Karoo Scrub Robin	Cercotrichas coryphoeus		1						1
Large-billed Lark	Galerida magnirostris		1	1					2
Lark-like Bunting	Emberiza impetuani	39	87	36	68	34	135	118	517
Layard's Tit-Babbler	Curruca layardi		3	2	4		1		10
Layard's Warbler	Curruca layardi						1		1
Mountain Wheatear	Myrmecocichla monticola	3	1				2	6	12
Namaqua Dove	Oena capensis	3	6	6	2	6	1	4	28
Namaqua Sandgrouse	Pterocles namaqua	326	27	178	153	69	135	450	1338
Pale-winged Starling	Onychognathus nabouroup			5					5
Pied Crow	Corvus albus	8	16	7	17	13	16	9	86
Red-billed Quelea	Quelea quelea	-	2		5	-	-	-	7
Red-capped Lark	Calandrella cinerea		-		1				1
Rock Martin	Ptyonoprogne fuligula				1	1	1		3
ROCK MARTIN									







Sabota Lark	Calendulauda sabota	3	8	2	5	3		1	22
Scaly-feathered Finch	Sporopipes squamifrons			2					2
Scaly-feathered Weaver	Sporopipes squamifrons				9				9
Sickle-winged Chat	Emarginata sinuata			3	2				5
Sociable Weaver	Philetairus socius	45	1		20			160	226
South African Shelduck	Tadorna cana							2	2
Southern Fiscal	Lanius collaris		1	3			3		7
Speckled Pigeon	Columba guinea	2						37	39
Spike-heeled Lark	Chersomanes albofasciata	46	10	35	27	15	29	21	183
Stark's Lark	Spizocorys starki	7	2	6	7	8	3	22	55
Tractrac Chat	Emarginata tractrac	2	6	8	3	4	3		26
Wattled Starling	Creatophora cinerea							24	24
White-rumped Swift	Apus caffer					50			50
Yellow Canary	Crithagra flaviventris	2	1	4		4	4		15
Yellow-bellied Eremomela	Eremomela icteropygialis	3	4		2		1	2	12
Total	57	1822	392	509	931	307	515	1336	5812





10.4 APPENDIX 4: SACNASP QUALIFICATION

