



Site Plan 1: Topographical Map showing the location of the proposed Thabazimbi Extension 75 project site (yellow polygon)

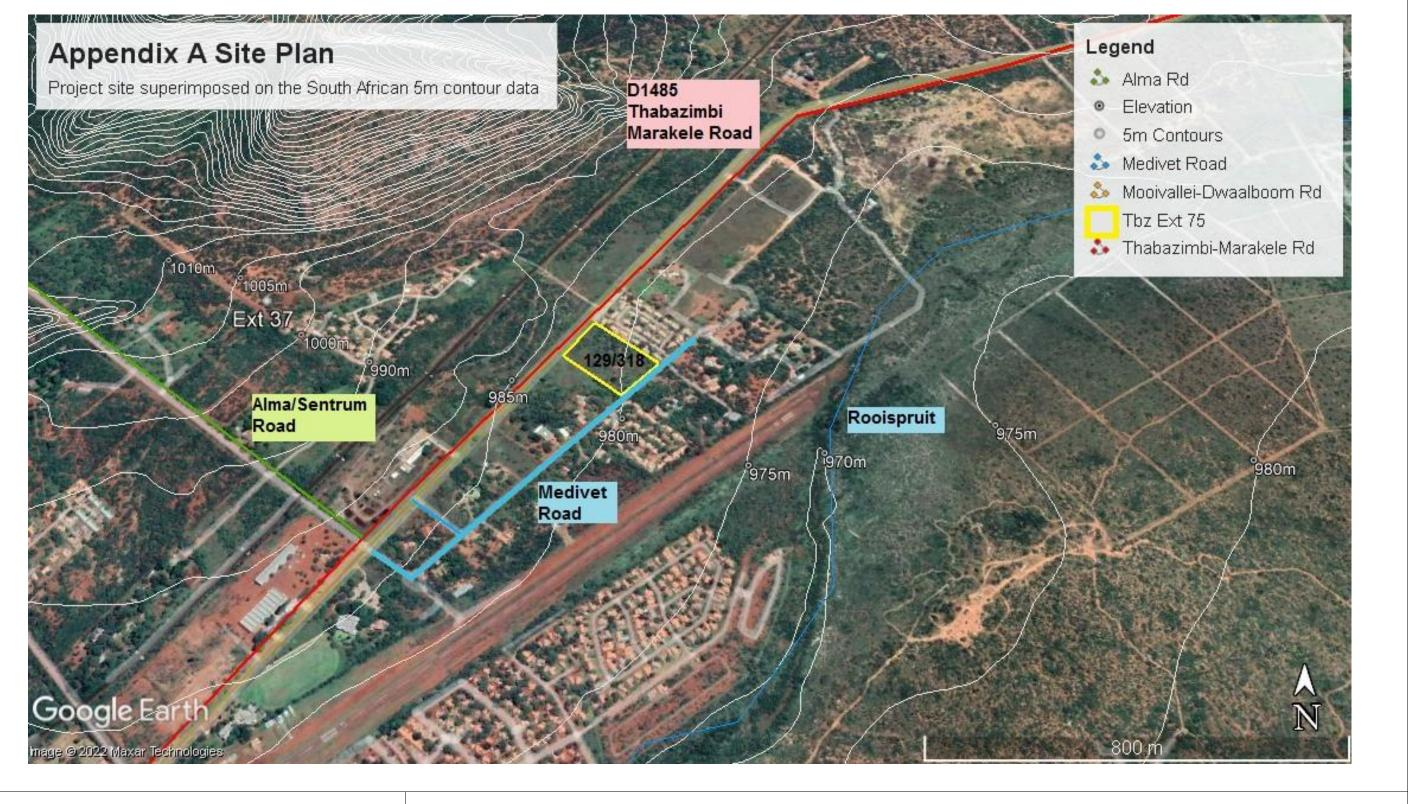




Site Plan 2: Main and access Roads in relation to proposed project site

D1485 Thabazimbi-Marakele Road 🧷 Proposed development





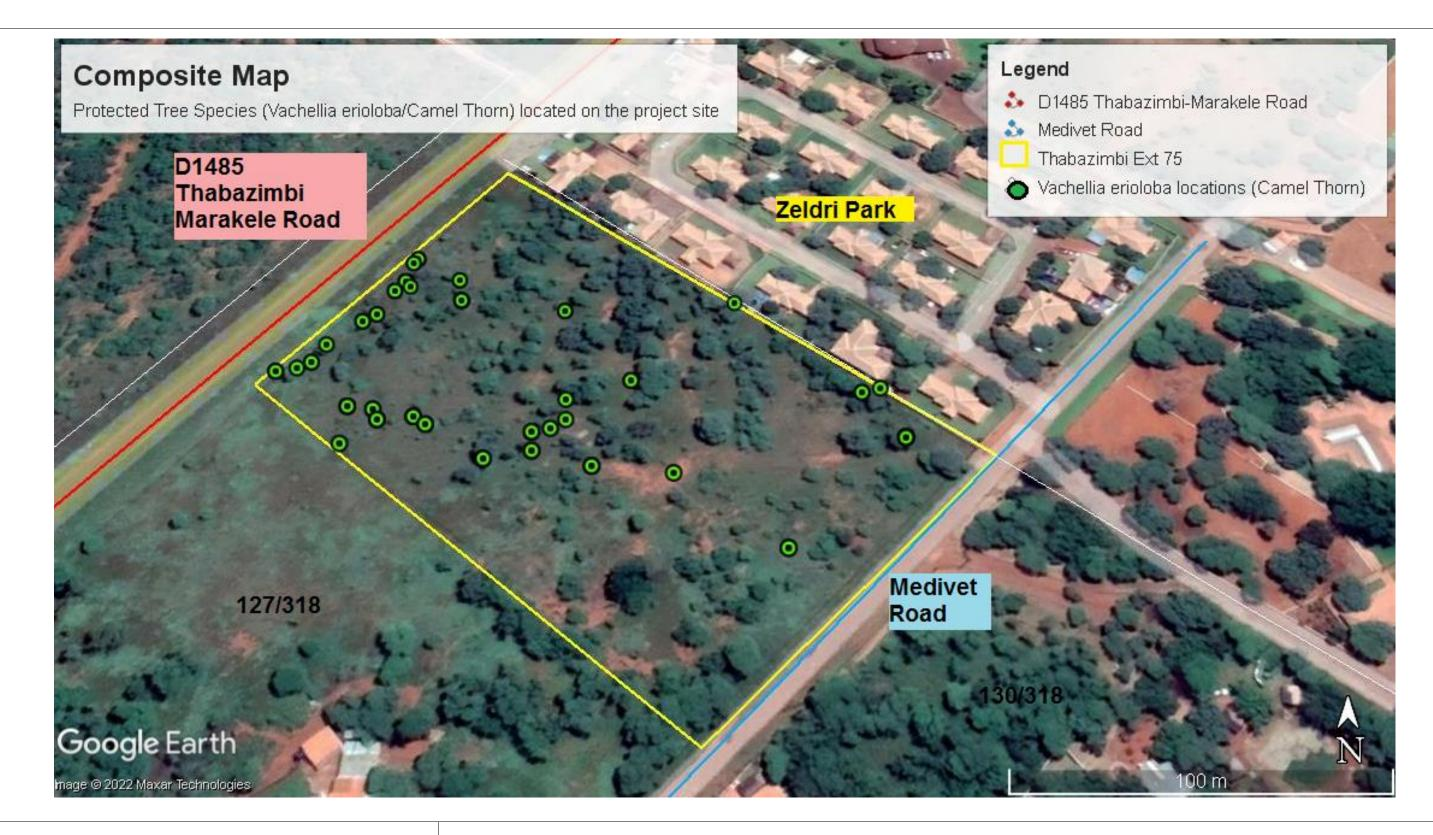


Site Plan 4: Project site (yellow polygon) superimposed on the SA 5m Contour Data and DWS River Data. The Rooispruit is located 450 meters east of the project site.



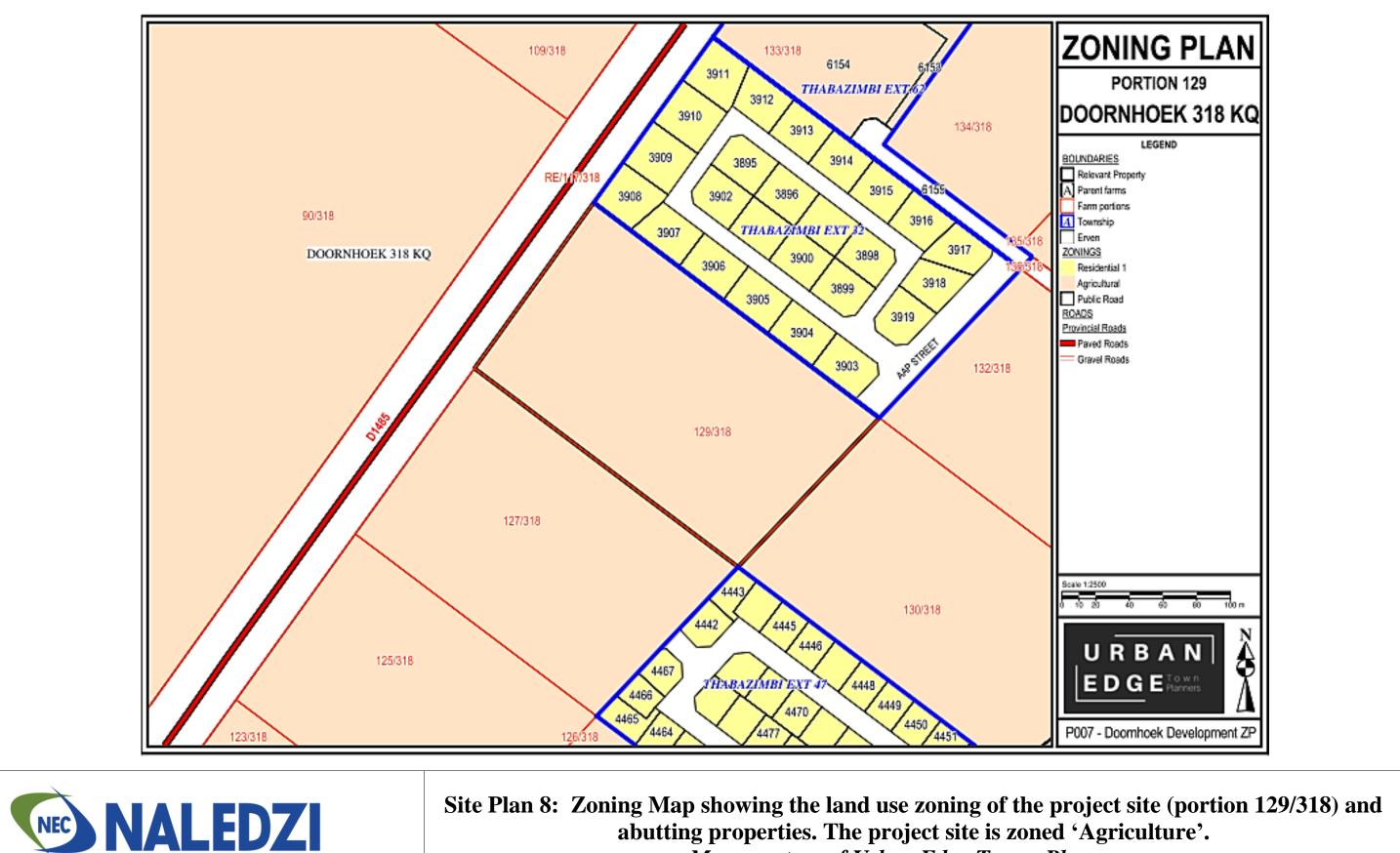


Site Plan 5: Project site (red polygon) superimposed on the Limpopo Critical Biodiversity areas of 2018 (i.e. 2019 Waterberg Bioregional Plan). The site falls within an Ecological Support Area (ESA1)



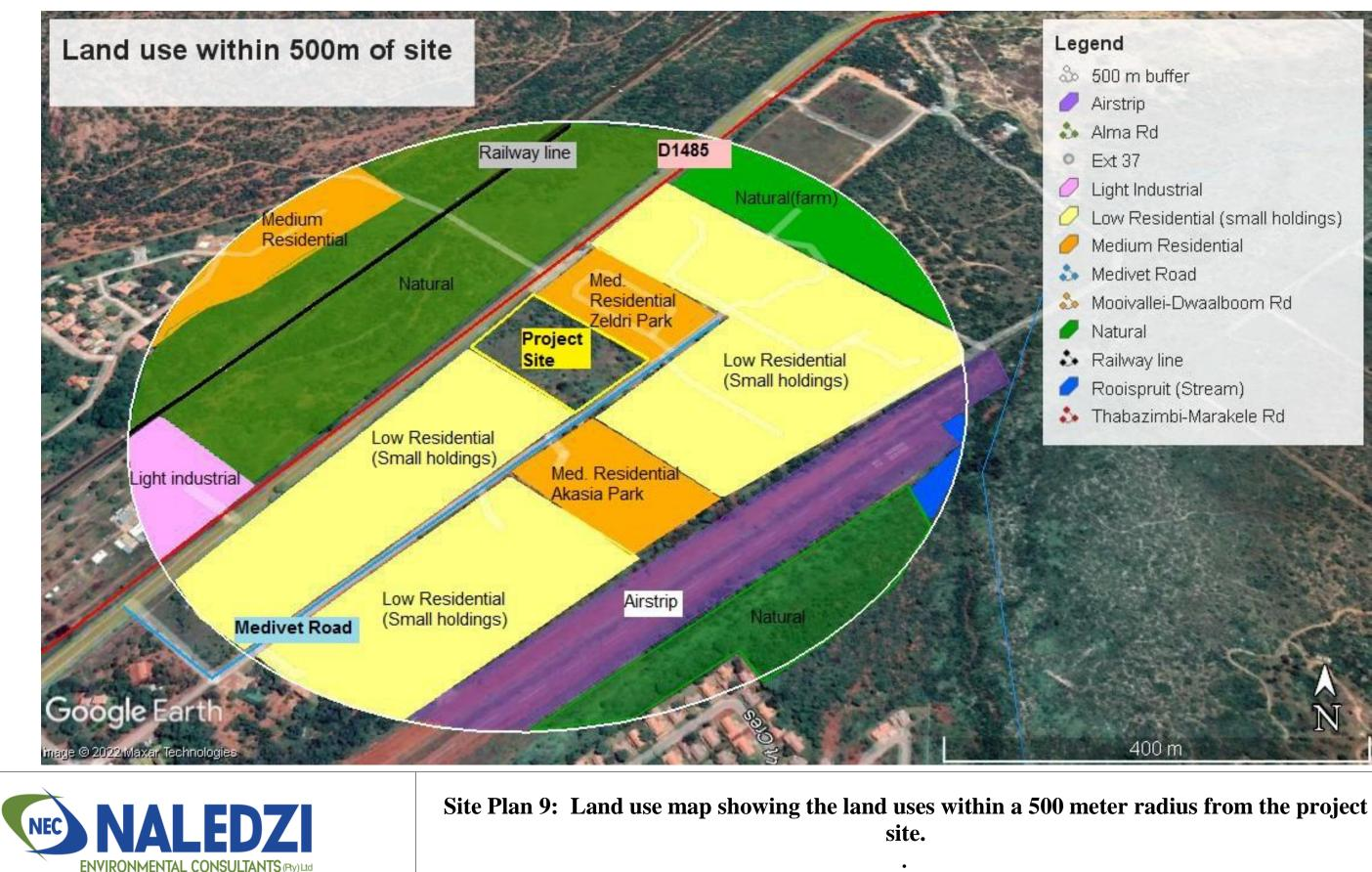


Site Plan 7: Location of protected tree species *Vachellia eroiloba* (Camel Thorn – green dots) on the project site (yellow polygon). The Camel Thorn's will be conserved as far as possible in the township layout and landscaping.



ENVIRONMENTAL CONSULTANTS (Pty) Ltd

Map courtesy of Urban Edge Towns Planners.



Legend ab 500 m buffer 🥖 Airstrip 🚴 Alma Rd • Ext 37 🥖 Light Industrial Low Residential (small holdings) Medium Residential 🔈 Medivet Road 🐎 Mooivallei-Dwaalboom Rd • Natural Railway line Rooispruit (Stream) 🚴 Thabazimbi-Marakele Rd 400 m