AVIFAUNAL SPECIALIST REPORT

9 x PV Facilities: Grid Infrastructure near Stilfontein, North-West Province STILFONTEIN GRID



January 2023

AFRIMAGE Photography (Pty) Ltd t/a: Chris van Rooyen Consulting VAT#: 4580238113 email: vanrooyen.chris@gmail.com Tel: +27 (0)82 4549570 cell

EXECUTIVE SUMMARY

The applicant, South Africa Mainstream Renewable Power Developments (Pty) Ltd, proposes the construction and operation of the nine (9) photovoltaic (PV) facilities with up to 150 MW generation capacity each, and associated infrastructure. The facilities will be known as the Stilfontein PV Cluster and is located in the City of Matlosana and JB Marks Local Municipalities and Dr Kenneth Kaunda District Municipality in the North West province. The cumulative assessment area, comprising the nine PV sites and associated grid infrastructure, is located approximately 13 km east of the town of Stilfontein along the N12. The cumulative assessment area is situated within a Renewable Energy Development Zone (REDZ) known as the Klerksdorp REDZ (REDZ10) and within the Central Strategic Transmission Corridor (STC).

The Stilfontein PV Cluster comprises nine proposed PV facilities, each with an assessment area of ~200 ha: Spoonbill (Project 1), Sunbird (Project 2), Swallow (Project 3), Snipe (Project 4), Shrike (Project 5), Stilfontein (Project 6), Sparrow (Project 7), Starling (Project 8) and Swift (Project 9).

The associated grid infrastructure for the whole Stilfontein Cluster will consist of the following:

- Nine 11-33/132kV on-site substations, each serving one PV facility. The proposed step-up substation facility will have a development footprint of up to 4 ha, with a 100 m wide buffer around each on-site substation to accommodate powerline tie-ins at any point of the substation and other associated activities. The substation will consist of an IPP portion (100m x 200m) and an Eskom portion (100m x 200m) that will make up the total 4 hectares assigned for the substation as per the assessment area. This report will cover the Eskom portion, as the IPP portion is covered in the facility avifaunal report as part of a separate environmental authorisation application. Two alternative locations are identified for each substation from which a preferred will be selected.
- 11-33kV underground cabling and overhead power lines between the PV facilities and the on-site substations;
- One 132/400kV Main Transmission Substation (MTS). The proposed step-up MTS will be developed within a ~36 ha development area that is buffered by a 100 m wide powerline buffer interconnection area around the MTS substation to accommodate 132 kV powerline tie-ins at any point of the MTS.
- 132kV above ground powerlines from the 11-33/132kV on-site substations to the 132/400kV MTS;
- 400kV Loop In / Loop Out powerlines from the MTS to connect to the existing 400kV PLUTO / HERMES

 and 2 powerlines. A total area of ~215 ha, located between the two existing Hermes/Pluto 400 kV lines
 east and west of MTS, was assessed to allow flexibility for the proposed 400 kV Loop in Loop out
 transmission line to the existing Hermes/Pluto 1 and Hermes/Pluto 2 lines. The exact point of the Loop in
 Loop out will be advised by Eskom due to the highly technical nature of the interconnection.
- Offices, including ablutions with septic / conservancy tank sewage treatment infrastructure;
- Material laydown areas (temporary for construction phase and permanent for operation phase).

This report discusses all proposed grid infrastructure. Project-specific descriptions and impacts applicable to the current application are provided in Appendix D.

1 POTENTIAL IMPACTS

The potential impacts on priority avifauna identified in the course of the study are:

Construction Phase

 Displacement of certain priority avifaunal species due to disturbance associated with the construction of the Eskom-side substations, associated 132kV overhead lines, the MTS and associated 400kV LILO overhead lines. • Displacement of certain priority avifaunal species due to habitat transformation associated with the construction of the Eskom-side substations, associated 132kV overhead lines, the MTS and associated 400kV LILO overhead lines.

Operational Phase

- Mortality of certain avifaunal priority species due to collisions with the 132kV and 400kV LILO overhead lines.
- Mortality of certain avifaunal priority species due to electrocutions in the Eskom-side substations and in the MTS
- Mortality of certain avifaunal priority species due to electrocutions on the 132kV overhead lines.

Decommissioning Phase

 Displacement of certain priority avifaunal species due to disturbance associated with the dismantling of the Eskom-side substations, associated 132kV overhead lines, the MTS and associated 400kV LILO overhead lines.

2 ENVIRONMENTAL SENSITIVITIES

The surveys at the assessment area revealed a White-backed Vulture roost on the Hermes/Pluto 400kV 2 overhead line. It is highly likely that the vultures use both the Hermes/Pluto high voltage lines in the assessment areas to periodically roost on, probably more so during the non-breeding season between December and March, when they tend to wander widely from breeding areas in the savanna biome further to the west and north-west in the North West Province.

3 IMPACT ASSESSMENT

The table below provides a summarised assessment of the impact ratings for the Eskom-side substation and associated 132kV grid connections (impacts are identical for all substations).

Impact	Significance rating prior to mitigation	Significance rating post mitigation	Affected priority species
Displacement of certain priority avifaunal species due to disturbance associated with the construction of the Eskom-side substation and associated 132kV overhead line. Displacement of certain priority avifaunal species due to habitat transformation associated with the construction of the Eskom- side substation and associated 132kV overhead line	LOW	VERY LOW	Black-winged Kite Gabar Goshawk Greater Kestrel Helmeted Guineafowl Lanner Falcon Northern Black Korhaan Pied Crow Spotted Eagle-Owl White-backed Vulture Amur Falcon Black-headed Heron Black-headed Heron Black-winged Kite Common Buzzard Gabar Goshawk Greater Kestrel Hadada Ibis Helmeted Guineafowl Lanner Falcon Lesser Kestrel Northern Black Korhaan Spotted Eagle-Owl Western Cattle Egret White-backed Vulture
Mortality of certain avifaunal priority species due to collisions with 132kV overhead lines	MEDIUM	VERY LOW	Black-headed Heron Egyptian Goose Hadada Ibis Northern Black Korhaan White-backed Vulture

Impact	Significance rating prior to mitigation	Significance rating post mitigation	Affected priority species
Mortality of certain avifaunal priority species due to electrocutions in the Eskom- side substation	LOW	VERY LOW	Amur Falcon Black-headed Heron Black-winged Kite Common Buzzard Egyptian Goose Greater Kestrel Hadada Ibis Helmeted Guineafowl Lanner Falcon Lesser Kestrel Pied Crow Spotted Eagle-Owl
Mortality of certain avifaunal priority species due to electrocutions on the 132kV overhead lines.	HIGH	LOW	White-backed Vulture
Displacement of certain priority avifaunal species due to disturbance associated with the dismantling of the Eskom-side substation and associated 132kV overhead line.	LOW	VERY LOW	Black-winged Kite Gabar Goshawk Greater Kestrel Helmeted Guineafowl Lanner Falcon Northern Black Korhaan Pied Crow Spotted Eagle-Owl White-backed Vulture

4 MANAGEMENT ACTIONS

The following management actions for the Eskom-side substations and associated 132kV grid connections (actions are identical) are proposed:

Construction phase

- Construction activity should be restricted to the immediate footprint of the infrastructure as far as possible.
- Access to the remainder of the site should be strictly controlled to prevent unnecessary disturbance of priority species.
- Measures to control noise and dust should be applied according to current best practice in the industry.
- Maximum use should be made of existing access roads as far as practically possible and the construction of new roads should be kept to a minimum.
- The mitigation measures proposed by the botanical/biodiversity specialist must be strictly enforced.

Operational phase

- Eskom-side substations: Due to the complicated design of the substation hardware, pro-active mitigation in the form of insulation of all live components is not a practical option. Instead, the situation must be monitored, and should electrocutions of priority species be recorded, reactive mitigation could be applied in the form of insulation of relevant live components. This is an acceptable approach because Red List priority species are unlikely to frequent the switching station and substation and be electrocuted.
- Eskom approved Bird Flight Diverters must be installed on the entire 132kV grid connection, on the earthwire, according to the applicable Eskom standard at the time
- The final Eskom approved pole design must be vulture-friendly and must be signed off by the avifaunal specialist.

De-commissioning phase

• Decommissioning activity should be restricted to the immediate footprint of the infrastructure.

- Access to the remainder of the site should be strictly controlled to prevent unnecessary disturbance of priority species.
- Measures to control noise and dust should be applied according to current best practice in the industry.

5 REASONED OPINION

The assessment area and immediate environment is classified as **Low and Medium** sensitivity for terrestrial animals according to the Terrestrial Animal Species Theme of the National Web-Based Environmental Screening Tool. The medium sensitivity classification is not linked to avifauna, but rather terrestrial sensitivity since no specific avifaunal features or buffer sensitivities were identified according to the database.

The virtual absence of species of conservation concern (SCC) was confirmed during the project site surveys¹. However, White-backed Vulture (SA Status Endangered) was recorded in the assessment area roosting on the high voltage lines running through the site. This was the only SCC recorded during surveys, but based on the criteria in the Protocol, the study area should therefore be classified as **High** sensitivity due to the presence of an SCC. However, the potential impact on White-backed Vultures can be effectively mitigated, primarily through the use of bird-friendly designs for the 132kV overhead lines and the marking of the 132kV and/or 400kV overhead lines with Bird Flight Diverters.

6 IMPACT STATEMENT

It is recommended that the Eskom-side on-site substation and associated 132kV grid connection are authorised, on condition that the proposed mitigation measures as detailed in the Impact Tables and the EMPr (Appendix D) are strictly implemented.

¹ As defined in the Protocol for the specialist assessment and minimum report content requirements for environmental impacts on terrestrial animal species (Government Gazette No 43855, 30 October 2020), namely listed on the:

IUCN Red List of Threatened Species or

[•] South Africa's National Red List website as Critically Endangered, Endangered or Vulnerable

Minimum report requirements listed in the Protocol for the specialist assessment and minimum report content requirements for environmental impacts on terrestrial animal species (Government Gazette No 43855, 30 October 2020)

(Government Gazette No 43855, 30 October 20	20)
Contact details and relevant experience as well as the SACNASP Registration number of the specialist preparing the assessment including a curriculum vitae;	Appendix A
A signed statement of independence by the specialist;	Appendix B
A statement on the duration, date and season of the site inspection and the relevance of the season to the outcome of the assessment;	Section 2
A description of the methodology used to undertake the site sensitivity verification, impact assessment and site inspection, including equipment and modelling used where relevant;	Section 2 and Appendix E
A description of the mean density of observations/number of sample sites per unit area and the site inspection observations;	Section 4
A description of the assumptions made and any uncertainties or gaps in knowledge or data;	Section 2
The location of areas not suitable for development and to be avoided during construction where relevant;	Section 5
Impact management actions and impact management outcomes proposed by the specialist for inclusion in the Environmental Management Programme (EMPr);	Appendix D
A reasoned opinion, based on the findings of the specialist assessment, regarding the acceptability or not of the development and if the development should receive approval or not, related to the specific theme being considered, and any conditions to which the opinion is subjected if relevant; and	Section 12
A motivation must be provided if there were any development footprints identified as per paragraph 2.2.12 above that were identified as having "low" or "medium" terrestrial animal species sensitivity and were not considered. appropriate.	Section 5

Contents

E)	XECUI	TVE SUMMARY	2	
	1	POTENTIAL IMPACTS		2
1	Int	roduction	11	
	1.1	Scope, Purpose and Objectives of this Specialist Report		11
	1.2	Terms of Reference		11
2	Ap	proach and Methodology	14	
	2.1	Information Sources		16
	2.2	Assumptions, Knowledge Gaps and Limitations		17
3	Le	gislative and Permit Requirements	18	
	3.1	Legislative Framework		18
4	Ba	seline Environmental Description	20	
	4.1	General Description		20
5	lde	entification of Environmental Sensitivities	27	
	5.1	Sensitivities identified by the National Web-Based Environmental Screening Tool		27
	5.2	Specialist Sensitivity Analysis and Verification		29
	5.3	Existing Hermes/Pluto 400kV 1 & 2 high voltage lines: Medium sensitivity		29
6	lss	sues, Risks and Impacts	29	
	6.1	Identification of Potential Impacts/Risks		29
7	Im	pact Assessment	30	
	7.1	Construction phase		30
	7.2	Operational phase		31
	Deco	ommissioning phase		34
	7.3	No-go option		34
8	Im	pact rating methodology	34	
9	Im	pact rating	36	
10		vironmental Management Programme Inputs		
11) Er		36	
	I CL	JMULATIVE IMPACTS	36	
12	I CL 2 Fir	JMULATIVE IMPACTS	36 39	
12	1 Cl 2 Fir 12.1	JMULATIVE IMPACTS nal Specialist Statement and Authorisation Recommendation Statement and Reasoned Opinion	36 39	39
12 13	1 Cl 2 Fir 12.1 3 Re	JMULATIVE IMPACTS nal Specialist Statement and Authorisation Recommendation Statement and Reasoned Opinion	36 39 40	39
12 13 Al	I CL 2 Fir 12.1 3 Re PPEND	JMULATIVE IMPACTS nal Specialist Statement and Authorisation Recommendation Statement and Reasoned Opinion oferences	36 39 40 41	39
12 13 Al	I CL 2 Fir 12.1 3 Re PPENE	JMULATIVE IMPACTS nal Specialist Statement and Authorisation Recommendation Statement and Reasoned Opinion	36 39 40 41 50	39
12 13 Al Al	I CL 2 Fir 12.1 3 Re PPENC PPENC	JMULATIVE IMPACTS nal Specialist Statement and Authorisation Recommendation Statement and Reasoned Opinion oferences DIX A – SPECIALIST EXPERTISE DIX B: DECLARATION	36 39 40 41 50 53	39
12 13 Al Al	1 CU 2 Fir 12.1 3 Re PPENE PPENE PPENE	JMULATIVE IMPACTS hal Specialist Statement and Authorisation Recommendation Statement and Reasoned Opinion eferences DIX A – SPECIALIST EXPERTISE DIX B: DECLARATION DIX C1: SPECIES LIST FOR BROADER AREA.	36 39 40 41 50 53 61	39
12 13 Al Al Al	1 CU 2 Fir 12.1 3 Re PPENE PPENE PPENE	JMULATIVE IMPACTS anal Specialist Statement and Authorisation Recommendation Statement and Reasoned Opinion offerences DIX A – SPECIALIST EXPERTISE DIX B: DECLARATION DIX C1: SPECIES LIST FOR BROADER AREA DIX C1: SPECIES LIST FOR BROADER AREA DIX D: IMPACT RATINGS ESKOM-SIDE OF STILFONTEIN SUBSTATION AND 132kV GRID CONNECTION	36 39 40 41 50 53 61 61	
12 13 Al Al Al	I CL 2 Fir 12.1 3 Re PPENE PPENE PPENE Ba	JMULATIVE IMPACTS mal Specialist Statement and Authorisation Recommendation Statement and Reasoned Opinion offerences DIX A – SPECIALIST EXPERTISE DIX B: DECLARATION. DIX B: DECLARATION. DIX C1: SPECIES LIST FOR BROADER AREA. DIX C1: SPECIES LIST FOR BROADER AREA. DIX D: IMPACT RATINGS ESKOM-SIDE OF STILFONTEIN SUBSTATION AND 132kV GRID CONNECTION aseline aspects.	36 39 40 41 50 53 61 61	61
12 13 Al Al Al	I CU 2 Fir 12.1 3 Re PPEND PPEND PPEND Ba 1.1 1.2	JMULATIVE IMPACTS mal Specialist Statement and Authorisation Recommendation Statement and Reasoned Opinion eferences DIX A – SPECIALIST EXPERTISE DIX B: DECLARATION DIX B: DECLARATION DIX C1: SPECIES LIST FOR BROADER AREA. DIX D: IMPACT RATINGS ESKOM-SIDE OF STILFONTEIN SUBSTATION AND 132kV GRID CONNECTION miseline aspects. Natural habitat	36 39 40 41 50 53 61 61	61
12 13 AI AI AI 1	I CL 2 Fir 12.1 3 Re PPENC PPENC PPENC Ba 1.1 1.2 Se	JMULATIVE IMPACTS nal Specialist Statement and Authorisation Recommendation	36 39 40 41 50 53 61 61 61 61 62	61 61

	3.2	Operational Phase	. 62		
	3.3	Decommissioning Phase	. 63		
4	ę	Selection of preferred substation location65			
5	I	mpact statement			
Ap	pen	dix D1: Environmental Management Programme for ESKOM-side Substations & 132kV overhead lines			
AF	PEN	NDIX E: SITE SENSITIVITY VERIFICATION REPORT			
Sľ	TE S	ENSITIVITY VERIFICATION REPORT			
1.	1. Introduction				
2.	N	Nethodology			
3.	F	Results of site assessment71			
	3.1	Avifauna	. 72		
	3.2	Receiving environment	. 73		
4.	E	Environmental sensitivities			
5.	(Conclusions			
Ap	pen	dix E1: Bird species list for the broader area			

List of Figures

Figure 1: Map of the proposed Stilfontein PV Cluster and associated grid connection infrastructure	13
Figure 2: Area covered by the broader area (2 x SABAP2 pentad grid cells = green squares)	15
Figure 3: The location of the drive transects (blue) relative to the proposed Stilfontein PV Cluster grid infrastructure.	15
Figure 4: Open woodland habitat in the proposed assessment area	21
Figure 5: A large Vachellia sp. tree with sparrow-weaver bird nests in the open woodland of the proposed assessment area.	22
Figure 6: Cement water trough in assessment area.	23
Figure 7: Cement water reservoir in the assessment area	23
Figure 8: White-backed vultures roosting on the Hermes – Pluto 1 400kV transmission line the assessment area.	
Figure 9: The National Web-Based Environmental Screening Tool map of the project site, indicating sensitivities for the Terrestrial Animal Species theme. The low and medium sensitivity is not related to avifauna, but rather terrestrial sensitivity since no specific avifaunal features or buffer sensitivities were identified according to the database.	28
Figure 10: The location of a White-backed Vulture powerline roost on the Hermes/Pluto 400kV 2 overhead line.	29
Figure 11: The top 10 collision prone bird species in South Africa, in terms of reported incidents contained the Eskom/Endangered Wildlife Trust Strategic Partnership central incident register 1996 – 2014 (EWT unpublished data)	
Figure 12: Stilfontein Solar Facilities Cluster - cumulative projects (Source: DFFE Q3 2022 REEA database	

List of Tables

Table 1: International agreements and conventions which South Africa is party to, and which are relevant tothe conservation of avifauna.18
Table 2: Powerline priority species occurring in the broader area with a medium to high likelihood of regular occurrence in the assessment area
Table 3: Powerline priority species recorded during surveys at the assessment area. Includes species with low likelihood of regular occurrence. 27
Table 4: Criteria used to determine the consequence of the impact 34
Table 5: Method used to determine the consequence score 35
Table 6: Probability classification
Table 7: Impact significance ratings 35
Table 8: Impact status and confidence classification 36
Table 9: Renewable energy projects within a 30km radius around the Stilfontein PV Cluster facilities (Source: DFFE Q3 2022 REEA database)

List of Abbreviations

BA	Basic Assessment
BGIS	Biodiversity Geographic Information System
BLSA	BirdLife South Africa
DFFE	Department of Forestry, Fisheries and the Environment
EIA	Environmental Impact Assessment
EMPr	Environmental Management Programme
IBA	Important Bird Area
IKA	Index of Kilometric Abundance
IUCN	International Union for Conservation of Nature
LILO	Loop-in Loop-out
NEMA	National Environmental Management Act (Act 107 of 1998, as amended)
OHL	Overhead Line
PV	Photovoltaic
REDZs	Renewable Energy Development Zones
SABAP 1	South African Bird Atlas Project 1
SABAP 2	South African Bird Atlas Project 2
SACNASP	South African Council for Natural and Scientific Professions
SANBI	South African Biodiversity Institute
SAPAD	South Africa Protected Areas Database

Glossary

Definitions	
PV site	The area comprising an individual proposed PV site.
Broader area	A consolidated data set for the pentads where the project site is located.
Assessment area	The combined area containing the nine Stilfontein PV Cluster solar projects, the Eskom-side substations with the associated 132kV grid connections, the Main Transmission Substation (MTS) and associated double Loop in – Loop out transmission lines to the Hermes/Pluto 1 and Hermes/Pluto 2, 400kV Overhead Lines.
Stilfontein PV Cluster	The nine proposed Stilfontein PV projects.
Priority species	Priority species are defined as species which could potentially be impacted by powerline collisions or electrocutions, based on their morphology. Larger birds, particularly raptors and vultures, are more vulnerable to electrocution as they are more likely to bridge the clearances between electrical components than smaller birds. Large terrestrial species and certain waterbirds with high wing loading are less manoeuvrable than smaller species and are therefore more likely to collide with overhead lines.

1 INTRODUCTION

The applicant, South Africa Mainstream Renewable Power Developments (Pty) Ltd, proposes the construction and operation of the nine (9) photovoltaic (PV) facilities with up to 150 MW generation capacity each, and associated infrastructure. The facilities will be known as the Stilfontein PV Cluster and is located in the City of Matlosana and JB Marks Local Municipalities and Dr Kenneth Kaunda District Municipality in the North West province. The assessment area, comprising the nine PV sites and associated grid infrastructure, is located approximately 6 km east of the town of Stilfontein along the N12. The assessment area is situated within a Renewable Energy Development Zone (REDZ) known as the Klerksdorp REDZ (REDZ10) and within the Central Strategic Transmission Corridor (STC).

The Stilfontein PV Cluster comprises nine proposed PV facilities, each with an assessment area of ~200 ha: Spoonbill (Project 1), Sunbird (Project 2), Swallow (Project 3), Snipe (Project 4), Shrike (Project 5), Stilfontein (Project 6), Sparrow (Project 7), Starling (Project 8) and Swift (Project 9).

The associated grid infrastructure for the whole Stilfontein Cluster will consist of the following (see Figure 1).

- Nine 11-33/132kV substations, each serving one PV facility. The proposed step-up substation facility will have a development footprint of up to 4 ha, with a 100 m wide buffer around each substation to accommodate powerline tie-ins at any point of the substation and other associated activities. The substation will consist of an IPP portion (100m x 200m) and an Eskom portion (100m x 200m) that will make up the total 4 hectares assigned for the substation as per the assessment area. This report will cover the Eskom portion, as the IPP portion is covered in the facility avifaunal report as part of a separate environmental authorisation application. Two alternative locations are identified for each substation from which a preferred will be selected.
- 11-33kV underground cabling and overhead power lines between the PV facilities and the substations;
- One 132/400kV Main Transmission Substation (MTS). The proposed step-up MTS will be developed within a ~36 ha development area that is buffered by a 150 m wide powerline buffer interconnection area around the MTS substation to accommodate 132 kV powerline tie-ins at any point of the MTS.
- 132kV above ground powerlines from the 11-33/132kV on-site substations to the 132/400kV MTS;
- 400kV Loop In / Loop Out powerlines from the MTS to connect to the existing 400kV PLUTO / HERMES 1 and 2 powerlines. A total area of ~215 ha, located between the two existing Hermes/Pluto 400 kV lines east and west of MTS, was assessed to allow flexibility for the proposed 400 kV Loop in Loop out transmission line to the existing Hermes/Pluto 1 and Hermes/Pluto 2 lines. The exact point of the Loop in Loop out will be advised by Eskom due to the highly technical nature of the interconnection.
- Offices, including ablutions with septic tank sewage treatment infrastructure;
- Material laydown areas (temporary for construction phase and permanent for operation phase).

This report discusses all proposed grid infrastructure. Project-specific descriptions and impacts applicable to the current application are provided in Appendix D.

1.1 Scope, Purpose and Objectives of this Specialist Report

The purpose of the report is to assess the potential impacts on priority avifaunal species of each Eskom-side of the 11-33/132kV on-site substation and associated 132kV grid connection, and the new 132/400kV MTS and associated 400kV LILO overhead lines, and to recommend measures for the mitigation of identified impacts.

1.2 Terms of Reference

The terms of reference for the Specialist Report are as follows:

- Describe the affected environment from an avifaunal perspective.
- Discuss gaps in baseline data and other limitations.
- Describe the methodology that was used for the field surveys.
- Compare the site sensitivity recorded in the field with the sensitivity classification in the DFFE National Screening Tool and adjust if necessary.
- Provide an overview of all applicable legislation.
- Provide an overview of assessment methodology.
- Identify and assess the potential impacts of the proposed development on avifauna.
- Provide sufficient mitigation measures to include in the Environmental Management Programme (EMPr).
- Conclude with an impact statement.

See Figure 1 for the area covered by the proposed Stilfontein PV Cluster and associated infrastructure.

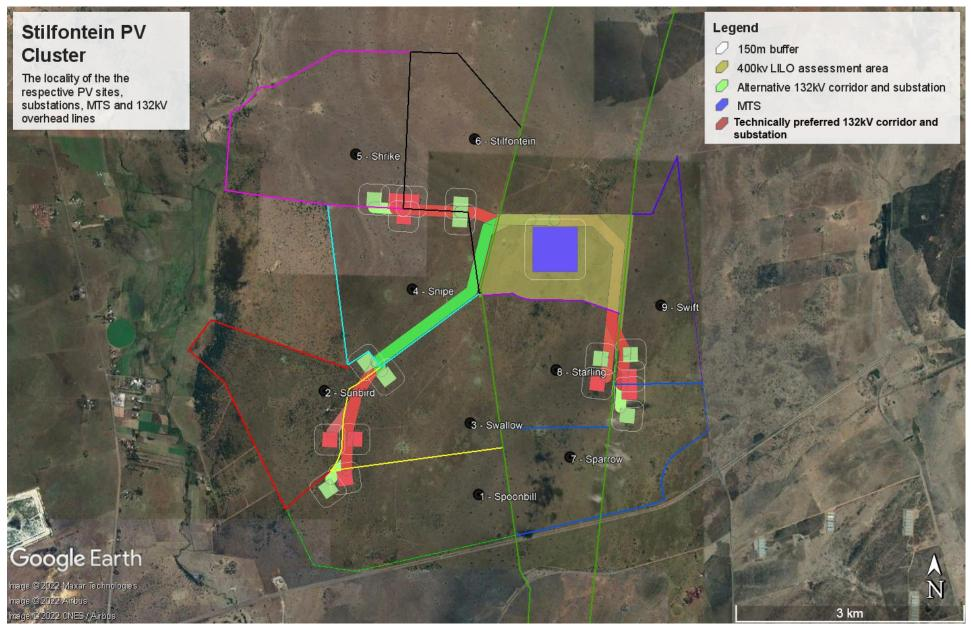


Figure 1: Map of the proposed Stilfontein PV Cluster and associated grid connection infrastructure.

2 APPROACH AND METHODOLOGY

The below approach was followed to conduct this study:

- Bird distribution data of the Southern African Bird Atlas Project 2 (SABAP 2) was obtained from the
 FitzPatrick Institute of African Ornithology, University of Cape Town, to ascertain which species occurs
 within the broader area i.e., within a block consisting of 2 pentad grid cells within which the proposed
 project is situated. A pentad grid cell covers 5 minutes of latitude by 5 minutes of longitude (5'x 5'). Each
 pentad is approximately 8 x 7.6 km. To date, a total of 89 full protocol lists (i.e., surveys lasting a minimum
 of two hours each) have been completed for this area. In addition, 22 ad hoc protocol lists (i.e., surveys
 lasting less than two hours but still yielding valuable data) have been completed.
- The national threatened status of all priority species was determined with the use of the most recent edition of the Red Data Book of Birds of South Africa (Taylor *et al.* 2015), and the latest authoritative summary of southern African bird biology (Hockey *et al.* 2005).
- The global threatened status of all priority species was determined by consulting the (2022.2) IUCN Red List of Threatened Species (http://www.iucnredlist.org/).
- A classification of the vegetation types in the assessment area was obtained from the Atlas of Southern African Birds 1 (SABAP 1) (Harrison *et al.* 1997) and the National Vegetation Map (2012 beta2) from the South African National Biodiversity Institute website (Mucina & Rutherford 2006 & http://bgisviewer.sanbi.org).
- The Important Bird Areas of Southern Africa (Marnewick *et al.* 2015) was consulted for information on potentially relevant Important Bird Areas (IBAs).
- Satellite imagery (Google Earth ©2021) was used in order to view the broader assessment area on a landscape level and to help identify sensitive bird habitat.
- The South African National Biodiversity BGIS map viewer was used to determine the locality of the proposed site relative to National Protected Areas.
- The DFFE National Screening Tool was used to determine the assigned avian sensitivity of the proposed assessment area.
- An on-site Site Sensitivity Verification (SSV) survey was conducted on 03 February 2022. The assessment area was inspected with a 4x4 vehicle and on foot. All birds were recorded.
- Additional on-site surveys were conducted from 9-10 February 2022 at the assessment area, based on the best practice guidelines for avifaunal impact studies for solar developments, compiled by BirdLife South Africa (BLSA) in 2017 (Jenkins *et al.* 2017). Monitoring was conducted in the following manner:
 - Two drive transects of 8.1 km and 8.72 km respectively were identified in the assessment area and surveyed four times over a period of 2 days. One observer driving slowly recorded all birds on both sides of the transect. The observer stopped at regular intervals and moved a distance away from the vehicle to listen to bird calls and to scan the environment with binoculars.
 - The following variables were recorded:
 - Species;
 - Number of birds;
 - Date;
 - Start time and end time;
 - Estimated distance from transect (m);
 - Wind direction;
 - Wind strength (estimated Beaufort scale 1 7);
 - Weather (sunny; cloudy; partly cloudy; rain; mist);
 - Temperature (cold; mild; warm; hot);
 - Behaviour (flushed; flying-display; perched; perched-calling; perched-hunting; flying- foraging; flying- commute; foraging on the ground).
 - All incidental sightings of priority species were recorded.
 - Three focal points of bird activity, namely two water troughs and a small farm dam, were also monitored during the course of the two day monitoring period.

See Figure 2 below for the extent of the broader area.

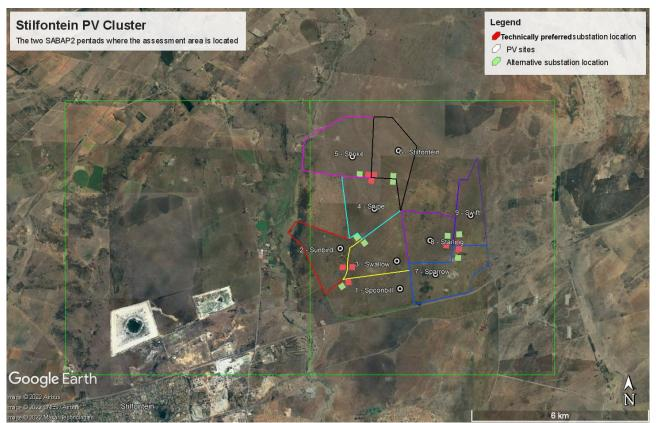
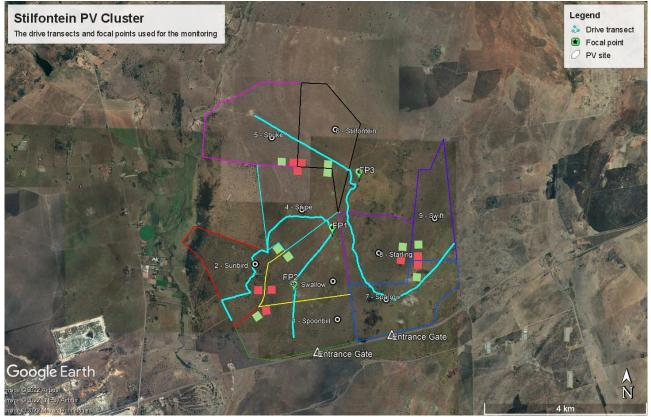


Figure 2: Area covered by the broader area (2 x SABAP2 pentad grid cells = green squares).



See Figure 3 for the location of drive transects and focal points.

Figure 3: The location of the drive transects (blue) relative to the proposed Stilfontein PV Cluster grid infrastructure.

2.1 Information Sources

The following data sources were used to compile this report:

Data / Information	Source	Date	Туре	Description
South African Protected	Department of Forestry,	2021, Q3	Spatial	Spatial delineation of protected areas
Areas Database	Fisheries and the			in South Africa. Updated quarterly
(SAPAD)	Environment (DFFE)			
Atlas of Southern	University of Cape Town	1987-1991	Spatial,	SABAP1, which took place from
African Birds 1			reference	1987-1991.
(SABAP1)				
South African Bird Atlas	University of Cape Town	February	Spatial,	SABAP2 is the follow-up project to
Project 2 (SABAP2)		2022	database	the SABAP1. The second bird atlas
				project started on 1 July 2007 and is
				still growing. The project aims to map
				the distribution and relative
				abundance of birds in southern
				Africa.
National Vegetation Map	South African National	2018	Spatial	The National Vegetation Map Project
-	Biodiversity Institute			(VEGMAP) is a large collaborative
	(SANBI) (BGIS)			project established to classify, map
				and sample the vegetation of South
				Africa, Lesotho and Swaziland.
Red Data Book of Birds	BirdLife South Africa	2015	Reference	The 2015 Eskom Red Data Book of
of South Africa, Lesotho				Birds of South Africa, Lesotho and
and Swaziland				Swaziland is an updated and peer-
				reviewed conservation status
				assessment of the 854 bird species
				occurring in South Africa undertaken
				in collaboration between BirdLife
				South Africa, the Animal
				Demography Unit of the University of
				Cape Town, and the SANBI.
IUCN Red List of	IUCN	2022.2	Online	Established in 1964, the International
Threatened Species			reference	Union for Conservation of Nature's
(2022.2)			source	Red List of Threatened Species is the
				world's most comprehensive
				information source on the global
				extinction risk status of animal,
				fungus and plant species.
Important Bird and	BirdLife South Africa	2015	Reference	Important Bird and Biodiversity Areas
Biodiversity Areas of			work	(IBAs), as defined by BirdLife
South Africa				International, constitute a global
				network of over 13 500 sites, of which
				112 sites are found in South Africa.
				IBAs are sites of global significance
				for bird conservation, identified
				nationally through multi-stakeholder
				processes using globally
				standardised, quantitative and
				scientifically agreed criteria.
Strategic Environmental	Department of	2015	SEA	The SEA identifies areas where large
Assessment	Environmental Affairs,			scale wind and solar PV energy
for wind and solar	2015. Strategic			facilities can be developed in terms of
photovoltaic energy in South Africa	Environmental			Strategic Infrastructure Project (SIP) 8 and in a manner that limits
	Assessment for wind			significant negative impacts on the
	and solar photovoltaic			natural environment, while yielding
	energy in South Africa.			the highest possible socio-economic
	CSIR Report Number:			benefits to the country. These areas
				are referred to as Renewable Energy
				Development Zones (REDZs).

Data / Information	Source	Date	Туре	Description
	CSIR/CAS/EMS/ER/201 5/0001/B. Stellenbosch.			
Phase 2 Strategic Environmental Assessment for wind and solar photovoltaic energy in South Africa	Department of Environment, Forestry and Fisheries, 2019. Phase 2 Strategic Environmental Assessment for wind and solar PV energy in South Africa. CSIR Report Number: CSIR/SPLA/SECO/ER/2 019/0085 Stellenbosch, Western Cape.	2019	SEA	The SEA identifies additional areas where large scale wind and solar PV energy facilities can be developed in terms of Strategic Infrastructure Project (SIP) 8 and in a manner that limits significant negative impacts on the natural environment, while yielding the highest possible socio- economic benefits to the country. These areas are referred to as Renewable Energy Development Zones (REDZs). These are referred to as FA9 eMalahleni (solar PV), FA10 Klerksdorp and. (solar PV) and FA11 Beaufort West (wind). The numbers are a continuation from the already gazetted eight REDZs from the Phase 1 wind and solar PV SEA.
The National Web Based Screening Tool	Department of Forestry, Fisheries and the Environment	February 2022	Spatial	The National Web based Environmental Screening Tool is a geographically based web-enabled application which allows a proponent intending to submit an application for environmental authorisation in terms of the Environmental Impact Assessment (EIA) Regulations 2014, as amended to screen their proposed site for any environmental sensitivity.

2.2 Assumptions, Knowledge Gaps and Limitations

This study assumed that the sources of information used in this report are reliable. In this respect, the following must be noted:

- It was assumed that the SABAP 2 is an accurate representation of the avifauna that are likely to occur in the broader area, based on the large number of completed lists for this area.
- The focus of the study was primarily on the potential impacts of the proposed grid infrastructure on priority species.
- Priority species are defined as species which could potentially be impacted by powerline collisions or electrocutions, based on their morphology:
 - Larger birds, particularly raptors and vultures, are more vulnerable to electrocution as they are more likely to bridge the gaps between electrical components than smaller birds.
 - Large terrestrial species and certain waterbirds with high wing loading are less manoeuvrable than smaller species and are therefore more likely to collide with overhead lines.
- The assessment of impacts is based on the baseline environment as it currently exists at the assessment area.
- Conclusions drawn in this study are based on experience of the specialist in relation to the species found on site and similar species in different parts of South Africa. Bird behaviour can never be entirely reduced to formulas that would be valid under all circumstances.
- The broader area is defined as the area encompassed by the two pentads where the project is located (see Figure 2 above). The assessment area is the combined area containing the nine Stilfontein PV Cluster solar projects, the on-site substations with the associated 132kV grid connections, and the Main Transmission Substation (MTS) and associated double Loop in Loop out transmission lines to the Hermes/Pluto 1 and Hermes/Pluto 2, 400kV Overhead Lines. A project site is the area taken up by the infrastructure associated with an individual application i.e. the footprint containing the relevant portion of the substation (including the relevant buffer) and associated transmission lines and other infrastructure.

3 LEGISLATIVE AND PERMIT REQUIREMENTS

3.1 Legislative Framework

There is no legislation pertaining specifically to the impact of solar facilities and associated electrical grid infrastructure on avifauna. There are best practice guidelines available which were compiled under the auspices of BLSA i.e. Jenkins, A.R., Ralston-Patton, Smit-Robinson, A.H. 2017. *Guidelines for assessing and monitoring the impact of solar power generating facilities on birds in southern Africa*. These guidelines were consulted in this assessment.

3.1.1 Agreements and conventions

Relevant international agreements and conventions are described in this section.

Table 1: International agreements and conventions which South Africa is party to, and which are relevant to the conservation of avifauna.

Convention name	Description	Geographic scope
African-Eurasian Waterbird Agreement (AEWA)	The Agreement on the Conservation of AEWA is an intergovernmental treaty dedicated to the conservation of migratory waterbirds and their habitats across Africa, Europe, the Middle East, Central Asia, Greenland and the Canadian Archipelago. Developed under the framework of the Convention on Migratory Species (CMS) and administered by the United Nations Environment Programme (UNEP), AEWA brings together countries and the wider international conservation community in an effort to establish coordinated conservation and management of migratory waterbirds throughout their entire migratory range.	Regional
Convention on Biological Diversity (CBD), Nairobi, 1992	 The Convention on Biological Diversity (CBD) entered into force on 29 December 1993. It has three main objectives: The conservation of biological diversity; The sustainable use of the components of biological diversity; and The fair and equitable sharing of the benefits arising out of the utilization of genetic resources. 	Global
Convention on the Conservation of Migratory Species of Wild Animals, (CMS), Bonn, 1979	As an environmental treaty under the aegis of the UNEP, CMS provides a global platform for the conservation and sustainable use of migratory animals and their habitats. CMS brings together the States through which migratory animals pass, the Range States, and lays the legal foundation for internationally coordinated conservation measures throughout a migratory range.	Global
Convention on the International Trade in Endangered Species of Wild Flora and Fauna, (CITES), Washington DC, 1973	CITES is an international agreement between governments. Its aim is to ensure that international trade in specimens of wild animals and plants does not threaten their survival.	Global
Ramsar Convention on Wetlands of International Importance, Ramsar, 1971	The Convention on Wetlands, called the Ramsar Convention, is an intergovernmental treaty that provides the framework for national action and international cooperation for the conservation and wise use of wetlands and their resources.	Global
Memorandum of Understanding on the Conservation of Migratory	The Signatories will aim to take co-ordinated measures to achieve and maintain the favourable conservation status of birds of prey throughout their range and to reverse their decline when and where appropriate.	Regional

Convention name	Description	Geographic scope
Birds of Prey in Africa and Eurasia		

3.1.2 National legislation

3.1.2.1 Constitution of the Republic of South Africa, 1996

The Constitution of the Republic of South Africa provides in the Bill of Rights that: Everyone has the right -

- (a) to an environment that is not harmful to their health or well-being; and
- (b) to have the environment protected, for the benefit of present and future generations, through reasonable legislative and other measures that
 - (i) prevent pollution and ecological degradation;
 - (ii) promote conservation; and
 - (iii) secure ecologically sustainable development and use of natural resources while promoting justifiable economic and social development.

3.1.2.2 The National Environmental Management Act NEMA (Act 107 of 1998, as amended)

The NEMA creates the legislative framework for environmental protection in South Africa and is aimed at giving effect to the environmental right in the Constitution. It sets out a number of guiding principles that apply to the actions of all organs of state that may significantly affect the environment. Sustainable development (socially, environmentally and economically) is one of the key principles, and internationally accepted principles of environmental management, such as the precautionary principle and the polluter pays principle, are also incorporated.

NEMA also provides that a wide variety of listed developmental activities (via the promulgation of the EIA Regulations 2014, as amended), which may significantly affect the environment, may be performed only after an EIA or BA has been undertaken and environmental authorisation has been obtained from the relevant competent authority. Many of these listed activities can potentially have negative impacts on bird populations in a variety of ways. The clearance of natural vegetation, for instance, can lead to a loss of habitat and may depress prey populations, while erecting structures needed for generating and distributing energy, communication, and so forth can cause mortalities by collision or electrocution.

NEMA makes provision for the prescription of procedures for the assessment and minimum criteria for reporting on identified environmental themes (Sections 24(5)(a) and (h) and 44) when applying for environmental authorisation. The Protocol for the specialist assessment and minimum report content requirements for environmental impacts on terrestrial animal species (Government Gazette No 43855, 30 October 2020) is applicable in the case of potential impacts on avifauna by powerlines and substations.

3.1.2.3 The National Environmental Management: Biodiversity Act 10 of 2004 and the Threatened or Protected Species Regulations, February 2007

The most prominent statute containing provisions directly aimed at the conservation of birds is the National Environmental Management: Biodiversity Act (Act 10 of 2004, as amended) read with the Threatened or Protected Species Regulations, February 2007 (TOPS Regulations). Chapter 1 sets out the objectives of the Act, and they are aligned with the objectives of the Convention on Biological Diversity, which are the conservation of biodiversity, the sustainable use of its components, and the fair and equitable sharing of the benefits of the use of genetic resources. The Act also gives effect to CITES, the Ramsar Convention, and the Bonn Convention on Migratory Species of Wild Animals (as noted in Table 5 above). The State is endowed with the trusteeship of biodiversity and has the responsibility to manage, conserve and sustain the biodiversity of South Africa.

3.1.3 Provincial legislation

3.1.3.1 North-West Biodiversity Management Act, No 4 of 2016

The Act provides for the management and conservation of the North West Province's biophysical environment and protected areas within the framework of the National Environmental Management Act, 1998 (Act No 107 of 1998) including the protection of species and ecological- systems that warrant provincial protection.

4 BASELINE ENVIRONMENTAL DESCRIPTION

4.1 General Description

4.1.1 Important Bird Areas (IBAs)

The Sandveld and Bloemhof Dam Nature Reserves IBA SA039 is the closest IBA and is located approximately 102 km south-west of the site. The proposed development is not expected to have any impact on the avifauna in this IBA due to the distance from the development.

4.1.2 Protected Areas

The site does not form part of a formally protected area. The closest protected area is the Faan Meintjies Private Nature Reserve which is located approximately 10 km to the west at its closest point. The proposed development is not expected to have any impact on the avifauna in this nature reserve due to the distance from the development.

4.1.3 The Strategic Environmental Assessment for Wind and Solar Photovoltaic Energy in South Africa

On 16 February 2018, Minister Edna Molewa published Government Notice No. 114 in Government Gazette No. 41445 which identified 8 renewable energy development zones (REDZ) important for the development of large-scale wind and solar photovoltaic facilities. The Government Notice included procedure to be followed when applying for environmental authorisation for large scale wind and solar photovoltaic energy facilities when occurring in these REDZs.

On 26 February 2021, Minister Barbara Dallas Creecy, published Government Notice No. 142, 144 and 145 in Government Gazette No. 44191 which identified 3 additional REDZs for implementation as well as the procedures to be followed when applying for environmental authorisation for electricity transmission or distribution infrastructure or large-scale wind and solar photovoltaic energy facilities in these REDZs.

The REDZs were identified through the undertaking of 2 Strategic Environmental Assessments (SEAs), the first being finalised in 2015 and the second being finalised in 2019. The site falls within the Klerksdorp REDZ10 Renewable Energy Zone (REDZ), which was identified during the second SEA.

4.1.4 Bird Habitat

The assessment area is situated approximately 7 km north-east of the town of Stilfontein, in the North West Province. It is located in the Grassland Biome, in the Dry Highveld Grassland Bioregion, in a mixture of open to dense woodland with a strong grassland component. The habitat in the broader area is more variable and consists of fallow fields (recovering grassland), natural grassland, shrub- and woodland, some wetland and pans, and some agricultural and industrial activities. Mucina & Rutherford (2006) classifies the natural vegetation in the assessment area as a mixture of Vaal Reefs Dolomite Sinkhole Woodland and Carletonville Dolomite Grassland

The Stilfontein area has a semi-arid climate (according to the Köppen-Geiger climate classification), with warm to hot summers and cool, dry winters. The average annual precipitation is ~482 mm, with most of the rainfall

occurring during summer. It should be noted that photos from the field surveys were taken in the high (rainy) season (i.e., summer).

The following features with relevance to avifauna are present in the assessment area:

- Open Woodland
- Water Points
- High Voltage Overhead Powerlines

4.1.4.1 Open Woodland

The dominant habitat type of the assessment area is that of open woodland with a prominent grassy component (see Figures 4 & 5). The woodland consists of mainly fine-leaved, semi-deciduous *Vachellia*-dominated shrubs up to medium-sized trees. The density of the woodland ranges from relatively dense in places to open tracts of grassland with scattered shrubs.



Figure 4: Open woodland habitat in the proposed assessment area.



Figure 5: A large *Vachellia* sp. tree with sparrow-weaver bird nests in the open woodland of the proposed assessment area.

The following powerline priority avifauna with a high or medium likelihood of occurrence could use open woodland habitat in the development area:

- Amur Falcon
- Black-headed Heron
- Black-winged Kite
- Common Buzzard
- Gabar Goshawk
- Greater Kestrel
- Hadada Ibis
- Helmeted Guineafowl
- Lanner Falcon
- Lesser Kestrel
- Northern Black Korhaan
- Pied Crow
- Spotted Eagle-Owl
- Western Cattle Egret
- White-backed Vulture

4.1.4.2 Surface water

Surface water is important to avifauna in this semi-arid area. The assessment area contains several artificial impoundments (cement water troughs and water reservoirs) scattered throughout the area which are the only permanent sources of water (aside from the Koekemoer Spruit which runs to the west of the assessment site) and provide habitat for some waterbirds and many other non-priority species (see Figures 6 & 7). Vultures most likely use the water troughs on occasion for drinking and bathing. Some raptors could be attracted to the water points for bathing, drinking and to hunt other birds coming to drink.



Figure 6: Cement water trough in assessment area.



Figure 7: Cement water reservoir in the assessment area.

The following powerline priority avifauna with a high or medium likelihood of occurrence could use water points in the development area:

- Black-headed Heron
- Common Buzzard
- Egyptian Goose
- Gabar Goshawk
- Hadada Ibis
- Helmeted Guineafowl

- Lanner Falcon
- Pied Crow
- Western Cattle Egret
- White-backed Vulture

4.1.4.3 High Voltage Overhead Powerlines

The Hermes – Pluto 1 & 2 400kV transmission lines cross the assessment area in a north-south direction (see Figure 8). White-backed Vultures were recorded roosting on the Hermes – Pluto 400kV 2 powerline during the first field visit. Other powerline priority avifaunal species will also make use of these powerlines for roosting and breeding.



Figure 8: White-backed vultures roosting on the Hermes – Pluto 1 400kV transmission line the assessment area.

The following powerline priority avifauna with a high or medium likelihood of occurrence could use overhead powerlines in the assessment area:

- Amur Falcon
- Black-headed Heron
- Black-winged Kite
- Common Buzzard
- Egyptian Goose
- Greater Kestrel
- Hadada Ibis
- Helmeted Guineafowl
- Lanner Falcon
- Lesser Kestrel
- Pied Crow
- Spotted Eagle-Owl
- White-backed Vulture

4.1.5 Avifauna

4.1.5.1 Southern African Bird Atlas Project 2

A total of 211 species could potentially occur within the broader where the project is located (see Appendix C1). Of these, 48 are classified as powerline priority species. Of the 48 priority species, 16 have a medium to high probability of occurring in the assessment area. Of these, 6 were recorded during site surveys.

The probability of a priority species occurring regularly in the assessment area is indicated in Table 2. Due to the similarity in habitat and associated avifaunal composition, the likelihood of occurrence and potential impacts as listed in Table 2 is applicable to each of the proposed substations and grid connections.

Table 2 below lists all priority species and the possible impact on the respective species by the Stilfontein PV facilities and associated infrastructure.

CR = Critically endangered VU = Vulnerable LC = Least concern M = Medium H = High Table 2: Powerline priority species occurring in the broader area with a medium to high likelihood of regular occurrence in the assessment area.

		SAB. reporti		Sta	tus			I	Habita	ıt		Ir	npacts		
Species name	Taxonomic name	Full protocol	Ad hoc protocol	Global status	Regional status	Likelihood of occurrence	Recorded during monitoring	Woodland	Waterpoints	High voltage lines	Displacement: Disturbance	Displacement: Habitat transformation	Substations – Electrocution	132kV powerline electrocution	132kV and 400kV powerline – Collision
Amur Falcon	Falco amurensis	5.62	0.00	-	-	М		x		x		x	x		
Black-headed Heron	Ardea melanocephala	16.85	4.55	-	-	М		x	x	x		x	x		x
Black-winged Kite	Elanus caeruleus	58.43	36.36	-	-	н		x		x	х	х	x		
Common Buzzard	Buteo buteo	5.62	0.00	-	-	М		х	х	x		x	x		
Egyptian Goose	Alopochen aegyptiaca	24.72	0.00	-	-	Н			х	х			x		x
Gabar Goshawk	Micronisus gabar	7.87	0.00	-	-	М		х	х		х	x			
Greater Kestrel	Falco rupicoloides	10.11	4.55	-	-	М		x		x	х	х	x		
Hadada Ibis	Bostrychia hagedash	70.79	4.55	-	-	Н	x	х	х	x		x	x		x
Helmeted Guineafowl	Numida meleagris	75.28	4.55	-	-	Н	x	x	х	x		х	x		
Lanner Falcon	Falco biarmicus	3.37	0.00	LC	VU	М		х	x	х	x	х	х		
Lesser Kestrel	Falco naumanni	6.74	0.00	-	-	М		x		x		х	x		
Northern Black Korhaan	Afrotis afraoides	83.15	22.73	-	-	Н	x	x			х	x			x
Pied Crow	Corvus albus	93.26	50.00	-	-	н	x	x	х	x	х		x		
Spotted Eagle-Owl	Bubo africanus	1.12	0.00	-	-	М		x		x	х	x	x		
Western Cattle Egret	Bubulcus ibis	83.15	36.36	-	-	н	x	x	х			x			
White-backed Vulture	Gyps africanus	0.00	0.00	CR	CR	М	x	х	х	x	х	x		х	x

4.1.5.2 Pre-construction surveys

The powerline priority species that were recorded during surveys in the assessment area are listed in Table 3.

Table 3: Powerline priority species recorded during surveys at the assessment area. Includes species with low likelihood of regular occurrence.

H = High M = Medium L = LowCR = Critically endangered

		SAB repo ra	rting	Status		
Species name	Taxonomic name	Full protocol	Ad hoc protocol	Global status	Regional status	Likelihood of occurrence
Hadada Ibis	Bostrychia hagedash	70.79	4.55	-	-	Н
Helmeted Guineafowl	Numida meleagris	75.28	4.55	-	-	Н
Northern Black Korhaan	Afrotis afraoides	83.15	22.73	-	-	Н
Pied Crow	Corvus albus	93.26	50.00	-	-	Н
Western Cattle Egret	Bubulcus ibis	83.15	36.36	-	-	н
White-backed Vulture Gyps africanus		00.00	00.00	CR	CR	М
White-faced Whistling Duck	Dendrocygna viduata	7.87	0.00	-	-	L
Yellow-billed Duck	Anas undulata	20.22	0.00	-	-	L

5 IDENTIFICATION OF ENVIRONMENTAL SENSITIVITIES

5.1 Sensitivities identified by the National Web-Based Environmental Screening Tool

The assessment area and immediate environment is classified as **Low and medium** sensitivity for terrestrial animals according to the Terrestrial Animal Species Theme (see Figure 11). The low and medium sensitivity classification is not linked to avifauna, but rather terrestrial sensitivity since no specific avifaunal features or buffer sensitivities were identified according to the database.

The project site contains marginal habitat for most species of conservation concern (SCC)². The virtual absence of SCC was confirmed during the project site surveys. However, White-backed Vulture (SA and Global Status Critically Endangered) was recorded in the assessment area roosting on the high

² As defined in the Protocol for the specialist assessment and minimum report content requirements for environmental impacts on terrestrial animal species (Government Gazette No 43855, 30 October 2020), namely listed on the:

⁻ IUCN Red List of Threatened Species or

⁻ South Africa's National Red List website as Critically Endangered, Endangered or Vulnerable

Hermes/Pluto 400kV 2 high voltage line running through the site. This was the only SCC recorded during surveys but based on the criteria in the Protocol the study area should therefore be classified as **High** sensitivity due to the presence of an SCC.

See Appendix E for the Site Sensitivity Report.

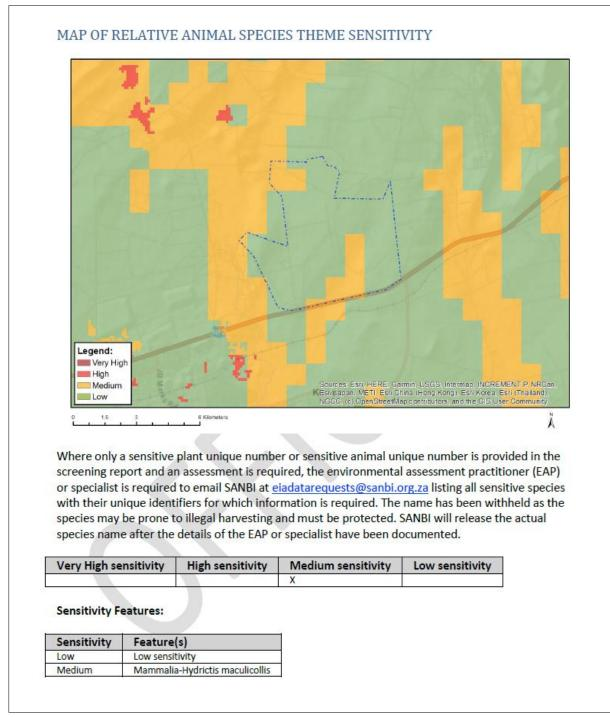


Figure 9: The National Web-Based Environmental Screening Tool map of the project site, indicating sensitivities for the Terrestrial Animal Species theme. The low and medium sensitivity is not related to avifauna, but rather terrestrial sensitivity since no specific avifaunal features or buffer sensitivities were identified according to the database.

5.2 Specialist Sensitivity Analysis and Verification

The avifaunal sensitivities that were identified in the project area are discussed below. **The spatial** distribution of sensitivities relative to the individual grid connections and LILO lines are covered in Appendix D.

5.3 Existing Hermes/Pluto 400kV 1 & 2 high voltage lines: Medium sensitivity

The surveys at the assessment area revealed a White-backed Vulture roost on the 400kV Hermes/Pluto 2 overhead line (Figure 10). It is highly likely that the vultures use both Hermes/Pluto high voltage lines in the assessment areas to periodically roost on, probably more so during the non-breeding season between December and March, when they tend to wander widely from breeding areas in the savanna biome further to the west and north-west in the North West Province.

Figure 10 shows the location of the White-backed Vultures roosting identified in the assessment area during the site visit. The locality of the roost is likely to shift periodically along the powerlines in areas of natural habitat, depending on factors such as availability of carcasses to feed on.

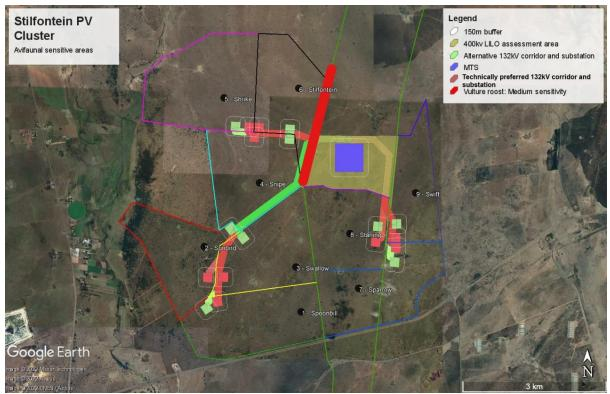


Figure 10: The location of a White-backed Vulture powerline roost on the Hermes/Pluto 400kV 2 overhead line.

6 ISSUES, RISKS AND IMPACTS

6.1 Identification of Potential Impacts/Risks

The potential impacts on priority avifauna identified in the course of the study are:

6.1.1 Construction Phase

- Displacement of certain priority avifaunal species due to disturbance associated with the construction of the Eskom-side substations, associated 132kV overhead lines, the MTS and associated 400kV LILO overhead lines.
- Displacement of certain priority avifaunal species due to habitat transformation associated with the construction of the Eskom-side substations, associated 132kV overhead lines, the MTS and associated 400kV LILO overhead lines.

6.1.2 Operational Phase

- Mortality of certain avifaunal priority species due to collisions with the 132kV and 400kV LILO overhead lines.
- Mortality of certain avifaunal priority species due to electrocutions in the Eskom-side substations and in the MTS.
- Mortality of certain avifaunal priority species due to electrocutions on the 132kV overhead lines.

6.1.3 Decommissioning Phase

 Displacement of certain priority avifaunal species due to disturbance associated with the dismantling of the Eskom-side substations, associated 132kV overhead lines, the MTS and associated 400kV LILO overhead lines.

7 IMPACT ASSESSMENT

7.1 Construction phase

7.1.1 Displacement of certain priority avifaunal species due to disturbance associated with the construction of the Eskom-side substations, associated 132kV overhead lines, the MTS and associated 400kV LILO overhead lines.

Areas directly supporting project infrastructure will be cleared of vegetation, notably:

- Eskom-side substation foundations
- MTS substation foundations
- Overhead line support structure foundations
- Laydown area and other infrastructure (such as offices, internal roads etc.) associated with the MTS

Stripped topsoil will be stockpiled, backfilled, removed from site and/or spread on the site. Vegetation in and near the overhead line servitude and substation will be trimmed, and shrubs and trees will be removed to ensure sufficient clearance between vegetation and the overhead line. Support structure (pylon) foundations for overhead lines will be excavated and constructed. Structures will be assembled and erected on site, followed by the stringing of conductors. For the substation, trenching and ground grid conduit installation will be followed by installation of concrete foundations. Thereafter, substation equipment is assembled and installed. Gravel will be placed within the substation area, which will be fenced. Transportation of personnel, construction material and equipment to the site, and personnel away from the site will happen constantly during the construction phase. Existing service 'farm' roads will be used as far as possible. Where new access is required, an internal access road will be constructed. Vegetation will be cleared, the road will be graded and a suitable road surface material will be used.

The above-mentioned activities impact on birds through disturbance; this could lead to breeding failure if the disturbance happens during a critical part of the breeding cycle. Construction activities in close proximity to breeding locations could be a source of disturbance and could lead to temporary breeding

failure or even permanent abandonment of nests. Terrestrial species and other powerline priority avifaunal species breeding and roosting on the existing Hermes/Pluto 400kV overhead powerlines are most likely to be affected by displacement due to disturbance associated with construction activities. However, the displacement will be short-term and unlikely to continue beyond the construction phase. No White-backed Vulture breeding activity was recorded at the assessment site, and the vultures should be able to shift their roosting to another area in natural grassland habitat to the north for the duration of the construction phase.

The priority species with a medium to high likelihood of occurrence in the assessment area which could be affected by this impact, are the following:

- Black-winged Kite
- Gabar Goshawk
- Greater Kestrel
- Helmeted Guineafowl
- Lanner Falcon
- Northern Black Korhaan
- Pied Crow
- Spotted Eagle-Owl
- White-backed Vulture
- 7.1.2 Displacement of certain priority avifaunal species due to habitat destruction associated with the construction of the Eskom-side substations, associated 132kV overhead lines, the MTS and associated 400kV LILO overhead lines.

The construction activities described under 7.1.1 could impact on birds breeding, foraging and roosting in or in close proximity of the proposed substations areas and the overhead powerlines through transformation of habitat, which could result in permanent displacement in the case of the substations. Unfortunately, very little mitigation can be applied to reduce the significance of this impact as the total permanent transformation of the natural habitat within the construction footprint of the substations is unavoidable. However, the total footprint of a substation is 4 ha (36 ha in the case of the MTS) which is small, and even the combined area of all the proposed substations to be thus transformed equals a maximum of 72 ha, which is still small compared to the available habitat in the broader area. Compared to the habitat transformation associated with the proposed PV solar arrays, it is still negligible.

In the case of the overhead powerlines, the direct habitat transformation is limited to the pylon footprints and the narrow access road/track under the powerline. The habitat in the study area is relatively uniform from a bird perspective. The loss of habitat of a relatively small quantity of the natural habitat for priority species due to direct habitat transformation associated with the construction of the proposed overhead lines is thus fairly minimal.

7.2 Operational phase

7.2.1 Operational phase: Mortality of certain avifaunal priority species due to collisions with the 132kV and 400kV overhead lines

Collisions might be the biggest threat posed by powerlines to birds in southern Africa (van Rooyen, 2004). Most heavily impacted upon are bustards, storks, cranes and various species of waterbirds, and to a lesser extent, vultures. These species are mostly heavy-bodied birds with limited manoeuvrability, which makes it difficult for them to take the necessary evasive action to avoid colliding with overhead lines (van Rooyen, 2004).

From incidental record keeping by the Endangered Wildlife Trust, it is possible to give a measure of what species are generally susceptible to powerline collisions in South Africa (see Figure 11 below).

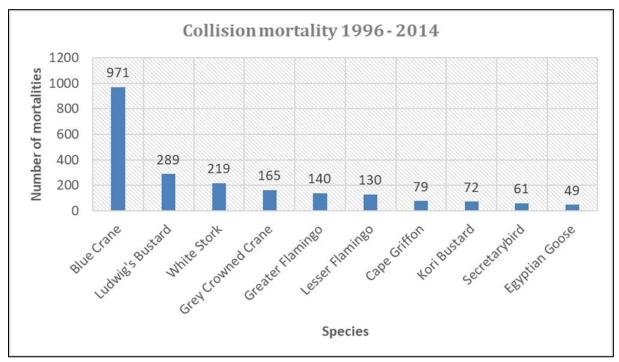


Figure 11: The top 10 collision prone bird species in South Africa, in terms of reported incidents contained in the Eskom/Endangered Wildlife Trust Strategic Partnership central incident register 1996 – 2014 (EWT unpublished data)

There are many studies which prove that marking a line with PVC spiral type Bird Flight Diverters (BFDs) generally reduces mortality rates (e.g. Bernardino *et al.*, 2018; Sporer *et al.* 2013, Barrientos *et al.* 2011; Jenkins *et al.* 2010; Alonso & Alonso, 1999; Koops & De Jong, 1982). Beaulaurier (1981) summarised the results of 17 studies that involved the marking of earth wires and found an average reduction in mortality of 45%. Barrientos *et al.* (2011) reviewed the results of 15 wire marking experiments in which transmission or distribution wires were marked to examine the effectiveness of flight diverters in reducing bird mortality. The presence of flight diverters was associated with a decrease of 55–94% in bird mortalities. Koops and De Jong (1982) found that the spacing of the BFDs was critical in reducing the mortality rates - mortality rates are reduced up to 86% with a spacing of 5m, whereas using the same devices at 10m intervals only reduces the mortality by 57%. Barrientos *et al.* (2012) found that larger BFDs were more effective in reducing Great Bustard collisions than smaller ones. Line markers should be as large as possible, and highly contrasting with the background. Colour is probably less important as during the day the background will be brighter than the obstacle with the reverse true at lower light levels (e.g. at twilight, or during overcast conditions). Black and white interspersed patterns are likely to maximise the probability of detection (Martin *et al.* 2010).

Using a controlled experiment spanning a period of nearly eight years (2008 to 2016), the Endangered Wildlife Trust (EWT) and Eskom tested the effectiveness of two types of line markers in reducing power line collision mortalities of large birds on three 400kV transmission lines near Hydra substation in the Karoo. Marking was highly effective for Blue Cranes *Anthropoides paradiseus*, with a 92% reduction in mortality, and large birds in general with a 56% reduction in mortality, but not for bustards, including the endangered Ludwig's Bustard (*Neotis ludwigii*). The two different marking devices were approximately equally effective, namely spirals and bird flappers, they found no evidence supporting the preferential use of one type of marker over the other (Shaw *et al.* 2017).

With the exception of White-backed Vultures, none of the powerline priority species in the assessment area that could be impacted through collisions with the overhead powerlines are currently classified as threatened. In the case of White-backed Vultures, the collision threat is limited by the short length (~11

km in total) of the proposed overhead powerlines. The highest collision risk for the vultures would be if they the congregate around a carcass in the assessment area, which would be unlikely as the livestock will be largely displaced by solar PV arrays in the assessment area. The priority species with a medium to high likelihood of occurrence in the assessment area which could be affected by this impact, are the following:

- Black-headed Heron
- Egyptian Goose
- Hadada Ibis
- Northern Black Korhaan
- White-backed Vulture

7.2.2 Operational phase: Mortality of certain avifaunal priority species due to electrocutions in the Eskom-side substations and in the MTS

Electrocution refers to the scenario where a bird is perched or attempts to perch on the electrical structure and causes an electrical short circuit by physically bridging the air gap (clearance) between live components and/or live and earthed components (van Rooyen 2004). The electrocution risk is largely determined by the design of the electrical hardware. Electrocutions within the proposed substations are possible, however, the likelihood of this impact on the more sensitive Red List priority species is remote, as these species are unlikely to regularly utilise the infrastructure within the substation yard for perching or roosting.

The priority species with a medium to high likelihood of occurrence in the assessment area which could be affected by this impact, are the following:

- Amur Falcon
- Black-headed Heron
- Black-winged Kite
- Common Buzzard
- Egyptian Goose
- Greater Kestrel
- Hadada Ibis
- Helmeted Guineafowl
- Lanner Falcon
- Lesser Kestrel
- Pied Crow
- Spotted Eagle-Owl

7.2.3 Mortality of certain avifaunal priority species due to electrocutions on the 132kV overhead lines.

The existing 400kV Hermes/Pluto 1 and 2 overhead lines running though the assessment area do not pose a material risk of electrocution to birds, as the clearances between potentially lethal components are too big to bridge for even the largest birds. The same is expected to apply to the new 400 kV LILO lines.

However, there could be an electrocution risk to White-backed Vultures on the smaller proposed 132kV overhead lines, due to the smaller clearances between wires, unless a bird-friendly structure is used.

Decommissioning phase

7.2.4 Displacement of certain priority avifaunal species due to disturbance associated with the dismantling of the Eskom-side substations, associated 132kV overhead lines, the MTS and associated 400kV LILO overhead lines.

The activities associated with the dismantling of the substations and associated overhead lines could impact on birds through disturbance; this could lead to breeding failure if the disturbance happens during a critical part of the breeding cycle. Activities in close proximity to breeding locations could be a source of disturbance and could lead to temporary breeding failure or even permanent abandonment of nests. Terrestrial species will have been largely displaced by the PV solar arrays, but other powerline priority avifaunal species breeding and roosting on the existing Hermes/Pluto 400kV overhead powerlines could potentially to be affected by displacement due to disturbance associated with dismantling activities. However, the displacement will be short-term and unlikely to continue beyond the decommissioning phase.

The priority species with a medium to high likelihood of occurrence in the assessment area which could be affected by this impact, are the following:

- Black-winged Kite
- Greater Kestrel
- Lanner Falcon
- Pied Crow
- White-backed Vulture

7.3 No-go option

The no-go option will result in no additional impacts on priority avifauna and will result in the ecological status quo being maintained, which will be to the advantage of the avifauna in the short term, but perhaps less so in the longer term, given the expected impact of climate change on avifauna in the longer term. No fatal flaws relating to the proposed substations and overhead lines were discovered during the investigations.

8 IMPACT RATING METHODOLOGY

Impacts criteria according to SRK's prescribed impact assessment methodology are presented below. The **significance** of an impact is defined as a combination of the **consequence** of the impact occurring, including possible irreversibility of impacts and/or loss of irreplaceable resources, and the **probability** that the impact will occur.

Rating	Definition of Rating	Score				
A. Extent- the	A. Extent- the area (distance) over which the impact will be experienced					
Local	Confined to project area (e.g. the development site and immediate surrounds)	1				
Regional	The region (e.g. municipality or Quaternary catchment)	2				
(Inter)	Nationally or beyond	3				
national						
B. Intensity-	B. Intensity- the magnitude of the impact in relation to the sensitivity of the receiving environment, taking into					
account the degree to which the impact may cause irreplaceable loss of resources						
Low	Site-specific and wider natural and/or social functions and processes are negligibly altered	1				

The criteria used to determine impact consequence are presented in the table below. Table 4: Criteria used to determine the consequence of the impact

Medium	Site-specific and wider natural and/or social functions and processes continue albeit in a modified way	2			
High	Site-specific and wider natural and/or social functions or processes are severely 3 altered and/or irreplaceable resources ³ are lost				
C. Duration- the timeframe over which the impact will be reversed					
Short-term	Up to 2 years	1			
Medium-	2 to 15 years	2			
term					
Long-term	More than 15 years or irreversible	3			

The combined score of these three criteria corresponds to a **Consequence Rating**, as follows:

Table 5: Method used to determine the consequence score

Combined Score (A+B+C)	3 – 4	5	6	7	8 – 9
Consequence Rating	Very low	Low	Medium	High	Very high

Once the consequence was derived, the probability of the impact occurring was considered, using the probability classifications presented in the table below.

Table 6: Probability classification

Probability- the likelihood of the impact occurring				
Improbable	< 40% chance of occurring			
Possible	40% - 70% chance of occurring			
Probable	> 70% - 90% chance of occurring			
Definite	> 90% chance of occurring			

The overall **significance** of impacts was determined by considering consequence and probability using the rating system prescribed in the table below.

Table 7: Impact significance ratings

		Probability						
		Improbable	Possible	Probable	Definite			
e	Very Low	INSIGNIFICANT	INSIGNIFICANT	VERY LOW	VERY LOW			
enc	Low	VERY LOW	VERY LOW	LOW	LOW			
edn	Medium	LOW	LOW	MEDIUM	MEDIUM			
Consequence	High	MEDIUM	MEDIUM	HIGH	HIGH			
Ŭ	Very High	HIGH	HIGH	VERY HIGH	VERY HIGH			

Finally the impacts were also considered in terms of their status (positive or negative impact) and the confidence in the ascribed impact significance rating. The prescribed system for considering impacts status and confidence (in assessment) is laid out in the table below.

³ Defined as important cultural or biological resource which occur nowhere else, and for which there are no substitutes.

Table 8: Impact status and confidence classification

Status of impact						
Indication whether the impact is adverse (negative) or	+ ve (positive – a 'benefit')					
beneficial (positive).	– ve (negative – a 'cost')					
Confidence of assessment						
The degree of confidence in predictions based on available	Low					
information, SRK's judgment and/or specialist knowledge.	Medium					
	High					

The impact significance rating should be considered by authorities in their decision-making process based on the implications of ratings ascribed below:

- **INSIGNIFICANT**: the potential impact is negligible and **will not** have an influence on the decision regarding the proposed activity/development.
- VERY LOW: the potential impact is very small and **should not** have any meaningful influence on the decision regarding the proposed activity/development.
- **LOW**: the potential impact **may not** have any meaningful influence on the decision regarding the proposed activity/development.
- **MEDIUM**: the potential impact **should** influence the decision regarding the proposed activity/development.
- **HIGH**: the potential impact **will** affect the decision regarding the proposed activity/development.
- **VERY HIGH**: The proposed activity should only be approved under special circumstances.

Practicable mitigation and optimisation measures are recommended and impacts are rated in the prescribed way both without and with the assumed effective implementation of mitigation and optimisation measures are either:

- Essential: measures that must be implemented and are non-negotiable; and
- **Best Practice:** recommended to comply with best practice, with adoption dependent on the proponent's risk profile and commitment to adhere to best practice, and which must be shown to have been considered and sound reasons provided by the applicant if not implemented.

9 IMPACT RATING

See Appendix D for the project-specific impact ratings associated with this application.

10 ENVIRONMENTAL MANAGEMENT PROGRAMME INPUTS

Refer to Appendix D for a description of the key mitigation and monitoring recommendations for each applicable mitigation measure identified for all phases of the project.

11 CUMULATIVE IMPACTS

For the purposes of this report, cumulative impacts are defined as 'direct and indirect impacts that act together with existing or future potential impacts of other activities or proposed activities in the area / region that affect the same resources and / or receptors.

For the most part, cumulative effects or aspects thereof are too uncertain to be quantifiable, due mainly to a lack of data availability and accuracy. This is particularly true of cumulative effects arising from potential or future projects, the design or details of which may not be finalised or available and the direct and indirect impacts of which have not yet been assessed.

For practical reasons, the identification and management of cumulative impacts are limited to those effects generally recognised as important on the basis of scientific concerns and/or concerns of affected communities. From an avifaunal impact perspective, the cumulative impacts that are likely to be the most significant as far as grid connections for the planned renewable energy projects are concerned, are the following:

- Mortality of priority avifauna, specifically White-backed Vultures, due to electrocution on 132kV grid connection overhead lines
- Mortality of priority avifauna due to collisions with 132kV grid connection overhead lines

The renewable energy projects within a 30km radius around the Stilfontein PV Cluster facilities that were considered for purposes of cumulative impacts, are listed in Table 9 and shown in the map in Figure 12.

 Table 9: Renewable energy projects within a 30km radius around the Stilfontein PV Cluster facilities (Source:

 DFFE Q3 2022 REEA database)

Project	DFFE Reference	Capacity	EA Status
Kabi Vaalkop PV Facility	12/12/20/2513/4/AM1	n/a	Approved
Kabi Vaalkop PV Facility	12/12/20/2513/4	75 MW	Approved
YMS Mineral Resources PV Plant	12/12/20/2629/AM1	20 MW	Approved
Buffels Solar PV 1	14/12/16/3/3/2/777	75 MW	Approved
Buffels Solar PV 2	14/12/16/3/3/2/778	100 MW	Approved
Orkney Solar PV	14/12/16/3/3/2/954/AM1	100 MW	Approved
Vaal River Solar 3 PV facility	12/12/20/2513/3/AM6	250 MW	Approved
Witkop Solar PV II	12/12/20/2507/2	61 MW	In process
Paleso Solar PV	14/12/16/3/3/1/2365	150 MW	Approved
Siyanda Solar PV	14/12/16/3/3/2/1/2369	150 MW	Approved

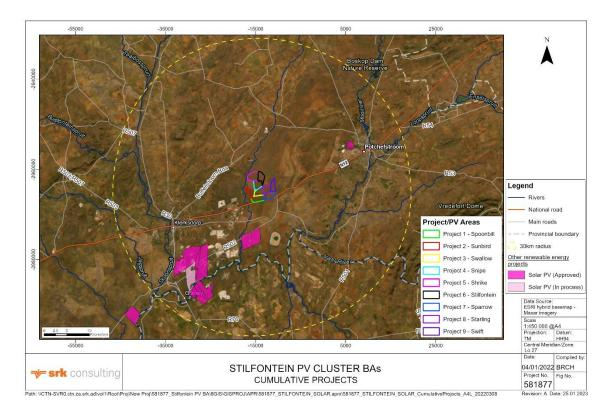


Figure 12: Stilfontein Solar Facilities Cluster - cumulative projects (Source: DFFE Q3 2022 REEA database)

 Mortality of priority avifauna, specifically White-backed Vultures, due to electrocution on 132kV grid connection overhead lines

The biggest threat to White-backed Vultures within the 30km radius around the proposed PV developments are bird-unfriendly 11/22kV reticulation lines and sub-transmission lines up to 132kV (Verdoorn 1996). The total length of existing reticulation and sub-transmission lines within the 30km radius is unknown but can safely be assumed to be in the hundreds of kilometres. Many of these lines could pose an electrocution risk to large raptors, and particularly vultures, given the fact that many lines may have been constructed before bird-friendly designs became the norm. However, if the proposed 132kV overhead lines at the proposed Stilfontein PV Cluster projects are designed to be bird-friendly, their cumulative impact will be **Negligible**.

• Mortality of priority avifauna due to collisions with 132kV grid connection overhead lines

The total length of existing reticulation and sub-transmission lines within the 30km radius around the Stilfontein PV Cluster is unknown but can safely be assumed to be in the hundreds of kilometres. Based on publicly available information, it is estimated that the combined length of the grid connections for the planned PV facilities within the 30km radius is unlikely to exceed 20km. The total length of the proposed grid connections corridors and LILO lines at the Stilfontein PV Cluster comes to ~11km. The combined contribution of the planned renewable energy projects' grid connections and the Stilfontein PV Cluster overhead lines to the cumulative collision risk posed to priority avifaunal species is **Low**. This is due to the short length of these planned overhead lines, and the already depleted state of the avifauna caused by the extensive habitat transformation linked to urban, agricultural and industrial development within the 30km radius.

12 FINAL SPECIALIST STATEMENT AND AUTHORISATION RECOMMENDATION

12.1 Statement and Reasoned Opinion

The assessment area and immediate environment are classified as Low and Medium sensitivity for terrestrial animals according to the Terrestrial Animal Species Theme of the National Web-Based Environmental Screening Tool. The medium sensitivity classification is not linked to avifauna, but rather terrestrial sensitivity since no specific avifaunal features or buffer sensitivities were identified according to the database.

The virtual absence of SCC was confirmed during the project site surveys⁴. However, White-backed Vulture (SA and Global Status Critically Endangered) was recorded in the assessment area roosting on the high voltage lines running through the site. This was the only SCC recorded during surveys, but based on the criteria in the Protocol, the study area should therefore be classified as **High** sensitivity due to the presence of an SCC. However, the potential impact on White-backed Vultures can be effectively mitigated, primarily through the use of bird-friendly designs for the proposed 132kV power lines, and the marking of the overhead lines with Bird Flight Diverters.

It is therefore recommended that the project is authorised, on condition that the proposed mitigation measures as detailed in the Impact Tables and the EMPr (Appendix D) are strictly implemented.

⁴ As defined in the Protocol for the specialist assessment and minimum report content requirements for environmental impacts on terrestrial animal species (Government Gazette No 43855, 30 October 2020), namely listed on the:

IUCN Red List of Threatened Species or

⁻ South Africa's National Red List website as Critically Endangered, Endangered or Vulnerable

13 REFERENCES

- ALONSO, J. A. AND ALONSO, J. C. 1999 Collision of birds with overhead transmission lines in Spain. Pp. 57–82 in Ferrer, M. and Janss, G. F. E., eds. Birds and power lines: Collision, electrocution and breeding. Madrid, Spain: Quercus.Google Scholar
- BARRIENTOS R, PONCE C, PALACIN C, MARTÍN CA, MARTÍN B, ET AL. 2012. Wire marking results in a small but significant reduction in avian mortality at power lines: A BACI Designed Study. PloS ONE 7(3): e32569. Doi:10.1371/journal.pone.0032569.
- BARRIENTOS, R., ALONSO, J.C., PONCE, C., PALACÍN, C. 2011. Meta-Analysis of the effectiveness of marked wire in reducing avian collisions with power lines. Conservation Biology 25: 893-903.
- BERNARDINO, J., BEVANGER, K., BARRIENTOS, R., DWYER, J.F. MARQUES, A.T., MARTINS, R.C., SHAW, J.M., SILVA, J.P., MOREIRA, F. 2018. Bird collisions with power lines: State of the art and priority areas for research. <u>https://doi</u>.org/10.1016/j.biocon.2018.02.029. Biological Conservation 222 (2018) 1 13.
- BIRDLIFE INTERNATIONAL (202) Country profile: South Africa. Available from <u>http://www</u>.birdlife.org/datazone/country/south-africa.
- ENDANGERED WILDLIFE TRUST. 2014. Central incident register for powerline incidents. Unpublished data.
- HARRISON, J.A., ALLAN, D.G., UNDERHILL, L.G., HERREMANS, M., TREE, A.J., PARKER, V & BROWN, C.J. (eds). 1997. The atlas of southern African birds. Vol 1 & 2. BirdLife South Africa, Johannesburg.
- HOCKEY P.A.R., DEAN W.R.J., AND RYAN P.G. 2005. Robert's Birds of Southern Africa, seventh edition. Trustees of the John Voelcker Bird Book Fund, Cape Town.
- JENKINS, A.R., SMALLIE, J.J. & DIAMOND, M. 2010. Avian collisions with power lines: a global review of causes and mitigation with a South African perspective. Bird Conservation International 20: 263-278.
- KOOPS, F.B.J. & DE JONG, J. 1982. Vermindering van draadslachtoffers door markering van hoogspanningsleidingen in de omgeving van Heerenveen. Electrotechniek 60 (12): 641 646.
- MARNEWICK, M.D., RETIEF E.F., THERON N.T., WRIGHT D.R., ANDERSON T.A. 2015. Important Bird and Biodiversity Areas of South Africa. Johannesburg: Birdlife South Africa.
- MARTIN, G., SHAW, J., SMALLIE J. & DIAMOND, M. 2010. Bird's eye view How birds see is key to avoiding power line collisions. Eskom Research Report. Report Nr: RES/RR/09/31613.
- MARTIN, G., SHAW, J., SMALLIE J. & DIAMOND, M. 2010. Bird's eye view How birds see is key to avoiding powerline collisions. Eskom Research Report. Report Nr: RES/RR/09/31613.
- MUCINA. L. & RUTHERFORD, M.C. (Eds) 2006. The vegetation of South Africa, Lesotho and Swaziland. Strelitzia 19. South African National Biodiversity Institute, Pretoria.
- SHAW, J.M. 2013. Powerline collisions in the Karoo: Conserving Ludwig's Bustard. Unpublished PhD thesis. Percy FitzPatrick Institute of African Ornithology, Department of Biological Sciences, Faculty of Science University of Cape Town May 2013.
- SHAW, J.M., PRETORIUS, M.D., GIBBONS, B., MOHALE, O., VISAGIE, R., LEEUWNER, J.L.& RYAN, P.G. 2017. The effectiveness of line markers in reducing powerline collisions of large terrestrial birds at De Aar, Northern Cape. Eskom Research, Testing and Development. Research Report. RES/RR/17/1939422.
- SPORER, M.K., DWYER, J.F., GERBER, B.D, HARNESS, R.E, PANDEY, A.K. 2013. Marking Power Lines to Reduce Avian Collisions Near the Audubon National Wildlife Refuge, North Dakota. Wildlife Society Bulletin 37(4):796–804; 2013; DOI: 10.1002/wsb.329.
- TAYLOR, M.R., PEACOCK F, & WANLESS R.W (EDS.) 2015. The Eskom Red Data Book of Birds of South Africa, Lesotho and Swaziland. BirdLife South Africa, Johannesburg, South Africa.
- VAN ROOYEN, C.S. 2004. The Management of Wildlife Interactions with overhead lines. In: The fundamentals and practice of Overhead Line Maintenance (132kV and above), pp217-245. Eskom Technology, Services International, Johannesburg.
- VERDOORN, G.H. 1996. Mortality of Cape Griffons *Gyps coprotheres* and African Whitebacked Vultures *Pseudogyps africanus* on 88kV and 132kV powerlines in Western Transvaal, South Africa, and mitigation measures to prevent future problems. Proceedings of the 2nd International Conference on Raptors: Urbino (Italy), Oct. 2-5, 1996.

Curriculum vitae: Chris van Rooyen

Profession/Specialisation	:	Avifaunal Specialist
Highest Qualification	:	BA LLB
Nationality	:	South African
Years of experience	:	25 years

Key Experience

Chris van Rooyen has twenty-five years' experience in the assessment of avifaunal interactions with industrial infrastructure. He was employed by the Endangered Wildlife Trust as head of the Eskom-EWT Strategic Partnership from 1996 to 2007, which has received international acclaim as a model of co-operative management between industry and natural resource conservation. He is an acknowledged global expert in this field and has consulted in South Africa, Namibia, Botswana, Lesotho, New Zealand, Texas, New Mexico and Florida. He also has extensive project management experience and he has received several management awards from Eskom for his work in the Eskom-EWT Strategic Partnership. He is the author and/or co-author of 17 conference papers, co-author of two book chapters, several research reports and the current best practice guidelines for avifaunal monitoring at wind farm sites. He has completed around 130 power line assessments; and has to date been employed as specialist avifaunal consultant on more than 50 renewable energy generation projects. He has also conducted numerous risk assessments on existing power lines infrastructure. He also works outside the electricity industry and he has done a wide range of bird impact assessment studies associated with various residential and industrial developments. He serves on the Birds and Wind Energy Specialist Group which was formed in 2011 to serve as a liaison body between the ornithological community and the wind industry.

Key Project Experience

Bird Impact Assessment Studies and avifaunal monitoring for wind-powered generation facilities:

- 1. Eskom Klipheuwel Experimental Wind Power Facility, Western Cape
- 2. Mainstream Wind Facility Jeffreys Bay, Eastern Cape (EIA and monitoring)
- 3. Biotherm, Swellendam, (Excelsior), Western Cape (EIA and monitoring)
- 4. Biotherm, Napier, (Matjieskloof), Western Cape (pre-feasibility)
- 5. Windcurrent SA, Jeffreys Bay, Eastern Cape (2 sites) (EIA and monitoring)
- 6. Caledon Wind, Caledon, Western Cape (EIA)
- 7. Innowind (4 sites), Western Cape (EIA)
- 8. Renewable Energy Systems (RES) Oyster Bay, Eastern Cape (EIA and monitoring)
- 9. Oelsner Group (Kerriefontein), Western Cape (EIA)
- 10. Oelsner Group (Langefontein), Western Cape (EIA)
- 11. InCa Energy, Vredendal Wind Energy Facility Western Cape (EIA)
- 12. Mainstream Loeriesfontein Wind Energy Facility (EIA and monitoring)
- 13. Mainstream Noupoort Wind Energy Facility (EIA and monitoring)
- 14. Biotherm Port Nolloth Wind Energy Facility (Monitoring)
- 15. Biotherm Laingsburg Wind Energy Facility (EIA and monitoring)
- 16. Langhoogte Wind Energy Facility (EIA)
- 17. Vleesbaai Wind Energy Facility (EIA and monitoring)
- 18. St. Helena Bay Wind Energy Facility (EIA and monitoring)
- 19. Electrawind, St Helena Bay Wind Energy Facility (EIA and monitoring)
- 20. Electrawind, Vredendal Wind Energy Facility (EIA)
- 21. SAGIT, Langhoogte and Wolseley Wind Energy facilities
- 22. Renosterberg Wind Energy Project 12-month preconstruction avifaunal monitoring project
- 23. De Aar North (Mulilo) Wind Energy Project 12-month preconstruction avifaunal monitoring project
- 24. De Aar South (Mulilo) Wind Energy Project 12-month bird monitoring
- 25. Namies Aggenys Wind Energy Project 12-month bird monitoring
- 26. Pofadder Wind Energy Project 12-month bird monitoring
- 27. Dwarsrug Loeriesfontein Wind Energy Project 12-month bird monitoring
- 28. Waaihoek Utrecht Wind Energy Project 12-month bird monitoring
- 29. Amathole Butterworth Utrecht Wind Energy Project 12-month bird monitoring & EIA specialist
- 30. Phezukomoya and San Kraal Wind Energy Projects 12-month bird monitoring & EIA specialist study

(Innowind)

- 31. Beaufort West Wind Energy Facility 12-month bird monitoring & EIA specialist study (Mainstream)
- 32. Leeuwdraai Wind Energy Facility 12-month bird monitoring & EIA specialist study (Mainstream)
- 33. Sutherland Wind Energy Facility 12-month bird monitoring (Mainstream)
- 34. Maralla Wind Energy Facility 12-month bird monitoring & EIA specialist study (Biotherm)
- 35. Esizayo Wind Energy Facility 12-month bird monitoring & EIA specialist study (Biotherm)
- 36. Humansdorp Wind Energy Facility 12-month bird monitoring & EIA specialist study (Cennergi)
- 37. Aletta Wind Energy Facility 12-month bird monitoring & EIA specialist study (Biotherm)
- 38. Eureka Wind Energy Facility 12-month bird monitoring & EIA specialist study (Biotherm)
- 39. Makambako Wind Energy Facility (Tanzania) 12-month bird monitoring & EIA specialist study (Windlab)
- 40. R355 Wind Energy Facility 12-month bird monitoring (Mainstream)
- 41. Groenekloof Wind Energy Facility 12-month bird monitoring & EIA specialist study (Mulilo)
- 42. Tsitsikamma Wind Energy Facility 24-months post-construction monitoring (Cennergi)
- 43. Noupoort Wind Energy Facility 24-months post-construction monitoring (Mainstream)
- 44. Kokerboom Wind Energy Facility 12-month bird monitoring & EIA specialist study (Business Venture Investments)
- 45. Kuruman Wind Energy Facility 12-month bird monitoring & EIA specialist study (Mulilo)
- 46. Dassieklip Wind Energy Facility 3 years post-construction monitoring (Biotherm)
- 47. Loeriesfontein 2 Wind Energy Facility 2 years post-construction monitoring (Mainstream)
- 48. Khobab Wind Energy Facility 2 years post-construction monitoring (Mainstream)
- 49. Excelsior Wind Energy Facility 18 months construction phase monitoring (Biotherm)
- 50. Boesmansberg Wind Energy Facility 12-months pre-construction bird monitoring (juwi)
- 51. Mañhica Wind Energy Facility, Mozambique, 12-months pre-construction monitoring (Windlab)
- 52. Kwagga Wind Energy Facility, Beaufort West, 12-months pre-construction monitoring (ABO)
- 53. Pienaarspoort Wind Energy Facility, Touws River, Western Cape, 12-months pre-construction monitoring (ABO).
- 54. Koup 1 and 2 Wind Energy Facilities, Beaufort West, Western Cape, 12 months pre-construction monitoring (Genesis Eco-energy)
- 55. Duiker Wind Energy Facility, Vredendal, Western Cape 12 months pre-construction monitoring (ABO)
- 56. Perdekraal East Wind Energy Facility, Touws River, Western Cape, 18 months construction phase monitoring (Mainstream).
- 57. Swellendam Wind Energy Facility, Western Cape, 12-month pre-construction monitoring (Veld Renewables)
- 58. Lombardskraal Wind Energy Facility, Western Cape, 12-month pre-construction monitoring (Enertrag SA)
- 59. Mainstream Roan 1 & Heuweltjies Wind Energy Facilities, Western Cape, 12-month pre-construction monitoring (Mainstream)
- 60. Great Karoo Wind Energy Facility, Northern Cape, 12-month pre-construction monitoring (African Green Ventures).
- 61. Mpumalanga & Gauteng Wind and Hybrid Energy Facilities (6x), pre-construction monitoring (Enertrag SA)
- 62. Dordrecht Wind Energy Facilities, Eastern Cape, Screening Report (Enertrag SA)
- 63. Dordrecht Wind Energy Facilities, Eastern Cape, Screening Report (ACED)
- 64. Nanibees North & South Wind Energy Facilities, Northern Cape, Screening Report (juwi)
- 65. Sutherland Wind Energy Facilities, Northern Cape, Screening Report (WKN Windcurrent)
- 66. Pofadder Wind Energy Facility, Northern Cape, Screening Report (Atlantic Energy)
- 67. Haga Wind Energy Facility, Eastern Cape, Amendment Report (WKN Windcurrent)
- 68. Banken Wind Energy Facility, Northern Cape, Screening Report (Atlantic Energy)
- 69. Hartebeest Wind Energy Facility, Western Cape, 12-month pre-construction monitoring (juwi).

Bird Impact Assessment Studies for Solar Energy Plants:

- 1. Concentrated Solar Power Plant, Upington, Northern Cape.
- 2. Globeleq De Aar and Droogfontein Solar PV Pre- and Post-construction avifaunal monitoring
- 3. JUWI Kronos PV project, Copperton, Northern Cape
- 4. Sand Draai CSP project, Groblershoop, Northern Cape
- 5. Biotherm Helena PV Project, Copperton, Northern Cape
- 6. Biotherm Letsiao CSP Project, Aggeneys, Northern Cape
- 7. Biotherm Enamandla PV Project, Aggeneys, Northern Cape
- 8. Biotherm Sendawo PV Project, Vryburg, North-West

- 9. Biotherm Tlisitseng PV Project, Lichtenburg, North-West
- 10. JUWI Hotazel Solar Park Project, Hotazel, Northern Cape
- 11. Namakwa Solar Project, Aggeneys, Northern Cape
- 12. Brypaal Solar Power Project, Kakamas, Northern Cape
- 13. ABO Vryburg 1,2,3 Solar PV Project, Vryburg, North-West
- 14. Scatec Solar Kenhardt PV 4, PV 5 and PV6 Projects, Kenhardt, Northern Cape
- 15. NamPower CSP Facility near Arandis, Namibia
- 16. Dayson Klip PV Facility near Upington, Northern Cape
- 17. Geelkop PV Facility near Upington, Northern Cape
- 18. Oya PV Facility, Ceres, Western Cape
- 19. Vrede and Rondawel PV Facilities, Free State
- 20. Veroniva Ceres PV Facilities, Western Cape
- 21. Leeudoringstad PV Facility, North-West

Bird Impact Assessment Studies for the following overhead line projects:

- 1. Chobe 33kV Distribution line
- 2. Athene Umfolozi 400kV
- 3. Beta-Delphi 400kV
- 4. Cape Strengthening Scheme 765kV
- 5. Flurian-Louis-Trichardt 132kV
- 6. Ghanzi 132kV (Botswana)
- 7. Ikaros 400kV
- 8. Matimba-Witkop 400kV
- 9. Naboomspruit 132kV
- 10. Tabor-Flurian 132kV
- 11. Windhoek Walvisbaai 220 kV (Namibia)
- 12. Witkop-Overyssel 132kV
- 13. Breyten 88kV
- 14. Adis-Phoebus 400kV
- 15. Dhuva-Janus 400kV
- 16. Perseus-Mercury 400kV
- 17. Gravelotte 132kV
- 18. Ikaros 400 kV
- 19. Khanye 132kV (Botswana)
- 20. Moropule Thamaga 220 kV (Botswana)
- 21. Parys 132kV
- 22. Simplon Everest 132kV
- 23. Tutuka-Alpha 400kV
- 24. Simplon-Der Brochen 132kV
- 25. Big Tree 132kV
- 26. Mercury-Ferrum-Garona 400kV
- 27. Zeus-Perseus 765kV
- 28. Matimba B Integration Project
- 29. Caprivi 350kV DC (Namibia)
- 30. Gerus-Mururani Gate 350kV DC (Namibia)
- 31. Mmamabula 220kV (Botswana)
- 32. Steenberg-Der Brochen 132kV
- 33. Venetia-Paradise T 132kV
- 34. Burgersfort 132kV
- 35. Majuba-Umfolozi 765kV
- 36. Delta 765kV Substation
- 37. Braamhoek 22kV
- 38. Steelpoort Merensky 400kV
- 39. Mmamabula Delta 400kV
- 40. Delta Epsilon 765kV
- 41. Gerus-Zambezi 350kV DC Interconnector: Review of proposed avian mitigation measures for the Okavango and Kwando River crossings
- 42. Giyani 22kV Distribution line

- 43. Liqhobong-Kao 132/11kV distribution power line, Lesotho
- 44. 132kV Leslie Wildebeest distribution line
- 45. A proposed new 50 kV Spoornet feeder line between Sishen and Saldanha
- 46. Cairns 132kv substation extension and associated power lines
- 47. Pimlico 132kv substation extension and associated power lines
- 48. Gyani 22kV
- 49. Matafin 132kV
- 50. Nkomazi_Fig Tree 132kV
- 51. Pebble Rock 132kV
- 52. Reddersburg 132kV
- 53. Thaba Combine 132kV
- 54. Nkomati 132kV
- 55. Louis Trichardt Musina 132kV
- 56. Endicot 44kV
- 57. Apollo Lepini 400kV
- 58. Tarlton-Spring Farms 132kV
- 59. Kuschke 132kV substation
- 60. Bendstore 66kV Substation and associated lines
- 61. Kuiseb 400kV (Namibia)
- 62. Gyani-Malamulele 132kV
- 63. Watershed 132kV
- 64. Bakone 132kV substation
- 65. Eerstegoud 132kV LILO lines
- 66. Kumba Iron Ore: SWEP Relocation of Infrastructure
- 67. Kudu Gas Power Station: Associated power lines
- 68. Steenberg Booysendal 132kV
- 69. Toulon Pumps 33kV
- 70. Thabatshipi 132kV
- 71. Witkop-Silica 132kV
- 72. Bakubung 132kV
- 73. Nelsriver 132kV
- 74. Rethabiseng 132kV
- 75. Tilburg 132kV
- 76. GaKgapane 66kV
- 77. Knobel Gilead 132kV
- 78. Bochum Knobel 132kV
- 79. Madibeng 132kV
- 80. Witbank Railway Line and associated infrastructure
- 81. Spencer NDP phase 2 (5 lines)
- 82. Akanani 132kV
- 83. Hermes-Dominion Reefs 132kV
- 84. Cape Pensinsula Strengthening Project 400kV
- 85. Magalakwena 132kV
- 86. Benficosa 132kV
- 87. Dithabaneng 132kV
- 88. Taunus Diepkloof 132kV
- 89. Taunus Doornkop 132kV
- 90. Tweedracht 132kV
- 91. Jane Furse 132kV
- 92. Majeje Sub 132kV
- 93. Tabor Louis Trichardt 132kV
- 94. Riversong 88kV
- 95. Mamatsekele 132kV
- 96. Kabokweni 132kV
- 97. MDPP 400kV Botswana
- 98. Marble Hall NDP 132kV
- 99. Bokmakiere 132kV Substation and LILO lines
- 100. Styldrift 132kV
- 101. Taunus Diepkloof 132kV
- 102. Bighorn NDP 132kV

- 103. Waterkloof 88kV
- 104. Camden Theta 765kV
- 105. Dhuva Minerva 400kV Diversion
- 106. Lesedi Grootpan 132kV
- 107. Waterberg NDP
- 108. Bulgerivier Dorset 132kV
- 109. Bulgerivier Toulon 132kV
- 110. Nokeng-Fluorspar 132kV
- 111. Mantsole 132kV
- 112. Tshilamba 132kV
- 113. Thabamoopo Tshebela Nhlovuko 132kV
- 114. Arthurseat 132kV
- 115. Borutho 132kV MTS
- 116. Volspruit Potgietersrus 132kV
- 117. Neotel Optic Fibre Cable Installation Project: Western Cape
- 118. Matla-Glockner 400kV
- 119. Delmas North 44kV
- 120. Houwhoek 11kV Refurbishment
- 121. Clau-Clau 132kV
- 122. Ngwedi-Silwerkrans 134kV
- 123. Nieuwehoop 400kV walk-through
- 124. Booysendal 132kV Switching Station
- 125. Tarlton 132kV
- 126. Medupi Witkop 400kV walk-through
- 127. Germiston Industries Substation
- 128. Sekgame 132kV
- 129. Botswana South Africa 400kV Transfrontier Interconnector
- 130. Syferkuil Rampheri 132kV
- 131. Queens Substation and associated 132kV powerlines
- 132. Oranjemond 400kV Transmission line
- 133. Aries Helios Juno walk-down
- 134. Kuruman Phase 1 and 2 Wind Energy facilities 132kV Grid connection
- 135. Transnet Thaba 132kV

Bird Impact Assessment Studies for the following residential and industrial developments:

- 1. Lizard Point Golf Estate
- 2. Lever Creek Estates
- 3. Leloko Lifestyle Estates
- 4. Vaaloewers Residential Development
- 5. Clearwater Estates Grass Owl Impact Study
- 6. Somerset Ext. Grass Owl Study
- 7. Proposed Three Diamonds Trading Mining Project (Portion 9 and 15 of the Farm Blesbokfontein)
- 8. N17 Section: Springs to Leandra "Borrow Pit 12 And Access Road On (Section 9, 6 And 28 Of the Farm Winterhoek 314 Ir)
- 9. South African Police Services Gauteng Radio Communication System: Portion 136 Of the Farm 528 Jq, Lindley.
- 10. Report for the proposed upgrade and extension of the Zeekoegat Wastewater Treatment Works, Gauteng.
- 11. Bird Impact Assessment for Portion 265 (a portion of Portion 163) of the farm Rietfontein 189-JR, Gauteng.
- 12. Bird Impact Assessment Study for Portions 54 and 55 of the Farm Zwartkop 525 JQ, Gauteng.
- 13. Bird Impact Assessment Study Portions 8 and 36 of the Farm Nooitgedacht 534 JQ, Gauteng.
- 14. Shumba's Rest Bird Impact Assessment Study
- 15. Randfontein Golf Estate Bird Impact Assessment Study
- 16. Zilkaatsnek Wildlife Estate
- 17. Regenstein Communications Tower (Namibia)
- 18. Avifaunal Input into Richards Bay Comparative Risk Assessment Study
- 19. Maquasa West Open Cast Coal Mine

- 20. Glen Erasmia Residential Development, Kempton Park, Gauteng
- 21. Bird Impact Assessment Study, Weltevreden Mine, Mpumalanga
- 22. Bird Impact Assessment Study, Olifantsvlei Cemetery, Johannesburg
- 23. Camden Ash Disposal Facility, Mpumalanga
- 24. Lindley Estate, Lanseria, Gauteng
- 25. Proposed open cast iron ore mine on the farm Lylyveld 545, Northern Cape
- 26. Avifaunal monitoring for the Sishen Mine in the Northern Cape as part of the EMPr requirements
- 27. Steelpoort CNC Bird Impact Assessment Study

Professional affiliations

I work under the supervision of and in association with Albert Froneman (MSc Conservation Biology) (SACNASP Zoological Science Registration number 400177/09) as stipulated by the Natural Scientific Professions Act 27 of 2003.

Curriculum vitae: Albert Froneman

Profession/Specialisation	:	Avifaunal Specialist
Highest Qualification	:	MSc (Conservation Biology)
Nationality	:	South African
Years of experience	:	20 years

Key Qualifications

Albert Froneman (Pr.Sci.Nat) has more than 22 years' experience in the management of avifaunal interactions with industrial infrastructure. He holds a M.Sc. degree in Conservation Biology from the University of Cape Town. He managed the Airports Company South Africa (ACSA) – Endangered Wildlife Trust Strategic Partnership from 1999 to 2008 which has been internationally recognized for its achievements in addressing airport wildlife hazards in an environmentally sensitive manner at ACSA's airports across South Africa. Albert is recognized worldwide as an expert in the field of bird hazard management on airports and has worked in South Africa, Swaziland, Botswana, Namibia, Kenya, Israel, and the USA. He has served as the vice chairman of the International Bird Strike Committee and has presented various papers at international conferences and workshops. At present he is consulting to ACSA with wildlife hazard management on all their airports. He also an accomplished specialist ornithological consultant outside the aviation industry and has completed a wide range of bird impact assessment studies. He has co-authored many avifaunal specialist studies and pre-construction monitoring reports for proposed renewable energy developments across South Africa. He also has vast experience in using Geographic Information Systems to analyse and interpret avifaunal data spatially and derive meaningful conclusions. Since 2009 Albert has been a registered Professional Natural Scientist (reg. nr 400177/09) with The South African Council for Natural Scientific Professions, specialising in Zoological Science.

Key Project Experience

Renewable Energy Facilities –avifaunal monitoring projects in association with Chris van Rooyen Consulting

- 1. Jeffrey's Bay Wind Farm 12-months preconstruction avifaunal monitoring project
- 2. Oysterbay Wind Energy Project 12-months preconstruction avifaunal monitoring project
- 3. Ubuntu Wind Energy Project near Jeffrey's Bay 12-months preconstruction avifaunal monitoring project
- 4. Bana-ba-Pifu Wind Energy Project near Humansdorp 12-months preconstruction avifaunal monitoring project
- 5. Excelsior Wind Energy Project near Caledon 12-months preconstruction avifaunal monitoring project
- 6. Laingsburg Spitskopvlakte Wind Energy Project 12-months preconstruction avifaunal monitoring project
- 7. Loeriesfontein Wind Energy Project Phase 1, 2 & 3 12-months preconstruction avifaunal monitoring project
- 8. Noupoort Wind Energy Project 12-months preconstruction avifaunal monitoring project
- 9. Vleesbaai Wind Energy Project 12-months preconstruction avifaunal monitoring project
- 10. Port Nolloth Wind Energy Project 12-months preconstruction avifaunal monitoring project
- 11. Langhoogte Caledon Wind Energy Project 12-months preconstruction avifaunal monitoring project
- 12. Lunsklip Stilbaai Wind Energy Project 12-months preconstruction avifaunal monitoring project
- 13. Indwe Wind Energy Project 12-months preconstruction avifaunal monitoring project
- 14. Zeeland St Helena bay Wind Energy Project 12-months preconstruction avifaunal monitoring project
- 15. Wolseley Wind Energy Project 12-months preconstruction avifaunal monitoring project
- 16. Renosterberg Wind Energy Project 12-months preconstruction avifaunal monitoring project
- 17. De Aar North (Mulilo) Wind Energy Project 12-months preconstruction avifaunal monitoring project (2014)
- 18. De Aar South (Mulilo) Wind Energy Project 12-months bird monitoring
- 19. Namies Aggenys Wind Energy Project 12-months bird monitoring
- 20. Pofadder Wind Energy Project 12-months bird monitoring
- 21. Dwarsrug Loeriesfontein Wind Energy Project 12-months bird monitoring
- 22. Waaihoek Utrecht Wind Energy Project 12-months bird monitoring
- 23. Amathole Butterworth Utrecht Wind Energy Project 12-months bird monitoring & EIA specialist study
- 24. De Aar and Droogfontein Solar PV Pre- and Post-construction avifaunal monitoring
- 25. Makambako Wind Energy Facility (Tanzania) 12-month bird monitoring & EIA specialist study (Windlab)
- 26. R355 Wind Energy Facility 12-month bird monitoring (Mainstream)
- 27. Groenekloof Wind Energy Facility 12-month bird monitoring & EIA specialist study (Mulilo)
- 28. Tsitsikamma Wind Energy Facility 24-months post-construction monitoring (Cennergi)
- 29. Noupoort Wind Energy Facility 24-months post-construction monitoring (Mainstream)
- 30. Kokerboom Wind Energy Facility 12-month bird monitoring & EIA specialist study (Business Venture Investments)
- 31. Kuruman Wind Energy Facility 12-month bird monitoring & EIA specialist study (Mulilo)

- 32. Mañhica Wind Energy Facility 12-month bird monitoring & EIA specialist study (Windlab)
- 33. Kwagga Wind Energy Facility, Beaufort West, 12-months pre-construction monitoring (ABO)
- Pienaarspoort Wind Energy Facility, Touws River, Western Cape, 12-months pre-construction monitoring (ABO). Koup 1 and 2 Wind Energy Facilities, Beaufort West, Western Cape, 12 months pre-construction monitoring (Genesis Eco-energy)
- 35. Duiker Wind Energy Facility, Vredendal, Western Cape 12 months pre-construction monitoring (ABO)
- 36. Perdekraal East Wind Energy Facility, Touws River, Western Cape, 18 months construction phase monitoring (Mainstream).
- 37. Swellendam Wind Energy Facility, Western Cape, 12-month pre-construction monitoring (Veld Renewables)
- 38. Lombardskraal Wind Energy Facility, Western Cape, 12-month pre-construction monitoring (Enertrag SA)
- 39. Mainstream Roan 1 & Heuweltjies Wind Energy Facilities, Western Cape, 12-month pre-construction monitoring (Mainstream)
- 40. Great Karoo Wind Energy Facility, Northern Cape, 12-month pre-construction monitoring (African Green Ventures).
- 41. Mpumalanga & Gauteng Wind and Hybrid Energy Facilities (6x), pre-construction monitoring (Enertrag SA)
- 42. Dordrecht Wind Energy Facilities, Eastern Cape, Screening Report (Enertrag SA)
- 43. Dordrecht Wind Energy Facilities, Eastern Cape, Screening Report (ACED)
- 44. Nanibees North & South Wind Energy Facilities, Northern Cape, Screening Report (juwi)
- 45. Sutherland Wind Energy Facilities, Northern Cape, Screening Report (WKN Windcurrent)
- 46. Pofadder Wind Energy Facility, Northern Cape, Screening Report (Atlantic Energy)
- 47. Haga Haga Wind Energy Facility, Eastern Cape, Amendment Report (WKN Windcurrent)
- 48. Banken Wind Energy Facility, Northern Cape, Screening Report (Atlantic Energy)
- 49. Hartebeest Wind Energy Facility, Western Cape, 12-month pre-construction monitoring (juwi).

Bird Impact Assessment studies and / or GIS analysis:

- 1. Aviation Bird Hazard Assessment Study for the proposed Madiba Bay Leisure Park adjacent to Port Elizabeth Airport.
- 2. Extension of Runway and Provision of Parallel Taxiway at Sir Seretse Khama Airport, Botswana Bird / Wildlife Hazard Management Specialist Study
- 3. Maun Airport Improvements Bird / Wildlife Hazard Management Specialist Study
- 4. Bird Impact Assessment Study Bird Helicopter Interaction The Bitou River, Western Cape Province South Africa
- 5. Proposed La Mercy Airport Bird Aircraft interaction specialists study using bird detection radar to assess swallow flocking behaviour
- 6. KwaZulu Natal Power Line Vulture Mitigation Project GIS analysis
- 7. Perseus-Zeus Powerline EIA GIS Analysis
- 8. Southern Region Pro-active GIS Blue Crane Collision Project.
- Specialist advisor ~ Implementation of a bird detection radar system and development of an airport wildlife hazard management and operational environmental management plan for the King Shaka International Airport
- 10. Matsapha International Airport bird hazard assessment study with management recommendations
- 11. Evaluation of aviation bird strike risk at candidate solid waste disposal sites in the Ekurhuleni Metropolitan Municipality
- 12. Gateway Airport Authority Limited Gateway International Airport, Polokwane: Bird hazard assessment; Compile a bird hazard management plan for the airport
- 13. Bird Specialist Study Evaluation of aviation bird strike risk at the Mwakirunge Landfill site near Mombasa Kenya
- 14. Bird Impact Assessment Study Proposed Weltevreden Open Cast Coal Mine Belfast, Mpumalanga
- 15. Avian biodiversity assessment for the Mafube Colliery Coal mine near Middelburg Mpumalanga
- 16. Avifaunal Specialist Study SRVM Volspruit Mining project Mokopane Limpopo Province
- 17. Avifaunal Impact Assessment Study (with specific reference to African Grass Owls and other Red List species) Stone Rivers Arch
- 18. Airport bird and wildlife hazard management plan and training to Swaziland Civil Aviation Authority (SWACAA) for Matsapha and Sikhupe International Airports
- 19. Avifaunal Impact Scoping & EIA Study Renosterberg Wind Farm and Solar PV site
- 20. Bird Impact Assessment Study Proposed 60 year Ash Disposal Facility near to the Kusile Power Station
- 21. Avifaunal pre-feasibility assessment for the proposed Montrose dam, Mpumalanga
- 22. Bird Impact Assessment Study Proposed ESKOM Phantom Substation near Knysna, Western Cape
- 23. Habitat sensitivity map for Denham's Bustard, Blue Crane and White-bellied Korhaan in the Kouga Municipal area of the Eastern Cape Province

- 24. Swaziland Civil Aviation Authority Sikhuphe International Airport Bird hazard management assessment
- 25. Avifaunal monitoring extension of Specialist Study SRVM Volspruit Mining project Mokopane Limpopo Province
- 26. Avifaunal Specialist Study Rooikat Hydro Electric Dam Hope Town, Northern Cape
- 27. The Stewards Pan Reclamation Project Bird Impact Assessment study
- 28. Airports Company South Africa Avifaunal Specialist Consultant Airport Bird and Wildlife Hazard Mitigation

Geographic Information System analysis & maps

- 1. ESKOM Power line Makgalakwena EIA GIS specialist & map production
- 2. ESKOM Power line Benficosa EIA GIS specialist & map production
- 3. ESKOM Power line Riversong EIA GIS specialist & map production
- 4. ESKOM Power line Waterberg NDP EIA GIS specialist & map production
- 5. ESKOM Power line Bulge Toulon EIA GIS specialist & map production
- 6. ESKOM Power line Bulge DORSET EIA GIS specialist & map production
- 7. ESKOM Power lines Marblehall EIA GIS specialist & map production
- 8. ESKOM Power line Grootpan Lesedi EIA GIS specialist & map production
- 9. ESKOM Power line Tanga EIA GIS specialist & map production
- 10. ESKOM Power line Bokmakierie EIA GIS specialist & map production
- 11. ESKOM Power line Rietfontein EIA GIS specialist & map production
- 12. Power line Anglo Coal EIA GIS specialist & map production
- 13. ESKOM Power line Camcoll Jericho EIA GIS specialist & map production
- 14. Hartbeespoort Residential Development GIS specialist & map production
- 15. ESKOM Power line Mantsole EIA GIS specialist & map production
- 16. ESKOM Power line Nokeng Flourspar EIA GIS specialist & map production
- 17. ESKOM Power line Greenview EIA GIS specialist & map production
- 18. Derdepoort Residential Development GIS specialist & map production
- 19. ESKOM Power line Boynton EIA GIS specialist & map production
- 20. ESKOM Power line United EIA GIS specialist & map production
- 21. ESKOM Power line Gutshwa & Malelane EIA GIS specialist & map production
- 22. ESKOM Power line Origstad EIA GIS specialist & map production
- 23. Zilkaatsnek Development Public Participation map production
- 24. Belfast Paarde Power line GIS specialist & map production
- 25. Solar Park Solar Park Integration Project Bird Impact Assessment Study avifaunal GIS analysis.
- 26. Kappa-Omega-Aurora 765kV Bird Impact Assessment Report Avifaunal GIS analysis.
- 27. Gamma Kappa 2nd 765kV Bird Impact Assessment Report Avifaunal GIS analysis.
- 28. ESKOM Power line Kudu-Dorstfontein Amendment EIA GIS specialist & map production.
- 29. Proposed Heilbron filling station EIA GIS specialist & map production
- 30. ESKOM Lebatlhane EIA GIS specialist & map production
- 31. ESKOM Pienaars River CNC EIA GIS specialist & map production
- 32. ESKOM Lemara Phiring Ohrigstad EIA GIS specialist & map production
- 33. ESKOM Pelly-Warmbad EIA GIS specialist & map production
- 34. ESKOM Rosco-Bracken EIA GIS specialist & map production
- 35. ESKOM Ermelo-Uitkoms EIA GIS specialist & map production
- 36. ESKOM Wisani bridge EIA GIS specialist & map production
- 37. City of Tswane New bulkfeeder pipeline projects x3 Map production
- 38. ESKOM Lebohang Substation and 132kV Distribution Power Line Project Amendment GIS specialist & map production
- 39. ESKOM Geluk Rural Powerline GIS & Mapping
- 40. Eskom Kimberley Strengthening Phase 4 Project GIS & Mapping
- 41. ESKOM Kwaggafontein Amandla Amendment Project GIS & Mapping
- 42. ESKOM Lephalale CNC GIS Specialist & Mapping
- 43. ESKOM Marken CNC GIS Specialist & Mapping
- 44. ESKOM Lethabong substation and powerlines GIS Specialist & Mapping
- 45. ESKOM Magopela- Pitsong 132kV line and new substation GIS Specialist & Mapping

Professional affiliations

South African Council for Natural Scientific Professions (SACNASP) registered Professional Natural Scientist (reg. nr 400177/09) – specialist field: Zoological Science. Registered since 2009.

Environmental Affairs REPUBLIC OF SOUTH AFRICA	
TAILS OF THE SPECIALIST, DECLARATION (OF INTEREST AND UNDERTAKING UNDER OATH
	(For official use only)
e Reference Number: EAS Reference Number:	DEA/EIA/
ate Received:	
pplication for authorisation in terms of the Nationa d the Environmental Impact Assessment (EIA) F	al Environmental Management Act, Act No. 107 of 1998, as amended egulations, 2014, as amended (the Regulations)
ROJECT TITLE	
Nine Photovoltaic (PV) facilities and nrike, Stilfontein, Sparrow, Starling and Swift;	ciated infrastructure: Voelnessie A, Voelnessie B, Voelnessie C;
ndly note the following:	
Environmental Impact Reporting where this De	epartment is the Competent Authority.
This form is current as of 01 September 2018 Practitioner (EAP) to ascertain whether subscompetent Authority. The latest https://www.environment.gov.za/documents/fo A copy of this form containing original signatu department for consideration. All documentation delivered to the physical Departmental Officer Hours which is visible or All EIA related documents (includes applicated emailed; delivered to Security or placed in submissions are accepted.	3. It is the responsibility of the Applicant / Environmental Assessment equent versions of the form have been published or produced by the available Departmental templates are available at prms. ures must be appended to all Draft and Final Reports submitted to the address contained in this form must be delivered during the official
This form is current as of 01 September 2018 Practitioner (EAP) to ascertain whether subscompetent Authority. The latest https://www.environment.gov.za/documents/for A copy of this form containing original signatu department for consideration. All documentation delivered to the physical Departmental Officer Hours which is visible or All EIA related documents (includes applicate emailed; delivered to Security or placed in	B. It is the responsibility of the Applicant / Environmental Assessment equent versions of the form have been published or produced by the available Departmental templates are available at orms. ures must be appended to all Draft and Final Reports submitted to the address contained in this form must be delivered during the official in the Departmental gate. tion forms, reports or any EIA related submissions) that are faxed; the Departmental Tender Box will not be accepted, only hardcopy
This form is current as of 01 September 2018 Practitioner (EAP) to ascertain whether subs Competent Authority. The latest https://www.environment.gov.za/documents/fo A copy of this form containing original signatu department for consideration. All documentation delivered to the physical Departmental Officer Hours which is visible or All EIA related documents (includes applica emailed; delivered to Security or placed in submissions are accepted. epartmental Details ostal address: epartment of Environmental Affairs ttention: Chief Director: Integrated Environmental rivate Bag X447 retoria	8. It is the responsibility of the Applicant / Environmental Assessment equent versions of the form have been published or produced by the available Departmental templates are available at orms. ures must be appended to all Draft and Final Reports submitted to the address contained in this form must be delivered during the official in the Departmental gate. tion forms, reports or any EIA related submissions) that are faxed; the Departmental Tender Box will not be accepted, only hardcopy
This form is current as of 01 September 2018 Practitioner (EAP) to ascertain whether subs Competent Authority. The latest https://www.environment.gov.za/documents/fo A copy of this form containing original signatu department for consideration. All documentation delivered to the physical Departmental Officer Hours which is visible or All EIA related documents (includes applica emailed; delivered to Security or placed in submissions are accepted. epartment of Environmental Affairs ttention: Chief Director: Integrated Environmenta rivate Bag X447 retoria 001 hysical address: epartment of Environmental Affairs ttention: Chief Director: Integrated Environmenta nvironment House 73 Steve Biko Road	8. It is the responsibility of the Applicant / Environmental Assessment equent versions of the form have been published or produced by the available Departmental templates are available at orms. Ires must be appended to all Draft and Final Reports submitted to the address contained in this form must be delivered during the official in the Departmental gate. tion forms, reports or any EIA related submissions) that are faxed; the Departmental Tender Box will not be accepted, only hardcopy I Authorisations

1. SPECIALIST INFORMATION

Specialist Company Name:	Afrimage Photography (Pty) Lto	Afrimage Photography (Pty) Ltd t/a Chris van Rooyen Consulting			
B-BBEE	Contribution level (indicate 1	4			
	to 8 or non-compliant)		-		
Specialist name:	Chris van Rooyen				
Specialist Qualifications:	BA LLB				
Professional	I work under the supervisio	on of and in	associati	on with A	bert Froneman (MSc
affiliation/registration:	Conservation Biology) (SACN	ASP Zoologic	al Science	e Registratio	on number 400177/09)
	as stipulated by the Natural Sc		sions Act 2	27 of 2003.	
Physical address:	6 Pladda Drive, Plettenberg Ba	ay, 2122			
Postal address:	P.O. Box 2676, Fourways		4		
Postal code:	2055				
Telephone:	0824549570				
E-mail:	Vanrooyen.chris@gmail.com				

2. DECLARATION BY THE SPECIALIST

I, Christiaan Stephanus van Rooyen, declare that -

- I act as the independent specialist in this application;
- I will perform the work relating to the application in an objective manner, even if this results in views and findings that are not favourable to the applicant;
- I declare that there are no circumstances that may compromise my objectivity in performing such work;
- I have expertise in conducting the specialist report relevant to this application, including knowledge of the Act, Regulations and any guidelines that have relevance to the proposed activity;
- I will comply with the Act, Regulations and all other applicable legislation;
- I have no, and will not engage in, conflicting interests in the undertaking of the activity;
- I undertake to disclose to the applicant and the competent authority all material information in my possession that
 reasonably has or may have the potential of influencing any decision to be taken with respect to the application by
 the competent authority; and the objectivity of any report, plan or document to be prepared by myself for
 submission to the competent authority;
- all the particulars furnished by me in this form are true and correct; and
- I realise that a false declaration is an offence in terms of regulation 48 and is punishable in terms of section 24F of the Act.

Signature of the Specialist <

Chris van Rooyen Consulting

Name of Company: 05 May 2022 Date

Details of Specialist, Declaration and Undertaking Under Oath

Page 2 of 3

3. UNDERTAKING UNDER OATH/ AFFIRMATION

I, Christiaan Stephanus van Rooyen, swear under oath / affirm that all the information submitted or to be submitted for the purposes of this application is true and correct.

Signature of the Specialist

Afrimage Photography (Pty) Ltd

Name of Company

10 May 2022 Date

7132220-5 547 NGUBOMBI

Signature of the Commissioner of Oaths

2022-05-10 Date

2022 -05- 1 0

SOUTH AFRICAN POLICE SERVICE

PLETTENBERG BAY

PLETTENBERGBAAI

Details of Specialist, Declaration and Undertaking Under Oath

Page 3 of 3

APPENDIX C1: SPECIES LIST FOR BROADER AREA

Group	Species name	Taxonomic name	Full protocol	Ad hoc protocol	Global status	Regional status
	Bokmakierie	Telophorus zeylonus	37.08	4.55	-	-
	Brubru	Nilaus afer	10.11	0.00	-	-
	Mallard	Anas platyrhynchos	1.12	0.00	-	-
	Neddicky	Cisticola fulvicapilla	66.29	4.55	-	-
	Quailfinch	Ortygospiza atricollis	29.21	4.55	-	-
Duck	African Black Duck	Anas sparsa	1.12	0.00	-	-
Apalis	Bar-throated Apalis	Apalis thoracica	3.37	0.00	-	-
Darter	African Darter	Anhinga rufa	4.49	0.00	-	-
Barbet	Acacia Pied Barbet	Tricholaema leucomelas	84.27	27.27	-	-
Barbet	Black-collared Barbet	Lybius torquatus	22.47	0.00	-	-
Barbet	Crested Barbet	Trachyphonus vaillantii	61.80	4.55	-	-
Batis	Chinspot Batis	Batis molitor	8.99	0.00	-	-
Batis	Pririt Batis	Batis pririt	8.99	0.00	-	-
Bee-eater	European Bee-eater	Merops apiaster	30.34	0.00	-	-
Bee-eater	Little Bee-eater	Merops pusillus	29.21	9.09	-	-
Bee-eater	White-fronted Bee-eater	Merops bullockoides	12.36	0.00	-	-
Bishop	Southern Red Bishop	Euplectes orix	85.39	27.27	-	-
Bishop	Yellow-crowned Bishop	Euplectes afer	19.10	4.55	-	-
Bulbul	African Red-eyed Bulbul	Pycnonotus nigricans	95.51	27.27	-	-
Bunting	Cape Bunting	Emberiza capensis	1.12	0.00	-	-
Bunting	Cinnamon-breasted Bunting	Emberiza tahapisi	30.34	4.55	-	-
Bunting	Golden-breasted Bunting	Emberiza flaviventris	1.12	0.00	-	-
Eagle	African Fish Eagle	Haliaeetus vocifer	1.12	0.00	-	-
Canary	Black-throated Canary	Crithagra atrogularis	79.78	36.36	-	-
Canary	Yellow Canary	Crithagra flaviventris	70.79	13.64	-	-
Canary	Yellow-fronted Canary	Crithagra mozambica	3.37	0.00	-	-
Chat	Ant-eating Chat	Myrmecocichla formicivora	12.36	0.00	-	-
Chat	Familiar Chat	Oenanthe familiaris	17.98	0.00	-	-
Cisticola	Desert Cisticola	Cisticola aridulus	48.31	0.00	-	-
Cisticola	Levaillant's Cisticola	Cisticola tinniens	26.97	9.09	_	-
Cisticola	Rattling Cisticola	Cisticola chiniana	31.46	0.00	-	-
Cisticola	Wing-snapping Cisticola	Cisticola ayresii	2.25	0.00	-	-
Cisticola	Zitting Cisticola	Cisticola juncidis	32.58	13.64	-	_
Rail	African Rail	Rallus caerulescens	1.12	0.00	_	-
Ibis	African Sacred Ibis	Threskiornis aethiopicus	42.70	9.09	_	-
Snipe	African Snipe	Gallinago nigripennis	6.74	0.00	_	-
Spoonbill	African Spoonbill	Platalea alba	6.74	0.00		
Coucal	Burchell's Coucal	Centropus burchellii	5.62	0.00		-
Swamphen	African Swamphen	Porphyrio madagascariensis	2.25	0.00	-	-

Group	Species name	Taxonomic name	Full protocol	Ad hoc protocol	Global status	Regional status
Crombec	Long-billed Crombec	Sylvietta rufescens	6.74	0.00	-	-
Falcon	Amur Falcon	Falco amurensis	5.62	0.00	-	-
Cuckoo	Diederik Cuckoo	Chrysococcyx caprius	34.83	0.00	-	-
Cuckoo	Great Spotted Cuckoo	Clamator glandarius	1.12	0.00	-	-
Cuckoo	Jacobin Cuckoo	Clamator jacobinus	2.25	0.00	-	-
Heron	Black-headed Heron	Ardea melanocephala	16.85	4.55	-	-
Dove	Cape Turtle Dove	Streptopelia capicola	58.43	4.55	-	-
Dove	Laughing Dove	Spilopelia senegalensis	94.38	40.91	-	-
Dove	Namaqua Dove	Oena capensis	48.31	18.18	-	-
Dove	Red-eyed Dove	Streptopelia semitorquata	77.53	0.00	-	-
Dove	Rock Dove	Columba livia	44.94	4.55	-	-
Crake	Black Crake	Zapornia flavirostra	2.25	0.00	-	-
Heron	Black-crowned Night Heron	Nycticorax nycticorax	1.12	0.00	-	-
Lapwing	Blacksmith Lapwing	Vanellus armatus	83.15	18.18	-	-
Kite	Black-winged Kite	Elanus caeruleus	58.43	36.36	-	-
White-eye	Cape White-eye	Zosterops virens	7.87	0.00	-	-
Stilt	Black-winged Stilt	Himantopus himantopus	6.74	0.00	-	-
Shoveler	Cape Shoveler	Spatula smithii	3.37	0.00	-	-
Cisticola	Cloud Cisticola	Cisticola textrix	22.47	0.00	-	-
Buzzard	Common Buzzard	Buteo buteo	5.62	0.00	-	-
Eremomela	Yellow-bellied Eremomela	Eremomela icteropygialis	1.12	0.00	-	-
Goose	Egyptian Goose	Alopochen aegyptiaca	24.72	0.00	-	-
Moorhen	Common Moorhen	Gallinula chloropus	4.49	0.00	-	-
Finch	Cut-throat Finch	Amadina fasciata	3.37	0.00	-	-
Finch	Red-headed Finch	Amadina erythrocephala	32.58	27.27	-	-
Firefinch	African Firefinch	Lagonosticta rubricata	1.12	0.00	-	-
Firefinch	Jameson's Firefinch	Lagonosticta rhodopareia	5.62	0.00	-	-
Firefinch	Red-billed Firefinch	Lagonosticta senegala	25.84	4.55	-	-
Fiscal	Southern Fiscal	Lanius collaris	89.89	27.27	-	-
Flycatcher	African Paradise Flycatcher	Terpsiphone viridis	10.11	0.00	-	-
Flycatcher	Spotted Flycatcher	Muscicapa striata	19.10	0.00	-	-
Sandpiper	Curlew Sandpiper	Calidris ferruginea	1.12	0.00	NT	LC
Flycatcher	Fiscal Flycatcher	Melaenornis silens	69.66	4.55	-	-
Francolin	Orange River Francolin	Scleroptila gutturalis	8.99	0.00	-	-
Go-away-bird	Grey Go-away-bird	Crinifer concolor	7.87	0.00	-	-
Honey-		Pornis anivorus	1 4 0	0.00		
buzzard Goose	European Honey-buzzard Domestic Goose	Pernis apivorus 54nswer 54nswer domesticus	1.12 42.70	0.00 22.73	-	-
Flycatcher	Fairy Flycatcher	Stenostira scita	2.25	0.00	-	-
Goshawk	Gabar Goshawk	Micronisus gabar	7.87	0.00	-	-
Kestrel	Greater Kestrel	Falco rupicoloides	10.11	4.55	-	-

Group	Species name	Taxonomic name	Full protocol	Ad hoc protocol	Global status	Regional status
Ibis	Glossy Ibis	Plegadis falcinellus	8.99	0.00	-	-
Grebe	Great Crested Grebe	Podiceps cristatus	1.12	0.00	-	-
Ibis	Hadada Ibis	Bostrychia hagedash	70.79	4.55	-	-
Egret	Great Egret	Ardea alba	3.37	0.00	-	-
Guineafowl	Helmeted Guineafowl	Numida meleagris	75.28	4.55	-	-
Heron	Grey Heron	Ardea cinerea	8.99	0.00	-	-
Gull	Grey-headed Gull	Chroicocephalus cirrocephalus	1.12	0.00	-	-
	Hamerkop	Scopus umbretta	1.12	0.00	-	-
Egret	Intermediate Egret	Ardea intermedia	3.37	0.00	-	-
Honeyguide	Lesser Honeyguide	Indicator minor	1.12	0.00	-	-
Ноорое	African Hoopoe	Upupa africana	47.19	0.00	-	-
Thrush	Karoo Thrush	Turdus smithi	26.97	4.55	-	-
Plover	Kittlitz's Plover	Charadrius pecuarius	2.25	0.00	-	-
Falcon	Lanner Falcon	Falco biarmicus	3.37	0.00	-	VU
Indigobird	Dusky Indigobird	Vidua funerea	2.25	0.00	-	-
Indigobird	Purple Indigobird	Vidua purpurascens	2.25	0.00	-	-
Indigobird	Village Indigobird	Vidua chalybeata	11.24	0.00	-	-
Kestrel	Lesser Kestrel	Falco naumanni	6.74	0.00	-	-
Korhaan	Northern Black Korhaan	Afrotis afraoides	83.15	22.73	-	-
Kingfisher	Brown-hooded Kingfisher	Halcyon albiventris	3.37	0.00	-	-
Egret	Little Egret	Egretta garzetta	6.74	0.00	-	-
Grebe	Little Grebe	Tachybaptus ruficollis	11.24	0.00	-	-
Stint	Little Stint	Calidris minuta	1.12	0.00	-	-
Crow	Pied Crow	Corvus albus	93.26	50.00	-	-
Kingfisher	Malachite Kingfisher	Corythornis cristatus	2.25	4.55	-	-
Lapwing	African Wattled Lapwing	Vanellus senegallus	1.12	0.00	-	-
Lapwing	Crowned Lapwing	Vanellus coronatus	95.51	31.82	-	-
Lark	Eastern Clapper Lark	Mirafra fasciolata	47.19	0.00	-	-
Lark	Red-capped Lark	Calandrella cinerea	5.62	4.55	-	-
Lark	Rufous-naped Lark	Mirafra africana	62.92	22.73	-	-
Lark	Sabota Lark	Calendulauda sabota	15.73	4.55	-	-
Lark	Spike-heeled Lark	Chersomanes albofasciata	5.62	0.00	-	-
Longclaw	Cape Longclaw	Macronyx capensis	35.96	0.00	-	-
Martin	Banded Martin	Riparia cincta	8.99	0.00	-	-
Martin	Brown-throated Martin	, Riparia paludicola	6.74	0.00	-	-
Owl	Marsh Owl	Asio capensis	2.25	0.00	-	-
Mousebird	Red-faced Mousebird	Urocolius indicus	67.42	13.64	-	-
Mousebird	Speckled Mousebird	Colius striatus	23.60	0.00	-	-
Mousebird	White-backed Mousebird	Colius colius	43.82	4.55	-	-
Myna	Common Myna	Acridotheres tristis	86.52	22.73	-	-
Ostrich	Common Ostrich	Struthio camelus	8.99	0.00	-	-

Group	Species name	Taxonomic name	Full protocol	Ad hoc protocol	Global status	Regional status
Sandpiper	Marsh Sandpiper	Tringa stagnatilis	2.25	0.00	-	-
Pigeon	Speckled Pigeon	Columba guinea	68.54	0.00	-	-
Pipit	African Pipit	Anthus cinnamomeus	56.18	4.55	-	-
Pipit	Buffy Pipit	Anthus vaalensis	1.12	0.00	-	-
Pipit	Plain-backed Pipit	Anthus leucophrys	3.37	0.00	-	-
Goshawk	Pale Chanting Goshawk	Melierax canorus	1.12	0.00	-	-
Avocet	Pied Avocet	Recurvirostra avosetta	2.25	0.00	-	-
Kingfisher	Pied Kingfisher	Ceryle rudis	5.62	0.00	-	-
Prinia	Black-chested Prinia	Prinia flavicans	94.38	27.27	-	-
Prinia	Tawny-flanked Prinia	Prinia subflava	6.74	0.00	-	-
Pytilia	Green-winged Pytilia	Pytilia melba	20.22	9.09	I	-
Quelea	Red-billed Quelea	Quelea quelea	68.54	22.73	-	-
Starling	Pied Starling	Lamprotornis bicolor	34.83	4.55	-	-
Robin-Chat	Cape Robin-Chat	Cossypha caffra	40.45	4.55	-	-
Teal	Red-billed Teal	Anas erythrorhyncha	13.48	0.00	-	-
Coot	Red-knobbed Coot	Fulica cristata	11.24	0.00	1	-
Cormorant	Reed Cormorant	Microcarbo africanus	17.98	4.55	I	-
Coimitorbill	Common Scimitarhill	Rhinopomastus	10.11	0.00		
Scimitarbill	Common Scimitarbill	cyanomelas	10.11	0.00	-	-
Scrub Robin	Kalahari Scrub Robin White-browed Scrub Robin	Cercotrichas paena	68.54	4.55	-	-
Scrub Robin		Cercotrichas leucophrys	2.25	0.00	-	-
Swallow	South African Cliff Swallow	Petrochelidon spilodera	25.84	22.73	-	-
Shelduck	South African Shelduck	Tadorna cana	2.25	0.00	-	-
Shrike	Crimson-breasted Shrike	Laniarius atrococcineus	12.36	0.00	-	-
Shrike	Lesser Grey Shrike	Lanius minor	5.62	4.55	-	-
Shrike	Red-backed Shrike	Lanius collurio	28.09	18.18	-	-
Pochard	Southern Pochard	Netta erythrophthalma	1.12	0.00	-	-
Sparrow	Cape Sparrow	Passer melanurus	85.39	4.55	-	-
Sparrow Sparrow	House Sparrow Southern Grey-headed Sparrow	Passer domesticus Passer diffusus	68.54 70.79	9.09 4.55	-	-
Sparrow	Yellow-throated Bush Sparrow	Gymnoris superciliaris	3.37	0.00	-	-
	Chestnut-backed Sparrow-	Exemptoria lougotio	4.40			
Sparrow-Lark Sparrow- Weaver	Lark White-browed Sparrow- Weaver	Eremopterix leucotis Plocepasser mahali	4.49 95.51	4.55 31.82	-	-
Eagle-Owl	Spotted Eagle-Owl	Bubo africanus	1.12	0.00	-	-
Spurfowl	Swainson's Spurfowl	Pternistis swainsonii	80.90	9.09	-	-
Goose	Spur-winged Goose	Plectropterus gambensis	6.74	0.00	-	-
Starling	Cape Starling	Lamprotornis nitens	80.90	22.73	-	-
Starling	Wattled Starling	Creatophora cinerea	39.33	18.18	-	-
Heron	Squacco Heron	Ardeola ralloides	2.25	0.00	-	-
Plover	Three-banded Plover	Charadrius tricollaris	7.87	0.00	-	-

Group	Species name	Taxonomic name	Full protocol	Ad hoc protocol	Global status	Regional status
Stonechat	African Stonechat	Saxicola torquatus	74.16	13.64	-	-
Egret	Western Cattle Egret	Bubulcus ibis	83.15	36.36	-	-
Sunbird	Amethyst Sunbird	Chalcomitra amethystina	6.74	0.00	-	-
Sunbird	White-bellied Sunbird	Cinnyris talatala	23.60	0.00	-	-
Tern	Whiskered Tern	Chlidonias hybrida	1.12	0.00	-	-
Swallow	Barn Swallow	Hirundo rustica	35.96	0.00	-	-
Swallow	Greater Striped Swallow	Cecropis cucullata	52.81	9.09	-	-
Swallow	Lesser Striped Swallow	Cecropis abyssinica	1.12	0.00	-	-
Swallow	Red-breasted Swallow	Cecropis semirufa	4.49	0.00	-	-
Swallow	White-throated Swallow	Hirundo albigularis	21.35	4.55	-	-
Vulture	White-backed Vulture	Gyps africanus	0.00	0.00	CR	CR
Swift	African Palm Swift	Cypsiurus parvus	48.31	13.64	-	-
Swift	Little Swift	Apus affinis	28.09	9.09	-	-
Swift	White-rumped Swift	Apus caffer	25.84	0.00	-	-
Tchagra	Brown-crowned Tchagra	Tchagra australis	25.84	4.55	-	-
Cormorant	White-breasted Cormorant	Phalacrocorax lucidus	2.25	4.55	-	-
Duck	White-faced Whistling Duck	Dendrocygna viduata	7.87	0.00	-	-
Tern	White-winged Tern	Chlidonias leucopterus	1.12	0.00	-	-
Thick-knee	Spotted Thick-knee	Burhinus capensis	7.87	0.00	-	-
Sandpiper	Wood Sandpiper	Tringa glareola	6.74	0.00	-	-
Thrush	Groundscraper Thrush	Turdus litsitsirupa	2.25	0.00	-	-
Tit	Ashy Tit	Melaniparus cinerascens	6.74	4.55	-	-
Tit	Cape Penduline Tit	Anthoscopus minutus	1.12	0.00	-	-
Duck	Yellow-billed Duck	Anas undulata	20.22	0.00	-	-
Wagtail	Cape Wagtail	Motacilla capensis	43.82	4.55	-	-
Warbler	African Reed Warbler	Acrocephalus baeticatus	0.00	4.55	-	-
Warbler	Chestnut-vented Warbler	Curruca subcoerulea	79.78	9.09	-	-
Warbler	Great Reed Warbler	Acrocephalus arundinaceus	1.12	0.00	-	-
Warbler	Icterine Warbler	Hippolais icterina	1.12	0.00	-	-
Warbler	Lesser Swamp Warbler	Acrocephalus gracilirostris	3.37	0.00	-	-
Warbler	Willow Warbler	Phylloscopus trochilus	4.49	0.00	-	-
Waxbill	Black-faced Waxbill	Brunhilda erythronotos	8.99	0.00	-	-
Waxbill	Blue Waxbill	Uraeginthus angolensis	78.65	22.73	-	-
Waxbill	Common Waxbill	Estrilda astrild	3.37	4.55	-	-
Waxbill	Violet-eared Waxbill	Granatina granatina	6.74	4.55	-	-
Weaver	Scaly-feathered Weaver	Sporopipes squamifrons	49.44	22.73	-	-
Weaver	Southern Masked Weaver	Ploceus velatus	97.75	31.82	-	-
Weaver	Thick-billed Weaver	Amblyospiza albifrons	1.12	0.00	-	-
Wheatear	Capped Wheatear	Oenanthe pileata	21.35	4.55	-	-
Wheatear	Mountain Wheatear	Myrmecocichla monticola	7.87	4.55	-	-
Stork	Yellow-billed Stork	Mycteria ibis	1.12	0.00	-	EN

Group	Species name	Taxonomic name	Full protocol	Ad hoc protocol	Global status	Regional status
White-eye	Orange River White-eye	Zosterops pallidus	55.06	4.55	-	-
Whitethroat	Common Whitethroat	Curruca communis	2.25	0.00	-	-
Whydah	Long-tailed Paradise Whydah	Vidua paradisaea	26.97	22.73	-	-
Whydah	Pin-tailed Whydah	Vidua macroura	52.81	0.00	-	-
Whydah	Shaft-tailed Whydah	Vidua regia	16.85	4.55	-	-
Widowbird	Long-tailed Widowbird	Euplectes progne	40.45	4.55	-	-
Widowbird	Red-collared Widowbird	Euplectes ardens	5.62	0.00	-	-
Widowbird	White-winged Widowbird	Euplectes albonotatus	11.24	0.00	-	-
Wood Hoopoe	Green Wood Hoopoe	Phoeniculus purpureus	7.87	0.00	-	-
Woodpecker	Cardinal Woodpecker	Dendropicos fuscescens	3.37	0.00	-	-
Wryneck	Red-throated Wryneck	Jynx ruficollis	1.12	0.00	-	-

APPENDIX C2: SPECIES LIST FOR THE SITE SURVEYS

Solar Priority Species		Transects	Incidental
Blacksmith Lapwing	Vanellus armatus	*	
Cloud Cisticola	Cisticola textrix	*	
Fiscal Flycatcher	Melaenornis silens	*	
Pied Starling	Lamprotornis bicolor	*	*
Red-billed Teal	Anas erythrorhyncha		*
Western Cattle Egret	Bubulcus ibis	*	
White-faced Whistling Duck	Dendrocygna viduata		*
Yellow-billed Duck	Anas undulata		*
White-backed Vulture	Gyps africanus		*
9		5	5
Non-Priority Species		Transects	Incidental
Acacia Pied Barbet	Tricholaema leucomelas	*	*
African Pipit	Anthus cinnamomeus	*	*
African quail-finch	Ortygospiza atricollis		*
African Red-eyed Bulbul	Pycnonotus nigricans	*	*
Ant-eating Chat	Myrmecocichla formicivora	*	
Banded Martin	Riparia cincta	*	
Barn Swallow	Hirundo rustica	*	
Black-chested Prinia	Prinia flavicans	*	
Black-faced Waxbill	Estrilda erythronotos	*	*
Blue Waxbill	Uraeginthus angolensis	*	
Bokmakierie	Telophorus zeylonus	*	*
Brown-crowned Tchagra	Tchagra australis	*	
Brubru	Nilaus afer	*	*
Cape glossy starling	Lamprotornis nitens	*	
Cape Longclaw	Macronyx capensis	*	*
Cape Sparrow	Passer melanurus	*	*
Cape turtle dove	Streptopelia capicola	*	*
Chestnut-backed Sparrow-Lark	Eremopterix leucotis	*	
Chestnut-vented Tit-babbler	Sylvia subcoerulea	*	*
Chinspot Batis	Batis molitor	*	
Common Ostrich	Struthio camelus	*	
Common Waxbill	Estrilda astrild		*
Coqui Francolin	Peliperdix coqui	*	
Crested Barbet	Trachyphonus vaillantii	*	
Crimson-breasted Shrike	Laniarius atrococcineus	*	
Crowned Lapwing	Vanellus coronatus	*	
Desert Cisticola	Cisticola aridulus	*	*
Diederik Cuckoo	Chrysococcyx caprius	*	*
Eastern Clapper Lark	Mirafra fasciolata	*	
Hadeda ibis	Bostrychia hagedash	*	*

Non-Priority Species		Transects	Incidental
Helmeted Guineafowl	Numida meleagris	*	*
House Sparrow	Passer domesticus	*	
Kalahari Scrub Robin	Cercotrichas paena	*	*
Laughing Dove	Spilopelia senegalensis	*	
Lesser Grey Shrike	Lanius minor	*	
Little Bee-eater	Merops pusillus	*	
Long-billed Crombec	Sylvietta rufescens	*	*
Namaqua Dove	Oena capensis	*	
Neddicky	Cisticola fulvicapilla	*	*
Northern Black Korhaan	Afrotis afraoides	*	
Orange River Francolin	Scleroptila gutturalis	*	
Orange River White-eye	Zosterops pallidus	*	
Pied Crow	Corvus albus	*	*
Pin-tailed Whydah	Vidua macroura	*	*
Plain-backed Pipit	Anthus leucophrys	*	
Rattling Cisticola	Cisticola chiniana	*	
Red-backed Shrike	Lanius collurio	*	*
Red-eyed Dove	Streptopelia semitorquata	*	
Red-faced Mousebird	Urocolius indicus	*	
Red-throated Wryneck	Jynx ruficollis	*	
Rufous-naped Lark	Mirafra africana	*	*
Sabota Lark	Calendulauda sabota	*	*
Scaly-feathered finch	Sporopipes squamifrons	*	
Southern Fiscal	Lanius collaris	*	
Southern Grey-headed Sparrow	Passer diffusus	*	*
Southern Masked Weaver	Ploceus velatus	*	*
Southern Red Bishop	Euplectes orix	*	
Speckled Mousebird	Colius striatus		*
Speckled Pigeon	Columba guinea	*	
Spike-heeled Lark	Chersomanes albofasciata	*	
Spotted Flycatcher	Muscicapa striata	*	
Spotted Thick-knee	Burhinus capensis	*	
Swainson's Spurfowl	Pternistis swainsonii	*	
Violet-eared Waxbill	Uraeginthus granatinus	*	
White-backed Mousebird	Colius colius	*	*
White-browed Scrub Robin	Cercotrichas leucophrys	*	
White-browed Sparrow-Weaver	Plocepasser mahali	*	*
Willow Warbler	Phylloscopus trochilus	*	*
Yellow Canary	Crithagra flaviventris	*	
Yellow-crowned Bishop	Euplectes afer		*
Zitting Cisticola	Cisticola juncidis	*	*
71	Subtotal	67	32
	Grand total	72	37

APPENDIX D: IMPACT RATINGS ESKOM-SIDE OF STILFONTEIN SUBSTATION AND 132kV GRID CONNECTION

1 Baseline aspects

The following distinct features relevant to avifauna are present:

1.1 Natural habitat

• Open Woodland

1.2 Anthropogenic modifications

• The Hermes/Pluto 400kV 2 High Voltage Overhead Powerline

2 Sensitivity map

Medium sensitivity: White-backed Vultures were recorded roosting on the Hermes – Pluto 400kV 2 overhead power line during the first field visit.



Figure D1: Stilfontein Grid sensitivities map

3 Impact rating

The potential impacts identified in the course of the study are:

3.1 Construction Phase

• Displacement of certain priority avifaunal species due to disturbance associated with the construction of the Eskom-side substation and associated 132kV overhead line.

	Extent	Intensity	Duration	Consequence	Probability	Significance	Status	Confidence
Without	Local	High	Short- term	Low	Definite	LOW	– ve	High
mitigation	1	3	1	5			-	5

Essential mitigation measures:

- Construction activity should be restricted to the immediate footprint of the infrastructure as far as possible.
- Access to the remainder of the site should be strictly controlled to prevent unnecessary disturbance of priority species.
- Measures to control noise and dust should be applied according to current best practice in the industry.
- Maximum use should be made of existing access roads and the construction of new roads should be kept to a minimum.

With	Local	Medium	Short- term	Very low	Definite	VERY LOW	– ve	High
mitigation	1	2	1	4				

• Displacement of certain priority avifaunal species due to habitat transformation associated with the construction of the Eskom-side substation and associated 132kV overhead line

	Extent	Intensity	Duration	Consequence	Probability	Significance	Status	Confidence
Without	Local	Medium	Long- term	Medium	Probable	MEDIUM	– ve	Medium
mitigation	1	2	3	6		-	-	

Essential mitigation measures:

- Construction activity should be restricted to the immediate footprint of the infrastructure
- Access to the remainder of the site should be strictly controlled to prevent unnecessary disturbance of priority species.
- Maximum use should be made of existing access roads and the construction of new roads should be kept to a minimum.
- The mitigation measures proposed by the botanical specialist must be strictly enforced.

|--|

3.2 Operational Phase

• Mortality of certain avifaunal priority species due to collisions with 132kV overhead lines

	Extent	Intensity	Duration	Consequence	Probability	Significance	Status	Confidence
Without	Local	Medium	Long- term	Medium	Probable	Probable MEDIUM		Medium
mitigation	1	2	3	6			– ve	
 Essential mitigation measures: Eskom approved Bird Flight Diverters must be installed on the entire 132kV grid connection, on the earthwire, according to the applicable Eskom standard at the time. These devices must be installed as soon as the conductors are strung. 								
With mitigation	Local	Low	Long- term	Low	Possible	VERY LOW	– ve	Medium
magadon	1	1	3	5				

• Mortality of certain avifaunal priority species due to electrocutions in the Eskom-side substation

	Extent	Intensity	Duration	Consequence	Probability	Significance	Status	Confidence		
Without	Local	Medium	Long- term	Medium	Possible	LOW	– ve	High		
mitigation	1	2	3	6				5		
Essential n	Essential mitigation measures:									

• Due to the complicated design of the substation hardware, pro-active mitigation in the form of insulation of all live components is not a practical option. Instead, the situation must be monitored, and should electrocutions of priority species be recorded, reactive mitigation could be applied in the form of insulation of relevant live components. This is an acceptable approach because Red List priority species are unlikely to frequent the switching station and substation and be electrocuted.

		-						
With	Local	Low	Long- term	Low	Improbable	VERY LOW	– ve	High
mitigation	1	1	3	5	I	_	-	5

• Mortality of certain avifaunal priority species due to electrocutions on the 132kV overhead lines.

	Extent	Intensity	Duration	Consequence	Probability	Significance	Status	Confidence	
Without	Regional	Medium	Long- term	High	Probable	HIGH	– ve	High	
mitigation	2	2	3	7					
Econtial mitigation measures									

Essential mitigation measures:

• The Eskom approved pole design must be vulture-friendly and must be signed off by the avifaunal specialist.

With	Regional	Low	Long- term	Medium	Improbable	LOW	– ve	High
mitigation	2	1	3	6				•

3.3 Decommissioning Phase

• Displacement of certain priority avifaunal species due to disturbance associated with the dismantling of the Eskom-side substations and associated 132kV overhead lines.

	Extent	Intensity	Duration	Consequence	Probability	Significance	Status	Confidence	
Without	Local	High	Short- term	Low	Definite	LOW	– ve	High	
mitigation	1	3	1	5		-		5	
Essential mitigation measures:									
Dismantling activity should be restricted to the immediate footprint of the infrastructure as far as possible.									
Access specie		inder of the s	ite should be	e strictly controlled	to prevent unr	necessary disturb	pance of pr	iority	
Measu	ires to contro	l noise and d	ust should be	e applied accordin	g to current be	st practice in the	industry.		
 Maximum use should be made of existing access roads and the construction of new roads should be kept to a minimum. 									
With	Local	Medium	Short- term	Very low	Definite	VERY LOW	– ve	High	
mitigation	1	2	1	4				5	

A comparison between pre-and post-mitigation significance ratings is shown in below.

Impact	Significance rating prior to mitigation	Significance rating post mitigation	Affected priority species
Displacement of certain priority avifaunal species due to disturbance associated with the construction of the Eskom-side substation and associated 132kV overhead line.	LOW	VERY LOW	Black-winged Kite Gabar Goshawk Greater Kestrel Helmeted Guineafowl Lanner Falcon Northern Black Korhaan Pied Crow Spotted Eagle-Owl White-backed Vulture
Displacement of certain priority avifaunal species due to habitat transformation associated with the construction of the Eskom- side substation and associated 132kV overhead line	MEDIUM	LOW	Amur Falcon Black-headed Heron Black-winged Kite Common Buzzard Gabar Goshawk Greater Kestrel Hadada Ibis Helmeted Guineafowl Lanner Falcon Lesser Kestrel Northern Black Korhaan Spotted Eagle-Owl Western Cattle Egret White-backed Vulture
Mortality of certain avifaunal priority species due to collisions with 132kV overhead lines	MEDIUM	VERY LOW	Black-headed Heron Egyptian Goose Hadada Ibis Northern Black Korhaan White-backed Vulture
Mortality of certain avifaunal priority species due to electrocutions in the Eskom- side substation	LOW	VERY LOW	Amur Falcon Black-headed Heron Black-winged Kite Common Buzzard Egyptian Goose Greater Kestrel Hadada Ibis Helmeted Guineafowl Lanner Falcon Lesser Kestrel Pied Crow Spotted Eagle-Owl

Impact	Significance rating prior to mitigation	Significance rating post mitigation	Affected priority species
Mortality of certain avifaunal priority species due to electrocutions on the 132kV overhead lines.	HIGH	LOW	White-backed Vulture
Displacement of certain priority avifaunal species due to disturbance associated with the dismantling of the Eskom-side substation and associated 132kV overhead line.	LOW	VERY LOW	Black-winged Kite Gabar Goshawk Greater Kestrel Helmeted Guineafowl Lanner Falcon Northern Black Korhaan Pied Crow Spotted Eagle-Owl White-backed Vulture

4 Selection of preferred substation location

Both substation alternatives are located in open woodland habitat and therefore the expected impact of habitat transformation will be identical for both alternatives. There is no preferred alternative from an avifaunal impact perspective, and both alternatives are deemed to be acceptable.

5 Impact statement

No fatal flaws were discovered during the investigations. It is therefore recommended that the activity is authorised, on condition that the proposed mitigation measures as detailed in the Impact Tables and the EMPr in Appendix D1 are strictly implemented. Both 33/132 kV substation location alternatives and tie-in of powerlines anywhere along the substation are deemed acceptable.

Appendix D1: Environmental Management Programme for ESKOMside Substations & 132kV overhead lines

Management Programme for the Planning and Design Phase

Impost	Mitigation/Management	and Actions	Monitoring		
Impact	Objectives and Outcomes		Methodology	Frequency	Responsibility
Avifauna: Mortality du	e to electrocution on the	32kV overhead line			
Mortality of avifauna, specifically Cape Vulture, due to electrocutions on the overhead powerline poles/towers.	Reduction of avian electrocution mortality	 The Eskom approved pole design must be vulture-friendly and must be signed off by the avifaunal specialist. 		Once-off	Contractor and ECO

Management Programme for the Construction Phase

	Mitigation/Management	Mitigation/Management		Monitoring	
Impact	Objectives and Outcomes	Actions	Methodology	Frequency	Responsibility
Avifauna: Disp	lacement due to disturban	ce			
The noise and movement associated with the construction activities at the development footprint will be a source of disturbance which would lead to the displacement of avifauna from the area	Prevent unnecessary displacement of avifauna by ensuring that contractors are aware of the requirements of the Construction Environmental Management Programme (CEMPr.)	 A site-specific CEMPr must be implemented, which gives appropriate and detailed description of how construction activities must be conducted. All contractors are to adhere to the CEMPr and should apply good environmental practice during construction. The CEMPr must specifically include the following: 1. No off-road driving; 2. Maximum use of existing roads, where possible; 3. Measures to control noise and dust according to latest best practice; 4. Restricted access to the rest of the property; 	 Implementation of the CEMPr. Oversee activities to ensure that the CEMPr is implemented and enforced via site audits and inspections. Report and record any non- compliance. Ensure that construction personnel are made aware of the impacts relating to off-road driving. Construction access roads must be demarcated clearly. Undertake site inspections to verify. Monitor the implementation of noise control mechanisms via site inspections and record and report non- compliance. Ensure that the construction area is demarcated clearly and that construction personnel are made aware of these demarcations. 	 On a daily basis Weekly Weekly Weekly 	 Contractor and ECO Contractor and ECO Contractor and ECO Contractor and ECO

Impact	Mitigation/Management	Mitigation/Management Actions	Monitoring			
	Objectives and Outcomes		Methodology	Frequency	Responsibility	
			Monitor via site inspections and report non- compliance.			
Avifauna: Disp	lacement due to habitat tra	ansformation	L			
Total or partial displacement of avifauna due to habitat transformation associated with the vegetation clearance and the presence of the substations and associated 132kV overhead line.	Prevent unnecessary displacement of avifauna by ensuring that the rehabilitation of transformed areas is implemented by an appropriately qualified rehabilitation specialist, according to the recommendations of the botanical specialist study.	Monitor rehabilitation via site audits and site inspections to ensure compliance. Record and report any non- compliance.	 Appointment of rehabilitation specialist to develop habitat rehabilitation plan (HRP). Site inspections to monitor progress of rehabilitation. Adaptive management to ensure HRP goals are met. 	 Once-off Once a year (or as recommended by the botanical specialist) As and when required 	 Project Developer Facility Environmental Manager or ECO, whichever is applicable Project Developer and Facility Operational Manager 	
Avifauna: Mo	rtality of avifauna due to c	ollision with the overhead	powerline	•	1	
Mortality of priority avifauna due to collision with the 132kV overhead line.		Eskom approved Bird Flight Diverters (BFDs) must be installed on the entire 132kV grid connection, on the earthwire, according to the applicable Eskom standard at the time.	 BFDs must be installed as soon as the conductors are strung. BFDs to be maintained on sections of powerline during the operational life span of the 132kV powerline 	1. Once-off 2. As and when needed	 Project Developer Project Developer and Facility Environmental Manager 	

Management Programme for the Operational Phase

Impact	Mitigation/Management Objectives and	witigation/wanagement	Monitoring		
impuot	Outcomes	Actions	Methodology Frequency	Responsibility	
Avifauna: Elec	trocution in the Eskom-sic	le substations			
Electrocution of priority species in the Eskom-side substations	avian electrocution mortality	Monitor the electrocution mortality within the substation. Apply mitigation if electrocution happens regularly.	Regular inspections of the onsite substation yard	Weekly	Facility operator

Impact	Mitigation/Management Objectives and	Mitigation/Management Actions		Monitoring	
Impact	Outcomes	witigation/wanagement Actions	Methodology	Frequency	Responsibility
Avifauna: Dis	placement due to disturba	nce			
The noise and movement associated with the dismantling activities will be a source of disturbance which would lead to the displacement of avifauna from the area	Prevent unnecessary displacement of avifauna by ensuring that contractors are aware of the requirements of the Decommissioning EMPr.	A site-specific Decommissioning EMPr (DEMPr) must be implemented, which gives appropriate and detailed description of how construction activities must be conducted. All contractors are to adhere to the DEMPr and should apply good environmental practice during decommissioning. The DEMPr must specifically include the following: 1 No off-road driving; 2 Maximum use of existing roads during the decommissioning phase and the construction of new roads should be kept to a minimum as far as practical; 3 Measures to control noise and dust according to latest best practice; 4 Restricted access to the rest of the property;	 Implementation of the DEMPr. Oversee activities to ensure that the DEMPr is implemented and enforced via site audits and inspections. Report and record any non- compliance. Ensure that decommissioning personnel are made aware of the impacts relating to off-road driving. Access roads must be demarcated clearly. Undertake site inspections to verify. Monitor the implementation of noise control mechanisms via site inspections and record and report non-compliance. Ensure that the decommissioning area is demarcated clearly and that personnel are made aware of these demarcations. Monitor via site inspections and report non- compliance. 	 On a daily basis Weekly Weekly Weekly 	 Contractor and ECO Contractor and ECO Contractor and ECO Contractor and ECO

Management Programme for the Decommissioning Phase

APPENDIX E: SITE SENSITIVITY VERIFICATION REPORT

SITE SENSITIVITY VERIFICATION REPORT

STILFONTEIN SOLAR PV CLUSTER GRID INFRASTRUCTURE

North West Province



February 2022

AFRIMAGE Photography (Pty) Ltd t/a: Chris van Rooyen Consulting VAT#: 4580238113 email: vanrooyen.chris@gmail.com Tel: +27 (0)82 4549570 cell

69

1. Introduction

Prior to commencing with the specialist assessment in accordance with Appendix 6 of the National Environmental Management Act (Act 107 of 1998, as amended) (NEMA) Environmental Impact Assessment (EIA) Regulations of 2014, a site sensitivity verification was undertaken in order to confirm the current land use and environmental sensitivity of the proposed project area as identified by the National Web-Based Environmental Screening Tool (Screening Tool). NEMA makes provision for the prescription of procedures for the assessment and minimum criteria for reporting on identified environmental themes (Sections 24(5)(a) and (h) and 44) when applying for environmental authorisation. The Protocol for the specialist assessment and minimum report content requirements for environmental impacts on terrestrial animal species (Government Gazette No 43855, 30 October 2020) is applicable in the case of solar powerline infrastructure.

The details of the site sensitivity verification are noted below:

Date of Site Visit	03 February 2022		
Supervising Specialist Name	Albert Froneman		
Professional Registration Number	MSc Conservation Biology (SACNASP		
	Zoological Science Registration number		
	400177/09)		
Specialist Affiliation / Company	Chris van Rooyen Consulting		

2. Methodology

The following methods were used to compile the SSV report:

- Bird distribution data of the Southern African Bird Atlas Project 2 (SABAP 2) was obtained from the FitzPatrick Institute of African Ornithology, University of Cape Town (FitzPatrick 2022), to ascertain which species occurs within the broader area i.e., within a block consisting of 2 pentad grid cells within which the proposed project is situated. A pentad grid cell covers 5 minutes of latitude by 5 minutes of longitude (5'x 5'). Each pentad is approximately 8 x 7.6 km. To date, a total of 89 full protocol lists (i.e., surveys lasting a minimum of two hours each) have been completed for this area. In addition, 22 ad hoc protocol lists (i.e., surveys lasting less than two hours but still yielding valuable data) have been completed.
- The national threatened status of all priority species was determined with the use of the most recent edition of the Red Data Book of Birds of South Africa (Taylor *et al.* 2015), and the latest authoritative summary of southern African bird biology (Hockey *et al.* 2005).
- The global threatened status of all priority species was determined by consulting the (2021.3) IUCN Red List of Threatened Species (http://www.iucnredlist.org/).
- A classification of the vegetation types in the development area was obtained from the Southern African Bird Atlas Project 1 (SABAP 1) (Harrison *et al.* 1997) and the National Vegetation Map (2012 beta2) from the South African National Biodiversity Institute website (Mucina & Rutherford 2006 & http://bgisviewer.sanbi.org).
- The Important Bird Areas of Southern Africa (Marnewick *et al.* 2015) was consulted for information on potentially relevant Important Bird Areas (IBAs).

- Satellite imagery (Google Earth ©2021) was used in order to view the broader development area on a landscape level and to help identify sensitive bird habitat.
- The South African National Biodiversity BGIS map viewer was used to determine the locality of the proposed site relative to National Protected Areas.
- The DFFE National Web Based Screening Tool was used to determine the assigned avian sensitivity of the proposed development area.
- An on-site survey conducted on 03 February 2022 and 09-10 February 2022. The development area was inspected with a 4x4 vehicle and on foot. All birds were recorded.
- Powerline priority species are defined as species which could potentially be impacted by powerline collisions or electrocutions, based on their morphology. Larger birds, particularly raptors and vultures, are more vulnerable to electrocution as they are more likely to bridge the clearances between electrical components than smaller birds. Large terrestrial species and certain waterbirds with high wing loading are less manoeuvrable than smaller species and are therefore more likely to collide with overhead lines.

3. Results of site assessment

The development area and immediate environment is classified as having a **Low** to **Medium** sensitivity for terrestrial animals according to the Terrestrial Animal Species Theme (**Figure 1**). The Medium classification, according to the DFFE Screening Tool, is due to the possible occurrence of a mammal species, the Spotted-necked Otter *Hydrictis maculicollis*, and is not linked to avifauna. However, the development area contains suitable habitat for avian species of conservation concern (SCC) as defined in the Protocol for the specialist assessment and minimum report content requirements for environmental impacts on terrestrial animal species (Government Gazette No 43855, 30 October 2020), namely species listed on the IUCN Red List of Threatened Species or South Africa's National Red List website as Critically Endangered, Endangered or Vulnerable). White-backed Vultures *Gyps africanus* (listed as Critically Endangered) were observed in the development area. Based on the field surveys to date, a classification of **High** sensitivity for avifauna is recommended for the proposed development area.

	T				
	÷	- 40			
Legend: Very High					
Low	a Martin	6 Klonesters	KESVERDET METLESVIC	min, USCS, Intermap, INCRE final Hong Kongl, Esi Korea ap contributors, and the GIS Ut	Esri (Thailand).
L	<u>, i , r</u>		_		A
	a sensitive	and the second s	er or sensitive animal un uired, the environmenta	assessment practit	tioner (EAP)
screening re or specialist with their un species may	port and a is required hique ident be prone t	ifiers for which info	iadatarequests@sanbi.c rmation is required. The and must be protected. r specialist have been de	name has been wit SANBI will release t	hheld as the
screening re or specialist with their un species may	port and a is required ique ident be prone t e after the	ifiers for which info	rmation is required. The and must be protected. In specialist have been de Medium sensitivity	name has been wit SANBI will release t	hheld as the
screening re or specialist with their un species may species name	port and a is required hique ident be prone t e after the ensitivity	ifiers for which info to illegal harvesting a details of the EAP o	rmation is required. The and must be protected. Ir specialist have been d	name has been wit SANBI will release t ocumented.	hheld as the
creening re or specialist with their un species may species name	port and a is required hique ident be prone t e after the ensitivity	ifiers for which info to illegal harvesting a details of the EAP o High sensitivity	rmation is required. The and must be protected. In specialist have been de Medium sensitivity	name has been wit SANBI will release t ocumented.	hheld as the

Figure E1: The National Web-Based Environmental Screening Tool map of the project site, indicating sensitivities for the Terrestrial Animal Species theme. The Medium sensitivity classification is linked to a mammal, Spotted-necked Otter *Hydrictis maculicollis.*, and is not linked to avifauna

3.1 Avifauna

Γ

Priority avifauna were divided into two categories: solar PV developments priority species and overhead powerline priority species. A total of 211 species could potentially occur within the broader area where the project is located (see Appendix A). Of these, 48 are classified as powerline priority species.

Of the 48 powerline priority species, 16 have a medium to high probability of occurring in the development site. Of the 16 powerline priority species with a medium to high probability of occurrence, six (6) were recorded during the site survey.

The Critically Endangered White-backed Vulture *Gyps africanus* (a solar and powerline priority species) was observed in the proposed development area.

3.2 Receiving environment

The proposed development area is situated approximately 7 km north-east of the town of Stilfontein, in the North West Province. It is located in the Grassland Biome (**Figure 2**), in the Dry Highveld Grassland Bioregion and is situated in an area that is made up of a mix of open to dense woodland with a strong grassland component. The habitat is quite variable and consists of fallow fields (recovering grassland), natural grassland, shrub- and woodland, some wetland and pans, and some agricultural and industrial activities. Mucina & Rutherford (2006) classifies the area as mix between Vaal Reefs Dolomite Sinkhole Woodland and Carletonville Dolomite Grassland (**Figure 3**).



Figure E2: The Proposed Development Site situated in the Grassland Biome of South Africa – Biomes Map by South African National Biodiversity Institute (SANBI).

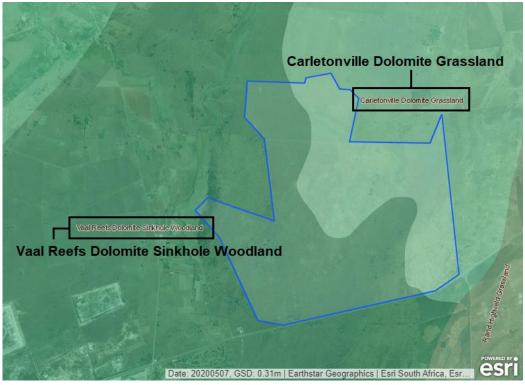


Figure E3: Vegetation Types of the Proposed Development Area - Mucina & Rutherford (2006).

The Stilfontein area has a semi-arid climate (according to the Köppen-Geiger climate classification), with warm to hot summers and cool, dry winters. The average annual precipitation is 482 mm, with most of the rainfall occurring during summer. It should be noted that photos from the field survey were taken in the rainy season (i.e., summer).

The following distinct habitat features are present in the development area:

- Open Woodland
- Water Points
- High Voltage Overhead Powerlines

3.2.1 Open Woodland

The main habitat type of the development area is that of open woodland with a strong grassy component (**Figures 4 & 5**). Woodlands can be important nesting and roosting areas for avian species. The woodland in the development area consists of mainly fine-leaved, semi-deciduous *Vachellia*-dominated habitat.



Figure E4: Open woodland habitat in the proposed development area.



Figure E5: A large *Vachellia* sp. tree with sparrow-weaver bird nests in the open woodland of the proposed development area.

The following <u>powerline priority species</u> with a high or medium likelihood of occurrence could use Open Woodland habitat in the development area:

- Amur Falcon
- Black-headed Heron
- Black-winged Kite
- Common Buzzard
- Gabar Goshawk
- Greater Kestrel
- Hadada Ibis
- Helmeted Guineafowl
- Lanner Falcon
- Lesser Kestrel
- Northern Black Korhaan
- Pied Crow
- Spotted Eagle-Owl
- Western Cattle Egret
- White-backed Vulture

3.2.2 Water Points

Surface water is important to avifauna in this semi-arid area. The development area contains several artificial impoundments (cement water troughs and water reservoirs) which provide habitat for waterbirds and many other non-priority species (**Figures 6 & 7**). Raptors will also use these areas to hunt other bird species.



Figure E6: Cement water trough in proposed development area.



Figure E7: Cement water reservoir in the proposed development area.

The following <u>powerline priority species</u> with a high or medium likelihood of occurrence could use Water Points in the development area:

- Black-headed Heron
- Common Buzzard
- Egyptian Goose
- Gabar Goshawk
- Hadada Ibis
- Helmeted Guineafowl
- Lanner Falcon
- Pied Crow
- Western Cattle Egret
- White-backed Vulture

3.2.3 High Voltage Overhead Powerlines

The is a high voltage overhead powerline that crosses the development area (**Figure 8**). Birds, such as raptors and crows, often use powerlines as perches or even nesting sites.



Figure E8: High voltage overhead powerline in the proposed development area.

The following <u>powerline priority species</u> with a high or medium likelihood of occurrence could use Overhead Powerlines in the development area:

- Amur Falcon
- Black-headed Heron
- Black-winged Kite
- Common Buzzard
- Egyptian Goose
- Greater Kestrel
- Hadada Ibis
- Helmeted Guineafowl
- Lanner Falcon
- Lesser Kestrel
- Pied Crow
- Spotted Eagle-Owl
- White-backed Vulture

4. Environmental sensitivities

The following environmental sensitivities have been identified to date:

• Existing Hermes/Pluto 400kV 1 & 2 high voltage lines: Medium sensitivity

The surveys at the assessment area revealed a White-backed Vulture roost on the Hermes/Pluto 400kV 2 overhead line. It is highly likely that the vultures use both the Hermes/Pluto high voltage lines in the assessment areas to periodically roost on, probably more so during the non-breeding season between December and March, when they tend to wander widely from breeding areas in the savanna biome further to the west and north-west in the North West Province.

5. Conclusions

Based on the field survey to date, a classification of **High** sensitivity for avifauna is recommended for the proposed development area.

Appendix E1: Bird species list for the broader area

Common Name	Scientific Name	Recorded during Site Visit
Bokmakierie	Telophorus zeylonus	Х
Brubru	Nilaus afer	
Mallard	Anas platyrhynchos	
Neddicky	Cisticola fulvicapilla	
Quailfinch	Ortygospiza atricollis	
African Black Duck	Anas sparsa	
Bar-throated Apalis	Apalis thoracica	
African Darter	Anhinga rufa	
Acacia Pied Barbet	Tricholaema leucomelas	
Black-collared Barbet	Lybius torquatus	
Crested Barbet	Trachyphonus vaillantii	
Chinspot Batis	Batis molitor	
Pririt Batis	Batis pririt	Х
European Bee-eater	Merops apiaster	
Little Bee-eater	Merops pusillus	
White-fronted Bee-eater	Merops bullockoides	
Southern Red Bishop	Euplectes orix	
Yellow-crowned Bishop	Euplectes afer	
African Red-eyed Bulbul	Pycnonotus nigricans	
Cape Bunting	Emberiza capensis	Х
Cinnamon-breasted Bunting	Emberiza tahapisi	
Golden-breasted Bunting	Emberiza flaviventris	
African Fish Eagle	Haliaeetus vocifer	
Black-throated Canary	Crithagra atrogularis	
Yellow Canary	Crithagra flaviventris	Х
Yellow-fronted Canary	Crithagra mozambica	
Ant-eating Chat	Myrmecocichla formicivora	Х
Familiar Chat	Oenanthe familiaris	Х
Desert Cisticola	Cisticola aridulus	
Levaillant's Cisticola	Cisticola tinniens	
Rattling Cisticola	Cisticola chiniana	
Wing-snapping Cisticola	Cisticola ayresii	
Zitting Cisticola	Cisticola juncidis	
African Rail	Rallus caerulescens	
African Sacred Ibis	Threskiornis aethiopicus	
African Snipe	Gallinago nigripennis	
African Spoonbill	Platalea alba	
Burchell's Coucal	Centropus burchellii	
African Swamphen	Porphyrio madagascariensis	
Long-billed Crombec	Sylvietta rufescens	Х
Amur Falcon	Falco amurensis	

Diederik Cuckoo	Chrysococcyx caprius	
Great Spotted Cuckoo	Clamator glandarius	
Jacobin Cuckoo	Clamator jacobinus	
Black-headed Heron	Ardea melanocephala	
Cape Turtle Dove	Streptopelia capicola	X
Laughing Dove	Spilopelia senegalensis	
Namaqua Dove	Oena capensis	
Red-eyed Dove	Streptopelia semitorquata	
Rock Dove	Columba livia	
Black Crake	Zapornia flavirostra	
Black-crowned Night Heron	Nycticorax nycticorax	
Blacksmith Lapwing	Vanellus armatus	X
Black-winged Kite	Elanus caeruleus	
Cape White-eye	Zosterops virens	
Black-winged Stilt	Himantopus himantopus	
Cape Shoveler	Spatula smithii	
Cloud Cisticola	Cisticola textrix	X
Common Buzzard	Buteo buteo	
Yellow-bellied Eremomela	Eremomela icteropygialis	X
Egyptian Goose	Alopochen aegyptiaca	
Common Moorhen	Gallinula chloropus	
Cut-throat Finch	Amadina fasciata	
Red-headed Finch	Amadina erythrocephala	
African Firefinch	Lagonosticta rubricata	
Jameson's Firefinch	Lagonosticta rhodopareia	
Red-billed Firefinch	Lagonosticta senegala	
Southern Fiscal	Lagonosticia senegala	X
African Paradise Flycatcher	Terpsiphone viridis	X
Spotted Flycatcher	Muscicapa striata	
Curlew Sandpiper	Calidris ferruginea	
Fiscal Flycatcher	Melaenornis silens	X
Orange River Francolin	Scleroptila gutturalis	^
Grey Go-away-bird	Crinifer concolor	
European Honey-buzzard	Pernis apivorus	
Domestic Goose	Anser anser domesticus	
Fairy Flycatcher	Stenostira scita	
Gabar Goshawk	Micronisus gabar	
Greater Kestrel	Falco rupicoloides	
Glossy Ibis	Plegadis falcinellus	
Great Crested Grebe	Podiceps cristatus	
Hadada Ibis	Bostrychia hagedash	X
	Ardea alba	^
Great Egret Helmeted Guineafowl	Numida meleagris	X
	Ardea cinerea	^
Grey Heron		

Grey-headed Gull	Chroicocephalus cirrocephalus	
Hamerkop	Scopus umbretta	
Intermediate Egret	Ardea intermedia	
Lesser Honeyguide	Indicator minor	
African Hoopoe	Upupa africana	
Karoo Thrush	Turdus smithi	
Kittlitz's Plover	Charadrius pecuarius	
Lanner Falcon	Falco biarmicus	
Dusky Indigobird	Vidua funerea	
Purple Indigobird	Vidua purpurascens	
Village Indigobird	Vidua chalybeata	
Lesser Kestrel	Falco naumanni	
Northern Black Korhaan	Afrotis afraoides	Х
Brown-hooded Kingfisher	Halcyon albiventris	
Little Egret	Egretta garzetta	
Little Grebe	Tachybaptus ruficollis	
Little Stint	Calidris minuta	
Pied Crow	Corvus albus	X
Malachite Kingfisher	Corythornis cristatus	~
African Wattled Lapwing	Vanellus senegallus	
Crowned Lapwing	Vanellus coronatus	
Eastern Clapper Lark	Mirafra fasciolata	
Red-capped Lark	Calandrella cinerea	
Rufous-naped Lark	Mirafra africana	
Sabota Lark	Calendulauda sabota	
Spike-heeled Lark	Chersomanes albofasciata	Χ
Cape Longclaw	Macronyx capensis	~
Banded Martin	Riparia cincta	
Brown-throated Martin	· ·	
Marsh Owl	Riparia paludicola Asio capensis	
Red-faced Mousebird	Urocolius indicus	
	Colius striatus	
Speckled Mousebird White-backed Mousebird	Colius striatus Colius colius	
Common Myna	Acridotheres tristis	
Common Ostrich	Struthio camelus	
Marsh Sandpiper	Tringa stagnatilis	v
Speckled Pigeon	Columba guinea	X
African Pipit	Anthus cinnamomeus	
Buffy Pipit	Anthus vaalensis	
Plain-backed Pipit	Anthus leucophrys	
Pale Chanting Goshawk	Melierax canorus	
Pied Avocet	Recurvirostra avosetta	
Pied Kingfisher	Ceryle rudis	
Black-chested Prinia	Prinia flavicans	

Tawny-flanked Prinia	Prinia subflava	
Green-winged Pytilia	Pytilia melba	
Red-billed Quelea	Quelea quelea	
Pied Starling	Lamprotornis bicolor	X
Cape Robin-Chat	Cossypha caffra	
Red-billed Teal	Anas erythrorhyncha	
Red-knobbed Coot	Fulica cristata	
Reed Cormorant	Microcarbo africanus	
Common Scimitarbill	Rhinopomastus cyanomelas	
Kalahari Scrub Robin	Cercotrichas paena	
White-browed Scrub Robin	Cercotrichas leucophrys	
South African Cliff Swallow	Petrochelidon spilodera	
South African Shelduck	, Tadorna cana	
Crimson-breasted Shrike	Laniarius atrococcineus	
Lesser Grey Shrike	Lanius minor	
Red-backed Shrike	Lanius collurio	
Southern Pochard	Netta erythrophthalma	
Cape Sparrow	Passer melanurus	X
House Sparrow	Passer domesticus	
Southern Grey-headed Sparrow	Passer diffusus	
Yellow-throated Bush Sparrow	Gymnoris superciliaris	
Chestnut-backed Sparrow-Lark	Eremopterix leucotis	
White-browed Sparrow-Weaver	Plocepasser mahali	
Spotted Eagle-Owl	Bubo africanus	
Swainson's Spurfowl	Pternistis swainsonii	
Spur-winged Goose	Plectropterus gambensis	
Cape Starling	Lamprotornis nitens	
Wattled Starling	Creatophora cinerea	
Squacco Heron	Ardeola ralloides	
Three-banded Plover	Charadrius tricollaris	
African Stonechat	Saxicola torquatus	
Western Cattle Egret	Bubulcus ibis	X
Amethyst Sunbird	Chalcomitra amethystina	
White-bellied Sunbird	Cinnyris talatala	
Whiskered Tern	Chlidonias hybrida	
Barn Swallow	Hirundo rustica	X
Greater Striped Swallow	Cecropis cucullata	
Lesser Striped Swallow	Cecropis abyssinica	
Red-breasted Swallow	Cecropis semirufa	
White-throated Swallow	Hirundo albigularis	
White-backed Vulture	Gyps africanus	X
African Palm Swift	Cypsiurus parvus	
Little Swift	Apus affinis	
White-rumped Swift	Apus caffer	

Brown-crowned Tchagra	Tchagra australis	
White-breasted Cormorant	Phalacrocorax lucidus	
White-faced Whistling Duck	Dendrocygna viduata	Х
White-winged Tern	Chlidonias leucopterus	
Spotted Thick-knee	Burhinus capensis	
Wood Sandpiper	Tringa glareola	
Groundscraper Thrush	Turdus litsitsirupa	
Ashy Tit	Melaniparus cinerascens	
Cape Penduline Tit	Anthoscopus minutus	
Yellow-billed Duck	Anas undulata	Х
Cape Wagtail	Motacilla capensis	
African Reed Warbler	Acrocephalus baeticatus	
Chestnut-vented Warbler	Curruca subcoerulea	
Great Reed Warbler	Acrocephalus arundinaceus	
Icterine Warbler	Hippolais icterina	
Lesser Swamp Warbler	Acrocephalus gracilirostris	
Willow Warbler	Phylloscopus trochilus	
Black-faced Waxbill	Brunhilda erythronotos	
Blue Waxbill	Uraeginthus angolensis	
Common Waxbill	Estrilda astrild	
Violet-eared Waxbill	Granatina granatina	
Scaly-feathered Weaver	Sporopipes squamifrons	
Southern Masked Weaver	Ploceus velatus	Х
Thick-billed Weaver	Amblyospiza albifrons	
Capped Wheatear	Oenanthe pileata	
Mountain Wheatear	Myrmecocichla monticola	Х
Yellow-billed Stork	Mycteria ibis	
Orange River White-eye	Zosterops pallidus	
Common Whitethroat	Curruca communis	
Long-tailed Paradise Whydah	Vidua paradisaea	
Pin-tailed Whydah	Vidua macroura	
Shaft-tailed Whydah	Vidua regia	
Long-tailed Widowbird	Euplectes progne	
Red-collared Widowbird	Euplectes ardens	
White-winged Widowbird	Euplectes albonotatus	
Green Wood Hoopoe	Phoeniculus purpureus	
Cardinal Woodpecker	Dendropicos fuscescens	
Red-throated Wryneck	Jynx ruficollis	