

T 011 789 7170 E info@eims.co.za Wwww.eims.co.za

# BASIC ASSESSMENT REPORT

BLACK MOUNTAIN MINING- JAAGERS PLAAT PROSPECTING RIGHT PROJECT





**DOCUMENT DETAILS** 

EIMS REFERENCE: 1304

DOCUMENT TITLE: Basic Assessment Report: Black Mountain Mining Jaagers Plaat

Prospecting Right Project

**DOCUMENT CONTROL** 

NAME SIGNATURE DATE

**COMPILED:** Andisiwe Stuurman 2020/01/24

**CHECKED:** GP Kriel 2020/02/04

AUTHORIZED: Liam Whitlow 2020/02/04

**REVISION AND AMENDMENTS** 

**REVISION DATE:** REV # DESCRIPTION

2020/02/04 ORIGINAL DOCUMENT Basic Assessment Report and Environmental

Management Programme Report



# **BASIC ASSESSMENT REPORT**

#### and

#### ENVIRONMENTAL MANAGEMENT PROGRAMME REPORT

SUBMITTED FOR ENVIRONMENTAL AUTHORIZATIONS IN TERMS OF THE NATIONAL ENVIRONMENTAL MANAGEMENT ACT, 1998 AND THE NATIONAL ENVIRONMENTAL MANAGEMENT WASTE ACT, 2008 IN RESPECT OF LISTED ACTIVITIES THAT HAVE BEEN TRIGGERED BY APPLICATIONS IN TERMS OF THE MINERAL AND PETROLEUM RESOURCES DEVELOPMENT ACT, 2002 (MPRDA) (AS AMENDED).

#### PREPARED BY:



NAME OF APPLICANT: Black Mountain Mining (Pty) Ltd

TEL NO: +27 54 983 9287

FAX NO: +27 54 983 9247

EMAIL: AJohnson@vedantaresources.co.za

POSTAL ADDRESS: Private Bag X01, Aggeneys, 8893

PHYSICAL ADDRESS: 1 Penge Road, Aggeneys, 8893, South Africa

FILE REFERENCE NUMBER SAMRAD: NC30/5/1/1/2/12389PR



#### **IMPORTANT NOTICE**

In terms of the Mineral and Petroleum Resources Development Act (Act 28 of 2002 as amended), the Minister must grant a prospecting or mining right if among others the mining "will not result in unacceptable pollution, ecological degradation or damage to the environment".

Unless an Environmental Authorisation can be granted following the evaluation of an Environmental Impact Assessment and an Environmental Management Programme report in terms of the National Environmental Management Act (Act 107 of 1998) (NEMA), it cannot be concluded that the said activities will not result in unacceptable pollution, ecological degradation or damage to the environment.

In terms of Section 16(3)(b) of the EIA Regulations, 2014, any report submitted as part of an application must be prepared in a format that may be determined by the Competent Authority and in terms of Section 17)1)(c) the Competent Authority must check whether the application has taken into account any minimum requirements applicable to instructions or guidance provided by the Competent Authority to the submission of applications.

It is therefore the instruction that the prescribed reports required in respect of application for an environmental authorisation for listed activities triggered by an application for a right or a permit are submitted in the exact format of, and provide all the information required in terms of, this template. Furthermore, please be advised that failure to submit the information required in the format provided in this template will be regarded as a failure to meet the requirements of the Regulation and will lead to the Environmental Authorisation being refused.

It is furthermore an instruction that the Environmental Assessment Practitioner must process and interpret his/her research and analysis and use the findings thereof to compile the information requested herein. (Unprocessed supporting information may be attached as appendices). The EAP must ensure that the information required is placed correctly in the relevant sections of the report, in order, and under the provided headings as set out below, and ensure that the report is not cluttered with un-interpreted information and that it unambiguously represents the interpretation of the applicant.

#### OBJECTIVE OF THE BASIC ASSESSMENT PROCESS

The objective of the basic assessment process is to, through a consultative process-

- a) Determine the policy and legislative context within which the activity is located and document how the proposed activity complies with and responds to the policy and legislative context;
- b) Identify the alternatives considered, including the activity, location, and technology alternatives;
- c) Describe the need and desirability of the proposed alternatives;
- d) Through the undertaking of an impact and risk assessment process inclusive of cumulative impacts which focused on determining the geographical, physical, biological, social, economic, heritage, and cultural sensitivity of the sites and locations within sites and the risk of impact of the proposed activity and the technology alternatives on these aspects to determine:
  - i. The nature, significance, consequence, extent, duration, and probability of the impacts occurring to;
  - ii. The degree to which these impacts
    - aa) Can be reversed;
    - bb) May cause irreplaceable loss of resources; and
    - cc) Can be managed, avoided or mitigated;
- e) Through a ranking of the site sensitivities and possible impacts the activity and technology alternatives will impose on the sites and location identified through the life of the activity to
  - i. Identify and motivate a preferred site, activity and technology alternative;
  - ii. Identify suitable measures to manage, avoid or mitigate identified impacts; and
  - iii. Identify residual risks that need to be managed and monitored.



# **TABLE OF CONTENTS**

In	nportant	Noticeiii	
0	bjective	of the Basic Assessment Processiii	
Ta	able of C	ontentsiv	
Li	st of Tab	lesvii	
Li	st of Figu	ıresviii	
A	bbreviati	onsx	
Pā	art A: Sco	pe of Assessment and Basic Assessment Report	
1	Intro	duction	
	1.1	Report Structure	0
	1.2	Details of the EAP	6
	1.3	Expertise of the EAP	6
	1.3.1	Qualifications of the EAP	6
	1.3.2	Summary of EAP's Past Experience	6
	1.4	Location of the overall activity	7
	1.5	Locality Map	12
2	Descr	iption of the Scope of the Proposed Overall Activity	
	2.1	Description of planned non-invasive activities	13
	2.2	Description of planned invasive activities	14
	2.3	Description of pre/feasibility studies	15
	2.4	Listed and Specified Activities	17
3	Policy	and Legislative Context	
4	Need	and desirability of the proposed activities	
5	Motiv	vation for the overall preferred site, activities and technology alternative25	
6	Full d 26	escription of the process followed to reach the proposed preferred alternatives within the site	e
	6.1	Details of Development Footprint Alternatives	26
	6.1.1	Property	26
	6.1.2	Type of activity	26
	6.1.3	Design or layout	26
	6.1.4	Technology Alternatives	26
	6.1.5	Operational Aspects	27
	6.1.6	Option of not implementing	27
	6.2	Details of the Public Participation Process To Be Followed	27
	6.2.1	Public Participation Methodology	27
	6.2.2	Identification of I&AP's	28
	6.2.3	List of Authorities Identified and Notified	28



	6.2.	.4 List	of Key Stakeholders Identified and Notified	28
	6.2.	.5 List	of Surrounding Surface Rights Holders/Land Owners Identified	29
	6.2.	.6 Not	ification Of I&AP's	30
6	5.3	Summ	ary of Issues Raised by I&AP's	32
6	5.4	The En	vironmental Attributes Associated with The Alternatives	55
	6.4.	.1 Soci	o-Economic Context	55
	6.4.	.2 Typ	e of Environment Affected by the Proposed Activity	55
	6	5.4.2.1	Topography	56
	6	5.4.2.2	Climate	70
	6	5.4.2.3	Geology and Soils	70
	6	5.4.2.4	Hydrogeology	70
	6	5.4.2.5	Land Cover	71
	6	5.4.2.6	Ecosystem Protection Level	71
	6	5.4.2.7	Ramsar Sites & World Heritage Sites	71
	6	5.4.2.8	Terrestrial Ecosystems	71
	6	5.4.2.9	Ecosystem Threat Status	72
	6	5.4.2.10	Critical Biodiversity Areas (CBA)	72
	6	5.4.2.11	Mining and Biodiversity Guidelines	72
	6	5.4.2.12	Fauna	72
	6	5.4.2.13	Watercourses	77
	6	5.4.2.14	Astronomy Geographical Advantage Areas	77
	6	5.4.2.15	Cultural and Heritage	78
		Descri	ption of Current Land Uses	79
	6.4.	.3		79
	6.4.	.4 Des	cription of Specific Environmental Features and Infrastructure on Site	79
6	5.5	Impact	s and Risks Identified	80
6	5.6	The Im	pact Assessment Methodology	81
	5.7 Enviro		sitive and Negative Impacts That the Proposed Activity and Alternatives Will Have and the Community That May Be Affected	
6	5.8	The Po	ssible Mitigation Measures That Could Be Applied and The Level of Risk	87
6	5.9	Motiva	ation Where No Alternative Sites Were Considered	90
6	5.10	Staten	nent Motivating the Alternative Development Location Within The Overall Site	90
	ivity \	Will Impo	tion of The Process Undertaken to Identify, Assess and Rank The Impacts And Risk ose On The Preferred Site (In Respect Of The Final Site Layout Plan) Through The I	Life Of The
8	Imp	act Asse	ssment of Each Identified Potentially Significant Impact and Risk	. 92
9	Sun	nmary of	Specialist Reports	120
10	Env	rironmen	tal Impact Statement	126



	10.1	1 Summary of Key Findings	126
	10.2	2 Final Site Map	128
	10.3	3 Summary of Positive and Negative Implications And Risks	130
1:	1 P	roposed Impact Management Objectives and Outcomes	
12	2 A	spects for Inclusion As Conditions Of Authorisation	
13	3 D	Description of Any Assumptions, Uncertainties And Gaps In Knowledge131	
14	4 R	leasoned Opinion as To Whether the Proposed Activity Should or Should Not Be Authorised 132	
	14.1	1 Reasons Why the Activity Should Be Authorised or Not	132
	14.2	2 Conditions That Must Be Included in The Authorisation	132
15	5 P	eriod for Which the Environmental Authorisation Is Required	
16	5 U	Indertaking	
17	7 Fi	inancial Provision	
	17.1	1 Explain How the Aforesaid Amount Was Derived	133
	17.2	2 Confirm That This Amount Can Be Provided For From Operating Expenditure	133
18	B S <sub>l</sub>	pecific Information Required By The Competent Authority	
	18.1 The	Compliance with The Provisions Of Sections 24(4)(A) And (B) Read With Section 24(3)(A) Are National Environmental Management Act (Act 107 Of 1998) The Bar Report Must Include The:	• •
	1	8.1.1 Impact on The Socio-Economic Conditions of Any Directly Affected Person	133
		8.1.2 Impact On Any National Estate Referred To In Section 3(2) Of The National Heritage Resources Act	134
19	9 0	Other Matters Required In Terms Of Sections 24(4)(A) And (B) Of The Act	
Pā	art B	: Environmental Management Programme135	
2(	) Ir	ntroduction	
	20.1	1 Details of the EAP	135
	20.2	2 Description of the Aspects of The Activity	135
	20.3	3 Composite Map	135
2:	1 D	Description of Impact Management Objectives Including Management Statements 135	
	21.1	1 Determination of Closure Objectives	135
	21.2	2 Volumes and Rate of Water Use Required For The Operation	136
	21.3	3 Has A Water Use Licence Been Applied For?	136
	21.4	4 Impacts to Be Mitigated in Their Respective Phases	137
	21.5	5 Impact Management Actions And Outcomes	149
22	2 Fi	inancial Provision	ı
	22.1	1 Other Guidelines	156
	22.2 Envi	2 Describe the Closure Objectives and the Extent to which they have been Aligned to the Bas ironment Described under the Regulation	
	22.3	,	
	Con	sulted With Landowner And Interested And Affected Parties	157



	22.4	Renabilitation Plan		158
	22.4	.1 Integrated Rehabilitation and Closure Plan		158
	22.4	.2 Phase 1: Making Safe		159
	22.4	.3 Phase 2: Landform Design, Erosion Control and Revegetation		159
	22.4	.4 Phase 3: Monitoring and Maintenance		159
	22.4	.5 Post-Closure Monitoring and Maintenance		160
	22.5	Explain why it can be Confirmed that the Rehabilitation Plan is Compatible with the	Closure	
	Object	ives		160
	22.6 the Env	Calculate and State the Quantum of the Financial Provision Required to Manage and vironment in Accordance with the Applicable Guideline		
	22.7	Confirm that the Financial Provision will be Provided as Determined		160
23	Mec	hanisms for Monitoring Compliance	162	
24 Re		cate The Frequency Of The Submission Of The Performance Assessment/ Environmer		
25	Envi	ronmental Awareness Plan and Training	166	
	25.1	Manner in which Employees will be Informed of Environmental Risks		167
	25.2	Manner in which Risks will be Dealt with to Avoid Pollution or Degradation		167
26	Spec	cific Information required by the Competent Authority	167	
27	' Und	ertaking	168	
28	Refe	rences	169	
29	Арр	endices	170	
	29.1	Appendix A: Details and Experience of the EAP		170
	29.2	Appendix B: Public Participation		171
	29.3	Appendix C: Maps		172
	29.4	Appendix D: Final Rehabilitation, Decommissioning and Closure Plan		173
	29.5	Appendix E: Specialist Reports		174
	29.6	Appendix E1: Heritage Impact Assessment Report		175
	29.8	Appendix E2: Palaeontological Impact Assessment Report		176
	29.9	Appendix E3: Water Resource Assessment Report		177
	29.10	Appendix E4: Ecological Assessment Report		178
	29.11	Appendix F: Impact Assessment Calculations		179
	LIST	OF TABLES		
Γal		eport Structure		Ω
		AP Details		
		ocality Details		
		operties within the Application Area		
		- F		



Table 5: Application Area Boundary Coordinates	10
Table 6: Timeframes each of the proposed activities	16
Table 7: Appropriate equipment available	27
Table 8: Summary of issue raised by I&APs	33
Table 9: Plant Species of Conservation Concern expected to occur in the prospecting area (BODATSA-POSA, 2016)	) 71
Table 10: List of bird species of regional or global conservation importance that are expected to occur in the permentioned above (SABAP2, 2019, ESKOM, 2015; IUCN, 2017).	
Table 11: List of mammal species of conservation concern that may occur in the prospecting area as well as thei and regional conservation statuses (IUCN, 2017; SANBI, 2016)	
Table 12: Expected reptile species of conservation concern that may occur in the prospecting area	77
Table 13: Criteria for determination of impact consequence	81
Table 14: Probability scoring	82
Table 15: Determination of environmental risk	82
Table 16: Significance classes	83
Table 17: Criteria for the determination of prioritisation	83
Table 18: Determination of prioritisation factor	84
Table 19: Environmental Significance Rating	84
Table 20: Positive and Negative Impacts of The Proposed Activity	86
Table 21: Post Mitigation and Final Significance	89
Table 22: Tangible heritage site in the study area	134
Table 23: Impacts to Be Mitigated	137
Table 24: Summary of Impact Management Actions and Outcomes	149
LIST OF FIGURES	
Figure 1: Locality Map	12
Figure 2: Elevation profile of the proposed sites.	56
Figure 3: Extract of the 1: 250 000 SAHRIS Palaeosensitivity Map (Jaagers Plaat Application = Area 2)	57
Figure 4: Geology of the application area	58
Figure 5: Vegetation types based on the Vegetation Map of South Africa, Lesotho & Swaziland (BGIS, 2018)	59
Figure 6: Watercourses identified within the application area	60
Figure 7: Surface water features in the application area	61
Figure 8: Northern Cape Conservation Plan	62
Figure 9:Ecosystem Threat Status	63
Figure 10: Land Cover	64
Figure 11: Ecosystem Protection Level	65
Figure 12: The prospecting area in relation to defined IBAs according to Birdlife data (TBC, 2019)	66
Figure 13: The prospecting area superimposed on the Mining and Biodiversity Guidelines spatial dataset (2013)	67



Figure 14: Location of Jaagers Plaat Application area (Blue polygon) within Karoo Central Astronomy	Advantage Area 1
and 2	68
Figure 15: Heritage sensitivity	69
Figure 16: Mitigation hierarchy (ResearchGate, 2019)	88
Figure 17: Final Composite Map	129



#### **ABBREVIATIONS**

AMSL : Above Mean Sea Level

BAR : Basic Assessment Report

BID : Background Information Document

BGL : Below Ground Level

DMR : Department of Mineral Resources

DHSWS : Department of Human Settlement, Water and Sanitation

DWS : Department of Water and Sanitation

EA : Environmental Authorisation

EAP : Environmental Assessment Practitioner

EIA : Environmental Impact Assessment

EIMS : Environmental Impact Management Services

EMPR : Environmental Management Programme

GIS : Geographic Information System

I&AP : Interest and Affected Party

MPRDA : Mineral and Petroleum Resources Development Act

NEMA : National Environmental Management Act

NEMWA : National Environmental Management Waste Act

NGA : National Groundwater Archive

NWA : National Water Act

PPP : Public Participation Process

MRA : Mining Right Application

MWP : Mining Works Programme

SAMRAD : South African Mineral Resources Administration System

SKA : Square Kilometre Array



#### PART A: SCOPE OF ASSESSMENT AND BASIC ASSESSMENT REPORT

#### 1 INTRODUCTION

Black Mountain Mining (Pty) Ltd (the Applicant) has submitted an application for a Prospecting Right in terms of Section 16 of the Mineral and Petroleum Resources Development Act, 2002 (Act 28 of 2002) (MPRDA) and an Application for Environmental Authorization in terms of Chapter 4 of GNR 982 promulgated under the National Environmental Management Act (Act 107 of 1998) (NEMA) to prospect for ferrous & base metals (Copper Ore, Iron Ore, Zinc Ore, Lead Ore, Manganese Ore, Nickel and Molybdenum) and all associated metals and minerals , precious metals (Gold Ore, Silver Ore) and all associated metals and minerals.

The proposed project that will aim to ascertain if economically viable mineral deposits exist within the application area. In order to undertake prospecting activities, Black Mountain Mining will require a Prospecting Right in terms of the Mineral and Petroleum Resources Development Act (MPRDA, Act No.28 of 2002). The Applicant is also required to obtain an Environmental Authorisation (EA) in terms of the National Environmental Management Act (NEMA, Act No. 107 of 1998) which involves the submission of a Basic Assessment Report (BAR). Environmental Impact Management Services (Pty) Ltd (EIMS) have been appointed by Black Mountain Mining to compile the BAR (this report) in support of the Prospecting Right application submitted by EIMS on behalf of Black Mountain Mining, which in turn will be submitted to the DMR for adjudication.

This BAR has been designed to meet the requirements for a BAR and Environmental Management Programme (EMPR) as stipulated in the 2014 EIA Regulations promulgated under the NEMA. The adjudicating authority for this Application will be the Department of Mineral Resources (DMR), and this report has been compiled in accordance with the applicable DMR guidelines and reporting template.

Jaagers Plaat covers an area of 129 407 hectares. The area is located approximately 100 to 130 kilometres South East of the town of Aggeneys and 175 kilometres East South East of the town of Springbok, Namaqualand District, Northern Cape Province.

A Prospecting Work Programme (PWP) has been developed by the applicant to include both non-invasive and invasive prospecting activities. The target geological formation of the PWP is the Bushmanland Group.

The Prospecting Right Application and Application for Environmental Authorisation was submitted to the DMR via the South African Mineral Resources Administration (SAMRAD) on 21 June 2019. The DMR accepted the Application for Environmental Authorisation on 8 July 2019 and the Prospecting Right Application on 15 October 2019 although the latter was received on 25 November 2019. The BAR (this report) will be made available to Interested and Affected Parties (I&AP's) for comment from 2 February 2020 to 2 March 2020. All comments received during this period will be included in the BAR submitted to the DMR for adjudication.



#### 1.1 REPORT STRUCTURE

This report has been compiled in accordance with the EIA Regulations, 2014 (Government Notice (GN) R982). A summary of the report structure, and the specific sections that correspond to the applicable regulations, is provided in Table 1 below.

Table 1: Report Structure

Environmental Regulation	Description	Section in Report
NEMA EIA Regulations, 2014		
Appendix 1(3)(a):	Details of –	Section 1.2
	<ul><li>(i) The EAP who prepared the report; and</li><li>(ii) The expertise of the EAP, including a curriculum vitae;</li></ul>	Section 1.3
Appendix 1(3)(b):	The location of the activity, including:  (i) The 21 digit Surveyor General code of each cadastral land parcel;  (ii) Where available, the physical address and farm name; and  (iii) Where the required information in items (i) and (ii) is not available, the coordinates of the boundary of the property or properties;	Section 1.4
Appendix 1(3)(c):	A plan which locates the proposed activity or activities applied for as well as the associated structures and infrastructure at an appropriate scale, or, if it is —  (i) A linear activity, a description and coordinates of the corridor in which the proposed activity or activities is to be undertaken;  (ii) On land where the property has not been defined, the coordinates within which the activity is to be undertaken;	Section 1.4, 1.5
Appendix 1(3)(d):	A description of the scope of the proposed activity, including –  (i) All listed and specified activities triggered and being applied for; and  (ii) A description of the activities to be undertaken including associated structures and infrastructure;	Section 2
Appendix 1(3)(e):	A description of the policy and legislative context within which the development is proposed including –	Section 3



Environmental Regulation	Description	Section in Report
	(i) An identification of all legislation, policies, plans, guidelines, spatial tools, municipal development planning frameworks, and instruments that are applicable to this activity and have been considered in the preparation of the report; and	
	(ii) How the proposed activity complies with and responds to the legislation and policy context plans, guidelines, tools frameworks, and instruments;	
Appendix 1(3)(f):	A motivation for the need and desirability for the proposed development, including the need and desirability of the activity in the context of the preferred location;	Section 4
Appendix 1(3)(g):	A motivation for the preferred site, activity and technology alternative;	Section 5
Appendix 1(3)(h):	A full description of the process followed to reach the proposed alternative within the site, including:	Section 6
	(i) Details of all the alternatives considered;	Section 6.1
	(ii) Details of the public participation process undertaken in terms of regulation 41 of the Regulations, including copies of the supporting documents and inputs;	Section 6.2 Section 6.3
	(iii) A summary of the issues raised by interested and affected parties, and an indication of the manner in which the issues were incorporated, or the reasons for not including them;	Section 6.4
	(iv) The environmental attributes associated with the alternatives focusing on the geographical, physical, biological, social, economic, heritage, and cultural aspects;	Section 6.5 Section 6.6
	(v) The impacts and risks identified for each alternative including the nature, significance, consequence, extent, duration, and probability of the impacts, including the degree to which these	Section 6.7
	impacts –	Section 6.8
	(aa) Can be reversed;	
	(bb) May cause irreplaceable loss of resources; and	
	(cc) Can be avoided, managed or mitigated;	
	(vi) The methodology used in determining and ranking the nature, significance, consequences, extent duration and probability of potential environmental impacts and risks associated with the alternatives;	



Environmental Regulation	Description	Section in Report
	(vii)Positive and negative impacts that the proposed activity and alternatives will have on the environment and on the community that may be affected focusing on the geographical, physical, biological social, economic, heritage and cultural aspects;	
	(viii)The possible mitigation measures that could be applied and level of residual risk;	
	(ix) The outcome of the site selection matrix;	
	(x) If no alternatives, including alternative locations for the activity were investigated, the motivation for not considering such; and	
	(xi) A concluding statement indicating the preferred alternatives, including preferred location of the activity;	
Appendix 1(3)(i):	A full description of the process undertaken to identify, assess and rank the impacts the activity will impose	Section 6.5
	on the preferred location through the life of the activity, including –	Section 6.6
	(i) A description of all environmental issues and risks that were identified during the environmental impact assessment process; and	Section 6.7
	(ii) An assessment of the significance of each issue and risk and an indication of the extent to which	Section 6.8
	the issue and risk could be avoided or addressed by the adoption of mitigation measures;	Section 7
Appendix 1(3)(j):	An assessment of each identified potentially significant impact and risk, including -	Section 8
	(i) Cumulative impacts;	
	(ii) The nature, significance and consequence of the impact and risk;	
	(iii) The extent and duration of the impact and risk;	
	(iv) The probability of the impact and risk occurring;	
	(v) The degree to which the impact and risk can be reversed;	
	(vi) The degree to which the impact and risk may cause irreplaceable loss of resources; and	
	(vii) The degree to which the impact and risk can be mitigated;	
Appendix 1(3)(k):	Where applicable, a summary of the findings and impact management measures identified in any specialist report complying with Appendix 6 to these Regulations and an indication as to how these findings and recommendations have been included in the final report;	Section 9



Environmental Regulation	Description	Section in Report
Appendix 1(3)(l):	An environmental impact statement which contains –	Section 10
	(i) A summary of the key findings of the environmental impact assessment;	
	(ii) A map at an appropriate scale which superimposes the proposed activity and its associated structures and infrastructure on the environmental sensitivities of the preferred site indicting any areas that should be avoided, including buffers; and	
	(iii) A summary of the positive and negative impacts and risks of the proposed activity and identified alternatives;	
Appendix 1(3)(m):	Based on the assessment, and where applicable, impact management measures from specialist reports, the recording of proposed impact management objectives, and the impact management outcomes for the development for inclusion in the EMPR;	Section 11
Appendix 1(3)(n):	Any aspects which were conditional to the findings of the assessment either by the EAP or specialist which are to be included as conditions of authorisation;	Section 12
Appendix 1(3)(o):	A description of any assumptions, uncertainties and gaps in knowledge which relate to the assessment and mitigation measures proposed;	Section 13
Appendix 1(3)(p):	A reasoned opinion as to whether the proposed activity should or should not be authorised, and if the opinion is that it should be authorised, any conditions that should be made in respect of that authorisation;	Section 14
Appendix 1(3)(q):	Where the proposed activity does not include operational aspects, the period for which the environmental authorisation is required, and the date on which the activity will be concluded, and the post construction monitoring requirements finalised;	Section 15
Appendix 1(3)(r):	An undertaking under oath or affirmation by the EAP in relation to:	Section 27
	(i) The correctness of the information provided in the reports;	
	(ii) The inclusion of comments and inputs from stakeholders and I&Ps	
	(iii) The inclusion of inputs and recommendations from the specialist reports where relevant; and	
	(iv) Any information provided by the EAP to interested and affected parties and any responses by the EAP to comments or inputs made by interested and affected parties;	



Environmental Regulation	Description	Section in Report
Appendix 1(3)(s):	Where applicable, details of any financial provisions for the rehabilitation, closure, and ongoing post decommissioning management of negative environmental impacts;	Section 17
Appendix 1(3)(t):	Any specific information that may be required by the competent authority; and	Section 18
Appendix 1(3)(u):	Any other matters required in terms of section 24(4)(a) and (b) of the Act.	Section 19
Appendix 4(1)(1)(a):	Details of –  (i) The EAP who prepared the EMPR; and  (ii) The expertise of that EAP to prepare an EMPR, including a curriculum vitae;	Section 1
Appendix 4(1)(1)(b):	A detailed description of the aspects of the activity that are covered by the EMPR as identified by the project description;	Section 2
Appendix 4(1)(1)(c):	A map at an appropriate scale which superimposes the proposed activity, its associated structures, and infrastructure on the environmental sensitivities of the preferred site, indicating any areas that should be avoided, including buffers;	Section 1.5 Section 10.2
Appendix 4(1)(1)(d):	A description of the impact management outcomes, including management statements, identifying the impacts and risks that need to be avoided, managed and mitigated as identified though the environmental impact assessment process for all phases of the development including —  (i) Planning and design;  (ii) Pre-construction activities;  (iii) Construction activities;  (iv) Rehabilitation of the environment after construction and where applicable post closure; and  (v) Where relevant, operation activities;	Section 7 Section 8 Section 11
Appendix 4(1)(1)(f):	A description of proposed impact management actions, identifying the manner in which the impact management contemplated in paragraphs (d) will be achieved, and must, where applicable, include actions to –	Section 11, 21



Environmental Regulation	Description	Section in Report
	(i) Avoid, modify, remedy, control or stop any action, activity or process which causes pollution or environmental degradation;	
	(ii) Comply with any prescribed environmental management standards or practices;	
	(iii) Comply with any applicable provisions of the ac regarding closure, where applicable; and	
	(iv) Comply with any provisions of the Act regarding financial provisions for rehabilitation, where applicable;	
Appendix 4(1)(1)(g):	The method of monitoring the implementation of the impact management actions contemplated in paragraph (f);	Section 23
Appendix 4(1)(1)(h):	The frequency of monitoring the implementation of the impact management actions contemplated in paragraph (f);	Section 23
Appendix 4(1)(1)(i):	An indication of the persons who will be responsible for the implementation of the impact management actions;	Section 23
Appendix 4(1)(1)(j):	The time periods within which the impact management actions contemplated in paragraph (f) must be implemented;	Section 21.5
Appendix 4(1)(1)(k):	The mechanism for monitoring compliance with the impact management actions contemplated in paragraph (f);	Section 23
Appendix 4(1)(1)(l):	A program for reporting on compliance, taking into account the requirements as prescribed by the Regulations;	Section 23
Appendix 4(1)(1)(m):	An environmental awareness plan describing the manner in which –	Section 25
	(i) The applicant intends to inform his or her employees of any environmental risk which may result from their work; and	
	(ii) Risks must be dealt with in order to avoid pollution or the degradation of the environment; and	
Appendix 4(1)(1)(n):	Any specific information that may be required by the competent authority.	Section 18



#### 1.2 DETAILS OF THE EAP

EIMS was appointed by the Applicant as the Environmental Assessment Practitioner (EAP) to compile this report. The contact details of the EIMS consultant who compiled the report are as follows:

Table 2: EAP Details

Name of Practitioner	Mr GP Kriel (Project Manager)	Ms Andisiwe Stuurman (Consultant)
Tel No.:	043 722 7572	043 722 7572
Fax No.:	086 571 9047	086 571 9047
E-mail:	gp@eims.co.za	andisiwe@eims.co.za

#### 1.3 EXPERTISE OF THE EAP

#### 1.3.1 QUALIFICATIONS OF THE EAP

In terms of Regulation 13 of the EIA Regulations, 2014, an independent Environmental Assessment Practitioner (EAP), must be appointed by the applicant to manage the application. EIMS has been appointed by the Applicant as the EAP and is compliant with the definition of an EAP as defined in Regulations 1 and 13 of the EIA Regulations and Section 1 of the NEMA. This includes, inter alia, the requirement that EIMS is:

- 1) Objective and independent;
- 2) Has expertise in conducting EIA's;
- 3) Comply with the NEMA, the Regulations and all other applicable legislation;
- 4) Takes into account all relevant factors relating to the application; and
- 5) Provides full disclosure to the applicant and the relevant environmental authority.

The declaration of independence of the EAP and the Curriculum Vitae (indicating the experience with environmental impact assessment and relevant application processes) of the consultants that were involved in the BAR process and the compilation of this report are attached as Appendix A.

#### 1.3.2 SUMMARY OF EAP'S PAST EXPERIENCE

EIMS is a private and independent environmental management-consulting firm that was founded in 1993. EIMS has in excess of 20 years' experience in conducting EIAs, including many EIA's for mines and mining related projects.

Gideon Kriel holds an M.Env.Sci (Water Sciences) Cum Laude from the North-West University (Potchefstroom Campus) and is currently employed as a Senior Environmental Consultant. He has over 12 years of experience in environmental management.

Gideon is a Registered Professional Natural Scientist (400202/09) with the South African Council for Natural and Scientific Professions (SACNASP) and Member of the Water Institute of Southern Africa. He has delivered presentations locally and internationally concerning the use of bio-indicators for the determination of water quality, and has experience in a wide variety of Environmental Management Projects, including: Environmental Impact Assessments, Basic Assessments, Geographic Information Systems (GIS), Environmental Compliance Monitoring, Environmental Awareness Training, Aquatic Ecological Assessments, Drinking and Waste Water Treatment Process Audits, Wetland Delineation and Assessments, ISO 14001 Aspect Registers, Water Use Licence Applications, Waste Management Licence Applications and Integrated Waste and Water Management Plans (IWWMP).

Ms Stuurman holds a M.Sc. degree in Geography and Environmental Resources from Southern Illinois University, Carbondale. Before joining EIMS in August 2015 as an Environmental Scientist, she worked in Research and Development at Johnson & Johnson. To date, Andisiwe has worked on several aspects of environmental management including basic assessments, water quality monitoring and environmental compliance audits. Andisiwe is a registered Professional Natural Scientist (114735) with the South African Council for Natural



Scientific Professions (SACNASP) and completed an ISO14001:2015 Lead Auditor course at Bureau Veritas in 2016.

#### 1.4 LOCATION OF THE OVERALL ACTIVITY

The table below provides details on the properties that fall within the Prospecting Right/ Environmental Authorisation Application Area.

Table 3: Locality Details

Farm Name (s)	Please refer to Table 4 below.
Application Area (Ha)	The area is approximately 129 407 Ha (one hundred and twenty-nine thousand four hundred and seven hectares)
Magisterial District	Calvinia
Distance and direction from nearest town	The area is located approximately 100 to 130 kilometres South East of the town of Aggeneys and 175 kilometres East South East of the town of Springbok, Namaqualand District, Northern Cape Province.
21 digit Surveyor General Code for each Portion	Please refer to Table 4 below.



Table 4: Properties within the Application Area

Nr.	Registered Land Description	Magisterial District	Extent (Ha)	Title Deed/Diagram Deed	SG Code
1	Farm Weltevreden 146 Portion 0 RE	Calvinia Rd	1299,453691	T31987/2014CTN	C0150000000014600000
2	Farm Weltevreden 146 Portion 2	Calvinia Rd	3926,586066	T104436/1999	C0150000000014600002
3	Farm Weltevreden 146 Portion 3	Calvinia Rd	3762,126742	T54118/1989CTN	C0150000000014600003
4	Farm Klein Brand Pens 147 Portion 0 RE	Calvinia Rd	1390,743997	T55777/1988CTN	C0150000000014700000
5	Farm Klein Brand Pens 147 Portion 1 RE	Calvinia Rd	2715,210142	T86919/1998CTN	C0150000000014700001
6	Farm Klein Brand Pens 147 Portion 4	Calvinia Rd	2702,072374	T21212/1978	C0150000000014700004
7	Farm Lemoendoorn 148 Portion 0 RE	Calvinia Rd	4514,496053	T1252/1981	C0150000000014800000
8	Farm Lemoendoorn 148 Portion 1	Calvinia Rd	905,693438	T1252/1981	C0150000000014800001
9	Farm Blouputs 149 Portion 0	Calvinia Rd	2573,096312	T56673/2002CTN	C0150000000014900000
10	Farm Groot Brand Pens 150 Portion 1 RE	Calvinia Rd	1493,3018	T55777/1988CTN	C0150000000015000001
11	Farm Granaat Bosch Kolk 151 Portion 0 RE	Calvinia Rd	4453,884349	T25921/1986	C0150000000015100000
12	Farm Granaat Bosch Kolk 151 Portion 1	Calvinia Rd	4327,719526	T51250/2009CTN	C0150000000015100001
13	Farm Abrahams Kop 152 Portion 1	Calvinia Rd	4220,008433	T51251/2009	C0150000000015200001
14	Farm Abrahams Kop 152 Portion 2	Calvinia Rd	263,05238	T82745/2001CTN	C0150000000015200002
15	Farm Abrahams Kop 152 Portion 2	Calvinia Rd	2528,160884	T82745/2001CTN	C0150000000015200002
16	Farm Abrahams Kop 152 Portion 4	Calvinia Rd	2384,544464	T105180/2000CTN	C0150000000015200004
17	Farm Nutiep 153 Portion 1	Calvinia Rd	4808,37246	T105180/2000CTN	C0150000000015300001
18	Farm Nutiep 153 Portion 2	Calvinia Rd	6106,832579	T11972/2002	C0150000000015300002
19	Farm Jaagers Plaat 154 Portion 0 RE	Calvinia Rd	3346,950002	T409/2003CTN	C0150000000015400000
20	Farm Jaagers Plaat 154 Portion 1	Calvinia Rd	5577,4439	T11977/2002	C0150000000015400001
21	Farm Groot Zevenfontein East 155 Portion 1	Calvinia Rd	53,010402	T17706/1951	C01500000000015500001
22	Farm Groot Zevenfontein East 155 Portion 2	Calvinia Rd	5449,897835	T9372/1985CTN	C0150000000015500002
23	Farm Abiquas Kolk Oost 156 Portion 3 RE	Calvinia Rd	4581,880721	T85701/1999	C0150000000015600003
24	Farm Abiquas Kolk Oost 156 Portion 4	Calvinia Rd	4546,483651	T74859/1990	C01500000000015600004
25	Farm Dik Pens 182 Portion 0 RE	Calvinia Rd	3991,96617	T34187/1996	C0150000000018200000
26	Farm Dik Pens 182 Portion 2 RE	Calvinia Rd	2567,8786	T15673/1956	C0150000000018200002



Nr.	Registered Land Description	Magisterial District	Extent (Ha)	Title Deed/Diagram Deed	SG Code
27	Farm Dik Pens 182 Portion 3	Calvinia Rd	50,124671	T16948/1977CTN	C0150000000018200003
28	Farm Dik Pens 182 Portion 4	Calvinia Rd	1842,300209	T16948/1977CTN	C0150000000018200004
29	Farm Dik Pens 182 Portion 5	Calvinia Rd	46,339945	Unknown	C0150000000018200005
30	Farm Dik Pens 182 Portion 6	Calvinia Rd	51,269516	Unknown	C0150000000018200006
31	Farm Dik Pens 182 Portion 7	Calvinia Rd	3,786603	Unknown	C0150000000018200007
32	Farm Dik Pens 182 Portion 8	Calvinia Rd	3436,687791	T46045/1990	C0150000000018200008
33	Farm Dik Pens 182 Portion 9	Calvinia Rd	1801,0099	T7468/1962	C0150000000018200009
34	Farm Dik Pens 182 Portion 10	Calvinia Rd	2101,832234	T46045/1990	C0150000000018200010
35	Farm Dik Pens 182 Portion 11	Calvinia Rd	2104,318691	T99592/1997CTN	C0150000000018200011
36	Farm Dik Pens 182 Portion 12	Calvinia Rd	95,217776	T16948/1977CTN	C0150000000018200012
37	Farm Water Kuil 185 Portion 0 RE	Calvinia Rd	5256,948423	T17521/2004	C0150000000018500000
38	Farm Water Kuil 185 Portion 1	Calvinia Rd	5209,377283	T98195/2002	C0150000000018500001
39	Farm Dwaggas West 186 Portion 0	Calvinia Rd	9854,817947	T15138/2005CTN	C0150000000018600000
40	Farm Dwaggas Oost 190 Portion 1	Calvinia Rd	7,15319	T19413/1960	C0150000000019000001
41	Farm Hyes 191 Portion 1	Calvinia Rd	5034,154349	T74929/2003CTN	C0150000000019100001
42	Farm Blouvlei 1155 Portion 0	Calvinia Rd	8083,847178	T14596/1988CTN	C01500000000115500000
	TOTAL AREA (HA)		129 407		



The prospecting right/EA application boundary is described by the following coordinates.

Table 5: Application Area Boundary Coordinates

Point ID	Y Coordinate	X Coordinate
1	-30,093689	19,888157
2	-30,094410	19,887491
3	-30,146413	19,839409
4	-30,131129	19,827290
5	-30,141770	19,803216
6	-30,166135	19,777581
7	-30,173707	19,759525
8	-30,172179	19,751590
9	-30,145475	19,737763
10	-30,166423	19,717088
11	-30,169426	19,719154
12	-30,169945	19,717470
13	-30,168305	19,715229
14	-30,172918	19,710674
15	-30,250904	19,658034
16	-30,252966	19,656711
17	-30,234186	19,614899
18	-30,234188	19,593855
19	-30,234187	19,572648
20	-30,203314	19,554214
21	-30,205795	19,529644
22	-30,206366	19,524228
23	-30,209668	19,489356
24	-30,210268	19,483016
25	-30,210561	19,479831
26	-30,214688	19,436794
27	-30,217880	19,401945
28	-30,148692	19,415129
29	-30,118486	19,420878
30	-30,083245	19,427583



Point ID	Y Coordinate	X Coordinate
31	-30,069972	19,429779
32	-30,052524	19,444672
33	-30,049405	19,449582
34	-30,049405	19,449582
35	-30,028186	19,436136
36	-29,975877	19,482589
37	-29,967729	19,489794
38	-29,940751	19,514105
39	-29,899465	19,530460
40	-29,885726	19,535899
41	-29,907615	19,568099
42	-29,916714	19,581491
43	-29,916589	19,591267
44	-29,916099	19,649156
45	-29,877659	19,722482
46	-29,877125	19,738791
47	-29,875558	19,786281
48	-29,892369	19,792986
49	-29,952239	19,816885
50	-29,970876	19,854742
51	-29,971957	19,856939
52	-30,087004	19,894332
53	-30,093689	19,888157



#### 1.5 LOCALITY MAP

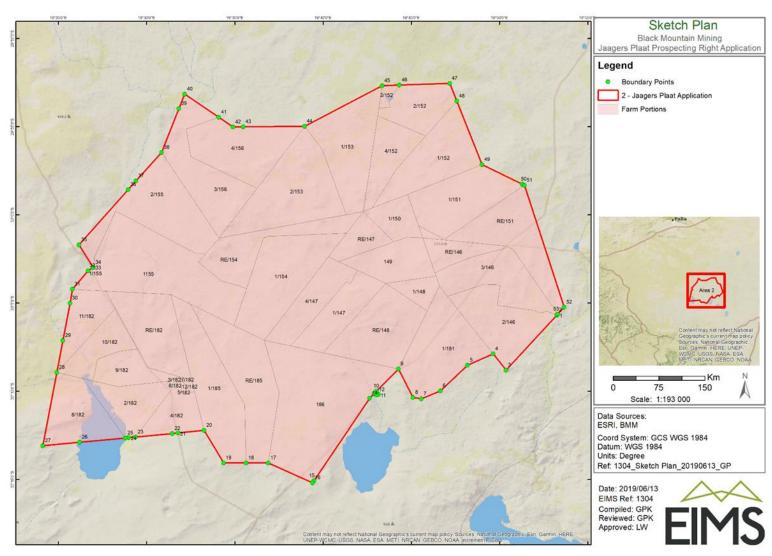


Figure 1: Locality Map



# 2 DESCRIPTION OF THE SCOPE OF THE PROPOSED OVERALL ACTIVITY

Both non-invasive and invasive prospecting activities will be undertaken as part of the proposed Prospecting Work Programme (PWP). The application will follow a phased approach, where the prospecting work program is divided into several sequential phases.

Figure 1 above depicts the proposed prospecting area, the proposed areas of interest within the application area will be defined within the course of prospecting activities. It is anticipated that the invasive program will consist of 10 boreholes with a footprint of approximately 300 m² each. Vegetation will be cleared at the borehole locations within the application area. Minor access tracks will be created to access the proposed borehole sites where there are no existing roads. The total length of the access routes is anticipated to be 5 000 m and the approximate width is 3m.

At the end of each phase there will be a brief period of compiling and evaluating results. The results will not only determine whether prospecting proceeds, but also the manner in which it will go forward. The applicant will only action the next phase of prospecting, once satisfied with the results obtained in the previous phases. In addition, smaller, non-core parts of the prospecting work program will be undertaken, if warranted. A description of the planned invasive and non-invasive activities is detailed below.

#### 2.1 DESCRIPTION OF PLANNED NON-INVASIVE ACTIVITIES

These activities do not disturb the land where prospecting will take place e.g. aerial photography, desktop studies, aeromagnetic surveys, etc.

#### Phase 1: Desktop study

- Compilation of historical prospecting data;
- Analysis of existing data and maps to further understand prospecting area structure & geology; and
- Initial targeting and ranking of prospective areas

#### Phase 2: Regional Airborne Geophysical Survey

- Airborne Gravity survey at 1 km flight line spacing
- Airborne Magnetics and Radiometrics at 100m flight line spacing
- Airborne EM at 200m flight line spacing.

#### Phase 3: Semi-Regional Geophysical Survey (ground based)

The field mapping will be focused on potentially prospective areas (Bushmanland Group rocks) to improve understanding of the structure & geology in order to define targets for ground based geophysics as well as to be able to interpret geophysical results. Geological mapping will be on a scale suitable for the observed geological variability and will be conducted by an in-house well-trained and highly experienced geologist. During the geological field mapping activity soil and litho-sampling along with analysis (XRF & or assaying) may be conducted to determine prospective horizons.

The primary ground-based geophysical technique that will be employed will be time-domain electromagnetics (TDEM) utilizing a new state-of-the-art SQUID electromagnetic sensor. Existing airborne EM and aeromagnetic coverage will guide the ground follow-up strategy. Additional techniques, such as controlled source audio magnetotellurics (CSAMT) and direct current resistivity / induced polarization, might be employed over prospective targets. Please refer to Section 6 of the PWP for further details on these methods. No bulk sampling work is to be carried out during this prospecting program.



Initial prospecting will be carried out by the company itself, utilizing its own in-house geologists to conduct and oversee the work. Drilling will be outsourced to a local drilling company.

#### 2.2 DESCRIPTION OF PLANNED INVASIVE ACTIVITIES

These activities result in land disturbances e.g. sampling, drilling, etc.

#### a) Drilling

The targeting of all drilling activities will be dependent on the results obtained during the preceding phases of prospecting, namely the geological mapping and geophysical surveying.

Diamond drilling will be of the standard HQ or NQ size. Down hole surveys will be done every 50m in each hole. Core will be marked, logged, photographed and sampled according to the standard of the applicants logging and sampling procedures.

Down the hole geophysical surveying will take place upon completion of the exploratory boreholes along with Ground EM surveys to determine positions of conductors.

Rehabilitation of drill sites will be done according to an approved Environmental Management Programme.

Percussion Rotary Air Blast (RAB) drilling may be carried out for pre-collaring of diamond drill boreholes or for obtaining samples if significant depth of cover is encountered over particular targets.

#### b) Assaying

Rock chip / soil samples will be sent to a laboratory of the applicant's choice to be crushed, split, pulverized and assayed. Samples from core will be split using a core cutter before being sent to the laboratory for analysis.

#### c) Metallurgical Test Work

Metallurgical test work would start during phase 7 of the prospecting work programme. These tests will be done by and in consultation with a preferred and accredited Laboratory of the applicant's choice.

#### Phase 4: Boreholes

The initial planned invasive prospecting activities will consist of diamond drill boreholes drilled to appropriate depths to target any anomalies identified during Phases 2 & 3 of the non-invasive portion of the prospecting work plan. The work will consist of:

- Access and drill site preparationDiamond core drillingSampling and assaying
- Quality assurance and quality control programs
- Down hole geophysics
- Rehabilitation of drill sites
- Recording & Integration of data

#### Phase 7: Boreholes

This phase of boreholes would determine the continuity of mineralization & potential deposit size. The work will consist of:

- Access and drill site preparation
- ➤ Widely spaced diamond drilling and analyses to confirm grade / tonnage potential



- Sampling and assaying
- Quality assurance and quality control programs
- Metallurgical test work
- Rehabilitation of drill sites
- Recording & Integration of data

#### Phase 8: Boreholes

This phase of boreholes would provide enough information to be able to calculate an inferred resource. The work would consist of:

- Access and drill site preparation
- Close spaced infill diamond drilling and analyses to determine actual grade / tonnage
- Sampling and assaying
- Quality assurance and quality control programs
- Metallurgical test work
- Geotechnical drilling program
- Rehabilitation of drill sites
- Recording & Integration of data

#### 2.3 DESCRIPTION OF PRE/FEASIBILITY STUDIES

Activities in this section includes but are not limited to: initial, geological modelling, resource determination, possible future funding models, etc.

#### Phase 5: Compilation, interpretation and modelling of data

This phase will focus on compiling all the data gathered to date along with 3D modelling of any mineralized intersections. Any positively mineralized targets will be ranked. Should Phase 5 confirm mineralization with economic potential, then that target will advance to Phase 6.

#### Phase 9: Desktop Pre-Feasibility Study

This phase is designed to utilize the inferred resource to determine and would include:

- Closely spaced diamond drilling (Phase 8)
- > 3D-modelling of the mineralized ore body
- Resource estimation
- A risk assessment to calculate if a full feasibility study is warranted
- Risk assessment studies



Table 6: Timeframes each of the proposed activities

Phase	Activity	Year 1	Year 2	Year 3	Year 4	Year 5
Phase 1 (Month 0-6)	Non-Invasive Prospecting  Desktop Study: Literature Survey / Review / acquisition of data	X				
Phase 2 (Month 6-12)	Non-Invasive Prospecting  Regional Airborne Geophysical Survey	X				
Phase 3 (Month 12-24)	Non-Invasive Prospecting Ground Geophysical Survey and Geological Field Mapping		X			
Phase 4 (Month 24-34)	Invasive Prospecting Exploration Boreholes			X		
Phase 5 (Month 34-36)	Non-Invasive Prospecting  Compilation, interpretation and modeling of data			X		
Phase 6 (Month 36-42)	Non-Invasive Prospecting  Detailed Ground Geophysical Survey on individual positively mineralized targets to define possible extent				X	
Phase 7 (Month 42-48)	Invasive Prospecting  Boreholes to confirm continuity of mineralization & potential deposit size				X	
Phase 8 (Month 48-60)	Invasive Prospecting Resource definition drilling					X
Phase 9 (Month 54-60)	Non-Invasive Prospecting  Analytical Desktop Pre- Feasibility Study					X



# 2.4 LISTED AND SPECIFIED ACTIVITIES

Name of Activity	Aerial extent of the Activity	Listed Activity	Applicable Listing Notice	Waste Management Authorisation
Activities directly related to prospecting of a mineral resource, including the operation of that activity which requires a prospecting right in terms of section 16 of the Mineral and Petroleum Resources Development Act, 2002 (Act No. 28 of 2002), including associated infrastructure, structures and earthworks.	129 407 Ha	X	GNR 983 Activity 20	N/A
Desktop Study: Literature Survey / Review / acquisition of data	N/A	N/A	N/A	N/A
Regional Airborne Geophysical Surveys	129 407 Ha	N/A	N/A	N/A
Ground Geophysical Surveys and Geological Field Mapping	129 407 Ha	N/A	N/A	N/A
Target Exploration Boreholes: 10 drill sites, each site covering a total area of 300 m <sup>2</sup>	3000 m <sup>2</sup> (0.3 ha)	X	GNR 983 Activity 20 GNR 985 Activity 12 g ii	N/A
Data Compilation	N/A	N/A	N/A	N/A
<b>Detailed Ground Geophysical Surveys</b>	129 407 Ha	N/A	N/A	
Environmental Screening by ECO	129 407 Ha	N/A	N/A	N/A
Ablutions - Chemical Toilets	5 m <sup>2</sup>	N/A	N/A	N/A
Temporary Fuel storage	5 m <sup>2</sup> less than 80 cubic metres	N/A	N/A	N/A
Sample storage (Existing BMM exploration office. No new infrastructure to be constructed)	N/A	N/A	N/A	N/A
Access Route (Mostly existing roads to be utilised. Access tracks will be made where there are no existing routes.) Approximate total length: 5000 m Approximate width: 3m)	15000 m <sup>2</sup> (1.5 ha)	X	GNR 985 Activity 12 g ii	N/A
Temporary general waste storage (General/domestic waste - Wheelie bin)	1m <sup>2</sup> less than 100 cubic metres	N/A	N/A	N/A
Temporary hazardous waste storage (Hazardous waste – Sealed Wheelie bin)	1m <sup>2</sup> less than 30 cubic metres	N/A	N/A	N/A
Compilation of geological plans	N/A	N/A	N/A	N/A



Name of Activity	Aerial extent	Listed	Applicable	Waste
	of the	Activity	Listing	Management
	Activity		Notice	Authorisation
Undertake rehabilitation of drill sites as per the rehabilitation plan (Drill sites + Access tracks)	18000 m <sup>2</sup> (1.8 ha)	N/A	N/A	N/A
Monitoring of rehabilitation efforts	18000 m <sup>2</sup> (1.8 ha)	N/A	N/A	N/A

# **3 POLICY AND LEGISLATIVE CONTEXT**

Applicable Legislation and Guidelines	Reference Where Applied  (i.e. where in this document has it been explained how the development complies with and responds to the legislation and policy context)	How does this Development Comply with and Respond to the Legislation and Policy Context
National Environmental Management Act (No. 107 of 1998) (NEMA):  GNR 983 Activity 20: Activities directly related to prospecting of a mineral resource, including the operation of that activity which requires a prospecting right in terms of section 16 of the Mineral and Petroleum Resources Development Act, 2002 (Act No. 28 of 2002), including associated infrastructure, structures and earthworks.	This entire report is prepared as part of the Application for Environmental Authorisation under the NEMA.	In terms of the National Environmental Management Act an Application for Environmental Authorisation subject to a Basic Assessment Process has been applied for.
Minerals and Petroleum Resources Development Act (No.28 of 2002) (MPRDA) In support of the Prospecting Right Application submitted by Black Mountain Mining, the applicant is required to conduct a NEMA BAR process in terms of Section 5A and Chapter 16 of the MPRDA.	This entire report is prepared as part of the Environmental Authorisation application under the MPRDA and NEMA.	In terms of the Mineral and Petroleum Resources Development Act a Prospecting Right Application has been submitted.



Applicable Legislation and Guidelines	Reference Where Applied  (i.e. where in this document has it been explained how the development complies with and responds to the legislation and policy context)	How does this Development Comply with and Respond to the Legislation and Policy Context
National Water Act (No. 36 of 1998) (NWA):  Water may not be used without prior authorisation by the DWS. Section 21 of the NWA water uses for which authorisation is required.	Section 21 of this report provides detail on applicable water uses.	It is noted that the application area is within 500m of a watercourse, however, due to the fact that invasive prospecting will only be done at a later stage (after year 2), the initial phases will not require a water use licence and thus the water use licence will only be applied for once the non-invasive prospecting areas have been finalised. Proof of submission of the application will be provided once available.
The National Environmental Management: Biodiversity Act (Act No. 10 of 2004 – NEMBA) Section 57 and 87	Regulations published under NEMBA provides a list of protected species (flora and fauna), according to the Act (GN R. 151 dated 23 February 2007, as amended in GN R. 1187 dated 14 December 2007) which require a permit in order to be disturbed or destroyed	No applications have been submitted in terms of the National Environmental Management: Biodiversity Act. Mitigation measures relating to the management of alien invasive plants are included in Part B: EMPr of this report.
National Environmental Management: Waste Act (No. 59 of 2008) and	Waste generation associated with prospecting activities	Waste from the prospecting activities will not trigger a listed activity in terms of GN 921, Category A, B or C, hence no Waste Management Licence will be applied for.
National Heritage Resources Act (No. 25 of 1999) and Regulations	Section 6.4 description of the cultural and heritage landscape	A specialist has been appointed to undertake Heritage (including Archaeological and Palaeontological)  Desktop studies for the proposed prospecting activities. The results of these studies will determine whether any permits will be required.
National Environmental  Management: Air Quality Act (No.	Generation of dust during prospecting activities	Mitigation measures relating to the management of dust impacts are included Part B: EMPr of this report.



Applicable Legislation and Guidelines	Reference Where Applied  (i.e. where in this document has it been explained how the development complies with and responds to the legislation and policy context)	How does this Development Comply with and Respond to the Legislation and Policy Context
39 of 2004) and National Dust Control Regulations (2013)		
SANS 10103 (Noise Regulations)	Noise impacts during prospecting	Mitigation measures relating to the management of noise impacts are included Part B: EMPr of this report.
National Forests Act (No. 84 of 1998) and Regulations	Section 6.4 Description of the receiving environment. Removal of protected trees during site clearance for prospecting	Department of Forestry and Fisheries (DAFF) permit will be required to remove, cut or destroy any protected tree species should any be identified within the application area.
Occupational Health and Safety Act (No. 85 of 1993)	General duties of employers to their employees	Mitigation measures ensuring the health and safety of employees are included Part B: EMPr of this report.
Guideline Document for the Evaluation of the Quantum of Closure-related Financial Provision provided by a mine, January 2005	Financial provision associated with the prospecting activity	Financial provision for the rehabilitation or management of negative environmental impacts associated with the prospecting activity.
Regulations pertaining to the Financial Provision for Prospecting, Exploration, Mining or Production Operations – No R1147, 20 November 2015	Financial provision associated with the prospecting activity	Financial provision for the rehabilitation or management of negative environmental impacts associated with the prospecting activity.
Mining and Biodiversity Guidelines 2013  CBAs are terrestrial (land) and aquatic (water) features (e.g. vleis, rivers and estuaries) in the landscape that are critical for conserving biodiversity and maintaining ecosystem functioning in the long term (which is particularly important in the face of	Section 6.4 Description of the receiving environment  Section 6.5 Impacts and risks identified  Section 6.8 Possible mitigation measures	Specialists have been appointed to undertake studies to determine if the application are falls within any CBAs and recommend mitigation measures where applicable.



Applicable Legislation and Guidelines	Reference Where Applied  (i.e. where in this document has it been explained how the development complies with and responds to the legislation and policy context)	How does this Development Comply with and Respond to the Legislation and Policy Context
climate change). The desired management objective for CBAs is for them to remain in a natural or near- natural, i.e. to prevent further loss or degradation of natural habitat in these areas. Therefore CBAs are biodiversity request priority that must be afforded special attention in assessing and evaluating impacts of prospecting or mining.  Although CBAs have been identified at a very fine spatial scale in some provinces (Gauteng, Western Cape, Kwazulu Natal), other areas they have been identified more at a broader scale (Eastern Cape, Northwest, Limpopo and the Namakwa district of the Northern Cape). All CBAs require field verification, but this is particularly the case for broad scale CBAs where it is only in the intact areas of the CBA that mining should be prohibited.  Over time, CBAs will be identified in the Free State, and remaining areas of the Northern Cape, and may be identified at a finer scale in additional provinces.		
Namakwa District Biodiversity Sector Plan 2008	The purpose of this document is to ensure that biodiversity information can be accessed and utilized by local municipalities within the Namakwa District Municipality (NDM) to inform land use planning and	Biodiversity information of the Local Municipalities is sourced from this document.



Applicable Legislation and Guidelines	Reference Where Applied  (i.e. where in this document has it been explained how the development complies with and responds to the legislation and policy context)	How does this Development Comply with and Respond to the Legislation and Policy Context
	development as well as decision making processes within the NDM.	
The Northern Cape Biodiversity Sector Plan  The Northern Cape Department of Environment and Nature Conservation has developed the Northern Cape CBA Map which identifies biodiversity priority areas for the province, called Critical Biodiversity Areas (CBAs) and Ecological Support Areas (ESAs). These biodiversity priority areas, together with protected areas, are important for the persistence of a viable representative sample of all ecosystem types and species as well as the long-term ecological functioning of the landscape as a whole.	Section 6.4 Description of the receiving environment  Section 6.5 Impacts and risks identified  Section 6.8 Possible mitigation measures	The identification of Critical Biodiversity Areas for the Northern Cape was undertaken using a Systematic Conservation Planning approach. Available data on biodiversity features (incorporating both pattern and process, and covering terrestrial and inland aquatic realms), their condition, current Protected Areas and Conservation Areas, and opportunities and constraints for effective conservation were collated. The prospecting area falls almost completely in an area classified as an ONA (Figure 8), with only small portions of the prospecting area being classified as ESA, CBA1 and CBA2.
The Northern Cape Biodiversity Sector Plan	The Northern Cape Department of Environment and Nature Conservation has developed the Northern Cape CBA Map which identifies biodiversity priority areas for the province, called Critical Biodiversity Areas (CBAs) and Ecological Support Areas (ESAs). These biodiversity priority areas, together with protected areas, are important for the persistence of a viable representative sample of all ecosystem types and species as well as the long-term	The identification of Critical Biodiversity Areas for the Northern Cape was undertaken using a Systematic Conservation Planning approach. Available data on biodiversity features (incorporating both pattern and process, and covering terrestrial and inland aquatic realms), their condition, current Protected Areas and Conservation Areas, and opportunities and constraints for effective conservation were collated. The prospecting area falls almost completely in an area classified as an ONA (Figure 8), with only a small



Applicable Legislation and Guidelines	Reference Where Applied  (i.e. where in this document has it been explained how the development complies with and responds to the legislation and policy context)	How does this Development Comply with and Respond to the Legislation and Policy Context
	ecological functioning of the landscape as a whole.	portion of the prospecting area being classified as ESA.
Environmental Management Framework and Strategic Environmental Management Plan 2011	The EMF defined zones of environmental sensitivity (EMZ) from A (sensitive) to F (not sensitive). The proposed prospecting area falls within Category D-F EMZs and as such, it is classified that mining activities are permitted or possible within these areas subject to compliance with the South African environmental legislation. It further states that Mining refers to any activity covered in the Minerals and Petroleum Resources Act. Mining should be discouraged in EMZs A and B, but projects with sufficient scale to make a large impact on the district economic and social status quo should be considered as mitigation factors when motivating for a mine in EMZ B areas.	Specialists have been appointed to undertake studies recommend mitigation measures where applicable and comply with the relevant environmental legislation.
Astronomy Geographic Advantage Act 21 Of 2007	Section 6.3 Summary of Issues Raised by I&APs  Section 6.4 Description of the receiving environment  Section 6.5 Impacts and risks identified  Section 6.8 Possible mitigation measures	The application area falls within the Karoo Central Astronomy Advantage Area 1. It is understood that there are limitations on the radio frequencies and activities within this area, that could affect the SKA activities. Contact has been made with the SKA in order to confirm what limitations will be imposed on the proposed prospecting activities that fall within Astronomy Advantage areas. The SKA has indicated that the prospecting with the Astronomy advantage Areas is



Applicable Legislation and Guidelines	Reference Where Applied  (i.e. where in this document has it been explained how the development complies with and responds to the legislation and policy context)	How does this Development Comply with and Respond to the Legislation and Policy Context
		unlikely to be a fatal flaw. BMM confirmed that they will employ typical time-domain electromagnetic (TEM) surveys during exploration, which transmit at frequencies well below the MHz range. Certain techniques such as Ground Penetrating Radar (GPR) could fall within the specified ranges. These techniques are not routinely used in minerals exploration as these high frequency waves only penetrate to a couple of meters below surface. BMM has no intention of employing GPR on these new tenements. The SKA has been added as a Key Interested and Affected Party (IAP) in the public participation process and will be provided an opportunity to provide comment on the basic assessment process.



## 4 NEED AND DESIRABILITY OF THE PROPOSED ACTIVITIES

Located 113km north-east of Springbok, Black Mountain mine boasts of an annual production of c.30kt of zinc in concentrate, c.50kt of lead in concentrate, c.3kt of copper in concentrate and c.50 tonnes of silver. Black Mountain's underground operations mine a polymetallic orebody, producing concentrates from a sequential flotation plant. With Broken Hill Deeps and Swartberg ore bodies, Black Mountain has considerable potential for mine expansion. However, the expansion will only be made once project feasibility has been proved. Black Mountain mine is a trackless, mechanised underground mine of intermediate depth. The primary mining method is Cut & Fill.

Mining is an important economic sector, accounting for 21.3% of total employment (2007) in the Northern Cape. Black Mountain mine has more than 1500 employees, of whom almost 80% are local (from the Namaqualand and Bushmanland regions of the Northern Cape).

Black Mountain is also the largest private employer in this region of the Northern Cape and has been a stable employer for the last three decades, with potential to continue providing significant employment for another twenty years. The well-established infrastructure available at the dedicated mining town of Aggeneys is a significant advantage. It is predicted that the life of Black Mountain mine will last until 2020 and beyond. Thus, the mine will remain profitable and an important economic driver in the region for many years to come.

#### **Gamsberg Mine**

Gamsberg is one of the largest zinc deposits in the world (although discovered more than 40 years ago) and was held undeveloped by its various owners before Vedanta acquired it from Anglo American in 2011. It has a reserve and resource of more than 214Mt and an estimated life of mine (LoM) of 30+ years. Gamsberg's development forms part of Vedanta's long-term commitment to the development of the Northern Cape. Phase 1 of this investment, which is worth US\$400 million, is now complete.

In Phase 1 – which has a LoM of 13 years – four-million tonnes a year of ore will be produced from Gamsberg's open pit and 250,000t/y of concentrate from its concentrator plant.

Phase 2 – an investment of a further US\$350 to US\$400 million – would see ore mined increase to 8mtpa and production of zinc-in-concentrate to 450,000 tonnes and in a modular fashion ultimately, to 600,000tpa.

When Gamsberg is fully developed with its future phases of growth, it will be one of the world's top 5 zinc mines. The project's current reserve and resource is 214Mt with a grade of between 6% and 6.5% zinc.

## 5 MOTIVATION FOR THE OVERALL PREFERRED SITE, ACTIVITIES AND TECHNOLOGY ALTERNATIVE

The application area has been selected as the preferred site based its proximity to existing mining activities and the geological formations in the area. The currently available historical geological information does not allow for the potential identification of economically viable resources, therefore invasive prospecting activities have been included in the PWP.

Some of the techniques employed in the non-invasive prospecting activities will include a literature survey, field reconnaissance/mapping, and geophysical survey of the geology, outcrops. Some of the invasive prospective activities include prospecting boreholes, boreholes to confirm continuity of mineralization & potential deposit size and resource definition drilling.

Consultation with affected landowners and adjacent landowners will be conducted in order to keep them informed about the proposed prospecting activities as well as to capture any comments and concerns they may have regarding the prospecting activity.

It should be noted that the exact locations of the boreholes have not been identified at this stage. The location of these boreholes will be dependent on the findings of the non-invasive prospecting activities. Once the proposed target areas for the boreholes have been identified during the phases as set out in Table 6 above, these areas will be investigated and will be subject to the conditions of this document.



# 6 FULL DESCRIPTION OF THE PROCESS FOLLOWED TO REACH THE PROPOSED PREFERRED ALTERNATIVES WITHIN THE SITE

This section describes the specific site area and the location of site features, having taken into consideration the issues raised by interested and affected parties, and the consideration of alternatives to the initially proposed site layout.

#### 6.1 DETAILS OF DEVELOPMENT FOOTPRINT ALTERNATIVES

The development footprint is expected to be a fraction of the application area size, which is estimated to be 129 407 hectares. The geology is the primary driver in determining the location of prospecting and mining. The area to be prospected. The area is located approximately 100 to 130 kilometres South East of the town of Aggeneys, and the Aggeneys - Gamsberg base metal mines. Black Mountain Mining at Aggeneys is currently the only operating mine in the District. The meta-sedimentary sequences underling the Cenozoic cover are of mid-Proterozoic age and correlated to the Bushmanland Sequence which hosts the zinc – copper – lead – silver deposits that are currently being exploited at the Black Mountain Mine. As such no assessment of alternative development scenarios was conducted.

#### 6.1.1 PROPERTY

The Prospecting Right application area is located between 100 to 130 kilometres South East of the town of Aggeneys, near the Black Mountain Gamsberg base metal mines. The terrain varies from flat lying plains with poor outcrop of granitic gneiss and slivers of meta-sediments in the south and north to mountainous terrain in the centre. Meta-sedimentary rocks underlie the mountainous terrain. The mountains raise some 100m above the plain and are capped by massive white quartzite. The meta-sedimentary rocks are of mid-Proterozoic age and correlate to the Bushmanland Sequence.

These metamorphosed sedimentary rocks consist of white to blue quartzite, biotite - sillimanite schist and poorly developed iron formations. These rocks correlate to the metasedimentary sequence hosting the zinc – copper – lead – silver deposits at Aggeneys and Gamsberg. The inferred tectono-stratigraphic setting of the prospecting area is therefore considered favourable for hosting zinc-copper-lead-silver mineralization similar to that currently being exploited at the Aggeneys and Gamsberg Mines. As such no assessment of alternative properties were assessed.

#### 6.1.2 TYPE OF ACTIVITY

Due to the unavailability of extensive historical borehole datasets, invasive prospecting activities such as drilling as well as non-invasive activities will be conducted during prospecting. No bulk sampling work is to be carried out during this prospecting program.

#### 6.1.3 DESIGN OR LAYOUT

Specific areas within the application area will be identified for invasive prospecting activities (e.g. drilling) in order to minimize land destruction during prospecting. The extent of the invasive activities is estimated to be a  $3000 \text{ m}^2$  (0.3 ha), which is only a fraction of the application area illustrated in Figure 1.

It should be noted that specific areas have been identified as highly sensitive in terms of the surface environmental features. As such, the main alternative (only alternative assessed further in this document) for this project will be the avoidance (no-go areas) of the invasive prospecting activities within these areas. For remaining areas, mitigation measures have been recommended as per the sections below and these should be adhered to. Please refer to Section 10.2 below for a detailed composite map showing the areas of high sensitivity

#### 6.1.4 TECHNOLOGY ALTERNATIVES

The technologies listed in the PWP have been selected as they are proven effective in the determination of resource viability within the proposed prospecting area. Some of the techniques employed in the non-invasive prospecting will include a literature survey, field reconnaissance/mapping, and geophysical survey of the



geology, outcrops. Invasive technology alternatives have also been considered. It is hereby noted that the different phases and timeframes of the prospecting herein envisaged are, by their nature, dependent on the results obtained during the preceding phases of such prospecting. The proposals set out in the PWP are therefore made on the basis that results obtained during the preceding phases may necessitate reasonable changes and adaptations to such proposals, which will be reported as prescribed.

#### 6.1.5 OPERATIONAL ASPECTS

Operational aspects that have been considered for the effective implementation of the PWP include financial arrangements, appropriate equipment available, and technical skills available. Financing of the proposed work plan will be sourced from the Black Mountain Mine Prospecting budget, the current budget for financial year 2019 / 20120 is R177,000,000 of which some R30,000,000 is earmarked for greenfields prospecting. The investment strategy is to maintain this level of funding over the next five year period as Black Mountain Mine plan to undertake a large regional prospecting programme in the Northern Cape to discover new deposits and increase their resource base with the long term aim of increasing the current life of mine or developing any new discoveries as stand-alone operations. Details of the equipment available are included in Table 7 below. Black Mountain Mining has ensured that technical personnel are available to execute the prospecting work program.

Table 7: Appropriate equipment available

ъ	ല		200
К	280	1112	R = 7.4

1 x Toyota Land Cruiser, other 4x4 vehicles as required

Exploration office at Black Mountain Mine (Aggeneys) & in Johannesburg

Core cutter and sample processing and storage facilities

Full accommodation and support services at Black Mountain Mine

3 x GPS units, 2 x Geological compasses, 2 x Satellite phones, Handheld radios, 1 x Camera, 1 x Niton hand held XRF analyser

6 x Laptops with ArcMap 10.2, Geosoft, Micromine V12 and Datamine Studio 3. A0-scanner, plotter and printer. Data storage server in Johannesburg

Hand tools for excavating trenches, pits and for sampling

Soil sampling equipment including sieves of various mesh sizes

Geophysical equipment for carrying out ground electro-magnetic, magnetic and gravity surveys. Magnetic and gravity equipment is available on contract as required

Air drills for RAB drilling and Reverse circulation drilling are available on contract as budgeted for

Diamond drill rigs, water and fuel bowsers and other support equipment needed for core drilling are available on contract as budgeted for.

1 X generator per camp

Caravans to host personnel in the field and serve as a mobile office.

#### 6.1.6 OPTION OF NOT IMPLEMENTING

If the prospecting right is not granted, the potential to identify viable mineral resources could be lost. Historical prospecting and mining activities have taken place in the vicinity of the proposed prospecting right area and as such the proposed prospecting activities represent a continuation of surrounding land uses. Additionally, it allows for marginal land impacted on by historical prospecting and mining activities to be re-introduced into the economy.

#### 6.2 DETAILS OF THE PUBLIC PARTICIPATION PROCESS TO BE FOLLOWED

#### 6.2.1 PUBLIC PARTICIPATION METHODOLOGY

The Public Participation Process (PPP) is a requirement of several pieces of South African Legislation and aims to ensure that all relevant I&AP's are consulted, involved and their opinions are taken into account and a record included in the reports submitted to Authorities. The process ensures that all stakeholders are provided this opportunity as part of a transparent process which allows for a robust and comprehensive environmental study.

The legal landowners and other pre-identified key I&AP's were sent an initial notification letter on during August 2019, disseminated via email and registered mail. I&AP's were provided an initial registration period to register for the proposed project. Subsequent notifications will be sent as I&APs were identified. All pre-identified and



registered I&APs will be notified of the availability of the BAR for review and comment. All comments received during this period will be included in this BAR submitted to the Commenting Authority. A full description of the Public Participation Process will be included in the Comments and Responses Report which is attached as an Appendix to this report (Appendix B).

#### 6.2.2 IDENTIFICATION OF I&AP'S

An initial I&AP list was compiled using WinDeed searches to determine the contact details of the registered landowners of the project affected land parcels; and by consultations with the local farmers union and the local municipalities, as well as the distribution of notification documentation in person on site. The I&AP database was compiled containing the following categories of stakeholders:

- Host Communities;
- Landowners;
- Traditional Authority;
- Land Claimants;
- Lawful Land Occupier;
- Department of Land Affairs;
- Any other person (including adjacent and non-adjacent properties) whose socio-economic conditions
  may be directly affected by the proposed prospecting operation;
- Local Municipality;
- The relevant Government Departments, agencies and institutions responsible for various aspects of the environment and for infrastructure which may be affected by the proposed project.
- Agricultural Sector;
- Organised Business;
- Other organisations, clubs, communities, and unions; and
- Various NGO's.

## 6.2.3 LIST OF AUTHORITIES IDENTIFIED AND NOTIFIED

The following authorities have been identified and notified of the proposed Jaagers Plaat Prospecting Right Application:

- Khai Ma Local Municipality;
- Hantam Local Municipality;
- Namakwa District Municipality;
- Department of Mineral Resources;
- Northern Cape Department of Environment and Nature Conservation (DENC): Springbok;
- Department of Water and Sanitation (DWS);
- Northern Cape Department of Agriculture;
- Northern Cape Department of Rural Development and Land Reform;
- Northern Cape Department of Roads Transport and Public Works;
- South African Heritage Resources Agency (SAHRA).

#### 6.2.4 LIST OF KEY STAKEHOLDERS IDENTIFIED AND NOTIFIED

The following key stakeholders have been identified and notified of the proposed Jaagers Plaat Prospecting Right Application:



- Aggeneys Community Forum;
- Agri Namakwa;
- Boesmanland Farmers Union;
- Pofadder Landbou Vereniging;
- Riemvasmaak Community Conservancy;
- Augrabies Falls National Park;
- Wildlife and Environment Society of South Africa (WESSA) (Northern Cape Regional Office);
- Endangered Wildlife Trust;
- Botanical Society;
- Namakwaland Action Group/NAGO;
- Conservation South Africa (CSA);
- Environmental Monitoring Group;
- Khai Ma Tourism;
- Khai Ma Business Forum;
- South African Heritage Resources Agency;
- SANBI;
- Succulent Karoo Ecosystem Programme (SKEP)
- Square Kilometre Array (SKA);
- Eskom;
- South African Tourism;
- South African National Roads Agency Limited (SANRAL).

## 6.2.5 LIST OF SURROUNDING SURFACE RIGHTS HOLDERS/LAND OWNERS IDENTIFIED

The following surrounding surface rights holders/landowners of the area under application have been identified of the proposed Jaagers Plaat Prospecting Right application:

- Mr. Horn Christiaan Jacobus
- Conradie Van Heerden Familietrust
- Mr. Nel Petrus Abel Elias
- Mrs. Nel Hendrina Maria
- Mr. Nel Phillippus Lodewickus
- Mr. Van Zyl Hendrik Johannes Jacobus
- Mr. Van Zyl Johanna Maria Elizabeth
- Mr. Van Zyl Hendrik Johannes Jacobus
- Mr. Nel Willem Petrus
- Mr. Louw Everhardus Johannes
- Mr. Nel Phillippus Lodewickus
- Mr. Visser Mattheus Willemse
- Mr. Nel Johannes Louw



- Mr. Kearney Hendrik Albertus
- Mr. Nel Isak Hendrik Johannes
- National Government of The Republic of South Africa
- Mr. Van Zyl Gideon Andries
- Ezels Trust
- Mr. Von Wielligh Hendrik Efraim
- Mr. Nel Jacobus Hendrik Louw
- Mr. Nel Susanna Maryna
- Mr. Nel Nicolaas Daniel Lombard
- Mr. Louw Willem Steenkamp
- Mr. Nel Nicolaas Daniel Lombard
- Louw Willem Steenkamp
- Mr. Lombard Gert Johannes
- Mr. Louw Hermanus Albertus
- Mr. Louw Willem Steenkamp
- Mr. Nel Susanna Maryna
- Mr. Kearney Christina Alida Adriana
- Dwaggas Trust
- Mr. Nel Gerrit Jacobus
- Nel Jacoba Johanna
- Mr. Nel Antonie Louis

The I&AP database is included in Section 29.2

#### 6.2.6 NOTIFICATION OF I&AP'S

All I&AP's were notified of the proposed Prospecting Right Application via the following methods:

- 1) Registered letters, emails and faxes;
- 2) Background Information Document;
- 3) Questionnaires;
- 4) Placement of ten (English and Afrikaans double-sided) A2 Correx Site Notices in various locations on the site;
- 5) Placement of a newspaper advert in the Gemsbok Newspaper on 25 July 2019.

Please also refer to Appendix B for proof of notification sent to I&APs and for proof of correspondence with I&APs.

### Description of the Information Provided to the Community, Landowners and I&AP's

Notification documents sent to all pre-identified I&AP's included the following information:



- The site plan;
- List of activities to be authorised;
- Scale and extent of activities to be authorised;
- Typical impacts of activities to be authorised;
- The duration of the activity;
- Sufficient detail of the intended operation to enable them to assess what impact the activities will have on them or on the use of their land);
- The purpose of the proposed project;
- The prospecting methods to be used;
- Details of the affected properties (including parent farm and portion);
- Details of the MPRDA and NEMA Regulations that must be adhered to;
- The minerals being prospected for;
- The information contained in the BAR and EMPR;
- Date by which comment, concerns and objections must be forwarded through to EIMS; and
- Contact details of the Environmental Assessment Practitioner (EAP).

In addition, a questionnaire was included in the registered letters, emails and facsimiles sent and requested the following information from I&AP's:

- To provide information on how they consider that the proposed activities will impact on them or their socio-economic conditions;
- To provide written responses stating their suggestions to mitigate the anticipated impacts of each activity;
- To provide information on current land uses and their location within the area under consideration;
- To provide information on the location of environmental features on site, to make written proposals as
  to how and to what standard the impacts on site can be remedied.
- To mitigate the potential impacts on their socio-economic conditions to make proposals as to how the potential impacts on their infrastructure can be managed, avoided or remedied;
- Details of the landowner and information on lawful occupiers;
- Details of any communities existing within the area;
- Details of any Tribal Authorities within the area;
- Details of any other I&AP's that need to be notified;



- Details on any land developments proposed;
- Details of any perceived impacts to the environment that should be considered in the BAR; and
- Any specific comments, concerns or objections to the proposed prospecting operation.

I&AP's will be provided an opportunity to register as I&AP's for the proposed project from 25 July 2019. All registered I&AP's will be notified of the availability of the BAR which will be available for 30 days from 2 February 2020 to 2 March 2020, for review and comment. Comments obtained during the BAR process and the responses of the EAP will be included in the Final BAR as per the summary table below (Table 8).

## 6.3 SUMMARY OF ISSUES RAISED BY I&AP'S

Any comments received during the PPP will be included in this report and summarised in Table 8 below for submission to the DMR.



Table 8: Summary of issue raised by I&APs

Interested and Affected Parties	Contacted	Date comments received	Issues Raised	EAPs response to issue as mandated by the applicant	Report Reference
Affected Parties					
Landowners					
Albertus Johannes Nel	Albertus Johannes Nel	2019/07/30	Mr Nel mentioned that a prospecting right had already been registered for Dikpens 182 portion 2. It was confirmed that there are farm workers and mine employees working on the property. He mentioned that the impact on roads should be assessed, and that a study should be conducted.	Mr Nel's comments have been noted. It is understood that Department of Mineral Resources have considered the application area and currently active rights issued within this area and have approved the application for the prospecting of the mineral rights applied for. The impact of the project on roads, and other infrastructure have been identified in the Basic Assessment Report and mitigation measures included.	N/A
Albertus Johannes Nel	Albertus Johannes Nel	2019/07/30	Mr Nel confirmed that he was the landowner of the farm Dwaggas West 186. He confirmed that farm employees and landowners occupied the property. It was suggested that a study be done to provide a description of the receiving environment. He also	EIMS thanked Mr Nel for his participation in this process. It was confirmed that studies had been completed and would be made available for public review and comment. It was confirmed that should the prospecting be approved, that written agreements would have to be entered into with the	N/A



Interested and Affected Parties	Contacted	Date comments	Issues Raised	EAPs response to issue as mandated by the	Report
		received		applicant	Reference
			mentioned that is ancestors were	landowners and access confirmed prior to	
			born and buried on the property. It	conducting prospecting on their property.	
			was further mentioned that little	The presence of graves on his property was	
			maintenance of infrastructure was	acknowledged and it was mentioned that	
			done in the area. It was further	mitigation measures had been proposed in	
			mentioned that monetary	the EMPr. It was also acknowledged that	
			compensation be considered as a	only prospecting would be undertaken,	
			mitigation measure. He raised the	firstly via non-invasive methods. Should	
			concern that grazing will be destroyed	potentially viable deposits be identified,	
			and that this will devalue the land.	then further invasive work would be	
				undertaken, through boreholes. It was	
				further explained that if drilling was	
				proposed on his property, that the drilling	
				area would be small and that measures for	
				rehabilitation have also been included in	
				the EMPr. It was explained that a	
				landowner would have to prove to the	
				Department of Mineral Resources that	
				compensation would be justifiable as a	
				result of a loss being suffered by the	
				landowner.	



Interested and Affected Parties	Contacted	Date comments received	Issues Raised	EAPs response to issue as mandated by the applicant	Report Reference
Albertus Johannes Nel	Albertus Johannes	2020/02/06	Mr Nel noted that there was no acknowledgement of the fact that	The existence of the prospecting right for salt was acknowledged. It was further	
	Nel		Dikpens Sout (Pty) Ltd already had a	stated that Black Mountain Mining's	
			prospecting right for the prospecting	application did not include prospecting for	
			of salt on this property (Portion 2 of	salt, and as a result, would not infringe on	
			the farm Dikpens 182). He was of the	Mr Nel's right to prospect for salt on his	
			opinion that the proposed Black	property. It was confirmed that his	
			Mountain Mining activities would	comments in this regard would be provided	
			affect their activities, that it would	to the Department of Mineral Resources for	
			cause disruption and have a negative	decision making. It was reiterated that only	
			financial impact on their activities. He	prospecting would be undertaken, firstly via	
			suggested that the boundary of the	non-invasive methods. It was confirmed	
			application area be amended to	that the EMPr for proposed that formal	
			exclude his property. It was further	written agreements would have to be	
			mentioned that they did not want to	entered into with landowners prior to	
			incur legal fees unnecessarily in order	gaining access to their properties, which	
			to protect their interest.	would include special conditions by the	
				landowner, and that this agreement would	
				be a legally binding document. It was	
				further stated that the EMPr would also	
				propose that all landowners would need to	
				be notified in writing prior to activities	
				being undertaken and that a date and time	



Interested and Affected Parties	Contacted	Date comments received	Issues Raised	EAPs response to issue as mandated by the applicant	Report Reference
				be agreed between the applicant and the	
				landowner, and that no damage to property	
				would be allowable.	
Nicolaas Daniel Nel	Nicolaas	2019/07/30	Mr Nel confirmed that he was the	EIMS thanked Mr Nel for his participation in	N/A
	Daniel Nel		landowner of the farm Dikpens 182.	this process. In terms of loss of grazing, it	
			He confirmed that farm employees	was also acknowledged that only	
			and landowners occupied the	prospecting would be undertaken, firstly via	
			property. He raised the concern	non-invasive methods. Should potentially	
			regarding the destruction of grazing,	viable deposits be identified, then further	
			dust and pollution and higher criminal	invasive work would be undertaken,	
			activities. He suggested that his farm	through boreholes. It was further explained	
			be purchased from him at his price,	that if drilling was proposed on his	
			which would enable BMM to do what	property, that the drilling area would be	
			they wanted.	small and that measures for rehabilitation	
				have also been included in the EMPr. Dust	
				and pollution control measures have been	
				included in the EMPr. In terms of an	
				increase in crime it was explained that the	
				people that would have access to the site	
				would be limited to the Applicant, the	
				approved contractors, and geologists.	
				Additionally, it was confirmed that should	
				the prospecting be approved, that written	



Interested and Affected Parties	Contacted	Date comments received	Issues Raised	EAPs response to issue as mandated by the applicant	Report Reference
				agreements would have to be entered into with the landowners and access confirmed prior to conducting prospecting on their property.	
Phillippus Lodewickus Nel	Phillippus Lodewickus Nel	2019/08/26	Mr Nel confirmed that the area is mostly used for sheep grazing, with a number of fenced paddocks.  Neighbouring fences are electrified.  The property also has wind pumps, boreholes, cement dams and kraals, as well as housing and storage units on certain portions of the property. The vegetation is mostly grasses and shrubs. The topography is flat with a few hills in the parts. A number of endemic birds and other animals occur on the property. It was mentioned that he had signed a contract with African Clean Energy Developments (ACED) for a wind farm.  Mr Nel raised the following impacts: - Ground and vegetation destruction associated with transportation and	EIMS would like to thank you for your detailed description of the land uses and receiving environment on your properties. This has been accommodated in our Basic Assessment Report. We take note of your contract with ACED and have engaged with them in this regard. With regards to your impacts raised, the following mitigation measures have been proposed (amongst others) on our Basic Assessment Report (BAR) and Environmental Management Programme (EMPR): • Ground and vegetation destruction associated with transportation and heavy vehicles. o Where possible, drill sites should be located along existing access roads to reduce the requirement for additional access roads; o Any new temporary access routes to a drill site should result in minimal disturbance to	N/A



Interested and Affected Parties	Contacted	Date comments received	Issues Raised	EAPs response to issue as mandated by the applicant	Report Reference
			heavy vehicles Burglary of sheep by	existing vegetation; o Prior to accessing any	
			the contractors Destruction of	portion of land, the Applicant must enter	
			infrastructure No construction	into formal written agreements with the	
			camps where contractors or workers	affected landowner. This formal agreement	
			will be living on site will be allowed	should additionally stipulate landowners	
			No use of boreholes will be allowed -	special conditions which would form a	
			should they have a permit, for how	legally binding agreement; o On-site	
			much and what happens if they	vehicles must be limited to approved access	
			deplete the source of water? - They	routes and areas on the site so as to	
			are only allowed to utilise existing	minimize excessive environmental	
			roads and they would have to have a	disturbance to the soil and vegetation on	
			formal agreement for the damage	site, and to minimize disruption of traffic	
			caused to roads. He further enquired:	(where relevant); o All construction and	
			- With regards to the listing notice 1	vehicles using public roads must be in a	
			Activity 27: Is the maximum clearance	roadworthy condition and their loads	
			or 20 hectares in total or per	secured. They must adhere to the speed	
			prospecting area – and then if so how	limits and all local, provincial and national	
			many ground clearance in total is	regulations with regards to road safety and	
			legally allowed. Please confirm and be	transport; o Damage caused to public roads	
			specific the typical impacts listed are	as a result of the construction activities	
			not in accordance with the listing	must be repaired in consultation with the	
			activities – specifically surface and	relevant municipal authorities; o Temporary	
			ground water contamination and	access routes/roads must be suitably	
			general and hazardous waste	rehabilitated; and o Sites must be	



Interested and Affected Parties	Contacted	Date comments received	Issues Raised	EAPs response to issue as mandated by the applicant	Report Reference
			generation Please be specific with	monitored by the ECO (including relevant	
			the hazardous waste generation and	specialist's inputs if, necessary) for	
			supply the company's permit as well	adequate rehabilitation until the desired	
			as plan/ procedure for the managing	rehabilitation objectives have been	
			and disposing of this waste Please	achieved. • Burglary of sheep by the	
			be specific with the contamination of	contractors. o Workers must be easily	
			water sources – what type of	identifiable by clothing and ID badges.	
			contamination, what is the potential	Workers should carry with them, at all	
			contamination sources and then as	times a letter from the applicant stating	
			well as the company's plan to prevent	their employment, title, role and manager	
			any contamination as well as the	contact details. o Workforce should be kept	
			actions they will take if contamination	within defined boundaries and to agreed	
			are to occur.	access routes. o Stakeholder engagement	
				will continue throughout the prospecting	
				activities to ensure the community and	
				landowners are kept informed and allowed	
				to raise issues. • Destruction of	
				infrastructure. o Consideration must be	
				taken by the applicant and/or contractors	
				when on site not to interfere with the	
				existing land uses and practices. o Under no	
				circumstances may the contractor damage	
				any farm gates, fences, etc.; • No	
				construction camps where contractors or	



Interested and Affected Parties	Contacted	Date comments	Issues Raised	EAPs response to issue as mandated by the	Report
		received		applicant	Reference
				workers will be living on site will be	
				allowed. o No on-site accommodation will	
				be allowed. • No use of boreholes will be	
				allowed - should they have a permit, for	
				how much and what happens if they	
				deplete the source of water? • From the	
				geohydrological study conducted, it is	
				understood that, although the majority of	
				the area is classed as a minor aquifer	
				system with potentially poor water quality	
				and low expected yields, there are existing	
				groundwater users for which boreholes	
				could be the only water source. It is	
				therefore critical that existing groundwater	
				users be taken into account and that their	
				boreholes are not negatively affected in any	
				way. Potential impacts that have been	
				identified with regard to geohydrology are	
				degradation of aquifers, impacts on existing	
				groundwater users and impacts on surface	
				water features. Proposed mitigation	
				measures include undertaking a detailed	
				hydrocensus to include surface water	
				features. Once the exact drilling positions	



Interested and Affected Parties	Contacted	Date comments	Issues Raised	EAPs response to issue as mandated by the	Report
		received		applicant	Reference
				are known and the hydrocensus completed,	
				the geohydrological report must be	
				updated and must include an assessment of	
				potential aquifers that could be penetrated	
				by the drilling and whether mixing the	
				water of these aquifers can lead to	
				degradation of any of the aquifers	
				penetrated. • Limited water will be	
				consumed by the surface dust suppression	
				activities (water mist added for dust	
				suppression when required), approximately	
				<500litres per day. If diamond drilling is to	
				take place then it is estimated that up to 40	
				000 litres per day could be required per	
				day. • Due to the fact that invasive	
				prospecting will only be done at a later	
				stage (after year 2), the initial phases will	
				not require a water use licence and thus	
				the water use licence will only be applied	
				for once the non-invasive prospecting areas	
				have been finalised. • They are only	
				allowed to utilise existing roads and they	
				would have to have a formal agreement for	
				the damage caused to roads. o Application	
				the damage caused to roads. O Application	



Interested and Affected Parties	Contacted	Date comments	Issues Raised	EAPs response to issue as mandated by the	Report
		received		applicant	Reference
				has been made for the creation of	
				temporary access roads; Temporary access	
				routes/roads must be suitably rehabilitated	
				in line with the requirements of the EMPr. o	
				Prior to accessing any portion of land, the	
				Applicant must enter into formal written	
				agreements with the affected landowner.	
				This formal agreement should additionally	
				stipulate landowners special conditions	
				which would form a legally binding	
				agreement; o On-site vehicles must be	
				limited to approved access routes and areas	
				on the site so as to minimize excessive	
				environmental disturbance to the soil and	
				vegetation on site, and to minimize	
				disruption of traffic (where relevant); o	
				Damage caused to public roads as a result	
				of the construction activities must be	
				repaired in consultation with the relevant	
				municipal authorities; In response to your	
				further queries please note the following: •	
				With regards to the listing notice 1 Activity	
				27: Is the maximum clearance or 20	
				hectares in total or per prospecting area –	
				nectares in total of per prospecting area –	



Interested and Affected Parties	Contacted	Date comments received	Issues Raised	EAPs response to issue as mandated by the applicant	Report Reference
				and then if so how many ground clearance	
				in total is legally allowed. Please confirm	
				and be specific. o It has since been	
				determined that Activity 27 will no longer	
				be applicable to this application, as the	
				applicable areas to be cleared will fall	
				below the thresholds. The Target	
				Exploration Boreholes are proposed to	
				include 10 drill sites throughout the entire	
				application area, each site covering a total	
				area of 300 m2 for a total area of 3000 m2	
				or 0.3 ha. • the typical impacts listed are	
				not in accordance with the listing activities	
				– specifically surface and ground water	
				contamination and general and hazardous	
				waste generation. • Please be specific with	
				the hazardous waste generation and supply	
				the company's permit as well as plan/	
				procedure for the managing and disposing	
				of this waste. o Hazardous waste refers to	
				the waste from general drilling operations	
				and will be very limited in volume (i.e. to fit	
				a sealed wheelie bin in a designated waste	
				storage area). As such, the waste related	



Interested and Affected Parties	Contacted	Date comments	Issues Raised	EAPs response to issue as mandated by the	Report
		received		applicant	Reference
				activities are not applicable to this project	
				activities are not applicable to this project.	
				Detailed waste management measures	
				have been specified in the EMPR: including:	
				Waste generated on site must be recycled	
				as far as possible. Recyclable waste must	
				not be stored on site for excessive periods	
				to reduce risk of environmental	
				contamination; A Waste Management	
				System must be implemented, and provide	
				for adequate waste storage (in the form of	
				enclosed containers) waste separation for	
				recycling, and frequent removal of non-	
				recyclable waste for permanent disposal at	
				an appropriately licensed waste disposal	
				facility. No waste material is to be disposed	
				of on site. • Please be specific with the	
				contamination of water sources – what	
				type of contamination, what is the potential	
				contamination sources and then as well as	
				the company's plan to prevent any	
				contamination as well as the actions they	
				will take if contamination are to occur. o It	
				is anticipated that the project will not lead	
				to the large scale contamination of surface	



Interested and Affected Parties	Contacted	Date comments	Issues Raised	EAPs response to issue as mandated by the	Report
		received		applicant	Reference
				water sources. The contamination of water	
				sources here relates to the potential spills	
				or drips from the movement of vehicles and	
				equipment on site, which will be dealt with	
				in line with the requirements of the EMPR.	
				o Potential impacts that have been	
				identified with regard to geohydrology are	
				degradation of aquifers, impacts on existing	
				groundwater users and impacts on surface	
				water features. Proposed mitigation	
				measures include undertaking a detailed	
				hydrocensus to include surface water	
				features. Once the exact drilling positions	
				are known and the hydrocensus completed,	
				the geohydrological report must be	
				updated and must include an assessment of	
				potential aquifers that could be penetrated	
				by the drilling and whether mixing the	
				water of these aquifers can lead to	
				degradation of any of the aquifers	
				penetrated. EIMS would like to thank you	
				for your involvement in our process. Should	



Interested and Affected Parties	Contacted	Date comments received	Issues Raised	EAPs response to issue as mandated by the applicant	Report Reference
				you have any further queries or concerns, please do not hesitate to contact EIMS.	
Mr Wynand Strauss	Mr Wynand Strauss	2019/09/10	Mr Strauss enquired regarding the proposed project and what it will entail - especially relating to the potential mining aspects and the associated impacts that these will have on their property. He provided updated details for their property, Bitter Puts 187 Portion 0, which is a property immediately adjacent to the application area. He requested a map showing the farm names, which was to be sent to bekkie.houtman@gmail.com.	Mr Strauss was confirmed to be a registered as an adjacent landowner and that his property did not fall within the application area. It was further confirmed that this project only related to a prospecting right application, and that it did not include application for mining activities. He was provided with a copy of the background information document, which included map and list of farm names. He was also provided with a copy of the questionnaire for the provision of further comments.	N/A
Lawful occupier/s of the land					
N/A					
Landowners or lawful occupiers on adjacent p	roperties				
N/A					



Interested and Affected Parties	Contacted	Date comments received	Issues Raised	EAPs response to issue as mandated by the applicant	Report Reference
Municipality					
N/A					
Municipal councillor					
N/A					
Organs of state (Responsible for infrastructure	that may affec	cted Roads Department	t, Eskom, Telkom, DWA etc		
SAHRA	Ms Natasha	2019/08/08	Please note that all development	Comments noted. EIMS registered a case	N/A
	Higgitt		applications are processed via our	on the SAHRIS portal and will upload the	
			online portal, the South African	required documents for comment.	
			Heritage Resources Information		
			System (SAHRIS) found at the		
			following link:		
			http://sahra.org.za/sahris/. We do not		
			accept emailed, posted, hardcopy,		
			faxed, website links or DropBox links		
			as official submissions. Please create		
			an application on SAHRIS and upload		
			all documents pertaining to the		
			Environmental Authorisation		



Interested and Affected Parties	Contacted	Date comments received	Issues Raised	EAPs response to issue as mandated by the applicant	Report Reference
			Application Process. As per section		
			38(8) of the National Heritage		
			Resources Act, Act 25 of 1999 (NHRA),		
			an assessment of heritage resources		
			must form part of the process and the		
			assessment must comply with section		
			38(3) of the NHRA. Once all		
			documents including all appendices		
			are uploaded to the case application,		
			please ensure that the status of the		
			case is changed from DRAFT to		
			SUBMITTED. Please ensure that all		
			documents produced as part of the EA		
			process are submitted as part of the		
			application, and are submitted to		
			SAHRA at the beginning of the Public		
			Review periods. Once all these		
			documents have been uploaded, I will		
			be able to issue an informed comment		
			as per section 38(4) and 38(8) of the		
			NHRA.		
SARAO	Selaelo Matlhane	2019/09/12	The study area falls within the Karoo Central Astronomy Advantage Area	The comments were noted. Black Mountain Mining prepared a letter to the SARAO,	N/A



Interested and Affected Parties	Contacted	Date comments received	Issues Raised	EAPs response to issue as mandated by the applicant	Report Reference
			and as such protection of the SKA	which provided the details of the	
			radio telescope and compliance with	equipment and clarified that the equipment	
			the provisions of the AGA Act and	is not anticipated to cause interference	
			associated Regulations must be	with the SKA. Additional clarification was	
			ensured. The impacts associated with	sought regarding the use of satellite	
			radio frequency interference and	phones.	
			electromagnetic emissions on the SKA		
			radio telescope must form part of the		
			environmental impact assessment.		
			The SKA radio telescope will highly		
			sensitive to radio waves and as such		
			mitigation measures will be required		
			on activities within the compliance		
			area, that are likely to cause any radio		
			interference to the SKA. Should EMI		
			and RFI detailed specialist studies be		
			required, these studies must be		
			completed, and included in the draft		
			EIAr with comments being obtained		
			on these studies from the SARAO		
Commission on Restitution of Land Rights:	Pabalelo	2019/07/23	EIMS enquired with the Regional Land	The Regional Land Claims Commissioner	
Northern Cape and Free State Regional	Mokale		Claims Commissioner of the Nothern	Confirmed that no land claims were on	
Office			Cape if any land claims had been		



Interested and Affected Parties	Contacted	Date comments received	Issues Raised	EAPs response to issue as mandated by the applicant	Report Reference
			lodged for the properties within the application area.	record for the properties within the application area.	
Communities					
N/A					
Dept. Land Affairs					
N/A					
Traditional Authorities					
N/A					
Department of Environmental Affairs					
N/A					
Other Competent Authorities affected					
N/A					
Other Affected Parties					
N/A					



Interested and Affected Parties	Contacted	Date comments received	Issues Raised	EAPs response to issue as mandated by the applicant	Report Reference
Interested Parties					
Workinfo	Mr Gary Watkins	2019/09/03	Please register the writer as an interested and affected party and forward a copy of the draft BAR and EMPr for review.	This email serves to confirm that you have been registered as an interested and affected party for this project. A copy of the Draft BAR and EMPR will be made available in due course.	
African Clean Energy Developments	Ms Mary Webbstock	2020/02/03	EIMS contacted the African Clean Energy Developments (ACED) and requested confirmation of the location of their renewable energy developments within the Prospecting Rights Application areas. The ACED responded as follows: Thank you for your email and phone call last week. Please will you kindly register us (African Clean Energy Developments (Pty) Limited) as an I&AP for all of the Black Mountain Prospecting/ Mining right applications? We would like to bring to your attention that we have entered into Land Lease Option Agreements with a number of land	Thanks for the response to our email. We will register you as an I&AP for our current applications with Black Mountain Mining. We will present the requests as part of the Basic Assessment Report and issues trail together for consideration by the Department. EIMS will be making the draft Basic Assessment Reports available for review in the coming weeks. Please note that the Gifkop Basic Assessment is currently out for public review and is available on our website (www.eims.co.za). Please do not hesitate to contact EIMS with any further queries or concerns.	N/A



Interested and Affected Parties	Contacted	Date comments received	Issues Raised	EAPs response to issue as mandated by the applicant	Report Reference
			owners within your proposed		
			prospecting areas and we are in the		
			process of concluding Land Lease		
			Option Agreements with a number of		
			additional land owners, for the		
			purpose of developing wind and solar		
			photovoltaic energy facilities. We		
			request that our land-use rights and		
			development interests be taken into		
			consideration in your EIA process for		
			the various prospecting right		
			applications, and that we be engaged		
			with prior to (and during) the release		
			of the Draft BARs. We do not have and		
			do not intend to have any Land Lease		
			Option Agreements within the "Gifkop		
			– Area 1" prospecting area, however		
			we would like to be registered as an		
			I&AP for the Gifkop prospecting right		
			as we have interests in the broader		
			area and would like to be kept		
			informed of progress with the Gifkop		
			application. Please will you kindly		
			advise as to the expected timelines on		



Interested and Affected Parties	Contacted	Date comments received	Issues Raised	EAPs response to issue as mandated by the applicant	Report Reference
		Teceived	the remaining prospecting right applications (Jaagers Plaat, Wit Puts, Tierklip, Grootkolk, Vaalhoek) i.e. when will the Draft BARs associated with the prospecting right applications be available for comment? For your reference, African Clean Energy	аррисанс	Reference
			Developments is a South African renewable energy project developer, and we have been involved in developing, constructing and operating over 700MW of wind farms and 475MW of solar photovoltaic plants in South Africa. We are furthermore in the process of		
			developing our wind and solar PV farms in this Brandvlei area of the Northern Cape and we will provide our comments in respect of your prospecting right applications during the commenting period on the draft BARs.		



Interested and Affected Parties	Contacted	Date comments received	Issues Raised	EAPs response to issue as mandated by the applicant	Report Reference
Juwi Renewable Energies	Ms Karen Low	2020/02/03	Juwi requested to be registered as I&AP on all BMMs current applications with EIMS. It was also confirmed that Juwi renewable energies had the following two projects within the broader area: - The 140MW Namies Wind Farm which has an Environmental Authorisation. The project is located on Namies Suid (Remander of Farm 212) and Vogelstruis Hoek (Portion 1 of Farm 88). These properties were confirmed to be outside of the application areas The Nanibees WEF is a proposed project which would consist of three phases which are all located within the area identified by Black Mountain for Prospecting. The properties associated with the Nanibees WEF were provided. It was requested that these be excluded from the Prospecting Application.	EIMS noted the request to be registered for all the applications and confirmed that the requests regarding the Nanibees WEF would be presented as part of the Basic Assessment Report and issues trail together for consideration by the Department.	N/A

Please refer to the I&AP database in Appendix B for a full list of registered interested and affected parties as well as the consultation report.



## 6.4 THE ENVIRONMENTAL ATTRIBUTES ASSOCIATED WITH THE ALTERNATIVES

#### 6.4.1 SOCIO-ECONOMIC CONTEXT

The proposed Jaagers Plaat Prospecting Project will be situated several farm portions as identified in Table 4. The area is located approximately 100 to 130 kilometres South East of the town of Aggeneys and 175 kilometres East South East of the town of Springbok. The application area falls within the Khai-Ma Local Municipality as well as the Hantam Local Municipality (LM), within the Calvinia Magisterial District in the Northern Cape Province. The prospecting area falls within ward 4 of Khai-Ma LM and ward 3 of Hantam LM within Namakwa District Municipality (NDM).

Khai Ma Local Municipality includes various towns with the largest being the towns of Pofadder and Aggeneys Khai Ma Local Municipality has the smallest land cover of all the local municipalities within the NDM with an area of 8 331km². Pofadder is situated on the N14 Highway between Springbok and Kakamas is situated between Pofadder and Keimoes. Other towns within the Khai Ma Local Municipality include Goodhouse, Pella and Onseepkans. Pofadder is a sheep farming centre. Located on the Springbok-Pofadder road, Aggeneys is a copper, zinc and lead mining town Chidley et al, 2011)

According to Census 2011, the Khâi-Ma Municipality has a total population of 12 465 people, of which 75,1% are coloured, 17,6% are black African, and 6,0% are white. Other groups make up 0,4% of the population. The education levels in the NDM are low. Approximately half of the population over 20 years old within the District have some secondary education and a very small percentage obtained Grade 12 qualification. Of those aged 20 years and older, 46,3% have some secondary schooling, 17,5% have some primary schooling, 18,1% completed Grade 12/matric, 5 8% have some higher education, 8,4% completed some primary schooling and 3,9% of this municipality have no schooling.

The main economic activities within the Khai-Ma LM are agriculture and mining. Agricultural activities are dominated by livestock and poultry farming. Of the 5904 economically active people (employed and unemployed but looking for work), 22,1% are unemployed. 322 are classified as discouraged work-seekers. Of the youth (aged 15-34), 2511 are employed, 776 are unemployed, 192 are classified as discouraged work-seekers, and 1109 are not economically active.

There are 3 796 households in the municipality, with an average household size of 3,2 persons per household. Of the households in the municipality, 45,5% have access to piped (tap) water inside the dwelling/institution, and 46,5% have access to piped (tap) water inside the yard.

Hantam Local Municipality includes the towns of Calvinia, Loeriesfontein, Nieuwoudtville, Brandvlei, Middelpos and Swartkop. Calvinia serves as the main agricultural service centre with the associated transport infrastructure shaping the (original) spatial structure of the town. Overall, the Hantam municipal area is characterised by negative population growth and, thus, changing dynamics, i.e. the number of persons and the number of households has decreased since 1995. According to the 2019-2020 Hantam Municipality IDP, the total number of people in Hantam is 21 505. In the Hantam municipal area, 5 165 (38.2%) of the working age population was formally employed in 2017, compared to 5224 (or 39.3%) in 2016 and 5 614 (or 37.4%) in 2001.

The Census 2011 shows that a significant proportion (about 76%) of the population in the municipal area earns less than R76 401 per annum, i.e. less than R5 200 per month. There is a slight improvement in the number of persons with matric in the Hantam municipal area despite a very low population growth rate. The biggest success, however, is the reduction of persons with no schooling in the area coming down from 4 515 in 2001 to 3 068 in 2017.

## 6.4.2 TYPE OF ENVIRONMENT AFFECTED BY THE PROPOSED ACTIVITY

This section of the report has been compiled with input from various specialists that were appointed to undertake desktop assessments of the application area. The following specialist studies were undertaken:

Biodiversity Assessment- The Biodiversity Company;



- Geohydrological Assessment- SRK Consulting;
- Heritage and Palaeontological Impact Assessment- PGS Heritage

#### 6.4.2.1 Topography

The area is located approximately 100 kilometres South of the town of Pofadder, Northern Cape, South Africa. It covers 42 farms, over an area of 129 407 Ha (1274 km²). Topographically, the north-eastern parts of the Jaagers Plaat Area are the highest with altitudes in the order of 1000 m amsl. The area then drops towards the south and southeast to elevations around 900 m amsl. Minor, non-perennial drainages can also be seen in the middle central parts of the area. The area is also characterised by several salt pans, the largest of these occurring in the south-western area. (SRK, 2019). As can be seen in Figure 2 below, the average elevation is approximately 920 m and the average slope is 1.0%.

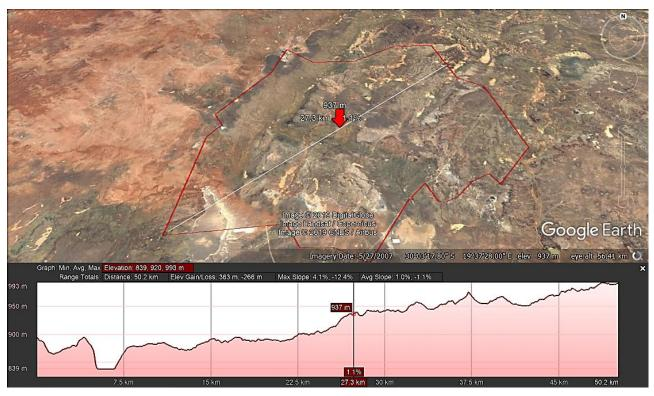


Figure 2: Elevation profile of the proposed sites.

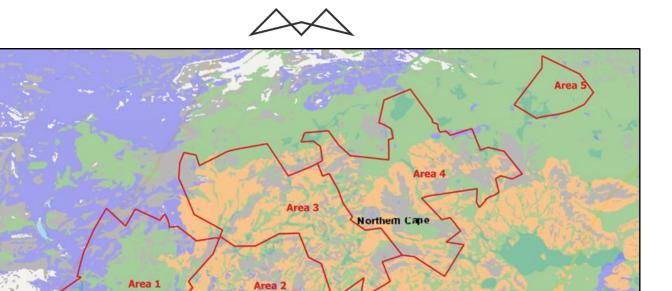


Figure 3: Extract of the 1: 250 000 SAHRIS Palaeosensitivity Map (Jaagers Plaat Application = Area 2)

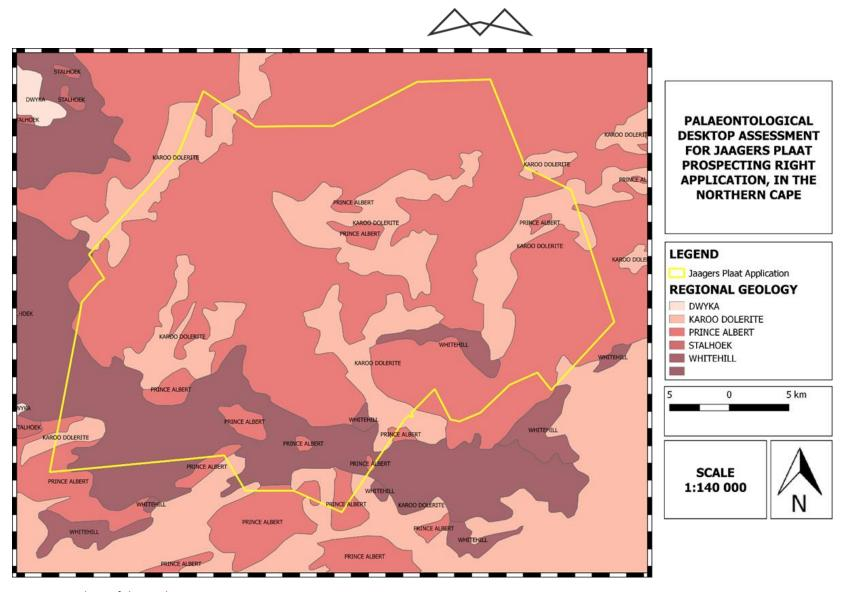


Figure 4: Geology of the application area.

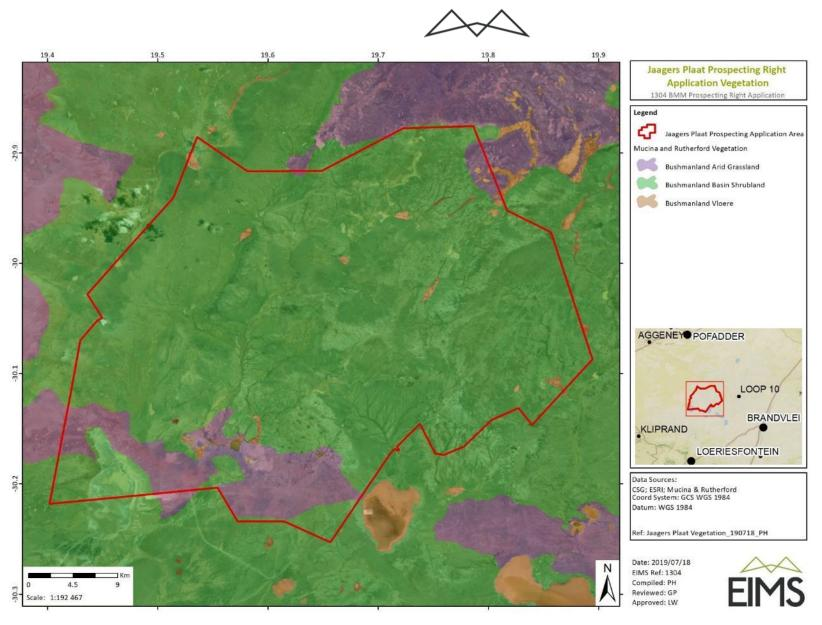


Figure 5: Vegetation types based on the Vegetation Map of South Africa, Lesotho & Swaziland (BGIS, 2018).



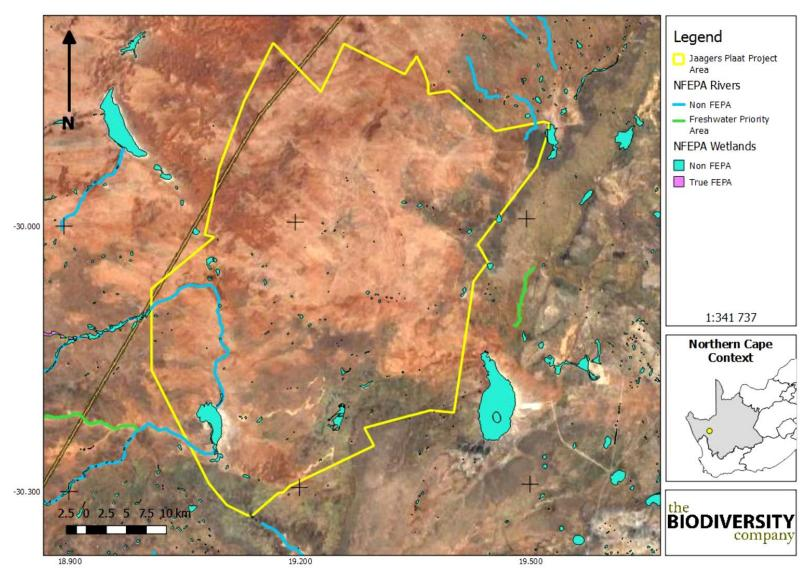


Figure 6: Watercourses identified within the application area




Figure 7: Surface water features in the application area

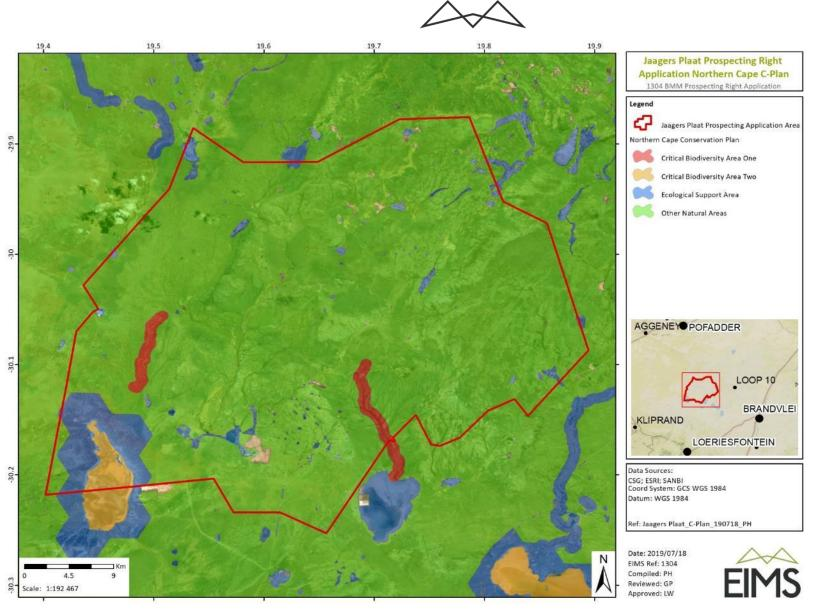


Figure 8: Northern Cape Conservation Plan

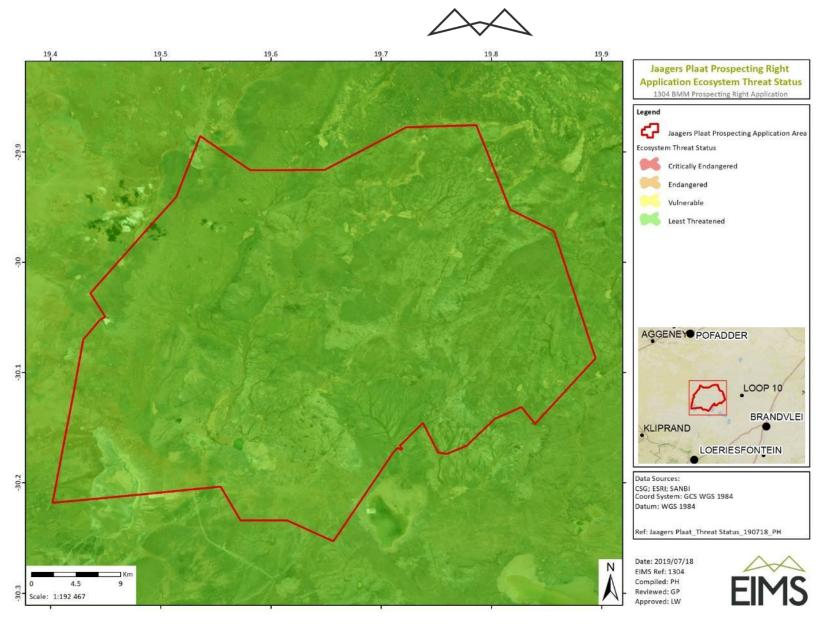


Figure 9:Ecosystem Threat Status

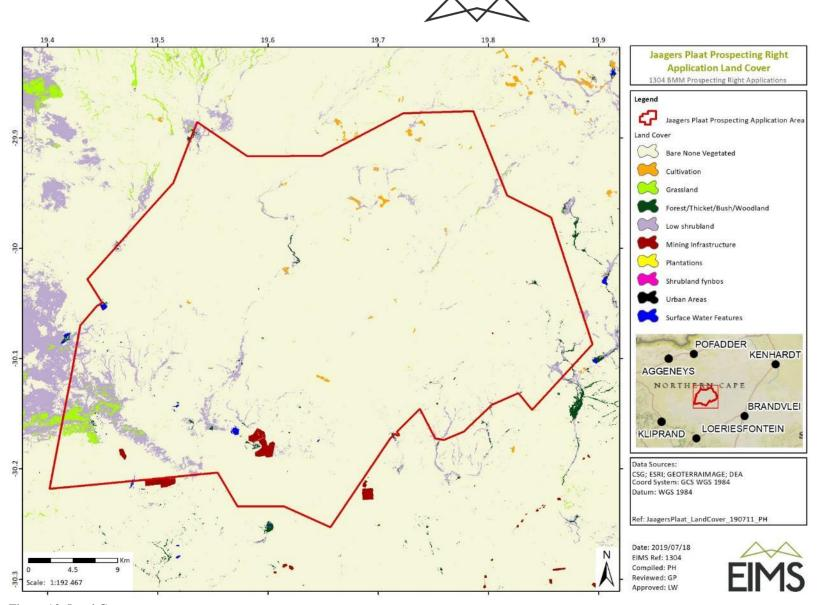


Figure 10: Land Cover

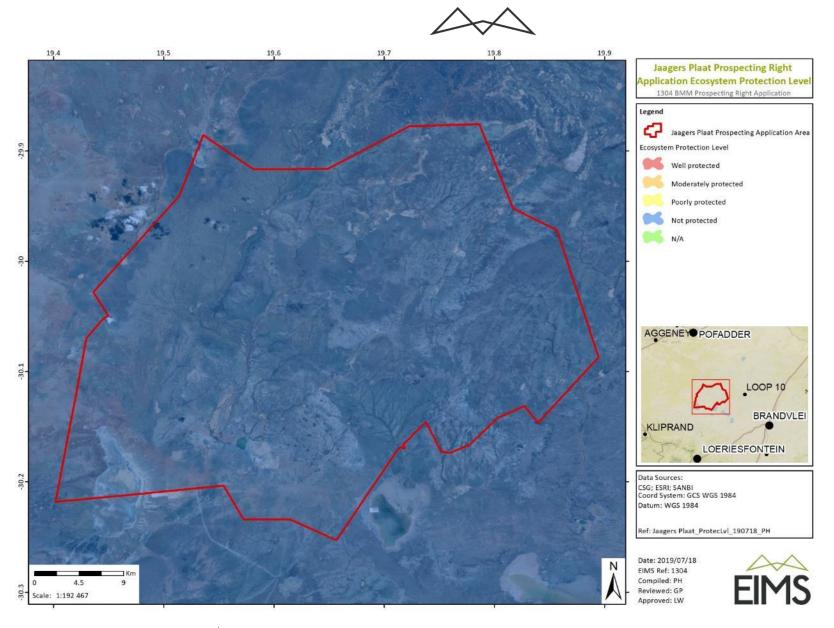


Figure 11: Ecosystem Protection Level



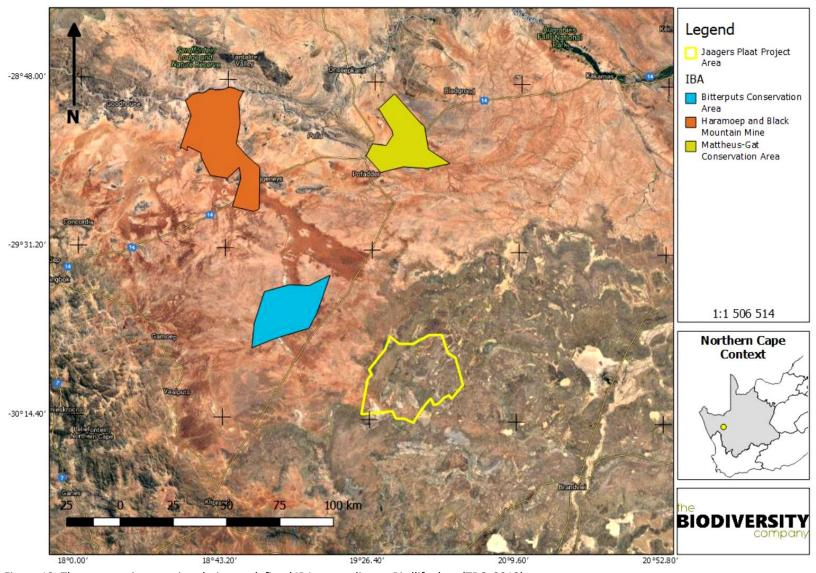


Figure 12: The prospecting area in relation to defined IBAs according to Birdlife data (TBC, 2019).



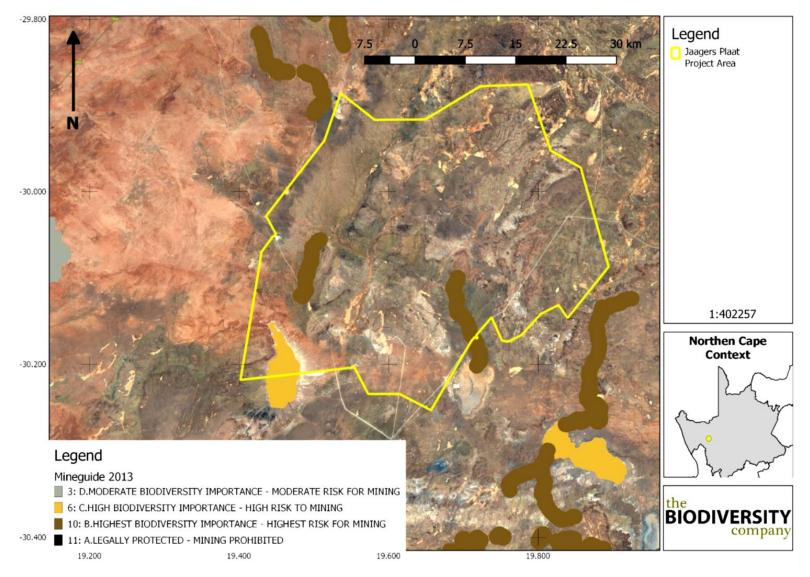


Figure 13: The prospecting area superimposed on the Mining and Biodiversity Guidelines spatial dataset (2013)



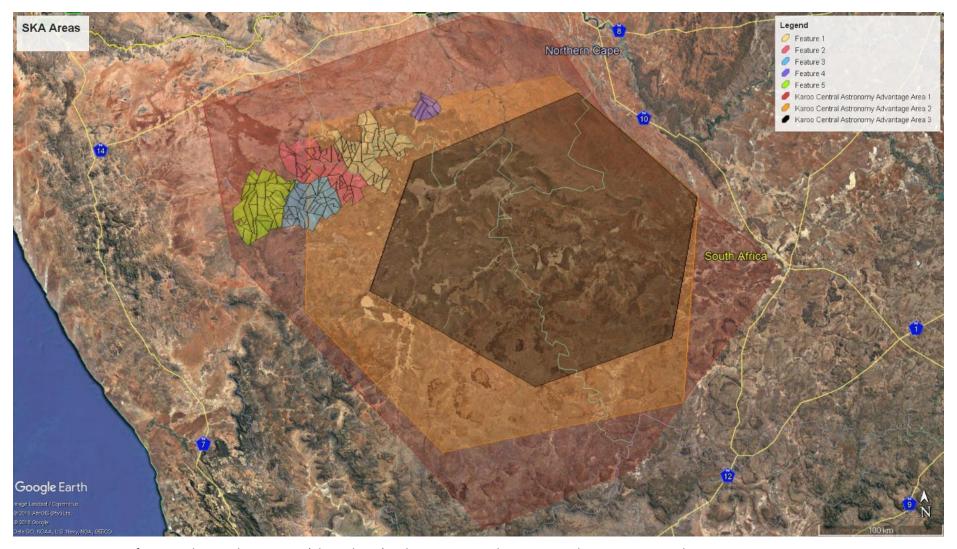


Figure 14: Location of Jaagers Plaat Application area (Blue polygon) within Karoo Central Astronomy Advantage Area 1 and 2.



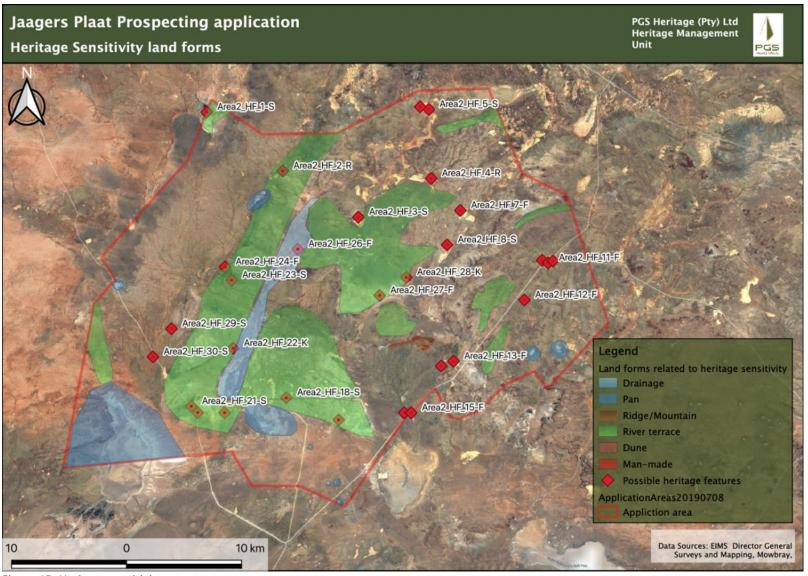


Figure 15: Heritage sensitivity



#### 6.4.2.2 Climate

The NDM is characterised as a dry region with weather that is typical of desert and semi-desert areas. Summer temperatures usually reach between 30 and 35°C degrees during the month of January and can sometimes exceed 40°C. Winter temperatures are mild during the day reaching between 20 and 25°C. Nights can be extremely cold with night temperatures often below 0°C (Northern Cape Tourism Board, 2007).

The rainfall is low and unreliable. The annual rainfall is between 50 mm to 400mm. Potential annual evapotranspiration is between 12-15 times the mean annual precipitations. The Atlantic Ocean located west of the NDM influences the climatic conditions within the District by producing coastal fog and dew during winter months (Chidley et al, 2011).

#### 6.4.2.3 Geology and Soils

The terrain consists of flat lying plains with Cenozoic and Karoo-aged sediments overlying Namaquan granite gneiss and meta sediments. The north-eastern and eastern parts are further characterised by large dolerite intrusions. The majority of the area comprises the Prince Albert Formation (carbonaceous shale), with the Vaalputs Formation (aeolian sands) forming the southern boundary (SRK, 2019). As illustrated in Figure 4, the application area is completely underlain by basement bedrock of the Bushmanland Group of the Namaqua Metamorphic Province; igneous Karoo dolerite, as well as the Prince Albert and Whitehill Formations (Ecca Group) of the Karoo Supergroup. Quaternary to Recent aeolian sediments of the Gordonia Formation (Kalahari Group), and alluvial calcretes and gravels are also present (PGS, 2019).

#### 6.4.2.4 Hydrogeology

According to Vegter and Seymore (1995), the majority of the area (eastern half of the area) can be considered having a low groundwater potential of <10 %. The eastern parts of the area have a groundwater potential of 10 – 20%. These percentages indicate the probability of drilling a successful borehole (yield > 2 L/s). DWS initiated a project in 2003, referred to as the Groundwater Resource Assessment Phase 2 (GRA 2) and focussed on the quantification of the groundwater resources of South Africa on a national scale. The project included the quantification of recharge, storage and sustainable yield of the aquifer systems throughout South Africa. The expected average groundwater exploitation potential (AGEP) in the Jaagers Plaat area is < 2500 m<sup>3</sup>/km<sup>2</sup>/annum.

Based on the Aquifer Classification Map (Vegter), the aquifer is classified as a poor aquifer region – therefore being a low to negligible yielding aquifer system of moderate to poor water quality. These aquifers can be fractured or potentially fractured rocks which do not have a high permeability, or other formations with variable permeability. The Jaagers Plaat Area falls entirely within the Lower Orange WMA (SRK, 2019).

The EWR report of 2016 covers the Lower Orange WMA and from this report, the following information is deemed relevant to the Jaagers Plaat Area:

- The Jaagers Plaat Area have an estimated 30 60 % dependency on groundwater (i.e. domestic use, irrigation, stock watering, bulk supply, mining).
- Jaagers Plaat Area falls entirely with the D53F Quaternary Catchment and can be described as "poor groundwater quality from marine sediments."

### 6.4.2.4.1 Existing Groundwater Users

A data search on the NGA revealed 80 existing boreholes, of which:

- 34 boreholes had water level data the average groundwater level was 20.37 m bgl;
- 21 boreholes had recorded yields the average yield being 1.17 L/s and the maximum recorded yield 7.5 L/s:
- 80 boreholes had recorded boreholes depths the average depth being 61 m bgl and the deepest 141 m bgl and
- 31 boreholes had recorded water strike depths the average strike depth being 47 m bgl and the maximum strike depth 131 m bgl.



#### 6.4.2.4.2 Future Groundwater Users

The drivers for future groundwater development usually include the following:

- Existing boreholes that dry up;
- Increase in groundwater demand (e.g. population growth, economic growth, agricultural growth);
- Insecurity of bulk water supplies;
- Surface water shortages (as result of global warming, increased demand); and
- Prolonged droughts.

#### 6.4.2.4.3 Groundwater as a Natural resource

Groundwater falls under the protection of the National Water Act and may not be polluted.

#### 6.4.2.5 Land Cover

As illustrated in Figure 10, the application area is mostly bare area with no vegetation. Patches of cultivation areas can be found on the northern portion of the application area. Mining infrastructure is present on the southern portion of Jaagers Plaat. A mixture of low shrubland and grassland is sparsley located on the South west of the application area.

#### 6.4.2.6 Ecosystem Protection Level

Ecosystem protection level tells us whether ecosystems are adequately protected or under-protected. Ecosystem types are categorised as not protected, poorly protected, moderately protected or well protected, based on the proportion of each ecosystem type that occurs within a protected area recognised in the Protected Areas Act (Driver et al., 2011).

The area was superimposed on the ecosystem protection level map to assess the protection status of terrestrial ecosystems associated with the development (Figure 11). Based on this the terrestrial ecosystems associated with the proposed prospecting area are rated as not protected. This means that these ecosystem types (and associated habitats) are not protected anywhere in the country (such as in nationally protected areas).

#### 6.4.2.7 Ramsar Sites & World Heritage Sites

There are no Ramsar sites or World heritage sites within the application area.

#### 6.4.2.8 Terrestrial Ecosystems

According to the DEA National screening tool, the application area is located in a high sensitivity area in terms of the Terrestrial Biodiversity theme due to potential CBA and FEPA areas that could be within the application area. A Terrestrial Biodiversity Impact assessment was undertaken by appointed specialists and it was determined that the prospecting area is situated mainly in the Succulent Karoo biome, with small sections in the southern part of the prospecting area found in the Nama Karoo and Azonal vegetation biomes. The following description is of the Succulent Karoo as this is the major biome in the prospecting area. Most of the biome covers a flat to gently undulating plain, with some hilly and "broken" veld, mostly situated to the west and south of the escarpment, and north of the Cape Fold Belt. The prospecting area is situated across three vegetation types; Bushmanland Arid Grassland, Bushmanland Basin Shrubland and Bushmanland Vloere, according to Mucina & Rutherford (2006). Majority of the prospecting area fall across the Bushmanland Arid Grassland and Bushmanland Basin Shrubland (Figure 5). According to Mucina and Rutherford (2006), these vegetation types is classified as Least Threatened. Based on the Plants of Southern Africa (BODATSA-POSA, 2016) database, 599 plant species are expected to occur in the prospecting area. Of the 599-plant species, three (3) species are listed as being SCCs. These species are Aloidendron dichotomum, Cleome conrathii and Conophytum achabense. These are described in Section 8 of the Ecological Specialist Report (Appendix F).

Table 9: Plant Species of Conservation Concern expected to occur in the prospecting area (BODATSA-POSA, 2016)

Family	Taxon	Author	IUCN	Endemic	Likelihood of Occurrence
Asphodelaceae	Aloidendron dichotomum	(Masson) Klopper & Gideon F.Sm.	VU	Indigenous; Endemic	Moderate



Fabaceae	Calobota lotononoides	(Schltr.) Boatwr. & BE.van Wyk	NT	Indigenous; Endemic	Moderate
Aizoaceae	Conophytum achabense	S.A.Hammer	VU	Indigenous; Endemic	High

#### 6.4.2.9 Ecosystem Threat Status

Ecosystem threat status outlines the degree to which ecosystems are still intact or alternatively losing vital aspects of their structure, function and composition, on which their ability to provide ecosystem services ultimately depends (Driver et al., 2011).

Ecosystem types are categorised as Critically Endangered (CR), Endangered (EN), Vulnerable (VU) or Least Threatened (LT), based on the proportion of each ecosystem type that remains in good ecological condition (Driver et al., 2011).

The prospecting area was superimposed on the terrestrial ecosystem threat status (Figure 9). As seen in this figure the area falls across one ecosystem which is listed as LT (TBC, 2019).

#### 6.4.2.10 Critical Biodiversity Areas (CBA)

The prospecting area falls almost completely in an area classified as ONA, with only small portions of the prospecting area being classified as ESA, CBA1 and CBA2 (Figure 8).

CBAs are terrestrial and aquatic areas of the landscape that need to be maintained in a natural or near-natural state to ensure the continued existence and functioning of species and ecosystems and the delivery of ecosystem services. Thus, if these areas are not maintained in a natural or near natural state then biodiversity targets cannot be met. Maintaining an area in a natural state can include a variety of biodiversity compatible land uses and resource uses (BGIS, 2017).

ONAs consist of all those areas in good or fair ecological condition that fall outside the protected area network and have not been identified as CBAs or ESAs (TBC, 2019). Please refer to the specialist reports for more detail regarding the CBAs.

#### 6.4.2.11 Mining and Biodiversity Guidelines

According to the Mining and Biodiversity Guidelines spatial dataset (2013), the majority of the prospecting area is considered to be unclassified. Portions in the southern and central portion of the prospecting area is classified as high and highest biodiversity importance, respectively and there is therefore a correlating high and highest risk for mining Figure 13.

#### 6.4.2.12 Fauna

#### 6.4.2.12.1 Avifauna

Based on the South African Bird Atlas Project, Version 2 (SABAP2) database, 133 bird species are expected to occur in the vicinity of the prospecting area. Of the expected bird species, twelve (12) species are listed as SCC either on a regional scale or international scale. The SCC include the following:

- Two (2) species that are listed as EN on a regional basis;
- Five (5) species that are listed as VU on a regional basis; and
- Four (4) species that are listed as NT on a regional basis.

Table 10: List of bird species of regional or global conservation importance that are expected to occur in the pendants mentioned above (SABAP2, 2019, ESKOM, 2015; IUCN, 2017).

Species	Common Name	Conservation Status	Likelihood of
		R IUCN (2017)	Occurrence
		e	
		g	
		i	
		0	



	n
	a
	S
	A
	N
	В
	I
	,
	2
	6
A Korhaan, Southern Black	V V High
A Kornaan, Southern Black	v v mgn
f	V V High U U
r	
0	
i	
S	
a	
f	
, v	
r	
a	
A Eagle, Verreaux's	V L Low
a Eugle, Velleuans	U C
q	UC
u	
i	
l	
a	
$\nu$	
e	
r	
r	
e	
a	
u	
x	
i	
i	
	NI NI III'I.
A Bustard, Kori	N N High T T
r	TT
d	
l a	
e	
I .	
0	
0 t	
0	
O	
O	
o t i s k	
O	
o t i s k	
o t i s k o r	
o t i s k o r i	
o t i s k o r i C Lark, Red	V V High
o t i s k o r i C Lark, Red	V V High U U
o t i s k o r i C Lark, Red a	V V High U U
o t i s k o r i C Lark, Red a l	V V High U U
o t i s k o r i C Lark, Red a	V V High U U
o t i i s k o r i C Lark, Red a l e	V V High U U
o t i i s k o r i C Lark, Red a l	V V High U U



u	
1	
a	
u	
d	
a	
$\stackrel{\cdot \cdot \cdot}{b}$	
u	
r	
r	
a	
C Sandpiper, Curlew	L N Low C T
a	C T
<i>t</i> .	
i	
d	
r	
i	
S	
f	
$\stackrel{\circ}{e}$	
r	
r	
u	
$\begin{bmatrix} g \\ i \end{bmatrix}$	
$\mid n \mid$	
e	
а	
C Courser, Burchell's	V L Moderate
C Courser, Burenerrs	, E moderate
	U C
u	U C
u r	U C
u r s	U C
u r	U C
u r s o	U C
u r s o r	U C
u r s o r i	U C
u r s o r	U C
u r s o r i u	U C
u r s o r i u s	U C
u r s o r i u s r	U C
u r s o r i u s r	U C
u r s o r i u s r	U C
u r s o r i u s r	U C
u r s o r i u s r u f u	U C
u r s o r i u s r u s	U C
u r s o r i u s r u s r u f u s E Korhaan, Karoo	U C
u r s o r i u s r u s r u f u s E Korhaan, Karoo	U C
u r s o r i u s r t u s r t u f u f u s E Korhaan, Karoo	U C  N L High T C
u r s o r i u s r u f u f u s E Korhaan, Karoo u p	U C
u r s o r i u s r u f u f u s E Korhaan, Karoo u p	U C
u r s o r i u s r u f u f u s E Korhaan, Karoo u p	U C
u r s o r i u s r u f u s E Korhaan, Karoo u p o d	U C
u r s o r i u s r u f u s E Korhaan, Karoo u p o d o	U C
u r s o r i u s r u f u s E Korhaan, Karoo u p o d o t	U C
u r s o r i u s r u f u s E Korhaan, Karoo u p o d o	U C
u r s o r i u s r u f u s E Korhaan, Karoo u p o d o t	U C
u r s o r i u s r u f u s E Korhaan, Karoo u p o d o t i s	U C
u r s o r i u s r u f u s E Korhaan, Karoo u p o d o t i s v	U C
u r s o r i u s r u f u s E Korhaan, Karoo u p o d o t i s v i	U C
u r s o r i u s r u f u s E Korhaan, Karoo u p o d o t i s v i	U C
u r s o r i u s r u f u s E Korhaan, Karoo u p o d o t i s v i g	U C
u r s o r i u s r u f u s  E Korhaan, Karoo u p o d o t i s v i g o	U C
u r s o r i u s r u f u s E Korhaan, Karoo u p o d o t i s v i g o r	U C
u r s o r i u s r u f u s E Korhaan, Karoo u p o d o t i s v i g o r s	U C
u r s o r i u s r u f u s E Korhaan, Karoo u p o d o t i s v i g o r	U C
u r s o r i u s r u f u s E Korhaan, Karoo u p o d o t i s v i g o r s	U C



F Falcon, Lanner	V L High U C
a	U C
l	
C	
0	
b	
i	
a	
r	
m	
i i	
c	
u	
S	
N Bustard, Ludwig's	E E High
e	N N
0	
$\mid t \mid$	
i	
S	
$\begin{bmatrix} u \\ d \end{bmatrix}$	
d	
w .	
i	
$\begin{bmatrix} g \\ i \end{bmatrix}$	
i	
O Duck, Maccoa	N N Low
$\mathbf{x}$	TT
y	• •
u u	
r	
a	
m	
a	
C	
c	
0	
a	
P Eagle, Martial	E V High
0	N U
$\begin{vmatrix} i \\ e \end{vmatrix}$	
m a	
a	
e	
l t	
u	
S	
b	
e	
l	
1	
1.5	
i i	
i	
c	
c   o	
C	
C O S U	
C	



S Lark, Sclater's	N N High
p	T T
i	
Z	
0	
c	
0 r	
y	
S	
S	
c	
l	
a	
t	
$\begin{vmatrix} e \\ r \end{vmatrix}$	
$\frac{1}{i}$	
ı	

Important Bird & Biodiversity Areas (IBAs) are the sites of international significance for the conservation of the world's birds and other conservation significant species as identified by BirdLife International. These sites are also all Key Biodiversity Areas; sites that contribute significantly to the global persistence of biodiversity (Birdlife, 2017).

The Bitterputs Conservation Area IBA can be found approximately 35km form the prospecting area. This IBA is found 65km south west of Pofadder. Two species that are found in this IBA and not in many other places is the globally threatened Red Lark Calendulauda burra and the NT Sclater's Lark Spizocorys sclateri (Birdlife, 2015). Other globally threatened species in this IBA are Kori Bustard and Ludwig's Bustard. Regionally threatened species include Karoo Korhaan. Restricted-range and biome-restricted species are Stark's Lark Spizocorys starki, Karoo Long-billed Lark Certhilauda subcoronata, Black-eared Sparrow-lark Eremopterix australis, Tractrac Chat Cercomela tractrac, Sickle-winged Chat C. sinuata, Karoo Chat C. schlegelii, Karoo Eremomela Eremomela gregalis, Cinnamon-breasted Warbler Euryptila subcinnamomea and Black-headed Canary Serinus alario (Birdlife, 2015). This list might vary from the list above as the area in which the IBA falls has not been assessed by SABABP2 (TBC, 2019).

#### 6.4.2.12.2 Mammals

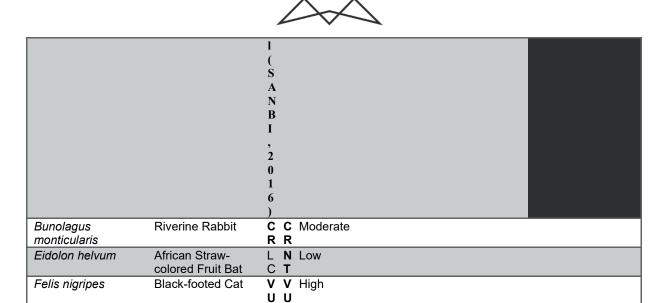
The IUCN Red List Spatial Data (IUCN, 2017) lists 56 mammal species that could be expected to occur within the vicinity of the prospecting area. Of these species, 4 are medium to large conservation dependant species, such as *Ceratotherium simum* (Southern White Rhinoceros) that, in South Africa, are generally restricted to protected areas such as game reserves. These species are not expected to occur in the prospecting area and are removed from the expected SCC list.

Of the remaining 52 small to medium sized mammal species, six (6) are listed as being of conservation concern on a regional or global basis. The list of potential species includes:

- One (1) that is listed as CR on a regional basis;
- Two (2) that are listed as VU on a regional basis; and
- Two (2) that are listed as NT on a regional scale.

Table 11: List of mammal species of conservation concern that may occur in the prospecting area as well as their global and regional conservation statuses (IUCN, 2017; SANBI, 2016)

Species	Common Name	Conservation Status	Likelihood of
		R IUCN (2017)	Occurrence
		e	
		g	
		i	
		0	
		n	
		a	



#### 6.4.2.12.3 Reptiles

Graphiurus ocularis

Panthera pardus

**Parotomys** 

littledalei

Spectacular

Dormouse

Littledale's

Whistling Rat

Leopard

Based on the IUCN Red List Spatial Data (IUCN, 2017) and the ReptileMap database provided by the Animal Demography Unit (ADU, 2017) 47 reptile species are expected to occur in the prospecting area. One (1) reptile SCC is expected to be present in the prospecting area.

Table 12: Expected reptile species of conservation concern that may occur in the prospecting area

N L Low

V V Low

N L High

T C

UU

T C

Species	Common Name	Conservation Status		Likelihood of Occurrence
		Regional (SANBI, 2016)	IUCN (2017)	
Chersobius signatus	Speckled Dwarf Tortoise	EN	EN	High

#### 6.4.2.12.4 **Amphibians**

Based on the IUCN Red List Spatial Data (IUCN, 2017) and the AmphibianMap database provided by the Animal Demography Unit (ADU, 2017) ten (10) amphibian species are expected to occur in the prospecting area. No amphibian SCCs could be present in the prospecting area according to the above-mentioned sources.

#### 6.4.2.13 Watercourses

In terms of aquatic biodiversity, the prospecting application area is located in areas classified as Low Sensitivity Areas according to the DEA screening tool. This has also been confirmed through specialist assessments which indicated that no true FEPA rivers or true FEPA wetlands are found in the prospecting area. However, various water sources (DLA-CDSM, 2007), including dams, lakes, rivers, streams, pans, mudflats, pools, marshvlei and swamps all these are classified as natural water bodies. Artificial water bodies that could occur in the project area are dams, fish farms, reservoirs, sewage works, water tanks, and purification plants (Nel et al., 2011). Mostly natural water bodies can be found in the project area, with only a few artificial waterbodies present as can be seen in Figure 7.

#### 6.4.2.14 Astronomy Geographical Advantage Areas

The application area falls within the Karoo Central Astronomy Advantage Area 1 and 2 (Figure 14). It is understood that there are limitations on the radio frequencies and activities within this area, that could affect the SKA activities.



It is further understood that all electrical an electromagnetic (EM) geophysical techniques that will be employed for mineral exploration fall well below the frequencies stated in the Regulations on the Protection of the Karoo Central Astronomy Advantage Areas in Terms of the Astronomy Geographic Advantage Act (Act No. 21 of 2007). Higher frequencies don't penetrate the earth and is not used in EM induction or electrical techniques.

For time-domain EM the proposal is to inject current in a transmitter loop (either in the air or on the ground). The current will then be switched off and the secondary EM fields induced in the nearby subsurface will be measured. These fields can take up to 1 second to decay. Attempts are made to switch the current off quickly to generate higher frequency content to image the near surface well. The highest frequencies, however, are well below the MHz Range, as detailed above.

For electrical techniques it is propped to effectively transmit a DC current between 2 electrodes. The corresponding voltage deference measured with electrodes at the surface of the earth is then used to calculate an apparent resistivity of the subsurface.

In the induced polarisation method the DC current is switched off. The presence of polarisable and conductive material is mapped if the current doesn't directly decay to zero. In the Magnetotelluric method, measurements of the passive (natural) EM fields generated by telluric and lightning activity are made. Occasionally a source / transmitter is used, but typically transmit below 1 kHz.

The applicant has requested a Risk Assessment for the proposed activities within the Karoo Central Astronomy Advantage Area 2.

#### 6.4.2.15 Cultural and Heritage

The desktop heritage impact assessment identified various potential heritage resources within the study area, including burial grounds and graves, historical structures, palaeontological resources and archaeological resources that could be impacted during invasive prospecting activities. In total, 30 potential heritage features were identified in the location of the study area. The majority are depicted as several single structures and groups of structures. Since the first edition of the topographic maps for the area date to between 1972-73, the potential heritage features are likely to be 47/48 years or older. No burial grounds or graves are depicted on the historical topographic maps for the study area. However, it is possible that unknown burial grounds and graves are present. The identification of the features will have to be confirmed during the field work phase.

#### 6.4.2.15.1 Burial grounds and graves

No burial grounds or graves are depicted on the historical topographic maps for the study area. However, it is possible that unknown burial grounds and graves are present (Figure 15). Burial grounds and graves have high heritage significance and are given a Grade IIIA significance rating in accordance with the system described in the HIA report.

The impact of the proposed activities on burial grounds and graves is rated as LOW negative significance before mitigation, but with the implementation of the required mitigation measures the post-mitigation impact would be LOW negative.

#### 6.4.2.15.2 Historical Structures

The impact of the proposed prospecting activities on potential historical structures is rated as MODERATE negative significance before mitigation and with the implementation of the mitigation measures the impact significance is reduced to LOW negative.

Any identified historical structures should be avoided with a buffer of 30m to avoid damage during the prospecting activities.

#### 6.4.2.15.3 Palaeontology

The proposed prospecting application area is completely underlain by the Kalahari and Prince Albert Formations with isolated outcrops of Karoo Dolerite and Whitehill Formation with isolated outcrops of Karoo Dolerite, Whitehill Formation.



According to the PalaeoMap of South African Heritage Resources Information System the Palaeontological Sensitivity of the Kalahari Group is low, the igneous rocks of the Bushmanland and Karoo Dolerite is insignificant or zero while the Ecca sediments of the Karoo Supergroup have a high Paleontological Sensitivity. According to the Impact Tables, the Application area of Jaagers Plaat have a Medium Sensitivity (Figure 3).

In the absence of mitigation procedures (should fossil material be present within the affected area) the damage or destruction of any palaeontological materials will be permanent. The impact of the proposed activities on palaeontological resources is rated as MEDIUM negative significance before mitigation and with the implementation of the mitigation measures the impact significance is reduced to LOW negative.

In the event that fossil remains are discovered during any phase of the proposed prospecting activities, the Chance Find Protocol must be implemented by the ECO in charge of these developments.

#### **6.4.2.15.4** Archaeology

Previous studies conducted in the surroundings of the study area have identified a number of archaeological sites. These include Stone Age (ESA, MSA and LSA) sites including find spots, surface scatters and rock art sites.

The impact of the proposed project on potential archaeological resources is rated as MODERATE negative significance before mitigation and with the implementation of the mitigation measures the impact significance is reduced to LOW negative.

When physical prospecting is planned an archaeologist must first visit and assess the areas of impact and make recommendations on any finds made.

In the event that archaeological artefacts are discovered during any phase of the proposed prospecting activities, the Chance Find Protocol must be implemented by the ECO in charge of these developments.

#### 6.4.3 DESCRIPTION OF CURRENT LAND USES

The Prospecting application area is located close to the Aggeneys - Gamsberg base metal mines. The proposed properties are situated mainly south of the R358 tar road from Pofadder to Nuwerus. Several farm roads and servitude gravel roads cross these properties. Existing power lines are also situated across these properties.

The proposed properties are expected to be generally flat, with a few drainage lines, quartzite ridges and outcrops, as well as a few pans across some parts of these properties. The areas proposed for the prospecting project are expected to have red Kalahari Aeolian sands of various thickness on top of a general calcrete layer.

The vegetation of the general area and the proposed site is expected to be typical of the Upper Karoo, consisting mainly of Karoo scrub and grass and the occasional Karoo Acacia which forms part of the vegetation in the Nama-Karoo biome (Mucina & Rutherford 2006).

The properties are expected to be previously largely undisturbed and presently mainly used for grazing of sheep and cattle. Existing farm infrastructure such as windmills, boreholes, fencing and livestock pens is expected to be sparsely dotted across the properties. Only a few tracks or roads cross these properties. (PGS, 2019).

It is understood that some renewable energy developments are proposed to take place on some of the properties in future, however, these have not been approved at the time of this report. Should the applicant be awarded the Prospecting Right, it is recommended that these renewable energy developments be consulted prior to the prospecting activities being undertaken.

## 6.4.4 DESCRIPTION OF SPECIFIC ENVIRONMENTAL FEATURES AND INFRASTRUCTURE ON SITE

The most notable infrastructure located within the application area includes the following:

- Roads;
- Windmills;
- Boreholes:
- · Fencing; and
- Livestock pens.



#### 6.5 IMPACTS AND RISKS IDENTIFIED

In order to calculate the significance of an impact, probability, duration, extent and magnitude will be used. The pre- and post-mitigation scores will provide an indication of the extent to which an impact can be mitigated.

Potential impacts that may occur as a result of the proposed prospecting activities are:

- Job Creation
- Temporary disturbance of wildlife due to increased human presence and possible use of machinery and/or vehicles.
- Destruction of, and fragmentation of, portions of the vegetation community;
- Loss of CBA1, CBA2 and ESA and sections of area classed as high and highest biodiversity importance;
- Displacement of faunal community (including possible threatened or protected species) due to habitat loss, disturbance (noise, dust and vibration) and/or direct mortalities;
- Continued disturbance of vegetation communities (including portions of a CBA1, CBA2, ESA and a section classed as high and highest biodiversity importance);
- · Encroachment by alien invasive plant species;
- Displacement of avifauna by the airborne survey;
- Disturbance and mortalities of herpetofauna due to assaying (Rock chips and Soil sampling);
- Ongoing displacement, direct mortalities and disturbance of faunal community (including multiple threatened species) due to habitat loss and disturbances because of the drilling and access roads;
- Further impacts due to the spread and/or establishment of alien and/or invasive species;
- Displacement, direct mortalities and disturbance of faunal community (including multiple threatened species) due to habitat loss and disturbances (such as dust, vibrations, poaching and noise);
- Degradation of aquifers;
- Impacts on existing groundwater users;
- Impacts on surface water features (e.g. streams, rivers, wetlands, saltpans) which may be recharged by groundwater;
- Impact on potential burial grounds and graves;
- Impact on structures older than 60 years;
- Impact on archaeological resources;
- Impact on palaeontological resources;
- Noise;
- Pollution of Soils;
- Air Quality;
- Deterioration and damage to existing access roads and tracks;
- Safety and security risks to landowners and lawful occupiers;
- Interference with existing land uses;
- · Generation and disposal of waste; and
- Erosion due to improper rehabilitation.



### 6.6 THE IMPACT ASSESSMENT METHODOLOGY

The impact significance rating methodology, as provided by EIMS, is guided by the requirements of the NEMA EIA Regulations, 2014. The broad approach to the significance rating methodology is to determine the environmental risk (ER) by considering the consequence (C) of each impact (comprising Nature, Extent, Duration, Magnitude, and Reversibility) and relate this to the probability/ likelihood (P) of the impact occurring. This determines the environmental risk. In addition other factors, including cumulative impacts, public concern, and potential for irreplaceable loss of resources, are used to determine a prioritisation factor (PF) which is applied to the ER to determine the overall significance (S).

The significance (S) of an impact is determined by applying a prioritisation factor (PF) to the environmental risk (ER). The environmental risk is dependent on the consequence (C) of the particular impact and the probability (P) of the impact occurring. Consequence is determined through the consideration of the Nature (N), Extent (E), Duration (D), Magnitude (M), and reversibility (R) applicable to the specific impact.

For the purpose of this methodology the consequence of the impact is represented by:

$$C = \frac{(E+D+M+R)*N}{4}$$

Each individual aspect in the determination of the consequence is represented by a rating scale as defined in Table 13.

Table 13: Criteria for determination of impact consequence

Aspect	Score	Definition
Nature	- 1	Likely to result in a negative/ detrimental impact
	+1	Likely to result in a positive/ beneficial impact
Extent	1	Activity (i.e. limited to the area applicable to the specific activity)
	2	Site (i.e. within the development property boundary),
	3	Local (i.e. the area within 5 km of the site),
	4	Regional (i.e. extends between 5 and 50 km from the site
	5	Provincial / National (i.e. extends beyond 50 km from the site)
Duration	1	Immediate (<1 year)
	2	Short term (1-5 years),
	3	Medium term (6-15 years),
	4	Long term (the impact will cease after the operational life span of the project),
	5	Permanent (no mitigation measure of natural process will reduce the impact after construction).
Magnitude/	1	Minor (where the impact affects the environment in such a way that natural, cultural and social functions and processes are not affected),



Aspect	Score	Definition
Intensity	2	Low (where the impact affects the environment in such a way that natural, cultural and social functions and processes are slightly affected),
	3	Moderate (where the affected environment is altered but natural, cultural and social functions and processes continue albeit in a modified way),
	4	High (where natural, cultural or social functions or processes are altered to the extent that it will temporarily cease), or
	5	Very high / don't know (where natural, cultural or social functions or processes are altered to the extent that it will permanently cease).
Reversibility	1	Impact is reversible without any time and cost.
	2	Impact is reversible without incurring significant time and cost.
	3	Impact is reversible only by incurring significant time and cost.
	4	Impact is reversible only by incurring prohibitively high time and cost.
	5	Irreversible Impact

Once the C has been determined the ER is determined in accordance with the standard risk assessment relationship by multiplying the C and the P. Probability is rated/scored as per Table 14.

Table 14: Probability scoring

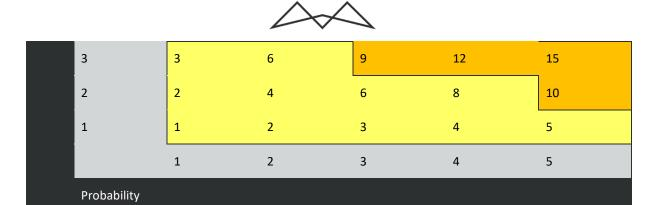
Probability	1	Improbable (the possibility of the impact materialising is very low as a result of design, historic experience, or implementation of adequate corrective actions; <25%),
	2	Low probability (there is a possibility that the impact will occur; >25% and <50%),
	3	Medium probability (the impact may occur; >50% and <75%),
	4	High probability (it is most likely that the impact will occur- > 75% probability), or
	5	Definite (the impact will occur),

The result is a qualitative representation of relative ER associated with the impact. ER is therefore calculated as follows:

ER= C x P

Table 15: Determination of environmental risk

dnenc	5	5	10	15	20	25
Conse	4	4	8	12	16	20



The outcome of the environmental risk assessment will result in a range of scores, ranging from 1 through to 25. These ER scores are then grouped into respective classes as described in Table 16.

Table 16: Significance classes

Environmental R	Environmental Risk Score			
Value	Description			
< 10	Low (i.e. where this impact is unlikely to be a significant environmental risk),			
≥ 10; < 20	Medium (i.e. where the impact could have a significant environmental risk),			
≥ 20	High (i.e. where the impact will have a significant environmental risk).			

The impact ER will be determined for each impact without relevant management and mitigation measures (premitigation), as well as post implementation of relevant management and mitigation measures (post-mitigation). This allows for a prediction in the degree to which the impact can be managed/ mitigated.

In accordance with the requirements of Appendix 1 3. (1) of the EIA Regulations, 2014, and further to the assessment criteria presented above it is necessary to assess each potentially significant impact in terms of:

- Cumulative impacts; and
- The degree to which the impact may cause irreplaceable loss of resources.

In addition it is important that the public opinion and sentiment regarding a prospective development and consequent potential impacts is considered in the decision making process.

In an effort to ensure that these factors are considered, an impact prioritisation factor (PF) will be applied to each impact ER (post-mitigation). This prioritisation factor does not aim to detract from the risk ratings but rather to focus the attention of the decision-making authority on the higher priority / significance issues and impacts. The PF will be applied to the ER score based on the assumption that relevant suggested management/ mitigation impacts are implemented.

Table 17: Criteria for the determination of prioritisation

Public (PR)	response	Low (1)	Issue not raised in public response.
(FN)		Medium (2)	Issue has received a meaningful and justifiable public response.
		High (3)	Issue has received an intense meaningful and justifiable public response.
Cumulative (CI)	e Impact	Low (1)	Considering the potential incremental, interactive, sequential, and synergistic cumulative impacts, it is unlikely that the impact will result in spatial and temporal cumulative change.



	Medium (2)	Considering the potential incremental, interactive, sequential, and synergistic cumulative impacts, it is probable that the impact will result in spatial and temporal cumulative change.
	High (3)	Considering the potential incremental, interactive, sequential, and synergistic cumulative impacts, it is highly probable/definite that the impact will result in spatial and temporal cumulative change.
Irreplaceable loss of resources (LR)	Low (1)	Where the impact is unlikely to result in irreplaceable loss of resources.
	Medium (2)	Where the impact may result in the irreplaceable loss (cannot be replaced or substituted) of resources but the value (services and/or functions) of these resources is limited.
	High (3)	Where the impact may result in the irreplaceable loss of resources of high value (services and/or functions).

The value for the final impact priority is represented as a single consolidated priority, determined as the sum of each individual criteria represented in Table 17. The impact priority is therefore determined as follows:

#### Priority = PR + CI + LR

The result is a priority score which ranges from 3 to 9 and a consequent PF ranging from 1 to 2 (refer to Table 18).

Table 18: Determination of prioritisation factor

Priority	Ranking	Prioritisation Factor
3	Low	1
4	Medium	1.17
5	Medium	1.33
6	Medium	1.5
7	Medium	1.67
8	Medium	1.83
9	High	2

In order to determine the final impact significance the PF is multiplied by the ER of the post mitigation scoring. The ultimate aim of the PF is to be able to increase the post mitigation environmental risk rating by a full ranking class, if all the priority attributes are high (i.e. if an impact comes out with a medium environmental risk after the conventional impact rating, but there is significant cumulative impact potential, significant public response, and significant potential for irreplaceable loss of resources, then the net result would be to upscale the impact to a high significance).

Table 19: Environmental Significance Rating

Value	Description
< -10	Low negative (i.e. where this impact would not have a direct influence on the decision to develop in the area).



Value	Description
≥ -10 < -20	Medium negative (i.e. where the impact could influence the decision to develop in the area).
≥ -20	High negative (i.e. where the impact must have an influence on the decision process to develop in the area).
0	No impact
< 10	Low positive (i.e. where this impact would not have a direct influence on the decision to develop in the area).
≥ 10 < 20	Medium positive (i.e. where the impact could influence the decision to develop in the area).
≥ 20	High positive (i.e. where the impact must have an influence on the decision process to develop in the area).

# 6.7 THE POSITIVE AND NEGATIVE IMPACTS THAT THE PROPOSED ACTIVITY AND ALTERNATIVES WILL HAVE ON THE ENVIRONMENT AND THE COMMUNITY THAT MAY BE AFFECTED

The proposed prospecting activities to be undertaken include the use of both invasive and non-invasive prospecting techniques. There will therefore be physical disturbance to the application area although this disturbance will be limited to the identified borehole sites and not the entire application area. Another negative impact of the proposed activity would be the interference with landowners or communities and the existing land uses. The actual invasive work only covers a limited area within the application area itself and therefore the disturbance due to invasive work will be minimal.

The positive impact of the proposed activity is the discovery of an economically viable mineral resource within the Khai Ma and Hantam Local Municipality, whose economy is very dependent on the mining industry.

It should be noted that this report made available to I&AP's for review and comment and their comments and concerns will be taken into account in this BAR. Furthermore, it should be noted that the impact scores themselves will include the results of the public response and comment. Please refer to Section 6.6 for the Methodology used in determining and ranking the nature, significance, consequence, extent, duration and probability of potential environmental impacts and risks.

The following provides a description and assessment of the potential impacts identified in the impact assessment process. Please refer to Section 29.4 for the full impact scoring calculations. The topographical and geophysical surveys will see an increase in the use of access tracks by vehicles driving around the site. The access roads may over time and continuous use deteriorate and become damaged. The potential exists for a group of unfamiliar workers to enter the project area during the prospecting activities. This impact could potentially affect the local communities, however the impact will be minimal as people on site will be limited to the Applicant, contractor and geologists for the topographical and geophysical surveys. In total, 30 potential heritage features were identified in the location of the study area. The majority are depicted as several single structures and groups of structures. Since the first edition of the topographic maps for the area date to between 1972-73, the potential heritage features are likely to be 47/48 years or older. The identification of the features will have to be confirmed during the field work phase.

The identified heritage resources are allocated a sensitivity buffer based on the recognised management buffers accepted by SAHRA in the past few years. No regulations in the NHRA provide guidelines on buffer zones. In the case of heritage sensitivity, a buffer of 30 – 50 meters is proposed based on the type of heritage resource. In the case of burial grounds and graves (BGG) a buffer of 50 meters is generally proposed and 30 meters for a heritage structure such as ruins and other built structure.



The Jaagers Plaat Prospecting right Application area is mainly underlain by the Kalahari and Prince Albert Formations with isolated outcrops of Karoo Dolerite and Whitehill Formation with isolated outcrops of Karoo Dolerite, Whitehill Formation. According to the PalaeoMap of South African Heritage Resources Information System the Palaeontological Sensitivity of the Kalahari Group is low, the igneous rocks of the Bushmanland and Karoo Dolerite is insignificant or zero while the Ecca sediments of the Karoo Supergroup have a high Paleontological Sensitivity. According to the Impact Tables, the Application area of Jaagers Plaat have a Medium Sensitivity. If fossil remains are discovered during any phase of prospecting, either on the surface or exposed by further excavations the Chance Find Protocol (which is required to be included in the Environmental Management Plan) must be implemented by the ECO in charge of these developments. These discoveries must be secured (in situ) and the ECO will have to alert SAHRA so that appropriate mitigation (documented and collection) can be undertaken. The specialist would need a collection permit from SAHRA. Fossil material must be curated in an approved collection (museum or university) and all fieldwork and reports should meet the minimum standards for palaeontological impact studies developed by SAHR.

Approximately 1,8 ha of vegetation (including access roads) will be cleared during prospecting, however, care will be taken to be ensure that any protected species identified are relocated outside the footprint of the prospecting activities. The proposed prospecting activity may lead to the loss and destruction of habitats, direct mortalities and displacement of fauna and flora. The removal of natural vegetation to accommodate the drill holes and their associated access roads may reduce the habitat available for fauna species and may reduce animal populations and species compositions within the area, at least temporarily. Heat generated from the super conducting quantum interference device might be a problem for some animals as the ambient temperature is high already and an increase in the temperature might increase the challenges the local fauna and flora face. Air borne surveys will influence the avifauna found in the area, while the assays (Rock chips and soil samples) will likely influence the herpetofauna. Access to the application area for the topographical and geophysical survey, prospecting drilling and resource definition drilling will be required which may interrupt the existing land uses, such as grazing and residential developments. However, this impact will be minimal as it is of short duration. Provisions have been made for the rehabilitation of all areas disturbed during prospecting, including access tracks.

Although the majority of the area is classed as a minor aquifer system with potentially poor water quality and low expected yields, there are existing groundwater users for which boreholes could be the only water source. It is therefore critical that existing groundwater users be taken into account and that their boreholes are not negatively affected in any way. Potential impacts that have been identified with regard to geohydrology are degradation of aquifers, impacts on existing groundwater users and impacts on surface water features. Proposed mitigation measures include undertaking a detailed hydrocensus to include surface water features. Once the exact drilling positions are known and the hydrocensus completed, the geohydrological report must be updated and must include an assessment of potential aquifers that could be penetrated by the drilling and whether mixing the water of these aquifers can lead to degradation of any of the aquifers penetrated.

The prospecting activities will generate general waste during the operational phase. This waste must be collected during site visits to be disposed of at appropriate landfill sites.

A summary of the positive and negative impacts of the proposed activity are provided in below as well as the pre-mitigation significance scores of each impact.

Table 20: Positive and Negative Impacts of The Proposed Activity

Impact	Phase
Job Creation	Planning and Construction
Temporary disturbance of wildlife due to	Planning
increased human presence and possible use of	
machinery and/or vehicles.	
Destruction of, and fragmentation of, portions of	Construction
the vegetation community;	
Loss of CBA1, CBA2 and ESA and sections of area	Construction
classed as high and highest biodiversity	
importance	
Displacement of faunal community (including	Construction
possible threatened or protected species) due to	
habitat loss, disturbance (noise, dust and	
vibration) and/or direct mortalities;	



Impact	Phase
Continued disturbance of vegetation communities	Operation
(including portions of a CBA1, CBA2 and ESA	•
and a section classed as high and highest	
biodiversity importance)	
Encroachment by alien invasive plant species;	Operation
Displacement of avifauna by the airborne survey;	Operation
Disturbance and mortalities of herpetofauna due	Operation
to assaying (Rock chips and Soil sampling);	·
Ongoing displacement, direct mortalities and	Operation
disturbance of faunal community (including	•
multiple threatened species) due to habitat loss	
and disturbances because of the drilling and access	
roads;	
Further impacts due to the spread and/or	Closure &
establishment of alien and/or invasive species;	Decommissioning
Displacement, direct mortalities and disturbance	Closure &
of faunal community (including multiple	Decommissioning
threatened species) due to habitat loss and	
disturbances (such as dust, vibrations, poaching	
and noise);	
Degradation of aquifers;	Construction
Impacts on existing groundwater users;	Construction and Operation
Impacts on surface water features (e.g. streams,	Construction
rivers, wetlands, saltpans) – which may be	
recharged by groundwater;	
Impact on potential burial grounds and graves;	Construction
Impact on structures older than 60 years;	Construction
Impact on archaeological resources;	Construction
Impact on palaeontological resources;	Construction
Noise;	Construction
Pollution of Soils;	Construction
Air Quality;	Construction
Deterioration and damage to existing access roads	Construction
and tracks;	
Safety and security risks to landowners and lawful	Construction
occupiers;	
Interference with existing land uses;	Construction
Generation and disposal of waste; and	Construction
Erosion due to improper rehabilitation	Operation

# 6.8 THE POSSIBLE MITIGATION MEASURES THAT COULD BE APPLIED AND THE LEVEL OF RISK

The following sections provide a description and assessment of the mitigation measures for each potential impact identified in the impact assessment process. The impact scores below are reflective of the impacts before the implementation of mitigation measures. A second score indicating the final significance of each potential impact is also reflected below. This score indicates the degree of potential loss of irreplaceable resources, the cumulative nature of the impact, as well as the degree of public concern regarding the impact. It should be noted that this report will be made available to I&AP's for review and comment and their comments and concerns will be addressed in the final report to be submitted to the DMR for adjudication. Furthermore, it should be noted that the impact scores themselves will include the results of the aforementioned public response and comment. The results of the public consultation will be used to update the impact scores upon completion of the public review period, where after the finalised report will be submitted to the DMR for adjudication. Please refer to Appendix D for the full impact scoring calculations.

The mitigation hierarchy proposed by Macfarlane et al., (2016) was considered for this study (Figure 16)






Figure 16: Mitigation hierarchy (ResearchGate, 2019)

The following mitigation types have been associated with the potential impacts identified:

- Avoid and control through implementation of EMP mitigation measures (e.g. speed limit enforcement, vehicle maintenance);
- Avoidance and control through preventative measures (e.g. site security, code of conduct);
- Remedy through application of mitigation measures in EMP;
- Avoid and control through implementation of preventative measures (e.g. monitoring, communication with landowners, emergency response procedures);
- Avoid through implementation of preventative measures (e.g. consultation and communication);
- Avoid and remedy impacts and risks to the community through ongoing communication with the community. In this regard, quarterly community meetings shall be held with the affected communities.
- Avoid through implementation of suitable progressive rehabilitation and soil management;
- Avoid and control through implementation of EMP mitigation measures (e.g. Spill prevention, Hydrocarbon Storage);
- Avoid through preventative measures (e.g. bunding, spill kits);
- Prevent the unnecessary destruction of, and fragmentation, of the vegetation community (including areas classified as an ESA and sections classed as moderate and highest biodiversity importance);
- Prevent the loss of the faunal community (including potentially occurring species of conservation concern) associated with these vegetation communities; and
- Limiting the construction area to the defined prospecting areas and only impacting those areas where
  it is unavoidable to do so otherwise.
- No invasive prospecting activities to be undertaken within 150m of a watercourse.
- Should any watercourse be affected, then the necessary water use licences should be obtained from the Department of Water and Sanitation.
- No ablutions or site laydown areas are to be located within 150m of a watercourse.
- Avoid disturbance of fauna as much as possible, especially bird nesting sites.



- Remedy through clean-up and waste disposal; and
- Avoid and control through implementation of preventative measures (e.g. location of toilets, spill prevention, waste management).

Table 21: Post Mitigation and Final Significance

Impact	Phase	Pre-	Final
		mitigation Significance	Significance
Job Creation	Planning and Construction	+4.50	+4.50
Temporary disturbance of wildlife	Planning		
due to increased human presence and		-8.25	-4.50
possible use of machinery and/or		-0.23	-4.50
vehicles.			
Destruction of, and fragmentation of,	Construction		
portions of the vegetation		-16.00	-9.63
community;			
Loss of CBA1, CBA2 and ESA and	Construction		
sections of area classed as high and		-15.00	-10.50
highest biodiversity importance			
Displacement of faunal community	Construction		
(including possible threatened or			
protected species) due to habitat loss,		-10.50	-8.75
disturbance (noise, dust and			
vibration) and/or direct mortalities;			
Continued disturbance of vegetation	Operation		
communities (including portions of a			
CBA1, CBA2, ESA and a section			
classed as high and highest		-16.00	-11.38
biodiversity importance) and			
encroachment by alien invasive plant			
species;			
Displacement of avifauna by the	Operation	-17.50	-10.50
airborne survey;		17.50	10.50
Disturbance and mortalities of	Operation		
herpetofauna due to assaying (Rock		-9.75	-10.50
chips and Soil sampling);			
Ongoing displacement, direct	Operation		
mortalities and disturbance of faunal			
community (including multiple		-13.00	-6.42
threatened species) due to habitat loss		13.00	0.12
and disturbances because of the			
drilling and access roads;			
Further impacts due to the spread	Closure &		
and/or establishment of alien and/or	Decommissioning	-11.25	-10.50
invasive species;			
Displacement, direct mortalities and	Closure &		
disturbance of faunal community	Decommissioning		
(including multiple threatened		-10.50	-5.83
species) due to habitat loss and			
disturbances (such as dust,			
vibrations, poaching and noise);		10.50	10.00
Degradation of aquifers;	Construction	-10.50	-12.38
Impacts on existing groundwater	Construction and Operation	-9.00	-8.25
users;			
Impacts on surface water features	Construction		
(e.g. streams, rivers, wetlands,		-6.50	-6.75
saltpans) – which may be recharged			311.2
by groundwater;			



Impact	Phase	Pre- mitigation Significance	Final Significance
Impact on potential burial grounds and graves;	Construction	-6.00	-4.33
Impact on structures older than 60 years;	Construction	-7.00	-3.79
Impact on archaeological resources;	Construction	-7.00	-3.79
Impact on palaeontological resources;	Construction	-15.00	-4.33
Noise;	Construction	-4.50	-3.00
Pollution and compacting of Soils;	Construction	-4.50	-2.50
Air Quality;	Construction	-4.50	-2.50
Deterioration and damage to existing access roads and tracks;	Construction	-8.00	-5.00
Safety and security risks to landowners and lawful occupiers;	Construction	-6.00	-4.00
Interference with existing land uses;	Construction	-7.00	-5.83
Generation and disposal of waste; and	Construction	-6.00	-4.50
Erosion due to improper rehabilitation	Operation	-4.50	-3.00

#### 6.9 MOTIVATION WHERE NO ALTERNATIVE SITES WERE CONSIDERED

The development footprint is expected to be a fraction (1,8 ha) of the application area size, which is estimated to be 129 407 hectares. The geology is the primary driver in determining the location of prospecting and mining. The area to be prospected. The area is located approximately 100 to 130 kilometres South East of the town of Aggeneys, and the Aggeneys - Gamsberg base metal mines. Black Mountain Mining at Aggeneys is currently the only operating mine in the District. The meta-sedimentary sequences underling the Cenozoic cover are of mid-Proterozoic age and correlated to the Bushmanland Sequence which hosts the zinc – copper – lead – silver deposits that are currently being exploited at the Black Mountain Mine. As such no assessment of alternative development scenarios was conducted.

It should be noted that specific areas have been identified as highly sensitive in terms of the surface environmental features. As such, the main alternative (only alternative assessed further in this document) for this project will be the avoidance (no-go areas) of the invasive prospecting activities within these areas. For remaining areas, mitigation measures have been recommended as per the sections below and these should be adhered to. Please refer to Section 10.2 below for a detailed composite map showing the areas of high sensitivity.

# 6.10 STATEMENT MOTIVATING THE ALTERNATIVE DEVELOPMENT LOCATION WITHIN THE OVERALL SITE

As discussed above, the proposed application area has been selected due to the geology of the site and the anticipated favourable tectono-stratigraphic setting of the prospect area. There are no protected areas within 5 km of the application area. No prospecting will occur in close proximity to watercourses. The land or properties affected are mostly vacant and/or used for grazing and therefore the potential discovery of viable mineral resources within the application area would be beneficial in terms of diversifying the use of land in the area. Negative impacts identified above will be mitigated through implementation of the proposed measures as detailed in the EMP, where negative impacts cannot be avoided, rehabilitation will be undertaken.

The impacts of the development alternative are of Medium to Low significance and would be reduced to low should the proposed mitigation measures be implemented accordingly.

### 7 FULL DESCRIPTION OF THE PROCESS UNDERTAKEN TO IDENTIFY, ASSESS AND RANK THE IMPACTS AND RISKS THE ACTIVITY WILL



# IMPOSE ON THE PREFERRED SITE (IN RESPECT OF THE FINAL SITE LAYOUT PLAN) THROUGH THE LIFE OF THE ACTIVITY

The impact assessment process may be summarised as follows:

- 1. Identification of proposed prospecting activities including their nature and duration;
- 2. Screening of activities likely to result in impacts or risks;
- 3. Utilisation of the above mentioned EIMS methodology to assess and score preliminary impacts and risks identified;
- 4. Inclusion of I&AP comment regarding impact identification and assessment;
- 5. Finalisation of impact identification and scoring.



### 8 IMPACT ASSESSMENT OF EACH IDENTIFIED POTENTIALLY SIGNIFICANT IMPACT AND RISK

NAME OF ACTIVITY	POTENTIAL IMPACT	ASPECTS AFFECTED	PHASE In which impact is anticipated	SIGNIFICANCE if not mitigated	MITIGATION TYPE	SIGNIFICANCE if mitigated
Geological Field Mapping and	Interference with existing land uses	Site Access	Planning	-7.00	Site access control, heritage impact assessment; consultation with Landowners	-5.83
Environmental Screening	Deterioration and damage to existing access roads and tracks	Transportation	Planning Operation	-8.00	Site access control; Demarcation of access tracks to be used	-5.00
Regional Ground and Airborne	Interference with existing land uses	Site Access	Planning	-7.00	Site access control, heritage impact assessment; consultation with Landowners	-5.83
Geophysical Surveys and Detailed Ground	Deterioration and damage to existing access roads and tracks	Transportation	Planning Operation	-8.00	Site access control; Demarcation of access tracks to be used	-5.00
Geophysical Surveys	Displacement of avifauna	Airborne survey	Planning and Construction	-17,50	<ul> <li>All personnel and contractors to undergo Environmental Awareness Training. A signed register of attendance must be kept for proof. Discussions are required on sensitive environmental receptors within the prospecting area to inform contractors and site staff of the presence of Red / Orange List species, their identification, conservation status and importance, biology, habitat requirements and management requirements;</li> <li>In the event that a bird strike of SCCs occur, all flights must be halted. Details pertaining to the strike must be reported to the EWT and ACSA bird strike programme (clairep@ewt.org.za) hereafter</li> </ul>	-10,50



NAME ACTIVITY	OF	POTENTIAL IMPACT	ASPECTS AFFECTED	PHASE In which impact is anticipated	SIGNIFICANCE if not mitigated	MITIGATION TYPE	SIGNIFICANCE if mitigated
						<ul> <li>advice from these stakeholders must be followed on how to proceed;</li> <li>Prospecting site footprints should be kept to a minimum;</li> <li>Schedule prospecting activities and operations during least sensitive periods, in order to avoid migration, nesting and breeding seasons of SCC;</li> <li>Outside lighting should be designed to minimize impacts on fauna. All outside lighting should be directed away from Very high and high sensitive areas. Fluorescent and mercury vapour lighting should be avoided and sodium vapour (yellow) lights should be used wherever possible;</li> <li>A qualified ECO must be on site when construction begins to identify species that will be directly disturbed and to relocate fauna/flora that are found during the prospecting activities;</li> <li>No trapping, killing or poisoning of any wildlife is to be allowed on site, including snakes, birds, lizards, frogs, insects or mammals;</li> <li>Rehabilitation of the disturbed areas existing in the prospecting area must be made a priority. Topsoil must also be utilised, and any disturbed area must be re-vegetated with plant and grass species which are endemic to this vegetation type; and</li> <li>The boreholes need to be sealed to ensure that no fauna species can fall in the drill hole.</li> </ul>	



NAME OF ACTIVITY	POTENTIAL IMPACT	ASPECTS AFFECTED	PHASE In which impact is anticipated	SIGNIFICANCE if not mitigated	MITIGATION TYPE	SIGNIFICANCE if mitigated
Site Clearance and establishment	Destruction of, and fragmentation of, portions of the vegetation community  (Clearance of vegetation)  Loss of CBA1, CBA2 and ESA and sections classed as high and highest biodiversity importance)	Prospecting areas	Construction Operation	-16,00	<ul> <li>Site establishment shall take place in an orderly manner and all amenities shall be installed before the onset of exploration;</li> <li>A method statement is required from the Contractor(s) that includes the layout of the prospecting camp, management of facilities and wastewater management during prospecting;</li> <li>The planning and design for the camp must ensure that there is a minimum impact on the environment;</li> <li>No permanent structures will be permitted at the camp.</li> <li>Buildings should preferably be pre-fabricated or constructed of re-usable/recyclable materials.</li> <li>All personnel and contractors to undergo Environmental Awareness Training. A signed register of attendance must be kept for proof. Discussions are required on sensitive environmental receptors within the prospecting area to inform contractors and site staff of the presence of Red / Orange List species, their identification, conservation status and importance, biology, habitat requirements and management requirements;</li> <li>Prospecting site footprints should be kept to a minimum;</li> <li>Schedule prospecting activities and operations during least sensitive periods, in order to avoid migration, nesting and breeding seasons of SCC;</li> </ul>	-9,63



NAME (	DF POTENTIAL IMPACT	ASPECTS AFFECTED	PHASE In which impact is anticipated	SIGNIFICANCE if not mitigated	MITIGATION TYPE	SIGNIFICANCE if mitigated
					<ul> <li>Clearing of vegetation should be minimized and avoided where possible. Maintain small patches of natural vegetation within the prospecting site to accelerate restoration and succession of cleared patches;</li> <li>When vegetation is cleared, hand cutting techniques should be used as far possible in order to avoid the use of heavy machinery;</li> <li>Construction vehicles must be restricted to existing roads and new pathways must be restricted;</li> <li>Prior and during vegetation clearance any larger fauna species noted should be given the opportunity to move away from the construction machinery</li> <li>Implement alien vegetation management;</li> <li>Ongoing identification of risks and impacts;</li> <li>Emergency preparedness; and</li> <li>Monitoring and review.</li> </ul>	
	Impact on potential burial grounds and graves; Impact on structures older than 60 years;	Prospecting areas	Construction Operation	-6,00	<ul> <li>Any graves or burial grounds that are identified should be demarcated and avoided with at least a 30m buffer zone adhering to the requirements of Section 36 of the NHRA and its regulations.</li> <li>Any structures that could be 60 years or older should be avoided with a buffer zone of at least 30m to prevent any damage or destruction as required by Section 34 of the NHRA.</li> </ul>	-4,33



NAME O ACTIVITY	POTENTIAL IMPACT	ASPECTS AFFECTED	PHASE In which impact is anticipated	SIGNIFICANCE if not mitigated	MITIGATION TYPE	SIGNIFICANCE if mitigated
					If any other heritage resources are identified SAHRA should be contacted and a qualified archaeologist appointed to evaluate the structures and make appropriate recommendation on mitigation	
	Impact on archaeological resources	Prospecting Areas	Construction	-7,00	<ul> <li>When physical prospecting (drilling) is planned an archaeologist must first visit and assess the areas of impact and make recommendations on any finds made.</li> <li>If stone artefacts are discovered during any phase of the proposed prospecting activities, either on the surface or exposed by additional excavations the Chance Find Protocol (which must be included in the Prospecting Work Program) must be implemented by the ECO in charge of the activities. As required by Section 35 of NHRA.</li> </ul>	-3,79
	Impact on palaeontological resources	Prospecting Areas	Construction	-15,00	<ul> <li>The EAP and ECO must be notified that the whole study area has a High Palaeontological Sensitivity. A "Chance Find Protocol" must be implemented during the proposed prospecting activities and incorporated in the PWP of this project.</li> <li>If fossil remains are discovered during any phase of construction, either on the surface or exposed by fresh excavations the Chance Find Protocol must be implemented by the ECO in charge of these developments. These discoveries ought to be secured (preferably in situ) and the ECO ought to alert SAHRA so that appropriate mitigation (e.g.</li> </ul>	-4,33



NAME OF ACTIVITY	POTENTIAL IMPACT	ASPECTS AFFECTED	PHASE In which impact is anticipated	SIGNIFICANCE if not mitigated	MITIGATION TYPE	SIGNIFICANCE if mitigated
					documented and collection) can be undertaken by a professional palaeontologist.	
	Displacement of faunal community (including possible threatened or protected species) due to habitat loss, disturbance (noise, dust and vibration) and/or direct mortalities;	Prospecting areas	Construction Operation Decommissioning	-10,50	<ul> <li>All personnel and contractors to undergo Environmental Awareness Training. A signed register of attendance must be kept for proof. Discussions are required on sensitive environmental receptors within the prospecting area to inform contractors and site staff of the presence of Red / Orange List species, their identification, conservation status and importance, biology, habitat requirements and management requirements;</li> <li>Prospecting site footprints should be kept to a minimum;</li> <li>Schedule prospecting activities and operations during least sensitive periods, in order to avoid migration, nesting and breeding seasons of SCC;</li> <li>Clearing of vegetation should be minimized and avoided where possible. Maintain small patches of natural vegetation within the prospecting site to accelerate restoration and succession of cleared patches;</li> <li>When vegetation is cleared, hand cutting techniques should be used as far possible in order to avoid the use of heavy machinery;</li> <li>Construction vehicles must be restricted to existing roads and new pathways must be restricted;</li> <li>Prior and during vegetation clearance any larger fauna species noted should be given the</li> </ul>	-8,75



NAME ACTIVITY	OF POTENT		ASPECTS AFFECTED	PHASE In which impact is anticipated	SIGNIFICANCE if not mitigated	MITIGATION TYPE	SIGNIFICANCE if mitigated
						<ul> <li>opportunity to move away from the construction machinery</li> <li>Implement alien vegetation management;</li> <li>Herpetofauna observed while rock sampling, should be carefully and safely removed to a suitable location beyond the extent of the development footprint by a suitably qualified environmental control officer (ECO) trained in the handling and relocation of animals.</li> <li>A qualified ECO must be on site when construction begins to identify species that will be directly disturbed and to relocate fauna/flora that are found during the prospecting activities.</li> <li>No trapping, killing or poisoning of any wildlife is to be allowed on site, including snakes, birds, lizards, frogs, insects or mammals.</li> <li>Rehabilitation of the disturbed areas existing in the prospecting area must be made a priority. Topsoil must also be utilised, and any disturbed area must be re-vegetated with plant and grass species which are endemic to this vegetation type.</li> </ul>	
	Pollutio Soils	n of	Prospecting areas	Construction Operation	-4.50	<ul> <li>A site plan of the camp must be provided indicating domestic waste areas, chemical storage areas, fuel storage area, site offices and placement of ablution facilities.</li> <li>No on-site accommodation will be allowed.</li> <li>All hazardous substances (e.g. fuel, grease, oil, brake fluid, hydraulic fluid) must be handled,</li> </ul>	-2.50



NAME ACTIVITY	OF	POTENTIAL IMPACT	ASPECTS AFFECTED	PHASE In which impact is anticipated	SIGNIFICANCE if not mitigated	MITIGATION TYPE	SIGNIFICANCE if mitigated
						stored and disposed of in a safe and responsible manner so as to prevent pollution of the environment or harm to people or animals.  The Contractor should inform all site staff to the use of supplied ablution facilities and under no circumstances shall indiscriminate excretion and urinating be allowed other than in supplied facilities.  The Contractor should supply sealable and properly marked domestic waste collection bins and all solid waste collected shall be disposed of at a licensed disposal facility.  Where a registered disposal facility is not available close to the prospecting area, the Contractor shall provide a method statement with regard to waste management. Under no circumstances may domestic waste be burned on site.  Any possible contamination of topsoil by hydrocarbons, concrete or concrete water must be avoided.  Appropriate measures must be implemented to prevent spillage and appropriate steps must be taken to prevent pollution in the event of a spill; and way that does not pose any danger of pollution even during times of high rainfall.  Adequate spill prevention and clean-up procedures should be developed and implemented during the prospecting activities.	



NAME ACTIVITY	OF	POTENTIAL IMPACT	ASPECTS AFFECTED	PHASE In which impact is anticipated	SIGNIFICANCE if not mitigated	MITIGATION TYPE	SIGNIFICANCE if mitigated
						<ul> <li>No storage of vehicles or equipment will be allowed outside of the designated prospecting area.</li> <li>Drip trays or any form of oil absorbent material must be placed underneath vehicles/machinery and equipment when not in use;</li> <li>No servicing of equipment on site unless absolutely necessary.</li> <li>Leaking equipment shall be repaired immediately or be removed from site to facilitate repair.</li> <li>The Contractor shall be in possession of an emergency spill kit that must be complete and available at all times on site.</li> <li>All vehicles and equipment must be well maintained to ensure that there are no oil or fuel leakages;</li> <li>All contaminated soil / yard stone shall be treated in situ or removed and be placed in containers;</li> <li>A specialist Contractor shall be used for the bioremediation of contaminated soil where the required remediation material and expertise is not available on site;</li> <li>Should any major spills of hazardous materials take place, such should be reported in terms of the Section 30 of the NEMA.</li> </ul>	



NAME ACTIVITY	OF	POTENTIAL IMPACT	ASPECTS AFFECTED	PHASE In which impact is anticipated	SIGNIFICANCE if not mitigated	MITIGATION TYPE	SIGNIFICANCE if mitigated
		Encroachment by alien invasive plant species	Prospecting areas	Construction Operation Rehabilitation	-7.00	<ul> <li>Clearing of vegetation should be minimized and avoided where possible. Maintain small patches of natural vegetation within the prospecting site to accelerate restoration and succession of cleared patches;</li> <li>Use of indigenous species for rehabilitation</li> <li>Rehabilitation of the disturbed areas existing in the prospecting area must be made a priority. Topsoil must also be utilised, and any disturbed area must be re-vegetated with plant and grass species which are endemic to this vegetation type;</li> <li>Rehabilitation efforts must be monitored by a suitably qualified ECO until adequate vegetation cover is achieved.</li> </ul>	-4,50
		Air Quality	Prospecting areas	Construction Operation	-4.50	<ul> <li>Clearing of vegetation should be minimized and avoided where possible. Maintain small patches of natural vegetation within the prospecting site to accelerate restoration and succession of cleared patches.</li> <li>Dust emission should be within acceptable levels and dust control mechanisms must be in place from start to the end of prospecting activities and must be strictly adhered to.</li> <li>Use of suitable dust suppression measures such as water spraying;</li> <li>All stockpiles of fine material must be covered;</li> </ul>	-2.50



NAME OF ACTIVITY	POTENTIAL IMPACT	ASPECTS AFFECTED	PHASE In which impact is anticipated	SIGNIFICANCE if not mitigated	MITIGATION TYPE	SIGNIFICANCE if mitigated
					Construction vehicles much be well serviced, in roadworthy condition and comply with speed limits.	
	Interference with existing land uses	Site Access	Planning Construction Operation	-7.00	Site access control, heritage impact assessment; consultation with Landowners	-5.83
Target Prospecting Boreholes & Widely Spaced Boreholes	Pollution and Compacting of Soils	Drilling	Construction Operation	-4.50	<ul> <li>A site plan of the camp must be provided indicating domestic waste areas, chemical storage areas, fuel storage area, site offices and placement of ablution facilities.</li> <li>All hazardous substances (e.g. fuel, grease, oil, brake fluid, hydraulic fluid) must be handled, stored and disposed of in a safe and responsible manner so as to prevent pollution of the environment or harm to people or animals.</li> <li>The Contractor should inform all site staff to the use of supplied ablution facilities and under no circumstances shall indiscriminate excretion and urinating be allowed other than in supplied facilities.</li> <li>The Contractor should supply sealable and properly marked domestic waste collection bins and all solid waste collected shall be disposed of at a licensed disposal facility.</li> <li>Where a registered disposal facility is not available close to the prospecting area, the Contractor shall provide a method statement with regard to waste</li> </ul>	-2.50



NAME ACTIVITY	OF	POTENTIAL IMPACT	ASPECTS AFFECTED	PHASE In which impact is anticipated	SIGNIFICANCE if not mitigated	MITIGATION TYPE	SIGNIFICANCE if mitigated
						<ul> <li>management. Under no circumstances may domestic waste be burned on site.</li> <li>Any possible contamination of topsoil by hydrocarbons, concrete or concrete water must be avoided.</li> <li>Appropriate measures must be implemented to prevent spillage and appropriate steps must be taken to prevent pollution in the event of a spill; and way that does not pose any danger of pollution even during times of high rainfall.</li> <li>Adequate spill prevention and clean-up procedures should be developed and implemented during the prospecting activities.</li> <li>No storage of vehicles or equipment will be allowed outside of the designated prospecting area.</li> <li>Drip trays or any form of oil absorbent material must be placed underneath vehicles/machinery and equipment when not in use;</li> <li>No servicing of equipment on site unless absolutely necessary.</li> <li>Leaking equipment shall be repaired immediately or be removed from site to facilitate repair.</li> <li>The Contractor shall be in possession of an emergency spill kit that must be complete and available at all times on site.</li> </ul>	



NAME (	OF	POTENTIAL IMPACT	ASPECTS AFFECTED	PHASE In which impact is anticipated	SIGNIFICANCE if not mitigated	MITIGATION TYPE	SIGNIFICANCE if mitigated
						<ul> <li>All vehicles and equipment must be well maintained to ensure that there are no oil or fuel leakages;</li> <li>All contaminated soil / yard stone shall be treated in situ or removed and be placed in containers;</li> <li>A specialist Contractor shall be used for the bioremediation of contaminated soil where the required remediation material and expertise is not available on site;</li> <li>Compacting of soil must be avoided as far as possible, and the use of heavy machinery must be restricted in areas outside of the proposed exploration sites to reduce the compaction of soils.</li> <li>Should any major spills of hazardous materials take place, such should be reported in terms of the Section 30 of the NEMA.</li> <li>An above ground drilling sump must be used to contain drilling mud in order to reduce surface and groundwater contamination. No earthen mud sumps are to be constructed and utilized;</li> <li>No prospecting boreholes should be drilled in the immediate vicinity of existing private boreholes;</li> <li>Soils in drilling areas where disturbances will be encountered must be stripped and stockpiled outside affected areas for use after completion of the drilling program.</li> </ul>	



NAME OF ACTIVITY	POTENTIAL IMPACT	ASPECTS AFFECTED	PHASE In which impact is anticipated	SIGNIFICANCE if not mitigated	MITIGATION TYPE	SIGNIFICANCE if mitigated
					Topsoil must be adequately stripped to the correct depth and stored separately from subsoils;	
	Impacts on surface water features	Drilling	Construction Operation Decommissioning	-6.50	<ul> <li>No invasive prospecting activities to be undertaken within 150m of a watercourse.</li> <li>To reduce the risk of the drilling activities having a negative impact on any existing groundwater user (i.e. boreholes) and surface water that may be linked to groundwater, a detailed hydrocensus, followed by a geohydrological assessment would be required for the exploration area. The geohydrological report must include a risk assessment (sourcepathway-receptor) of every drill site with nearby boreholes / springs and surface water features in mind.</li> <li>Should any watercourse be affected, then the necessary water use licences should be obtained from the Department of Water and Sanitation.</li> <li>No ablution of site laydown areas are to be located within 150m of a watercourse.</li> <li>Any possible contamination of watercourses by hydrocarbons, concrete or concrete water must be avoided.</li> <li>Should any major spills of hazardous materials take place, such should be reported in terms of the Section 30 of the NEMA.</li> </ul>	-4.50
	Groundwater:	Drilling	Construction	-10.50	The following mitigation measures should be implemented as standard during the prospecting	-6.75



NAME OF ACTIVITY	POTENTIAL IMPACT	ASPECTS AFFECTED	PHASE In which impact is anticipated	SIGNIFICANCE if not mitigated	MITIGATION TYPE	SIGNIFICANCE if mitigated
	Degradation of aquifers  Impacts on existing groundwater users		Operation Decommissioning		<ul> <li>phase in order to limit the impact on groundwater resources:</li> <li>Ensure vehicles and equipment are in good working order.</li> <li>Place oil traps under stationary machinery, only re-fuel machines at fuelling station, construct structures to trap fuel spills at a fuelling station, immediately clean oil and fuel spills and dispose contaminated material (soil, etc.) at licensed sites only.</li> <li>Ensure that good housekeeping rules are applied.</li> <li>A procedure for the storage, handling and transport of different hazardous materials must be drawn up and strictly enforced.</li> <li>Implement and follow water saving procedures and methodologies.</li> <li>If boreholes are to be drilled to supply water for the staff or drilling processes;</li> <li>Ensure the location of the borehole/s is selected to prevent a negative effect on the groundwater levels of existing boreholes.</li> <li>Ensure the abstraction from the borehole/s is determined scientifically to prevent over abstraction.</li> <li>Liaise with potentially affected groundwater water users and monitor any potential impact.</li> <li>The distance between a planned exploration drill hole and a privately owned borehole is important to note, as it also affects the distance (pathway) that any</li> </ul>	



NAME ACTIVITY	OF	POTENTIAL IMPACT	ASPECTS AFFECTED	PHASE In which impact is anticipated	SIGNIFICANCE if not mitigated	MITIGATION TYPE	SIGNIFICANCE if mitigated
						potential pollutant must migrate to reach the borehole  Monitoring of the groundwater quality during and after activities are completed.  Portable chemical toilets must be used during the exploration phase.  Mud pits (if to be used) must be lined and properly covered with impermeable material after completion of exploration boreholes  Cap and seal all exploration boreholes to prevent surface water from entering the borehole.  It is not currently known whether groundwater from boreholes is considered to be utilised during the prospecting phase. It is anticipated that water will be brought onto site and trucked to the identified drill sites.  During exploration drilling the following information must be recorded and reported on:  Aquifer type;  Depths to first water strike;  Depths to deeper water zones;  Salinity of water strike zones (EC measurement with field probe);  Strike yields;  Standing water level (allow several hours after completion); and  Hole completion details (e.g. cement / bentonite plug, backfill material, bore cap, bore number and coordinates).  Once the drilling sites are identified and prior to any invasive prospecting work, a detailed hydrocensus must of the entire application area	



NAME (	OF	POTENTIAL IMPACT	ASPECTS AFFECTED	PHASE In which impact is anticipated	SIGNIFICANCE if not mitigated	MITIGATION TYPE	SIGNIFICANCE if mitigated
						<ul> <li>be completed by a geohydrologist / geohydrological technician who has experience in the collection of geosite data, as prescribed by the DWS.</li> <li>A detailed geohydrological assessment of expected aquifers is required prior to any invasive exploration work.</li> <li>To reduce the risk of the drilling activities having a negative impact on any existing groundwater user (i.e. boreholes) and surface water that may be linked to groundwater, a detailed hydrocensus, followed by a geohydrological assessment would be required for the exploration area. The geohydrological report must include a risk assessment (source-pathway-receptor) of every drill site with nearby boreholes / springs and surface water features in mind.</li> <li>A qualified geohydrologist must form part of the exploration project team during drilling phases to provide the necessary input and scientific support in terms of preventing / mitigating degradation of aquifers.</li> <li>A Geohydrological Management Plan (GMP) can be compiled for the Jaagers Plaat Area once a hydrocensus has been completed, also taking cognisance of the specific drilling positions and potential receptors.</li> <li>Site specific information / instructions that will ultimately have to be included in the final GMP and overseen by an experienced and qualified geohydrologist (Pr. Sci. Nat. registered) must include:</li> </ul>	



NAME ACTIVITY	OF POT	ENTIAL ACT	ASPECTS AFFECTED	PHASE In which impact is anticipated	SIGNIFICANCE if not mitigated	MITIGATION TYPE	SIGNIFICANCE if mitigated
						<ul> <li>A description of the expected geological formations that will be penetrated and the expected aquifer characteristics associated with each geological formation – depth of the borehole will dictate the potential risks;</li> <li>Expected water qualities of each aquifer (associated with the different geological formations) that will be penetrated – depth of the exploration borehole will dictate the potential risks;</li> <li>An assessment of the potential degradation of the aquifers should variable water qualities mix;</li> <li>Surrounding groundwater users and the protection thereof: positions of boreholes, depths, abstraction rates, water quality and dependency of the owner of his/her borehole.</li> </ul>	
	Nois	se	Drilling	Construction Operation	-3.75	<ul> <li>Noise-generating activities associated with construction activities should be kept to a minimum.</li> <li>Local residents (landowners and directly adjacent landowners) should be notified of any potentially noisy activities or work and these activities should be undertaken at reasonable times of the day. This work should not take place at night or on weekends;</li> <li>Compliance with the appropriate legislation/ any local by-laws and regulations regarding the generation of noise must be adhered to.</li> <li>Noises that could cause a major disturbance should only be carried out in areas located in close proximity to communities and/or</li> </ul>	-2.50



NAME ACTIVITY	OF	POTENTIAL IMPACT	ASPECTS AFFECTED	PHASE In which impact is anticipated	SIGNIFICANCE if not mitigated	MITIGATION TYPE	SIGNIFICANCE if mitigated
						residences during normal working hours. Should noise-generating activities have to occur at night communities and/or landowners in the vicinity of the drilling should be warned about the noise well in advance and the activities should be kept to a minimum.  • Awareness training should be provided to construction staff on safety, health and environmental matters.  • Provide appropriate Personal Protective Equipment (PPE) where required.  • Compliance with the Occupational Health and Safety Act (Act No. 85 of 1993) and associated regulations.  • The Applicant and Contractor must ensure that he/she has the contact details of the nearest emergency rooms (hospitals) to the site, of both private and public hospitals.	
		Impact on palaeontological resources	Prospecting Areas	Construction	-15,00	<ul> <li>The EAP and ECO must be notified that the whole study area has a High Palaeontological Sensitivity. A "Chance Find Protocol" must be implemented during the proposed prospecting activities and incorporated in the PWP of this project.</li> <li>If fossil remains are discovered during any phase of construction, either on the surface or exposed by fresh excavations the Chance Find Protocol must be implemented by the ECO in charge of these developments. These discoveries ought to be secured (preferably in situ) and the ECO ought</li> </ul>	-4,33



NAME OF ACTIVITY	POTENTIAL IMPACT	ASPECTS AFFECTED	PHASE In which impact is anticipated	SIGNIFICANCE if not mitigated	MITIGATION TYPE	SIGNIFICANCE if mitigated
					to alert SAHRA so that appropriate mitigation (e.g. documented and collection) can be undertaken by a professional palaeontologist.	
Ablutions - Chemical Toilets	Impacts on surface water features	Drilling	Construction Operation Decommissioning	-6.50	<ul> <li>No invasive prospecting activities to be undertaken within 150m of a watercourse.</li> <li>To reduce the risk of the drilling activities having a negative impact on any existing groundwater user (i.e. boreholes) and surface water that may be linked to groundwater, a detailed hydrocensus, followed by a geohydrological assessment would be required for the exploration area. The geohydrological report must include a risk assessment (sourcepathway-receptor) of every drill site with nearby boreholes / springs and surface water features in mind.</li> <li>Should any watercourse be affected, then the necessary water use licences should be obtained from the Department of Water and Sanitation.</li> <li>No ablution of site laydown areas are to be located within 150m of a watercourse.</li> <li>Any possible contamination of watercourses by hydrocarbons, concrete or concrete water must be avoided.</li> <li>Should any major spills of hazardous materials take place, such should be reported in terms of the Section 30 of the NEMA.</li> </ul>	-4.50



NAME OF ACTIVITY	POTENTIAL IMPACT	ASPECTS AFFECTED	PHASE In which impact is anticipated	SIGNIFICANCE if not mitigated	MITIGATION TYPE	SIGNIFICANCE if mitigated
Temporary Fuel storage	Pollution and compacting of Soils	Drilling	Construction Operation	-4.50	<ul> <li>A site plan of the camp must be provided indicating domestic waste areas, chemical storage areas, fuel storage area, site offices and placement of ablution facilities.</li> <li>All hazardous substances (e.g. fuel, grease, oil, brake fluid, hydraulic fluid) must be handled, stored and disposed of in a safe and responsible manner so as to prevent pollution of the environment or harm to people or animals.</li> <li>The Contractor should inform all site staff to the use of supplied ablution facilities and under no circumstances shall indiscriminate excretion and urinating be allowed other than in supplied facilities.</li> <li>The Contractor should supply sealable and properly marked domestic waste collection bins and all solid waste collected shall be disposed of at a licensed disposal facility.</li> <li>Where a registered disposal facility is not available close to the prospecting area, the Contractor shall provide a method statement with regard to waste management. Under no circumstances may domestic waste be burned on site.</li> <li>Any possible contamination of topsoil by hydrocarbons, concrete or concrete water must be avoided.</li> <li>Appropriate measures must be implemented to prevent spillage and appropriate steps must be taken to prevent pollution in the event of a spill;</li> </ul>	-2.50



NAME (	OF	POTENTIAL IMPACT	ASPECTS AFFECTED	PHASE In which impact is anticipated	SIGNIFICANCE if not mitigated	MITIGATION TYPE	SIGNIFICANCE if mitigated
						<ul> <li>and way that does not pose any danger of pollution even during times of high rainfall.</li> <li>Adequate spill prevention and clean-up procedures should be developed and implemented during the prospecting activities.</li> <li>No storage of vehicles or equipment will be allowed outside of the designated prospecting area.</li> <li>Drip trays or any form of oil absorbent material must be placed underneath vehicles/machinery and equipment when not in use;</li> <li>No servicing of equipment on site unless absolutely necessary.</li> <li>Leaking equipment shall be repaired immediately or be removed from site to facilitate repair.</li> <li>The Contractor shall be in possession of an emergency spill kit that must be complete and available at all times on site.</li> <li>All vehicles and equipment must be well maintained to ensure that there are no oil or fuel leakages;</li> <li>All contaminated soil / yard stone shall be treated in situ or removed and be placed in containers;</li> <li>A specialist Contractor shall be used for the bioremediation of contaminated soil where the required remediation material and expertise is not available on site;</li> </ul>	



NAME OF ACTIVITY	POTENTIAL IMPACT	ASPECTS AFFECTED	PHASE In which impact is anticipated	SIGNIFICANCE if not mitigated	MITIGATION TYPE	SIGNIFICANCE if mitigated
					<ul> <li>Compacting of soil must be avoided as far as possible, and the use of heavy machinery must be restricted in areas outside of the proposed exploration sites to reduce the compaction of soils.</li> <li>Should any major spills of hazardous materials take place, such should be reported in terms of the Section 30 of the NEMA.</li> </ul>	
	Degradation of aquifers  Impacts on existing groundwater users;	Drilling	Construction Operation	-8.25	<ul> <li>Ensure vehicles and equipment are in good working order.</li> <li>Place oil traps under stationary machinery, only re-fuel machines at fuelling station, construct structures to trap fuel spills at a fuelling station, immediately clean oil and fuel spills and dispose contaminated material (soil, etc.) at licensed sites only.</li> <li>Ensure that good housekeeping rules are applied.</li> <li>A procedure for the storage, handling and transport of different hazardous materials must be drawn up and strictly enforced.</li> </ul>	-4.08
Creation of access roads	Destruction of, and fragmentation of, portions of the vegetation community	Transportation	Construction Operation	-16,00	<ul> <li>No indiscriminate driving in natural areas.</li> <li>Demarcation of access tracks to be used</li> <li>Construction vehicles must be restricted to existing roads and new pathways must be restricted.</li> </ul>	-9,63



NAME OF ACTIVITY	POTENTIAL IMPACT	ASPECTS AFFECTED	PHASE In which impact is anticipated	SIGNIFICANCE if not mitigated	MITIGATION TYPE	SIGNIFICANCE if mitigated
	Loss of CBA1, CBA2 and ESA and sections of area classed as high and highest biodiversity importance			-14,00	<ul> <li>Prospecting site footprints should be kept to a minimum.</li> <li>Rehabilitation of any disturbed areas due to prospecting.</li> </ul>	-10,50
	Displacement of faunal community (including possible threatened or protected species) due to habitat loss, disturbance (noise, dust and vibration) and/or direct mortalities;	Transportation	Construction Operation	-10,50	<ul> <li>All personnel and contractors to undergo         Environmental Awareness Training. A signed         register of attendance must be kept for proof.         Discussions are required on sensitive         environmental receptors within the prospecting         area to inform contractors and site staff of the         presence of Red / Orange List species, their         identification, conservation status and         importance, biology, habitat requirements and         management requirements;</li> <li>Prospecting site footprints should be kept to a         minimum;</li> <li>Schedule prospecting activities and operations         during least sensitive periods, in order to avoid         migration, nesting and breeding seasons of SCC;</li> <li>Clearing of vegetation should be minimized and         avoided where possible. Maintain small patches         of natural vegetation within the prospecting site         to accelerate restoration and succession of         cleared patches;</li> </ul>	-8,75



NAME OF ACTIVITY	POTENTIAL IMPACT	ASPECTS AFFECTED	PHASE In which impact is anticipated	SIGNIFICANCE if not mitigated	MITIGATION TYPE	SIGNIFICANCE if mitigated
					<ul> <li>When vegetation is cleared, hand cutting techniques should be used as far possible in order to avoid the use of heavy machinery;</li> <li>Construction vehicles must be restricted to existing roads and new pathways must be restricted;</li> <li>Prior and during vegetation clearance any larger fauna species noted should be given the opportunity to move away from the construction machinery</li> <li>Implement alien vegetation management;</li> <li>Herpetofauna observed while rock sampling, should be carefully and safely removed to a suitable location beyond the extent of the development footprint by a suitably qualified environmental control officer (ECO) trained in the handling and relocation of animals.</li> <li>A qualified ECO must be on site when construction begins to identify species that will be directly disturbed and to relocate fauna/flora that are found during the prospecting activities.</li> <li>No trapping, killing or poisoning of any wildlife is to be allowed on site, including snakes, birds, lizards, frogs, insects or mammals.</li> <li>Rehabilitation of the disturbed areas existing in the prospecting area must be made a priority. Topsoil must also be utilised, and any disturbed area must be re-vegetated with plant and grass</li> </ul>	



NAME OF ACTIVITY	POTENTIAL IMPACT	ASPECTS AFFECTED	PHASE In which impact is anticipated	SIGNIFICANCE if not mitigated	MITIGATION TYPE	SIGNIFICANCE if mitigated
					species which are endemic to this vegetation type.	
Undertake closure and rehabilitation as per the annual and final rehabilitation plan	Encroachment by alien invasive plant species  Abandonment of construction equipment  Appropriate waste removal and documentation thereof	Rehabilitation	Operation Rehabilitation	-7.00	<ul> <li>Only indigenous plant species must be used during revegetation of disturbed areas, a plant specialist must be consulted for this purpose.</li> <li>Topsoil must also be utilised, and any disturbed area must be re-vegetated with plant and grass species which are endemic to this vegetation type;</li> <li>Any excess or waste material or chemicals, including drilling muds etc. must be removed from the site and must preferably be recycled (e.g. oil and other hydrocarbon waste products).</li> <li>Any waste materials or chemicals that cannot be recycled must be disposed of at a suitably licensed waste facility.</li> <li>Restoration and rehabilitation of disturbed areas must be implemented as soon as prospecting activities are completed;</li> <li>Sites must be restored to the original condition with vegetation cover (where applicable) equalling the surrounding vegetation cover.</li> <li>No permanent structures will be permitted at the camp;</li> <li>All structure footprints to be rehabilitated and landscaped after prospecting is complete;</li> <li>All debris and contaminated soils must be removed and suitably disposed of.</li> </ul>	-4,50



NAME OF ACTIVITY	POTENTIAL IMPACT	ASPECTS AFFECTED	PHASE In which impact is anticipated	SIGNIFICANCE if not mitigated	MITIGATION TYPE	SIGNIFICANCE if mitigated
					<ul> <li>Contours and natural surrounding must be reformed;</li> <li>Natural drainage patterns must be restored.</li> <li>All surface infrastructure on site must be removed;</li> <li>Temporary access routes/roads must be suitably rehabilitated; and</li> <li>Sites must be monitored by the ECO (including relevant specialist's inputs if, necessary) for adequate rehabilitation until the desired rehabilitation objectives have been achieved.</li> <li>The boreholes need to be sealed to ensure that no fauna species can fall in the drill hole.</li> <li>During decommissioning, compacted surfaces should be broken-up and covered with brush, leaf litter or reseeded with site specific grass species.</li> </ul>	
Monitoring of rehabilitation efforts	Erosion due to improper rehabilitation	Closure and Rehabilitation	Rehabilitation Post- rehabilitation	-5.25	<ul> <li>The post-operational monitoring and management period following decommissioning of prospecting activities must be implemented by a suitable qualified independent party for a minimum of one (1) year unless otherwise specified by the competent authority.</li> <li>The monitoring activities during this period will include but not be limited to:</li> <li>Biodiversity monitoring; and</li> <li>Re-vegetation of disturbed areas where required.</li> </ul>	-2.50



NAME ACTIVITY	OF	POTENTIAL IMPACT	ASPECTS AFFECTED	PHASE In which impact is anticipated	SIGNIFICANCE if not mitigated	MITIGATION TYPE	SIGNIFICANCE if mitigated
						<ul> <li>Provision must be made to monitor any unforeseen impact that may arise as a result of the proposed prospecting activities and incorporated into post closure monitoring and management.</li> <li>Restoration success should be monitored through a follow-up site visit during the next growing season in order to identify remedial actions</li> </ul>	



# 9 **SUMMARY OF SPECIALIST REPORTS**

Specialist study undertaken	Recommendations of Specialist Report	Specialist Recommendations that have been included in the EIA Report (Mark with X where applicable	Reference to the applicable section of the Report where Specialist recommendations have been included.
Heritage Impact Assessment	The desktop-based screening assessment conducted by PGS of the proposed Jaagers Plaats Prospecting Application area, identified several heritage features depicted on the historic topographic maps, as well as further possible heritage features visible on the satellite imagery of the study area.	X	Section 6.4 and 8
	In total, 30 potential heritage features were identified in the location of the study area as depicted on the topographical maps. The majority are depicted as several single structures and groups of structures. Since the first edition of the topographic maps for the area date to between 1972-73, the potential heritage features are likely to be 47/48 years or older. The identification of the features will have to be confirmed during the field work phase.		
	Objects depicted include structures representing homesteads, farmsteads, kraals and possible graves. Observation of the previous heritage reports has shown that Stone Age artefact scatters are in quite common abundance in the surrounding areas. This factor needs to be held in consideration regarding any of the alternatives.		
	Several previous heritage studies undertaken in the area did identify a few isolated historical structures or farmsteads and graves or burial grounds that date to the historical period (Fourie 2016; Fourie 2017; Webley L & Halkett, D. 2012). This is in addition to the structures depicted on the historic topographic map sheets dating to 1972 and 1973.		
	No burial grounds or graves are depicted on the historical topographic maps for the study area. However, it is possible that unknown burial grounds and graves are present. Burial grounds and graves have high heritage significance and are given a Grade IIIA significance rating in accordance with the system described in Section 9.1 of this document.		
	The impact of the proposed activities on burial grounds and graves is rated as LOW negative significance before mitigation, but with the implementation of the required mitigation measures the post-mitigation impact would be LOW negative. The impact of the proposed prospecting activities on potential historical structures is rated as MODERATE negative significance before mitigation and with the implementation of the mitigation measures the impact significance is reduced to LOW negative.		



Specialist study undertaken	Recommendations of Specialist Report	Specialist Recommendations that have been included in the EIA Report (Mark with X where applicable	Reference to the applicable section of the Report where Specialist recommendations have been included.
	Demarcate burial grounds and graves with a 50-meter buffer and avoid them. Any identified historical structures should be avoided with a buffer of 30m to avoid damage during the prospecting activities.		
	It is the specialists considered opinion that the overall impact of the development, on the potential heritage resources identified during this report, is seen as acceptably low after the recommendations have been implemented and therefore, impacts can be mitigated to acceptable levels allowing for the development to be authorised.		
	In the event that heritage resources are discovered during site clearance, construction activities must stop and a qualified archaeologist must be appointed to evaluate and make recommendations on mitigation measures.		
Palaeontological Impact Assessment	Banzai Environmental was appointed to do a Palaeontological Desktop Assessment and found that:  The proposed prospecting application area is mainly underlain by the Kalahari and Prince Albert Formations with isolated outcrops of Karoo Dolerite and Whitehill Formation.  According to the PalaeoMap of South African Heritage Resources Information System the Palaeontological Sensitivity of the Kalahari Group is low, the igneous rocks of the Bushmanland and Karoo Dolerite is insignificant or zero while the Ecca sediments of the Karoo Supergroup have a high Paleontological Sensitivity. The impact of the proposed activities on palaeontological resources is rated as MODRATE negative significance before mitigation and with the implementation of the mitigation measures the impact significance is reduced to LOW negative. Previous studies	X	Section 6.4 and 8
	conducted in the surroundings of the study area have identified a number of archaeological sites. These include Stone Age (ESA, MSA and LSA) sites including find spots, surface scatters and rock art sites.  The impact of the proposed project on potential archaeological resources is rated as MODERATE negative significance before mitigation and with the implementation of the mitigation measures the impact significance is reduced to LOW negative		



Specialist study undertaken	Recommendations of Specialist Report	Specialist Recommendations that have been included in the EIA Report (Mark with X where applicable	Reference to the applicable section of the Report where Specialist recommendations have been included.
	When physical prospecting is planned an archaeologist must first visit and assess the areas of impact and make recommendations on any finds made.  A "Chance Find Protocol" must be implemented during the proposed prospecting activities and incorporated in the PWP of this project.		
Hydrogeological Risk Assessment	According to Vegter and Seymore (1995), the majority of the area (eastern half of the area) can be considered having a low groundwater potential of <10 %. The eastern parts of the area have a groundwater potential of 10 – 20%. These percentages indicate the probability of drilling a successful borehole (yield > 2 L/s). DWS initiated a project in 2003, referred to as the Groundwater Resource Assessment Phase 2 (GRA 2) and focussed on the quantification of the groundwater resources of South Africa on a national scale. The project included the quantification of recharge, storage and sustainable yield of the aquifer systems throughout South Africa. The expected average groundwater exploitation potential (AGEP) in the Jaagers Plaat area is < 2500 m³/km²/annum.  Based on the Aquifer Classification Map (Vegter), the aquifer is classified as a poor aquifer region – therefore being a low to negligible yielding aquifer system of moderate to poor water quality. These aquifers can be fractured or potentially fractured rocks which do not have a high permeability, or other formations with variable permeability. The Jaagers Plaat Area falls entirely within the Lower Orange WMA (SRK, 2019).  The EWR report of 2016 covers the Lower Orange WMA and from this report, the following information is deemed relevant to the Jaagers Plaat Area:  The Jaagers Plaat Area have an estimated 30 – 60 % dependency on groundwater	X	Section 6.4 and 8



Specialist study undertaken	Recommendations of Specialist Report	Specialist Recommendations that have been included in the EIA Report (Mark with X where applicable	Reference to the applicable section of the Report where Specialist recommendations have been included.
	(i.e. domestic use, irrigation, stock watering, bulk supply, mining).		
	• Jaagers Plaat Area falls entirely with the D53F Quaternary Catchment and can be described as "poor groundwater quality from marine sediments." A data search on the NGA revealed 80 existing boreholes within the application area. Potential impacts that have been identified with regard to geohydrology are degradation of aquifers, impacts on existing groundwater users and impacts on surface water features. Proposed mitigation measures include undertaking a detailed hydrocensus to include surface water features. Once the exact drilling positions are known and the hydrocensus completed, the geohydrological report must be updated and must include an assessment of potential aquifers that could be penetrated by the drilling and whether mixing the water of these aquifers can lead to degradation of any of the aquifers penetrated.		
Biodiversity Assessment	Based on the desktop ecological review the habitat is still regarded to be in a largely natural condition and will provide habitat for a number of faunal species, including some threatened species. A number of Species of Conservation Concern (SCC) are expected to occur in the area, based on the overall unique habitat the number of endemic species is also high, this increases the importance of the area as a habitat. Majority of the area has a low sensitivity, while the areas classed as Critical Biodiversity Area 1 (CBA) has a very high sensitivity and the CBA2 as well as the Ecological Support Area (ESA) has a high sensitivity.	X	Section 6.4 and 8
	• Based on the Terrestrial CBA1 map, majority of the prospecting area fall in an area classified as "Other Natural Area", with small sections of CBA1, CBA2, and ESA;		
	• The proposed project was superimposed on the terrestrial ecosystem threat status spatial data. According to this, the prospecting area falls across one ecosystem, which are listed as Least Threatened (LT);		
	• The prospecting area was superimposed on the ecosystem protection level map to assess the protection status of terrestrial ecosystems associated with the development. Based on this the terrestrial ecosystems associated with the proposed prospecting area is rated as not protected;		



Specialist study undertaken	Recommendations of Specialist Report	Recommendations that have been included in the EIA Report (Mark with X where applicable	Reference to the applicable section of the Report where Specialist recommendations have been included.
	• The project area is situated across three vegetation types; Bushmanland Arid Grassland (LT), Bushmanland Basin Shrubland (LT), and Bushmanland Vloere (LT);		
	• Based on the Plants of Southern Africa database, 599 plant species are expected to occur in the prospecting area. Of the 599-plant species, 3 species are listed as being SCC;		
	• Based on the South African Bird Atlas Project, Version 2 (SABAP2) database 133 bird species are expected to occur in the vicinity of the prospecting area of which twelve (12) species are listed as SCC either on a regional scale or international scale;		
	• Fifty-six mammal species are expected of which 5 are SCCs, while 47 reptile species are expected and one is a SCC; and		
	The Bitterputs Conservation Area IBA can be found approximately 35km form the prospecting area. This IBA is found 65km south west of Pofadder. Two species that are found in this IBA and not in many other places is the globally threatened Red Lark Calendulauda burra and the near-threatened Sclater's Lark Spizocorys sclateri (Birdlife, 2015). Other globally threatened species in this IBA are Kori Bustard and Ludwig's Bustard. Regionally threatened species include Karoo Korhaan. Restricted-range and biome-restricted species are Stark's Lark Spizocorys starki, Karoo Long-billed Lark Certhilauda subcoronata, Black-eared Sparrow-lark Eremopterix australis, Tractrac Chat Cercomela tractrac, Sickle-winged Chat C. sinuata, Karoo Chat C. schlegelii, Karoo Eremomela Eremomela gregalis, Cinnamon-breasted Warbler Euryptila subcinnamomea and Black-headed Canary Serinus alario (Birdlife, 2015). This list might vary from the list above as the area in which the IBA falls has not been assessed by SABABP2.		
	<ul> <li>Majority of the impacts had a moderate rating prior to mitigations, which were then decreased once mitigations are implemented.</li> <li>The focus of mitigation measures should be to reduce the significance of potential impacts associated with the prospecting and thereby to:</li> <li>Prevent the unnecessary destruction of, and fragmentation, of the vegetation community (including areas classified as CBA1, CBA2, ESA and sections classed as high and highest biodiversity importance);</li> <li>Prevent the loss of the faunal community (including potentially occurring species of conservation</li> </ul>		



Specialist study undertaken	Recommendations of Specialist Report	Specialist Recommendations that have been included in the EIA Report (Mark with X where applicable	Reference to the applicable section of the Report where Specialist recommendations have been included.
	concern) associated with these vegetation communities; and  • Limiting the construction area to the defined prospecting areas and only impacting those areas where it is unavoidable to do so otherwise.  The impacts of the proposed prospecting activity have been rated as medium to low significance prior to implementation of the mitigation measures and a majority of the impacts are reduced to low significance post mitigation.		



# 10 ENVIRONMENTAL IMPACT STATEMENT

## **10.1 SUMMARY OF KEY FINDINGS**

A summary of the key findings of the environmental impact assessment is outlined below.

- Based on the desktop ecological review the habitat is still regarded to be in a largely natural condition and will provide habitat for a number of faunal species, including some threatened species. A number of Species of Conservation Concern (SCC) are expected to occur in the area, based on the overall unique habitat the number of endemic species is also high, this increases the importance of the area as a habitat. Majority of the area has a low sensitivity, while the areas classed as Critical Biodiversity Area 1 (CBA) has a very high sensitivity and the CBA2 as well as the Ecological Support Area (ESA) has a high sensitivity.
- Based on the Terrestrial CBA1 map, majority of the prospecting area fall in an area classified as "Other Natural Area", with small sections of CBA1, CBA2, and ESA;
- The proposed project was superimposed on the terrestrial ecosystem threat status spatial data.
   According to this, the prospecting area falls across one ecosystem, which are listed as Least Threatened (LT);
- The prospecting area was superimposed on the ecosystem protection level map to assess the protection status of terrestrial ecosystems associated with the development. Based on this the terrestrial ecosystems associated with the proposed prospecting area is rated as not protected;
- The project area is situated across three vegetation types; Bushmanland Arid Grassland (LT), Bushmanland Basin Shrubland (LT), and Bushmanland Vloere (LT);
- Based on the Plants of Southern Africa database, 599 plant species are expected to occur in the prospecting area. Of the 599-plant species, 3 species are listed as being SCC;
- Based on the South African Bird Atlas Project, Version 2 (SABAP2) database 133 bird species are
  expected to occur in the vicinity of the prospecting area of which twelve (12) species are listed as SCC
  either on a regional scale or international scale;
- Fifty-six mammal species are expected of which 5 are SCCs, while 47 reptile species are expected and one is a SCC; and
- The Bitterputs Conservation Area IBA can be found approximately 35km form the prospecting area. This IBA is found 65km south west of Pofadder. Two species that are found in this IBA and not in many other places is the globally threatened Red Lark *Calendulauda burra* and the near-threatened Sclater's Lark *Spizocorys sclateri* (Birdlife, 2015). Other globally threatened species in this IBA are Kori Bustard and Ludwig's Bustard. Regionally threatened species include Karoo Korhaan. Restricted-range and biome-restricted species are Stark's Lark *Spizocorys starki*, Karoo Long-billed Lark *Certhilauda subcoronata*, Black-eared Sparrow-lark *Eremopterix australis*, Tractrac Chat *Cercomela tractrac*, Sicklewinged Chat *C. sinuata*, Karoo Chat *C. schlegelii*, Karoo Eremomela *Eremomela gregalis*, Cinnamonbreasted Warbler *Euryptila subcinnamomea* and Black-headed Canary *Serinus alario* (Birdlife, 2015). This list might vary from the list above as the area in which the IBA falls has not been assessed by SABABP2.
- Majority of the impacts had a moderate rating prior to mitigations, which were then decreased once mitigations are implemented.
- In total, 30 potential heritage features were identified in the location of the study area. The majority are depicted as several single structures and groups of structures. Since the first edition of the topographic maps for the area date to between 1972-73, the potential heritage features are likely to



be 47/48 years or older. No burial grounds or graves are depicted on the historical topographic maps for the study area. However, it is possible that unknown burial grounds and graves are present. The identification of the features will have to be confirmed during the field work phase.

- The area is mainly underlain by the Kalahari Formation with isolated areas of the Dwyka Group, Karoo Dolerite and Prince Albert Formation. According to the Palaeosensitivity Map available on the South African Heritage Resources Information System database (SAHRIS), the Palaeontological Sensitivity of the Kalahari Group is rated as Low, the igneous rocks of the Bushmanland and Karoo Dolerite are rated Insignificant or zero, while the Ecca sediments of the Karoo Supergroup have a high Palaeontological Sensitivity.
- According to Vegter and Seymore (1995), the majority of the area (eastern half of the area) can be considered having a low groundwater potential of <10 %. The eastern parts of the area have a groundwater potential of 10 20%. These percentages indicate the probability of drilling a successful borehole (yield > 2 L/s). DWS initiated a project in 2003, referred to as the Groundwater Resource Assessment Phase 2 (GRA 2) and focussed on the quantification of the groundwater resources of South Africa on a national scale. The project included the quantification of recharge, storage and sustainable yield of the aquifer systems throughout South Africa. The expected average groundwater exploitation potential (AGEP) in the Jaagers Plaat area is < 2500 m3/km2/annum.</li>
- Based on the Aquifer Classification Map (Vegter), the aquifer is classified as a poor aquifer region –
  therefore being a low to negligible yielding aquifer system of moderate to poor water quality. These
  aquifers can be fractured or potentially fractured rocks which do not have a high permeability, or other
  formations with variable permeability. The Jaagers Plaat Area falls entirely within the Lower Orange
  WMA (SRK, 2019).
- The EWR report of 2016 covers the Lower Orange WMA and from this report, the following information is deemed relevant to the Jaagers Plaat Area:
- The Jaagers Plaat Area have an estimated 30 60 % dependency on groundwater (i.e. domestic use, irrigation, stock watering, bulk supply, mining).
- Jaagers Plaat Area falls entirely with the D53F Quaternary Catchment and can be described as "poor groundwater quality from marine sediments."
- A data search on the NGA revealed 80 existing boreholes within the application area.

#### Key findings for the socio-economic environment

- The proposed prospecting activity will affect current land uses such as livestock grazing. The proposed
  properties are situated mainly south of the R358 tar road from Pofadder to Nuwerus. Several farm
  roads and servitude gravel roads cross these properties. Existing power lines are also situated across
  these properties.
- Consultation with the community and landowners will be conducted in order to capture any comments
  or concerns regarding the proposed activities and to ensure the community and landowners are kept
  informed and allowed to raise issues. The concerns raised will be included in the final BAR.
- The potential exists for a group of unfamiliar workers to enter the project area during the prospecting
  activities. This impact could potentially affect the local communities, however the impact will be
  minimal as people on site will be limited to the Applicant, contractor and geologists for the
  topographical and geophysical surveys.
- The main economic activities within the Khai-Ma LM are agriculture and mining. Agricultural activities are dominated by livestock and poultry farming. Of the 5904 economically active people (employed and unemployed but looking for work), 22,1% are unemployed. 322 are classified as discouraged workseekers. Of the youth (aged 15 34), 2 511 are employed, 776 are unemployed, 192 are classified as discouraged work-seekers, and 1 109 are not economically active.



- Hantam Local Municipality includes the towns of Calvinia, Loeriesfontein, Nieuwoudtville, Brandvlei, Middelpos and Swartkop. Calvinia serves as the main agricultural service centre with the associated transport infrastructure shaping the (original) spatial structure of the town. Overall, the Hantam municipal area is characterised by negative population growth and, thus, changing dynamics, i.e. the number of persons and the number of households has decreased since 1995. According to the 2019-2020 Hantam Municipality IDP, the total number of people in Hantam is 21 505. In the Hantam municipal area, 5 165 (38.2%) of the working age population was formally employed in 2017, compared to 5224 (or 39.3%) in 2016 and 5 614 (or 37.4%) in 2001.
- The Census 2011 shows that a significant proportion (about 76%) of the population in the municipal area earns less than R76 401 per annum, i.e. less than R5 200 per month. There is a slight improvement in the number of persons with matric in the Hantam municipal area despite a very low population growth rate. The biggest success, however, is the reduction of persons with no schooling in the area coming down from 4 515 in 2001 to 3 068 in 2017.
- According to BMM's PWP, the amount to complete years 1 & 2 of the prospecting programme amounts to R6,523,518. Should the exploration strategy yield positive results the complete exploration program would amount to R35,119,070. This investment would have a positive impact in terms of stimulation of the local economy through job creation.

#### **10.2 FINAL SITE MAP**

The final composite map showing the location of the sensitive areas is shown in Figure 17 below. Please refer to Appendix C: Maps for a detailed set of Composite Maps

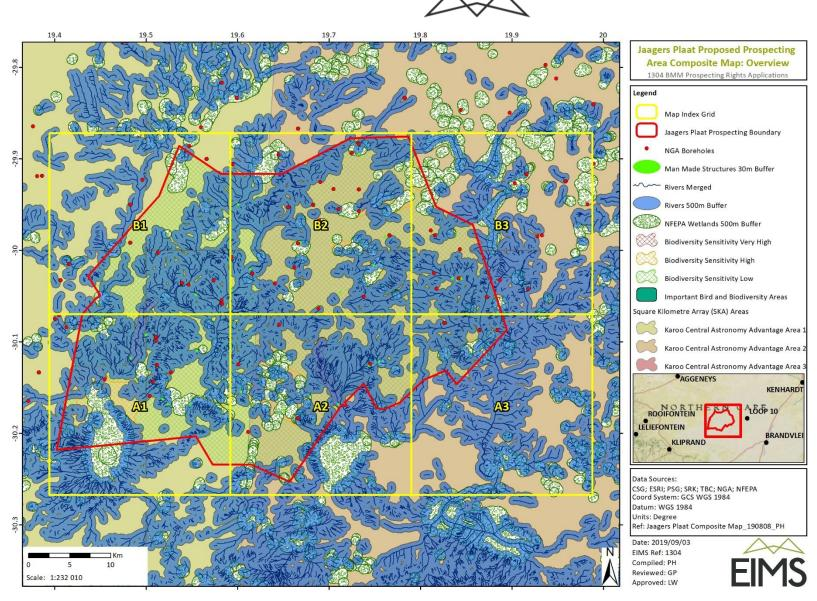


Figure 17: Final Composite Map



#### 10.3 SUMMARY OF POSITIVE AND NEGATIVE IMPLICATIONS AND RISKS

The positive implication of the Prospecting Right is the discovery of an economically viable mineral resource and stimulation of the economy through creation of jobs. Although non-invasive techniques will be utilized as part of the proposed prospecting activities. The implementation of the proposed mitigation measure will ensure that the negative implications and risks of the project are minimal. The potential negative impacts are as follows:

- Temporary disturbance of wildlife due to increased human presence and possible use of machinery and/or vehicles.
- Destruction of, and fragmentation of, portions of the vegetation community;
- Loss of CBA1, CBA2 and ESA and sections of area classed as high and highest biodiversity importance;
- Displacement of faunal community (including possible threatened or protected species) due to habitat loss, disturbance (noise, dust and vibration) and/or direct mortalities;
- Continued disturbance of vegetation communities (including portions of a CBA1, CBA2 and ESA and a section classed as high and highest biodiversity importance)
- Encroachment by alien invasive plant species;
- Displacement of avifauna by the airborne survey;
- Disturbance and mortalities of herpetofauna due to assaying (Rock chips and Soil sampling);
- Ongoing displacement, direct mortalities and disturbance of faunal community (including multiple threatened species) due to habitat loss and disturbances because of the drilling and access roads;
- Further impacts due to the spread and/or establishment of alien and/or invasive species;
- Displacement, direct mortalities and disturbance of faunal community (including multiple threatened species) due to habitat loss and disturbances (such as dust, vibrations, poaching and noise);
- Degradation of aquifers;
- Impacts on existing groundwater users;
- Impacts on surface water features (e.g. streams, rivers, wetlands, saltpans) which may be recharged by groundwater;
- Impact on potential burial grounds and graves;
- Impact on structures older than 60 years;
- Impact on archaeological resources;
- Impact on palaeontological resources;
- Noise;
- Pollution of Soils;
- Air Quality;
- Deterioration and damage to existing access roads and tracks;
- Safety and security risks to landowners and lawful occupiers;
- Interference with existing land uses;
- · Generation and disposal of waste; and
- Erosion due to improper rehabilitation.

The EMPr has identified appropriate mechanisms for avoidance and mitigation of these negative impacts.



## 11 PROPOSED IMPACT MANAGEMENT OBJECTIVES AND OUTCOMES

The management objective is to minimise the socio-economic impact of the proposed prospecting activity in terms of the socio-economic perceptions and expectations of I&AP's. The outcome to be achieved is to lessen the impact through the following measures:

- Adhere to an open and transparent communication procedure with stakeholders at all times;
- Ensure that accurate information regarding the prospecting activities to be undertaken and the resultant lack of requirements for site access and labour is communicated to I&APs;
- Ensure that information is communicated in a manner which is understandable and accessible to I&APs;
- Prevent the unnecessary destruction of, and fragmentation, of the vegetation community (including portions of a CBA1, CBA2 and ESA and a section classed as high and highest biodiversity importance);
- Prevent the loss of the faunal community (including potentially occurring species of conservation concern) associated with these vegetation communities; and
- Limiting the construction area to the defined prospecting areas and only impacting those areas where it is unavoidable to do so otherwise.
- Enhance project benefits and minimise negative impacts through consultation with stakeholders;
- To limit interference with existing land uses as far as possible during prospecting;
- Limit the impact on the groundwater and surface water features through the implementation of the EMPr and the impact mitigation measures.
- To avoid damage to road infrastructure; and
- To maintain safety to communities.

# 12 ASPECTS FOR INCLUSION AS CONDITIONS OF AUTHORISATION

Please refer to Section 14.2 for the main measures that should be included as conditions in the authorisation.

# 13 DESCRIPTION OF ANY ASSUMPTIONS, UNCERTAINTIES AND GAPS IN KNOWLEDGE

The following assumptions, uncertainties, and gaps in knowledge are applicable to this BAR:

- The baseline environment was compiled through desktop studies only. The possibility exists that
  the desktop data is outdated or incomplete. A limited duration site visit was undertaken during the
  PPP in order to verify the desktop data utilised. Furthermore, the description of the baseline
  environment will be further informed by the results of the public participation process.
- In interpreting the NFEPA data, it must always be remembered that the NFEPA database is in incomplete. The NFEPA Implementation Manual, Driver et al. (2011) states "not all wetlands have been mapped and there are substantial gaps". Furthermore, "rivers and wetlands that are not FEPAs... still require a biodiversity assessment because knowledge of special ecological features or species of special concern is incomplete.
- The potential impacts of any drilling activity on the groundwater regime will vary from site to site, even over short distances due to changes in geology and receptors. As no recent hydrocensus across the entire exploration area has been conducted, SRK did not have access to, for example, positions of existing boreholes, dependency on groundwater, specific water quality, depth to groundwater levels and borehole depths. The sensitivity map and groundwater management plan, as presented in this report, must be seen as working documents that must be improved as more information becomes available.



- The accuracy of DIA is reduced by several factors which may include the following: the databases of institutions are not always up to date and relevant locality and geological information were not accurately documented in the past. Various remote areas of South Africa have not been assessed by palaeontologists and data is based on aerial photographs alone. Geological maps concentre on the geology of an area and the sheet explanations were never intended to focus on palaeontological heritage. Similar Assemblage Zones, but in different areas is used to provide information on the presence of fossil heritage in an unmapped area. Desktop studies of similar geological formations and Assemblage Zones generally assume that exposed fossil heritage is present within the development area. The accuracy of the Palaeontological Impact Assessment is thus improved considerably by conducting a field-assessment.
- The HIA report only provides a high-level desktop / strategic screening of potential heritage risk areas. The recommendations and conclusions regarding the assessment of the potential impacts will require confirmation by a detailed field-based survey before physical prospecting is to commence. Specifically, it should be noted that some of the heritage sites that are depicted on the historical topographic maps may no longer exist due to past disturbance and that there may be grave and burial ground sites that are not depicted on the historic maps which will be identified only by the subsequent field study.

# 14 REASONED OPINION AS TO WHETHER THE PROPOSED ACTIVITY SHOULD OR SHOULD NOT BE AUTHORISED

#### 14.1 REASONS WHY THE ACTIVITY SHOULD BE AUTHORISED OR NOT

The impacts on the environment can be mitigated through open communication with the community, landowners, implementation of the proposed EMPr provisions including the decommissioning, closure and rehabilitation plans, and limiting site access requirements. It is therefore the opinion of the EAP that the proposed activity should be authorised.

#### 14.2 CONDITIONS THAT MUST BE INCLUDED IN THE AUTHORISATION

The following conditions should be included in the environmental authorisation:

- Stakeholder Engagement will continue throughout the prospecting activities to ensure the
  community and landowners are kept informed and allowed to raise issues. These issues will then
  be addressed through a grievance mechanism.
- Arrangements for financial provisions for the decommissioning, closure and rehabilitation must be
  made. It should be noted that the Financial Provisioning Regulations under the NEMA will only
  come into effect in February 2021, during which the project is anticipated to have commenced.
  The applicant must therefore update the financial provisions in line with the regulations when they
  come into effect as the current financial provision are based on the quantum rates.
- The applicant should adhere to the conditions of the EA, EMPR and the Specialist reports for this project.

# 15 PERIOD FOR WHICH THE ENVIRONMENTAL AUTHORISATION IS REQUIRED

The Environmental Authorisation is required for five (5) years.

#### **16 UNDERTAKING**

It is confirmed that the undertaking required to meet the requirements of this section is provided at the end of the EMPR and is applicable to both the BAR and the EMPR.



#### 17 FINANCIAL PROVISION

The preliminary estimate of the Rehabilitation Cost is (inclusive of contingencies and VAT): R 653 473.70.

#### 17.1 Explain How the Aforesaid Amount Was Derived

The Regulations Pertaining to the Financial Provision for Prospecting, Mining or Production Operations promulgated under section 44(aE), (aF), (aG), (aH) read with sections 24(5)(b)(ix), 24(5)(d), 24N, 24P and 24R of the National Environmental Management Act, 1998 (Act No.107 of 1998) (20 November 2015) have been considered and this is anticipated to result in an increase in the rehabilitation costs estimated using above mentioned quantum.

A detailed Final Rehabilitation, Decommissioning and Closure Plan (FRDCP) has been compiled in terms of the requirements of Regulations Pertaining to the Financial Provision for Prospecting, Mining or Production Operations. This FRDCP has been included in Appendix E. Please refer to Appendix E for a detailed description of the amount required to meet the objectives of the FRDCP.

## 17.2 CONFIRM THAT THIS AMOUNT CAN BE PROVIDED FOR FROM OPERATING EXPENDITURE

Financing of the proposed work plan will be sourced from the broader Black Mountain Mine Prospecting budget, the current budget for financial year 2019 / 20120 is R177,000,000 of which some R30,000,000 is earmarked for greenfields prospecting. The investment strategy is to maintain this level of funding over the next five year period as Black Mountain Mine plan to undertake a large regional prospecting programme in the Northern Cape to discover new deposits and increase their resource base with the long term aim of increasing the current life of mine or developing any new discoveries as stand-alone operations.

Arrangements to provide the financial provision detailed in Appendix E prior to commencing with any prospecting operations will be made.

## 18 SPECIFIC INFORMATION REQUIRED BY THE COMPETENT AUTHORITY

18.1 COMPLIANCE WITH THE PROVISIONS OF SECTIONS 24(4)(A) AND (B) READ WITH SECTION 24(3)(A) AND (7) OF THE NATIONAL ENVIRONMENTAL MANAGEMENT ACT (ACT 107 OF 1998) THE BAR REPORT MUST INCLUDE THE:

### 18.1.1 IMPACT ON THE SOCIO-ECONOMIC CONDITIONS OF ANY DIRECTLY AFFECTED PERSON

The potential impacts on the socio-economic conditions have the potential to include:

Job creation

The proposed prospecting activity is anticipated to stimulate the economy of Khai Ma and Hantam local municipality through creation of employment opportunities during the planning, construction, closure &decommissioning and rehabilitation phases.

Safety and security risks to landowners and lawful occupiers

The potential exists for a group of unfamiliar workers to enter the project area during the prospecting activities. This impact could potentially affect the local communities, however the impact will be minimal as people on site will be limited to the Applicant, contractor and geologists for the topographical and geophysical surveys.



#### Interference with existing land uses

Access to the application area for the topographical and geophysical survey will be required which may interrupt the existing land uses, such as residential developments. However, this impact will be minimal as no heavy equipment will be brought on site and it is of short duration.

The consultation process will allow directly affected parties to raise their concerns. Further to this, it must be noted that I&AP's, including directly affected parties such as landowners, have the opportunity to review and comment on this report. The results of the public consultation have been included in the final report submitted to the department for adjudication.

### 18.1.2 IMPACT ON ANY NATIONAL ESTATE REFERRED TO IN SECTION 3(2) OF THE NATIONAL HERITAGE RESOURCES ACT

The desktop heritage impact assessment identified various potential heritage resources within the study area, including burial grounds and graves, historical structures, palaeontological resources and archaeological resources that could be impacted during invasive prospecting activities. In total, 30 potential heritage features were identified in the location of the study area. The majority are depicted as several single structures and groups of structures. Since the first edition of the topographic maps for the area date to between 1972-73, the potential heritage features are likely to be 47/48 years or older. No burial grounds or graves are depicted on the historical topographic maps for the study area. However, it is possible that unknown burial grounds and graves are present. The identification of the features will have to be confirmed during the field work phase.

Several previous heritage studies undertaken in the area did identify a few isolated historical structures or farmsteads and graves or burial grounds that date to the historical period (Fourie 2016; Fourie 2017; Webley L & Halkett, D. 2012). This is in addition to the structures depicted on the historic topographic map sheets dating to 1972 and 1973.

Table 22: Tangible heritage site in the study area

Name	Description	Legislative protection
Architectural Structures	Possibly older than 60 years	NHRA Sect 3 and 34
Burial grounds	Graves	NHRA Sect 3 and 36 and MP Graves Act
Archaeological finds	Such as stone age sites	NHRA Sect 35

Notice of the proposed Prospecting Right Application will be uploaded onto the South African Heritage Resources Agency's (SAHRA) website, South African Heritage Information System (SAHRIS).

# 19 OTHER MATTERS REQUIRED IN TERMS OF SECTIONS 24(4)(A) AND (B) OF THE ACT

The proof of investigations conducted is attached as Appendix D and F.



#### PART B: ENVIRONMENTAL MANAGEMENT PROGRAMME

#### **20 INTRODUCTION**

#### **20.1 DETAILS OF THE EAP**

The details and expertise of the EAP are detailed in Section 1 above as required.

#### 20.2 DESCRIPTION OF THE ASPECTS OF THE ACTIVITY

A description of the aspects of the activity covered by the EMPR below is included in Section 2 above.

#### 20.3 COMPOSITE MAP

Please refer to Section 10.2 above.

## 21 DESCRIPTION OF IMPACT MANAGEMENT OBJECTIVES INCLUDING MANAGEMENT STATEMENTS

#### 21.1 DETERMINATION OF CLOSURE OBJECTIVES

The vision, and consequent objective and targets for rehabilitation, decommissioning and closure, aim to reflect the local environmental and socio-economic context of the project, and to represent both the corporate requirements and the stakeholder expectations.

The receiving environment within which the prospecting activities will be undertaken include the following key land-uses:

- Natural Veld primarily utilised for livestock grazing;
- Low density rural residential.

With reference to Section 6.2 above, concerns raised by the stakeholders consulted during the public participation process for the basic assessment have been taken into consideration and included in the final BAR and EMPr which will be submitted to the DMR.

In practice the post closure land-use will depend on the pre-prospecting land-use applicable to the specific location of the invasive prospecting activities. Considering that the exact locations of the planned prospecting have been identified and assessed, it can be said that the closure plan will sufficiently address the objectives for the preferred alternative. This EMP does, however, aim to address the key closure objectives which are likely to remain consistent for the majority of the prospecting activities.

The EMPR includes a rehabilitation plan. The plan shall outline the closure objectives which are aimed at reinstating the landform, land use and vegetation units to the same as before prospecting operations take place unless a specific, reasonable alternate land use is requested by the landowner. As such, the intended end use for the disturbed prospecting areas and the closure objectives will be defined in consultation with the relevant landowner. Proof of such consultation will be submitted together with the Application for Closure Certificate. The overall aim of the rehabilitation plan is to rehabilitate the environment to a condition as close as possible to that which existed prior to prospecting. This shall be achieved with a number of specific objectives.

- 1. **Making the area safe.** i.e. Decommission prospecting activities so as to ensure that the environment is safe for people and animals. This entails refilling excavations, sealing boreholes, etc.
- 2. **Recreating a free draining landform.** This entails earthworks infilling, reshaping, levelling, etc. to recreate as close as possible the original topography and to ensure a free draining landscape.
- 3. **Re-vegetation.** This involves either reseeding or allowing natural succession depending on the area, climate etc.



- 4. **Storm water management and erosion control.** Management of stormwater and prevention of erosion during rehabilitation. E.g. cut off drains, berms etc. and erosion control where required.
- 5. **Verification of rehabilitation success.** Entails monitoring of rehabilitation.
- **6.** Successful closure. Obtain closure certificate.

#### 21.2 VOLUMES AND RATE OF WATER USE REQUIRED FOR THE OPERATION

Limited water will be consumed by the surface dust suppression activities (water mist added for dust suppression when required), approximately <500litres per day. If diamond drilling is to take place then it is estimated that up to 40 000 litres per day could be required per day.

#### 21.3 HAS A WATER USE LICENCE BEEN APPLIED FOR?

No invasive prospecting activity will occur within identified watercourses. No water use licence has been applied for as part of this this prospecting right application, however, it is anticipated that abstraction related water uses may be applicable. It is noted that the application area is within 500m of a watercourse, however, due to the fact that invasive prospecting will only be done at a later stage (after year 2), the initial phases will not require a water use licence and thus the water use licence will only be applied for once the non-invasive prospecting areas have been finalised. Proof of submission of the application will be provided once available.

It is recommended that this be confirmed with the DWS prior to commencement of the invasive prospecting activities that require water and should any of the NWA Section 21 water uses become applicable, then the Applicant will need to apply for the relevant water uses from the Department of Water and Sanitation prior to undertaking such activities. .



#### 21.4 IMPACTS TO BE MITIGATED IN THEIR RESPECTIVE PHASES

Table 23: Impacts to Be Mitigated

Activities	Phase	Size and Scale of Disturbance	Mitigation Measures	Compliance with Standards	Time Period for Implementation
Site clearance	Construction Operation	1.8 ha, short term and localized	<ul> <li>Demarcation of sensitive areas in consultation with relevant specialists and ECO;</li> <li>Utilise local labour if possible;</li> <li>Minimise removal of vegetation as far as possible;</li> <li>Identification and relocation of protected species by a qualified ecologist (and application or the relevant biodiversity permits where required);</li> <li>Minimize dust generation;</li> <li>Limit vehicle access;</li> <li>Implement alien vegetation management;</li> <li>Ongoing identification of risks and impacts;</li> <li>Emergency preparedness;</li> <li>Monitoring and review; and</li> <li>Avoid disturbance of fauna as much as possible, especially bird nesting sites.</li> </ul>	NEMA MPRDA NEMBA NEMAQA Dust regulations NWA DWAF Best Practice Guidelines	Throughout Construction and operation
Site access	Construction Operation	129 407 Ha, short term and localized	All employees and visitors to the site must undergo a site induction which shall include basic environmental awareness and site specific environmental requirements (e.g. site sensitivities and relevant protocols/procedures). This induction	NEMA OHS and MHSA	Throughout Construction and operation



Activities	Phase	Size and Scale of Disturbance	Mitigation Measures	Compliance with Standards	Time Period for Implementation
			<ul> <li>should be presented or otherwise facilitated by the Contractors EO/Mine EO wherever possible.</li> <li>Landowners/lawful occupiers must be notified prior to accessing properties. A date and time that is suitable to landowners/lawful occupiers and is reasonable to the applicant should be negotiated and agreed upon.</li> <li>The number, identity of workers, work location and work to be done must be provided to the landowner/lawful occupier prior to going on site.</li> <li>Consideration must be taken by the applicant and/or contractors when on site not to interfere with the existing land uses and practices.</li> </ul>		
Establishment of site infrastructure	Construction	1.8 ha, short term and localized	<ul> <li>Minimise physical footprint of construction;</li> <li>Ensure construction is consistent with occupational health and safety requirements;</li> <li>Minimise vegetation clearance;</li> <li>Ensure proper and adequate drainage;</li> <li>Minimise waste and control waste disposal;</li> <li>Fencing of all drill sites with security access control and warning signs;</li> <li>Establish waste storage areas for recycling;</li> <li>Ensure adequate containment of waste to prevent pollution;</li> <li>Minimise dust generation;</li> </ul>	NEMA MPRDA NEMBA NEMAQA Dust regulations NWA DWAF Best Practice Guidelines	Throughout Construction and operation



Activities	Phase	Size and Scale of Disturbance	Mitigation Measures	Compliance with Standards	Time Period for Implementation
			<ul> <li>Limit vehicle access to approved access roads;</li> <li>Prepare contingency plans for spillage and fire risks.</li> </ul>		
Storage of construction vehicles	Construction and Operation	0.1 ha, short term and localized	<ul> <li>Any equipment that may leak, and does not have to be transported regularly, must be placed on watertight drips trays to catch any potential spillages of pollutants. The drip trays must be of a size that the equipment can be placed inside it;</li> <li>Drip trays must be cleaned regularly and shall not be allowed to overflow. All spilled hazardous substances must be collected and adequately disposed of at a suitably licensed facility; and</li> <li>Compacting of soil must be avoided as far as possible, and the use of heavy machinery must be restricted in areas outside of the proposed exploration sites to reduce the compaction of soils.</li> </ul>	NWA DWAF BPG	Throughout Construction and operation
Transportation/ access to and from drill sites	Construction and Operation	1.5 ha, short term and localized	<ul> <li>Where possible, drill sites should be located along existing access roads to reduce the requirement for additional access roads;</li> <li>Any new temporary access routes to a drill site should result in minimal disturbance to existing vegetation;</li> <li>Prior to accessing any portion of land, the Applicant must enter into formal written agreements with the affected landowner. This formal agreement should additionally stipulate landowners special conditions which would form a legally binding agreement;</li> </ul>	NEMA  NEMBA  CARA  NEMAQA  Dust  Regulations  Road Traffic  Act	Throughout Construction and operation



Activities	Phase	Size and Scale of Disturbance	Mitigation Measures	Compliance with Standards	Time Period for Implementation
			All farm gates must be closed immediately upon entry/exit;		
			Under no circumstances may the contractor damage any farm gates, fences, etc.;		
			On-site vehicles must be limited to approved access routes and areas on the site so as to minimize excessive environmental disturbance to the soil and vegetation on site, and to minimize disruption of traffic (where relevant);		
			<ul> <li>All construction and vehicles using public roads must be in a roadworthy condition and their loads secured.</li> <li>They must adhere to the speed limits and all local, provincial and national regulations with regards to road safety and transport;</li> </ul>		
			Damage caused to public roads as a result of the construction activities must be repaired in consultation with the relevant municipal authorities; and		
			All measures should be implemented to minimize the potential of dust generation.		
Storage of hazardous substances	Construction and Operation	0.1 ha, short term and localized	All hazardous substances (e.g. fuel, grease, oil, brake fluid, hydraulic fluid) must be handled, stored and disposed of in a safe and responsible manner so as to prevent pollution of the environment or harm to people or animals. Appropriate measures must be implemented to prevent spillage and appropriate	NWA NEMWA DWAF BPG NEMA	Throughout Construction and operation
			steps must be taken to prevent pollution in the event		



Activities	Phase	Size and Scale of Disturbance	Mitigation Measures	Compliance with Standards	Time Period for Implementation
			of a spill; and way that does not pose any danger of pollution even during times of high rainfall.		
			Hazardous substances must be confined to specific and secured areas, and stored at all time within bunded areas;		
			Adequate spill prevention and clean-up procedures should be developed and implemented during the prospecting activities.		
			Should any major spills of hazardous materials take place, such should be reported in terms of the Section 30 of the NEMA.		
Waste management	Construction and Operation	Short-medium term, localized	<ul> <li>Waste generated on site must be recycled as far as possible. Recyclable waste must not be stored on site for excessive periods to reduce risk of environmental contamination;</li> <li>Drill muds, formation water (if encountered), etc. would constitute waste and must be classified and ranked in terms of relevant legislation for correct disposal; and</li> </ul>	DWAF Minimum requirements for waste disposal NEMWA	Throughout Construction and operation
			A Waste Management System must be implemented, and provide for adequate waste storage (in the form of enclosed containers) waste separation for recycling, and frequent removal of non-recyclable waste for permanent disposal at an appropriately licensed waste disposal facility. No waste material is to be disposed of on site.		



Activities	Phase	Size and Scale of Disturbance	Mitigation Measures	Compliance with Standards	Time Period for Implementation
Prospecting boreholes:  10 sites, with a footprint of 300 m <sup>2</sup> each	Construction and Operation Decommissioning	0.3 ha, short term	<ul> <li>Vegetation clearing for prospecting sites should be kept to a minimum in order to reduce the disturbance footprint;</li> <li>Compaction of soil must be avoided as far as possible, and the use of heavy machinery must be restricted in areas outside of the proposed prospecting sites to reduce the compaction of soils;</li> <li>All measures should be implemented to minimize the potential of dust generation;</li> <li>Local residents should be notified of any potentially noisy activities or work and these activities should be undertaken at reasonable times of the day. These works should not take place at night or on weekends;</li> <li>Noise attenuation on engines must be adequate, and the noisy activities must be restricted as far as is possible to times and locations whereby the potential for noise nuisance is reduced;</li> <li>When working near to a potential sensitive area, the contractor must limit the number of simultaneous activities to the minimum;</li> <li>Ensure proper storage of fuels;</li> <li>On-site vehicles must be limited to approved access routes and areas on the site so as to minimize excessive environmental disturbance to the soil and vegetation on site, and to minimize disruption of traffic;</li> </ul>	SANS 10103 ECA Noise Regulations NEMAQA Dust Regulations NWA	Throughout Construction and operation and decommissioning



Activities	Phase	Size and Scale of Disturbance	Mitigation Measures	Compliance with Standards	Time Period for Implementation
			Workforce should be kept within defined boundaries and to agreed access routes.		
			<ul> <li>No invasive prospecting activities to be undertaken within 150m of a watercourse.</li> <li>Should any watercourse be affected, then the necessary water use licences should be obtained from the Department of Water and Sanitation.</li> </ul>		
			No ablution or site laydown areas are to be located within 150m of a watercourse.		
			<ul> <li>Where shallow aquifers are encountered, a survey of the drinking water/ livestock watering boreholes should be undertaken (within 5km of the prospecting borehole sites). A detailed groundwater monitoring programme should be developed for these drinking water/ livestock watering boreholes and pre- and post-prospecting water quality samples should be taken.</li> </ul>		
			<ul> <li>Where drinking water/ livestock watering boreholes are to be affected, and where a pollution event occurs at a particular borehole, then the advice of a geohydrologist should be sought with regards to the need for plugging and casing of the prospecting boreholes.</li> </ul>		
Prospecting	Construction and Operation	129 407 Ha, short term	<ul> <li>Workers must be easily identifiable by clothing and ID badges. Workers should carry with them, at all times a letter from the applicant stating their employment, title, role and manager contact details.</li> </ul>	OHS and MHSA	Throughout Construction and operation



Activities	Phase	Size and Scale of Disturbance	Mitigation Measures	Compliance with Standards	Time Period for Implementation
Resource definition drilling	Planning Phase Construction and Operation	1.8 ha, short term	<ul> <li>Local residents (landowners and directly adjacent landowners) should be notified of any potentially noisy activities or work and these activities should be undertaken at reasonable times of the day. This work should not take place at night or on weekends;</li> <li>The contractor must attempt to restrict noisy activities as far as is possible to times and locations whereby the potential for noise nuisance is reduced;</li> <li>Dust suppression methods must be applied when necessary to restrict the visual impact of dust emissions.</li> <li>Any spills of hydrocarbons or fluids used during operation, must be cleaned up immediately;</li> <li>An above ground drilling sump must be used to contain drilling mud in order to reduce surface and groundwater contamination. No earthen mud sumps are to be constructed and utilized;</li> <li>No prospecting boreholes should be drilled in the immediate vicinity of existing private boreholes;</li> <li>Soils in drilling areas where disturbances will be encountered must be stripped and stockpiled outside affected areas for use after completion of the drilling program.</li> <li>Topsoil must be adequately stripped to the correct depth and stored separately from subsoils;</li> <li>Cut of trench and berm must be constructed around the drill pad to prevent contaminated surface runoff from entering shallow aquifers and surrounding water resources, where required by the topography;</li> </ul>	MPRDA Regulations GN R527 SANS 10103 ECA Noise Regulations NEMAQA Dust Regulations NWA DWAF BPG NHRA	Planning Phase Throughout Construction and operation



Activities	Phase	Size and Scale of Disturbance	Mitigation Measures	Compliance with Standards	Time Period for Implementation
			<ul> <li>A liner should be placed over the drill pad and drip trays must be used in all areas where hydrocarbons are handled;</li> <li>On-site vehicles must be limited to approved access routes and areas on the site so as to minimize excessive environmental disturbance to the soil and vegetation on site, and to minimize disruption of traffic;</li> <li>Workforce should be kept within defined boundaries ad to agreed access routes;</li> <li>The designated competent authority (DMR) may, at the cost of the Applicant, appoint an independent and competent person to undertake borehole examination.</li> <li>Should any fugitive emissions be detected, then the recommendations of the must be undertaken throughout the drilling activity up to the decommissioning of the wells.</li> <li>Should any chance finds be uncovered during the construction phase, these must be handled in accordance with the requirements of the National Heritage Resources Act, 1999 (Act 25 of 1999) (NHRA); and</li> <li>If a possible heritage site (including graves) or artefact is discovered during construction, all operations in the vicinity of the discovery (at least 30 m buffer) should stop and a qualified specialist contracted to evaluate and recommend appropriate actions. Depending on the type of site that can include initiating a grave relocation process, documentation of structures or archaeological excavations.</li> </ul>		



Activities	Phase	Size and Scale of Disturbance	Mitigation Measures	Compliance with Standards	Time Period for Implementation
Refuelling	Construction and Operation	Short term and localized	<ul> <li>Refuelling may only take place within demarcated areas that is subject to appropriate spill prevention and containment measures refuelling and transfer of hazardous chemicals and other potentially hazardous substances must be carried out so as to minimize the potential for leakage and to prevent spillage onto the soil;</li> <li>Drip trays should be utilized in relevant locations (inlets, outlets, points of leakage, etc.) during transfer so as to prevent such spillage or leakage. Any accidental spillages must be contained and cleaned up promptly.</li> </ul>	NWA DWAF BPG	Throughout Construction and operation
Maintenance and repair	Construction and Operation	Short term and localized	<ul> <li>Trucks, machinery and equipment must be regularly serviced to ensure they are in proper working condition and to reduce risk of leaks. All leaks must be cleaned up immediately using spill kits or as per the emergency response plan. For large spills a hazardous materials specialist shall be utilized;</li> <li>Accidental hydrocarbon spillages must be reported immediately, and the affected soil should be removed, and rehabilitated or if this is not possible, disposed of at a suitably licenced waste disposal facility.</li> </ul>	NWA DWAF BPG NEMA	Throughout Construction and operation
Borehole Closure	Decommissioning and Closure	Short term and localized	<ul> <li>Where groundwater is encountered during drilling, all affected prospecting boreholes that will not be required for later monitoring or other useful purposes should be plugged and sealed with cement</li> </ul>	NWA DWAF BPG	Throughout Decommissioning and Closure



Activities	Phase	Size and Scale of Disturbance	Mitigation Measures	Compliance with Standards	Time Period for Implementation
			to prevent possible cross flow and contamination between aquifers;		
			<ul> <li>Cement and liquid concrete are hazardous to the natural environment on account of the very high pH of the material, and the chemicals contained therein.</li> <li>As a result, the contractor shall ensure that:</li> </ul>		
			<ul> <li>Concrete shall not be mixed directly on the ground;</li> </ul>		
			<ul> <li>The visible remains of concrete, either solid, or from washings, shall be physically removed immediately and disposed of as waste, (Washing of visible signs into the ground is not acceptable); and</li> </ul>		
			All excess aggregate shall also be removed.		
Removal of surface infrastructure	Decommissioning	Short term and localized	<ul> <li>All infrastructure, equipment, and other items used during prospecting will be removed from the site.</li> <li>Compaction of soil must be avoided as far as possible. The use of heavy machinery must be restricted in areas outside of the proposed prospecting sites to reduce the compaction of soils.</li> </ul>	MPRDA Rehab Plan	Decommissioning
Removal of waste	Decommissioning	Small scale and localized	<ul> <li>Any excess or waste material or chemicals, including drilling muds etc. must be removed from the site and must preferably be recycled (e.g. oil and other hydrocarbon waste products). Any waste materials or chemicals that cannot be recycled must be disposed of at a suitably licensed waste facility.</li> </ul>	NWA DWAF BPG	Decommissioning



Activities	Phase	Size and Scale of Disturbance	Mitigation Measures	Compliance with Standards	Time Period for Implementation
Rehabilitation	Rehabilitation	All disturbed areas	<ul> <li>Restoration and rehabilitation of disturbed areas must be implemented as soon as prospecting activities are completed;</li> <li>Sites must be restored to the original condition with vegetation cover (where applicable) equalling the surrounding vegetation cover;</li> <li>All debris and contaminated soils must be removed and suitably disposed of;</li> <li>Contours and natural surrounding must be reformed;</li> <li>Natural drainage patterns must be restored;</li> <li>All surface infrastructure on site must be removed;</li> <li>Temporary access routes/roads must be suitably rehabilitated; and</li> <li>Sites must be monitored by the ECO (including relevant specialist's inputs if, necessary) for adequate rehabilitation until the desired rehabilitation objectives have been achieved.</li> </ul>	MPRDA Rehab Plan NEMA	Rehabilitation
Consultation	Planning Phase  Construction and Operation	Medium term, local	Stakeholder engagement will continue throughout the prospecting activities to ensure the community and landowners are kept informed and allowed to raise issues. The Applicant shall attend applicable community meetings with the affected communities. Any issues raised will then be addressed through a grievance mechanism.	NEMA OHS and MHSA	Planning Phase Throughout Construction and Operation
Monitoring	Post-Operational	All rehabilitated areas	The post-operational monitoring and management period following decommissioning of prospecting	MPRDA	Post-operation



Activities	Phase	Size and Scale of Disturbance	Mitigation Measures	Compliance with Standards	Time Period for Implementation
			activities must be implemented by a suitable qualified independent party for a minimum of one (1) year unless otherwise specified by the competent authority.	Rehab Plan	
			The monitoring activities during this period will include but not be limited to:		
			<ul> <li>Biodiversity monitoring; and</li> </ul>		
			<ul> <li>Re-vegetation of disturbed areas where required.</li> </ul>		
			Provision must be made to monitor any unforeseen impact that may arise as a result of the proposed prospecting activities and incorporated into post closure monitoring and management.		

#### 21.5 IMPACT MANAGEMENT ACTIONS AND OUTCOMES

Table 24: Summary of Impact Management Actions and Outcomes

Activity	Potential Impact	Aspects Affected	Phase	Mitigation Type	Standard to be Achieved
Site clearance	Deterioration and damage to existing access roads and tracks; Dust generation; Clearance of vegetation; Invasion by alien species; Sedimentation	Topography; Soil; Air Quality; Surface Water; Groundwater; Transportation	Construction Operation	Avoid and control through implementation of EMP mitigation measures (e.g. speed limit enforcement, vehicle maintenance)	NEMA  NEMBA  CARA  Threatened or Protected Species (TOPS) regulations  NEMAQA



Activity	Potential Impact	Aspects Affected	Phase	Mitigation Type	Standard to be Achieved
Establishment of base camps and access	Erosion Impact on Fauna; Drilling impact on heritage resources Loss of fossil heritage.  Interference with existing land uses Safety and security risks to landowners and lawful occupiers; Deterioration and damage to existing access roads and tracks; Dust generation; Clearance of vegetation; Pollution of soils Contamination on surface and ground	Topography; Landform; Soil disturbance; Fauna and Flora; Air Quality; Surface Water; Groundwater; Socioeconomics	Construction Operation	Avoidance and control through preventative measures (e.g. communication with landowners, site access control)  Remedy through application of mitigation measures in EMP	Dust regulations NWA  DWAF best Practice Guidelines  NEMA MPRDA NEMBA CARA Threatened or Protected Species (TOPS) regulations NEMAQA Dust regulations NWA DWAF best Practice Guidelines
Storage of construction vehicles	Pollution of surface and groundwater resources from potential hydrocarbon spills; and Compaction of soils	Surface water; Groundwater; Soils.	Construction Operation	Avoid through implementation of EMP mitigation measures (e.g.	Protected Species (TOPS) regulations NEMAQA



Activity	Potential Impact	Aspects Affected	Phase	Mitigation Type	Standard to be Achieved
Transportation to and from drill sites	Soil compaction; Disturbance and Loss of fauna and flora; Wearing and tearing of existing roads; and Dust generation from increased traffic.	Soil disturbance; Fauna and Flora; Air quality.	Construction Operation	communication with landowners) Control through implementation of ESMS  Avoid and control through implementation of EMP mitigation measures (e.g. speed limit enforcement, vehicle maintenance)	Dust regulations NWA  DWAF best Practice Guidelines  NEMA NEMBA CARA Threatened or Protected Species (TOPS) regulations NEMAQA Dust regulations NWA  DWAF best Practice Guidelines
Storage of hazardous substances	Potential hydrocarbon spills that could pollute surface and ground water resources.	Surface water; Groundwater.	Construction Operation	Avoid and control through implementation of EMP mitigation measures (e.g. speed	NEMA NEMBA NWA DWAF best Practice



Activity	Potential Impact	Aspects Affected	Phase	Mitigation Type	Standard to be Achieved
				limit enforcement, vehicle maintenance)	Guidelines
Waste management	Pollution of habitats and surrounding areas.	Pollution	Construction Operation	Avoid and control through implementation of EMP mitigation measures (e.g. speed limit enforcement, vehicle maintenance)	DWAF minimum requirement for waste disposal
Prospecting boreholes	Vegetation clearance; Possible erosion; Changes in drainage and surface hydrology; Soil disturbance and compaction; Emissions from vehicles; Land use conflict; Noise disturbance due to acoustic sources; Dust generation; Potential spills of hydrocarbons; Influx of people; Impact on groundwater Impact on Fauna Drilling impact on heritage resources Loss of fossil heritage.	Ecology; Topography; Access/footprint; Soil disturbance; Noise; Air Quality; Socio-economics; Groundwater	Construction Operation Decommissioning	Control through implementation of EMPR mitigation measures	SANS10103  ECA Noise Regulations  NEMAQA  Dust regulations  NWA



Activity	Potential Impact	Aspects Affected	Phase	Mitigation Type	Standard to be Achieved
Resource definition drilling	Vegetation clearance	Air Quality;	Operation	Control through	SANS10103
	Removal of topsoil;	Noise;		implementation of	ECA Noise
	Changes in drainage and surface hydrology;	Surface water;		EMPR mitigation measures	Regulations
	Drainage and soil contamination;	Groundwater,			NEMAQA
	Land use conflict;				Dust regulations
	Dust generation;				NWA
	Disturbance of wildlife and communities in				DWAF best Practice
	close vicinity;				Guidelines
	New access roads;				Guidelines
	Increased transportation;				
	Damage to local infrastructure;				
	Disturbance or damage of palaeontological				
	resources;				
	Influx of people;				
	Waste water discharge;				
	Spillage and leaks of hydrocarbons;				
	Pollution or interplay between groundwater				
	aquifers;				
	Waste disposal.				
	Changes in drainage and surface hydrology;				
	Drainage and soil contamination;				
	Land use conflict;				



Activity	Potential Impact	Aspects Affected	Phase	Mitigation Type	Standard to be Achieved
Refuelling	Potential hydrocarbon spills that could pollute soil or surface and/or groundwater resources.	Pollution; Surface water; Groundwater	Construction Operation	Control through implementation of EMPR mitigation measures	NWA  DWAF best  Practice  Guidelines
Maintenance and repair	Potential hydrocarbon spills that could pollute surface and groundwater resources.	Pollution; Surface water; Groundwater	Construction Operation	Control through implementation of EMPR mitigation measures	NWA
Borehole closure	Pollution of groundwater resources;  Potential pollution of habitats with cement residue that may be exposed to runoff etc.	Pollution; Groundwater	Decommissioning	Control through implementation of EMPR mitigation measures	NWA
Removal of surface infrastructure	Soil compaction; Pollution of soil and surrounding vegetation.	Landform; Topography; Soils.	Decommissioning	Control through implementation of EMPR mitigation measures	MPRDA In accordance with Rehabilitation plan
Rehabilitation	Soil compaction; Soil and Water contamination; Erosion; Change is drainage and surface hydrology; Loss of habitat; and Disturbance to wildlife and communities in close vicinity	Topography Land use Soil disturbance Ecology Surface water Groundwater	Rehabilitation	Control through implementation of EMPR mitigation measures	MPRDA In accordance with Rehabilitation plan



Activity	Potential Impact	Aspects Affected	Phase	Mitigation Type	Standard to be Achieved
Monitoring of rehabilitated sites	Soil compaction; Soil and Water contamination; Erosion; Disturbance to wildlife; and communities in close vicinity.	Topography Land use Soil disturbance Ecology Surface water Groundwater	Post-operation	Control through adhering to monitoring requirements	MPRDA and regulations



#### 22 FINANCIAL PROVISION

On 20<sup>th</sup> November 2015 the Minister promulgated the Financial Provisioning Regulations under the NEMA, which come into effect in 2021. The regulations aim to regulate the determine and making of financial provision as contemplated in the NEMA for the costs associated with the undertaking of management, rehabilitation and remediation of environmental impacts from prospecting, prospecting, mining or production operations through the lifespan of such operations and latent or residual environmental impacts that may become known in the future. These regulations provide for, inter alia:

- Determination of financial provision: An applicant or holder of a right or permit must determine
  and make financial provision to guarantee the availability of sufficient funds to undertake
  rehabilitation and remediation of the adverse environmental impacts of prospecting, prospecting,
  mining or production operations, as contemplated in the Act and to the satisfaction of the Minister
  responsible for mineral resources.
- Scope of the financial provision: Rehabilitation and remediation; decommissioning and closure activities at the end of operations; and remediation and management of latent or residual impacts.
- Regulation 6: Method for determining financial provision An applicant must determine the financial provision through a detailed itemisation of all activities and costs, calculated based on the actual costs of implementation of the measures required for:
  - o Annual rehabilitation annual rehabilitation plan
  - Final rehabilitation, decommission and closure at end of life of operations rehabilitation, decommissioning and closure plan; and
  - o Remediation of latent defects.
- Regulation 10: An applicant must-
  - ensure that a determination is made of the financial provision and the plans contemplated in regulation 6 are submitted as part of the information submitted for consideration by the Minister responsible for mineral resources of an application for environmental authorisation, the associated environmental management programme and the associated right or permit in terms of the Mineral and Petroleum Resources Development Act, 2002; and
  - o Provide proof of payment or arrangements to provide the financial provision prior to commencing with any prospecting, prospecting, mining or production operations.
- Regulation 11: Requires annual review, assessment and adjustment of the financial provision. The
  review of the adequacy of the financial provision including the proof of payment must be
  independently audited (annually) and included in the audit of the EMPR as required by the EIA
  regulations.

Appendix 4 of the Financial Provisioning Regulations provides the minimum content of a final rehabilitation, decommissioning and closure plan (FRDCP). A detailed FRDCP has been compiled and included as Appendix E.

#### 22.1 OTHER GUIDELINES

The following additional guidelines which relate to financial provisioning and closure have been published in the South African context:

Best Practice Guideline G5: Water Management Aspects for Mine Closure: This guideline was prepared by the DWS and aims to provide a logical and clear process that can be applied by mines and the competent authorities to enable proper mine closure planning that meets the requirements of the relevant authorities. This guideline is aimed primarily at larger scale mines and does not specifically address closure issues related to closure of prospecting activities, however certain principles related to closure and water management are relevant. The following technical factors which should be considered during closure, and which are likely to relate to prospecting activities, have been considered:



- Land use plan: directly interlinked with water management issues insofar as water is required to support the intended land use- in this regard the surrounding communities and the land uses implemented rely on available ground and surface water to be sustained. Management of water quality and quantity has been identified as an aspect to be covered in the FRDCP (Appendix D).
- Public participation and consultation: consultation is fundamental to closure and there is
  a need for full involvement of stakeholders in the development of the final closure plans,
  and in the agreement of closure objectives- in this regard this FRDCP has been made
  available through the Basic Assessment public participation process for comment by
  relevant stakeholders.
- Guideline for the Evaluation of the Quantum of Closure Related Financial Provision Provided by a
  Mine: The objectives of the guideline include the need to improve the understanding of the
  financial and legal aspects pertaining to the costing of remediation measures as a result of mining
  activities. Whilst this guideline predates the recent NEMA Financial Provisioning Regulations, it
  does contain certain principles and concepts that remain valid and have been considered in the
  FRDCP (Appendix D).

# 22.2 DESCRIBE THE CLOSURE OBJECTIVES AND THE EXTENT TO WHICH THEY HAVE BEEN ALIGNED TO THE BASELINE ENVIRONMENT DESCRIBED UNDER THE REGULATION

Considering the relatively limited impact of the proposed prospecting activities, the closure objectives are aimed at re-instating the landform, land use and vegetation units to the same as before prospecting operations take place unless a specific, reasonable alternate land use is requested by the landowner. As such, the intended end use for the disturbed prospecting areas and the closure objectives will be defined in consultation with the relevant landowner. Proof of such consultation will be submitted together with the Application for Closure Certificate. The overall aim of the rehabilitation plan is to rehabilitate the environment to a condition as close as possible to that which existed prior to prospecting. This shall be achieved with a number of specific objectives.

- 1. **Making the area safe.** i.e. Decommission prospecting activities so as to ensure that the environment is safe for people and animals. This entails refilling excavations, sealing boreholes, etc.
- 2. **Recreating a free draining landform.** This entails earthworks infilling, reshaping, levelling, etc. to recreate as close as possible the original topography and to ensure a free draining landscape.
- 3. **Re-vegetation.** This involves either reseeding or allowing natural succession depending on the area, climate etc.
- 4. **Storm water management and erosion control.** Management of stormwater and prevention of erosion during rehabilitation. E.g. cut off drains, berms etc. and erosion control where required.
- 5. Verification of rehabilitation success. Entails monitoring of rehabilitation.
- **6. Successful closure.** Obtain closure certificate.

# 22.3 CONFIRM SPECIFICALLY THAT THE ENVIRONMENTAL OBJECTIVES IN RELATION TO CLOSURE HAVE BEEN CONSULTED WITH LANDOWNER AND INTERESTED AND AFFECTED PARTIES

The Public Participation Process (PPP) is a requirement of several pieces of South African Legislation and aims to ensure that all relevant Interested and Affected Parties (I&AP's) are consulted, involved and their opinions are taken into account and a record included in the reports submitted to Authorities. The process ensures that all stakeholders are provided this opportunity as part of a transparent process which allows for a robust and comprehensive environmental study. The PPP for the as part of the prospecting right application needs to be managed sensitively and according to best practises in order to ensure and promote:

Compliance with national legislation;



- Establish and manage relationships with key stakeholder groups; and
- Encourage involvement and participation in the environmental study and authorisation/ approval process.

As such, the purpose of the PPP and stakeholder engagement process is to:

- Introduce the proposed project;
- Explain the environmental authorisations required;
- Explain the environmental studies already completed and yet to be undertaken (where applicable);
- Determine and record issues, concerns, suggestions, and objections to the project;
- Provide opportunity for input and gathering of local knowledge;
- Establish and formalise lines of communication between the I&AP's and the project team;
- Identify all significant issues for the project; and
- Identify possible mitigation measures or environmental management plans to minimise and/or prevent negative environmental impacts and maximize and/or promote positive environmental impacts associated with the project.

Landowners and interested and affected parties have been consulted and provided an opportunity to comment on this Basic Assessment Report, EMPR including all decommissioning, closure and rehabilitation plans.

#### 22.4 REHABILITATION PLAN

#### 22.4.1 INTEGRATED REHABILITATION AND CLOSURE PLAN

The main aim in developing this rehabilitation plan is to mitigate the impacts caused by the prospecting activities and to restore land back to a satisfactory standard. It is best practice to develop the rehabilitation plan as early as possible so as to ensure the optimal management of rehabilitation issues that may arise. It is important that the project's closure plan is defined and understood from before starting the process and is complementary to the rehabilitation goals. Rehabilitation and closure objectives need to be tailored to the project at hand and be aligned with the EMPR. The overall rehabilitation objectives for this project are as follows:

- Maintain and minimise impacts to the ecosystem within the study area;
- Re-establishment of the pre-developed land capability to allow for a suitable post-mining land use;
- Prevent soil, surface water and groundwater contamination;
- Comply with the relevant local and national regulatory requirements; and
- Maintain and monitor the rehabilitated areas.

Successful rehabilitation must be sustainable, and requires an understanding of the basic baseline environment, as well as project management to ensure that the rehabilitation program is a success.

It is noted that a separate application for environmental authorisation must be submitted for closure in accordance with EIA Regulations, 2014 Listing Notice 1 Activity 22:

The decommissioning of any activity requiring -

- I. a closure certificate in terms of Section 43 of the Mineral and Petroleum Resources Development Act, 2002 (Act No. 28 of 2002); or
- II. A prospecting right, mining permit, production right or exploration right, where the throughput of the activity has reduced by 90% or more over a period of 5 years excluding where the competent authority has in writing agreed that such reduction in throughput does not constitute closure.



#### 22.4.2 PHASE 1: MAKING SAFE

In line with the DWAF (2008). Best Practice Guideline A6: Water Management for Underground Mines all prospecting boreholes that will not be required for later monitoring or other useful purposes should be plugged and sealed with cement to prevent possible cross flow and contamination between aquifers. Cement and liquid concrete are hazardous to the natural environment on account of the very high pH of the material, and the chemicals contained therein. As a result, the contractor shall ensure that:

- Concrete shall not be mixed directly on the ground;
- The visible remains of concrete, either solid, or from washings, shall be physically removed immediately and disposed of as waste, (Washing of visible signs into the ground is not acceptable); and
- All excess aggregate shall also be removed.

#### 22.4.3 PHASE 2: LANDFORM DESIGN, EROSION CONTROL AND REVEGETATION

Landform, erosion control and re-vegetation is an important part of the rehabilitation process. Landform and land use are closely interrelated, and the landform should be returned as closely as possible to the original landform. Community expectations, compatibility with local land use practices and regional infrastructure, or the need to replace natural ecosystems and faunal habitats all support returning the land as closely as possible to its original appearance and productive capacity. This requires the following:

- Shape, level and de-compact the final landscape after removing all the project infrastructure, dress with topsoil and, where necessary, vegetate with indigenous species. Commission specialists to assist in planning re-vegetation and the management of environmental impact, as required.
- Remove access roads with no beneficial re-use potential by deep ripping, shaping and levelling after the removal and disposal of any culverts, drains, ditches and/or other infrastructure. Natural drainage patterns are to be reinstated as closely as possible.
- Shape all channels and drains to smooth slopes and integrate into the natural drainage pattern.
- Construct contour banks and energy dissipating structures as necessary to protect disturbed areas from erosion prior to stabilisation.
- Promote re-vegetation through the encouragement of the natural process of secondary succession.
- Natural re-vegetation is dependent on de-compaction of subsoils and adequate replacement of the accumulated reserves of topsoil (for example, over the borehole sites), so as to encourage the establishment of pioneer vegetation.
- Remove alien and/or exotic vegetation.
- Undertake a seeding programme only where necessary, and as agreed with the re-vegetation specialist.

#### 22.4.4 PHASE 3: MONITORING AND MAINTENANCE

The post-operational monitoring and management period following decommissioning of prospecting activities must be implemented by a suitable qualified independent party for a minimum of one (1) year unless otherwise specified by the competent authority.

The monitoring activities during this period will include but not be limited to:

- Biodiversity monitoring; and
- Re-vegetation of disturbed areas where required.

Provision must be made to monitor any unforeseen impact that may arise as a result of the proposed prospecting activities and incorporated into post closure monitoring and management.



#### 22.4.5 POST-CLOSURE MONITORING AND MAINTENANCE

Prior to decommissioning and rehabilitation activities, a monitoring programme shall be developed and submitted to the relevant authority for approval, as a part of the Final Rehabilitation Plan. The programme is to include proposed monitoring during and after the closure of the prospecting borehole sites and related activities. It is recommended that the post-closure monitoring include the following:

- Confirmation that any waste, wastewater or other pollutants that is generated as a result of decommissioning will be managed appropriately, as per the detailed requirements set out in the Final Rehabilitation Plan,
- Confirmation that all de-contaminated sites are free of residual pollution after decommissioning.
- Confirmation that acceptable cover has been achieved in areas where natural vegetation is being
  re-established. 'Acceptable cover' means re-establishment of pioneer grass communities over the
  disturbed areas at a density similar to surrounding undisturbed areas, non-eroding and free of
  invasive alien plants.
- Confirmation that the prospecting borehole sites are safe and are not resulting in a pollution hazard

Annual environmental reports will be submitted to the Designated Authority and other relevant Departments for at least one year post-decommissioning. The frequency and duration of this reporting period may be increased to include longer term monitoring, at intervals to be agreed with the Designated Authority.

The monitoring reports shall include a list of any remedial action necessary to ensure that infrastructure that has not been removed remains safe and pollution free and that rehabilitation of project sites are in a stable, weed and free condition.

## 22.5 EXPLAIN WHY IT CAN BE CONFIRMED THAT THE REHABILITATION PLAN IS COMPATIBLE WITH THE CLOSURE OBJECTIVES

The rehabilitation plan is compatible with the closure objectives in that is seeks to ensure that negative impacts on the receiving environment that could not be prevented or mitigated during prospecting are rehabilitated. The use of indigenous species during re-vegetation will ensure that ecosystem restoration is initiated and prevent invasion by alien species, the capping of boreholes will prevent future environmental issues related to fluid leakage or lateral movement through the borehole, as well as protect water resources. The appropriate disposal of waste will ensure that land is usable, in alignment with surrounding land uses and that no hazardous materials are left on site post-prospecting.

# 22.6 CALCULATE AND STATE THE QUANTUM OF THE FINANCIAL PROVISION REQUIRED TO MANAGE AND REHABILITATE THE ENVIRONMENT IN ACCORDANCE WITH THE APPLICABLE GUIDELINE

The preliminary estimate of the Rehabilitation Cost is (inclusive of contingencies and VAT): R 653 473.70. For a detailed description of the financial provision, please refer to Appendix D for the Final Rehabilitation, Decommissioning and Closure Plan.

## 22.7 CONFIRM THAT THE FINANCIAL PROVISION WILL BE PROVIDED AS DETERMINED.

Financing of the proposed work plan will be sourced from broader the Black Mountain Mine Prospecting budget, the current budget for financial year 2019 / 20120 is R177,000,000 of which some R30,000,000 is earmarked for greenfields prospecting. The investment strategy is to maintain this level of funding over the next five year period as Black Mountain Mine plan to undertake a large regional prospecting programme in the Northern Cape to discover new deposits and increase their resource base with the long term aim of increasing the current life of mine or developing any new discoveries as stand-alone operations.



Arrangements to provide the financial provision detailed in Appendix D prior to commencing with any prospecting operations will be made.



#### 23 MECHANISMS FOR MONITORING COMPLIANCE

Source Activity	Impacts Requiring Monitoring Programmes	Functional Requirements for Monitoring	Roles and Responsibilities	Monitoring and Reporting Frequency and Time Periods for Implementation
Desktop Study: Literature Survey / Review / acquisition of data	None	None	None	None
Geological field mapping	All Impacts Identified in the EMP	<ul><li>Site inspections and checklists;</li><li>Complaints register</li></ul>	Contractors Environmental Representative; ECO	Daily inspections and checklists
Regional Ground and Aerial Geophysical Surveys	All Impacts Identified in the EMP	Site Inspections and checklists	Contractors Environmental Representative	Daily inspections and checklists
Site Clearance:	<ul> <li>Possession of permits for protected species</li> <li>Relocation of protected species</li> <li>Alien vegetation management;</li> <li>Implement the recommendations of the heritage specialist report and the Heritage Management Plan (See Appendix F).</li> </ul>	<ul> <li>Document Control</li> <li>Site Inspections and checklists</li> <li>Report review and</li> <li>Development of actions plans</li> </ul>	<ul> <li>Contractors Environmental Representative;</li> <li>Environmental specialist, ECO</li> <li>Senior Environmental Management</li> </ul>	<ul> <li>Once-off control of documents, site visit and reporting;</li> <li>Monthly site visits;</li> <li>Monthly Reports Annual Performance Assessment</li> </ul>
Target Prospecting Boreholes:	Alien vegetation management	Site Inspections and checklists;	Contractors Environmental Representative;	Once-off control of documents, site visit and reporting;



Source Activity	Impacts Requiring Monitoring Programmes	Functional Requirements for Monitoring	Roles and Responsibilities	Monitoring and Reporting Frequency and Time Periods for Implementation
10 drill sites, each site covering a total area of 300 m <sup>2</sup>	<ul> <li>Noise (if any complaints are registered by residents)</li> <li>Air quality (if complaints are registered)</li> <li>Surface and groundwater management</li> <li>Implement the recommendations of the heritage specialist report and the Heritage Management Plan (See Appendix F).</li> </ul>	<ul> <li>Report review and development of corrective action plans</li> <li>Inspection of surface water features</li> <li>Survey of groundwater users and use within 5km of the invasive prospecting sites.</li> </ul>	<ul> <li>Environmental specialist, ECO</li> <li>Senior Environmental Management;</li> <li>Geohydrologist (if required)</li> </ul>	<ul> <li>Monthly site visits;</li> <li>Monthly Reports Annual Performance</li> <li>Prior to invasive prospecting activities and monitoring post- prospecting.</li> </ul>
Data Compilation	None	None	None	None
Detailed Ground geophysical Surveys	All Impacts Identified in the EMP	Site Inspections and checklists	Contractors Environmental Representative	Daily inspections and checklists
Closely Spaced Prospecting Boreholes	<ul> <li>Alien vegetation         management</li> <li>Noise (if any complaints         are registered by residents)</li> <li>Air quality (if complaints         are registered)</li> </ul>	<ul> <li>Site Inspections and checklists;</li> <li>Report review and development of corrective action plans</li> </ul>	<ul> <li>Contractors Environmental Representative;</li> <li>Environmental specialist, ECO</li> <li>Senior Environmental Management.</li> </ul>	<ul> <li>Once-off control of documents, site visit and reporting;</li> <li>Monthly site visits;</li> <li>Monthly Reports Annual Performance</li> </ul>
Environmental Screening by ECO	All Impacts Identified in the EMP	Site Inspections and checklists	Contractors Environmental Representative	Daily inspections and checklists



Source Activity	Impacts Requiring Monitoring Programmes	Functional Requirements for Monitoring	Roles and Responsibilities	Monitoring and Reporting Frequency and Time Periods for Implementation
Ablutions - Chemical Toilets	All Impacts Identified in the EMP	Site Inspections and checklists	Contractors Environmental Representative	Daily inspections and checklists
Sample storage (Existing BMM prospecting office. No new infrastructure to be constructed)	All Impacts Identified in the EMP	Site Inspections and checklists	Contractors Environmental Representative	Daily inspections and checklists
Access Route  (Mostly existing roads to be utilised. Access tracks will be made where there are no existing routes.)  Approximate total length: 5000 m  Approximate width: 3m)	All Impacts Identified in the EMP	Site Inspections and checklists	Contractors Environmental Representative	Daily inspections and checklists
Temporary general waste storage (General/domestic waste - Wheelie bin)	All Impacts Identified in the EMP	Site Inspections and checklists	Contractors Environmental Representative	Daily inspections and checklists
Temporary hazardous waste storage (Hazardous waste – Sealed Container)	All Impacts Identified in the EMP	Site Inspections and checklists	Contractors Environmental Representative	Daily inspections and checklists



Source Activity	Impacts Requiring Monitoring Programmes	Functional Requirements for Monitoring	Roles and Responsibilities	Monitoring and Reporting Frequency and Time Periods for Implementation
Compilation of geological plans	None	None	None	None
Undertake decommissioning and rehabilitation as per the rehabilitation plan 3 000 m <sup>2</sup> +15 000 m <sup>2</sup> (Drill sites + Access tracks)	<ul> <li>Alien vegetation management</li> <li>Noise (if any complaints are registered by residents)</li> <li>Air quality (if complaints are registered)</li> </ul>	<ul> <li>Site Inspections and checklists;</li> <li>Report review and development of corrective action plans</li> </ul>	<ul> <li>Contractors Environmental Representative;</li> <li>Environmental specialist, ECO</li> <li>Senior Environmental Management</li> <li>Surface water specialist</li> </ul>	<ul> <li>Monthly site visits;</li> <li>Monthly Reports and Annual Performance Assessments</li> </ul>
Monitoring of rehabilitation efforts	All Impacts Identified in the EMP	Site Inspections and checklists	<ul><li>ECO;</li><li>Independent Environmental Auditor</li></ul>	Monthly reports
Surface Water	All Impacts Identified in the EMP	<ul> <li>Site Inspections and checklists;</li> <li>Report review and development of corrective action plans</li> </ul>	<ul> <li>ECO;</li> <li>Contractors Environmental Representative;</li> <li>Senior Environmental Management</li> </ul>	Monthly Reports
Groundwater	All Impacts Identified in the EMP	<ul> <li>Site Inspections and checklists;</li> <li>Report review and development of corrective action plans</li> </ul>	<ul> <li>Environmental specialist, ECO</li> <li>Senior Environmental Management</li> </ul>	<ul> <li>Monthly;</li> <li>If pollution event occurs at boreholes.</li> </ul>



# 24 INDICATE THE FREQUENCY OF THE SUBMISSION OF THE PERFORMANCE ASSESSMENT/ ENVIRONMENTAL AUDIT REPORT

The result of environmental monitoring and compliance to the approved EMPR will be undertaken every year and submitted to the DMR in the form of an environmental performance assessment. Included in the report will be the following relevant information:

- The period when the performance assessment was conducted;
- The scope of the assessment;
- The procedures used for conducting the assessment;
- Interpreted information gained from monitoring the EMPR;
- Evaluation criteria used during the assessment;
- Results of the assessment are to be discussed and mention must be made of any gaps in the EMPR and how it can be rectified; and
- Yearly updated layout plans.

Any emergency or unforeseen impacts will be reported immediately to the DMR and other relevant government departments.

#### 25 ENVIRONMENTAL AWARENESS PLAN AND TRAINING

Training and environmental awareness is an integral part of a complete EMPR. The overall aim of the training will be to ensure that all site staff are informed of their relevant requirements and obligations pertaining to the relevant authorisations, licences, permits and the approved EMPR and protection of the environment.

The applicant and contractor must ensure that all relevant employees are trained and capable of carrying out their duties in an environmentally responsible and compliant manner and are capable of complying with the relevant environmental requirements. To obtain buy-in from staff, individual employees need to be involved in:

- Identifying the relevant risks;
- Understanding the nature of risks;
- · Devising risk controls; and
- Given incentive to implement the controls in terms of legal obligations.

The applicant shall ensure that adequate environmental training takes place. All employees shall have been given an induction presentation on environmental awareness. Where possible, the presentation needs to be conducted in the language of the employees. All training must be formally recorded and attendance registers retained. The environmental training should, as a minimum, include the following:

- General background and definition to the environment;
- The importance of compliance with all environmental policies;
- The environmental impacts, actual or potential, of their work activities;
- Compliance with mitigation measures proposed for sensitive areas;
- The environmental benefits of improved personal performance;
- Their roles and responsibilities in achieving compliance with the environmental policy and procedures and with the requirement of the applicant's environmental management systems, including emergency preparedness and response requirements;
- The potential consequences (legal and/or other) of departure from specified operating procedures;



- The mitigation measures required to be implemented when carrying out their work activities; and
- All operational risks must be identified and processes established to mitigate such risk, proactively.
   Thus, the applicant needs to inform the employees of any environmental risks that may result from their work, and how these risks must be dealt with in order to avoid pollution and/or degradation of the environment.

In the case of new staff (including contract labour) the contractor / applicant shall keep a record of adequate environmental induction training.

## 25.1 MANNER IN WHICH EMPLOYEES WILL BE INFORMED OF ENVIRONMENTAL RISKS

Environmental awareness could be fostered by induction course for all personnel on site, before commencing site visits. Personnel should also be alerted to particular environmental concerns associated with their tasks for the area in which they are working. Courses must be given by suitably qualified personnel and in a language and medium understood by personnel. The environmental awareness training programme will include the following:

- 1. Occupational Health and Safety Training (OHS); and
- 2. Environmental Awareness Training EMPR management actions.

Environmental awareness training will focus on the following specific aspects and be undertaken in "Tool box talk "topics prior to site access:

- 1. Waste collection and disposal; and
- 2. EMPR management options and application.

### 25.2 MANNER IN WHICH RISKS WILL BE DEALT WITH TO AVOID POLLUTION OR DEGRADATION

The broad measures to control or remedy any causes of pollution or environmental degradation as a result of the proposed prospecting activities taking place are provided below:

- Contain potential pollutants and contaminants (where possible) at source;
- Handling of potential pollutants and contaminants (where possible) must be conducted in bunded areas and on impermeable substrates;
- Ensure the timeous clean-up of any spills;
- Implement a waste management system for all waste stream present on site;
- Investigate any I&AP claims of pollution or contamination as a result of mining activities; and
- Implement the impact management objectives, outcomes and actions, as described in Section 26 above.

It is of critical importance that the broad measures to control or remedy any causes of pollution or environmental degradation are applied during onsite prospecting activities.

## 26 SPECIFIC INFORMATION REQUIRED BY THE COMPETENT AUTHORITY

No additional information was requested or is deemed necessary.



#### **27 UNDERTAKING**

The EAP herewith confirms:

THE LAT HER	CVVICI	Commis.	
	(a)	The correctness of the information provided in the reports;	
	(b)	The inclusion of comments and inputs from stakeholders and I&AP's;	
	(c)	The inclusion of inputs and recommendations from the specialist reports where relevant; and	
	(d)	That the information provided by the EAP to interested and affected parties and any responses	
		by the EAP to comments or inputs made by interested and affected parties are correctly $\frac{1}{2}$	
		reflected herein.	
Sigr	natur	e of the environmental assessment practitioner:	
Env	ironi	mental Impact Management Services (Pty) Ltd	
Nar	Name of company:		
Dat	e:		
The Applicar	nt hei	rewith confirms	
	(a)	The person whose name and identity number is stated below is the person authorised to act	
		as representative of the Applicant in terms of the resolution submitted with the application;	
	(b)	The applicant undertakes to execute the Environmental Management Programme as	
		proposed.	
Sign	Signature of the applicant / Signature on behalf of the applicant:		
Nan	ne of	company (if applicable):	

Date:

Identity Number of Applicant's Representative



#### **28 REFERENCES**

The Biodiversity Company, 2019, Biodiversity Desktop Assessment: Prospecting Right Application without Bulk Sampling on Jaagers Plaat (Area 2)

SRK Consulting, 2019, Geohydrological Specialist Study: Jaagers Plaat Area

PGS Heritage, 2019, Heritage Impact Assessment: Jaagers Plaat Prospecting Right Application for Black Mountain Mining

Banzai Environmental, 2019, Palaeontological Desktop Assessment For Five Proposed Black Mountain Mining Prospecting Right Applications, Without Bulk Sampling, In The Northern Cape

C. Chidley, R. Le Roux, E. Holton, 2011, Environmental Management Framework And Strategic Environmental Management Plan for Namakwa District Municipality

Department of Environmental Affairs, Department of Mineral Resources, Chamber of Mines, South African Mining and Biodiversity Forum, and South African National Biodiversity Institute, 2013, Mining and Biodiversity Guideline: Mainstreaming biodiversity into the mining sector

Department of Water Affairs, South Africa, September 2011. Classification of Significant Water Resources (River, Wetlands, Groundwater and Lakes) in the Upper, Middle and Lower Vaal Water Management Areas (WMA) 8, 9, 10: Status Quo Report. DWA, Pretoria.

Department of Water Affairs and Forestry, 2008. Best Practice Guideline A6: Water Management for Underground Mines.

Google Earth, 2019.

National Environmental Management Act no 107 of 1998 (NEMA). Republic of South Africa.

Minerals and Petroleum resources Development Act (No.28 of 2002) (MPRDA). Republic of South Africa.

Government Notice 1411 in Government Gazette 41321 of 15 December 2017, Regulations on The Protection of The Karoo Central Astronomy Advantage Areas In Terms of The Astronomy Geographic Advantage Act, Act 21 of 2007.

National Water Act (No. 36 of 1998) (NWA). Republic of South Africa.

Namakwa District Municipality, Integrated Development Plan 2017 – 2022.

Khai Ma Local Municipality, Integrated Development Plan 2012- 2017.

Hantam Local Municipality, Integrated Development Plan 2019-2020.

Bridging the research—implementation gap: Mainstreaming biodiversity into the South African mining sector - Scientific Figure on ResearchGate. Available from: https://www.researchgate.net/figure/The-mitigation-hierarchy-for-dealing-with-negative-impacts-on-biodiversity\_fig2\_325452359 [accessed 12 Jul, 2019]



#### **29 APPENDICES**

#### 29.1 APPENDIX A: DETAILS AND EXPERIENCE OF THE EAP



# 29.2 APPENDIX B: PUBLIC PARTICIPATION



#### **29.3 APPENDIX C: MAPS**



# 29.4 APPENDIX D: FINAL REHABILITATION, DECOMMISSIONING AND CLOSURE PLAN



# **29.5 APPENDIX E: SPECIALIST REPORTS**



# 29.6 APPENDIX E1: HERITAGE IMPACT ASSESSMENT REPORT



# 29.8 APPENDIX E2: PALAEONTOLOGICAL IMPACT ASSESSMENT REPORT



# 29.9 APPENDIX E3: WATER RESOURCE ASSESSMENT REPORT



# 29.10 APPENDIX E4: ECOLOGICAL ASSESSMENT REPORT



# 29.11 APPENDIX F: IMPACT ASSESSMENT CALCULATIONS