

The Administrative Building Albion Spring 183 Main Road Rondebosch 7700 Postnet Suite 206 P Bag X18 Rondebosch 7701 South Africa T: +27 (0) 21 659 3060 **F**: +27 (0) 21 685 7105 E: capetown@srk.co.za



www.srk.co.za

6 April 2023 581877

Assistant Director Department of Forestry, Fisheries and the Environment: Integrated Environmental Authorisation Cnr. Steve Biko and Soutpansberg Road 473 Steve Biko, Arcadia, Pretoria, 8000

Attention: Mohammad Essop

Dear Mohammed

Environmental Authorisation for the Basic Assessment for the Stilfontein Photovoltaic **Facilities Cluster and Associated Infrastructure, North West Province:** Site Sensitivity Verification Report for Sparrow PV

1. Introduction

South Africa Mainstream Renewable Power (Pty) Ltd (Mainstream) propose to construct up to nine Photovoltaic (PV) facilities (or "projects") and associated infrastructure for the Stilfontein PV Cluster. The Stilfontein Cluster is located ~20 km south-west of Potchefstroom and ~6 km north-east of Stilfontein, in the in the City of Matlosana and JB Marks Local Municipalities and Dr Kenneth Kaunda District Municipality (DKKDM) in North West Province (Figure 1-1). The Stilfontein Cluster lies within the Klerksdorp Renewable Energy Development Zone (REDZ).

A Basic Assessment (BA) process in terms of the National Environmental Management Act 107 of 1998, as amended (NEMA) and the EIA Regulations, 2014, as amended, is required to support an application for EA for the project(s). SRK Consulting (South Africa) (Pty) Ltd (SRK) was appointed by Mainstream to undertake the BA processes for each project in the Stilfontein PV Cluster.

Partners R Armstrong, P Aucamp, JS Bartels, CM Bauman, N Brien, LSE Coetser, CD Dalgliesh, IT Doku, BM Engelsman, R Gardiner, M Hinsch, SG Jones, W Jordaan, WC Joughin, DA Kilian, F Lake, JA Lake, LM Linzer, NG Macfarlane, V Maharaj, I Mahomed, JI Mainama, HAC Meintjes, MJ Morris, DH Mossop, GP Nel, RD O'Brien, VS Reddy, PJ Shepherd, T Shepherd, MJ Sim, JS Stiff, M van Huyssteen, AT van Zyl, MD Wanless, ML Wertz

Directors R Armstrong, V Maharaj, TJ McGurk, VS Reddy, T Shepherd, JS Stiff, AT van Zyl

Associate Partners PL Burmeister, LI Boshoff, T Claassen, SA de Villiers, M du Toit, AM Robertshaw, N Rump, LC Shand, LH Spies, JM Walls

Consultants JM Brown, PrSci Nat, JR Dixon, PrEng, GC Howell, PrEng, PhD, WC Joughin, PrEng, MSc, PR Labrum, PrEng, LM Linzer, PrSci Nat, PhD, SA Lorentz, Agric. Eng, PhD, RRW McNeill, PrTech Eng, HAC Meintjes, PrEng, MSc, PN Rosewarne, PrSci Nat, MSc, VM Simposya, PrSci Nat, TR Stacey, PrEng, DSc, PJ Terbrugge, PrSci Nat, MSc, HFJ Theart, PrSci Nat, PhD, DJ Venter, PrTech Eng, A Wood, PrSci Nat, PhD

Cape Town Durban

African Offices:

East London Pietermaritzburg Ggeberha (Port Elizabeth)

Pretoria Accra

Lubumbashi

+ 27 (0) 21 659 3060 + 27 (0) 31 279 1200 + 27 (0) 43 748 6292 + 27 (0) 11 441 1111 + 27 (0) 33 347 5069 + 27 (0) 41 509 4800

+ 27 (0) 12 361 9821 + 23 (3) 24 485 0928

+ 243 (0) 81 999 9775

Group Offices: Africa Asia Australia Europe North America South America



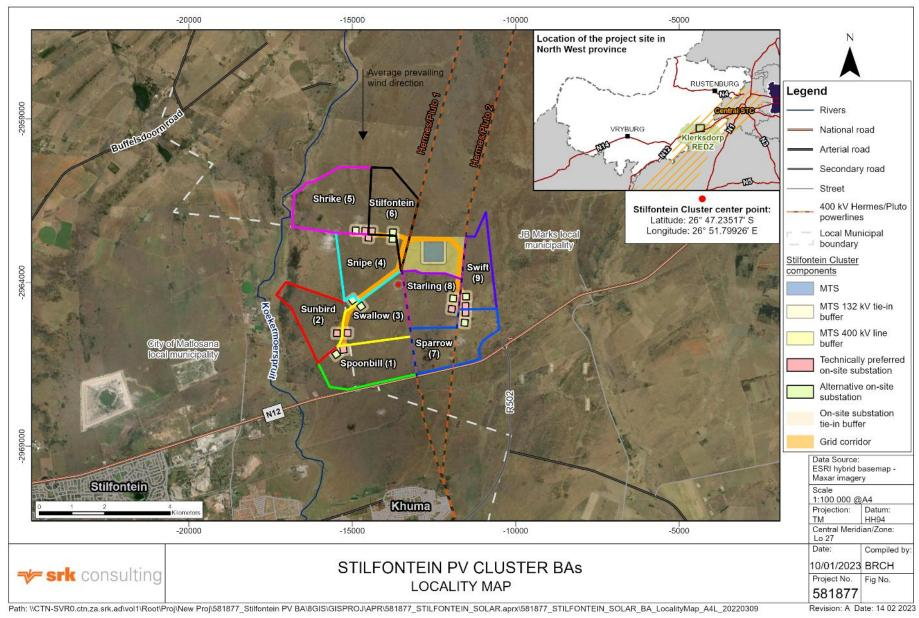


Figure 1-1: Locality Map

Separate EAs are to be applied for the individual projects in the Stilfontein Cluster (as well as the associated grid connections):

- 9 x PV facilities, including 11-33 kV transmission lines, each including Battery Energy Storage Systems (BESS), and 9 x Independent Power Producer (IPP)-side on-site substations;
- 9 x Eskom-side on-site substations and 132 kV transmission lines to the Main Transmission Station (MTS); and
- 1 x MTS and 400 kV lines to existing Hermes Pluto transmission lines.

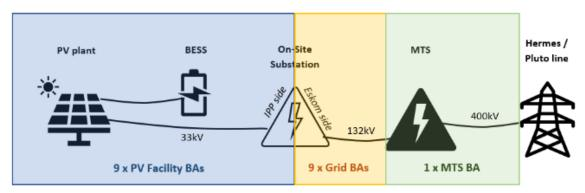


Figure 1-2: Components included in the individual BA processes for the Stilfontein Cluster

In terms of Regulation 16(1)(b)(v) of the NEMA EIA Regulation, 2014, an application for EA must include "the report generated by the national web based environmental screening tool", and on 5 July 2019, notice was given that that the submission of such a report would be compulsory after 90 days of publication of this notice (i.e. by 4 October 2019 – GN R 960). As such, the national web based environmental screening report is hereby appended for the Sparrow PV application.

2. Site Sensitivity Verification

The DFFE have advised that it is the responsibility of the Environmental Assessment Practitioner (EAP) to confirm whether these specialist studies will be conducted or provide a motivation as to why the specialist studies will not be conducted as part of the BA processes. SRK's opinion in this regard (as presented below) and the proposed specialist studies were discussed and agreed on during the Pre-Application Meeting held on 1 March 2022.

This site sensitivity verification report relates specifically to Sparrow PV project.

All specialists, except the Socio-Economic Specialist, conducted site visits in February 2022, and confirmed that it was the appropriate time and season to undertake a site visit to adequately verify the site sensitivity.



Figure 2-1: Photograph of the Stilfontein Cluster from the N12 highway

2.1 Site Sensitivity Verification

An indication of which specialist studies are to be undertaken and a motivation as to why certain specialist studies will not be undertaken, based on site verification, is provided in Table 2-1 below.

Table 2-1: Site sensitivity verification of the Sparrow PV

Studies Required in Terms of the Screening Tool	Screening Sensitivity	Sensitivity Verification ¹	Reference / Motivation as to why not conducted	
Agricultural Impact Assessment	High	Very Low	A soil and land capability study has been undertaken and identified that the agricultural sensitivity of the site is Very Low due to soil, slope, temperatures or rainfall. Non-arable land.	
Landscape (solar) Impact Assessment	Very High	High	A Visual Impact Assessment has been undertaken and identified that the site is rated as High landscape (solar) sensitivity due to the proximity of residential areas and receptors, rural nature of the project area and the vast project area.	
Archaeological and Cultural Heritage Impact Assessment	Very High	Low	The site is rated as Very High heritage sensitivity because it is located within 2 km of a Grade II heritage site and of very high paleontological sensitivity. A combined heritage study will be	
Paleontology Impact Assessment	Very High		undertaken to address the archaeological and paleontological impact of the development.	
Aquatic Biodiversity Impact Assessment	Very High	Very Low	The project site does not overlap with any areas classified as Aquatic Critical Biodiversity Areas (CBA). However, an Aquatic Biodiversity Impact Assessment report, nevertheless has been compiled confirming this.	
Terrestrial Biodiversity Impact Assessment	Very High	High	Most of the project footprint is located within areas classified as Terrestrial Ecological Support Area (ESA) and Critical Biodiversity Area (CBA).	
Plant Species Assessment	Medium	Medium	While no SCC were identified on the site, specialist confirmed that SCC are likely to be present in the habitats identified on site.	
Animal Species Assessment	Medium	Medium	While no SCC were identified on the site, the specialist confirm that SCC are likely to be present in the habitats identified on s specifically the degraded and rocky habitats.	
Avian Assessment	Low	High	An avian specialist has been appointed by the proponent to compile an impact assessment.	
Geotechnical Assessment	N/A	N/A	The proponent will obtain geotechnical input for the design of the facility.	
Socio-Economic Assessment	N/A	N/A	The development and operation of the facility may result in an increase in revenue and / or jobs and may have regional economic benefits. As such, SRK considers it necessary to conduct a Socio-Economic Impact Assessment.	
Civil Aviation Assessment	Low	Insignificant	No major or other types of civil aviation aerodromes are located near the Stilfontein Cluster, therefore it is anticipated that impacts to civil aviation will be insignificant. Comments from relevant authorities, e.g. the SACAA, will be sought through the stakeholder engagement process.	
Defence Assessment	Low	Insignificant	It is anticipated that impacts to defense will be insignificant. Comment from relevant authorities will be sought through the stakeholder engagement process.	

¹ An EAP or specialist is only required to confirm the sites sensitivity (by means of "site sensitivity verification") for themes for which a Protocol exists, in accordance with the requirements set out in the relevant Protocol. Where N/A is indicated, there is no Protocol and therefore "site sensitivity verification" has not been provided, rather a motivation as to why no specialist study is required.

581877_Stilfontein PV BA_Site Sensitivity Report_7_Sparrow PV

Studies Required in Terms of the Screening Tool	Screening Sensitivity	Sensitivity Verification ¹	Reference / Motivation as to why not conducted
Radio Frequency Interference (RFI)	Low	Insignificant	It is anticipated that impacts to civil aviation will be insignificant. However, comment from relevant authorities will be sought through the stakeholder engagement process.

3. Proposed Specialist Studies

To summarise, SRK has undertaken the following specialist studies to inform this project:

- Biodiversity Impact Assessment (including terrestrial and aquatic ecology);
- Soil and Land Capability Assessment;
- Socio-Economic Assessment;
- Heritage Assessment (including archaeology and palaeontology); and
- Visual Impact Assessment.

Yours faithfully,

SRK Consulting (South Africa) (Pty) Ltd



Kate Steyn

Principal Environmental Consultant

SCREENING REPORT FOR AN ENVIRONMENTAL AUTHORIZATION AS REQUIRED BY THE 2014 EIA REGULATIONS – PROPOSED DEVELOPMENT FOOTPRINT ENVIRONMENTAL SENSITIVITY

EIA Reference number: TBC

Project name: Stilfontein Cluster PV

Project title: Sparrow up to 150 MW Photovoltaic (PV) facility, including 11-33 kV powerline, Battery Energy Storage System (BESS), Independent Power Producer (IPP)-side of on-site substation and associated internal infrastructure and structures, Stillfontein, North West Province, South Africa

Date screening report generated: 16/03/2023 13:26:08

Applicant: Mainstream Renewable Power South Africa (Pty) Ltd

Compiler: SRK Consulting (South Africa) (Pty) Ltd

Compiler signature:

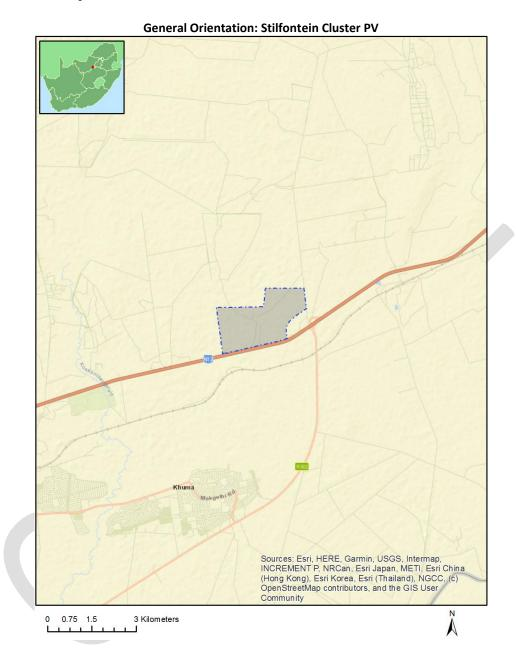
Application Category: Utilities Infrastructure | Electricity | Generation | Renewable | Solar | PV

Table of Contents

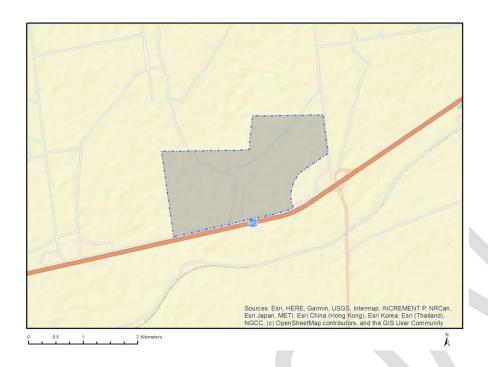
Proposed Project Location	3
Orientation map 1: General location	3
Map of proposed site and relevant area(s)	4
Cadastral details of the proposed site	4
Wind and Solar developments with an approved Environmental Authorisation or applications under consideration within 30 km of the proposed area	
Environmental Management Frameworks relevant to the application	6
Environmental screening results and assessment outcomes	6
Relevant development incentives, restrictions, exclusions or prohibitions	7
Proposed Development Area Environmental Sensitivity	
Specialist assessments identified	7
Results of the environmental sensitivity of the proposed area	9
MAP OF RELATIVE AGRICULTURE THEME SENSITIVITY	9
MAP OF RELATIVE ANIMAL SPECIES THEME SENSITIVITY	10
MAP OF RELATIVE AQUATIC BIODIVERSITY THEME SENSITIVITY	11
MAP OF RELATIVE ARCHAEOLOGICAL AND CULTURAL HERITAGE THEME SENSITIVITY	12
MAP OF RELATIVE AVIAN THEME SENSITIVITY	13
MAP OF RELATIVE CIVIL AVIATION (SOLAR PV) THEME SENSITIVITY	14
MAP OF RELATIVE DEFENCE THEME SENSITIVITY	15
MAP OF RELATIVE LANDSCAPE (SOLAR) THEME SENSITIVITY	16
MAP OF RELATIVE PALEONTOLOGY THEME SENSITIVITY	17
MAP OF RELATIVE PLANT SPECIES THEME SENSITIVITY	18
MAP OF RELATIVE RFI THEME SENSITIVITY	19
MAP OF RELATIVE TERRESTRIAL BIODIVERSITY THEME SENSITIVITY	20

Proposed Project Location

Orientation map 1: General location



Map of proposed site and relevant area(s)



Cadastral details of the proposed site

Property details:

No	Farm Name	Farm/ Erf No	Portion	Latitude	Longitude	Property Type
1	FLINT	411	0	26°47'47.99S	26°53'31.73E	Farm
2	DOORNPLAAT	410	0	26°47'43.21S	26°52'17.45E	Farm
3	FLINT	411	1	26°47'21.47S	26°53'27.49E	Farm Portion
4	DOORNPLAAT	410	3	26°47'30.16S	26°52'38.14E	Farm Portion

Development footprint¹ vertices:

Footprint	Latitude	Longitude
1	26°47'45.93S	26°52'54.1E
1	26°47'40.11S	26°52'54.75E
1	26°47'38.8S	26°52'54.9E
1	26°47'38.78S	26°52'56.54E
1	26°47'38.75S	26°52'58.3E
1	26°47'38.19S	26°53'37.02E
1	26°47'55.99S	26°53'39.38E
1	26°47'58.68S	26°53'39.74E
1	26°47'59.39S	26°53'38.55E

¹ "development footprint", means the area within the site on which the development will take place and incudes all ancillary developments for example roads, power lines, boundary walls, paving etc. which require vegetation clearance or which will be disturbed and for which the application has been submitted.

Page 4 of 20

1	26°47'59.4S	26°53'38.55E
1	26°48'1.62S	26°53'34.85E
1	26°48'1.63S	26°53'34.85E
1	26°48'1.73S	26°53'34.68E
1	26°48'6.27S	26°53'27.32E
1	26°48'7.41S	26°53'25.49E
1	26°48'7.41S	26°53'25.49E
1	26°48'7.89S	26°53'24.74E
1	26°48'8.57S	26°53'23.83E
1	26°48'9.29S	26°53'22.96E
1	26°48'10.06S	26°53'22.14E
1	26°48'10.89S	26°53'21.4E
1	26°48'11.75S	26°53'20.71E
1	26°48'12.19S	26°53'20.4E
1	26°48'12.66S	26°53'20.08E
_		26°53'19.52E
1	26°48'13.59S	
1	26°48'14.56S	26°53'19.03E
1	26°48'15.56S	26°53'18.61E
1	26°48'15.58S	26°53'18.59E
1	26°48'16.57S	26°53'18.26E
1	26°48'17.61S	26°53'18E
1	26°48'18.66S	26°53'17.8E
1	26°48'19.71S	26°53'17.68E
1	26°48'20.78S	26°53'17.64E
1	26°48'21.84S	26°53'17.68E
1	26°48'22.9S	26°53'17.8E
1	26°48'23.95S	26°53'17.99E
1	26°48'24.99S	26°53'18.26E
1	26°48'26.01S	26°53'18.6E
1	26°48'27S	26°53'19.02E
1	26°48'27.46S	26°53'19.25E
1	26°48'28.47S	26°53'16.54E
1	26°48'29.56S	26°53'12.99E
1	26°48'29.83S	26°53'12.13E
1	26°48'30.81S	26°53'8.07E
1	26°48'32.61S	26°52'59.02E
1	26°48'33.43S	26°52'54.86E
1	26°48'33.92S	26°52'52.41E
1	26°48'34.21S	26°52'50.94E
	26°48'34.67S	26°52'48.61E
1		
1	26°48'34.67S	26°52'48.61E
1	26°48'34.96S	26°52'47.12E
1	26°48'35.08S	26°52'46.53E
1	26°48'35.7S	26°52'43.4E
1	26°48'36.11S	26°52'41.32E
1	26°48'36.11S	26°52'41.31E
1	26°48'36.42S	26°52'39.85E
1	26°48'36.64S	26°52'38.8E
1	26°48'36.95S	26°52'37.29E
1	26°48'37.11S	26°52'36.53E
1	26°48'40.08S	26°52'22.25E
1	26°48'41.61S	26°52'14.64E
1	26°48'41.89S	26°52'13.23E
1	26°48'42.6S	26°52'9.68E
1	26°48'42.93S	26°52'8.05E
1	26°48'41.61S	26°52'7.86E
1	26°48'40.45S	26°52'7.67E
1	26°48'39.53S	26°52'7.52E
	26°48'32.74S	26°52'6.47E
I 1		
1	26°48'30.95S	26°52'6.19E

1	26°48'29.12S	26°52'5.91E
1	26°48'26.14S	26°52'5.45E
1	26°48'19.34S	26°52'4.39E
1	26°48'17.48S	26°52'4.09E
1	26°48'15.6S	26°52'3.8E
1	26°48'5.83S	26°52'2.28E
1	26°48'5.57S	26°52'2.25E
1	26°48'4.89S	26°52'2.14E
1	26°48'4.86S	26°52'2.14E
1	26°48'4.83S	26°52'2.13E
1	26°48'3.24S	26°52'1.89E
1	26°48'0.48S	26°52'1.45E
1	26°47'59.06S	26°52'1.23E
1	26°47'58.16S	26°52'1.09E
1	26°47'57.48S	26°52'0.99E
1	26°47'57.46S	26°52'2.44E
1	26°47'57.42S	26°52'5.15E
1	26°47'57.4S	26°52'6.53E
1	26°47'56.82S	26°52'47.74E
1	26°47'56.77S	26°52'50.89E
1	26°47'56.77S	26°52'51.16E
1	26°47'56.76S	26°52'51.42E
1	26°47'56.75S	26°52'52.88E
1	26°47'49.69S	26°52'53.68E
1	26°47'46.12S	26°52'54.07E
1	26°47'45.93S	26°52'54.1E

Wind and Solar developments with an approved Environmental Authorisation or applications under consideration within 30 km of the proposed area

No	EIA Reference No	Classification	Status of	Distance from proposed
			application	area (km)
1	12/12/20/2122	Solar PV	Approved	20.6
2	12/12/20/2513/3	Solar PV	Approved	17.7
3	12/12/20/2629	Solar PV	Approved	20.6
4	14/12/16/3/3/2/778	Solar PV	Approved	6.9
5	12/12/20/2513/1	Solar PV	Approved	17.7
6	12/12/20/2513/2	Solar PV	Approved	22.9
7	12/12/20/2513/1/AM3	Solar PV	Approved	17.7
8	14/12/16/3/3/2/777	Solar PV	Approved	8.7
9	12/12/20/2513/4	Solar PV	Approved	17.7

Environmental Management Frameworks relevant to the application

No intersections with EMF areas found.

Environmental screening results and assessment outcomes

The following sections contain a summary of any development incentives, restrictions, exclusions or prohibitions that apply to the proposed development footprint as well as the most environmental sensitive features on the footprint based on the footprint sensitivity screening

Page 6 of 20 **Disclaimer applies** results for the application classification that was selected. The application classification selected for this report is:

Utilities Infrastructure | Electricity | Generation | Renewable | Solar | PV.

Relevant development incentives, restrictions, exclusions or prohibitions

The following development incentives, restrictions, exclusions or prohibitions and their implications that apply to this footprint are indicated below.

Incentive, restriction or prohibition	Implication
Strategic Transmission Corridor-Central corridor	https://screening.environment.gov.za/ScreeningDownloads/DevelopmentZones/Combined EGI.pdf
Renewable energy development zones 10- Klerksdorp	https://screening.environment.gov.za/ScreeningDownloads/DevelopmentZones/Combined_REDZ.pdf

Proposed Development Area Environmental Sensitivity

The following summary of the development footprint environmental sensitivities is identified. Only the highest environmental sensitivity is indicated. The footprint environmental sensitivities for the proposed development footprint as identified, are indicative only and must be verified on site by a suitably qualified person before the specialist assessments identified below can be confirmed.

Theme	Very High sensitivity	High sensitivity	Medium sensitivity	Low sensitivity
Agriculture Theme		X		
Animal Species Theme			Х	
Aquatic Biodiversity Theme	X			
Archaeological and Cultural Heritage Theme	Х			
Avian Theme				Х
Civil Aviation (Solar PV) Theme				Х
Defence Theme				Х
Landscape (Solar) Theme	Х			
Paleontology Theme	Х			
Plant Species Theme			Х	
RFI Theme				Х
Terrestrial Biodiversity Theme	Χ			

Specialist assessments identified

Based on the selected classification, and the known impacts associated with the proposed development, the following list of specialist assessments have been identified for inclusion in the assessment report. It is the responsibility of the EAP to confirm this list and to motivate in the assessment report, the reason for not including any of the identified specialist study including the provision of photographic evidence of the footprint situation.

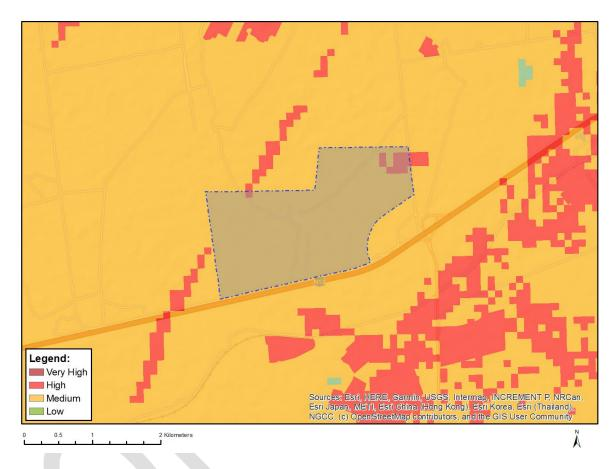
No	Specialist	Assessment Protocol	
	assessment		
1	Agricultural Impact	https://screening.environment.gov.za/ScreeningDownloads/Asse	

	Assessment	
	Assessment	<u>ssmentProtocols/Gazetted_WindAndSolar_Agriculture_Assessme</u> nt_Protocols.pdf
2	Landscape/Visual Impact	https://screening.environment.gov.za/ScreeningDownloads/Asse
_	Assessment	ssmentProtocols/Gazetted General Requirement Assessment P
2	Avahagalarianland	rotocols.pdf
3	Archaeological and Cultural Heritage Impact	https://screening.environment.gov.za/ScreeningDownloads/Asse
	Assessment	ssmentProtocols/Gazetted General Requirement Assessment P
		<u>rotocols.pdf</u>
4	Palaeontology Impact Assessment	https://screening.environment.gov.za/ScreeningDownloads/Asse
	Assessment	ssmentProtocols/Gazetted General Requirement Assessment P
		<u>rotocols.pdf</u>
5	Terrestrial Biodiversity	https://screening.environment.gov.za/ScreeningDownloads/Asse
	Impact Assessment	ssmentProtocols/Gazetted_Terrestrial_Biodiversity_Assessment_
		<u>Protocols.pdf</u>
6	Aquatic Biodiversity	https://screening.environment.gov.za/ScreeningDownloads/Asse
	Impact Assessment	ssmentProtocols/Gazetted Aquatic Biodiversity Assessment Pr
		<u>otocols.pdf</u>
7	Civil Aviation Assessment	https://screening.environment.gov.za/ScreeningDownloads/Asse
		ssmentProtocols/Gazetted Civil Aviation Installations Assessme
		nt Protocols.pdf
8	Defense Assessment	https://screening.environment.gov.za/ScreeningDownloads/Asse
		ssmentProtocols/Gazetted Defence Installations Assessment Pr
		<u>otocols.pdf</u>
9	RFI Assessment	https://screening.environment.gov.za/ScreeningDownloads/Asse
		ssmentProtocols/Gazetted General Requirement Assessment P
		rotocols.pdf
10	Geotechnical Assessment	https://screening.environment.gov.za/ScreeningDownloads/Asse
		ssmentProtocols/Gazetted General Requirement Assessment P
		rotocols.pdf
11	Socio-Economic	https://screening.environment.gov.za/ScreeningDownloads/Asse
	Assessment	ssmentProtocols/Gazetted General Requirement Assessment P
		rotocols.pdf
12	Plant Species Assessment	https://screening.environment.gov.za/ScreeningDownloads/Asse
		ssmentProtocols/Gazetted Plant Species Assessment Protocols.
		pdf
13	Animal Species	https://screening.environment.gov.za/ScreeningDownloads/Asse
	Assessment	ssmentProtocols/Gazetted Animal Species Assessment Protoco
		ls.pdf
		- contract

Results of the environmental sensitivity of the proposed area.

The following section represents the results of the screening for environmental sensitivity of the proposed footprint for relevant environmental themes associated with the project classification. It is the duty of the EAP to ensure that the environmental themes provided by the screening tool are comprehensive and complete for the project. Refer to the disclaimer.

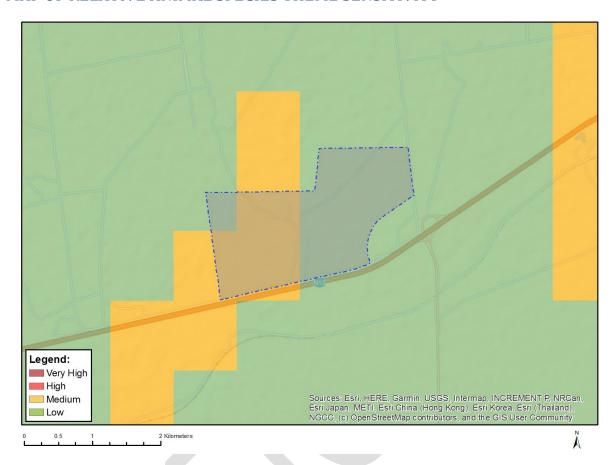
MAP OF RELATIVE AGRICULTURE THEME SENSITIVITY



Very High sensitivity	High sensitivity	Medium sensitivity	Low sensitivity
	X		

Sensitivity	Feature(s)
High	Land capability;09. Moderate-High/10. Moderate-High
Medium	Land capability;06. Low-Moderate/07. Low-Moderate/08. Moderate

MAP OF RELATIVE ANIMAL SPECIES THEME SENSITIVITY

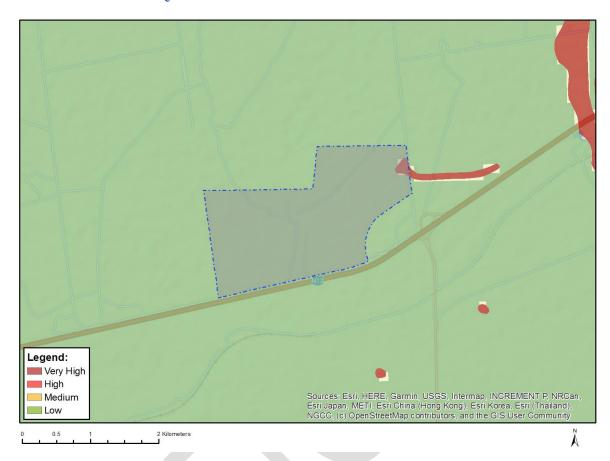


Where only a sensitive plant unique number or sensitive animal unique number is provided in the screening report and an assessment is required, the environmental assessment practitioner (EAP) or specialist is required to email SANBI at eiadatarequests@sanbi.org.za listing all sensitive species with their unique identifiers for which information is required. The name has been withheld as the species may be prone to illegal harvesting and must be protected. SANBI will release the actual species name after the details of the EAP or specialist have been documented.

Very High sensitivity	High sensitivity	Medium sensitivity	Low sensitivity
		Х	

Sensitivity	Feature(s)
Low	Subject to confirmation
Medium	Mammalia-Hydrictis maculicollis

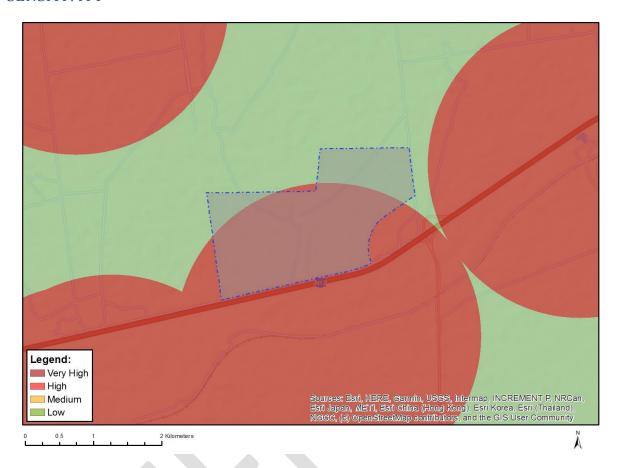
MAP OF RELATIVE AQUATIC BIODIVERSITY THEME SENSITIVITY



Very High sensitivity	High sensitivity	Medium sensitivity	Low sensitivity
X			

Sensitivity	Feature(s)	
Low	Low sensitivity	
Very High	Aquatic CBAs	

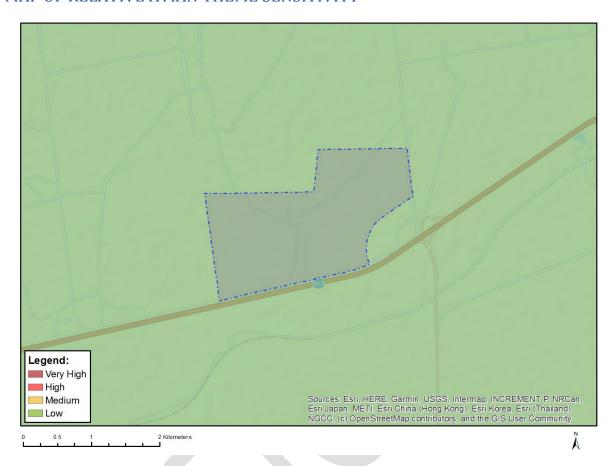
MAP OF RELATIVE ARCHAEOLOGICAL AND CULTURAL HERITAGE THEME SENSITIVITY



Very High se	nsitivity	High sensitivit	y Mediun	n sensitivity	Low sensitivity
Х					

Sensitivity	Feature(s)
Low	Low sensitivity
Very High	Within 2km of a Grade II Heritage site

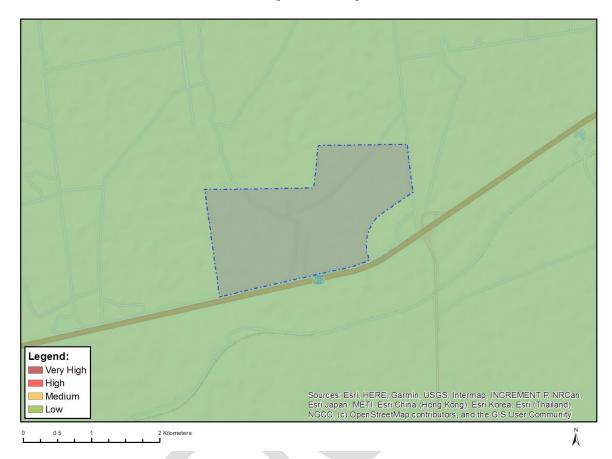
MAP OF RELATIVE AVIAN THEME SENSITIVITY



Very High sensitivity	High sensitivity	Medium sensitivity	Low sensitivity
			Χ

Sensitivity	Feature(s)	
Low	Low Sensitivity	

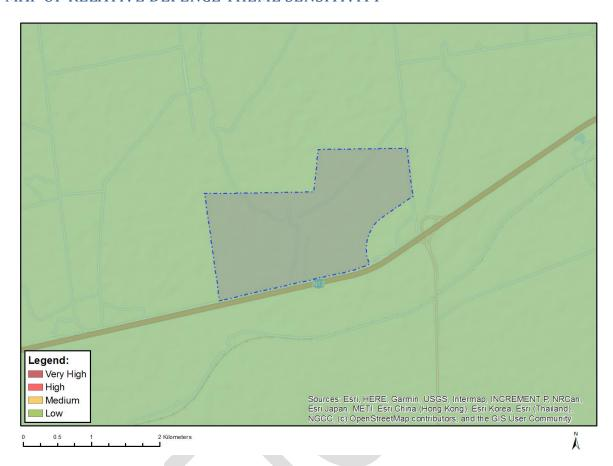
MAP OF RELATIVE CIVIL AVIATION (SOLAR PV) THEME SENSITIVITY



Very High sensitivity	High sensitivity	Medium sensitivity	Low sensitivity
			Χ

Sensitivity	Feature(s)
Low	No major or other types of civil aviation aerodromes

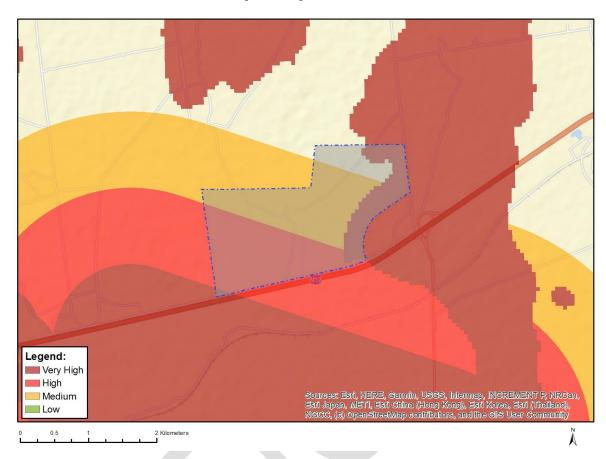
MAP OF RELATIVE DEFENCE THEME SENSITIVITY



Very High sensitivity	High sensitivity	Medium sensitivity	Low sensitivity
			Χ

Sensitivity	Feature(s)	
Low	Low sensitivity	

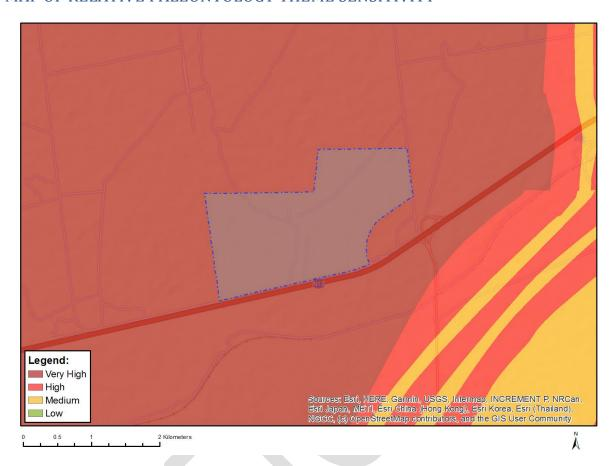
MAP OF RELATIVE LANDSCAPE (SOLAR) THEME SENSITIVITY



Very High sensitivity	High sensitivity	Medium sensitivity	Low sensitivity
X			

Sensitivity	Feature(s)
High	Between 1 and 2 km of a game farm
Medium	Between 2 and 3 km of a game farm
Very High	Within 1000 m of a game farm
Very High	Mountain tops and high ridges

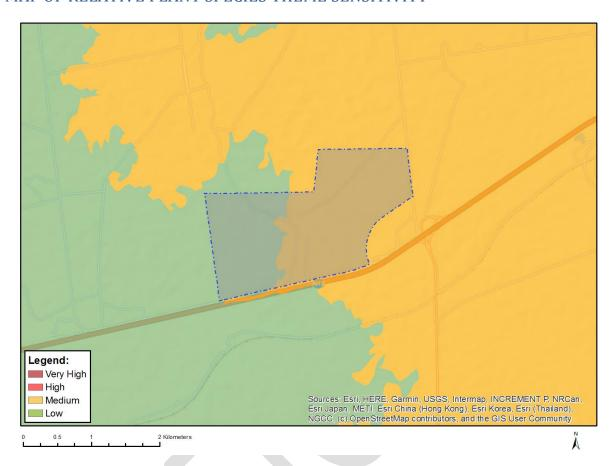
MAP OF RELATIVE PALEONTOLOGY THEME SENSITIVITY



Very High sensitivity	High sensitivity	Medium sensitivity	Low sensitivity
X			

Sensitivity	Feature(s)
Medium	Features with a Medium paleontological sensitivity
Very High	Features with a Very High paleontological sensitivity

MAP OF RELATIVE PLANT SPECIES THEME SENSITIVITY

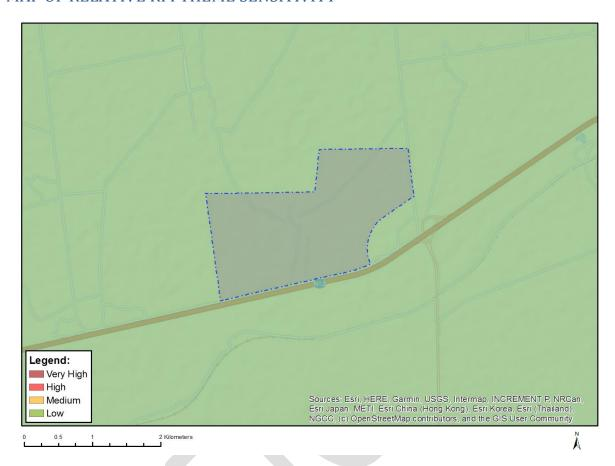


Where only a sensitive plant unique number or sensitive animal unique number is provided in the screening report and an assessment is required, the environmental assessment practitioner (EAP) or specialist is required to email SANBI at eiadatarequests@sanbi.org.za listing all sensitive species with their unique identifiers for which information is required. The name has been withheld as the species may be prone to illegal harvesting and must be protected. SANBI will release the actual species name after the details of the EAP or specialist have been documented.

Very High sensitivity	High sensitivity	Medium sensitivity	Low sensitivity
		Х	

Sensitivity	Feature(s)
Low	Low Sensitivity
Medium	Sensitive species 1261

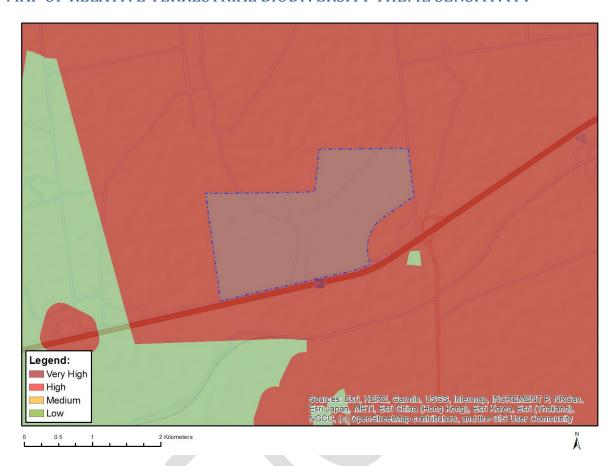
MAP OF RELATIVE RFI THEME SENSITIVITY



Very High sensitivity	High sensitivity	Medium sensitivity	Low sensitivity
			Χ

Sensitivity	Feature(s)	
Low	Low sensitivity	

MAP OF RELATIVE TERRESTRIAL BIODIVERSITY THEME SENSITIVITY



Very High sensitivity	High sensitivity	Medium sensitivity	Low sensitivity
X			

Sensitivity	Feature(s)	
Very High	Critical biodiveristy area 2	
Very High	Ecological support area 1	
Very High	Protected Areas Expansion Strategy	