ROBBEN ISLAND MSP A SECTION PHOTOGRAPIC SURVEY INTERIOR OF CELLS, ABLUTIONS AND RECREATION AREAS SPECIFIC REPAIRS

METHODOLOGY

Images have been reproduced in this document to enable easy access.

The survey was commissioned by Robben Island Museum to enable the upgrading of the 'Cell Stories' exhibition in A Section of the MSP.

The original digital images are high resolution 4288 x 3216 with a 72 DPI.

Images were taken with a Fujifilm Finepix S2960 digital camera.

Images follow the cell number sequence as laid out by architects drawing 021448/A2-01 dd. 2002-10-10 and the room data sheets starting from Cell 01.

Not all images are labelled, only the first image of each cell or space is labelled.

Photographs were taken of areas inside the cells that were repaired in 2008.

The images serve to identify the repaired area.

The images also serve to assist futre state of conservation assessments of the repaired area.

Where cells had had no repairs the fact is mentioned and no photo's were taken.

The original images are curated by RIM.

Copyright remains with RIM and the photographer in terms of section 27[23] of the National Heritage Resources Act, 25 of 1999.

Items using Film or Digital Capture. 2006.

Architectural drawings courtesy Groenewald Preller Architects

REFERENCES

Heritage Office of the NSW
Department of Planning:
Photographic Recording of Heritage

CELL 01







CELL 02





CELL 03 NO PHOTO CELL 04






CELL 05 NO PHOTO

CELL 06






CELL 07 NO PHOTO CELL 08









CELL 09











SA10 ENTRANCE LOBBY NO PHOTO
CELL12



















CELL 15 NO PHOTO

CELL 16






















CELL 19





CELL 20







CELL 21

