Phase 1 Cultural Heritage Impact Assessment:

THE DEVELOPMENT OF MASHIMONG PARK, ERF 892 TEMBISA, CITY OF EKURHULENI METROPOLITAN MUNICIPALITY, GAUTENG PROVINCE

Prepared for:

Information Decision Systems: Ms T Balmith

 Address: 20 Saddle Drive, Woodmead Office Park, Woodmead, 2129, Johannesburg; Tel: 087353 2576; E-mail: terisa@ids-cc.co.za

Prepared by:

J A van Schalkwyk (D Litt et Phil),

- Heritage Consultant: ASAPA Registration No.: 164 Principal Investigator: Iron Age, Colonial Period, Industrial Heritage.
- Postal Address: 62 Coetzer Avenue, Monument Park, 0181; Tel: 076 790 6777; E-mail: jvschalkwyk@mweb.co.za

Report No: 2019/JvS/017

• Status: Final

Date: February 2019

• Revision No: -

• Date: -















Copy Right:

This report is intended solely for the use of the individual or entity to whom it is addressed or to whom it was meant to be addressed. It is provided solely for the purposes set out in it and may not, in whole or in part, be used for any other purpose or by a third party, without the author's prior written consent.

Specialist competency:

Johan A van Schalkwyk, D Litt et Phil, heritage consultant, has been working in the field of heritage management for more than 40 years. Originally based at the National Museum of Cultural History, Pretoria, he has actively done research in the fields of anthropology, archaeology, museology, tourism and impact assessment. This work was done in Limpopo Province, Gauteng, Mpumalanga, North West Province, Eastern Cape Province, Northern Cape Province, Botswana, Zimbabwe, Malawi, Lesotho and Swaziland. Based on this work, he has curated various exhibitions at different museums and has published more than 70 papers, most in scientifically accredited journals. During this period, he has done more than 2000 impact assessments (archaeological, anthropological, historical and social) for various government departments and developers. Projects include environmental management frameworks, roads, pipeline-, and power line developments, dams, mining, water purification works, historical landscapes, refuse dumps and urban developments.

J A van Schalkwyk Heritage Consultant February 2019















SPECIALIST DECLARATION

I, J A van Schalkwyk, as the appointed independent specialist, in terms of the 2014 EIA Regulations (as amended), hereby declare that I:

- I act as the independent specialist in this application;
- I perform the work relating to the application in an objective manner, even if this results in views and findings that are not favourable to the applicant;
- regard the information contained in this report as it relates to my specialist input/study to be true and correct, and do not have and will not have any financial interest in the undertaking of the activity, other than remuneration for work performed in terms of the NEMA, the Environmental Impact Assessment Regulations, 2014 (as amended) and any specific environmental management Act.
- I declare that there are no circumstances that may compromise my objectivity in performing such work:
- I have expertise in conducting the specialist report relevant to this application, including knowledge
 of the Act, Regulations and any guidelines that have relevance to the proposed activity;
- I will comply with the Act, Regulations and all other applicable legislation;
- I have no, and will not engage in, conflicting interests in the undertaking of the activity;
- I have no vested interest in the proposed activity proceeding;
- I undertake to disclose to the applicant and the competent authority all material information in my
 possession that reasonably has or may have the potential of influencing any decision to be taken
 with respect to the application by the competent authority; and the objectivity of any report, plan
 or document to be prepared by myself for submission to the competent authority;
- I have ensured that information containing all relevant facts in respect of the specialist input/study was distributed or made available to interested and affected parties and the public and that participation by interested and affected parties was facilitated in such a manner that all interested and affected parties were provided with a reasonable opportunity to participate and to provide comments on the specialist input/study;
- I have ensured that the comments of all interested and affected parties on the specialist input/study were considered, recorded and submitted to the competent authority in respect of the application;
- all the particulars furnished by me in this specialist input/study are true and correct; and
- I realise that a false declaration is an offence in terms of regulation 48 and is punishable in terms of section 24F of the Act.

Signature of the specialist

Wehn then the

J A van Schalkwyk February 2019

EXECUTIVE SUMMARY

Phase 1 Cultural Heritage Impact Assessment: THE DEVELOPMENT OF MASHIMONG PARK, ERF 892, TEMBISA, CITY OF EKURHULENI METROPOLITAN MUNICIPALITY, GAUTENG PROVINCE

Ekurhuleni Metropolitan Municipality proposes to upgrade an existing public park located on Erf 892 in Tembisa, northwest of Kempton Park. Currently, the existing park is much degraded. Even the river which traverses the park is degraded due to erosion and pollution.

In accordance with Section 38 of the NHRA, an independent heritage consultant was appointed by *Information Decision Systems* to conduct a cultural heritage assessment to determine if the upgrading of the park would have an impact on any sites, features or objects of cultural heritage significance.

This report describes the methodology used, the limitations encountered, the heritage features that were identified and the recommendations and mitigation measures proposed relevant to this. The HIA consisted of a desktop study (archival sources, database survey, maps and aerial imagery) and a physical survey that included the interviewing of relevant people. It should be noted that the implementation of the mitigation measures is subject to SAHRA/PHRA's approval.

The cultural landscape qualities of the region essentially consist of two components. The first is a rural area in which the human occupation is made up of a pre-colonial (Stone Age and Iron Age) occupation and a much later colonial (farmer) component. The second component is an urban one consisting of a number of suburbs and townships that developed during the last 50 years or less.

Identified sites

During the physical survey, no sites, features or objects of cultural significance were identified.

Impact assessment

Impact analysis of cultural heritage resources under threat of the proposed development, is based on the present understanding of the development:

 As no sites, features or objects of cultural significance are known to exist in the development area, there would be no impact as a result of the proposed development.

Heritage sites	Significance of impact	Mitigation measures				
	Mashimong Park: Construction Phase					
Without mitigation	n/a	n/a				
With mitigation	n/a	n/a				
Mashimong Park: Operation Phase						
Without mitigation	n/a	n/a				
With mitigation	n/a	n/a				

Legal requirements

The legal requirements related to heritage specifically are specified in Section 3 of this report. For this proposed project, the assessment has determined that no sites, features or objects of heritage significance occur in the study area. If heritage features are identified during construction, as stated in the management recommendation, these finds would have to be assessed by a specialist, after which a decision will be made regarding the application for relevant permits.

Reasoned opinion as to whether the proposed activity should be authorised:

• From a heritage point of view, it is recommended that the proposed development be allowed to continue on acceptance of the conditions proposed below.

Conditions for inclusion in the environmental authorisation:

- The Palaeontological Sensitivity Map (SAHRIS) indicate that the study area has a very high sensitivity of fossil remains to be found and therefore a palaeontological field assessment and protocol for finds is required.
- Should archaeological sites or graves be exposed in other areas during construction work, it must immediately be reported to a heritage practitioner so that an investigation and evaluation of the finds can be made.

J A van Schalkwyk Heritage Consultant

February 2019

TECHNICAL SUMMARY

Project description			
Description	Development of a public park		
Project name	Mashimong Park		

Applicant
Ekurhuleni Metropolitan Municipality

Environmental assessors		
Information Decision Systems		
Ms T Balmith		

Property details						
Province	Gaute	Gauteng				
Magisterial district	Kemp	Kempton Park				
Local municipality	Ekurh	Ekurhuleni				
Topo-cadastral map	25280	2528CC & 2628AA				
Farm name	Kaalfo	Kaalfontein 131-IR				
Closest town	Temb	Tembisa				
Coordinates	Centr	Centre point (approximate)				
	No	Latitude	Longitude	No	Latitude	Longitude
	1	S 25,99929	E 28,23786			

Development criteria in terms of Section 38(1) of the NHR Act		
Construction of road, wall, power line, pipeline, canal or other linear form of development		
or barrier exceeding 300m in length		
Construction of bridge or similar structure exceeding 50m in length	No	
Development exceeding 5000 sq m		
Development involving three or more existing erven or subdivisions		
Development involving three or more erven or divisions that have been consolidated		
within past five years		
Rezoning of site exceeding 10 000 sq m		
Any other development category, public open space, squares, parks, recreation grounds	No	

Land use		
Previous land use	Farming	
Current land use	Public space	

TABLE OF CONTENTS

	Page
SPECIALIST DECLARATION	2
EXECUTIVE SUMMARY	3
TECHNICAL SUMMARY	• • • • • • • • • • • • • • • • • • • •
GLOSSARY OF TERMS AND ABBREVIATIONS	
COMPLIANCE WITH THE APPENDIX 6 OF THE 2014 EIA REGULATIONS (AS AMENDED)	9
1. INTRODUCTION	10
2. LEGISLATIVE FRAMEWORK	11
3. HERITAGE RESOURCES	12
4. STUDY APPROACH AND METHODOLOGY	13
5. PROJECT DESCRIPTION	
6. DESCRIPTION OF THE AFFECTED ENVIRONMENT	
7. SURVEY RESULTS	
8. RESULTS: STATEMENT OF SIGNIFICANCE AND IMPACT RATINGS	24
9. MANAGEMENT AND MITIGATION MEASURES	25
10. CONCLUSIONS AND RECOMMENDATIONS	26
11. REFERENCES	28
12. ADDENDUM	
1. Indemnity and terms of use of this report	
2. Assessing the significance of heritage resources and potential impacts	
3. Mitigation measures	
4. Relocation of graves	
5. Inventory of identified cultural heritage sites	
6. Curriculum vitae	38
LIST OF FIGURES	
	Page
Figure 1. Location of known heritage sites and features in relation to the study area	
Figure 2. Map indicating the track log of the field survey	
Figure 3. Location of the study area in regional context	
Figure 4. Layout of the proposed development	
Figure 5. Views over the study area	
Figure 6. The Palaeontological sensitivity of the study area (arrowed)	
Figure 7. Section of Jeppe's Map of the Transvaal (1899)	
Figure 8. Study area on the 1939 version of the 1:50 000 topographic map	
Figure 9. Aerial view of the study area dating to 1941	
Figure 10. Aerial view of the study area dating to 2018	
Figure 11. Location of heritage sites in the study area	24

GLOSSARY OF TERMS AND ABBREVIATIONS

TERMS

Bioturbation: The burrowing by small mammals, insects and termites that disturb archaeological deposits.

Cumulative impacts: "Cumulative Impact", in relation to an activity, means the past, current and reasonably foreseeable future impact of an activity, considered together with the impact of activities associated with that activity, that in itself may not be significant, but may become significant when added to existing and reasonably foreseeable impacts eventuating from similar or diverse activities.

Debitage: Stone chips discarded during the manufacture of stone tools.

Factory site: A specialised archaeological site where a specific set of technological activities has taken place — usually used to describe a place where stone tools were made.

Historic Period: Since the arrival of the white settlers - c. AD 1830 - in this part of the country.

Holocene: The most recent time period, which commenced c. 10 000 years ago.

Iron Age (also referred to as **Early Farming Communities**): Period covering the last 1800 years, when new people brought a new way of life to southern Africa. They established settled villages, cultivated domestic crops such as sorghum, millet and beans, and they herded cattle as well as sheep and goats. As they produced their own iron tools, archaeologists call this the Iron Age.

Early Iron Age AD 200 - AD 900

Middle Iron Age AD 900 - AD 1300

Later Iron Age AD 1300 - AD 1830

Midden: The accumulated debris resulting from human occupation of a site.

Mitigation, means to anticipate and prevent negative impacts and risks, then to minimise them, rehabilitate or repair impacts to the extent feasible.

National Estate: The collective heritage assets of the Nation.

Pleistocene: Geological time period of 3 000 000 to 20 000 years ago.

Stone Age: The first and longest part of human history is the Stone Age, which began with the appearance of early humans between 3-2 million years ago. Stone Age people were hunters, gatherers and scavengers who did not live in permanently settled communities. Their stone tools preserve well and are found in most places in South Africa and elsewhere.

Early Stone Age 2 500 000 - 150 000 Before Present

Middle Stone Age 150 000 - 30 000 BP Later Stone Age 30 000 - until c. AD 200

Tradition: As used in archaeology, it is a seriated sequence of artefact assemblages, particularly ceramics.

ACRONYMS and ABBREVIATIONS

ASAPA Association of Southern African Professional Archaeologists

BCE Before the Common Era (the year 0)

BP Before Present (calculated from 1950 when radio-carbon dating was established)

CE Common Era (the year 0)

ESA Early Stone Age
EIA Early Iron Age

HIA Heritage Impact Assessment
I & AP's Interested and Affected Parties

LIA Late Iron Age
LSA Later Stone Age
MIA Middle Iron Age
MSA Middle Stone Age

NASA National Archives of South Africa
NHRA National Heritage Resources Act
PHRA Provincial Heritage Resources Agency
SAHRA South African Heritage Resources Agency

SAHRIS South African Heritage Resources Information System

COMPLIANCE WITH THE APPENDIX 6 OF THE 2014 EIA REGULATIONS (AS AMENDED)

Require	Addressed in the Specialist Report	
1. (1) A s	pecialist report prepared in terms of these Regulations must contain-	-
a)	details of-	
	i. the specialist who prepared the report; and	Front page
	ii. the expertise of that specialist to compile a specialist report including a	Page i
	curriculum vitae;	Addendum Section 6
b)	a declaration that the specialist is independent in a form as may be specified by	Page ii
	the competent authority;	
c)	an indication of the scope of, and the purpose for which, the report was	Section 1
•	prepared;	
(cA)	an indication of the quality and age of base data used for the specialist report;	Section 4
	a description of existing impacts on the site, cumulative impacts of the proposed	Section 7.3
	elopment and levels of acceptable change;	
d)	the duration, date and season of the site investigation and the relevance of the	Section 4.2.2
۰,	season to the outcome of the assessment;	333.311
e)	a description of the methodology adopted in preparing the report or carrying	Section 4
٠,	out the specialised process inclusive of equipment and modelling used;	
f)	details of an assessment of the specific identified sensitivity of the site related to	Addendum Section 5;
٠,	the proposed activity or activities and its associated structures and	Fig. 11
	infrastructure, inclusive of a site plan identifying site alternatives;	116. 11
g)	an identification of any areas to be avoided, including buffers;	Section 8
გ <i>ე</i> h)	a map superimposing the activity including the associated structures and	Fig. 11
11)	infrastructure on the environmental sensitivities of the site including areas to be	Addendum Section 5
	avoided, including buffers;	Addendam Section 5
i)	a description of any assumptions made and any uncertainties or gaps in	Section 2
1)	knowledge;	Section 2
j)	a description of the findings and potential implications of such findings on the	Section 7
JJ	impact of the proposed activity or activities;	Section /
k)	any mitigation measures for inclusion in the EMPr;	Section 9 & 10
	any conditions for inclusion in the environmental authorisation;	Section 10
	,	
m)	any monitoring requirements for inclusion in the EMPr or environmental	Section 9
1	authorisation;	
n)	a reasoned opinion-	Castian 10
	i. whether the proposed activity, activities or portions thereof should be	Section 10
	authorised;	
	(iA) regarding the acceptability of the proposed activity or activities; and	C+i 0 0 10
	ii. if the opinion is that the proposed activity, activities or portions thereof	Section 8, 9, 10
	should be authorised, any avoidance, management and mitigation	
	measures that should be included in the EMPr, and where applicable, the	
-1	closure plan;	
o)	a description of any consultation process that was undertaken during the course	-
	of preparing the specialist report;	
p)	a summary and copies of any comments received during any consultation	-
	process and where applicable all responses thereto; and	
q)	any other information requested by the competent authority.	-
	re a government notice by the Minister provides for any protocol or minimum	-
	ion requirement to be applied to a specialist report, the requirements as	
indicate	d in such notice will apply.	

Phase 1 Cultural Heritage Impact Assessment: THE DEVELOPMENT OF MASHIMONG PARK, ERF 892, TEMBISA, CITY OF EKURHULENI METROPOLITAN MUNICIPALITY, GAUTENG PROVINCE

1. INTRODUCTION

1.1 Background

Ekurhuleni Metropolitan Municipality proposes to upgrade an existing public park located on Erf 892 in Tembisa, northwest of Kempton Park. Currently, the existing park is much degraded. Even the river which traverses the park is degraded due to erosion and pollution.

Information Decision Systems was contracted by the Ekurhuleni Metropolitan Municipality as independent environmental consultant to undertake the Basic Assessment process for the upgrade of the park.

South Africa's heritage resources, also described as the 'national estate', comprise a wide range of sites, features, objects and beliefs. However, according to Section 27(18) of the National Heritage Resources Act (NHRA), No. 25 of 1999, no person may destroy, damage, deface, excavate, alter, remove from its original position, subdivide or change the planning status of any heritage site without a permit issued by the heritage resources authority responsible for the protection of such site.

In accordance with Section 38 of the NHRA, an independent heritage consultant was appointed by *Information Decision Systems* to conduct a cultural heritage assessment to determine if the upgrading of the park would have an impact on any sites, features or objects of cultural heritage significance.

This report forms part of the Environmental Impact Assessment (EIA) as required by the EIA Regulations in terms of the National Environmental Management Act, 1998 (Act No. 107 of 1998) as amended and is intended for submission to the South African Heritage Resources Agency (SAHRA).

1.2 Terms and references

The aim of a full HIA investigation is to provide an informed heritage-related opinion about the proposed development by an appropriate heritage specialist. The objectives are to identify heritage resources (involving site inspections, existing heritage data and additional heritage specialists if necessary); assess their significances; assess alternatives in order to promote heritage conservation issues; and to assess the acceptability of the proposed development from a heritage perspective.

The result of this investigation is a heritage impact assessment report indicating the presence/ absence of heritage resources and how to manage them in the context of the proposed development. Depending on SAHRA's acceptance of this report, the developer will receive permission to proceed

Depending on SAHRA's acceptance of this report, the developer will receive permission to proceed with the proposed development, on condition of successful implementation of proposed mitigation measures.

1.2.1 Scope of work

The aim of this study is to determine if any sites, features or objects of cultural heritage significance occur within the boundaries of the area where the upgrading of the park is to take place. This included:

- Conducting a desk-top investigation of the area;
- A visit to the proposed development site.

The objectives were to:

- Identify possible archaeological, cultural and historic sites within the proposed development areas;
- Evaluate the potential impacts of construction, operation and maintenance of the proposed development on archaeological, cultural and historical resources;
- Recommend mitigation measures to ameliorate any negative impacts on areas of archaeological, cultural or historical importance.

1.2.2 Assumptions and Limitations

The investigation has been influenced by the following factors:

- It is assumed that the description of the proposed project, provided by the client, is accurate.
- The unpredictability of buried archaeological remains.
- No subsurface investigation (i.e. excavations or sampling) were undertaken, since a permit from SAHRA is required for such activities.
- It is assumed that the public consultation process undertaken as part of the Environmental Impact
 Assessment (EIA) is sufficient and that it does not have to be repeated as part of the heritage
 impact assessment.

2. LEGISLATIVE FRAMEWORK

2.1 Background

Heritage Impact Assessments are governed by national legislation and standards and International Best Practise. These include:

- South African Legislation
 - National Heritage Resources Act, 1999 (Act No. 25 of 1999) (NHRA);
 - Mineral and Petroleum Resources Development Act, 2002 (Act No. 22 of 2002) (MPRDA);
 - National Environmental Management Act 1998 (Act No. 107 of 1998) (NEMA); and
 - National Water Act, 1998 (Act No. 36 of 1998) (NWA).
- Standards and Regulations
 - South African Heritage Resources Agency (SAHRA) Minimum Standards;
 - Association of Southern African Professional Archaeologists (ASAPA) Constitution and Code of Ethics;
 - Anthropological Association of Southern Africa Constitution and Code of Ethics.
- International Best Practise and Guidelines
 - ICOMOS Standards (Guidance on Heritage Impact Assessments for Cultural World Heritage Properties); and
 - The UNESCO Convention concerning the Protection of the World Cultural and Natural Heritage (1972).

2.2 Heritage Impact Assessment Studies

Resources Management and prospective developments:

South Africa's unique and non-renewable archaeological and palaeontological heritage sites are 'generally' protected in terms of the National Heritage Resources Act (Act No 25 of 1999, Section 35) and may not be disturbed at all without a permit from the relevant heritage resources authority. The National Heritage Resources Act (Act No. 25 of 1999, Section 38) provides guidelines for Cultural

"38 (1) Subject to the provisions of subsections (7), (8) and (9), any person who intends to undertake a development categorised as:

- (a) the construction of a road, wall, powerline, pipeline, canal or other similar form of linear development or barrier exceeding 300m in length;
- (b) the construction of a bridge or similar structure exceeding 50m in length;
- (c) any development or other activity which will change the character of a site:
 - (i) exceeding 5 000 m₂ in extent; or
 - (ii) involving three or more existing erven or subdivisions thereof; or
 - (iii) involving three or more erven or divisions thereof which have been consolidated within he past five years; or
 - (iv) the costs of which will exceed a sum set in terms of regulations by SAHRA or a provincial heritage resources authority;
- (d) the re-zoning of a site exceeding 10 000 m₂ in extent; or
- (e) any other category of development provided for in regulations by SAHRA or a provincial heritage resources authority, must at the very earliest stages of initiating such a development, notify the responsible heritage resources authority and furnish it with details regarding the location, nature and extent of the proposed development."

And:

"38 (3) The responsible heritage resources authority must specify the information to be provided in a report required in terms of subsection (2)(a): Provided that the following must be included:

- (a) The identification and mapping of all heritage resources in the area affected;
- (b) an assessment of the significance of such resources in terms of the heritage assessment criteria set out in section 6(2) or prescribed under section 7;
- (c) an assessment of the impact of the development on such heritage resources;
- (d) an evaluation of the impact of the development on heritage resources relative to the sustainable social and economic benefits to be derived from the development;
- (e) the results of consultation with communities affected by the proposed development and other interested parties regarding the impact of the development on heritage resources;
- (f) if heritage resources will be adversely affected by the proposed development, the consideration of alternatives; and
- (g) plans for mitigation of any adverse effects during and after the completion of the proposed development."

3. HERITAGE RESOURCES

3.1 The National Estate

The National Heritage Resources Act (No. 25 of 1999) defines the heritage resources of South Africa which are of cultural significance or other special value for the present community and for future generations that must be considered part of the national estate to include:

- places, buildings, structures and equipment of cultural significance;
- places to which oral traditions are attached or which are associated with living heritage;
- historical settlements and townscapes;
- landscapes and natural features of cultural significance;
- geological sites of scientific or cultural importance;
- archaeological and palaeontological sites;
- graves and burial grounds, including-
 - ancestral graves;
 - o royal graves and graves of traditional leaders;
 - o graves of victims of conflict;

- o graves of individuals designated by the Minister by notice in the Gazette;
- historical graves and cemeteries; and
- other human remains which are not covered in terms of the Human Tissue Act, 1983 (Act No. 65 of 1983);
- sites of significance relating to the history of slavery in South Africa;
- movable objects, including
 - o objects recovered from the soil or waters of South Africa, including archaeological and palaeontological objects and material, meteorites and rare geological specimens;
 - o objects to which oral traditions are attached or which are associated with living heritage;
 - ethnographic art and objects;
 - military objects;
 - objects of decorative or fine art;
 - o objects of scientific or technological interest; and
 - books, records, documents, photographic positives and negatives, graphic, film or video material or sound recordings, excluding those that are public records as defined in section 1(xiv) of the National Archives of South Africa Act, 1996 (Act No. 43 of 1996).

3.2 Cultural significance

In the NHRA, Section 2 (vi), it is stated that "cultural significance" means aesthetic, architectural, historical, scientific, social, spiritual, linguistic or technological value or significance. This is determined in relation to a site or feature's uniqueness, condition of preservation and research potential.

According to Section 3(3) of the NHRA, a place or object is to be considered part of the national estate if it has cultural significance or other special value because of

- its importance in the community, or pattern of South Africa's history;
- its possession of uncommon, rare or endangered aspects of South Africa's natural or cultural heritage;
- its potential to yield information that will contribute to an understanding of South Africa's natural or cultural heritage;
- its importance in demonstrating the principal characteristics of a particular class of South Africa's natural or cultural places or objects;
- its importance in exhibiting particular aesthetic characteristics valued by a community or cultural group;
- its importance in demonstrating a high degree of creative or technical achievement at a particular period;
- its strong or special association with a particular community or cultural group for social, cultural or spiritual reasons;
- its strong or special association with the life or work of a person, group or organisation of importance in the history of South Africa; and
- sites of significance relating to the history of slavery in South Africa.

A matrix (see **Section 2** of **Addendum**) was developed whereby the above criteria were applied for the determination of the significance of each identified site. This allowed some form of control over the application of similar values for similar identified sites.

4. STUDY APPROACH AND METHODOLOGY

4.1 Extent of the Study

This survey and impact assessment covers all facets of cultural heritage located in the study area as presented in Section 5 below and illustrated in Figures 3 & 4.

4.2 Methodology

4.2.1.1 Survey of the literature

A survey of the relevant literature was conducted with the aim of reviewing the previous research done and determining the potential of the area. In this regard, various anthropological, archaeological and historical sources were consulted – see list of references in Section 11.

Information on events, sites and features in the larger region were obtained from these sources.

4.2.1.2 Survey of heritage impact assessments (HIAs)

A survey of HIAs done for projects in the region by various heritage consultants was conducted with the aim of determining the heritage potential of the area – see list of references in Section 11.

Information on sites and features in the larger region were obtained from these sources.

4.2.1.3 Data bases

The Heritage Atlas Database, various SAHRA databases, the Environmental Potential Atlas, the Chief Surveyor General and the National Archives of South Africa were consulted.

• Database surveys produced a number of sites located in the larger region of the proposed development.

4.2.1.4 Other sources

Aerial photographs and topocadastral and other maps were also studied - see the list of references below.

Information of a very general nature were obtained from these sources

The results of the above investigation are presented in Figure 1 below – see list of references in Section 11 – and can be summarised as follows:

- Historic structures, inclusive of buildings, monuments and bridges occur mostly in an urban environment, although they also occur sporadically on the remaining farms in the region;
- Formal and informal burial sites occur sporadically in the townships and throughout the country side.

Based on the above assessment, the probability of cultural heritage sites, features and objects occurring in the study area is deemed to be **very low**.

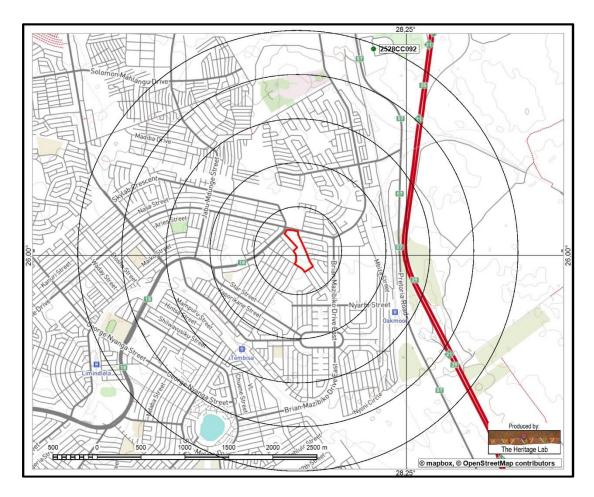


Figure 1. Location of known heritage sites and features in relation to the study area (Circles spaced at a distance of 0,5km: heritage sites = coded green dots)

4.2.2 Field survey

The field survey was done according to generally accepted archaeological practices, and was aimed at locating all possible sites, objects and structures. The area that had to be investigated was identified by the *Information Decision Sysyems* by means of maps and .kml files indicating the development area. This was loaded onto an ASUS digital device and used in Google Earth during the field survey to access the areas.

The site was visited on 19 February 2019. It was investigated by walking transects across the site – see Fig. 2 below. During the site visit, archaeological visibility was limited due to the high and dense vegetation cover that was encountered, as well as the illegal dumping of rubbish (see Fig. 5 below).

4.2.4 Documentation

All sites, objects and structures that are identified are documented according to the general minimum standards accepted by the archaeological profession. Coordinates of individual localities are determined by means of the *Global Positioning System* (GPS) and plotted on a map. This information is added to the description in order to facilitate the identification of each locality.

The track log and identified sites were recorded by means of a Garmin Oregon 550 handheld GPS device. Photographic recording was done by means of a Canon EOS 550D digital camera.

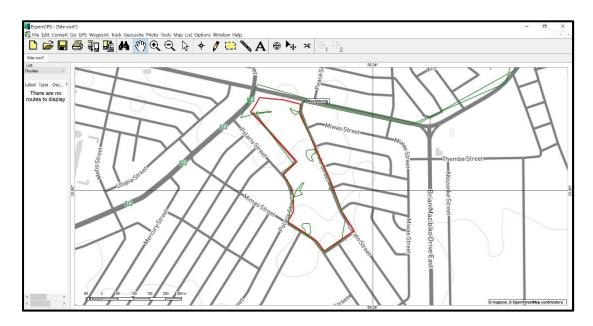


Figure 2. Map indicating the track log of the field survey. (Site = red polygon; track log = green line)

5. PROJECT DESCRIPTION

5.1 Site location

Mashinong Park is located east of Andrew Maphetho Drive (M18) and south of Reverend RTJ Namane Drive in Tembisa (Fig. 3). The site straddles an unnamed stream that eventually link up with the Kaalspruit some distance to the north. For more information, see the Technical Summary on p. V above.

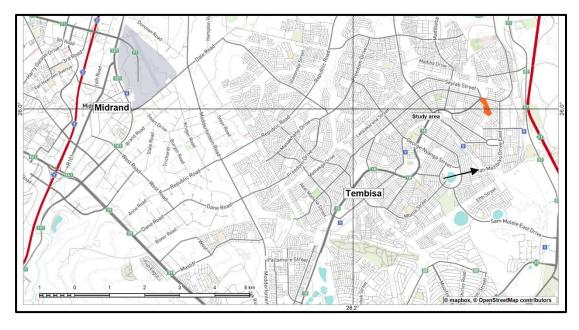


Figure 3. Location of the study area in regional context. (Study area = orange polygon)

5.2 Development proposal

The proposed upgrade and redevelopment of Mashimong Park would include, *inter alia*, the construction of parking areas, caretakers housing, ablution facilities, sporting fields, amphitheatre, outdoor gym area, play areas and braai areas (Fig. 4).

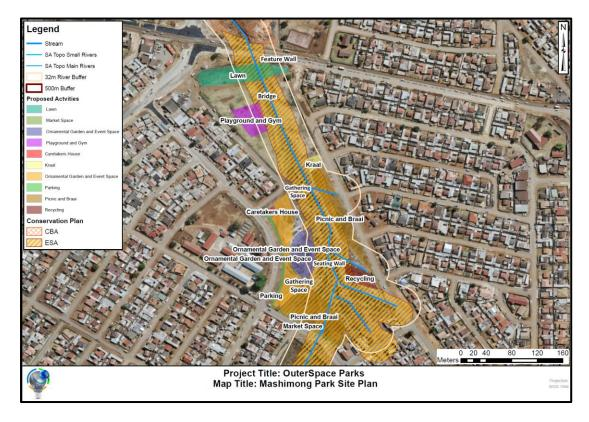


Figure 4. Layout of the proposed development (Map supplied by Information Decision Systems)

6. DESCRIPTION OF THE AFFECTED ENVIRONMENT

6.1 Natural Environment

The study area lies in a highly transformed environment with a well-established urban setting. The geology of the region is made up of Dolomite, subordinate chert, minor carbonaceous shale, limestone and quartzite of the Transvaal Supergroup. The topography of the region is classified as plains and pans. The original vegetation is classified as Carletonville Dolomite Grassland, falling in the Dry Highveld Grassland Bioregion (Muncina & Rutherford 2006). However, most of this has been transformed due to urbanisation activities (Fig 5).



Figure 5. Views over the study area

The Palaeontological Sensitivity Map (SAHRIS) indicate that the study area (indicated by the white arrow in Fig. 6) has a very high sensitivity of fossil remains to be found and therefore a palaeontological field assessment and protocol for finds is required:

Colour	Sensitivity	Required Action
RED	VERY HIGH	field assessment and protocol for finds is required
ORANGE/YELLOW	HIGH	desktop study is required and based on the outcome of the desktop study, a field assessment is likely
GREEN	MODERATE	desktop study is required
BLUE	LOW	no palaeontological studies are required however a protocol for finds is required
GREY	INSIGNIFICANT/ZERO	no palaeontological studies are required
WHITE/CLEAR	UNKNOWN	these areas will require a minimum of a desktop study. As more information comes to light, SAHRA will continue to populate the map.



Figure 6. The Palaeontological sensitivity of the study area (arrowed)

6.2 Cultural Landscape

The aim of this section is to present an overview of the history of the larger region in order to eventually determine the significance of heritage sites identified in the study area, within the context of their historic, aesthetic, scientific and social value, rarity and representivity.

The cultural landscape qualities of the region essentially consist of two components. The first is a rural area in which the human occupation is made up of a pre-colonial (Stone Age and Iron Age) occupation and a much later colonial (farmer) component. The second component is an urban one consisting of a number of suburbs and towns that developed during the last 50 years or less.

6.2.1 Stone Age

The cultural landscape qualities of the region are made up of a pre-colonial element consisting of very limited Stone Age and Iron Age occupation, as well as a much later colonial (farmer) component, which eventually gave rise to an urban and industrial component.

A number of archaeological sites are known to occur in the region. These range from MSA sites on the farm Waterval, to Later Stone Age sites, located in small rock shelters near the Jukskei River (Glenferness shelter). Late Iron Age sites also occur, e.g. at Lone Hill and the Boulders Shopping Centre.

During the late 1990s Prof. Revil Mason excavated a Later Stone Age camp site to the west of the study area. The material obtained from this site is now stored at the Cultural History Museum in Pretoria (Mason 2012). The site was excavated as part of a mitigation project for the Midrand municipal authority. It also included work on Late Iron Age site at the Boulders Shopping Centre.

6.2.2 Iron Age

Iron Age people started to settle in southern Africa c. AD 300, with one of the oldest known sites at Broederstroom south of Hartebeespoort Dam dating to AD 470. Having only had cereals (sorghum,

millet) that need summer rainfall, Early Iron Age (EIA) people did not move outside this rainfall zone, and neither did they occupy the central interior highveld area.

Because of their specific technology and economy, Iron Age people preferred to settle on the alluvial soils near rivers for agricultural purposes, but also for firewood and water.

The occupation of the larger geographical area (including the study area) did not start much before the 1500s. By the 16th century things changed, with the climate becoming warmer and wetter, creating condition that allowed Late Iron Age (LIA) farmers to occupy areas previously unsuitable, for example the Witwatersrand, the Mpumalanga highveld and the treeless plains of the Free State.

The Iron Age sites tend to cluster in the Bronberg as well as on the more open flatlands, especially in areas where outcrops (dolorite, etc.) occur. It is possible, although not yet proven, that this distinction can be linked to the difference between the Sotho and Ndebele settlement preference.

6.2.3 Historic period

The study area falls within that zone usually located on the front edge of (city) urban-sprawl where the land previously used for agricultural use (only) have become subdivided into small holdings. What used to be a large single agricultural unit or farm now consists of tens of small properties. These units do not have their economic base in traditional agriculture but are sustained by a variety of land uses and economic activities with strong urban associations. This phenomenon happened in the past forty years. Therefore, most of the built fabric, date from this period. The result was that any historic farmsteads older than 60 years that may have existed have either disappeared or have been 'upgraded'.

White settlers moved into the area during the first half of the 19th century. They were largely self-sufficient, basing their survival on cattle/sheep farming and hunting. Pretoria was started in 1850, but Johannesburg only dates to the 1880s, after the discovery of gold. The town of Kempton Park was founded in 1903 on the farm Zuurfontein and achieved municipal status in October 1942 (Raper 2004).

The story of Clayville and Olifantsfontein is largely the story of the Cullinan family. Thomas Cullinan, later Sir, came to the former Transvaal Republic as prospector, but did not achieve much success. He then became a very well-known building contractor in Johannesburg. After the Anglo-Boer War he started a number of companies, two of which were the Premier (Transvaal) Diamond Mining Company Limited (1 December 1902) and the Consolidated Rand Brick, Pottery and Lime Company (9 December 1902) (Cartwright 1977:36)

6.3 Site specific review

Although landscapes with cultural significance are not explicitly described in the NHRA, they are protected under the broad definition of the National Estate (Section 3): Section 3(2)(c) and (d) list "historical settlements and townscapes" and "landscapes and natural features of cultural significance" as part of the National Estate.

The examination of historical maps and aerial photographs help us to reconstruct how the cultural landscape has changed over time as is show how humans have used the land.

One of the oldest maps of the region, *Jeppe's Map of the Transvaal or South African Republic*, dating to 1899, indicate the various farms in the larger region. The farm Kaalfontein, on which the Tembisa was established, is here indicated by the white arrow (Fig. 7).

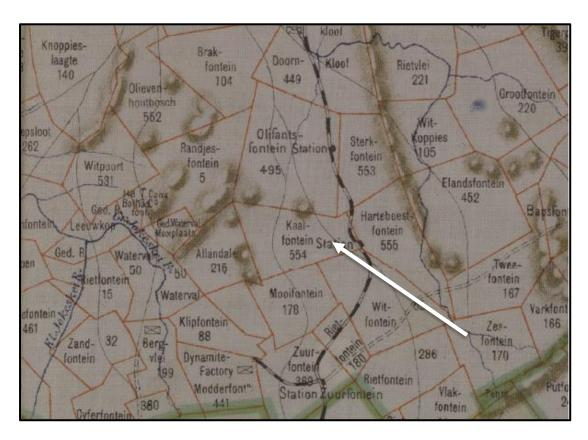


Figure 7. Section of Jeppe's Map of the Transvaal (1899)

The 1938 version of the 1:50 000 topographic map (Fig. 8), shows a landscape largely empty of any development. This situation is confirmed by the official aerial photograph dating to 1941 (Fig. 9).

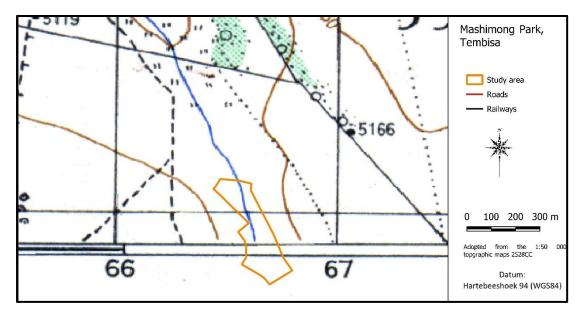


Figure 8. Study area on the 1939 version of the 1:50 000 topographic map




Figure 9. Aerial view of the study area dating to 1941 (Photo: 1 63_007_14731)

However, by the late 1990s this 'open space' nature of the site is starting to disappear as urbanization take place and in recent times it has become a wholly transformed area (Fig. 10).



Figure 10. Aerial view of the study area dating to 2018 (Image: Google Earth)

7. SURVEY RESULTS

During the physical survey, the following sites, features and objects of cultural significance were identified in the study area (Fig. 11):

7.1 Stone Age

 No sites, features or objects of cultural significance dating to the Stone Age were identified in the study area

7.2 Iron Age

 No sites, features or objects of cultural significance dating to the Iron Age were identified in the study area.

7.3 Historic period

• No sites, features or objects of cultural significance dating to the historic period were identified in the study area.

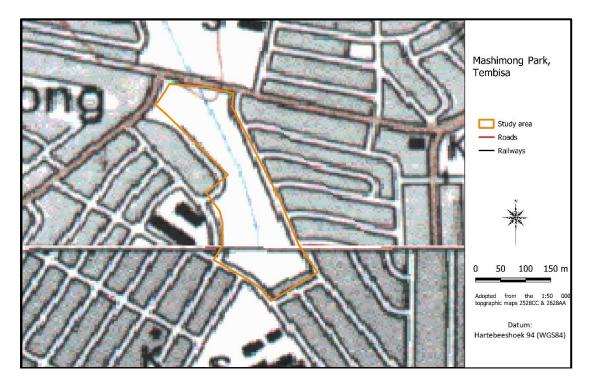


Figure 11. Location of heritage sites in the study area (Please note that no heritage sites were identified, therefore nothing is indicated on the map.)

8. RESULTS: STATEMENT OF SIGNIFICANCE AND IMPACT RATINGS

8.1 Impact assessment

Heritage impacts are categorised as:

- Direct or physical impacts, implying alteration or destruction of heritage features within the project boundaries;
- Indirect impacts, e.g. restriction of access or visual intrusion concerning the broader environment;
- Cumulative impacts that are combinations of the above.

Impact analysis of cultural heritage resources under threat of the proposed development, is based on the present understanding of the development and is summarised in Table 1 below:

• As no sites, features or objects of cultural historic significance have been identified in the study area, there would be no impact as a result of the proposed development.

Table 1: Impact assessment

Heritage sites	Significance of impact	Mitigation measures				
	Mashimong Park: Construction Phase					
Without mitigation	n/a	n/a				
With mitigation	n/a	n/a				
Mashimong Park: Operation Phase						
Without mitigation	n/a	n/a				
With mitigation	n/a	n/a				

9. MANAGEMENT AND MITIGATION MEASURES

Heritage sites are fixed features in the environment, occurring within specific spatial confines. Any impact upon them is permanent and non-reversible. Those resources that cannot be avoided and that are directly impacted by the proposed development can be excavated/recorded and a management plan can be developed for future action. Those sites that are not impacted on can be written into the management plan, whence they can be avoided or cared for in the future.

Sources of risk were considered with regards to development activities defined in Section 2(viii) of the NHRA that may be triggered and are summarised in Table 3A and 3B below. These issues formed the basis of the impact assessment described. The potential risks are discussed according to the various phases of the project below.

9.1 Objectives

- Protection of archaeological, historical and any other site or land considered being of cultural value within the project boundary against vandalism, destruction and theft.
- The preservation and appropriate management of new discoveries in accordance with the NHRA, should these be discovered during construction activities.

The following shall apply:

- Known sites should be clearly marked in order that they can be avoided during construction activities.
- The contractors and workers should be notified that archaeological sites might be exposed during the construction activities.
- Should any heritage artefacts be exposed during excavation, work on the area where the artefacts were discovered, shall cease immediately and the Environmental Control Officer shall be notified as soon as possible;
- All discoveries shall be reported immediately to a heritage practitioner so that an investigation and evaluation of the finds can be made. Acting upon advice from these specialists, the Environmental Control Officer will advise the necessary actions to be taken;
- Under no circumstances shall any artefacts be removed, destroyed or interfered with by anyone on the site; and
- Contractors and workers shall be advised of the penalties associated with the unlawful removal of cultural, historical, archaeological or palaeontological artefacts, as set out in the National Heritage Resources Act (Act No. 25 of 1999), Section 51. (1).

9.2 Control

In order to achieve this, the following should be in place:

- A person or entity, e.g. the Environmental Control Officer, should be tasked to take responsibility for the heritage sites and should be held accountable for any damage.
- Known sites should be located and isolated, e.g. by fencing them off. All construction workers should be informed that these are no-go areas, unless accompanied by the individual or persons representing the Environmental Control Officer as identified above.
- In areas where the vegetation is threatening the heritage sites, e.g. growing trees pushing walls over, it should be removed, but only after permission for the methods proposed has been granted by SAHRA. A heritage official should be part of the team executing these measures.

Table 2A: Construction Phase: Environmental Management Programme for the project

Action required	Protection of heritage sites, features and objects					
Potential Impact	The identified risk is damage or changes to resources that are generally protected in					
	terms of Sections 27, 28, 31, 32, 34, 35, 36 and 37 of the NHRA that may occur in the proposed project area.					
Risk if impact is not	Loss or damage to sites, features or objects of cultural heritage significance					
mitigated						
Activity / issue	Mitigation: Action/control Responsibility Timeframe					
1. Removal of	See discussion in Section 9.1	Environmental	During construction			
Vegetation	above	Control Officer	only			
2. Construction of						
required infrastructure,	ure,					
e.g. access roads, water						
pipelines						
Monitoring	See discussion in Section 9.2 above					

Table 2B: Operation Phase: Environmental Management Programme for the project

Action required	Protection of heritage sites, featu	res and objects	
Potential Impact	It is unlikely that the negative impacts identified for pre-mitigation will occur if the		
	recommendations are followed.		
Risk if impact is not	Loss or damage to sites, features or objects of cultural heritage significance		
mitigated			
Activity / issue	Mitigation: Action/control	Responsibility	Timeframe
1. Removal of	See discussion in Section 9.1	Environmental	During construction
Vegetation	above	Control Officer	only
2. Construction of			
required infrastructure,			
e.g. access roads, water			
pipelines			
Monitoring	See discussion in Section 9.2 above		

9.3 Mitigation measures

Mitigation: means to anticipate and prevent negative impacts and risks, then to minimise them, rehabilitate or repair impacts to the extent feasible.

• For the current study, as no sites, features or objects of cultural historic significance have been identified in the study area, no mitigation measures are proposed.

10. CONCLUSIONS AND RECOMMENDATIONS

Ekurhuleni Metropolitan Municipality proposes to upgrade an existing public park located on Erf 892 in Tembisa, northwest of Kempton Park. Currently, the existing park is much degraded. Even the river which traverses the park is degraded due to erosion and pollution.

This report describes the methodology used, the limitations encountered, the heritage features that were identified and the recommendations and mitigation measures proposed relevant to this. The HIA consisted of a desktop study (archival sources, database survey, maps and aerial imagery) and a physical survey that included the interviewing of relevant people. It should be noted that the implementation of the mitigation measures is subject to SAHRA/PHRA's approval.

The cultural landscape qualities of the region essentially consist of two components. The first is a rural area in which the human occupation is made up of a pre-colonial (Stone Age and Iron Age) occupation and a much later colonial (farmer) component. The second component is an urban one consisting of a number of suburbs and townships that developed during the last 50 years or less.

Identified sites

During the physical survey, no sites, features or objects of cultural significance were identified.

Impact assessment

Impact analysis of cultural heritage resources under threat of the proposed development, is based on the present understanding of the development:

 As no sites, features or objects of cultural significance are known to exist in the development area, there would be no impact as a result of the proposed development.

Heritage sites	Significance of impact	Mitigation measures
Mashimong Park: Construction Phase		
Without mitigation	n/a	n/a
With mitigation	n/a	n/a
Mashimong Park: Operation Phase		
Without mitigation	n/a	n/a
With mitigation	n/a	n/a

Legal requirements

The legal requirements related to heritage specifically are specified in Section 3 of this report. For this proposed project, the assessment has determined that no sites, features or objects of heritage significance occur in the study area. If heritage features are identified during construction, as stated in the management recommendation, these finds would have to be assessed by a specialist, after which a decision will be made regarding the application for relevant permits.

Reasoned opinion as to whether the proposed activity should be authorised:

• From a heritage point of view, it is recommended that the proposed development be allowed to continue on acceptance of the conditions proposed below.

Conditions for inclusion in the environmental authorisation:

- The Palaeontological Sensitivity Map (SAHRIS) indicate that the study area has a very high sensitivity of fossil remains to be found and therefore a palaeontological field assessment and protocol for finds is required.
- Should archaeological sites or graves be exposed in other areas during construction work, it must immediately be reported to a heritage practitioner so that an investigation and evaluation of the finds can be made.

11. REFERENCES

11.1 Data bases

Chief Surveyor General
Environmental Potential Atlas, Department of Environmental Affairs and Tourism.
Heritage Atlas Database, Pretoria
National Archives of South Africa
SAHRA Archaeology and Palaeontology Report Mapping Project (2009)
SAHRIS Database

11.2 Literature

Cartwright, A.P. 1977. Diamonds and Clay. Cape Town: Purnell.

Huffman, T.N. 2007. Handbook to the Iron Age. Scottsville: University of KwaZulu-Natal Press.

Mason, R.J. 1969. The Prehistory of the Transvaal. Johannesburg: Witwatersrand University Press.

Mason, R.J. 1986. *Origins of the Black People of Johannesburg and the southern western central Transvaal AD 350-1880*. Occasional Paper No. 16. Johannesburg: Archaeological Research Unit, University of the Witwatersrand.

Mason, R.J. 2012. A built stone alignment associated with an LSA artefact assemblage on Mia Farm, Midrand, South Africa. *South African Archaeological Bulletin* 67(196):214-230.

Muncina, L. & Rutherford, M.C. 2006. *The Vegetation Map of South Africa, Lesotho and Swaziland*. Pretoria: SANBI.

Panagos, D.C. 1999. Witpoort, 16 July 1900: traces of an Anglo-Boer War Battle. *Military History Journal* 11(3/4):137-148.

Richardson, D. 2001. Historic sites of South Africa. Cape Town: Struik Publishers.

Van der Walt, J. 2018. Heritage impact assessment for the proposed Clayville Thermal Plant in the Clayville Industrial Area, Gauteng Province. Modimolle: Unpublished report.

Van Schalkwyk, J.A. 2004. *Heritage impact assessment of a section of Road D781, Pretoria District, Gauteng Province*. Unpublished report 2004KH027. Pretoria: National Cultural History Museum.

Van Schalkwyk, J.A. 2007. Heritage impact assessment for the planned Sterkfontein (Junction 21) development, Pretoria municipal district, Gauteng Province. Unpublished report 2007KH013. Pretoria: National Cultural History Museum.

Van Schalkwyk, J.A. 2013. Basic cultural heritage assessment for the proposed sewer pipeline upgrade project, Ivory Park, Midrand, Gauteng Province. Unpublished report 2013JvS079.

Van Schalkwyk, J.A. 2015. Heritage impact assessment for the proposed installation of storm water management systems in Ivory Park, Midrand region, City of Johannesburg district municipality, Gauteng Province. Unpublished report 2015JvS063.

Van Schalkwyk, J.A. & De Jong, R. 1997. *A survey of cultural resources in the Midrand municipal area, Gauteng Province*. Unpublished report 1997KH021. Pretoria: National Cultural History Museum.

11.3 Maps and aerial photographs

1: 50 000 Topocadastral maps Google Earth

Aerial photographs: Chief Surveyor-General

12. ADDENDUM

1. Indemnity and terms of use of this report

The findings, results, conclusions and recommendations given in this report are based on the author's best scientific and professional knowledge as well as available information. The report is based on survey and assessment techniques which are limited by time and budgetary constraints relevant to the type and level of investigation undertaken and the author reserve the right to modify aspects of the report including the recommendations if and when new information may become available from ongoing research or further work in this field or pertaining to this investigation.

Although all possible care is taken to identify all sites of cultural importance during the investigation of study areas, it is always possible that hidden or sub-surface sites could be overlooked during the study. The author of this report will not be held liable for such oversights or for costs incurred as a result of such oversights.

Although the author exercises due care and diligence in rendering services and preparing documents, he accepts no liability and the client, by receiving this document, indemnifies the author against all actions, claims, demands, losses, liabilities, costs, damages and expenses arising from or in connection with services rendered, directly or indirectly by the author and by the use of the information contained in this document.

This report must not be altered or added to without the prior written consent of the author. This also refers to electronic copies of this report which are supplied for the purposes of inclusion as part of other reports, including main reports. Similarly, any recommendations, statements or conclusions drawn from or based on this report must make reference to this report. If these form part of a main report relating to this investigation or report, this report must be included in its entirety as an appendix or separate section to the main report.

2. Assessing the significance of heritage resources and potential impacts

A system for site grading was established by the NHRA and further developed by the South African Heritage Resources Agency (SAHRA 2007) and has been approved by ASAPA for use in southern Africa and was utilised during this assessment.

2.1 Significance of the identified heritage resources

According to the NHRA, Section 2(vi) the **significance** of a heritage sites and artefacts is determined by it aesthetic, architectural, historical, scientific, social, spiritual, linguistic or technical value in relation to the uniqueness, condition of preservation and research potential. It must be kept in mind that the various aspects are not mutually exclusive, and that the evaluation of any site is done with reference to any number of these.

Matrix used for assessing the significance of each identified site/feature

1. SITE EVALUATION			
1.1 Historic value			
Is it important in the community, or pattern of history			
Does it have strong or special association with the life or work of a person,	group or o	rganisation	
of importance in history	• ,		
Does it have significance relating to the history of slavery			
1.2 Aesthetic value			
It is important in exhibiting particular aesthetic characteristics valued by a	community	or cultural	
group			
1.3 Scientific value			
Does it have potential to yield information that will contribute to an under cultural heritage	standing of	natural or	
Is it important in demonstrating a high degree of creative or technical achie	vement at a	a particular	
period			
1.4 Social value	1. 1		
Does it have strong or special association with a particular community or cu	iltural group	for social,	
cultural or spiritual reasons			
1.5 Rarity	al baritaga		
Does it possess uncommon, rare or endangered aspects of natural or cultur	ai neritage		
1.6 Representivity	lar class of	natural or	
Is it important in demonstrating the principal characteristics of a particular class of natural or			
cultural places or objects Importance in demonstrating the principal characteristics of a range of landscapes or			
environments, the attributes of which identify it as being characteristic of its class			
Importance in demonstrating the principal characteristics of human activitie		way of life.	
philosophy, custom, process, land-use, function, design or technique) in the			
nation, province, region or locality.			
2. Sphere of Significance	High	Medium	Low
International			
National			
Provincial			
Regional			
Local			
Specific community			
3. Field Register Rating			
National/Grade 1: High significance - No alteration whatsoever without permit from SAHRA			
. Provincial/Grade 2: High significance - No alteration whatsoever without permit from			
provincial heritage authority. Local/Grade 3A: High significance - Mitigation as part of development process not advised.			
3. Local/Grade 3A: High significance - Mitigation as part of development	it process n	ot advised.	

4.	Local/Grade 3B: High significance - Could be mitigated and (part) retained as heritage register site	
	0	
5.	Generally protected A: High/medium significance - Should be mitigated before destruction	
6.	Generally protected B: Medium significance - Should be recorded before destruction	
7.	Generally protected C: Low significance - Requires no further recording before destruction	

2.2 Significance of the anticipated impact on heritage resources

All impacts identified during the HIA stage of the study will be classified in terms of their significance. Issues would be assessed in terms of the following criteria:

Nature of the impact

A description of what causes the effect, what will be affected and how it will be affected.

Extent

The physical **extent**, wherein it is indicated whether:

- 1 The impact will be limited to the site;
- 2 The impact will be limited to the local area;
- 3 The impact will be limited to the region;
- 4 The impact will be national; or
- 5 The impact will be international.

Duration

Here it should be indicated whether the lifespan of the impact will be:

- 1 Of a very short duration (0–1 years);
- 2 Of a short duration (2-5 years);
- 3 Medium-term (5–15 years);
- 4 Long term (where the impact will persist possibly beyond the operational life of the activity); or
- 5 Permanent (where the impact will persist indefinitely).

Magnitude (Intensity)

The magnitude of impact, quantified on a scale from 0-10, where a score is assigned:

- 0 Small and will have no effect;
- 2 Minor and will not result in an impact;
- 4 Low and will cause a slight impact;
- 6 Moderate and will result in processes continuing but in a modified way;
- 8 High, (processes are altered to the extent that they temporarily cease); or
- 10 Very high and results in complete destruction of patterns and permanent cessation of processes.

Probability

This describes the likelihood of the impact actually occurring and is estimated on a scale where:

- 1 Very improbable (probably will not happen);
- 2 Improbable (some possibility, but low likelihood);
- 3 Probable (distinct possibility);
- 4 Highly probable (most likely); or
- 5 Definite (impact will occur regardless of any prevention measures).

Significance

The significance is determined through a synthesis of the characteristics described above (refer to the formula below) and can be assessed as low, medium or high:

 $S = (E+D+M) \times P$; where

S = Significance weighting

E = Extent

D = Duration

M = Magnitude

P = Probability

Significance of impact		
Points	Significant Weighting	Discussion
< 30 points	Low	Where this impact would not have a direct influence on the decision to develop in the area.
31-60 points	Medium	Where the impact could influence the decision to develop in the area unless it is effectively mitigated.
> 60 points	High	Where the impact must have an influence on the decision process to develop in the area.

Confidence

This should relate to the level of confidence that the specialist has in establishing the nature and degree of impacts. It relates to the level and reliability of information, the nature and degree of consultation with I&AP's and the dynamic of the broader socio-political context.

- High, where the information is comprehensive and accurate, where there has been a high degree of consultation and the socio-political context is relatively stable.
- Medium, where the information is sufficient but is based mainly on secondary sources, where there has been a limited targeted consultation and socio-political context is fluid.
- Low, where the information is poor, a high degree of contestation is evident and there is a state of socio-political flux.

Status

• The status, which is described as either positive, negative or neutral.

Reversibility

The degree to which the impact can be reversed.

Mitigation

The degree to which the impact can be mitigated.

Nature:		
	Without mitigation	With mitigation
Construction Phase		
Probability		
Duration		
Extent		
Magnitude/Intensity		
Significance		
Status (positive or negative)		
Operation Phase		
Probability		
Duration		
Extent		
Magnitude/Intensity		
Significance		
Status (positive or negative)		
Reversibility		
Irreplaceable loss of resources?		
Can impacts be mitigated		

3. Mitigation measures

 Mitigation: means to anticipate and prevent negative impacts and risks, then to minimise them, rehabilitate or repair impacts to the extent feasible.

Impacts can be managed through one or a combination of the following mitigation measures:

- Avoidance
- Investigation (archaeological)
- Rehabilitation
- Interpretation
- Memorialisation
- Enhancement (positive impacts)

For the current study, the following mitigation measures are proposed, to be implemented only if any of the identified sites or features are to be impacted on by the proposed development activities:

- (1) Avoidance/Preserve: This is viewed to be the primary form of mitigation and applies where any type of development occurs within a formally protected or significant or sensitive heritage context and is likely to have a high negative impact. This measure often includes the change / alteration of development planning and therefore impact zones in order not to impact on resources. The site should be retained *in situ* and a buffer zone should be created around it, either temporary (by means of danger tape) or permanently (wire fence or built wall). Depending on the type of site, the buffer zone can vary from
 - o 10 metres for a single grave, or a built structure, to
 - o 50 metres where the boundaries are less obvious, e.g. a Late Iron Age site.
- (2) Archaeological investigation/Relocation of graves: This option can be implemented with
 additional design and construction inputs. This is appropriate where development occurs in a
 context of heritage significance and where the impact is such that it can be mitigated. Mitigation
 is to excavate the site by archaeological techniques, document the site (map and photograph) and
 analyse the recovered material to acceptable standards. This can only be done by a suitably
 qualified archaeologist.
 - o This option should be implemented when it is impossible to avoid impacting on an identified site or feature.
 - This also applies for graves older than 60 years that are to be relocated. For graves younger than 60 years a permit from SAHRA is not required. However, all other legal requirements must be adhered to.
 - Impacts can be beneficial e.g. mitigation contribute to knowledge
- (3) Rehabilitation: When features, e.g. buildings or other structures are to be re-used. Rehabilitation is considered in heritage management terms as an intervention typically involving the adding of a new heritage layer to enable a new sustainable use.
 - The heritage resource is degraded or in the process of degradation and would benefit from rehabilitation.
 - Where rehabilitation implies appropriate conservation interventions, i.e. adaptive reuse, repair and maintenance, consolidation and minimal loss of historical fabric.
 - Conservation measures would be to record the buildings/structures as they are (at a particular point in time). The records and recordings would then become the 'artefacts' to be preserved and managed as heritage features or (movable) objects.
 - This approach automatically also leads to the enhancement of the sites or features that are re-used.

- (4) Mitigation is also possible with additional design and construction inputs. Although linked to the previous measure (rehabilitation) a secondary though 'indirect' conservation measure would be to use the existing architectural 'vocabulary' of the structure as guideline for any new designs.
 - The following principle should be considered: **heritage informs design**.
 - This approach automatically also leads to the enhancement of the sites or features that are re-used.
- (5) No further action required: This is applicable only where sites or features have been rated to be of such low significance that it does not warrant further documentation, as it is viewed to be fully documented after inclusion in this report.
 - Site monitoring during development, by an ECO or the heritage specialist are often added to this recommendation in order to ensure that no undetected heritage/remains are destroyed.

4. Relocation of graves

If the graves are younger than 60 years, an undertaker can be contracted to deal with the exhumation and reburial. This will include public participation, organising cemeteries, coffins, etc. They need permits and have their own requirements that must be adhered to.

If the graves are older than 60 years old or of undetermined age, an archaeologist must be in attendance to assist with the exhumation and documentation of the graves. This is a requirement by law.

Once it has been decided to relocate particular graves, the following steps should be taken:

- Notices of the intention to relocate the graves need to be put up at the burial site for a period of 60 days. This should contain information where communities and family members can contact the developer/archaeologist/public-relations officer/undertaker. All information pertaining to the identification of the graves needs to be documented for the application of a SAHRA permit. The notices need to be in at least 3 languages, English, and two other languages. This is a requirement by law
- Notices of the intention needs to be placed in at least two local newspapers and have the same information as the above point. This is a requirement by law.
- Local radio stations can also be used to try contact family members. This is not required by law, but is helpful in trying to contact family members.
- During this time (60 days) a suitable cemetery need to be identified close to the development area or otherwise one specified by the family of the deceased.
- An open day for family members should be arranged after the period of 60 days so that they can gather to discuss the way forward, and to sort out any problems. The developer needs to take the families requirements into account. This is a requirement by law.
- Once the 60 days has passed and all the information from the family members have been received, a permit can be requested from SAHRA. This is a requirement by law.
- Once the permit has been received, the graves may be exhumed and relocated.
- All headstones must be relocated with the graves as well as any items found in the grave.

Information needed for the SAHRA permit application

- The permit application needs to be done by an archaeologist.
- A map of the area where the graves have been located.
- A survey report of the area prepared by an archaeologist.
- All the information on the families that have identified graves.
- If graves have not been identified and there are no headstones to indicate the grave, these are then unknown graves and should be handled as if they are older than 60 years. This information also needs to be given to SAHRA.
- A letter from the landowner giving permission to the developer to exhume and relocate the graves.
- A letter from the new cemetery confirming that the graves will be reburied there.
- Details of the farm name and number, magisterial district and GPS coordinates of the gravesite.

5. Inventory of identified cultural heritage sites

Nil

6. Curriculum vitae

Johan Abraham van Schalkwyk

Personal particulars

Date of birth: 14 April 1952
Identity number: 520414 5099 08 4
Marital status: Married; one daughter

Nationality: South African

Current address: home

62 Coetzer Ave, Monument Park, Pretoria, 0181

Mobile: 076 790 6777; E-mail: jvschalkwyk@mweb.co.za

Qualifications

1995	DLitt et Phil (Anthropology), University of South Africa
1985	MA (Anthropology), University of Pretoria
1981	BA (Hons), Anthropology, University of Pretoria
1979	Post Graduate Diploma in Museology, University of Pretoria
1978	BA (Hons), Archaeology, University of Pretoria
1976	BA, University of Pretoria

Non-academic qualifications

12th HSRC-School in Research Methodology - July 1990 Dept. of Education and Training Management Course - June 1992 Social Assessment Professional Development Course - 1994 Integrated Environmental Management Course, UCT - 1994

Professional experience

Private Practice

2017 - current: Professional Heritage Consultant

National Museum of Cultural History

- 1992 2017: Senior researcher: Head of Department of Research. Manage an average of seven researchers in this department and supervise them in their research projects. Did various projects relating to Anthropology and Archaeology in Limpopo Province, Mpumalanga, North West Province and Gauteng. Headed the Museum's Section for Heritage Impact Assessments.
- 1978 1991: Curator of the Anthropological Department of the Museum. Carried out extensive fieldwork in both anthropology and archaeology

Department of Archaeology, University of Pretoria

1976 - 1977: Assistant researcher responsible for excavations at various sites in Limpopo Province and Mpumalanga.

Awards and grants

- 1. Hanisch Book Prize for the best final year Archaeology student, University of Pretoria 1976.
- 2. Special merit award, National Cultural History Museum 1986.
- 3. Special merit award, National Cultural History Museum 1991.
- 4. Grant by the Department of Arts, Culture, Science and Technology, to visit the various African countries to study museums, sites and cultural programmes 1993.
- 5. Grant by the USA National Parks Service, to visit the United States of America to study museums, sites, tourism development, cultural programmes and impact assessment programmes 1998.
- 6. Grant by the USA embassy, Pretoria, under the Bi-national Commission Exchange Support Fund, to visit cultural institutions in the USA and to attend a conference in Charleston 2000.
- 7. Grant by the National Research Foundation to develop a model for community-based tourism 2001.

8. Grant by the National Research Foundation to develop a model for community-based tourism - 2013. In association with RARI, Wits University.

Publications

Published more than 70 papers, mostly in scientifically accredited journals, but also as chapters in books.

Conference Contributions

Regularly presented papers at conferences, locally as well as internationally, on various research topics, ranging in scope from archaeology, anthropological, historical, cultural historical and tourism development.

Heritage Impact Assessments

Since 1992, I have done more than 2000 Phase 1 and Phase 2 impact assessments (archaeological, anthropological, historical and social) for various government departments and developers. Projects include environmental management frameworks, roads, pipeline-, and power line developments, dams, mining, water purification works, historical landscapes, refuse dumps and urban developments.