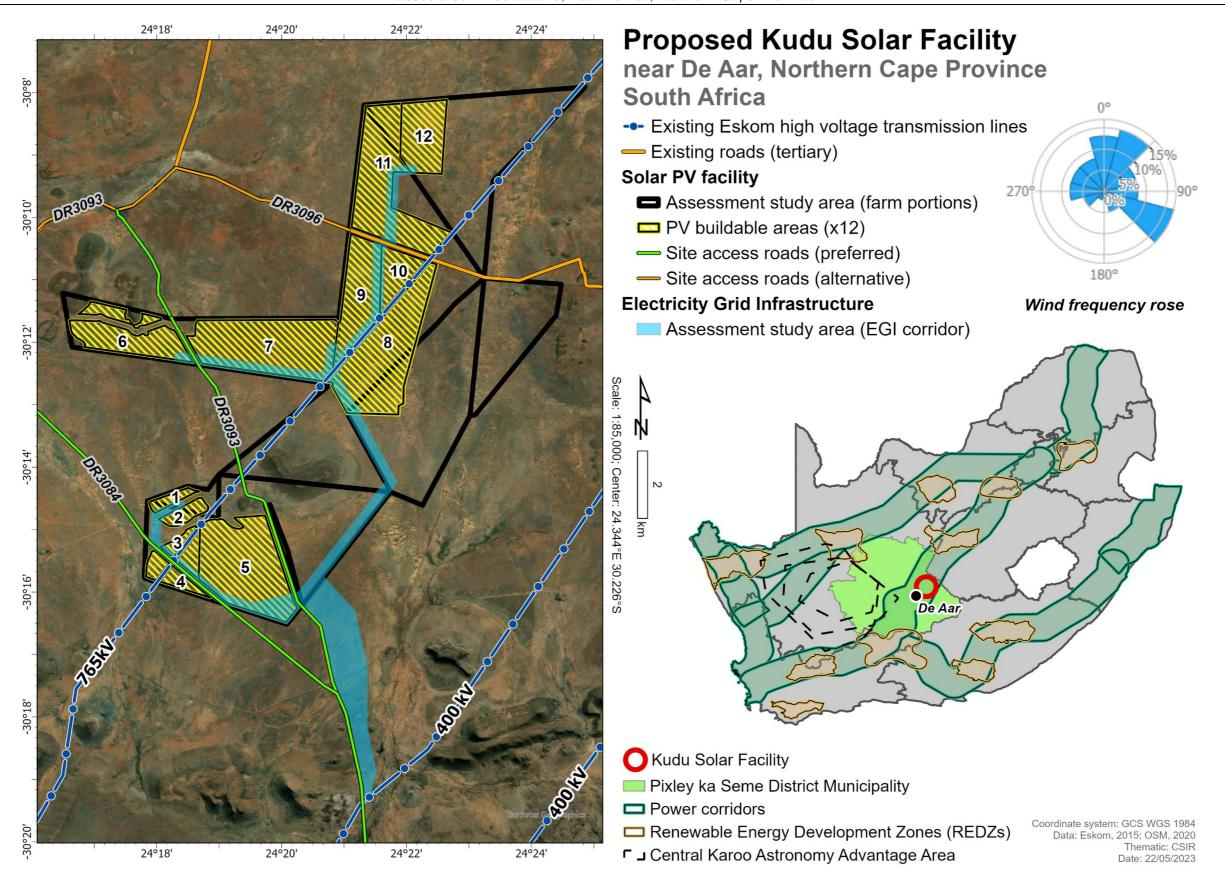


APPENDICES

ENVIRONMENTAL IMPACT ASSESSMENT REPORT: Scoping and Environmental Impact Assessment (EIA) Process for the Proposed Development of a Solar Photovoltaic (PV) Facility (Kudu Solar Facility 10) and associated infrastructure, near De Aar, Northern Cape Province

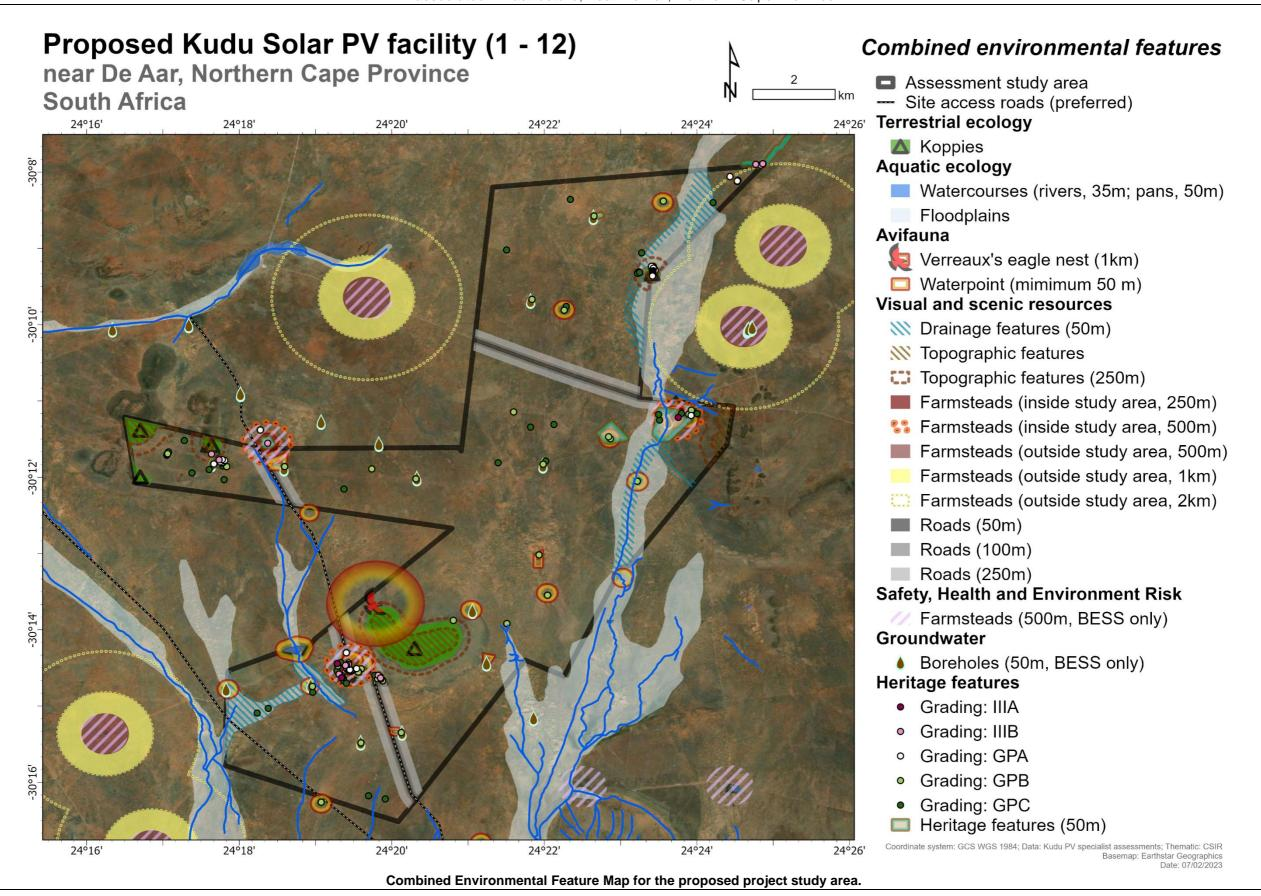


LOCALITY MAP OF THE PROPOSED KUDU PROJECTS.	
COMBINED ENVIRONMENTAL FEATURE MAP FOR THE PROPOSED PROJECT STUDY AREA	4
COMBINED ENVIRONMENTAL SENSITIVITY MAP FOR THE PROPOSED PROJECT STUDY AREA	5
PROJECT LAYOUT MAP	6
COMBINED PROJECT LAYOUT AND SENSITIVITY MAP.	7



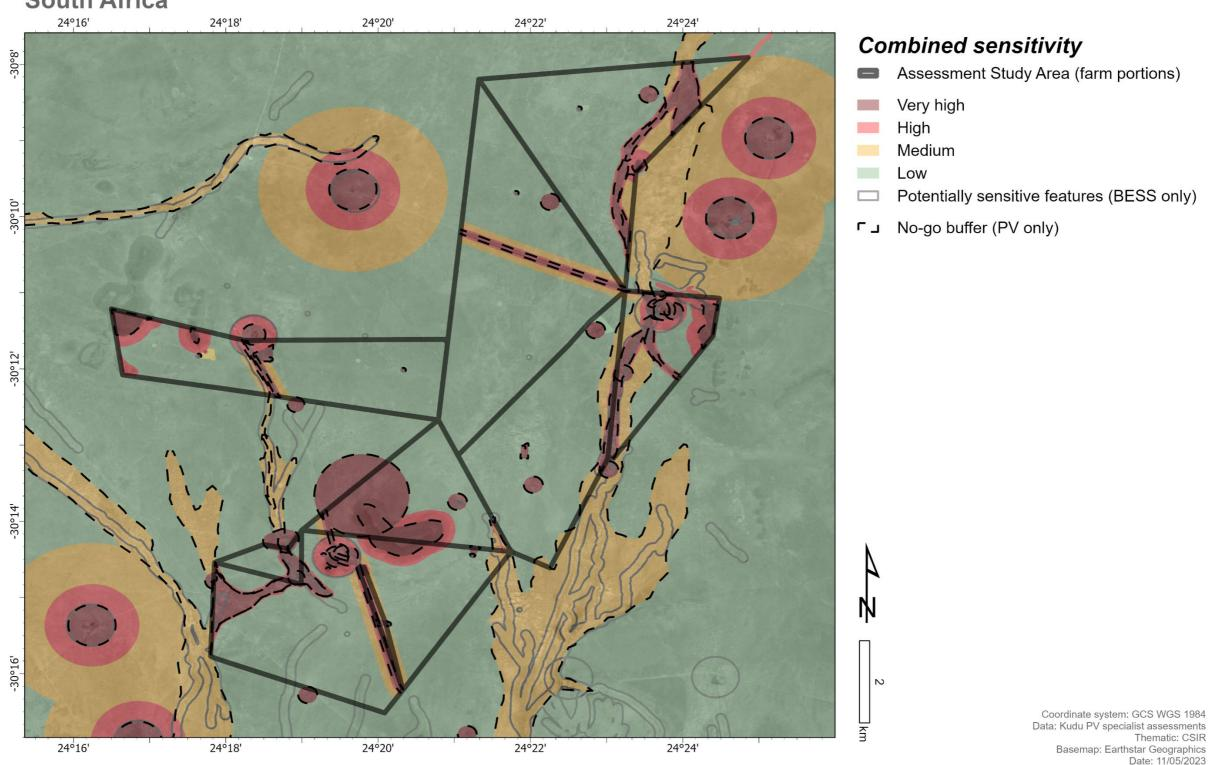
Locality Map of the Proposed Kudu Projects.

Note that the EGI Projects are not part of the current application and report. The EGI Projects will be considered separately at a later stage. The EGI corridor indicated in this Figure is indicative.



Proposed Kudu Solar PV facility (1 - 12)

near De Aar, Northern Cape Province South Africa



Combined Environmental Sensitivity Map for the proposed project study area.

