

## PROVINCE OF THE EASTERN CAPE DEPARTMENT OF ECONOMIC DEVELOPMENT, ENVIRONMENTAL AFFAIRS AND TOURISM

#### APPLICATION FORM FOR ENVIRONMENTAL AUTHORISATION1

File Reference Number: NEAS Reference Number: Date Received:	(For official use only)
• •	the National Environmental Management Act, 1998 Environmental Impact Assessment Regulations, 2010
PROJECT TITLE	
Proposed Walmer Gqebera Housing Deve	lopment – erf 11305

#### Kindly note that:

- 1. This application form is current as of **1 April 2014**. It is the responsibility of the applicant to ascertain whether subsequent versions of the form have been published or produced by the competent authority.
- 2. The application must be typed within the spaces provided in the form. The sizes of the spaces provided are not necessarily indicative of the amount of information to be provided. Spaces are provided in tabular format and will extend automatically when each space is filled with typing.
- 3. Where applicable **black out** the boxes that are not applicable in the form.
- 4. Incomplete applications **may** be rejected in terms of Regulation 13(2) of GN R. 543 and returned to the applicant for revision and resubmission.
- 5. The use of the phrase "not applicable" in the form must be done with circumspection. Should it be done in respect of material information required by the competent authority for assessing the application, it may result in the rejection of the application as provided for in the Regulations.
- 6. This application must be handed in at the offices of the relevant competent authority as determined by the Act and Regulations.
- 7. No faxed or e-mailed applications will be accepted. Only original signed copies will be accepted.

1

- 8. Unless protected by law, all information filled in on this application form will become public information on receipt by the competent authority. Any interested and affected party should and shall be provided with the information contained in this application on request, during any stage of the application process.
- Should a specialist report or report on a specialised process be submitted at any stage for any part of this application, the terms of reference for such report and declaration of interest of the specialist must also be submitted.
- 10. Please note that tables 1.1. and 1.2 are mandatory
- 11. In terms of the NEMA Fee Regulations No 37383 which was gazetted on 28 February 2014, a completed application form must be accompanied by proof of payment of the relevant prescribed application fee. Payment may be made by electronic transfer or deposit into the bank account of the competent authority which is confirmed in 12 below.
- 12. This serves to confirm the banking details of Eastern Cape Provincial Government as follows:-
  - Account Name: ECPG Department of Economic Development, Environmental Affairs and Tourism
  - Account Number:273021621
  - Type of account: Current Account
  - Branch: King Williams Town
  - Branch Code: 050419

#### 13. Please reference payment as follows:

Name of the region where the application will be submitted as abbreviated below, followed by an indication of the type of application i.e. whether Basic Assessment (BA) or Scoping and EIA (S&EIR) and the name of the Environmental Assessment Consultancy.

- Alfred NZO-AN
- Amathole –A
- Cacadu-C
- Chris Hani-CH
- Joe Ggabi-JQ
- R Tambo-ORT

Example if an application is to be submitted to Alfred Nzo Region and it is a Basic Assessment, the reference should reflect as

AN/BA/Environmental Consultancy.

NB!! THE PROOF OF PAYMENT MUST BE ATTACHED TO THE APPLICATION FORM ON SUBMISSION.

ALL QUERIES REGARDING THE FEE PAYMENT MUST BE DIRECTED TO THE HEAD OFFICE. A COPY OF THE FEE STRUCTURE IS AVAILABLE ON THE DEPARTMENT'S WEBSITE.

#### 1. Queries must be addressed to the contact hereunder:

#### **Departmental Details**

Alfred Nzo Region	Amathole Region	Cacadu Region
Regional Manager:	Regional Manager:	Regional Manager:
Environmental Affairs	Environmental Affairs	Environmental Affairs
Dept of Economic	Dept of Economic	Dept of Economic
Development, Environmental	Development,	Development,
Affairs & Tourism	Environmental Affairs &	Environmental Affairs &
Private Bag X3513	Tourism	Tourism
Kokstad, 4700	Private Bag X9060	Private Bag X 5001
	East London, 5200	Greenacres, 6057
PHYSICAL ADDRESS	PHYSICAL ADDRESS	PHYSICAL ADDRESS
ERF 206 Magistrate Street	Palm Square Business	Collegiate House,
Maluti	Park	Cnr Belmont Terrace &
4740	Kentia House	Castle Hill
	Beacon Bay, East London	Central, Port Elizabeth
Tel: 039 256/ 0229/0259/0230		
Fax: 039 256 /0249/0665	Tel:[043]707 4000	Tel:[041] 508 5800
	Fax:[043] 748 2069/97	Fax:[041] 585 1958
Chris Hani Region	Joe Gqabi Region	OR Tambo Region
Regional Manager:	Regional Manager:	Regional Manager:
Environmental Affairs	Environmental Affairs	Environmental Affairs
Dept of Economic	Dept of Economic	Dept of Economic
Development,	Development,	Development,
Environmental Affairs &	Environmental Affairs &	Environmental Affairs &
Tourism	Tourism	Tourism
P O Box 9636	Private Bag X016	Private Bag X5029
Queenstown, 5320	Aliwal North, 9750	Mthatha, 5100
PHYSICAL ADDRESS	PHYSICAL ADDRESS	PHYSICAL ADDRESS
Komani Office Park	10 Smith Street	5 <sup>th</sup> Floor, Botha Sigcawu
Block E	Aliwal North, 9750	Building, Cnr Leeds Road &
Queenstown, 5320		Owen Street, Mthatha
	Tel:[051]6332901	
Tel: [045]808 4000	Fax:[051]633 3117	Tel:[047]531 1191
Fax:[045]858 8132/5		Fax:[047] 531 2887

#### **Head Office- Bhisho (General Enquiries)**

Director: Environmental Impact Management Department of Economic Development Environmental Affairs & Tourism

Private Bag X0054 Bhisho 5605

#### **PHYSICAL ADDRESS**

Beacon Hill Hockley Close King William's Town 5601

Tel: [043] 605 7094/7000/7151

Fax:[043] 605 7300

View the Department's website at <a href="http://www.dedea.gov.za/">http://www.dedea.gov.za/</a> for the latest version of the documents.

#### 2. PROJECT DESCRIPTION

Please provide a **detailed** description of the project.

The project will entail the construction of low cost housing and associated facilities and infrastructure on erf 11305, Walmer, to cater for the overflow of residents currently living in informal settlements in the Walmer Gqebera area. Approximately 1400 residences are proposed, but this number will depend on the environmental and other constraints of the site and layout agreed to with the beneficiaries. The development will connect onto existing bulk services infrastructure in the area.

Does the project form part of any of the Strategic Infrastructure Projects (SIPs) as described in the National Development Plan, 2011?

NO

If YES, please indicate which SIPs are applicable in Appendix 1.

Please indicate which sector the project falls under by crossing out the relevant block in the table below:

Table 1.1 (Mandatory)

Table 1.1 (Mandatory)						
Green economy + "Green" and energy-saving industries	Greenfield transformation to urban or industrial form (including mining)					
Infrastructure – electricity (generation, transmission & distribution)	Biodiversity or sensitive area related activities					
Oil and gas	Mining value chain					
Biofuels	Potential of metal fabrication capital & transport equipment – arising from large public investments					
Nuclear	Boat building					
Basic services (local government) – electricity and electrification	Manufacturing – automotive products and components, and medium and heavy commercial vehicles					
Basic services (local government) – area lighting	Manufacturing – plastics, pharmaceuticals and chemicals					
Infrastructure – transport (ports, rail and road)	Manufacturing – clothing textiles, footwear and leather					
Basic services (local government access roads)	Forestry, paper, pulp and furniture					
Basic services (local government) – public transport	Business process servicing					
Infrastructure – water (bulk and reticulation)	Advanced materials					
Basic services (local government) – sanitation	Aerospace					
Basic services (local government) – waste management	Basic services (local government) - education					
Basic services (local government) water	Basic services (local government) - health					
Agricultural value chain + agro-processing (linked to food security and food pricing imperatives)	Basic services (local government) - housing					
Infrastructure – information and communication technology	Basic services (local government) security of tenure					

Tourism + strengthening linkages between cultural industries and tourism	Other
Basic services (local government) – public	
open spaces and recreational facilities	

Provide details on the anticipated socio-economic values associated with the proposed project

#### Table 1.2 (Mandatory)

R174 950 000.00
N/A
93
None
373
None
R51 300 000
95%
None
N/A

#### Table 2

Does the listed activity/ies applied for form part of a larger project which is not a listed activity itself e.g. a road that is a listed activity that is needed to access a drilling site where the drilling does not constitute a listed activity.

If indicated yes above, please provide a brief description on how the activity/ies relate to the

If indicated yes above, please provide a brief description on how the activity/ies relate to the larger project that forms part there of:

#### 3. GENERAL INFORMATION

NMBM Project applicant: Registration no (if any): Trading name (if any): Responsible position, Executive Director - Infrastructure and Engineering e.g. Director, CEO, etc.: Walter Shaidi Contact person: 9th floor, Lilian Diedericks Building, Govan Mbeki Avenue Physical address: Postal address: PO Box 116 Postal code: 6000 Cell: 082 520 1477 041 503 7525 041 585 2907 Telephone: Fax: E-mail: schaidi@mandelametro.gov.za **BBBEE** N/A status

Provincial Authority:

Contact person:

Postal address:

Postal code:

Postal code:

Telephone:

E-mail:

DEDEAT

Mr Andries Struwig

PO Box X5001, Greenacres

Cell:

Fax:

041 508 5840

Fax:

041 508 5865

andries.struwig@deaet.ecape.gov.za

**NMBM** Local municipality Walter Shaidi Contact person: Postal address: PO Box 116, PE Postal code: 6000 Cell: 082 520 1477 Telephone: 041 503 7525 Fax: 041 585 2907 E-mail: schaidi@mandelametro.gov.za

In instances where there is more than one local authority involved, please attach a list of those local authorities with their contact details as **Appendix 2**.

NMBM Landowner: Walter Shaidi Contact person: PO Box 116. PE Postal address: Postal code: 6000 Cell: 082 520 1477 041 503 7525 041 585 2907 Telephone: Fax: E-mail: schaidi@mandelametro.gov.za

In instances where there is more than one landowner, please attach a list of those landowners with their contact details as **Appendix 3**. If the applicant is not the owner or person in control of the land, proof of notice to the landowner or person in control of the land on which the activity is to be undertaken must be submitted in **Appendix 3**.

Identified Competent Authority to consider the application: Reason(s) in terms of Sec 24C of NEMA 1998 as amended DEDEAT

The project does not meet any of the requirements listed in Section 24C of

NEMA and therefore the minister is not the identified competent authority, and the provincial authority (DEDEAT) is identified as such.

#### 4. ENVIRONMENTAL ASSESSMENT PRACTITIONER (EAP) INFORMATION

Nicola Rump EAP: CEAPSA Professional affiliation/registration: Contact person (if different from EAP): **SRK Consulting** Company: Physical address: 1a Humewood Road Ground Floor Bay Suites Building, Humerail, PE PO Box 21842 Postal address: Postal code: 6000 Cell: 082 425 2751 Telephone: 041 509 4800 Fax: 041 509 4850 E-mail: nrump@srk.co.za

If an EAP has not been appointed please ensure that an independent EAP is appointed as stipulated by Regulation 16 of GN R.543, dated June 2010, prior to the commencement of the process.

The declaration of independence and the Curriculum Vitae (indicating the experience with environmental impact assessment and the relevant application processes) of the EAP must also be submitted to the Department.

Alternatively, exemption may be applied for from the provisions of this regulation.

#### 5. SITE DESCRIPTION

Provide a detailed description of the site involved in the application.

Province	Eastern Cape							
District Municipality	Cacadu							
Local Municipality	Nelson	Nelson Mandela Bay Municipality						
Ward number(s)	1							
Nearest town(s)	Port Eliz	zabeth						
Farm name(s) and number(s)	Erf 11305							
Portion number(s)								
Coordinates of	Latitude	(S) (DDI	MMSS)	Longitude (E) (DDMMSS)				
corner points of study area (if there	See Appendix 4							
are more than 7 co-								
ordinates, please attach a list as								
Appendix 4)								
For linear								
developments a list of turning points								
must be attached								

#### SG 21 Digit Code(s)

(If there are more than 4, please attach a list with the rest of the codes as Appendix 4)

С	0	5	9	0	0	3	8	0	0	0	1	1	3	0	5	0	0	0	0	0
1			2			3						4						5		

Please attach a copy of the title deed(s) and SG diagram(s) to the application as **Appendix 5**.

Are there any other applications for Environmental Authorisation on the same property?   YES						
If YES, please indicate the following:						
Competent Authority DEDEAT						
Reference Number	Reference Number ECm1/M/107-04					
Project Name	Project Name Walmer Heights Development					
Please provide details of the steps taken to ascertain this information: the applicant confirmed this						
with the previous land	lowner. A previous RoD for a housing development on the property was					

with the previous landowner. A previous RoD for a housing development on the property was granted in 2006 (see Appendix 6). However this authorisation has subsequently lapsed and a new application is required.

Please provide copies of Environmental Authorisations obtained for the same property as **Appendix 6**.

#### 6. ACTIVITIES TO BE AUTHORISED

For an application for authorisation that involves more than one listed activity that, together, make up one development proposal, all the listed activities pertaining to this application must be indicated.

Detailed description of listed activities associated with the project					
Listed activity as described in GN R.544, 545 and 546	Description of project activity that triggers listed activity  – if activities in GN R. 546 are triggered, indicate the triggering criteria as described in the second column of GN R. 543				
GN R.545 Item (15): Physical alteration of undeveloped, vacant or derelict land for residential, retail, commercial, recreational, industrial or institutional use where the total area to be transformed is 20 hectares or more, except where such physical alteration takes place for (i) linear development activities, or (ii) agriculture or afforestation.	The alteration of undeveloped Erf 11305 of 43.7h, for the development of low-cost housing and associated services infrastructure.				

Please note that any authorisation that may result from this application will only cover activities specifically applied for. Co-ordinate points indicating the location of each listed activity must be provided with the relevant report (ie. either BAR or EIR).

Should any activities in GN R.546 be applied for, please provide a map indicating the triggering area (e.g. critical biodiversity area, World Heritage Site, etc) overlaid by the study area in **Appendix 7**.

A project schedule, indicating the different phases and timelines of the project, must be attached as **Appendix 8**.

#### 7. EXEMPTIONS (IF APPLICABLE)

Should the applicant wish to apply for exemption from any provision of the Act as it relates to environmental impact assessment or from any provision of GN R. 543, as allowed by GN R543 (50), details of the exemption application must be provided as **Appendix 9** in the form of a table as shown below.

Regulation	Regulation description	Reason(s) for exemption	Supporting	Notification	
number			documentation	done i.t.o GN	
			attached	R. 543	(51)(3)
				YES	NO
				YES	NO
				YES	NO

Please note that any exemptions from the Act or GN R.543 must first be approved in writing by the competent authority **before** the implementation of such exemptions.

Supporting documentation and proof of notification to the landowner or person in control of the land and all potential or registered I&APs as required by Regulation 51 of GN R. 543 must be attached as **Appendix 10**.

#### 8. PUBLIC PARTICIPATION

Provide details of the public participation process proposed for the application as required by Regulation 54(2) of GN R. 543, dated June 2010.

The following steps are proposed for public participation:

- Advertising of the project (one newspaper advertisement, placement of on-site posters, and distribution of Background Information Documents to key stakeholders and IAPs)
- Written notification to ward councillor, the Department of Agriculture, Forestry and Fisheries, and the Department of Water Affairs.
- Develop and maintain a register of IAPs, and notify adjacent landowners and potential IAPs;
- Distribute copies of the Executive Summary of the DSR to registered IAPs and make report available at a public venue for comment by IAPs;
- Provide a 40 day comment period for the DSR:
- Compile a Final SR including plan of study for EIA, based on comments received;
- Distribute copies of the Executive Summary of the FSR to registered IAPs and provide a 14 day comment period;
- Prepare an Executive Summary of the Draft EIR & EMPr and distribute to all registered IAPs and Stakeholders:
- Provide a 40 day comment period on the Draft EIR & Draft EMPr;
- Compile a Final EIR, based on comments received;
- Distribute copies of the Executive Summary of the FEIR to registered IAPs and provide a 14 day comment period;
- Notify IAPs of the Record of Decision (RoD) / environmental authorisation.

Should any of the aspect(s) of the Public Participation process be considered unfeasible or unreasonable for this application, please complete Section 9 below.

#### 9. DEVIATIONS FROM PUBLIC PARTICIPATION (IF APPLICABLE)

Should the applicant wish to apply for deviations from the public participation process applied for in terms of Regulation 54(5) of GN R. 543, details of the request for deviation must be provided as **Appendix 10** in the form of a table as shown below.

Regulation number	Regulation	Reason for deviation	Proposed deviation
e.g. GN R. 543 Item 54(2)(b)(iii):	a public participation	provide written notification to all land	Notices will be placed in all local community newspapers.

occupiers of land adjacent to the site where the activity is or is to be undertaken or to any alternative site where the activity is to be undertaken;	

#### Note:

- Any deviations from the public participation process must first be agreed upon in writing by the competent authority **before** such deviations may be put into place.
- Should you not request to deviate from any requirements of regulation 54(2) or if the Department has not agreed to any deviation applied for in writing then the applicant or EAP must comply with the full requirements of regulation 54(2).
- Deviation from public participation is only applicable to regulation 54(2) and does not for example apply to the requirement of regulation 10(2) (d) that requires the applicant to publish a notice of the decision taken by the Department in newspapers. An application for exemption must be applied for should the applicant wish to be exempted from the requirements of regulation 10(2) (d).

#### 10. OTHER AUTHORISATIONS REQUIRED

EGISLATION AUTHORISATION REQUIRED		_	APPLICATION SUBMITTED	
SEMAs				
National Environmental Management: Air Quality Act		NO		
National Environmental Management: Biodiversity Act		NO		
National Environmental Management: Integrated Coastal		NO		
Management Act				
National Environmental Management: Protected Areas Act		NO		
National Environmental Management: Waste Act		NO		
National legislation				
Mineral Petroleum Development Resources Act		NO		NO
National Water Act	Possibly			NO
National Heritage Resources Act		NO		NO
National Forest Act	Possibly			NO
Sea Shore Act		NO		NO
Others: Please specify		NO		NO

Please provide proof of submission of applications in **Appendix 12**.

If authorisation is necessary in terms of the National Environmental Management: Waste Act, please contact the Department for guidance on the **Integrated Permitting System**.

#### 11. LIST OF APPENDICES

		SUBMITTED	
Appendix 1	Strategic Infrastructure Projects		N/A
Appendix 2	List of Local Municipalities (with contact details)		N/A

Appendix 3	List of land owners (with contact details) and proof of notification of land owners.		NO- the applicant is the
			landowner
Appendix 4	List of co-ordinates and/or SGIDs	YES	
Appendix 5	Title deed(s) and SG diagram(s)	YES	
Appendix 6	Copies of Environmental Authorisations obtained for the same property	YES	
Appendix 7	Map indicating triggered areas for GN R.546		NO
Appendix 8	Project schedule	YES	
Appendix 9	Details of application for exemption		NO
Appendix 10	Supporting documentation and proof of notification of I&APs for exemption application		NO
Appendix 11	Details of request for deviation		NO
Appendix 12	Proof of submission of additional applications		NO
Appendix 13	Declaration of Applicant	YES	
Appendix 14	Declaration of EAP	YES	

#### APPENDIX 1 STRATEGIC INFRASTRUCTURE PROJECTS

N/A

## APPENDIX 2 (IF APPLICABLE) LIST OF LOCAL MUNICIPALITIES

N/A

#### APPENDIX 3 LIST OF LAND OWNERS PROOF OF NOTIFICATION OF LAND OWNERS

N/A – the applicant is the landowner

## APPENDIX 4 (IF APPLICABLE) LIST OF CO-ORDINATES AND/OR SGIDS

Latitude (S) (DDMMSS)			Longitude (E) (DDMMSS)		
33	59	42.69	25	34	9.21
33	59	45.02	25	34	22.98
33	59	52.52	25	34	33.44
33	59	53.75	25	34	30.98
33	59	56.72	25	34	31.46
34	0	3.50	25	34	19.84
34	0	1.39	25	34	15.70
34	0	2.10	25	34	11.54
34	0	0.03	25	34	11.03
34	0	2.20	25	33	58.14
33	59	58.03	25	33	58.67
33	59	53.31	25	33	49.93

## APPENDIX 5 TITLE DEED(S) AND SG DIAGRAM(S)

### **Deeds Office Property**

windeed information is our business

WALMER, 11305, 0 (CAPE TOWN)

#### **GENERAL INFORMATION**

Deeds OfficeCAPE TOWNDate Requested2014/06/30 10:39Information SourceDEEDS OFFICE

Reference 475764

#### **PROPERTY INFORMATION**

Property Type ERF Erf Number 11305 Portion Number 0 Township WALMER

Local Authority NELSON MANDELA BAY METROPOLITAN MUNICIPALITY

Registration Division
Province
Diagram Deed
Extent
PORT ELIZABETH RD
EASTERN CAPE
T27210/2009
43.7273H

Previous Description -

**LPI Code** C05900380001130500000

#### **OWNER INFORMATION**

#### Owner 1 of 1

Person Type GOVERNMENT

Name PROVINCIAL GOVERNMENT-EASTERN CAPE

**Registration Number** 

 Title Deed
 T66351/2013

 Registration Date
 2013/12/05

 Purchase Price (R)
 40,000,000

 Purchase Date
 2013/10/18

**Share** 

Microfilm Reference

Multiple Properties NO Multiple Owners NO

EN	ENDORSEMENTS (4)				
#	Document	Institution	Amount (R) Microfilm		
1	CONSOLIDATE FROM	TOWN WALMER ,ERF 1947 ,PRTN 0	UNKNOWN -		
2	CONSOLIDATE FROM	TOWN WALMER ,ERF 1961 ,PRTN 0	UNKNOWN -		
3	CONSOLIDATE FROM	TOWN WALMER ,ERF 1960 ,PRTN 0	UNKNOWN -		
4	CONSOLIDATE FROM	TOWN WALMER ,ERF 11303 ,PRTN 0	UNKNOWN -		

HIS	HISTORIC DOCUMENTS (3)				
#	Document	Owner	Amount (R)	Microfilm	
1	T27210/2009	CAPE ROADS & EXCAVATIONS PTY LTD	CCT	-	
2	T27210/2009	PRIVATE ASSET MANAGEMENT PTY LTD	CCT	-	
3	T27210/2009	WALMER HEIGHTS DEVELOPMENT PARTNERSHIP	CCT	-	

#### DISCLAIMER

This report contains information gathered from our suppliers and we do not make any representations about the accuracy of the data displayed nor do we accept responsibility for inaccurate data. WinDeed will not be liable for any damage caused by reliance on this report. This report is subject to the terms and conditions of the WinDeed End User Licence Agreement (EULA).

JOHAN MEIRING AND ASS

Components

(1) The figure ABCDr represents REMAINDER ERF 1947 WALMER D/T 1951-281-14001 Vide Diagram No. 6328/1949

The figure ArEFGHst represents REMAINDER ERF 1961 WALMER D/T 1856.27.234 Vide Diagram No. 7194/1946 (5)

.24002 The figure tsvu represents ERF 1960 WALMER Vide Diagram No. 7193/1946 D/T 1947. (3)

.20137 The figure uvJKLMNPQ represents ERF 11303 WALMER Vide Diagram No. 5698/2006 D/T 2007. **£** 

226/2009 S.G. No.

Approved

Surveyor-General Sept .01.30 for

2 SHEETS SHEET 1 OF

> 43,7273 Hectares BCDEFGHJKLMNPQ ¥ The figure represents

ERF 11305 WALMER

of land being

situate in the Nelson Mandela Bay Municipality Administrative District of Port Elizabeth Province of Eastern Cape Compiled in AUGUST 2007 , by me

and comprises components (1) to (4) quoted above

ProfessionA1 Land Surveyor

(PL\$ 0393)

JOHAN MEIRING

Registrar of deeds 12201009 i.f.o

d.d. . N

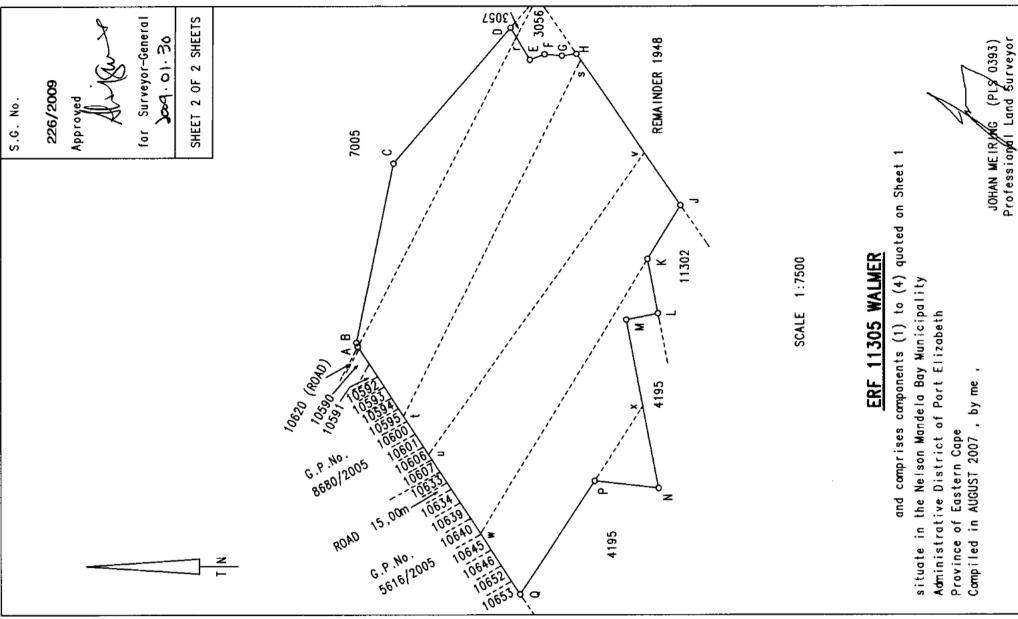
This diagram is annexed to

The original diagrams are as quoted above

LPI C0590038

AO-2AA (3638) BO-8CC/23 (2075) BO-8CC/24 (2076) Camp. T.P.

S.R. No. Compiled File S/9175/7 V3



## APPENDIX 6 (IF APPLICABLE) COPIES OF ENVIRONMENTAL AUTHORISATIONS OBTAINED ON THE SAME PROPERTY



### ANNEXURE C

## DEPARTMENT OF ECONOMIC AFFAIRS, ENVIRONMENT & TOURISM CHIEF DIRECTORATE: ENVIRONMENT AFFAIRS

Collegiate House, onr Belmont Terrace & Castle Hill, Central, Port Elizabeth Private Bag X 5001, Greenacres 6057

Tel:

041 5085815

Fax:

041 5851958

Enq:

A. Struwig

Refi:

ECm1/M/107-04

e-mail:

Andries Struwig@deaet.ecape.gov.za

Walmer Heights Development Partnership P.O. Box 5003 Walmer 6065

Attention: Mr. C. Lovemore

AUTHORISATION IN TERMS OF SECTION 22 OF THE ENVIRONMENT CONSERVATION ACT, ACT 73 OF 1989, TO UNDERTAKE LISTED ACTIVITIES AS SCHEDULED UNDER SECTION 21 OF THE ACT TO ALLOW FOR THE ESTABLISHMENT OF A RESIDENTIAL ESTATE IN WALMER HEIGHTS

Refer to your application (reference number ECm1/M/107-04) for authorisation in terms of the Environment Conservation Act, Act 73 of 1989, to undertake listed activities as scheduled under Section 21 of the Act on Erven 1959 & 1960 and the Remainder of Erven 1947, 1961 & 4194, Walmer, within the Nelson Mandela Metropolitan Municipal area in order to facilitate the development of a residential estate thereon.

Authorisation is hereby granted in terms of Section 22 of the Environment Conservation Act, Act 73 of 1989, subject to the conditions contained in the Record of Decision attached as Annexure One.

LEON ELS

DEPUTY DIRECTOR: WESTERN REGION

DATE: 25/14/4 2006

#### **ANNEXURE ONE**



## DEPARTMENT OF ECONOMIC AFFAIRS, ENVIRONMENT & TOURISM CHIEF DIRECTORATE: ENVIRONMENT AFFAIRS

Collegiate House, onr Belmont Terrace & Castle Hill, Central, Port Elizabeth Private Bag X 5001, Greenacres 6057

### **RECORD OF DECISION**

#### ECm1/M/107-04

#### 1. Description of Activity

The project entails a change in land use of Erven 1959 & 1960 and the Remainder of Erven 4194, 1961 & 1947, Walmer, within the Nelson Mandela Metropolitan Municipal area from Agriculture to Special Purposes and the subsequent development of six residential estates thereon.

The following land uses will be provided for within the Special Purposes Zone.

- Residential II for the establishment of 511 units of which 315 will comprise of "Hybrid" units and 196 will comprise of Sectional Title units;
- Transportation Zone for the construction of access and internal roads to service the development; and
- Private Open Space for the establishment of 13 Private Open Space areas to protect sensitive vegetation patches.

Services to the proposed development will be provided by the following means:

- Water will be provided by means of the installation of a 300mm diameter bulk water supply line that will be connected to the existing water reticulation along Victoria Drive.
- Internal sewerage reticulation will be linked to the existing sewer main along Victoria Drive by means of a new 160mm diameter sewer main and a number of sewer pump stations.
- Access will be provided by the extension of Beethoven Drive in Walmer Heights
  on the north western side of the proposed development and construction of a
  section of the planned Driftsands Arterial MR 423 that will link up with Victoria
  Drive towards the south east of the proposed development.
- Electricity will be provided by the municipality from existing infrastructure in Victoria Drive.
- A piped storm-water system that will discharge into a proposed open storm water channel will be installed that in turn will discharge into an existing municipal open storm-water channel.

Page 1 of 8

ECm1/M/107-04

CHIEF DIRECTORATE: ENVIRONMENT AFFAIRS

A change of land use from Agriculture to any other land use, as well as the provision of bulk water supply; installation of sewage treatment works and related infrastructure and the upgrading/construction of roads are listed activities in terms of items 2c, 1l, 1n and 1d respectively of Schedule 1 to Government Notice R1182 of 5 September 1997 for which authorisation needs to be issued in terms of Section 22 of the Environment Conservation Act, Act 73 of 1989.

#### 2. Location of Activity

Erven 1959 and 1960 and the Remainder of Erven 4194, 1961 and 1947, are situated in Walmer, within the Nelson Mandela Metropolitan Municipal area adjacent to the Walmer Heights residential area and between the Arlington Race Course and the Walmer Country Club.

#### 3. Contact Details of Applicant

Name:

Walmer Heights Development Partnership

Contact Person:

Mr C Lovernore

Address:

P. O. Box 5003

Walmer
Port Elizabeth

6065

Telephone:

041 368 3466

Fax:

041 368 5385

#### 4. Contact Details of Consultant

Name:

Public Process Consultants cc

Contact Person:

Ms S Wren

Address:

P. O. Box 27688

Greenacres

6057

Telephone:

041 374 8426

Fax:

041 373 2002

#### 5. Details of Site Visit

A site inspection was carried out by Ms M Govender of this office in the company of Ms S Wren, Mr C Lovemore and Mr P Illgner on 7 September 2004.

#### 6. Decision

Authorisation is granted subject to the conditions contained in Section 8 of this Record of Decision.

Page 2 of 8

ECm1/M/107-04

CHIEF DIRECTORATE: ENVIRONMENT AFFAIRS

#### 7. Duration of Authorisation

- 7.1 The change in land use is to be effected by means of a rezoning in terms of the Land Use Planning Ordinance, Ordinance 15 of 1985, within 12 months of the date of signature of this Record of Decision.
- 7.2 Installation of service infrastructure is to commence within 12 months of the change in land use being effected and to be completed within 12 months of the date of commencement.
- 7.3 The construction of housing units is to commence within 6 months of the completion of installation of services and is to be completed within 36 months of the date of commencement.
- 7.4 Conditions stipulated below are valid in perpetuity.

#### 8. Conditions of Authorisation

Please note that the Department of Economic Affairs, Environment and Tourism may review, delete or amend any of the following conditions in the event of new information coming to light.

#### 8.1 General Conditions

- 8.1.1 This authorisation applies only to the activities as described in Sections 1 & 2 of this Record of Decision. Any other listed activities would be subject to authorisation in terms of Section 22 of the Environment Conservation Act, Act 73 of 1989.
- 8.1.2 This authorisation is subject to the applicants' compliance with all other relevant legislation, notably the National Forest Act, Act 84 of 1998 and the Land Use Planning Ordinance, Ordinance 15 of 1985.
- 8.1.3 The conditions of this authorisation shall form part of any contract entered into between the applicant and any contractor and/or sub-contractors.
- 8.1.4 Should any environmental damage be detected, that in the opinion of DEAE&T is the result of the development, then the applicant shall be required to make good that damage to the satisfaction of the said authority at his/her own expense.
- 8.1.5 In the event of any dispute as to what constitutes environmental damage, this Department's opinion will prevail.
- 8.1.6 DEAE&T must be notified, within 30 days, of any change of ownership/ developer. Conditions established in the Record of Decision must be made known to and are binding on the new owner/developer.
- 8.1.7 DEAE&T must be notified of any change of address of the owner/developer.
- 8.1.8 Any changes in the project that could have significant environmental impacts and that would differ from that which is authorised by DEAE&T to be submitted to DEAE&T for approval prior to such changes being effected.
- 8.1.9 This Record of Decision must be made available to any interested and affected parties who have registered their interest in the proposed development. The applicant is responsible for ensuring that a copy of this Record of Decision is given to any such interested and affected party within a

Page 3 of 8

CHIEF DIRECTORATE: ENVIRONMENT AFFAIRS

week of receiving this Record of Decision.

8.1.10 The listed activity as described in Section 1 of this Record of Decision and hereby authorised may not commence prior to the lapsing of the appeal period as provided for in Section 10 of this Record of Decision.

#### 8.2 Project-Specific Conditions

- 8.2.1 Erven 1959 & 1960 and the Remainder of Erven 4194, 1961 & 1947, Walmer, within the Nelson Mandela Metropolitan Municipal area to be rezoned from Agriculture to Special Purposes in terms of the Land Use Planning Ordinance, Ordinance 15 of 1985.
- 8.2.2 The Special Purposes Zone referred to in Condition 8.2.1 to provide for the different uses as described in Section 1 of this Record of Decision and such uses to conform to the site layout plan being Plan no. 04042A13 dated March 2006 by Johan Meiring & Associates submitted to DEAE&T in support of the application.
- 8.2.3 The recommendations made in the Traffic Impact Assessment (as set out in Appendix G of the Final Scoping Report titled "Proposed Hybrid Residential Development (Erf 4194, Erf 1959, Erf 1960, Remainder of Erf 1961, Remainder of Erf 1947) Walmer Heights, Port Elizabeth" compiled by Public Process Consultants dated 24 June 2005 must be implemented and adhered to.
- 8.2.4 The Walmer Country Club must be consulted and an agreement reached regarding the exact position and the type of boundary fence that will divide the proposed development from the said club prior to such boundary fence being constructed.
- 8.2.5 A comprehensive Environmental Management Plan (EMP) to be compiled and submitted to DEAE&T for approval, and implemented for the construction phase of the project. The EMP to include amongst others:
  - 8.2.5.1. Applicable conditions as contained in this Record of Decision;
  - 8.2.5.2. General principles of environmental management as applicable to construction activities including environmental best practice, erosion control, minimisation of dust, etc.
  - 8.2.5.3. All recommendations and mitigatory measures contained in the Final Scoping Report titled "Proposed Hybrid Residential Development (Erf 4194, Erf 1959, Erf 1960, Remainder of Erf 1961, Remainder of Erf 1947) Walmer Heights, Port Elizabeth" compiled by Public Process Consultants and dated 24 June 2005;
  - 8.2.5.4. Clear stipulations as to who is responsible and accountable for what actions;
  - 8.2.5.5. A general code of conduct for any contractor carrying out any work on the development site; and
  - 8.2.5.6. Clear stipulations regarding times that construction activities may take place on site.
- 8.2.6 Further to the provisions of Condition 8.2.5.2 the general principles of environmental management are to include amongst others:

Page 4 of 8

CHIEF DIRECTORATE: ENVIRONMENT AFFAIRS

- 8.2.6.1. Measures to minimise dust generation during the construction phase;
- 8.2.6.2. Any fill material to be used on site (such as for pipeline installation) is to be obtained from a bona fide source. Excess material remaining after construction is to be removed from the site and disposed of at a registered waste disposal facility;
- 8.2.6.3. Methods of disposal of litter, construction waste and contaminated soil from the construction site;
- 8.2.6.4. No cement/concrete mixing is to take place on the soil surface.

  Cement mixers are to be placed on large trays to prevent accidental spills from coming into contact with the soil surface. All concrete spills must be cleaned up and the waste concrete disposed of at a landfill site; and
- 8.2.6.5. Generators and fuel supply needed during construction must be placed on trays, which contain a suitably absorbent material to soak up any leaks or spills. Once construction is complete all contaminated absorbent material must be removed from site and disposed of at a suitable registered waste disposal site.
- 8.2.7 An independent Environmental Control Officer (ECO) to be appointed for the duration of the construction phase of the project to ensure that the conditions contained in the EMP and this Record of Decision are complied with.
- 8.2.8 No blanket clearing of vegetation to take place on the site. Vegetation only to be cleared to facilitate construction/installation of service infrastructure and the building of individual houses. All vegetation on areas that are not developed immediately, to remain intact until such areas are developed.
- 8.2.9 All areas earmarked for development (inclusive of the installation of service infrastructure and the construction of dwelling units) to be clearly demarcated and all construction activities to be restricted to such demarcated areas.
- 8.2.10 Further to the requirements of Conditions 8.2.8 & 8.2.9 vegetation clearing to occur in a phased manner to reduce the amount of soil exposed to erosion at any given time.
- 8.2.11 All areas earmarked as Private Open Space on the site layout plan (Plan no. 04042A13 by Johan Meiring & Associates, dated March 2006) must be clearly demarcated using chevron tape and markers prior to construction. No disturbance of these areas may occur at any time to facilitate the installation of service infrastructure and/or the construction of any other components of the development.
- 8.2.12 Prior to project implementation of each phase of the development the following to be carried out:
  - 8.2.12.1. A once-over survey by the Herpetological Society to locate any tortoises that may occur on site and such tortoises to be removed and relocated to a site to be determined in conjunction with the Environmental Services Business Unit of the NMMM; and
  - 8.2.12.2. A once over botanical survey by a botanical specialist to establish whether any species which are of special concern or protected in terms of the Nature and Environmental Conservation Ordinance, Ordinance 19 of 1974, or protected in terms of the National Forests Act, Act 84 of 1998 occur on the areas of the site earmarked for development.

Page 5 of 8

CHIEF DIRECTORATE: ENVIRONMENT AFFAIRS

- 8.2.13 Specimens identified in terms of Condition 8.2.12.2 as well as any other indigenous plant specimens which can be relocated are to be rescued in consultation with the above botanical specialist before vegetation clearing takes place. Such specimens are to be appropriately transplanted and included in rehabilitation initiatives, where applicable and practicable.
- 8.2.14 A permit to be obtained from DEAE&T for the removal and/or translocation of any species of special concern or species protected in terms of the Nature & Environmental Conservation Ordinance, Ordinance 19 of 1974 prior to vegetation clearing commencing on site.
- 8.2.15 A permit to be obtained from the Department of Water Affairs and Forestry for the removal of any trees protected in terms of the National Forest Act, Act 84 of 1998 prior to vegetation cleaning commencing on site.
- 8.2.16 Mature indigenous trees that occur on site (outside of the allocated Private Open Space areas) must be marked out prior to construction and such trees to be retained in situ or transplanted to other areas within the development.
- 8.2.17 Installation of service infrastructure to conform to the General Layout drawn by Demeyer and Associates cc referenced as SD1295/1002 dated August 2004; provided that the provisions of Condition 8.2.11 are adhered to.
- 8.2.18 The removal of topsoil is to be limited to the footprint of the structures and services within the development area. All topsoil removed is to be stockpiled for use in re-vegetation or landscaping projects on site.
- 8.2.19 Where trenches are dug to accommodate service infrastructure, care must be taken to refill the trenches and rehabilitate the disturbed areas immediately after the completion of installation.
- 8.2.20 A water-borne sewage system is to be utilised for the proposed development. Such system is to be linked to the existing municipal water-borne sewage system.
- 8.2.21 An adequate storm water drainage system must be installed on the development site. Storm-water may not be directed, channelled or discharged in such a manner that it could cause flooding or nuisance to adjacent land owners located down-gradient of the proposed development.
- 8.2.22 All construction activities must be limited to normal working hours being from 7:00 to 17:00 on weekdays. No construction is to take place on weekends and public holidays.
- 8.2.23 Subsequent to the completion of each phase of the proposed development disturbed ground must be re-vegetated using the plants removed prior to construction.
- 8.2.24 Further to the provisions of Condition 8.2.23 all common areas on site, including areas within the development footprint, must make use of indigenous vegetation for landscaping purposes. No invasive alien vegetation species are to be allowed on site.
- 8.2.25 A follow-up programme must be instituted whereby exotic plant material which colonises disturbed ground is systematically removed and destroyed prior to it attaining the seed formation stage.
- 8.2.26 Home Owners Associations/Bodies Corporate to be established for each individual component of the proposed development to manage all aspects thereof. Such bodies to draw up Codes of Conduct to be approved by DEAE&T stipulating what is allowed and prohibited on site.

Page 6 of 8

ECm1/M/107-04

CHIEF DIRECTORATE: ENVIRONMENT AFFAIRS

- 8.2.27 Such Code of Conduct to contain amongst others:
  - 8.2.27.1. Relevant conditions of the EMP;
  - 8.2.27.2. Measures to ensure the continued preservation of the Private Open Spaces as patches of undisturbed indigenous thicket:
  - 8.2.27.3. An alien vegetation control programme for the removal of alien vegetation in a controlled and phased manner, including rehabilitation of areas that have been degraded through such invasion;
  - 8.2.27.4. Natural vegetation management on undeveloped areas inclusive of a fire management plan; and
  - 8.2.27.5. Environmental management rules for the operational phase of the project.
- 8.2.28 Prospective buyers are to be informed of the fact that the Private Open Spaces within the development have been created to perform an important conservation function and that the indigenous vegetation occurring thereon is therefore protected.
- 8.2.29 A management plan to be compiled to the satisfaction of DEAE&T and implemented by the various Homeowners Associations/Bodies Corporate for the management of the Private Open Spaces contained within the development.

#### 9. Key Factors That Led to Decision

- A number of alternative land-uses for the site have been considered. The preferred use of the land for residential purposes is acceptable given the close proximity of existing residential developments and service infrastructure in the area.
- In general, the environment at the proposed development site has been transformed and is no longer in a pristine state. There are however, some patches of intact indigenous vegetation that are worth conserving. The development layout has been modified to incorporate these areas as Private Open Space.
- Provided the above conditions are adhered to and the development is carried out with due environmental care as provided for in such conditions, its impact on the environment should be acceptable.

CHIEF DIRECTORATE: ENVIRONMENT AFFAIRS

#### . Appeal

rritten appeal against the decision may be lodged, in terms of Section 35(3) of the Vironment Conservation Act, Act 73 of 1989, with the MEC for Economic Affairs, vironment and Tourism within 30 days from date of issue. The address to which the physical submitted is:

ention: The Chief Director: Environmental Affairs
partment of Economic Affairs, Environment and Tourism
wate Bag X0054

isho )5

ly appeals on environmental grounds can be considered. All appeals should be companied by relevant supporting documentation.

tics STRUWIG

SISTANT DIRECTOR (EIM)

25 April 2006

DATE

M. ELS

PUTY DIRECTOR: WESTERN REGION

DATE



P/Bag X5001, Greenacres South Africa, 6057 Phone: +27 (41) 5085800

Fax: +27 (41) 5851958

E-mail: Andries.Struwig@deaet.ecape.gov.za

Ref: ECm1/M/107-04 Eng: A. Struwig

Walmer Heights Development Partnership P.O. Box 5003 Walmer 6065

Attention: Mr. C. Lovemore

AUTHORISATION IN TERMS OF SECTION 22 OF THE ENVIRONMENT CONSERVATION ACT, ACT 73 OF 1989, TO UNDERTAKE LISTED ACTIVITIES AS SCHEDULED UNDER SECTION 21 OF THE ACT TO ALLOW FOR THE ESTABLISHMENT OF A RESIDENTIAL ESTATE IN WALMER **HEIGHTS** 

Refer to the letters from Metroplan dated 8 March 2007 and 19 September 2007 respectively requesting certain amendments to the Record of Decision (reference ECm1/M/107-04) issued on 25 April 2006.

#### 1. AMENDMENT OF RECORD OF DECISION

You are hereby informed that the following sections of the Record of Decision issued on 25 April 2006 have been amended as contained in Amendment Notice #1 attached as Annexure One to this letter:

Section 1: Description of Activity

Section 7: Duration of Authorisation

Section 8: Conditions of Authorisation:

- Amendment of the following conditions:
  - Condition 8.2.2.

#### 2. NOTIFICATION OF INTERESTED AND AFFECTED PARTIES AND THE PUBLIC

All Interested and Affected Parties that registered during the Environmental Assessment process to be informed that an Amendment Notice to the Record of Decision has been issued.











This letter and attached Amendment Notice #1 must be attached to the Record of Decision issued on 25 April 2006 and must be read in conjunction therewith.

ALBERT MFENYANA

CHIEF DIRECTOR: ENVIRONMENTAL AFFAIRS

DATE: 02/11/07



#### **PROVINCE OF THE**

#### EASTERN CAPE

Private Bag X5001, Greenacres, Port Elizabeth

South Africa, 6057 Phone: 041 5085854

Fax: 041 5851958

E-mail: a

andries.struwig@deaet.ecape.gov.za

## DEPARTMENT OF ECONOMIC DEVELOPMENT AND ENVIRONMENTAL AFFAIRS

### **ANNEXURE 1**

# AMENDMENT NOTICE #1 TO RECORD OF DECISION ECm1/M/107-04

#### 1. Description of Activity

The project entails a change in land use of Erven 1959 & 1960 and the Remainder of Erven 4194, 1961 & 1947, Walmer, within the Nelson Mandela Bay Municipal area from Agriculture to Special Purposes and the subsequent development of six residential estates thereon.

The following land uses will be provided for within the Special Purposes Zone.

- Four Residential II zones for the establishment of units at the following densities:
  - o Zone A: 16 units/ha;
  - o Zone B: 16 units/ha
  - o Zone C: 16 units/ha; and
  - o Zone D: 30 units/ha.
- Transportation Zone for the construction of access and internal roads to service the development; and
- Private Open Space for the establishment of 13 Private Open Space areas to, amongst others, protect sensitive vegetation patches.

Services to the proposed development will be provided by the following means:

- Water will be provided by means of the installation of a 300mm diameter bulk water supply line that will be connected to the existing water reticulation along Victoria Drive.
- Internal sewerage reticulation will be linked to the existing sewer main along Victoria Drive by means of a new 160mm diameter sewer main and a number of sewer pump stations.
- Access will be provided by the extension of Beethoven Drive in Walmer Heights on the north western side of the proposed development and construction of a section of the planned Driftsands Arterial MR 423 that will link up with Victoria Drive towards the south east of the proposed development.
- Electricity will be provided by the municipality from existing infrastructure in Victoria Drive.
- A piped storm-water system that will discharge into a proposed open storm water channel will be installed that in turn will discharge into an existing municipal open storm-water channel.

A change of land use from Agriculture to any other land use, as well as the provision of bulk water supply; installation of sewage treatment works and related infrastructure and the upgrading/construction of roads are listed activities in terms of items 2c, 1i, 1n and 1d respectively of Schedule 1 to Government Notice R1182 of 5 September 1997 for which

#### DEPARTMENT OF ECONOMIC DEVELOPMENT & ENVIRONMENTAL AFFAIRS

CHIEF DIRECTORATE: ENVIRONMENTAL AFFAIRS

authorisation needs to be issued in terms of Section 22 of the Environment Conservation Act, Act 73 of 1989.

#### 7. Duration of Authorisation

- 7.1. Installation of service infrastructure is to commence within 12 months of the date of issue of this Amendment Notice and to be completed within 12 months of the date of commencement.
- 7.2. The construction of housing units is to commence within 6 months of the completion of installation of services and is to be completed within 36 months of the date of commencement.
- 7.3. Conditions stipulated below are valid in perpetuity.

#### 8. Conditions of Authorisation

Please note that the Department of Economic Development & Environmental Affairs may review, delete or amend any of the following conditions in the event of new information coming to light.

#### Condition 8.2.2

The Special Purposes Zone referred to in Condition 8.2.1 to provide for the different uses as described in Section 1 of this Record of Decision. In this regard a final site layout plan to be submitted to DEDEA for endorsement prior to any construction commencing on the site.

A. STRUWIG

ASSISTANT DIRECTOR: EIM DATE: 1 November 2007

A. MFENYANA

CHIEF DIRECTOR: ENVIRONMENTAL AFFAIRS

DATE: 02/11/07

### APPLICATION FOR CHANGE IN USE OF LAND

## ANNEXURE A

(PLACE A CROSS IN APPROPRIATE BLOCKS)

1.	Land Use Planning Ordinance, 19	REZONING TO SUBDIVISIONAL AREA in terms of Section 17 of the Land Use Planning Ordinance, 1985 (Ordinance 15 of 1985), hereinafter referred to as the Ordinance, as required in Section 22(1)(a) of the Ordinance.			
2.		REZONING in terms of Section 17 of the Ordinance WHICH DOES NOT COMPRISE A REZONING TO SUBDIVISIONAL AREA			
3.		USE OF LAND FOR INDUSTRIAL 2 of the Physical Planning Act, 1967 (Act			
4.	PERMIT in terms of Regulation 2 of the COASTAL REGULATIONS promulgated in terms of the Environment Conservation Act, 1892 (Act 100 of 1982), (Government Notice R.2587 dated 12 December 1986) WHEN AN APPLICATION IN TERMS OF ORDINANCE 15 OF 1985 IS ALSO REQUIRED.				
THE P.O.I	BE ADDRESSED TO: DIRECTOR: ADMINISTRATION BOX 116 I ELIZABETH				
ERF	NUMBER AND ALLOTMENT AREA:	REMAINDER ERF 4194 ERF 1959, ERF 1960, REMAINDER ERF 1961 AND REMAINDER ERF 1947 WALMER			
APPL	ICANT:	JOHAN MEIRING			
POST	AL ADDRESS:	P.O.BOX 28369 SUNRIDGE PARK PORT ELIZABETH 6008			
REGISTERED OWNER (S):		WALMER HEIGHTS DEVELOPMENT PARTNERSHIP			
POSTA	AL ADDRESS:	C/O JOHAN MEIRING P.O.BOX 28369 SUNRIDGE PARK			

#### . PERSONAL PARTICULARS OF APPLICANT

1.1 Name of person/company to whom/which correspondence should be addressed:

Address: JOHAN MEIRING

P.O.BOX 28369 SUNRIDGE PARK

Postal Code: 6008

Ref. No: 32-035(JM42/04)

Tel. No: 3605159

Dialing Code: 041

1.2 Is the applicant the only registered owner of the property concerned?

YES TO

- If not, attach power of attorney from the registered owner(s) to the application. This is also applicable if the person who is applying is still in the process of obtaining the land unit and if the land
- 1.3 Name(s) of registered owner(s): WALMER HEIGHSTS DEVELOPMENT PARTNERSHIP

#### 2. **DETAILS OF LAND UNIT**

2.1 Registered description of the property as shown on the title deed:

REMAINDER ERF 4194 Surface Area: ±8,0000 HECTARES ERF 1959 Surface Area: 10,7391 HECTARES

ERF 1960 Surface Area: 10,7391 HECTARES
REMAINDER ERF 1961 Surface Area: 10,0081 HECTARES
REMAINDER ERF 1947 Surface Area: 3,9749 HECTARES

WALMER

Number and date of title deed:

2.2 What is the present zoning of the land unit?

#### UNDETERMINED

- 2.3 Proposed zoning: SPECIAL PURPOSES
- 2.4 Are any departures applicable to the land unit in terms of Section 15 of the Ordinance?



If so, give full explanation

WHEREAS

the said

### ARLINGTON SANDPITS CC No CK 86/00841/23

is the registered owner of:-

1. ERF 4193 WALMER, in the Administrative District of PORT ELIZABETH

HELD BY Deed of Transfer No T. 73/98/23.

2. REMAINDER OF ERF 1958 WALMER, in the Administrative District of PORT ELIZABETH

HELD BY Deed of Transfer No T.7182/1983

WHICH properties have now been consolidated into the land hereinafter described.

NOW THEREFORE in pursuance of the provisions of the said Act, I, the Registrar of Deeds at Cape Town, do hereby certify that the said

### ARLINGTON SANDPITS CC No CK 86/00841/23

or its Assigns

is the registered owner of -

ERF 4194 WALMER, in the Administrative District of PORT ELIZABETH

EXTENT: 10,8398 (Ten Comma Eight Three Nine Eight) hectares

AS WILL APPEAR from Diagram No S G No. 4185-91 annexed.

- I. AS REGARDS that portion of land represented by the figure HkG on Diagram no 4185-91
  - SUBJECT to the conditions referred to in Deed of Transfer No T.16436/1955.
  - 2. **ENTITLED** to the following conditions contained in Deed of Transfer No T.15436/1955, namely:

"Entitled to the benefit of a road servitude 62,97 metres wide over certain piece of freehold land, situate in the Division of Port Elizabeth, being the remaining extent of ERF 6F part of the farm "Welbedacht" measuring as per such remainder Twenty-four comma six eight three (24,6873) Hectares, held by James Coplen Langford Vigne as to one-half share by Deed of Transfer in his favour, No 12189 dated 30th August 1944, and by Petrus Johannes Anema as to the remaining one-half share by Certificate of Registered Title in his favour, No 11431 dated 29th May 1948, which road is indicated on the Diagram No 960/53 annaxed to the said Deed of Transfer No 15436 dated 20th september, 1955 by the brown line marked x-y as the centre line of the said road."

- 3. SUBJECT to the conditions referred to in Deed of Transfer No T.23310/1965.
- 4. SUBJECT to the conditions referred to in Deed of Transfer No T.23311/1965.
- 5. SUBJECT to the following conditions contained in Deed c Transfer No T.23311/1965 imposed by the Divisional Counc of Port Elizabeth as Controlling Authority under th provisions of Section 11(6) of Act No 21 of 1940 against E 2678 of which the within property forms part, namely:

- (a) The land may not be subdivided without the written approval of the Controlling Authority as defined in Act 21 of 1940.
- (b) Not more than one dwelling house together with such outbuildings as are ordinarily required to be used in connection therewith shall be erected on the land except with the written approval of the Controlling Authority as defined in Act 21 of 1940.
- (c) The Land shall be used for residential and Agricultural purposes only and no store or place of business or industry whatsoever may be opened or conducted on the land without the written approval of the Controlling Authority as defined in Act 21 of 1940.
- (d) No building or any structure whatsoever shall be erected within a distance of 94,46 metres from the centre line of the Glendore Divisional Road without the written approval of the Controlling Authority as defined in Act 21 of 1940.
- 6. SUBJECT to the following conditions contained in Deed of Transfer No T.5293/1960 imposed by the Administrator of the Province of the Cape of Good Hope against Erf 560 of which the within property forms portion, namely:
  - Not more than one dwelling house, together with such outbuildings as are ordinarily requires to be used in connection therewith, shall be erected on the land except with the approval of the Local Authority.
  - 2. The land shall be used for residential and Agricultural purposes only and no new store or place of business or industry may be opened or conducted on the land without the written approval of the Local Authority.

- No building or any structure whatsoever shall be erected within a distance of 23,61 metres of any boundary line of the property without the written approval of the Local Authority.
- 7. SUBJECT to the servitude endorsement dated 27th June 1983 on Certificate of Consolidated Title No T.5062/1972, reading as follows:-

#### "Remainder

By Deed of Transfer T.23250/83 dated this day in respect of Erf 3988 meas 1,4982 Ha the Remainder of the within property meas 54,8582 Ha held hereunder is subject to a servitude right of way eight (8) metres wide as will appear from Servitude Diag No 5960/82 annexed to the abovementioned Deed of Transfer whereon the line A B represents the southern boundary of servitude right of way over the remainder in favour of the abovementioned property.

As will more fully appear from said Deed of Transfer."

8. SUBJECT to the endorsement dated 27th June 1983 on Certificate of Consolidated Title No T.5062/1972, reading as follows:

#### HEMAINDER

By Deed of Transfer No T.23250/1983 the following conditions are imposed by the Administrator of the Province of the Cape of Good Hope in terms of Section 9 of Ordinance No 33 of 1934 against the Remainder of Erf 3635 Walmer when approving the subdivision of the said Erf, namely:

(a) The owner of this erf shall, without compensation, be obliged to allow gas mains, electricity-, telephoneand television cables and/or wires and main/or other waterpipes and the sewage and drainage, including stormwater of any other erf or erven to be conveyed across this erf, and surface installations such as mini-substation, meter klosks and service pillars to be installed thereon if deemed necessary by the local authority and in such manner and position as may from time to time be reasonably required. This shall include the right of access to the erf at any reasonable time for the purpose of constructing, altering, removing or inspecting any works connected with the above.

- (b) The owner of this erf shall be obliged, without compensation, to receive such material or permit such excavation on the erf, as may be required to allow use of the full width of the street and provide safe and proper slope to its bank owing to difference between the levels of the street as finally constructed and the erf, unless he elects to build retaining walls to the satisfaction of and within a period to be determined by the Local Authority."
- B. SUBJECT to the conditions referred to in Deed of Transfer No T.59/1929.
- II. AS REGARDS that portion of land represented by the figure ABCDEFkJ on Diagram no 4185-91

SUBJEC to the conditions referred to in Deeds of Transfer Nos T.7634/1915

#### AND THAT by virtue of these presents the said

### ARLINGTON SANDPITS CC No CK 86/00841/23

or its Assigns now are, and henceforth shall be entitled thereto conformably to local custom, the State, however, reserving its rights.

in Witness whereof, I, the said Registrar, have subscribed to these presents, and have caused the Seal of Office to be affixed thereto.

THUS DONE and EXECUTED at the Office of the Registrar of Deeds at Cape Town on this / > day of Line Le in the Year One Thousand Nine Hundred and Ninety-Three (1993)

REGISTRAN OF DEEDS

Pagdens Stultings 18 Castle Hill Central PORT ELIZABETH 6001



Prepared by n

CONVEYAND DE KOCK V

T000060896/

### DEED OF TRANSFER

BE IT HEREBY MADE KNOWN THAT

PETRUS JOHANNES CILLIE

appeared before me, REGISTRAR OF DEEDS, at CAPE TOWN, the said ar being duly authorised thereto by a Power of Attorney which said Power of Attorney at Power of Attorney which said Power of A

JOHN CORDINGLEY WHITE Identity Number 230220 5024 08 4 Married out of community of property



#### Page 2

And the appearer declared that his said principal had, on 7 June 2004, truly an tegally sold by Private Treaty, and that he, the said Appearer, in his capacil aforesaid, did, by virtue of these presents, cede and transfer to and on behalf of:

### PRIVATE ASSET MANAGEMENT (PROPRIETARY) LIMITED No. 2002/004257/07

or its Successors in Title or assigns, in full and free property

ERF 1960 WALMER in the Nelson Mandela Metropolitan Municipality, Division of Port Elizabeth, Province of the Eastern Cape;

IN EXTENT 10,7391 (TEN COMMA SEVEN THREE NINE ONE) HECTARES

FIRST TRANSFERRED by Deed of Partition Transfer No. T 24002/1947 with Diagram No. 7193/46 relating thereto and held by Deed of Transfer No. T21074/1967.

SUBJECT to such conditions as are referred to in Deed of Transfer No T7634/1915.

WHEREFORE the said Appearer, renouncing all right and title which the said

JOHN CORDINGLEY WHITE, Married as aforesald

heretofore had to the premises, did in consequence also acknowledge him to be entirely dispossessed of, and disentitled to the same, and that by virtue of these presents, the said

PRIVATE ASSET MANAGEMENT (PROPRIETARY) LIMITED No. 2002/004257/07

or its Successors in Title or assigns, now is and henceforth shall be entitled therete conformably to local custom, the State, however reserving its rights, and final acknowledging the purchase price to be the sum of R925 161,00 (NINE HUNDRE) AND TWENTY FIVE THOUSAND ONE HUNDRED AND SIXTY ONE RAND).

### Page 3

IN WITNESS WHEREOF, I the said Registrar, together with the Appearer, have subscribed to these presents, and have caused the Seal of Office to be affixed thereto.

THUS DONE and EXECUTED at the Office of the Registrar of Deeds at Cape Town on - 8 AUG 2006

in my presence

REGISTRAR OF DEEDS

RUSHMERE NOACH ATTORNEYS
21 Chapel Street
Central
Port Elizabeth

Prepared by me

Const

CONVEYANCEF Bertrand A R I

FEE 200,00

6001

DATA/CARTURE 17 JAN 2006 MURIE L

------

BE IT HEREBY MADE KNOWN THAT

appeared before me; REGISTRAR OF DEEDS, at CAPE TOWN, the said appearer being duly authorised thereto by a Power of Altorney was signed at Muldersdrift on 31 January 2005 granted to him by

1. GAIL QUINTIN PECK Identity Number 460706 0050 08 3 Unmarried

as to a 1/12 share

and duly authorised thereto by a Power of Attorney signed at Muldersdrift on 31 January 2005 granted to him by

2. BRIAN WILLIAM BULLEN
Identity Number 500619 5067 80 6
Married out of community of property as to a 1/12 share

and duly authorised thereto by a Power of Attorney signed at Brits on 31 January 2005 granted to him by

3. ROGER HARTLEY BULLEN Identity Number 550107 5131 08 8 Unmarried

as to a 1/12 share

And duly assisted thereto by a Power of Attorney signed at PORT ELIZABETH on 27 January 2005 granted to him by

RUBY ALICE SHAW (to:merly Salters, formerly White, formerly Rider)
Identity Number 100804 0001 002
Unmarried as to a 1/2 share

And duly authorised thereto by a Power of Attorney signed at Addo on 31 January 2005 granted to him by

5. THE TRUSTEES of the Trust created in the Estate of the late BERTRAM JAMES JOB . No MT 1169\1981

As to a 1/4 share

And the appearer declared that his said principals had, on 3 September 2004, truly and legally sold by Private Treaty, and that he, the said Appearer, in his capacity aforesaid, did, by virtue of these presents, cede and transfer to and on behalf of:

1. CAPE ROADS AND EXCAVATIONS (PROPRIETARY) LIMITED Registration Number : 1961/001276/07

And

2. PRIVATE ASSET MANAGEMENT (PROPRIETARY) LIMITED Registration Number: 2002/004257/07

Trading as THE WALMER HEIGHTS DEVELOPMENT PARTNERSHIP,

Or their Assigns, in full and free property

REMAINDER ERF 1947 WALMER IN THE NELSON MANDELA METROPOLITAN MUNICIPALITY DIVISION OF PORT ELIZABETH PROVINCE OF THE EASTERN CAPE;

IN EXTENT 3,9749 (THREE COMMA NINE SEVEN FOUR NINE ) HECTARES

FIRST TRANSFERRED by Deed of Transfer No. T 14001/1951 with Diagram SG No. 6328/1949 relating thereto and held by Deeds of Transfer Nos. T15248/1992, T18428/1968, T4292/1963 and T26408/1969.

A. SUBJECT to the conditions referred to in Deed of Transfer
 No. T14001/1951

1

WHEREFORE the said Appearer, renouncing all right and titte which the said

- 1. GAIL QUINTIN PECK, Unmarried
- 2. BRIAN WILLIAM BULLEN, Married as aforesaid
- 3. ROGER HARTLEY BULLEN, Unmarried
- 4. RUBY ALICE SHAW Unmarried
- 5. THE TRUSTEES OF THE TRUST created in the Estate of the Late BERTRAM JAMES JOB Trust, No. 1169/1981

heretofore had to the premises, did in consequence also acknowledge them to be entirely dispossessed of, and disentitled to the same, and that by these presents, the said

### THE WALMER HEIGHTS DEVELOPMENT PARTNERSHIP

Or their Assigns, now are and henceforth shall be entitled thereto, conformably to local custom, the State, however reserving its rights, and finally acknowledging the purchase price to be the sum of R100 000,00 (ONE HUNDRED THOUSAND RAND).

IN WITNESS WHEREOF, I the said Registrar, together with the Appearer, have subscribed to these presents, and have caused the Seal of Office to be affixed thereto.

THUS DONE and EXECUTED at the Office of the Registrar of Deeds at Captown on 8 Dec 450

Cherlet 9.9.

In my presence

REGISTRAR OF DEEDS

RUSHMERE NOACH ATTORNEYS 21 Chapel Street Central Port Elizabeth 6001 Prepared by n

CONVEYANCE Parker [

FEE

B. 400.00

DEED OF TRANSFER

BE IT HEREBY MADE KNOWN THAT

MARK TREVOR SCHÄFER

appeared before me, REGISTRAR OF DEEDS, at CAPE TOWN, the said appearer being duly authorised thereto by a Power of Attorney which said Power of Attorney was signed at PORT ELIZABETH on 7 September 2004 granted to him by

The Trustees for the time being of HOLDEN PARKER TRUST No. 2148/1997

CLIVICA DE CLIVA

CLIVICA

CLIVICA

CHARTERIA

CHARTERI

000112142/2004

And the appearer declared that his said principal had, on 6 August 2004, truly and legally sold by Private Treaty, and that he, the said Appearer, in his capacity aforesaid, did, by these presents, cede and transfer to and on behalf of:

1. CAPE ROADS AND EXCAVATIONS (PROPRIETARY) LIMITED Registration Number 1961/001276/07

and

2. PRIVATE ASSET MANAGEMENT (PROPRIETARY) LIMITED Registration Number 2002/004257/07

Trading in partnership as THE WALMER HEIGHTS DEVELOPMENT PARTNERSHIP

its Successors in Title or Assigns, in full and free property

REMAINDER ERF 1961 WALMER
IN THE NELSON MANDELA METROPOLITAN MUNICIPALITY
DIVISION OF PORT ELIZABETH
PROVINCE OF THE EASTERN CAPE;

IN EXTENT 10,0081 (TEN COMMA ZERO ZERO EIGHT ONE) HECTARES

FIRST TRANSFERRED by Deed of Transfer No. T234 on 22 July 1856 with substituted Diagram No. 7194/1946 annexed thereto and held by Deed of Transfer No. 713771/1998.

A. SUBJECT to such conditions as are referred to in Deed of Transfer No. T7634/1915.

WHEREFORE the said Appearer, renouncing all right and title which the said

# THE TRUSTEES FOR THE TIME BEING OF HOLDEN PARKER TRUST NO. 2148/1997

heretofore had to the premises, did in consequence also acknowledge her to be entirely dispossessed of, and disentitled to the same, and that by these presents, the said

- 1. CAPE ROADS AND EXCAVATIONS (PROPRIETARY) LIMITED REGISTRATION NUMBER 1961/001276/07 And
- 2. PRIVATE ASSET MANAGEMENT (PROPRIETARY) LIMITED REGISTRATION NUMBER 2002/004257/07

TRADING IN PARTNERSHIP AS THE WALMER HEIGHTS DEVELOPMENT PARTNERSHIP

their Heirs, Executors, Administrators or Assigns, now are and henceforth shall be entitled thereto, conformably to local custom, the State, however reserving its rights, and finally acknowledging the purchase price to be the sum of R880 000,00 (EIGHT HUNDRED AND EIGHTY HOUSAND RAND).

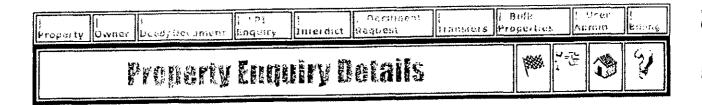
IN WITNESS WHEREOF, I the said Registrar, together with the Appearer, have subscribed to these presents, and have caused the Seal of Office to be affixed thereto.

THUS DONE and EXECUTED at the Office of the Registrar of Deeds at Cape Town on 15 Neverth 200

Willie

in my presence

REGISTRAR OF DEEDS





Property enquiry results for "WALMER" in the Deeds Registry at "CAPE TOWN"

Property detail:

Property detail:	
Deeds registry	CAPE TOWN
Property type	ERF
Township	WALMER
Erf number	1959
Portion	0
Province	EASTERN CAPE
Registration division/Administrative district	PORT ELIZABETH RD
Local authority	PORT ELIZABETH MUN
Previous description	-
Diagram deed number	T24001/1947
Extent	10.7391 H
LPI Code	C05900380000195900000

Title Deeds detail:

Document	Registration date	Purchase date	Amount	reference	Document copy?
T36263/1969	19691229	-	-	-	Not available

Owners detail:

	Full name	ldentity Number	Share	Person Enquiry?
T36263/1969	CAPE ROADS & EXCAVATIONS PTY LTD	196100127607	-	<u>Yes</u>

#### **Endorsements / Encumbrances:**

No data found for this query!

History:

No data found for this query!

Back to top of page

Requested by A0009408 with user reference None on: Tuesday, 31 October 2006 08:36

DeedsWeb Version 4.0.0

Copyright © 2001-2004, Chief Registrar of Deeds.

#### 3.4.4 Additional provisions

- (a) In addition to the private outdoor space or the combined open space, as the case may be, a service yard of an adequate area and screened by a wall from the view of anyone else than the occupant(s) of the dwelling unit concerned, shall be provided to the satisfaction of the council.
- (b) Despite the zero street building line, a street building line of 2m may be required to ensure safe traffic circulation or for other reasons such as development in the area, and a driveway shall have an adequate area to allow comfortably for the parking of a large motor car thereon.
- (c) Despite the zero side building line, adequate side building lines may be required for fire-fighting purposes, and a 3m side building line shall apply where a residential zone II abuts on another zone.
- (d) Garages and carports shall be excluded in the calculation of floor space for the purpose of determining the area of the private outdoor space.
- (e) No group housing site may have an area greater than 2ha, and no group housing site shall abut on another group housing site.

#### 3.6 RESIDENTIAL ZONE IV

3.6.1 Colour notation: orange

Primary use: flats

Flats means a building containing three or more dwelling units for human habitation, together with such outbuildings as are ordinarily used therewith; provided that in these zones where flats are permissible, fewer than three dwelling units shall also be permissible, whether or not with the special consent of the council, in a building approved for other purposes than for flats.

Consent uses: dwelling-house, group house, town house, public housing, professional usage.

Dwelling-house means a detached building containing only one dwelling unit.

**Dwelling unit** means a self-contained interleading group of rooms with not more than one kitchen, used only for the living accommodation and housing of a single family, together with such outbuildings as are ordinarily used therewith.

Group house means a dwelling unit which forms part of a group housing scheme.

**Group housing** means a group of separate and/or linked dwelling units planned, designed and built as a harmonious architectural entity and arranged around or inside a communal opens space in a varied and ordered way, of which every dwelling unit has a ground floor; such dwelling units may be cadestrally subdivided.

Group housing site means one or more land units on which a group hosing scheme has been or is to be erected.

Town house means a dwelling unit which forms part of a town housing scheme.

**Town housing** mans a row or group of linked and/or attached dwelling units planned, designed and build as a harmonious architectural entity, of which every dwelling unit has a ground floor, such dwelling units may be cadastrally subdivided.

Town housing site means one or more land units on which a town housing scheme has been or is to be erected.

**Public housing** means dwelling units which are erected with funds voted by a State department or the Provisional Administration or a council.

**Professional usage** means such type of use as is normally and reasonably associated with professional people such as doctors, dentists, architects, engineers and town planners, where the rendering of a service, as against the carrying on of a business, is one of the distinguishing factors.

3.6.2 Land use restrictions

Floor factor: at most 1.0

Coverage: at most 40%

Setback: at least 6.5m

Height: at most four storeys

Street building line: at least 8m

Side building line: at least 4m or half the height of the building, whichever is the greater, subject to regulation 3.6.3(a)

Parking: at least 1.25 parking bays per flat; 25%, or more, if so required by the Council, of the required, number of parking bays shall be provided uncovered on the site and shall be clearly demarcated and properly indicated by means of a notice board to the satisfaction of the Council for the exclusive use of visitors.

- 3.6.3 Notwithstanding regulation 3.6.2 -
- (a) the council may approve the erection of an outbuilding which exceeds a side building line, subject to -
- (i) compliance with the street building line;
- (ii) such outbuilding not exceeding a height of one storey
- (iii) no doors or windows being permitted in any walt of such outbuilding which fronts onto the side boundary concerned, and
- (iv) the provision of an access way, other than through a building and at least 1m wide, from a street to every vacant portion of the land unit concerned, other than a courtyard, and
- (b) the following additional parking requirement shall be applicable with regard to professional usage in this zone: three parking bays per professional person, of which at least two parking bays per professional person shall be reserved for patients or clients. These parking bays shall be clearly indicated and tarred or paved to the satisfaction of the council.

#### 3.22 OPEN SPACE ZONE II

3,22,1 Colour notation: dark green outline

Primary use: private open space

**Private open space** means any land which has been set aside in this scheme for utilisation primarily as a private site for sports, play, rest or recreational facilities or as an ornamental garden or a pleasure garden and includes public land which is or will be leased on a long term basis and a cemetery, whether public or private.

Consent uses: none

3.22.3 No structure shall be erected or use practiced except such as is compatible with "private open space", as defined.

3.22.3 The provisions contained in a relevant guide plan that is in force in terms of section 6A of the Physical Planning Act, 1967 (Act 88 of 1967), shall mutatis mutandis apply as additional land use restrictions in this zone.

#### 3.25 TRANSPORT ZONE II

3.25.1 Colour notation: light brown

Primary use: public road

Public road means any road or street for public use or any land intended fur such purposes.

Consent uses: none

3.25.2 No structure shall be erected or used practiced except such as in compatible with "public road", as defined

#### 3.28 SPECIAL ZONE

3.28.1 Colour notation: blue-green

Primary use: special usage

**Special usage** means a use which is such, or in respect of which the land use restrictions are such, that it is not catered for in these regulations, and which is set out in detail, and in respect of which the land use parameters are set out in detail, by means of conditions of approval or by means or conditions applicable to the special zone, and includes a conservation usage.

Consent uses: conservation usage

**Conservation usage** means any use of a building or site or part thereof which, in the opinion of the council or, on appeal or objection, the Administrator, whose decision shall be final, is worthy of preservation.

3.28.2 If special factors justify the creation of a new zone on the zoning map for a site or sites without justifying the creation of a new zone in the scheme regulations, such site shall be zoned as a special zone on the zoning map. Every such portion of land which has been zoned as such and in respect of which the land use restrictions differ from those of other land which has been zoned as such shall be give a separate number on the zoning map. A special zone may consist of different portions of land, provided the land use restrictions are the same. Each special zone in respect of which the land use restrictions differ form those of other special zones shall be given a separate number (form 1 onwards), and each number with the accompanying land use restrictions shall be describe ed as a separate special zone in an annexure to these scheme regulations.

2.5 Are there any developments (buildings, ect.) on the land unit?



If so, what are the nature and condition of these improvements?

2.6 Are the present zonings being utilized?



If not, how is the land being utilized? VACANT

2.7 Which uses and/or buildings adjoin the land and what is the condition of such building?

GOLF COURSE NORTHERN PORTION

RESIDENTIAL DEVELOPMENT - NORTH WEST

ARLINGTON RACE COURSE - WESTERN

DRIFTSANDS - SOUTH EASTERN

#### 3. <u>DETAILS OF APPLICATION</u>

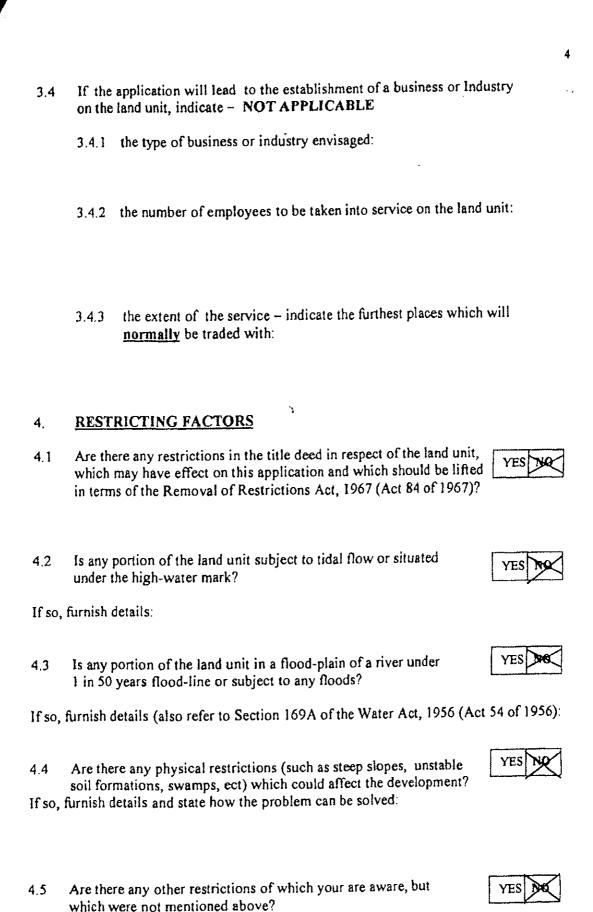
3.1 Describe the development in detail:
SPECIAL PURPOSES TO ALLOW A SECURE RESIDENTIAL
DEVELOPMENT COMPRISING VARIOUS NODES OF DIFFERENT
DENSITIES. THE DETAIL DESIGN AND LAYOUT OF
INTERNAL NODES WILL BE FINALIZED AT A FUTURE STAGE.

3.2 Does the proposal involve the entire land unit?



- If not, indicate the size of that portion of the land unit which is not involved and what it is being used for?
- 3.3 Will the proposed zoning give rise to more families or persons residing on the land unit than is presumably the case; if so how many more? YES

#### ± 650 DWELLINGS



4.5 Are there any other restrictions of which your are aware, but which were not mentioned above?



If so, furnish details:

- 5. POSSIBLE REFERRAL TO OTHER BODIES
- Does the application fall within the area described in a guide plan approved in terms of Section 6A of the Physical Planning Act, 1967 (Act 88 of 1967)?



NELSON MANDELA METROPOLITNAN TOWN PLANNING SCHEME

If so, is the application consistent with the guide plan proposals?

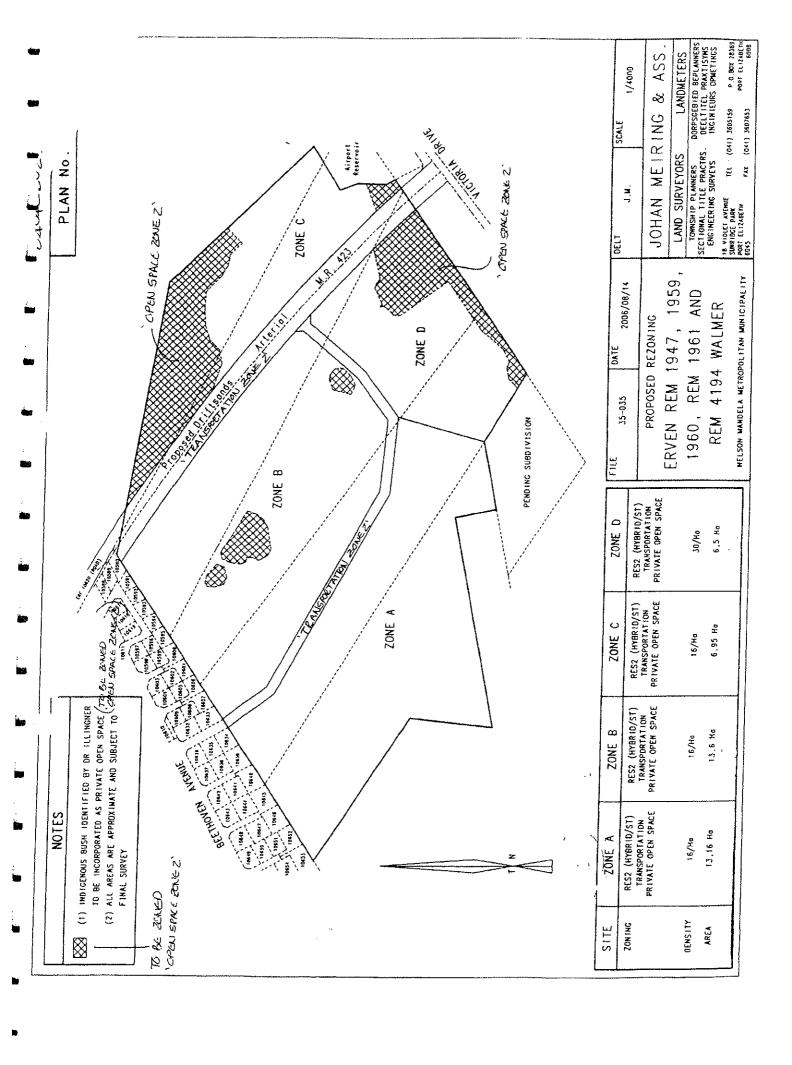
Supply reasons for answer: PROPOSED USE IN ACCORDANCE WITH TOWN PLANNING SCHEME.


5.2 Is the <u>Subdivision of Agricultural Land</u> Act, 1970 (Act 70 of 1970), applicable to the application?



5.3 Is the land unit situated within the boudaries of a nature area reserved in terms of Section 4 of the Physical Planning Act, 1967 (Act 88 of 1967), or a mountain catchment area reserved in terms of the Mountain Catchment Areas Act, 1970 (Act 63 of 1970), or a lake area reserved in terms of Lake Areas Development Act, 1975 (Act 39 of 1975), or a nature reserve reserved in terms of the nature reserve reserved in terms of the Nature and Environmental Conservation Ordinance, 1974 (Ordinance 19 of 1974), or a national park reserved in terms of the National Parks Act, 1976 (Act 57 of 1976)?







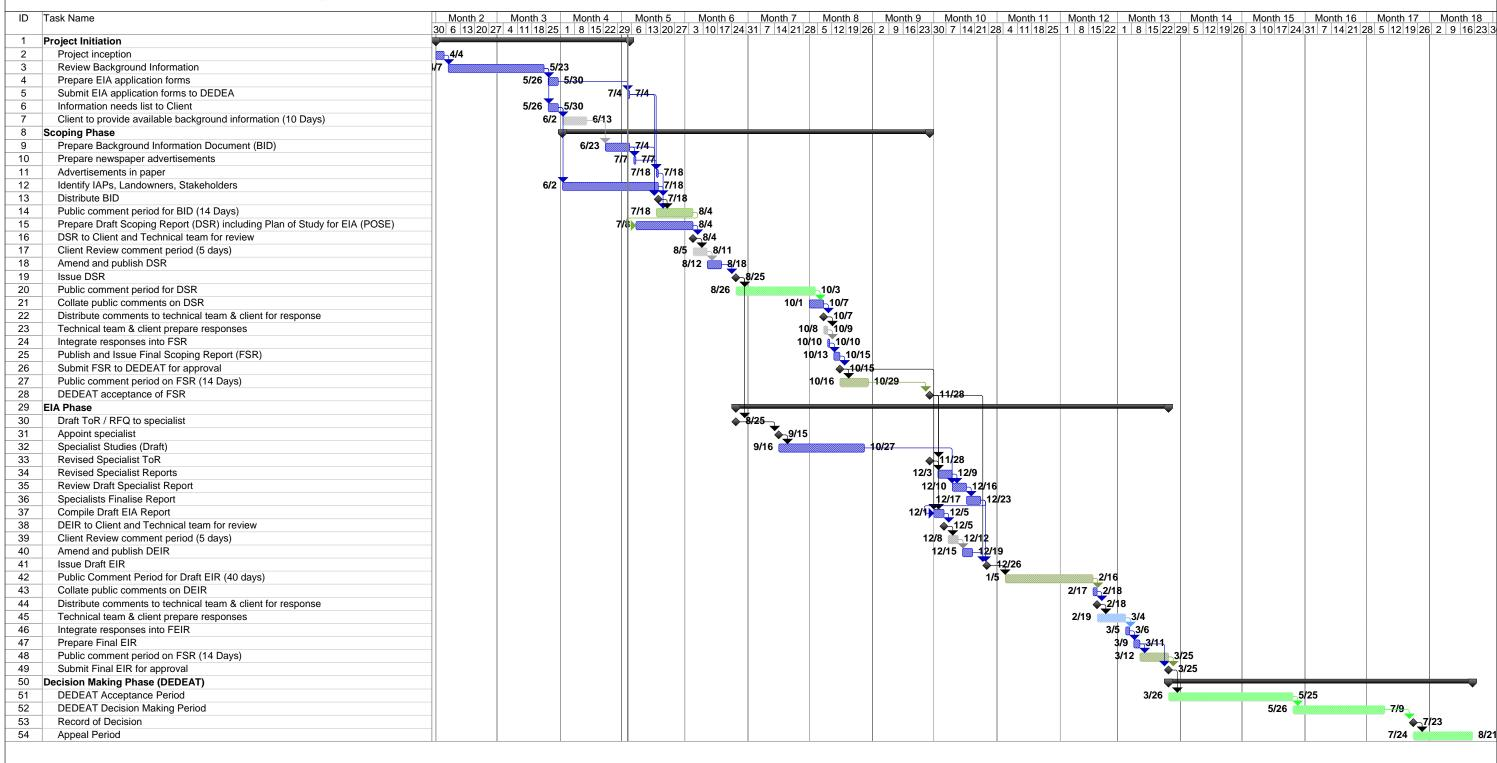
# APPENDIX 7 (IF APPLICABLE) MAP INDICATING TRIGGERING AREAS FOR GN R.546

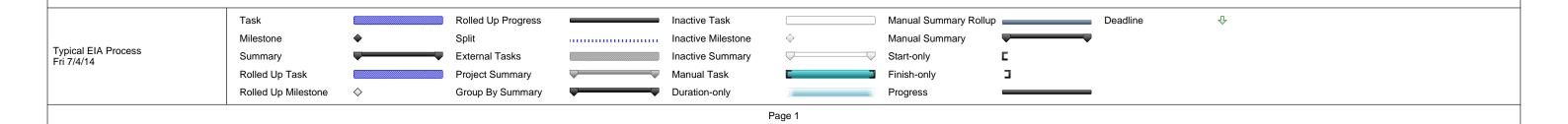
N/A – GN R.546 is not triggered

# APPENDIX 8 PROJECT SCHEDULE



### Walmer Gqebera erf 11305 EIA Schedule





# APPENDIX 9 (IF APPLICABLE) DETAILS OF EXEMPTION APPLICATION (PLEASE UTILISE DEDEAT'S EXEMPTION TEMPLATE)

N/A

# APPENDIX 10 (IF APPLICABLE) DETAILS OF REQUEST FOR DEVIATION FROM PUBLIC PARTICIPATION

N/A

# APPENDIX 11 (IF APPLICABLE) PROOF OF SUBMISSION OF ASSOCIATED APPLICATIONS

No associated applications have yet been submitted – if other applications (eg WULAs) are required, copies of these applications will be submitted with the DSR

#### **APPENDIX 12**

12.1 A3 SIZE LOCALITY MAP

12. 3 OTHER





**▽ srk** consulting

Walmer Housing EIA Locality

### APPENDIX 13 DECLARATION OF THE APPLICANT

I, Dr. W. Shaid; declare that I-

- am, or represent<sup>2</sup>, the applicant in this application;
- have appointed / will appoint (delete that which is not applicable) an environmental assessment practitioner to act as the independent environmental assessment practitioner for this application / will obtain exemption from the requirement to obtain an environmental assessment practitioner<sup>3</sup>;
- will provide the environmental assessment practitioner and the competent authority with access to all information at my disposal that is relevant to the application;
- will be responsible for the costs incurred in complying with the Regulations, including but not limited to –
  - costs incurred in connection with the appointment of the environmental assessment practitioner or any person contracted by the environmental assessment practitioner;
  - costs incurred in respect of the undertaking of any process required in terms of the Regulations;
  - costs in respect of any fee prescribed by the Minister or MEC in respect of the Regulations;
  - costs in respect of specialist reviews, if the competent authority decides to recover costs; and
  - the provision of security to ensure compliance with conditions attached to an environmental authorisation, should it be required by the competent authority;
- will ensure that the environmental assessment practitioner is competent to comply with the requirements of the Regulations and will take reasonable steps to verify that the EAP
  - o know the Act and the regulations, and how they apply to the proposed development
  - o know any applicable guidelines
  - o perform the work objectively, even if the findings do not favour the applicant
  - o disclose all information which is important to the application and the proposed development
  - have expertise in conducting environmental impact assessments
  - o complies with the Regulations
- will inform all registered interested and affected parties of any suspension of the application as well as of any decisions taken by the competent authority in this regard;
- am responsible for complying with the conditions of any environmental authorisation issued by the competent authority;
- hereby indemnify the Government of the Republic, the competent authority and all its officers, agents and employees, from any liability arising out of the content of any report, any procedure or any action which the applicant or environmental assessment practitioner is responsible for in terms of these Regulations:
- will not hold the competent authority responsible for any costs that may be incurred by the applicant in proceeding with an activity prior to obtaining an environmental authorisation or prior to an appeal being decided in terms of these Regulations;
- will perform all other obligations as expected from an applicant in terms of the Regulations;
- all the particulars furnished by me in this form are true and correct; and
- I realise that a false declaration is an offence in terms of regulation 71 and is punishable in terms of section 24F of the Act.

<sup>2</sup> If this is signed on behalf of the applicant, proof of such authority from the applicant must be attached.

<sup>3</sup> If exemption is obtained from appointing an EAP, the responsibilities of an EAP will automatically apply to the person conducting the environmental impact assessment in terms of the Regulations.

Signature	e4 of the applicant5/ Signature on behalf of the applicant:	
	NMBM	
Name of	company (if applicable):	
	04/07/14	
Date:		
A	Reflerior	
Signature	of the Commissioner of Oaths:	
and the second s	4/1/14.	
Date:		
Designat	ion	
Designat	IOII.	

BERMARD MATTHEW JUDE HUTTON
COMMISSIONER OF OATHS
P.O. 30% 7, PORT ELIZABETH 6000
MANAGER SUPPORT SERVICES
NELSON MANDELA METROPOLITAN MUNICIPALITY
EX-OFFIGIO FOR R.S.A.

<sup>&</sup>lt;sup>4</sup> Only original signatures will be accepted. No scanned, copied or faxed signatures will be accepted.
<sup>5</sup> If the applicant is a juristic person, a signature on behalf of the applicant is required as well as proof of such authority. An EAP may not sign on behalf of an applicant.

### APPENDIX 14 DECLARATION OF THE EAP

Nicola Rump	
l,	, declare that –

#### General declaration:

- I act as the independent environmental practitioner in this application
- I will perform the work relating to the application in an objective manner, even if this results in views and findings that are not favourable to the applicant
- I declare that there are no circumstances that may compromise my objectivity in performing such work:
- I have expertise in conducting environmental impact assessments, including knowledge of the Act, Regulations and any guidelines that have relevance to the proposed activity;
- I will comply with the Act, Regulations and all other applicable legislation;
- I will take into account, to the extent possible, the matters listed in regulation 8 of the Regulations when preparing the application and any report relating to the application;
- I have no, and will not engage in, conflicting interests in the undertaking of the activity;
- I undertake to disclose to the applicant and the competent authority all material information in my possession that reasonably has or may have the potential of influencing any decision to be taken with respect to the application by the competent authority; and the objectivity of any report, plan or document to be prepared by myself for submission to the competent authority;
- I will ensure that information containing all relevant facts in respect of the application is distributed
  or made available to interested and affected parties and the public and that participation by
  interested and affected parties is facilitated in such a manner that all interested and affected parties
  will be provided with a reasonable opportunity to participate and to provide comments on
  documents that are produced to support the application;
- I will ensure that the comments of all interested and affected parties are considered and recorded in reports that are submitted to the competent authority in respect of the application, provided that comments that are made by interested and affected parties in respect of a final report that will be submitted to the competent authority may be attached to the report without further amendment to the report:
- I will keep a register of all interested and affected parties that participated in a public participation process; and
- I will provide the competent authority with access to all information at my disposal regarding the application, whether such information is favourable to the applicant or not
- all the particulars furnished by me in this form are true and correct;
- will perform all other obligations as expected from an environmental assessment practitioner in terms of the Regulations; and
- I realise that a false declaration is an offence in terms of regulation 71 of the Regulations and is punishable in terms of section 24F of the Act.

### Disclosure of Vested Interest (delete whichever is not applicable)

<ul> <li>I do not have and will not have any vested interest (either business, financial, personal or other) in the proposed activity proceeding other than remuneration for work performed in terms of the Regulations;</li> </ul>
I have a vested interest in the proposed activity proceeding, such vested interest being:
R~P
Signature of the environmental assessment practitioner:
SRK Consulting
Name of company:
Date: 4-107   2014 197066 087 W.J. FRANCES Signature of the Commissioner of Oaths:
2014-07-04
Date:
CONSTABLE
Designation:
Official stamp (below)
SUID-AFRIKAANSE FULISIEDIENS STASIEKOMMISSARIS HUMEWOOD
2014 -07- U ±
STATIC CONTRACTIONER  SOUTH AFRICAN POLICE SERVICE