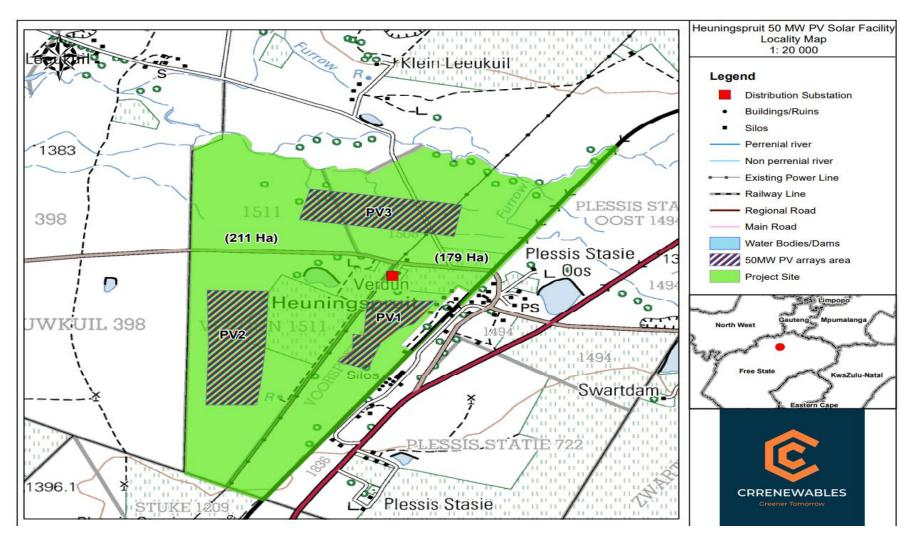
Proposed Heuningspruit 50MW Solar PV Facility and Storage

FINAL EIAR

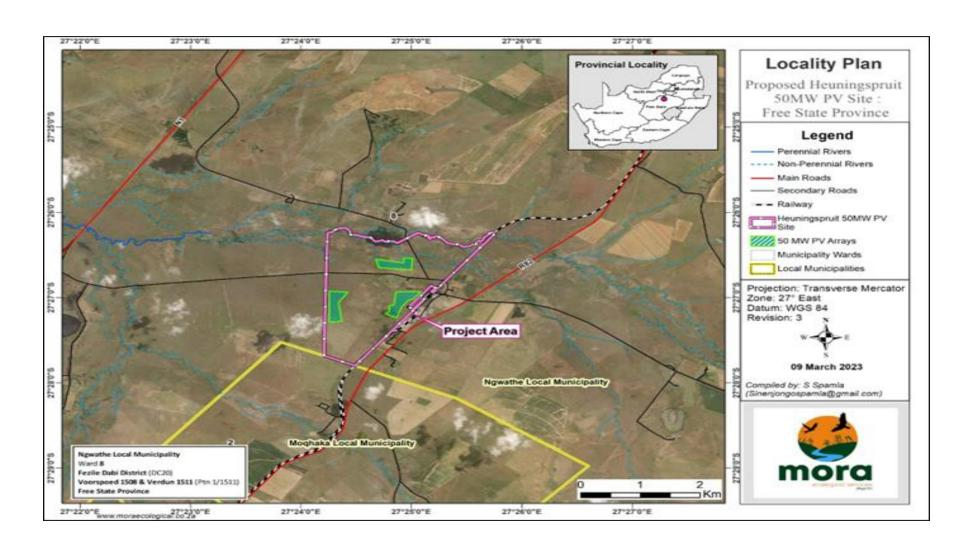
APPENDIX A

LOCALITY MAPS

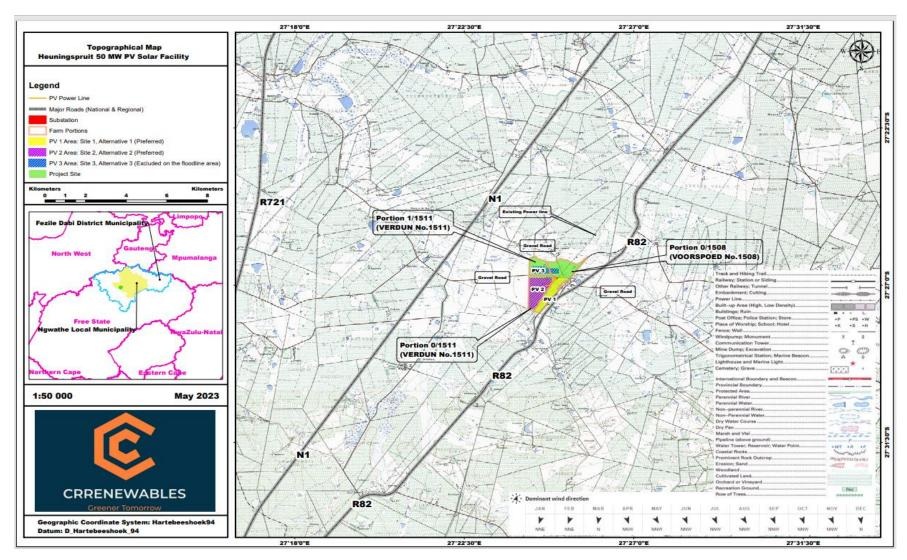
A. LOCALITY MAP



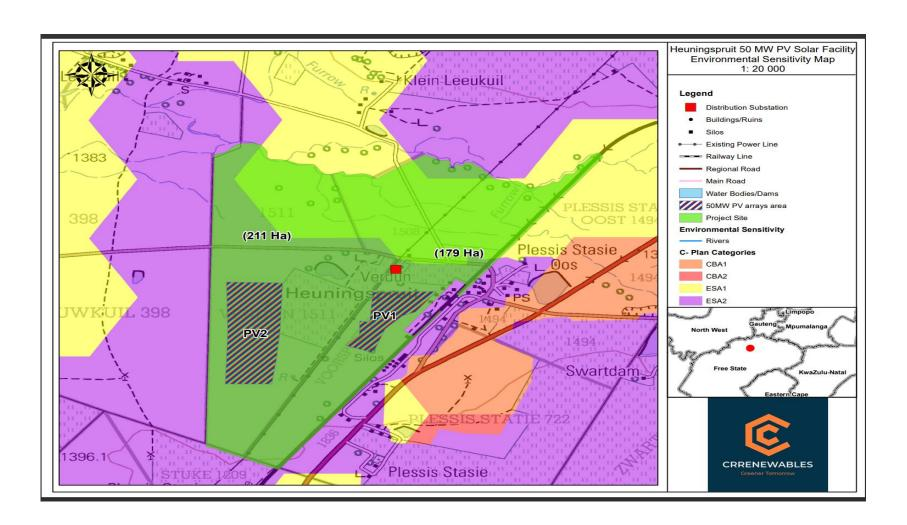
B. LOCALITY MAP ALSO SHOWING THE PROPOSED POSITION FOR SOLAR ARRAY



C. TOPOGRAPHIC MAP (1:50 000 Scale)



D. FINAL LOCALITY MAP AFTER ENVIRONMENTAL STUDIES RECOMMENDATIONS



E: PRE-LIMINARY SITE LAYOUT MAP

