APPENDIX E

PUBLIC PARTICIPATION

- E1 PROOF OF PLACEMENT OF ADVERTISEMENTS AND NOTICES
- E2 PROOF OF WRITTEN NOTIFICATION TO KEY STAKEHOLDERS
 - E3 COMMENTS AND RESPONSES REPORT
- E4 PROOF OF WRITTEN NOTIFICATION OF AUTHORITIES AND ORGANS OF STATE
- **E5 LIST OF REGISTERED INTERESTED AND AFFECTED PARTIES**
- E6 COPIES OF CORRESPONDENCE AND MINUTES OF MEETINGS
 HELD

APPENDIX E1

PROOF OF PLACEMENT OF ADVERTISEMENTS AND NOTICES

ADVERTISEMENT

In line with Regulation 41(2)(c)(i) of GN R 982 of 4 December 2016, an advertisement was placed in one local newspaper, The Daily Dispatch, on 03/11/2014. A copy of the advertisement is attached (overleaf).

As the proposed activity does not extend beyond the boundaries of the Alfred Nzo District Municipality, there was no requirement to comply with Regulation 41(2)(d).





- All bids to be addresse
- Please note the Engco
- The Municipality does r

ALTH

pendent, nbers of lect from

auditing perience e of the illities to te in AC onstrates eholders serving interest g of the est levels finance, perience cognised

ating in activities sasoning standing artments acing the anding of Minimum auditing, omics, or or.

committee pplicable s sector

pplicable s sector ommittee approved redibility nance of reported tions for

partment

ommittee

with the ework for rs.



NOTICE OF ENVIRONMENTAL AUTHORISATION PROCESS AND INVITATION TO REGISTER AS AN INTERESTED AND AFFECTED PARTY

Notice is hereby given in terms of Regulation 54(2)(c) published in Government Notice (GN) R.543 (of 18 June 2010) under Chapter 5 of the National Environmental Management Act, 1998 (Act No. 107 of 1998) (NEMA), of the intent to make application for Environmental Authorisation to the National Department of Environmental Affairs.

Project Description: The South African National Roads Agency Limited (SANRAL) proposes to undertake the rehabilitation of National Route 2 (N2), Sections 19 and 20, between Mount Frere (km 0.0) and the Ngcweleni River Bridge (km 39.4), Alfred Nzo District Municipality, Eastern Cape Province.

Listed Activities: The proposed development is subject to a Basic Assessment process as it triggers Listed Activities 18(i), 39(iii) & (v), 40(iv) and 47(i) contained within GN R.544, as well as Activity 14(a)(i) of GN R.546 of the NEMA Environmental Impact Assessment (EIA) Regulations (2010). Application for Water Use Licences for Section 21 (c) and (i) uses will be made to the Department of Water and Sanitation (DWS), in line with the requirements of the National Water Act, 1998 (Act No. 36 of 1998) (NWA).

Consultant: Jeffares and Green (Pty) Ltd has been appointed by SFC Engineers on behalf of SANRAL to undertake the necessary applications for Environmental Authorisation.

Public Engagement: In accordance with Regulation 56(1) of the aforementioned legislation, you are hereby invited to register as an Interested and Affected Party (IAP). Please submit your name and contact information and any comments to the contact person below. Upon registration, additional information pertaining to the proposed project shall be provided for further comment.

Contact: Sarah Baxter Jeffares and Green (Pty) Ltd P.O. Box 27308, Greenacres, Port Elizabeth, 6057 Phone (041) 363 1900 Fax (041) 363 1922

Email: baxters@jgi.co.za

343230

SAKHISIZWE MUNICIPALITY



Tend

PRC

Con Bale

Con Acc Maji

MAN RESI

A va State (nonquote Direc be a be th Form will n must certif munimore

Publi

SITE NOTICES

In line with Regulation 41(2)(a), notice boards were fixed at four locations along the road route, which were conspicuous to and accessible by the public.

A copy of the notice, as well as photos of their placement are attached (overleaf). The co-ordinates of the notices are set out in the table below:

Site notice position	Latitude	Longitude
POSTER 1	30° 53′ 47.35″ S	28° 59' 44.50" E
POSTER 2	30° 51′ 03.47″ S	29° 04' 00.38" E
POSTER 3	30° 49′ 47.42″ S	29° 08' 33.72" E
POSTER 4	30° 48′ 32.88″ S	29° 19' 07.86" E
Date placed	04/08/2014	

NOTICE OF ENVIRONMENTAL AUTHORISATION PROCESS

DEA REF NO: PENDING

FOR THE PROPOSED REHABILITATION OF THE NATIONAL ROUTE 2 (N2 FREEWAY), SECTIONS 19 AND 20, BETWEEN MOUNT FRERE (KM 0.0) AND THE NGCWELENI RIVER (KM 39.4), UMZIMVUBU LOCAL MUNICIPALITY, EASTERN CAPE

Notice is hereby given in terms of Regulation 54 of the National Environmental Management Act (NEMA - Act 107 of 1998), published in Government Notice (GN) R543 (18 June 2010) of the intent to carry out an Environmental Authorisation process for the above-mentioned development.

Proponent: South African National Roads Agency Limited (SANRAL)

Environmental Consultant: Jeffares and Green (Pty) Ltd

Public Engagement: In accordance with Regulation 56(1) of the aforementioned legislation, Interested and Affected Parties (IAPs) or persons who wish to be involved in the project, should submit a written request to the representative listed below disclosing their interest and concerns, full name and contact details. Upon registration, additional information pertaining to the proposed project shall be provided for further comment.

Contact: Sarah Baxter

Jeffares and Green (Pty) Ltd

1st Floor, Block 5, Greenacres Office Park

Newton Park, Port Elizabeth, 6045

P.O. Box 27308, Greenacres, 6057

Phone (041) 363 1900

Fax (041) 363 1922

Email: <u>baxters@jgi.co.za</u>







Legend

N2 Sections 19 and 20

	South	East
Start Point	30° 53' 24.53"	28° 59' 48.19"
End Point	30° 47′ 33.35″	29° 22' 04.18"

0	1.5	3	6	9	12
					Kilometers

Scale: 1: 170 000



Aerial photo indicating Sections 19 and 20 of the N2 Freeway between Mount Frere and the Ngcweleni River Bridge, Umzimvubu Local Municipality, Eastern Cape Province, which are proposed for rehabilitation





APPENDIX E2

PROOF OF WRITTEN NOTIFICATION TO KEY STAKEHOLDERS

Written notification was, in line with Regulation 41(2)(b) of GN R 982 of 4 December 2014, provided to the following key stakeholders:

Title, Name and Surname	Affiliation/ key stakeholder status Notified in compliance with Regulation			
Mr Tobela Nota	Municipal Manager – Umzimvubu Local Municipality	bu 41(2)(b)(iv)		
Mr S.P. Ntonga	Manager: Infrastructure and Planning – Umzimvubu Local Municipality	41(2)(b)(iv)		
Cllr M. Jojo	Ward 8	41(2)(b)(iii)		
Cllr Z.J. Mendu	Ward 9	41(2)(b)(iii)		
Cllr N. Gogela	Ward 11 41(2)(b)(iii)			
Cllr S.Mankanku	Ward 17 41(2)(b)(iii)			
Cllr N.L. Xezu	Ward 18	41(2)(b)(iii)		
Cllr S. Nogcantsi	Ward 27	41(2)(b)(iii)		
Mr S. Tantsi	Municipal Manager - Ntabankulu Local Municipality 41(2)(b)(iv)			
Ms Qotoyi	Director: Infrastructure Planning 41(2)(b)(iv)			
Unknown	Ward 11 councillor 41(2)(b)(iii)			
Unknown	Ward 12 councillor 41(2)(b)(iii)			
Mr Mzubasi Silinga	Municipal Manager - Alfred Nzo District Municipality 41(2)(b)(iv)			

Notification comprised of the provision of a Background Information Document (attached overleaf), which contained an invitation to submit initial comments on the proposed activity.

Copies of the emails sent, together with delivery notes and read receipts (when received) have been attached, as well as proof of postage (transmittal notice) when hard copies of the notification were sent.

APPLICATION FOR ENVIRONMENTAL AUTHORISATION

FOR

THE PROPOSED REHABILITATION AND UPGRADE OF NATIONAL ROUTE 2 (N2), SECTION 20, BETWEEN MOUNT FRERE AND THE NGCWELENI RIVER, ALFRED NZO DISTRICT MUNICIPALITY, EASTERN CAPE PROVINCE

BACKGROUND INFORMATION DOCUMENT

REF: PENDING

Contact details: Sarah Baxter

PO Box 27308

Greenacres

Port Elizabeth

6057

Tel: 041 390 8700 **Fax:** 041 363 1922

Email: baxters@jgafrika.com



1. INTRODUCTION

JG Afrika (Pty) Ltd has been appointed by SFC Engineers, on behalf of the South African National Roads Agency Limited (SANRAL) to conduct an application for Environmental Authorisation (EA), subject to the undertaking of a Basic Assessment process, for the proposed upgrade and rehabilitation of Section 20 of the N2 Freeway, located between the town of Mount Frere and the Ngcweleni River Bridge, within the Alfred Nzo District Municipality, Eastern Cape Province.

The application for EA will be conducted in accordance with the Environmental Impact Assessment (EIA) Regulations published in GN R 982 (of 4 December 2014), promulgated under the National Environmental Management Act, 1998 (Act 107 of 1998) (NEMA).

2. PROJECT ROLE-PLAYERS

The role players in the project are:

APPLICANT	SANRAL
PROJECT ENGINEERS	SFC Engineers
ENVIRONMENTAL ASSESSMENT PRACTITIONER	JG Afrika (Pty) Ltd
COMPETENT AUTHORITY	National Department of Environmental Affairs (DEA)

3. SITE LOCATION AND DESCRIPTION

The section of road proposed for upgrade and rehabilitation runs between the town of Mount Frere and the Ngcweleni River Bridge, running along the boundary between the Umzimvubu and Ntabankulu Local Municipalities. The co-ordinates of the start and end points of the road section under investigation are presented in the table below, and the route of the road is shown in Figure 1.

Table 1: Co-ordinates of the extent of road proposed for rehabilitation and upgrade

POSITION	LATITUDE	LONGITUDE
START	30° 53' 24.58" S	28° 59' 48.17" E
END	30° 48′ 32.22″ S	29° 19' 15.41" E

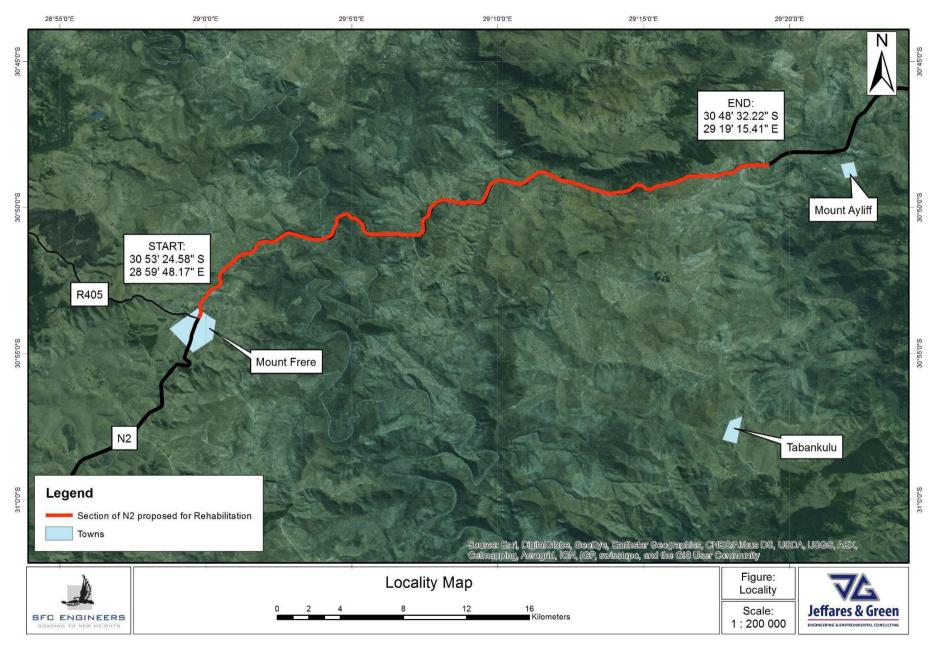


Figure 1: Locality map showing the route of Section 20 proposed for upgrade and rehabilitation.

4. PROPOSED ACTIVITY

The proposed rehabilitation work is proposed to be undertaken as a preservation measure of the existing road, as well as to implement certain safety improvements.

The proposed scope of work for the upgrade and rehabilitation includes:

- The strengthening of the existing pavement;
- General widening of the existing road cross section
- Installation of new passing / climbing lanes;
- Vertical geometric improvements;
- Upgrade or extension of culverts and drainage infrastructure; and
- Upgrade of major structure, including bridges and culverts.

5. LEGISLATIVE REQUIREMENTS

The proposed development activities trigger Activities listed in GN R 983 and R 985 of the EIA Regulations, 2014. The applicable activities are summarised in Table 2.

Table 2: Summary of Listed Activities which are triggered by the proposed rehabilitation and upgrade

NOTICE	NUMBER	LISTED ACTIVITY
GN R 983 4 December 2014	19(i)	The infilling or depositing of any material of more than 5 cubic meters into, or the dredging, excavation, removal or moving of soil, sand, shells, shell grit, pebbles or rock of more than 5 cubic meters from a watercourse. The proposed development will involve the upgrade, expansion or widening of bridges and culverts, both of which occur in watercourses, as defined in the Regulations. In addition, it is proposed to install erosion protection infrastructure in a watercourse, in order to protect Bridge B029. These activities will require both the excavation and deposition of material, exceeding 5 m³ in volume, into watercourses.
GN R 985 4 December 2014	12(a)(i) & (ii)	The clearance of an area of 300 square meters or more of indigenous vegetation except where such clearance of indigenous vegetation is required for maintenance purposes undertaken in accordance with a maintenance management plan, in the Eastern Cape, within any critically endangered or endangered ecosystem listed in terms of section 52 of the NEMBA or prior to the publication of such a list, within an area that has been identified as critically endangered in the National Biodiversity Assessment, 2004; or within critical biodiversity areas identified in bioregional plans.

	<u> </u>	<u> </u>
		The proposed road widening will require the clearance of in excess of 300 m ² of indigenous vegetation along the length of the road route, to allow for road widening and upgrade.
		The vegetation proposed for clearing comprises indigenous vegetation of the following types: • Midlands Mistbelt Grassland; • Drakensberg Foothill Moist Grassland; • East Griqualand Grassland; and • Eastern Valley Bushveld.
		Midlands Mistbelt Grassland is listed as an Endangered ecosystem in terms of section 52 of the NEMBA.
		Furthermore, the road proposed for upgrade passes through numerous CBA's as identified in the Eastern Cape Biodiversity Conservation Plan, 2007.
		The widening of a road by more than 4 meters, or the lengthening of a road by more than 1 kilometre, in the Eastern Cape, outside urban areas, in critical biodiversity areas as identified in systematic biodiversity plans adopted by the Competent Authority or in bioregional plans; or areas on the watercourse side of the development setback line or within 100 meters from the edge of a watercourse where no such setback line has been determined.
GN R 985 4 December 2014	18(b)(ii)(ee) & (ii)	The proposed development will entail the widening of the N2 Freeway by 5.7 m. This activity will occur outside the urban edge of the two nearest urban areas, namely Mount Frere and Mount Ayliff.
		The road proposed for upgrade passes through numerous CBA's as identified in the Eastern Cape Biodiversity Conservation Plan, 2007.
		The road proposed for upgrade also crosses numerous watercourses and thus the road widening activity will occur within 100 m of the edge of these watercourses.
GN R 985 4 December 2014	23(iii) & (xii)(a) & (c) (b)(ii)(ee)	The expansion of bridges, where the bridge is expanded by 10 square meters or more in size, & infrastructure or structures where the physical footprint is expanded by 10 square meters or more; where such development occurs in a watercourse; or if no

development setback line has been adopted, within 32 meters of a watercourse, measured from the edge of the watercourse; excluding the expansion of infrastructure or structures within existing ports or harbours that will not increase the development footprint of the port or harbour; in the Eastern Cape; outside urban areas in; critical biodiversity areas as identified in systematic biodiversity plans adopted by the Competent Authority or in bioregional plans.

The proposed development will require the expansion of bridges and culverts by more than 10 m2, both within watercourses and within 32 m of watercourses.

These activities will occur outside the urban edge of the two nearest urban areas, namely Mount Frere and Mount Ayliff.

The bridges and culverts proposed for upgrade occur within CBA's as identified in the Eastern Cape Biodiversity Conservation Plan, 2007.

As the proposed development triggers activities listed in Listing Notices 1 and 3, an application for Environmental Authorisation, subject to the undertaking of a Basic Assessment process, is required.

6. GENERAL SITE DESCRIPTION

6.1 Vegetation

Much of the area through which the road proposed for upgrade and rehabilitation is routed is undeveloped and comprises of natural vegetation. Three vegetation types intersected by the road route proposed for upgrade and rehabilitation:

- i. East Griqualand Grassland;
- ii. Eastern Valley Bushveld; and
- iii. Drakensberg Foothill Moist Grassland.

The National Environmental Management Biodiversity Act (Act No. 10 of 2004) (NEMBA) lists 225 threatened ecosystems, based on vegetation type. If an ecosystem / vegetation type is listed, then certain actions, in terms of the NEMBA are triggered. None of the vegetation types affected by the proposed development are listed.

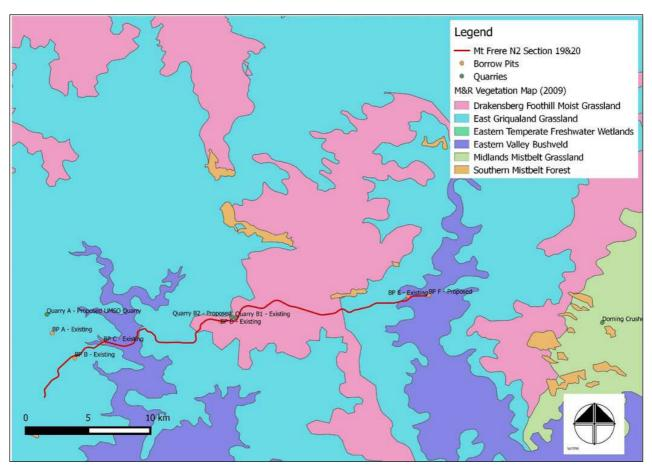


Figure 2: The vegetation units through which the road section under investigation is routed (Mucina and Rutherford, 2006).

6.2 Hydrology

Perennial Rivers occurring in the study area and crossed by the N2 Freeway include:

- The Mzimvubu River crossing point: 30° 51' 00.50" S and 29° 04' 10.23" E;
- The Mnceba River crossing point: 30° 49' 10.39" S and 29° 12' 38.16" E; and
- The Mzintlava River located at the end of Section 20 at 30° 48' 31.47" S and 29° 19' 17.59" E.

The National Freshwater Ecosystem Priority Assessment for the study site indicates that the road section traverses important Freshwater Ecosystems Priority Areas (FEPA's), fish corridors and important upstream catchments. These have been identified due to the fact that the three above-mentioned rivers retain some largely intact areas of riparian and instream habitat.

The results of the National Freshwater Ecosystem Priority Assessment for the study area are indicated in Figure 3 below.

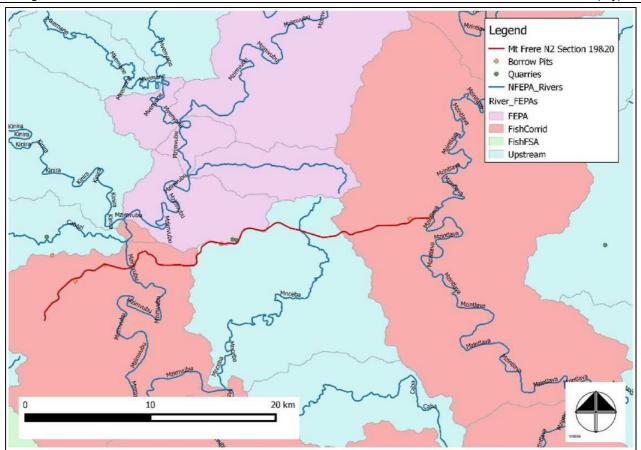


Figure 3: Results of the National Freshwater Ecosystem Priority Assessment for the sections of the N2 Freeway proposed for upgrade and rehabilitation.

Numerous non-perennial rivers and drainage lines are traversed by the road section proposed for upgrade and rehabilitation, as indicated in Figure 4.

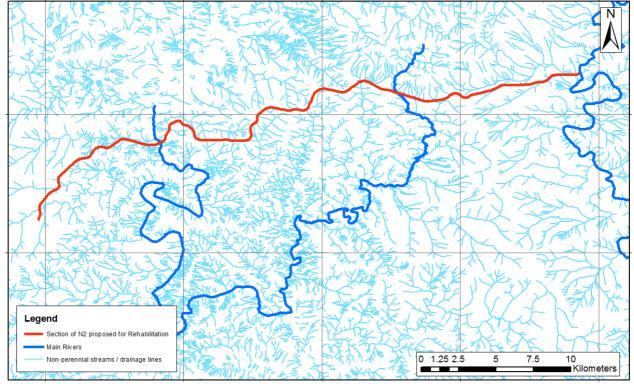


Figure 4: Map indicating the numerous non-perennial rivers and drainage lines are traversed by the road section proposed for upgrade and rehabilitation.

The non-perennial rivers and drainage lines are mostly associated with the upper Mzimbubu, Mnceba and Mzintlava Rivers.

A large proportion of the non-perennial streams / drainage lines are eroded and deeply incised, due, in part, to the dispersive nature of the soils in the region, combined with poor management of the vegetation (arising from over-grazing, over-burning and previous cultivation).

The incised and eroded non-perennial streams and drainage lines occurring in the study area support limited to no riparian or instream habitat, reducing the ecological sensitivity and importance of these features.

The National Wetland Inventory (SANBI), which is contained in the National Freshwater Ecosystem Priority Areas (NFEPA) spatial database, indicated that the study area contains several wetlands (Figure 5).

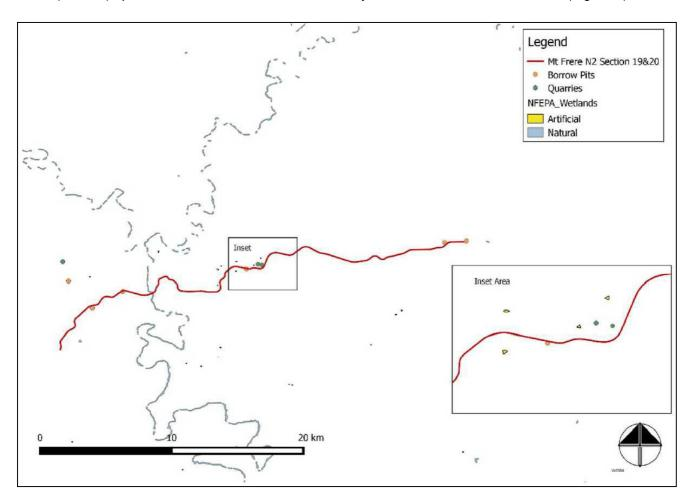


Figure 5: Wetland types and distribution within the study area.

6.3 Critical Biodiversity Areas

The road section proposed for upgrade and rehabilitation traverses several Critical Biodiversity Areas (CBAs) as identified in the Eastern Cape Biodiversity Conservation Plan (2007).

According to the ECBCP the following CBAs are affected:

CBA CATEGORY	TYPE	EXPLANATION
CBA 1	T1 – SA Vegetation	National critically endangered vegetation types / ecosystems
CBAT	T2 – Expert	Known important sites for biodiversity
CBA 2	T2 – SA Vegetation	Endangered SA vegetation types
CBA 2	T2 Expert	Known important sites for biodiversity
CBA 3	T3 mdtpvg	Vegetation identified as sensitive in the Maloti-Drakensberg Transfrontier Project Vegetation Map

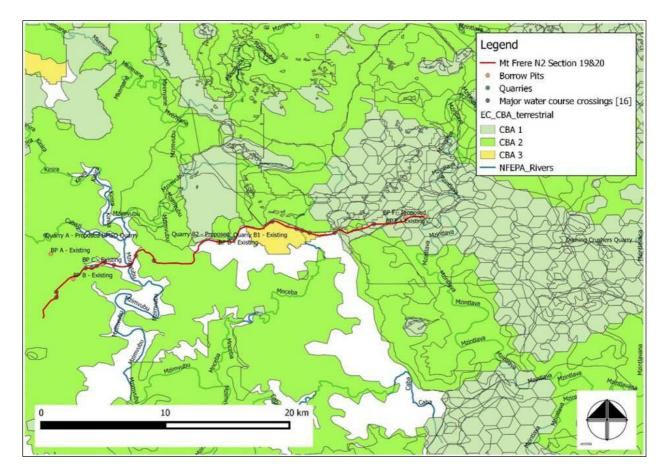


Figure 6: Map illustrating the various CBAs described in the Eastern Cape Biodiversity Conservation Plan (2007)

7. ENVIRONMENTAL SCOPE OF WORK

The required Basic Assessment process will be undertaken in accordance with the requirements of NEMA and the EIA Regulations (2014).

The Environmental Assessment Practitioner (EAP) is required to conduct the application process and manage the public participation process, which is currently underway. As part of this process, JG Afrika (Pty) Ltd will perform the following:

- 1. Identify and notify key stakeholders, authorities and municipalities, environmental groups, neighbours and interested or affected parties, hereafter referred to as Interested & Affected Parties (IAPs);
- 2. Compile a detailed Background Information Document (BID) (this document) for the proposed development, providing details to IAPs of:

a. The listed activities that trigger the Licencing process;

b. The scope of work;

c. The locality and current land use at the site;

d. A detailed site description;

e. The Basic Assessment process to be followed; and

f. The opportunity for IAPs to comment on the project.

3. Advertise the environmental application in a newspaper applicable to the region;

4. Place a notification poster/posters on and surrounding the site;

5. Obtain consent from the landowner to undertake the application process (if necessary);

6. Attend Public Liaison Committee (PLC) meetings and workshops, where necessary;

7. Host a Public meeting, if necessary, providing details of issues identified by the EAP, stakeholders and

IAPs;

8. Record all comments of IAPs and present such comments, as well as responses provided by JG Afrika

(Pty) Ltd, in a full Comments and Responses Report, for inclusion into the Basic Assessment Report

which will be submitted to DEDEAT for decision-making; and

9. Circulate all IAP comments to the project team.

The Basic Assessment Report will be made available to all relevant stakeholders and registered IAPs for

comment, before being submitted to the DEA for review and decision-making.

8. HOW DO I PARTICIPATE?

Every proposed development has the potential to significantly affect the natural, social and economic

environments, both at, as well as surrounding the proposed site. For this reason it is imperative that you as a

stakeholder or an IAP comment on the proposed project and highlight any issues or concerns that you feel

need to be considered during the proposed planning and implementation processes.

Should you wish to register as an IAP or should you have any comments regarding the proposed development,

please state your interest in the proposed development along with any comments or queries you may have,

on the form provided.

Please return these comments, via email, fax or post to the EAP listed below, making use of the contact details

provided.

EAP: Sarah Baxter

Tel: 041 390 8700

Fax: 041 363 1922

Email: baxters@jgafrika.com

THE PROPOSED REHABILITATION AND UPGRADE OF NATIONAL ROUTE 2 (N2), SECTION 20, BETWEEN MOUNT FRERE AND THE NGCWELENI RIVER, ALFRED NZO DISTRICT MUNICIPALITY, EASTERN CAPE PROVINCE

REGISTRATION FORM
Name:
Surname
Postal Address:
Postal Code:
Tel No:
Fax No:
Cell No:
E-mail:
Please state your interest in the proposed project:
Comments: (add extra pages should you need)
Comments: (add extra pages should you need)
Do you require any additional information?
bo you require any additional information:
Other parties which you think should be included in the process:
Your comments are highly appreciated, and will be included in the final report to be
submitted to the decision-making authorities.
PLEASE RETURN TO:
Sarah Baxter
JG Afrika (Pty) Ltd
1 st Floor, Block 5, Greenacres Office Park
Newton Park, Port Elizabeth, 6045
P.O. Box 27308, Greenacres, 6057
Phone (041) 390 8700
Fax (041) 363 1922

Email: <u>baxters@jqafrika.com</u>

Sarah Baxter

From: Sarah Baxter 24 June 2016 09:46 Sent:

To: tobela.nota@yahoo.com; sntonga@gmail.com

Subject: NOTIFICATION_Application for Environmental Authorisation_Rehabilitation of N2

(Section 20)

Attachments: BID_Rehab of N2 .pdf

To whom it may concern,

RE: THE PROPOSED REHABILITATION AND UPGRADE OF NATIONAL ROUTE 2 (N2), SECTION 20, BETWEEN MOUNT FRERE AND THE NGCWELENI RIVER, ALFRED NZO DISTRICT MUNICIPALITY, EASTERN CAPE PROVINCE (DEA Ref: Pending)

The Umzimvubu Local Municipality has been identified as a key stakeholder and commenting authority for the above-mentioned project.

Please find attached a Background Information Document, providing details of the proposed project, as well as inviting initial comments thereon. Your input in this regard would be greatly appreciated. Please ensure that your comments reach the undersigned EAP by no later than 24 July 2016.

Please contact the undersigned should you have any additional queries.

Thank you in advance for your participation.

Kind regards, Sarah

Sarah Baxter Pr Sci Nat

Environmental Scientist Section Manager



Tel: +27 41 390 8700 • Fax: +27 41 363 1922 Email: baxters@jgafrika.com • Web: http://www.jgafrika.com

1st Floor, Block 5, Greenacres Office Park, Second Avenue, Newton Park, Port Elizabeth, 6045, South Africa P.O. Box 27308, Greenacres, Port Elizabeth, Eastern Cape, 6057, South Africa

JG Afrika is a level 3 B-BBEE contributor and is ISO 9001:2008 certified for its full range of services

Please consider the environment before printing this email

Email Legal Notice: http://www.jaafrika.com/emailpolicy.pdf

Please note that Jeffares & Green has rebranded to JG Afrika

Sarah Baxter

From:Microsoft OutlookTo:tobela.nota@yahoo.comSent:24 June 2016 09:46

Subject: Relayed: NOTIFICATION_Application for Environmental Authorisation_Rehabilitation

of N2 (Section 20)

Delivery to these recipients or groups is complete, but no delivery notification was sent by the destination server:

tobela.nota@yahoo.com (tobela.nota@yahoo.com)

Subject: NOTIFICATION_Application for Environmental Authorisation_Rehabilitation of N2 (Section 20)

Sarah Baxter

From:Microsoft OutlookTo:sntonga@gmail.comSent:24 June 2016 09:46

Subject: Relayed: NOTIFICATION_Application for Environmental Authorisation_Rehabilitation

of N2 (Section 20)

Delivery to these recipients or groups is complete, but no delivery notification was sent by the destination server:

sntonga@gmail.com (sntonga@gmail.com)

Subject: NOTIFICATION_Application for Environmental Authorisation_Rehabilitation of N2 (Section 20)





Tel: +27 41 390 8700 Fax: +27 41 363 1922

1st Floor Block 5 Greenacres Office Park Second Ave Newton Park 6045

> PO Box 27308 Greenacres 6057 South Africa

> > 24 June 2016

Your Ref.: None

Our Ref.: 3688 / N2 Rehab

DEA Ref: Pending

UMZIMVUBU LOCAL MUNICIPALITY

PO Box 53

Umzimvubu

3297

ATTENTION: WARD 8 COUNCILLOR - Cllr M. Jojo

Dear Sir / Madam,

NOTIFICATION: APPLICATION FOR ENVIRONMENTAL AUTHORISATION FOR THE PROPOSED REHABILITATION OF N2 (SECTION 20) BETWEEN MOUNT FRERE AND THE NGCWELENI RIVER BRIDGE, ALFRED NZO DISTRICT MUNICIPALITY, EASTERN CAPE PROVINCE

The above-mentioned project passes through a portion of Ward 8, Umzimvubu Local Municipality. As such, you, as the Ward Councillor and as representative of Ward 8, have been identified as a key stakeholder in the application for Environmental Authorisation.

Please find enclosed a Background Information Document, providing details of the proposed project, as well as inviting initial comments thereon. Your input in this regard would be greatly appreciated. Please ensure that your comments reach the undersigned EAP by **no later than 24 July 2016**.

Please contact the undersigned should you have any additional queries.

Thank you in advance for your participation.
Yours faithfully
Sarah Baxter (Pr.Sci.Nat) Environmental Scientist JG AFRIKA (PTY) LTD

JG Afrika (Pty) Ltd.



Transmittal Advice Form 313.1 Rev 11 Port Elizabeth Mail (041) 390-8730 P.O. Box 27308 **Express** Fax: (041) 363-1922 Greenacres, Port Airmail Elizabeth For Delivery Email: portelizabeth@igafrika.com 6057 For Collection TO **WARD 8 - UMZIMVUBU MUNICIPALITY** Date 24-Jun-16 For Attention Cllr M. Jojo Ward Cllr BASIC ASSESSMENT FOR THE REHABOF THE N2 FREEEWAY BETWEEN MOUNT FRERE 3688 **AND NGCWELE** Project No. **Project Description** We enclose herewith the following No.& type of copies **Document Number** Type Rev Description Paper Document Background information document This is issued for Information Please sign this transmittal notification and return one copy as proof of receipt Issued by Sarah Baxter 24/06/2016 JG Afrika (Pty) Ltd Name & Signature Date

Name & Signature

Received by

Date





Tel: +27 41 390 8700 Fax: +27 41 363 1922

1st Floor Block 5 **Greenacres Office Park** Second Ave Newton Park 6045

> PO Box 27308 Greenacres 6057 South Africa

24 June 2016

UMZIMVUBU LOCAL MUNICIPALITY

PO Box 53

Your Ref.: None

DEA Ref: Pending

Our Ref.: 3688 / N2 Rehab

Umzimvubu

3297

ATTENTION: WARD 9 COUNCILLOR - Cllr Z.J. Mendu

Dear Sir / Madam,

NOTIFICATION: APPLICATION FOR ENVIRONMENTAL AUTHORISATION FOR THE PROPOSED REHABILITATION OF N2 (SECTION 20) BETWEEN MOUNT FRERE AND THE NGCWELENI RIVER BRIDGE, ALFRED NZO DISTRICT MUNICIPALITY, EASTERN CAPE PROVINCE

The above-mentioned project passes through a portion of Ward 9, Umzimvubu Local Municipality. As such, you, as the Ward Councillor and as representative of Ward 9, have been identified as a key stakeholder in the application for Environmental Authorisation.

Please find enclosed a Background Information Document, providing details of the proposed project, as well as inviting initial comments thereon. Your input in this regard would be greatly appreciated. Please ensure that your comments reach the undersigned EAP by no later than 24 July 2016.

Please contact the undersigned should you have any additional queries.

Thank you in advance for your participation.
Yours faithfully
Sarah Baxter (Pr.Sci.Nat) Environmental Scientist JG AFRIKA (PTY) LTD

JG Afrika (Pty) Ltd.



Transmittal Advice

A.						Form	n 313.1 Rev 11
Tel: Fax:	(041) 39	0-8730			Port Elizabeth P.O. Box 27308	Mail	
Fax: (041) 3					Greenacres, Port	Express Airmail	
Email:	porteliz	zabeth@jgafrika.com			Elizabeth 6057	For Delivery For Collection	
то		WARD 9 - UMZIMVUBU I	MUNICIPALITY		Date	24-Jun-16	
For Attention		Cllr Z.J Mendu	Ward Cllr				
3	3688	BASIC ASSESSMENT	FOR THE REI		HE N2 FREEEWAY GCWELE	BETWEEN MOUN	T FRERE
Project N		Project Description					
We enclo	ose herewi	th the following Document Number					
No.& type	of copies	Document Number	Туре	Rev	30.00	Description	
1	Paper	-	Document	-	Background information d	ocument	
						100000	
				+			
							-
<u> </u>							
			-	 			
	-						
					77.7	TO SERVICE STATE OF THE SERVIC	

Т	his is issued for	Information					
Please sign this transmittal notification and return one copy as proof of receipt							
Issued by	Sarah Baxter	baxter	24/06/2016				
JG Afrika (Pty) Ltd	Name & Signature		Date				
Received by							
	Name & Signature		Date				



JGAFRIKA EXPERIENCE QUALITY INTEGRITY

Tel: +27 41 390 8700 Fax: +27 41 363 1922

1st Floor Block 5 Greenacres Office Park Second Ave Newton Park 6045

> PO Box 27308 Greenacres 6057 South Africa

24 June 2016

Your Ref.: None

Our Ref.: 3688 / N2 Rehab

DEA Ref: Pending

UMZIMVUBU LOCAL MUNICIPALITY

PO Box 53

Umzimvubu

3297

ATTENTION: WARD 11 COUNCILLOR - Cllr N. Gogela

Dear Sir / Madam,

NOTIFICATION: APPLICATION FOR ENVIRONMENTAL AUTHORISATION FOR THE PROPOSED REHABILITATION OF N2 (SECTION 20) BETWEEN MOUNT FRERE AND THE NGCWELENI RIVER BRIDGE, ALFRED NZO DISTRICT MUNICIPALITY, EASTERN CAPE PROVINCE

The above-mentioned project passes through a portion of Ward 11, Umzimvubu Local Municipality. As such, you, as the Ward Councillor and as representative of Ward 11, have been identified as a key stakeholder in the application for Environmental Authorisation.

Please find enclosed a Background Information Document, providing details of the proposed project, as well as inviting initial comments thereon. Your input in this regard would be greatly appreciated. Please ensure that your comments reach the undersigned EAP by **no later than 24 July 2016**.

Please contact the undersigned should you have any additional queries.

Thank you in advance for your participation.
Yours faithfully
Sarah Baxter (Pr.Sci.Nat) Environmental Scientist JG AFRIKA (PTY) LTD

JG Afrika (Pty) Ltd.



Transmittal Advice Form 313.1 Rev 11 Port Elizabeth Mail (041) 390-8730 P.O. Box 27308 **Express** (041) 363-1922 Greenacres, Port Fax: Airmail Elizabeth 6057 For Delivery Email: portelizabeth@jgafrika.com For Collection TO WARD 11 - UMZIMVUBU MUNICIPALITY Date 24-Jun-16 For Attention Cllr. N. Gogela Ward Cllr BASIC ASSESSMENT FOR THE REHABOF THE N2 FREEEWAY BETWEEN MOUNT FRERE 3688 AND NGCWELE Project No. **Project Description** We enclose herewith the following No.& type of copies **Document Number** Type Rev Description Paper Document Background information document This is issued for Information Please sign this transmittal notification and return one copy as proof of receipt Issued by Sarah Baxter 24/06/2016 JG Afrika (Pty) Ltd Name & Signature Date

Name & Signature

Received by

Date



JGAFRIKA EXPERIENCE QUALITY INTEGRITY

Tel: +27 41 390 8700 Fax: +27 41 363 1922

1st Floor Block 5 Greenacres Office Park Second Ave Newton Park 6045

> PO Box 27308 Greenacres 6057 South Africa

Journ Amrica

24 June 2016

UMZIMVUBU LOCAL MUNICIPALITY

PO Box 53

Your Ref.: None

DEA Ref: Pending

Our Ref.: 3688 / N2 Rehab

Umzimvubu

3297

ATTENTION: WARD 17 COUNCILLOR - Cllr S. Mankanku

Dear Sir / Madam,

NOTIFICATION: APPLICATION FOR ENVIRONMENTAL AUTHORISATION FOR THE PROPOSED REHABILITATION OF N2 (SECTION 20) BETWEEN MOUNT FRERE AND THE NGCWELENI RIVER BRIDGE, ALFRED NZO DISTRICT MUNICIPALITY, EASTERN CAPE PROVINCE

The above-mentioned project passes through a portion of Ward 17, Umzimvubu Local Municipality. As such, you, as the Ward Councillor and as representative of Ward 17, have been identified as a key stakeholder in the application for Environmental Authorisation.

Please find enclosed a Background Information Document, providing details of the proposed project, as well as inviting initial comments thereon. Your input in this regard would be greatly appreciated. Please ensure that your comments reach the undersigned EAP by **no later than 24 July 2016**.

Please contact the undersigned should you have any additional queries.

Thank you in advance for your participation.
Yours faithfully
Sarah Baxter (Pr.Sci.Nat) Environmental Scientist JG AFRIKA (PTY) LTD

JG Afrika (Pty) Ltd.



Transmittal Advice

1						Forn	n 313.1 Rev 1
Tel: Fax:	(041) 39 (041) 36	3-1922			Port Elizabeth P.O. Box 27308 Greenacres, Port Elizabeth	Mail Express Airmail For Delivery	×
Email:	Email: portelizabeth@jgafrika.com				6057	For Collection	
то		WARD 17 - UMZIMVUB	U MUNICIPALIT	ГҮ	Date	24-Jun-16	
For Atten	tion	Cllr. S Mankanku			Wa	ard Clir	
36	688	BASIC ASSESSMEN	T FOR THE R		THE N2 FREEEWAY	BETWEEN MOUN	T FRERE
Project No).	Project Description					
We enclos	e herewi	ith the following					
No.& type o	f copies	Document Number	Туре	Rev		Description	
1	Paper	-	Document	-	Background information	document	
						314 7451	
						-	
	_						
	-						
	_						
							100
-							
						0.00	
	_						-
	<u> </u>						
	-					*****	
-							

This is issued for Information

Please sign this transmittal not	ification and return one copy as proof of receipt		
Issued by	Sarah Baxter	24/06/2016	
JG Afrika (Pty) Ltd	Name & Signature	Date	
Received by			
	Name & Signature	Date	



JGAFRIKA EXPERIENCE QUALITY INTEGRITY

Tel: +27 41 390 8700 Fax: +27 41 363 1922

1st Floor Block 5 Greenacres Office Park Second Ave Newton Park 6045

> PO Box 27308 Greenacres 6057 South Africa

> > 24 June 2016

Your Ref.: None

Our Ref.: 3688 / N2 Rehab

DEA Ref: Pending

UMZIMVUBU LOCAL MUNICIPALITY

PO Box 53

Umzimvubu

3297

ATTENTION: WARD 18 COUNCILLOR - Clir N.L. Xezu

Dear Sir / Madam,

NOTIFICATION: APPLICATION FOR ENVIRONMENTAL AUTHORISATION FOR THE PROPOSED REHABILITATION OF N2 (SECTION 20) BETWEEN MOUNT FRERE AND THE NGCWELENI RIVER BRIDGE, ALFRED NZO DISTRICT MUNICIPALITY, EASTERN CAPE PROVINCE

The above-mentioned project passes through a portion of Ward 18, Umzimvubu Local Municipality. As such, you, as the Ward Councillor and as representative of Ward 18, have been identified as a key stakeholder in the application for Environmental Authorisation.

Please find enclosed a Background Information Document, providing details of the proposed project, as well as inviting initial comments thereon. Your input in this regard would be greatly appreciated. Please ensure that your comments reach the undersigned EAP by **no later than 24 July 2016**.

Please contact the undersigned should you have any additional queries.

Thank you in advance for your participation.	
Yours faithfully	
Sarah Baxter (Pr.Sci.Nat) Environmental Scientist JG AFRIKA (PTY) LTD	

JG Afrika (Pty) Ltd.



Transmittal Advice

	SAI BRIEN	CE GUALITY INTEGRITY			Port Elizabeth	For	m 313.1 Rev 1
Tel: Fax:	(041) 39 (041) 36				P.O. Box 27308 Greenacres, Port	Mail Express Airmail	
Email:	porteliz	zabeth@jgafrika.com		Elizabeth For Delivery 6057 For Collection			
то		WARD 18 - UMZIMVUBL	J MUNICIPALITY		Date	24-Jun-16	
For Attention Cllr. N.L Xezu		277	War	d Clir			
36	688	BASIC ASSESSMENT	FOR THE REH		HE N2 FREEEWAY GCWELE	BETWEEN MOUN	IT FRERE
Project No		Project Description					
No.& type o		th the following Document Number	Туре	Rev		Description	
1	Paper	-	Document	-	Background information d	ocument	
	ļ						
<u> </u>							
	-						
				-			-
							-
	1			2 30	L	- Tange	
		This is	s issued for	Inform	nation		

Received by

Name & Signature

Date

Sarah Baxter

Name & Signature

Please sign this transmittal notification and return one copy as proof of receipt

Issued by

JG Afrika (Pty) Ltd

24/06/2016

Date





Tel: +27 41 390 8700 Fax: +27 41 363 1922

1st Floor Block 5 Greenacres Office Park Second Ave Newton Park 6045

> PO Box 27308 Greenacres 6057 South Africa

> > 24 June 2016

Your Ref.: None

Our Ref.: 3688 / N2 Rehab

DEA Ref: Pending

UMZIMVUBU LOCAL MUNICIPALITY

PO Box 53

Umzimvubu

3297

ATTENTION: WARD 27 COUNCILLOR – Cllr S. Nogcantsi

Dear Sir / Madam,

NOTIFICATION: APPLICATION FOR ENVIRONMENTAL AUTHORISATION FOR THE PROPOSED REHABILITATION OF N2 (SECTION 20) BETWEEN MOUNT FRERE AND THE NGCWELENI RIVER BRIDGE, ALFRED NZO DISTRICT MUNICIPALITY, EASTERN CAPE PROVINCE

The above-mentioned project passes through a portion of Ward 27, Umzimvubu Local Municipality. As such, you, as the Ward Councillor and as representative of Ward 27, have been identified as a key stakeholder in the application for Environmental Authorisation.

Please find enclosed a Background Information Document, providing details of the proposed project, as well as inviting initial comments thereon. Your input in this regard would be greatly appreciated. Please ensure that your comments reach the undersigned EAP by **no later than 24 July 2016**.

Please contact the undersigned should you have any additional queries.

Thank you in advance for your participation.	
Yours faithfully	
Sarah Baxter (Pr.Sci.Nat) Environmental Scientist JG AFRIKA (PTY) LTD	

Transmittal Advice

JG	Afrika	(Pty)	Ltd
		11/	

Form 313.1 Rev 11 Port Elizabeth (041) 390-8730 P.O. Box 27308 Express Fax: (041) 363-1922 Greenacres, Port Airmail Elizabeth For Delivery Email: portelizabeth@jgafrika.com 6057 For Collection TO WARD 27 - UMZIMVUBU MUNICIPALITY Date 24-Jun-16 For Attention Cllr. S. Nogcantsi Ward Cllr BASIC ASSESSMENT FOR THE REHABOF THE N2 FREEEWAY BETWEEN MOUNT FRERE 3688 AND NGCWELE Project No. **Project Description** We enclose herewith the following No.& type of copies **Document Number** Type Rev Description Paper Document Background information document

	This is issued for	Information		
Please sign this transmittal not	ification and return one copy as pro	oof of receipt		
Issued by	Sarah Baxter	Barter	24/06/2016	
JG Afrika (Pty) Ltd	Name & Signature		Date	
Received by				
	Name & Signature		Date	

JG AFRIKA
EXPERIENCE QUALITY INTEGRITY

From: Sarah Baxter
Sent: 24 June 2016 09:47

To: stantsi@ntabankulu.gov.za

Subject: NOTIFICATION_Application for Environmental Authorisation_Rehabilitation of N2

(Section 20)

Attachments: BID_Rehab of N2 .pdf

To whom it may concern,

RE: THE PROPOSED REHABILITATION AND UPGRADE OF NATIONAL ROUTE 2 (N2), SECTION 20, BETWEEN MOUNT FRERE AND THE NGCWELENI RIVER, ALFRED NZO DISTRICT MUNICIPALITY, EASTERN CAPE PROVINCE (DEA Ref: Pending)

The Ntabankulu Local Municipality has been identified as a key stakeholder and commenting authority for the above-mentioned project.

Please find attached a Background Information Document, providing details of the proposed project, as well as inviting initial comments thereon. Your input in this regard would be greatly appreciated. Please ensure that your comments reach the undersigned EAP by **no later than 24 July 2016**.

Please contact the undersigned should you have any additional queries.

Thank you in advance for your participation.

Kind regards, Sarah

Sarah Baxter Pr Sci Nat

Environmental Scientist Section Manager



Tel: +27 41 390 8700 • **Fax:** +27 41 363 1922

Email: baxters@jgafrika.com • **Web:** http://www.jgafrika.com

1st Floor, Block 5, Greenacres Office Park, Second Avenue, Newton Park, Port Elizabeth, 6045, South Africa

P.O. Box 27308, Greenacres, Port Elizabeth, Eastern Cape, 6057, South Africa

JG Afrika is a level 3 B-BBEE contributor and is ISO 9001:2008 certified for its full range of services Please consider the environment before printing this email Email Legal Notice: http://www.jaafrika.com/emailpolicy.pdf

Please note that Jeffares & Green has rebranded to JG Afrika



JGAFRIKA EXPERIENCE QUALITY INTEGRITY

Tel: +27 41 390 8700 Fax: +27 41 363 1922

1st Floor Block 5 Greenacres Office Park Second Ave Newton Park 6045

> PO Box 27308 Greenacres 6057 South Africa

> > 24 June 2016

Your Ref.: None

Our Ref.: 3688 / N2 Rehab

DEA Ref: Pending

NTABANKULU LOCAL MUNICIPALITY

PO Box 234

Ntabankulu

5730

ATTENTION: MUNICIPAL MANAGER

Dear Sir / Madam,

NOTIFICATION: APPLICATION FOR ENVIRONMENTAL AUTHORISATION FOR THE PROPOSED REHABILITATION OF N2 (SECTION 20) BETWEEN MOUNT FRERE AND THE NGCWELENI RIVER BRIDGE, ALFRED NZO DISTRICT MUNICIPALITY, EASTERN CAPE PROVINCE

The above-mentioned project passes through portions of the Ntabankulu Local Municipality. As such, you, as the Municipal Manager, have been identified as a key stakeholder in the application for Environmental Authorisation.

Please find enclosed a Background Information Document, providing details of the proposed project, as well as inviting initial comments thereon. Your input in this regard would be greatly appreciated. Please ensure that your comments reach the undersigned EAP by **no later than 24 July 2016**.

Please contact the undersigned should you have any additional queries.

Thank you in advance for your participation.	
Yours faithfully	
Sarah Baxter (Pr.Sci.Nat) Environmental Scientist JG AFRIKA (PTY) LTD	

JG Afrika (Pty) Ltd.



Transmittal Advice

	J. 1. 21(12)	CE GOALITI INTEGRITI				F	orm 313.1 Rev 11
Tel: Fax:	(041) 39 (041) 36	0-8730 3-1922			Port Elizabeth P.O. Box 27308 Greenacres, Port Elizabeth	Mail Express Airmail	×
Email:	Email: portelizabeth@jgafrika.com				6057	For Delivery For Collection	
то		NTABANKULU LOC. MU	INICIPALITY		Date	24-Jun-16	5
For Atte	ntion	The Municipal Manager			-		
3	3688	BASIC ASSESSMENT	FOR THE REH		HE N2 FREEEWAY I	BETWEEN MOU	INT FRERE
Project N		Project Description ith the following					
No.& type	of copies	Document Number	Туре	Rev		Description	
1	Paper	-	Document	-	Background information do	ocument	
	-						
						-	
	_					- 2 - 2	-
						Sec.	
							2-Canada
				-			

	This is issued for Information	
Issued by	cation and return one copy as proof of receipt Sarah Baxter	
JG Afrika (Pty) Ltd Received by	Name & Signature Name & Signature	Date
	Name & Signature	Date



Tel: +27 41 390 8700 Fax: +27 41 363 1922

1st Floor Block 5 **Greenacres Office Park** Second Ave Newton Park 6045

> PO Box 27308 Greenacres 6057 South Africa

24 June 2016

Your Ref.: None

Our Ref.: 3688 / N2 Rehab

DEA Ref: Pending

NTABANKULU LOCAL MUNICIPALITY

PO Box 234

Ntabankulu

5730

ATTENTION: DIRECTOR: INFRASTRUCTURE PLANNING

Dear Sir / Madam,

NOTIFICATION: APPLICATION FOR ENVIRONMENTAL AUTHORISATION FOR THE PROPOSED REHABILITATION OF N2 (SECTION 20) BETWEEN MOUNT FRERE AND THE NGCWELENI RIVER BRIDGE, ALFRED NZO DISTRICT MUNICIPALITY, EASTERN CAPE PROVINCE

The above-mentioned project passes through portions of the Ntabankulu Local Municipality. As such, you, as the Director: Infrastructure Planning, have been identified as a key stakeholder in the application for Environmental Authorisation.

Please find enclosed a Background Information Document, providing details of the proposed project, as well as inviting initial comments thereon. Your input in this regard would be greatly appreciated. Please ensure that your comments reach the undersigned EAP by no later than 24 July 2016.

Please contact the undersigned should you have any additional queries.

Thank you in advance for your participation.
Yours faithfully
Sarah Baxter (Pr.Sci.Nat) Environmental Scientist JG AFRIKA (PTY) LTD

JG Afrika (Pty) Ltd.



Transmittal Advice

Form 212.1 Pov.1:

						1 0111	1010.1 1(64 1
Tel: Fax:	(041) 39 (041) 36		P.: Gr		Port Elizabeth P.O. Box 27308 Greenacres, Port Elizabeth	Mail Express Airmail	X
Email: portelizabeth@jgafrika.com					6057	For Delivery For Collection	
то		NTABANKULU LOC. MU	JNICIPALITY		Date	24-Jun-16	
For Atte	ention	Director: Infrastructure Planning			-		
	3688	BASIC ASSESSMENT	FOR THE RE		HE N2 FREEEWAY GCWELE	BETWEEN MOUN	T FRERE
Project I		Project Description					
No.& type	e of copies	Document Number	Туре	Rev		Description	
1	Paper	-	Document	-	Background information d	ocument	
				-			
				1			
			 				
					N. 25		
				,			
				 			
						77.00%	
				1			

This is issued for Information

Please sign this transmittal not	ification and return one copy as proof of receipt	
Issued by	Sarah Baxter	24/06/2016
JG Afrika (Pty) Ltd	Name & Signature	Date
Received by		
	Name & Signature	Date



Tel: +27 41 390 8700 Fax: +27 41 363 1922

1st Floor Block 5 **Greenacres Office Park** Second Ave Newton Park 6045

> PO Box 27308 Greenacres 6057 South Africa

24 June 2016

Your Ref.: None

Our Ref.: 3688 / N2 Rehab

DEA Ref: Pending

NTABANKULU LOCAL MUNICIPALITY

PO Box 234

Ntabankulu

5730

ATTENTION: Ward 11 Councillor

Dear Sir / Madam,

NOTIFICATION: APPLICATION FOR ENVIRONMENTAL AUTHORISATION FOR THE PROPOSED REHABILITATION OF N2 (SECTION 20) BETWEEN MOUNT FRERE AND THE NGCWELENI RIVER BRIDGE, ALFRED NZO DISTRICT MUNICIPALITY, EASTERN CAPE PROVINCE

The above-mentioned project passes through a portion of Ward 11 of the Ntabankulu Local Municipality. As such, you, as the Councillor and representative of Ward 11, have been identified as a key stakeholder in the application for Environmental Authorisation.

Please find enclosed a Background Information Document, providing details of the proposed project, as well as inviting initial comments thereon. Your input in this regard would be greatly appreciated. Please ensure that your comments reach the undersigned EAP by no later than 24 July 2016.

Please contact the undersigned should you have any additional queries.

Thank you in advance for your participation.
Yours faithfully
Sarah Baxter (Pr.Sci.Nat) Environmental Scientist JG AFRIKA (PTY) LTD

Transmittal Advice

JG Afrika (Pty) Ltd.

•					J	G Allika (Pt)	y) Lu.
=	JG	AFRIKA CE QUALITY INTEGRITY	Trans	smitta	al Advice		040.4.5
Tel: Fax: Email:	(041) 39 (041) 36 porteliz				Port Elizabeth P.O. Box 27308 Greenacres, Port Elizabeth 6057	Mail Express Airmail For Delivery For Collection	313.1 Rev 11
то		NTABANKULU LOC. MU	JNICIPALITY		Date	24-Jun-16	
For Attent	ion	Ward 11 Cllr			-		
36	88	BASIC ASSESSMENT	FOR THE REH		HE N2 FREEEWAY	BETWEEN MOUN	T FRERE
Project No.	e herewi	Project Description					
No.& type of	copies	Document Number	Туре	Rev		Description	
1	Paper	-	Document	-	Background information de	ocument	
_							
							1.00

This is issued for Information

Issued by	Sarah Baxter Baxter	24/06/2016
JG Afrika (Pty) Ltd	Name & Signature	Date
Received by		
	Name & Signature	Date



Tel: +27 41 390 8700 Fax: +27 41 363 1922

1st Floor Block 5 **Greenacres Office Park** Second Ave Newton Park 6045

> PO Box 27308 Greenacres 6057 South Africa

> > 24 June 2016

Your Ref.: None

Our Ref.: 3688 / N2 Rehab

DEA Ref: Pending

NTABANKULU LOCAL MUNICIPALITY

PO Box 234

Ntabankulu

5730

ATTENTION: Ward 12 Councillor

Dear Sir / Madam,

NOTIFICATION: APPLICATION FOR ENVIRONMENTAL AUTHORISATION FOR THE PROPOSED REHABILITATION OF N2 (SECTION 20) BETWEEN MOUNT FRERE AND THE NGCWELENI RIVER BRIDGE, ALFRED NZO DISTRICT MUNICIPALITY, EASTERN CAPE PROVINCE

The above-mentioned project passes through a portion of Ward 12 of the Ntabankulu Local Municipality. As such, you, as the Councillor and representative of Ward 12, have been identified as a key stakeholder in the application for Environmental Authorisation.

Please find enclosed a Background Information Document, providing details of the proposed project, as well as inviting initial comments thereon. Your input in this regard would be greatly appreciated. Please ensure that your comments reach the undersigned EAP by no later than 24 July 2016.

Please contact the undersigned should you have any additional queries.

Thank you in advance for your participation.
Yours faithfully
Sarah Baxter (Pr.Sci.Nat) Environmental Scientist JG AFRIKA (PTY) LTD

JGAFRIKA EXPERIENCE QUALITY INTEGRITY

JG Afrika (Pty) Ltd.

Transmittal Advice

14						Form	1313.1 Rev 11
Tel: Fax: Email:	(041) 390 (041) 363 porteliz	0-8730 3-1922 abeth@jgafrika.com			Port Elizabeth P.O. Box 27308 Greenacres, Port Elizabeth 6057	Mail Express Airmail For Delivery For Collection	×
то	-2-00)	NTABANKULU LOC. MU	INICIPALITY		Date	24-Jun-16	
For Atten	tion	Ward 12 Cllr			-		
36	688	BASIC ASSESSMENT	FOR THE RE		HE N2 FREEEWAY	BETWEEN MOUN	T FRERE
Project No		Project Description th the following					
No.& type of		Document Number	Туре	Rev		Description	
1	Paper	-	Document	_	Background information do	ocument	
					Duoisgibulia impiliation de	- Courterie	
	-						
				 		-	
					-	-	7-1-
	-						
				-			

This is issued for Information

Please sign this transmittal notification and re	eturn one copy as proof			
Issued by	Sarah Baxter	sharter.	24/06/2016	
JG Afrika (Pty) Ltd	Name & Signature		Date	
Received by				
	Name & Signature		Date	

From: Sarah Baxter

Sent: 24 June 2016 09:48

To: qxashini@andm.gov.za

Subject: NOTIFICATION_Application for Environmental Authorisation_Rehabilitation of N2

(Section 20)

Attachments: BID_Rehab of N2 .pdf

To whom it may concern,

RE: THE PROPOSED REHABILITATION AND UPGRADE OF NATIONAL ROUTE 2 (N2), SECTION 20, BETWEEN MOUNT FRERE AND THE NGCWELENI RIVER, ALFRED NZO DISTRICT MUNICIPALITY, EASTERN CAPE PROVINCE (DEA Ref: Pending)

The Alfred Nzo District Municipality has been identified as a key stakeholder and commenting authority for the above-mentioned project.

Please find attached a Background Information Document, providing details of the proposed project, as well as inviting initial comments thereon. Your input in this regard would be greatly appreciated. Please ensure that your comments reach the undersigned EAP by **no later than 24 July 2016**.

Please contact the undersigned should you have any additional queries.

Thank you in advance for your participation.

Kind regards, Sarah

Sarah Baxter Pr Sci Nat

Environmental Scientist Section Manager



Tel: +27 41 390 8700 • **Fax:** +27 41 363 1922

Email: baxters@jgafrika.com • **Web:** http://www.jgafrika.com

1st Floor, Block 5, Greenacres Office Park, Second Avenue, Newton Park, Port Elizabeth, 6045, South Africa

P.O. Box 27308, Greenacres, Port Elizabeth, Eastern Cape, 6057, South Africa

JG Afrika is a level 3 B-BBEE contributor and is ISO 9001:2008 certified for its full range of services Please consider the environment before printing this email Email Legal Notice: http://www.jaafrika.com/emailpolicy.pdf

Please note that Jeffares & Green has rebranded to JG Afrika

From:Microsoft OutlookTo:gxashini@andm.gov.zaSent:24 June 2016 09:50

Subject: Relayed: NOTIFICATION_Application for Environmental Authorisation_Rehabilitation

of N2 (Section 20)

Delivery to these recipients or groups is complete, but no delivery notification was sent by the destination server:

gxashini@andm.gov.za (gxashini@andm.gov.za)

Subject: NOTIFICATION_Application for Environmental Authorisation_Rehabilitation of N2 (Section 20)

APPENDIX E3

COMMENTS AND RESPONSES REPORT

IAP	COMMENT	RESPONSE
M.R. Dinga Assistant Director: Forestry Regulation and Support Department of Agriculture Forestry and Fisheries	 Assuming that the activities to be involved will not at any time trigger the disturbance of natural forests which would then necessitate the consideration of sections of the NFA 84 of 1998, which for now has not been mentioned throughout the document. 	It is not anticipated that the proposed development will require the disturbance of any natural forests occurring in the area. For this reason, no reference is made in the BID to the National Forests Act, 1998 (Act No. 84 of 1998).
27/06/2016	 Other than the suggestion above, the content of the document has been properly prepared and well documented. 	Noted and appreciated.
	The DAFF (Forestry Regulation and Support) is of the opinion that the authorization can be granted so that project can proceed since it is of national importance.	Noted and appreciated.

APPENDIX E4

PROOF OF WRITTEN NOTIFICATION OF AUTHORITIES AND ORGANS OF STATE

Written notification was, in line with Regulation 41(2)(b)(v) of GN R 982 of 4 December 2014, provided to the following Organs of State:

Authority/Organ of State	Contact person (Title, Name and Surname)
Department of Water and Sanitation (DWS)	Wilna Moolman Jack Landile Lizna Fourie Charon Russel
Eastern Cape Department of Economic Development Environmental Affairs and Tourism (DEDEAT): Alfred Nzo Region	Siyabulela Mtonjeni
Eastern Cape Provincial Heritage Resources Authority (ECPHRA)	Sello Mokhanya
National Department of Agriculture, Forestry and Fisheries: Indigenous Forests	Tozi Mjali
Eastern Cape Department of Agriculture and Rural Development	Raynald Dinga

Notification comprised of the provision of a Background Information Document (attached previously), which contained an invitation to submit initial comments on the proposed activity.

Copies of the emails sent, together with delivery notes and read receipts (when received) have been attached, as well as proof of postage (transmittal notice) when hard copies of the notification were sent.

From: Sarah Baxter
Sent: 24 June 2016 09:40

To: Moolman Wilna; Jack Landile (ELS); Fourie Lizna (ELS); russellc@dws.gov.za **Subject:** NOTIFICATION_Application for Environmental Authorisation_Rehabilitation of N2

(Section 20)

Attachments: BID_Rehab of N2 .pdf

To whom it may concern,

RE: THE PROPOSED REHABILITATION AND UPGRADE OF NATIONAL ROUTE 2 (N2), SECTION 20, BETWEEN MOUNT FRERE AND THE NGCWELENI RIVER, ALFRED NZO DISTRICT MUNICIPALITY, EASTERN CAPE PROVINCE (DEA Ref: Pending)

The Department of Water and Sanitation has been identified as a key stakeholder and commenting authority for the above-mentioned project.

Please find attached a Background Information Document, providing details of the proposed project, as well as inviting initial comments thereon. Your input in this regard would be greatly appreciated. Please ensure that your comments reach the undersigned EAP by **no later than 24 July 2016**.

Please contact the undersigned should you have any additional queries.

Thank you in advance for your participation.

Kind regards, Sarah

Sarah Baxter Pr Sci Nat

Environmental Scientist Section Manager



Tel: +27 41 390 8700 • **Fax:** +27 41 363 1922

Email: baxters@jgafrika.com • **Web:** http://www.jgafrika.com

1st Floor, Block 5, Greenacres Office Park, Second Avenue, Newton Park, Port Elizabeth, 6045, South Africa
P.O. Box 27308, Greenacres, Port Elizabeth, Eastern Cape, 6057, South Africa

JG Afrika is a level 3 B-BBEE contributor and is ISO 9001:2008 certified for its full range of services Please consider the environment before printing this email Email Legal Notice: http://www.jgafrika.com/emailpolicy.pdf

Please note that Jeffares & Green has rebranded to JG Afrika

From: Microsoft Outlook

To: Moolman Wilna; Jack Landile (ELS); Fourie Lizna (ELS); russellc@dws.gov.za

Sent: 24 June 2016 09:40

Subject: Relayed: NOTIFICATION_Application for Environmental Authorisation_Rehabilitation

of N2 (Section 20)

Delivery to these recipients or groups is complete, but no delivery notification was sent by the destination server:

Moolman Wilna (Moolman W@dws.gov.za)

Jack Landile (ELS) (JackL@dws.gov.za)

Fourie Lizna (ELS) (FourieL4@dws.gov.za)

russellc@dws.gov.za (russellc@dws.gov.za)

Subject: NOTIFICATION_Application for Environmental Authorisation_Rehabilitation of N2 (Section 20)

From: Jack Landile (ELS) <JackL@dws.gov.za>

Sent: 24 June 2016 10:18

To: Sarah Baxter

Subject: Read: NOTIFICATION_Application for Environmental Authorisation_Rehabilitation of

N2 (Section 20)

Attachments: Read: NOTIFICATION_Application for Environmental Authorisation_Rehabilitation of

N2 (Section 20)

DISCLAIMER: This message and any attachments are confidential and intended solely for the addressee. If you have received this message in error, please notify the system manager/sender. Any unauthorized use, alteration or dissemination is prohibited. The Department of Water and Sanitation further accepts no liability whatsoever for any loss, whether it be direct, indirect or consequential, arising from this e-mail, nor for any consequence of its use or storage.

From: Sarah Baxter
Sent: 24 June 2016 09:44

To: siyabulela.mtonjeni@deaet.ecape.gov.za

Subject: NOTIFICATION_Application for Environmental Authorisation_Rehabilitation of N2

(Section 20)

Attachments: BID_Rehab of N2 .pdf

To whom it may concern,

RE: THE PROPOSED REHABILITATION AND UPGRADE OF NATIONAL ROUTE 2 (N2), SECTION 20, BETWEEN MOUNT FRERE AND THE NGCWELENI RIVER, ALFRED NZO DISTRICT MUNICIPALITY, EASTERN CAPE PROVINCE (DEA Ref: Pending)

The Eastern Cape Department of Economic Development, Environmental Affairs and Tourism: Alfred Nzo Region has been identified as a key stakeholder and commenting authority for the above-mentioned project.

Please find attached a Background Information Document, providing details of the proposed project, as well as inviting initial comments thereon. Your input in this regard would be greatly appreciated. Please ensure that your comments reach the undersigned EAP by **no later than 24 July 2016**.

Please contact the undersigned should you have any additional queries.

A hard copy of this document has been posted to your office.

Thank you in advance for your participation.

Kind regards, Sarah

Sarah Baxter Pr Sci Nat

Environmental Scientist Section Manager



Tel: +27 41 390 8700 • **Fax:** +27 41 363 1922

Email: baxters@jgafrika.com • **Web:** http://www.jgafrika.com

1st Floor, Block 5, Greenacres Office Park, Second Avenue, Newton Park, Port Elizabeth, 6045, South Africa

P.O. Box 27308, Greenacres, Port Elizabeth, Eastern Cape, 6057, South Africa

JG Afrika is a level 3 B-BBEE contributor and is ISO 9001:2008 certified for its full range of services Please consider the environment before printing this email Email Legal Notice: http://www.jgafrika.com/emailpolicy.pdf

Please note that Jeffares & Green has rebranded to JG Afrika

From: Microsoft Outlook

To: siyabulela.mtonjeni@deaet.ecape.gov.za

Sent: 24 June 2016 09:44

Subject: Relayed: NOTIFICATION_Application for Environmental Authorisation_Rehabilitation

of N2 (Section 20)

Delivery to these recipients or groups is complete, but no delivery notification was sent by the destination server:

siyabulela.mtonjeni@deaet.ecape.gov.za (siyabulela.mtonjeni@deaet.ecape.gov.za)

Subject: NOTIFICATION_Application for Environmental Authorisation_Rehabilitation of N2 (Section 20)





Tel: +27 41 390 8700 Fax: +27 41 363 1922

1st Floor Block 5 Greenacres Office Park Second Ave Newton Park 6045

> PO Box 27308 Greenacres 6057 South Africa

> > 24 June 2016

DEPARTMENT OF ECONOMIC DEVELOPMENT ENVIRONMENTAL AFFAIRS AND TOURISM

Alfred Nzo Region

Your Ref.: None

DEA Ref: Pending

Our Ref.: 3688 / N2 Rehab

Private Bag X3513

Kokstad

4700

ATTENTION: REGIONAL MANAGER

Dear Sir,

NOTIFICATION: APPLICATION FOR ENVIRONMENTAL AUTHORISATION FOR THE PROPOSED REHABILITATION OF N2 (SECTION 20) BETWEEN MOUNT FRERE AND THE NGCWELENI RIVER BRIDGE, ALFRED NZO DISTRICT MUNICIPALITY, EASTERN CAPE PROVINCE

The Department of Economic Development Environmental Affairs and Tourism has been identified as a key stakeholder and commenting authority for the above-mentioned project.

Please find enclosed a Background Information Document, providing details of the proposed project, as well as inviting initial comments thereon. Your input in this regard would be greatly appreciated. Please ensure that your comments reach the undersigned EAP by **no later than 24 July 2016**.

Please contact the undersigned should you have any additional queries.

Thank you in advance for your participation.
Yours faithfully
Sarah Baxter (Pr.Sci.Nat) Environmental Scientist JG AFRIKA (PTY) LTD

Transmittal Advice

JG Afrika (Pty) Ltd.

13.1 Rev 11

A.						For	m 313.1 Rev 1
Tel; Fax: Email:	(041) 39 (041) 36 porteliz				Port Elizabeth P.O. Box 27308 Greenacres, Port Elizabeth 6057	Mail Express Airmail For Delivery For Collection	X
то		DEPARTMENT OF ECO			Date	24-Jun-16	
For Atte	ntion	The Municipal Manager					
3	3688	BASIC ASSESSMENT	FOR THE RE		HE N2 FREEEWAY	BETWEEN MOUN	NT FRERE
Project N		Project Description ith the following					
No.& type	of copies	Document Number	Туре	Rev		Description	
1	Paper	-	Document	-	Background information	document	7500

This is issued for Information

	Tino io ioodea ioi information	
Please sign this transmittal not	tification and return one copy as proof of receipt	
Issued by	Sarah Baxter AAAC	24/06/2016
JG Afrika (Pty) Ltd	Name & Signature	Date
Received by		
	Name & Signature	Date

From: Sarah Baxter
Sent: 24 June 2016 09:50

To: smokhanya@ecphra.org.za

Subject: NOTIFICATION_Application for Environmental Authorisation_Rehabilitation of N2

(Section 20)

Attachments: BID_Rehab of N2 .pdf

To whom it may concern,

RE: THE PROPOSED REHABILITATION AND UPGRADE OF NATIONAL ROUTE 2 (N2), SECTION 20, BETWEEN MOUNT FRERE AND THE NGCWELENI RIVER, ALFRED NZO DISTRICT MUNICIPALITY, EASTERN CAPE PROVINCE (DEA Ref: Pending)

The Eastern Cape Provincial Heritage Resources Authority has been identified as a key stakeholder and commenting authority for the above-mentioned project.

Please find attached a Background Information Document, providing details of the proposed project, as well as inviting initial comments thereon. Your input in this regard would be greatly appreciated. Please ensure that your comments reach the undersigned EAP by **no later than 24 July 2016**.

A copy of this document has also been lodged on the SAHRIS system.

Please contact the undersigned should you have any additional queries.

Thank you in advance for your participation.

Kind regards, Sarah

Sarah Baxter Pr Sci Nat

Environmental Scientist Section Manager



Tel: +27 41 390 8700 • **Fax**: +27 41 363 1922

Email: baxters@jgafrika.com • **Web:** http://www.jgafrika.com

1st Floor, Block 5, Greenacres Office Park, Second Avenue, Newton Park, Port Elizabeth, 6045, South Africa

P.O. Box 27308, Greenacres, Port Elizabeth, Eastern Cape, 6057, South Africa

JG Afrika is a level 3 B-BBEE contributor and is ISO 9001:2008 certified for its full range of services Please consider the environment before printing this email Email Legal Notice: http://www.jgafrika.com/emailpolicy.pdf

Please note that Jeffares & Green has rebranded to JG Afrika

From: Microsoft Outlook

To: smokhanya@ecphra.org.za

Sent: 24 June 2016 09:50

Subject: Relayed: NOTIFICATION_Application for Environmental Authorisation_Rehabilitation

of N2 (Section 20)

Delivery to these recipients or groups is complete, but no delivery notification was sent by the destination server:

smokhanya@ecphra.org.za (smokhanya@ecphra.org.za)

Subject: NOTIFICATION_Application for Environmental Authorisation_Rehabilitation of N2 (Section 20)

From: Sarah Baxter
Sent: 24 June 2016 09:52

To: tozim@daff.gov.za; mziwethembad@daff.gov.za

Subject: NOTIFICATION_Application for Environmental Authorisation_Rehabilitation of N2

(Section 20)

Attachments: BID_Rehab of N2 .pdf

To whom it may concern,

RE: THE PROPOSED REHABILITATION AND UPGRADE OF NATIONAL ROUTE 2 (N2), SECTION 20, BETWEEN MOUNT FRERE AND THE NGCWELENI RIVER, ALFRED NZO DISTRICT MUNICIPALITY, EASTERN CAPE PROVINCE (DEA Ref: Pending)

The Department of Agriculture, Forestry and Fisheries has been identified as a key stakeholder and commenting authority for the above-mentioned project.

Please find attached a Background Information Document, providing details of the proposed project, as well as inviting initial comments thereon. Your input in this regard would be greatly appreciated. Please ensure that your comments reach the undersigned EAP by **no later than 24 July 2016**.

Please contact the undersigned should you have any additional queries.

Thank you in advance for your participation.

Kind regards, Sarah

Sarah Baxter Pr Sci Nat

Environmental Scientist Section Manager



Tel: +27 41 390 8700 • Fax: +27 41 363 1922

Email: baxters@jgafrika.com • Web: http://www.jgafrika.com

1st Floor, Block 5, Greenacres Office Park, Second Avenue, Newton Park, Port Elizabeth, 6045, South Africa

P.O. Box 27308, Greenacres, Port Elizabeth, Eastern Cape, 6057, South Africa

JG Afrika is a level 3 B-BBEE contributor and is ISO 9001:2008 certified for its full range of services Please consider the environment before printing this email Email Legal Notice: http://www.jaafrika.com/emailpolicy.pdf

Please note that Jeffares & Green has rebranded to JG Afrika

From: MziwethembaD < MziwethembaD@daff.gov.za>

To: Sarah Baxter

Sent: 24 June 2016 14:37

Subject: Read: NOTIFICATION_Application for Environmental Authorisation_Rehabilitation of

N2 (Section 20)

Your message

To:

Subject: NOTIFICATION_Application for Environmental Authorisation_Rehabilitation of N2 (Section 20)

Sent: Friday, June 24, 2016 2:39:50 PM (UTC+02:00) Harare, Pretoria

was read on Friday, June 24, 2016 2:36:44 PM (UTC+02:00) Harare, Pretoria.

APPENDIX E5

LIST OF REGISTERED INTERESTED AND AFFECTED PARTIES

3688 - Rehabilitation of N2 Freeway

NAME	ORGANISATION	TEL	FAX	CELL	EMAIL	ADDRESS
Wilna Moolman	DWA	012 336 7557	012 323 0321	082 804 2830	moolmanw@dwa.gov.za	Private Bag X313, Pretoria, 0001
Jack Landile	DWA				JackL@dwa.gov.za	
Lizna Fourie	DWA				FourieL4@dwa.gov.za	
Charon Russell	DWA				russellc@dwa.gov.za	
Siyabulela Mtonjeni	EC DEDEAT - Maluti	039 256 0282		082 046 2095	siyabulela.mtonjeni@deaet.ecape.gc	v.za
Tobela Nota	Municipal Manager - Umzimvubu Local Municipality	039 255 6000	039 255 0167	082 467 3674	tobela.nota@yahoo.com	PO Box 53, Umzimvubu 3297; 813 Main Road, Mount Frere
S.P. Ntonga	Manager - Infrastructure and Planning - Umzimvubu Local Municipality	039 255 0959			sntonga@gmail.com	PO Box 53, Umzimvubu 3297; 813 Main Road, Mount Frere
Cllr M. Jojo	Ward 8					PO Box 53, Umzimvubu 3297; 813 Main Road, Mount Frere
Cllr Z.J. Mendu	Ward 9					PO Box 53, Umzimvubu 3297; 813 Main Road, Mount Frere
Cllr N. Gogela	Ward 11					PO Box 53, Umzimvubu 3297; 813 Main Road, Mount Frere
Cllr S.Mankanku	Ward 17					PO Box 53, Umzimvubu 3297; 813 Main Road, Mount Frere
Cllr N.L. Xezu	Ward 18					PO Box 53, Umzimvubu 3297; 813 Main Road, Mount Frere
Cllr S. Nogcantsi	Ward 27					

Mr S. Tantsi	Municipal Manager - Ntabankulu Local Municipality	039 258 0056	039 258 0173	076 412 0002	stantsi@ntabankulu.gov.za	PO Box 234, Ntabankulu, 5730; 85 Main Streetn Ntabankulu
Ms Qotoyi	Director: Infrastructure Planning					PO Box 234, Ntabankulu, 5730; 85 Main Streetn Ntabankulu
	Ward 11					
	Ward 12					
Mr Mzubasi Silinga	Municipal Manager - Alfred Nzo District Municipality	039 254 5009	039 254 0343		gxashini@andm.gov.za	Private Bag X511, Mount Ayliff, 4735; Erf 1400, Ntsizwa Street, Mount Ayliff
Sello Mokhanya	Eastern Cape Provincial Heritage Reources Authority	043 642 2811	043 642 2812		smokhanya@ecphra.org.za	PO Box 16208, Amathole Valley, 5616
T Mjali	Department of Agriculture Forestry and Fisheries	012 309 5716	012 309 5837		<u>ToziM@daff.gov.za</u>	
Raynald Dinga	Eastern Cape Department of Agriculture and Rural Development	041 501 0733			MziwethembaD@daff.gov.za	Private Bax X0040, Bhisho, 5605

APPENDIX E6

COPIES OF CORRESPONDENCE AND MINUTES OF MEETINGS HELD

To date, correspondence has been received from:

• EC DAFF – Mr M.R. Dinga



Private Bag X5296, MTHATHA
PRD II Building, Sutherland & Durham St

Tel: 047-505 6421, Fax: 047-531 2831 Cell: 082 317 3654 Enquiries: Dinga M R. E-mail: MziwethembaD@daff.gov.za

2016/06/27

JG Afrika (Pty) Ltd 1_{st} Floor, Block 5, Greenacres Office Park Newton Park, Port Elizabeth, 6045 P.O. Box 27308, Greenacres, 6057 Phone (041) 390 8700 Fax (041) 363 19

Attention: Miss/Mrs Sarah Baxter

Dear Sir/Madam,

Re: COMMENTS TO BID FOR THE PROPOSED REHABILITATION AND UPGRADE OF N2 SECTION 20 BETWEEN MOUNT FRERE AND NGCWELENI RIVER IN ANDM (EASTERN CAPE)

Having read the BID for the proposed project in the Alfred Ndzo DM my comment are as follows:

Assuming that the activities to be involved will not at any time trigger the disturbance of natural forests which would then necessitate the consideration of sections of the NFA 84 of 1998, which for now has not been mentioned throughout the document.

Other than the suggestion above, the content of the document has been properly prepared and well documented.

The DAFF (Forestry Regulation and Support) is of the opinion that the authorization can be granted so that project can proceed since it is of national importance.

Yours

M.R. Dinga

Assistant Director (Forestry Regulation and Support)