
# **AVIFAUNAL IMPACT ASSESSMENT: SCOPING**

## **Angora Wind Farm, Northern Cape Province (WEF1)**



September 2021

AFRIMAGE Photography (Pty) Ltd t/a:

Chris van Rooyen Consulting

VAT#: 4580238113

email: vanrooyen.chris@gmail.com

Tel: +27 (0)82 4549570 cell

1

#### **EXECUTIVE SUMMARY**

Great Karoo Renewable Energy (Pty) Ltd is proposing the development of a commercial wind farm and associated infrastructure on a site located approximately 35km south-west of Richmond and 80km south-east of Victoria West, within the Ubuntu Local Municipality and the Pixley Ka Seme District Municipality in the Northern Cape Province. The project is planned as part of a larger cluster of renewable energy projects, which include three (3) 100MW PV facilities (known as the Moriri Solar PV, Kwana Solar PV, and Nku Solar PV), an additional 140MW Wind Energy Facility (known as the Merino Wind Farm), as well as grid connection infrastructure connecting the renewable energy facilities to the existing Eskom Gamma Substation.

A preferred project site with an extent of ~29 909ha and a development area of ~4 544ha within the project site has been identified by Great Karoo Renewable Energy (Pty) Ltd as a technically suitable area for the development of the Angora Wind Farm with a contracted capacity of up to 140MW that can accommodate up to 45 turbines. The development area consists of the four (4) affected properties, which include:

- Portion 11 of Farm Gegundefontein 53
- Portion 0 of Farm Vogelstruisfontein 84
- Portion 1 of Farm Rondavel 85
- Portion 0 of Farm Rondavel 85

The Angora Wind Farm project site is proposed to accommodate the following infrastructure, which will enable the wind farm to supply a contracted capacity of up to 140MW:

- Up to 45 wind turbines with a maximum hub height of up to 170m. The tip height of the turbines will be up to 250m.
- Concrete turbine foundations to support the turbine hardstands.
- Inverters and transformers.
- Temporary laydown areas which will accommodate storage and assembly areas.
- Cabling between the turbines, to be laid underground where practical.
- A temporary concrete batching plant.
- 33/132kV onsite facility substation.
- Underground cabling from the onsite substation to the 132kV collector substation.
- Electrical and auxiliary equipment required at the collector substation that serves that wind energy facility, including switchyard/bay, control building, fences, etc.
- Battery Energy Storage System (BESS).
- Access roads and internal distribution roads.
- Site offices and maintenance buildings, including workshop areas for maintenance and storage.

The wind farm is proposed in response to the identified objectives of the national and provincial government and local and district municipalities to develop renewable energy facilities for power generation purposes. It is the developer's intention to bid the Angora Wind Farm under the Department of Mineral Resources and Energy's (DMRE's) Renewable Energy Independent Power Producer Procurement (REIPPP) Programme, with the aim of evacuating the generated power into the national grid. This will aid in the diversification and stabilisation of the country's electricity supply, in line with the objectives of the Integrated Resource Plan (IRP) with the Angora Wind Farm set to inject up to 140MW into the national grid.

The SABAP2 data indicates that a total of 165 bird species could potentially occur within the broader area – Appendix 1 provides a comprehensive list of all the species. Of these, 24 species are classified as priority species (see definition of priority species in section 4) and 12 of these are South African Red List species. Of the priority species, 17 are likely to occur regularly in the development area.

## Summarised scoping level assessment of the anticipated impacts

Impact	Nature of Impact	Extent of Impact	Significance (pre-mitigation)	No-Go Areas	Mitigation measures
During construction: Displacement due to disturbance associated with the construction of the wind turbines and associated infrastructure.	It is inevitable that a measure of displacement will take place for all priority species during the construction phase, due to the disturbance factor associated with the construction activities. This is likely to affect ground nesting species the most, as this could temporarily disrupt their reproductive cycle. Species which fall in this category are Ludwig's Bustard, Blue Crane, Karoo Korhaan, Northern Black Korhaan and Spotted Eagle-Owl. Some raptors might also be affected, e.g, Greater Kestrel which often breeds on crow nests which have been constructed on wind pumps. Some species might be able to recolonise the area after the completion of the construction phase, but for some species this might only be partially the case, resulting in lower densities than before once the WEF is operational, due to the disturbance factor of the operational turbines. In summary, the following species could be impacted by disturbance during the construction phase: Blue Crane, Karoo Korhaan, Ludwig's Bustard, Northern Black Korhaan, Spotted Eagle-Owl and Greater Kestrel.	Local	High	No avifaunal no-go areas were determined necessary for the mitigation of this anticipated impact.	Construction activity should be restricted to the immediate footprint of the infrastructure as far as possible.  Access to the remainder of the site should be strictly controlled to prevent unnecessary disturbance of priority species.  Measures to control noise and dust should be applied according to current best practice in the industry.
During construction: Displacement of priority species due to habitat transformation associated with construction of the wind turbines and associated infrastructure.	The network of roads is likely to result in significant habitat fragmentation, and it could have an effect on the density of several species, particularly larger terrestrial species such as Ludwig's Bustard, Blue Crane, Northern Black Korhaan and Karoo Korhaan. Given the expected density of the proposed turbine layout and associated road infrastructure, it is not expected that any priority species will be permanently displaced from the	Local	Low	No avifaunal no-go areas were determined necessary for the mitigation of this anticipated impact.	Maximum use should be made of existing access roads and the construction of new roads should be kept to a minimum.  The mitigation measures proposed by the vegetation specialist, including rehabilitation,

	development site. The building infrastructure and substations will all be situated in the same habitat, i.e., Karoo scrub. The habitat is not particularly sensitive, as far as avifauna is concerned, therefore the impact of the habitat transformation will be low given the extent of available habitat and the small size of the footprint. In summary, the following species are likely to be affected by habitat transformation: Blue Crane, Karoo Korhaan, Northern Black Korhaan, Ludwig's Bustard.				must be strictly implemented.
During operation: Mortality of priority species due to collisions with wind turbines.	The proposed development will pose a collision risk to several priority species which could occur regularly at the site. Species exposed to this risk are large terrestrial species i.e., mostly bustards such as Karoo Korhaan, Northern Black Korhaan, Ludwig's Bustard, and Blue Crane, although bustards and cranes generally seem to be not as vulnerable to turbine collisions as was originally anticipated (Ralston-Paton & Camagu 2019). Soaring priority species, i.e., species such as Tawny Eagle, Cape Vulture, Martial Eagle, Pale Chanting Goshawk, Lanner Falcon, Booted Eagle, Verreaux's Eagle, Greater Kestrel and Black Stork are most at risk of all the priority species likely to occur at the project site. In summary, the following priority species could be at risk of collisions with the turbines: African Fish Eagle, African Harrier-Hawk, Black Harrier, Black Stork, Black-winged Kite, Blue Crane, Booted Eagle, Common Buzzard, Greater Flamingo, Greater Kestrel, Jackal Buzzard, Karoo Korhaan, Lanner Falcon, Lesser Kestrel, Ludwig's Bustard, Martial Eagle, Northern Black Korhaan, Pale Chanting Goshawk, Secretarybird, Spotted Eagle-Owl, Tawny Eagle, Verreaux's Eagle, Western Barn Owl and Cape Vulture.	Local	High	A 3.7km No-Go zone should be implemented around the Verreaux's Eagle (FPVE3) nest at (-31.425449° 23.702398°).  A 750m No-Go zone should be implemented around the Jackal Buzzard nest at (-31.453311° 23.679073°)  An 800m turbine exclusion zone should be implemented at the large dam situated at -31.463982° 23.653370°  A 200m turbine exclusion zone should be implemented around the following boreholes: -31.440357° 23.652781° -31.455040° 23.701173° -31.471173° 23.709321° -31.462194° 23.727307° -31.493728° 23.682023°	It is recommended that suitable pro-active mitigation be implemented at all turbines within a 5.2 km radius around all Verreaux's Eagle nests during daylight hours, once the wind farm commences with operations, to reduce the risk of collisions of Verreaux's Eagles with the turbines. Suitable pro-active mitigation measures should be selected prior to commencement of operation, informed by best-available information at the time of implementation.  All infilling for road construction should be compacted and all lose rock piles at the base or periphery of such infilling should be covered and packed down so as to eliminate all potential crevices and shelter for small mammals such as

				-31.487559° 23.722568° -31.486654° 23.727702°	Rock Hyraxes (the primary source of food for the Verreaux's Eagles).  Live-bird monitoring and carcass searches should be implemented in the operational phase, as per the most recent edition of the Best Practice Guidelines at the time (Jenkins et al. 2015) to assess collision rates.  If estimated annual collision rates indicate unacceptable mortality levels of priority species, i.e., if it exceeds the mortality threshold determined by the avifaunal specialist after consultation with other avifaunal specialists and BirdLife South Africa, additional measures will have to be implemented which could include shut down on demand or other proven mitigation measures.
During operation: Mortality of priority species due to electrocution on the medium voltage internal reticulation network	While the intention is to place the medium voltage reticulation network underground where possible, there are areas where the lines might have to run above ground, for technical reasons. In these instances, the poles could potentially pose an electrocution risk to raptors. In summary, the following priority species are expected to be vulnerable to electrocution: Spotted Eagle-Owl, Greater Kestrel, Pale Chanting Goshawk, Jackal Buzzard, Martial Eagle, Tawny Eagle, Verreaux's Eagle, African	Regional	High	No avifaunal no-go areas were determined necessary for the mitigation of this anticipated impact.	A raptor -friendly pole design must be used, and the pole design must be approved by the avifaunal specialist.

	Fish Eagle, African Harrier-Hawk, Black Stork, Black-winged Kite, Booted Eagle, Common Buzzard, Lanner Falcon, Lesser Kestrel, Western Barn Owl and Cape Vulture.				
During operation: Mortality of priority species due to collisions with the medium voltage internal reticulation network	While the intention is to place the majority of the medium voltage reticulation network underground at the wind farm, there are areas where the lines will run above ground. Priority species which most at risk of collisions with the medium voltage powerlines are the following: Black Stork, Blue Crane, Karoo Korhaan, Northern Black Korhaan, Ludwig's Bustard, Greater Flamingo, Secretarybird.	Regional	High	No reticulation lines should be constructed within 300m of the large dam at -31.463982° 23.653370°.	All internal medium voltage lines must be marked with Eskom approved Bird Flight Diverters according to the Eskom standard.

#### **Environmental sensitivities**

The following specific environmental sensitivities were identified from an avifaunal perspective:

## • Large dams: 800m turbine No-Go zone

Surface water in this semi-arid habitat is crucially important for priority avifauna and many non-priority species. It is important to leave open space with no turbines for birds to access and leave the surface water area unhindered. Blue Cranes are also likely to at times roost in the larger dams and could fly in and out of these areas before dawn / after dusk which further necessitates a sufficient buffer around the dams.

#### • Boreholes: 200m turbine No-Go zone

Surface water in this semi-arid habitat is crucially important for priority avifauna and many non-priority species. It is important to leave open space with no turbines for birds to access and leave the surface water area unhindered.

#### Verreaux's Eagle nest: 3.7km all infrastructure No-Go zone and 5.2km medium sensitivity zone

A 3.7km infrastructure free buffer zone must be implemented around the Verreaux's Eagle (SA status: Vulnerable) nest at -31.425449° 23.702398°. This is to reduce the collision risk. It is recommended that suitable pro-active mitigation be implemented at all turbines within a 5.2 km radius around the Verreaux's Eagle nest during daylight hours, once the wind farm commences with operations, to reduce the risk of collisions of Verreaux's Eagles with the turbines. Suitable pro-active mitigation measures should be selected prior to commencement of operation, informed by best-available information at the time of implementation.

#### • Jackal Buzzard nest: 750m No-Go zone

A 750m No-Go zone should be implemented around the Jackal Buzzard nest at (-31.453311° 23.679073°) to reduce the risk of collisions.

See Figure below for the avifaunal sensitivities identified from a wind energy perspective.

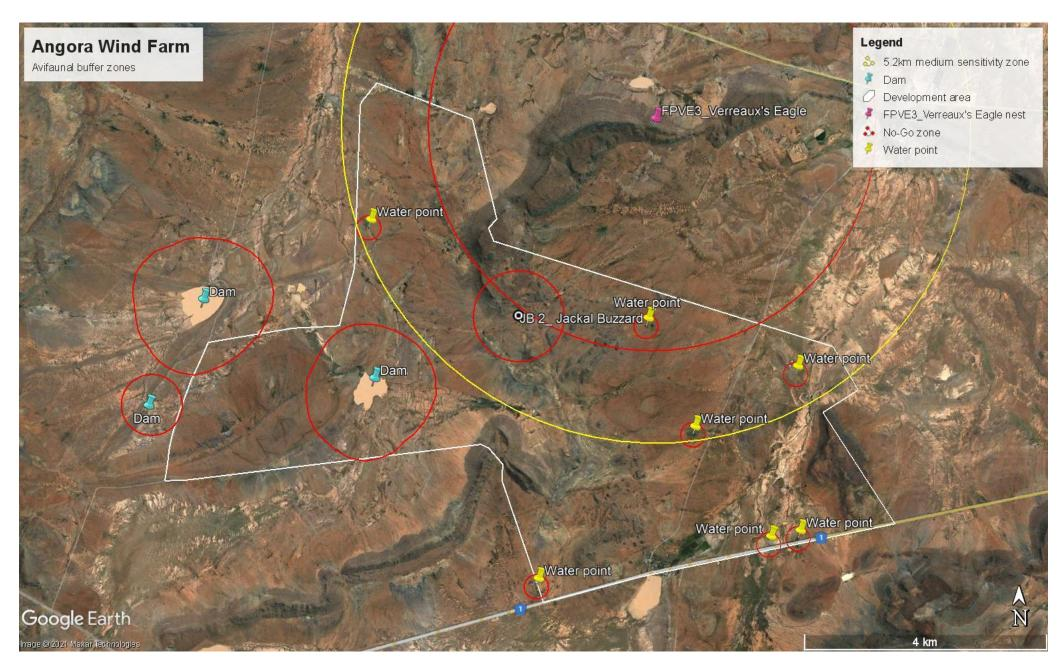


Figure 1: Avifaunal sensitivities (PV solar) at the Angora Wind Farm and associated infrastructure.

## **PRELIMINARY CONCLUSIONS**

The proposed 140 MW Angora Wind Farm will have an anticipated high and low pre-mitigation negative impact	on
priority avifauna, which is expected to be reduced to medium and low with appropriate mitigation. No fatal flaws a	are
expected to be discovered during the investigations.	

\_\_\_\_\_

## **CONTENTS**

1.	. 11	NTRODUCTION	13
2	Р	PROJECT SCOPE	16
3	C	DUTLINE OF METHODOLOGY AND INFORMATION REVIEWED	16
4		ASSUMPTIONS AND LIMITATIONS	
5	L	_EGISLATIVE CONTEXT	18
_		AGREEMENTS AND CONVENTIONS	
		NATIONAL LEGISLATION	
	5.3	PROVINCIAL LEGISLATION	20
6	В	BASELINE ASSESSMENT	20
	6.1	IMPORTANT BIRD AREAS	20
	6.2	DFFE NATIONAL SCREENING TOOL	20
	6.3	PROTECTED AREAS	21
	6.4		
	6.5	BIRD HABITAT	22
7	A	AVIFAUNA IN THE DEVELOPMENT AREA	23
	7.1	SOUTH AFRICAN BIRD ATLAS PROJECT 2	23
8	II	MPACT ASSESSMENT	25
		COLLISION MORTALITY ON WIND TURBINES	
		DISPLACEMENT DUE TO DISTURBANCE	
		DISPLACEMENT DUE TO HABITAT LOSS	
		ELECTROCUTION ON THE MEDIUM VOLTAGE NETWORK	
		COLLISIONS WITH THE MEDIUM VOLTAGE NETWORK	
9		MPACT RATING	
	9.1	ENVIRONMENTAL SENSITIVITIES	39
10	0 E	EIA PHASE	40
1	1 P	PRELIMINARY CONCLUSIONS	41
1:	2 R	REFERENCES	41
Α	PPEI	NDIX 1: SABAP 2 SPECIES LIST FOR THE BROADER AREA	47
Α	PPEI	NDIX 2: HABITAT FEATURES AT THE PROJECT SITE	51
٨	חחבי	NDIV 2. DDE CONSTRUCTION MONITORING	E 4

#### **DETAILS OF THE SPECIALIST**

#### **Chris van Rooyen (Bird Specialist)**

Chris has 22 years' experience in the management of wildlife interactions with electricity infrastructure. He was head of the Eskom-Endangered Wildlife Trust (EWT) Strategic Partnership from 1996 to 2007, which has received international acclaim as a model of co-operative management between industry and natural resource conservation. He is an acknowledged global expert in this field and has worked in South Africa, Namibia, Botswana, Lesotho, New Zealand, Texas, New Mexico and Florida. Chris also has extensive project management experience and has received several management awards from Eskom for his work in the Eskom-EWT Strategic Partnership. He is the author of 15 academic papers (some with co-authors), co-author of two book chapters and several research reports. He has been involved as ornithological consultant in numerous power line and wind generation projects. Chris is also co-author of the Best Practice for Avian Monitoring and Impact Mitigation at Wind Development Sites in Southern Africa, which is currently (2016) accepted as the industry standard. Chris also works outside the electricity industry and had done a wide range of bird impact assessment studies associated with various residential and industrial developments.

#### Albert Froneman (Bird and GIS Specialist)

Albert has an M. Sc. in Conservation Biology from the University of Cape Town and started his career in the natural sciences as a Geographic Information Systems (GIS) specialist at Council for Scientific and Industrial Research (CSIR). In 1998, he joined the Endangered Wildlife Trust where he headed up the Airports Company South Africa – EWT Strategic Partnership, a position he held until he resigned in 2008 to work as a private ornithological consultant. Albert's specialist field is the management of wildlife, especially bird related hazards at airports. His expertise is recognized internationally; in 2005 he was elected as Vice Chairman of the International Bird Strike Committee. Since 2010, Albert has worked closely with Chris van Rooyen in developing a protocol for pre-construction monitoring at wind energy facilities, and he is currently jointly coordinating pre-construction monitoring programmes at several wind farm facilities. Albert also works outside the electricity industry and had done a wide range of bird impact assessment studies associated with various residential and industrial developments.

#### 1. INTRODUCTION

Great Karoo Renewable Energy (Pty) Ltd is proposing the development of a commercial wind farm and associated infrastructure on a site located approximately 35km south-west of Richmond and 80km south-east of Victoria West, within the Ubuntu Local Municipality and the Pixley Ka Seme District Municipality in the Northern Cape Province. The project is planned as part of a larger cluster of renewable energy projects, which include three (3) 100MW PV facilities (known as the Moriri Solar PV, Kwana Solar PV, and Nku Solar PV), an additional 140MW Wind Energy Facility (known as the Merino Wind Farm), as well as grid connection infrastructure connecting the renewable energy facilities to the existing Eskom Gamma Substation.

A preferred project site with an extent of ~29 909ha and a development area of ~4 544ha within the project site has been identified by Great Karoo Renewable Energy (Pty) Ltd as a technically suitable area for the development of the Angora Wind Farm with a contracted capacity of up to 140MW that can accommodate up to 45 turbines. The development area consists of the four (4) affected properties, which include:

- Portion 11 of Farm Gegundefontein 53
- Portion 0 of Farm Vogelstruisfontein 84
- Portion 1 of Farm Rondavel 85
- Portion 0 of Farm Rondavel 85

The Angora Wind Farm project site is proposed to accommodate the following infrastructure, which will enable the wind farm to supply a contracted capacity of up to 140MW:

- Up to 45 wind turbines with a maximum hub height of up to 170m. The tip height of the turbines will be up to 250m.
- Concrete turbine foundations to support the turbine hardstands.
- Inverters and transformers.
- Temporary laydown areas which will accommodate storage and assembly areas.
- Cabling between the turbines, to be laid underground where practical.
- A temporary concrete batching plant.
- 33/132kV onsite facility substation.
- Underground cabling from the onsite substation to the 132kV collector substation.
- Electrical and auxiliary equipment required at the collector substation that serves that wind energy facility, including switchyard/bay, control building, fences, etc.
- Battery Energy Storage System (BESS).
- · Access roads and internal distribution roads.
- Site offices and maintenance buildings, including workshop areas for maintenance and storage.

The wind farm is proposed in response to the identified objectives of the national and provincial government and local and district municipalities to develop renewable energy facilities for power generation purposes. It is the developer's intention to bid the Angora Wind Farm under the Department of Mineral Resources and Energy's (DMRE's) Renewable Energy Independent Power Producer Procurement (REIPPP) Programme, with the aim of evacuating the generated power into the national grid. This will aid in the diversification and stabilisation of the country's electricity supply, in line with the objectives of the Integrated Resource Plan (IRP) with the Angora Wind Farm set to inject up to 140MW into the national grid.

Please see Figures 1 and 2 for a map of the proposed development.



Figure 2: Locality map of the development area of the proposed Angora Wind Farm



Figure 3: Close-up of proposed Angora Wind Farm development area.

#### 2 PROJECT SCOPE

The purpose of the Scoping Report is to determine the main issues and potential impacts of the proposed project/s during the scoping phase at a desktop level based on existing information, or field assessments as required:

- Describe the affected environment from an avifaunal perspective.
- Discuss gaps in baseline data and other limitations and describe the expected impacts associated with the wind farm and associated infrastructure.
- Identify potential sensitive environments and receptors that may be impacted on by the proposed wind farm and the types of impacts (i.e. direct, indirect and cumulative) that are most likely to occur.
- Determine the nature and extent of potential impacts during the construction and operational phases.
- Identify 'No-Go' areas, where applicable.
- Summarise the potential impacts that will be considered further in the EIA Phase through specialist assessments.
- Recommend mitigation measures to reduce the impact of the expected impacts.

#### 3 OUTLINE OF METHODOLOGY AND INFORMATION REVIEWED

The following information sources were consulted to conduct this study:

- Bird distribution data from the Southern African Bird Atlas Project 2 (SABAP 2) was obtained (http://sabap2.adu.org.za/), in order to ascertain which species occur in the pentads where the proposed development is located. A pentad grid cell covers 5 minutes of latitude by 5 minutes of longitude (5' x 5'). Each pentad is approximately 8 x 7.6 km. To get a more representative impression of the birdlife, a consolidated data set was obtained for a total of 6 pentads some of which intersect and others that are near the development area, henceforth referred to as "the broader area". The decision to include multiple pentads around the development area was influenced by the fact that many of the pentads in the area have few completed full protocol surveys. The additional pentads and their data augment the bird distribution data. The 6 pentad grid cells are the following: 3125\_2330, 3125\_2335, 3125\_2340, 3130\_2330, 3130\_2335, and 3130\_2340 (see Figure 43). A total of 48 full protocol lists (i.e. bird listing surveys lasting a minimum of two hours each) and 66 ad hoc protocol lists (surveys lasting less than two hours but still yielding valuable data) have been completed to date for the 6 pentads where the development area is located. The SABAP2 data was therefore regarded as a reliable reflection of the avifauna which occurs in the area, but the data was also supplemented by data collected during the site surveys and general knowledge of the area.
- A classification of the vegetation types in the development area was obtained from the Atlas of Southern African Birds 1
  (SABAP1) and the National Vegetation Map compiled by the South African National Biodiversity Institute (Mucina & Rutherford 2006).
- The national threatened status of all priority species was determined with the use of the most recent edition of the Red
  List Book of Birds of South Africa, Lesotho and Swaziland (Taylor et al. 2015), and the latest authoritative summary of
  southern African bird biology (Hockey et al. 2005).
- The global threatened status of all priority species was determined by consulting the latest (2021.2) IUCN Red List of Threatened Species (http://www.iucnredlist.org/).
- The Important Bird and Biodiversity Areas of South Africa (Marnewick et al. 2015; http://www.birdlife.org.za/conservation/important-bird-areas) was consulted for information on potentially relevant Important Bird Areas (IBAs).
- An intensive internet search was conducted to source information on the impacts of wind energy facilities on avifauna.
- Satellite imagery (Google Earth © 2021) was used in order to view the broader area on a landscape level and to help identify bird habitat on the ground.
- The South African National Biodiversity BGIS map viewer was used to determine the locality of the development area relative to National Protected Areas.
- The DFFE National Screening Tool was used to determine the assigned avian sensitivity of the development area.

- The following sources were consulted to determine the investigation protocol that is required for the site:
  - Procedures for the Assessment and Minimum criteria for reporting on identified environmental themes in terms of sections 24(5)(a) and (h) and 44 of NEMA when applying for Environmental Authorisation (Gazetted October 2020)
  - Protocol for the specialist assessment and minimum report content requirements for environmental impacts om avifaunal species by onshore wind energy generation facilities where the electricity output is 20MW or more (Government Gazette No. 43110 – 20 March 2020).
  - Verreaux's Eagle Best Practice Guidelines (Ralston-Patton S. 2017. Verreaux's Eagles and Wind Farms.
     Guidelines for impact assessment, monitoring and mitigation. BirdLife South Africa, March 2017).
- The main source of information on the avifaunal diversity and abundance at the project site and development area is an
  integrated pre-construction monitoring programme which is currently being implemented at the project site, covering
  three proposed PV projects and two proposed wind energy projects (three of six surveys have been completed
  completed) (See Appendix 3).



Figure 4: Area covered by the six SABAP2 pentads.

## 4 ASSUMPTIONS AND LIMITATIONS

This study made the basic assumption that the sources of information used are reliable and accurate. The following must be noted:

- The SABAP2 dataset is a comprehensive dataset which provides a reasonably accurate snapshot of the avifauna
  which could occur at the proposed site. For purposes of completeness, the list of species that could be encountered
  was supplemented with personal observations, general knowledge of the area, and the results of the preconstruction monitoring which is currently being conducted.
- Conclusions in this scoping report are based on experience of these and similar species at wind farm developments in different parts of South Africa. However, bird behaviour can never be predicted with absolute certainty.

- To date, only one peer-reviewed scientific paper has been published on the impacts wind farms have on birds in South Africa (Perold *et al.* 2020). The precautionary principle was therefore applied throughout. The World Charter for Nature, which was adopted by the UN General Assembly in 1982, was the first international endorsement of the precautionary principle. The principle was implemented in an international treaty as early as the 1987 Montreal Protocol and, among other international treaties and declarations, is reflected in the 1992 Rio Declaration on Environment and Development. Principle 15 of the 1992 Rio Declaration states that: "in order to protect the environment, the precautionary approach shall be widely applied by States according to their capabilities. Where there are threats of serious or irreversible damage, lack of full scientific certainty shall be not used as a reason for postponing cost-effective measures to prevent environmental degradation."
- According to the specifications received from the proponent, the 33kV medium-voltage lines will be buried where
  practically feasible. It was therefore assumed that there could be 33kV overhead lines which could pose an
  electrocution risk to priority species.
- The development area is that identified area (located within the project site) where the Angora Wind Farm is planned to be located. This area has been selected as a practicable option for the facility, considering technical preference and constraints. The development area is ~4 544ha in extent.
- The broader area refers to the area covered by the six SABAP2 pentads (see Figure 3).
- Priority species for wind development were identified from the updated list of priority species for wind farms compiled for the Avian Wind Farm Sensitivity Map (Retief *et al.* 2012).

## 5 LEGISLATIVE CONTEXT

## 5.1 Agreements and conventions

Table 1 below lists agreements and conventions which South Africa is party to and which are relevant to the conservation of avifauna<sup>1</sup>.

Table 1: Agreements and conventions which South Africa is party to and which are relevant to the conservation of avifauna.

Convention name	Description	Geographic scope
African-Eurasian Waterbird Agreement (AEWA)	The Agreement on the Conservation of African-Eurasian Migratory Waterbirds (AEWA) is an intergovernmental treaty dedicated to the conservation of migratory waterbirds and their habitats across Africa, Europe, the Middle East, Central Asia, Greenland and the Canadian Archipelago.  Developed under the framework of the Convention on Migratory Species (CMS) and administered by the United Nations Environment Programme (UNEP), AEWA brings together countries and the wider international conservation community in an effort to establish coordinated conservation and management of migratory waterbirds throughout their entire migratory range.	Regional
Convention on Biological Diversity (CBD), Nairobi, 1992	The Convention on Biological Diversity (CBD) entered into force on 29 December 1993. It has 3 main objectives: The conservation of biological diversity The sustainable use of the components of biological diversity The fair and equitable sharing of the benefits arising out of the utilization of genetic resources.	Global
Convention on the Conservation of Migratory Species of Wild Animals, (CMS), Bonn, 1979	As an environmental treaty under the aegis of the United Nations Environment Programme, CMS provides a global platform for the conservation and sustainable use of migratory animals and their habitats. CMS brings together the States through which migratory animals pass, the Range States, and lays the legal foundation for internationally coordinated conservation measures throughout a migratory range.	Global

Page | 18

<sup>&</sup>lt;sup>1</sup> (BirdLife International (2021) Country profile: South Africa. Available from: http://www.birdlife.org/datazone/country/south africa. Checked: 2021-09-20).

International Trade in Endangered Species of Wild	CITES (the Convention on International Trade in Endangered Species of Wild Fauna and Flora) is an international agreement between governments. Its aim is to ensure that international trade in specimens of wild animals and plants does not threaten their survival.	Global
Wetlands of International	The Convention on Wetlands, called the Ramsar Convention, is an intergovernmental treaty that provides the framework for national action and international cooperation for the conservation and wise use of wetlands and their resources.	Global
Understanding on the	The Signatories will aim to take co-ordinated measures to achieve and maintain the favourable conservation status of birds of prey throughout their range and to reverse their decline when and where appropriate.	Regional

## 5.2 National legislation

## 5.2.1 Constitution of the Republic of South Africa, 1996

The Constitution of the Republic of South Africa provides in the Bill of Rights that: Everyone has the right –

- (a) to an environment that is not harmful to their health or well-being; and
- (b) to have the environment protected, for the benefit of present and future generations, through reasonable legislative and other measures that
  - (i) prevent pollution and ecological degradation;
  - (ii) promote conservation; and
  - (iii) secure ecologically sustainable development and use of natural resources while promoting justifiable economic and social development.

## 5.2.2 The National Environmental Management Act 107 of 1998 (NEMA)

The National Environmental Management Act 107 of 1998 (NEMA) creates the legislative framework for environmental protection in South Africa and is aimed at giving effect to the environmental right in the Constitution. It sets out a number of guiding principles that apply to the actions of all organs of state that may significantly affect the environment. Sustainable development (socially, environmentally and economically) is one of the key principles, and internationally accepted principles of environmental management, such as the precautionary principle and the polluter pays principle, are also incorporated. NEMA also provides that a wide variety of listed developmental activities, which may significantly affect the environment, may be performed only after an environmental impact assessment has been done and authorization has been obtained from the relevant authority. Many of these listed activities can potentially have negative impacts on bird populations in a variety of ways. The clearance of natural vegetation, for instance, can lead to a loss of habitat and may depress prey populations, while erecting structures needed for generating and distributing energy, communication, and so forth can cause mortalities by collision or electrocution.

NEMA makes provision for the prescription of procedures for the assessment and minimum criteria for reporting on identified environmental themes (Sections 24(5)(a) and (h) and 44) when applying for environmental authorisation. In the case of wind energy developments, the Protocol for the specialist assessment and minimum report content requirements for environmental impacts on avifaunal species where the output is 20MW or more (Government Gazette No 43110, 20 March 2020) is applicable.

# 5.2.3 The National Environmental Management: Biodiversity Act 10 of 2004 (NEMBA) and the Threatened or Protected Species Regulations, February 2007 (TOPS Regulations)

The most prominent statute containing provisions directly aimed at the conservation of birds is the National Environmental Management: Biodiversity Act 10 of 2004 read with the Threatened or Protected Species Regulations, February 2007 (TOPS Regulations). Chapter 1 sets out the objectives of the Act, and they are aligned with the objectives of the Convention on Biological Diversity, which are the conservation of biodiversity, the sustainable use of its components, and the fair and equitable sharing of the benefits of the use of genetic resources. The Act also gives effect to CITES, the Ramsar Convention, and the Bonn Convention on Migratory Species of Wild Animals. The State is endowed with the trusteeship of biodiversity and has the responsibility to manage, conserve and sustain the biodiversity of South Africa.

## 5.3 Provincial Legislation

The current legislation applicable to the conservation of fauna and flora in the Northern Cape is the Northern Cape Nature Conservation Act No 9 of 2009. It provides for the sustainable utilisation of wild animals, aquatic biota and plants; the implementation of the Convention on International Trade in Endangered Species of Wild Fauna and Flora; describes offences and penalties for contravention of the Act; provides for the appointment of nature conservators to implement the provisions of the Act; provides for the issuing of permits and other authorisations; and provides for matters connected therewith.

#### 6 BASELINE ASSESSMENT

## 6.1 Important Bird Areas

There are no Important Bird Areas (IBA) within a 50km radius around the proposed Angora wind Farm. The closest IBA to the project site is the Platberg-Karoo Conservancy IBA SA037, which is just over 50km away. It is therefore highly unlikely that the proposed development will have a negative impact on any IBA due to the distance from the project site.

## 6.2 DFFE National Screening Tool

According to the DFFE national screening tool, the habitat within the development site is classified as **Low** sensitivity for birds according to the Avian Wind theme (see Figure 4). This classification is not accurate as far as the impact of the proposed WEF is concerned, based on actual conditions recorded on the ground during the 12 months of preconstruction monitoring. The classification should be **High** based on the presence of a Verreaux's Eagle nest within 3.7km from the development area.

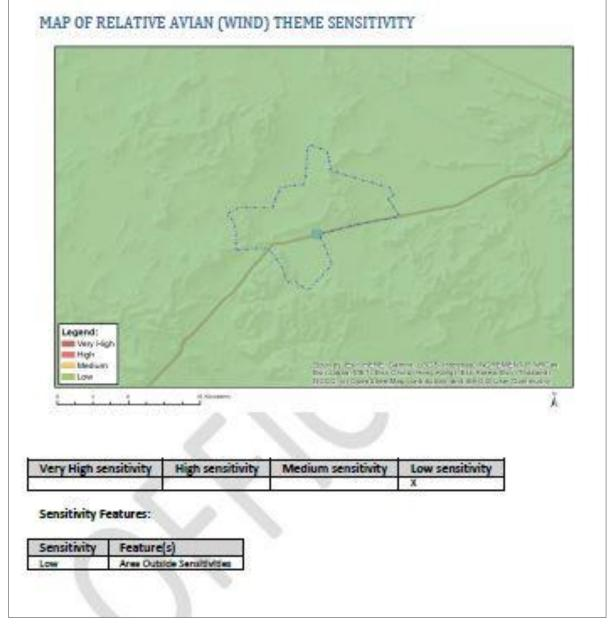


Figure 5: The National Web-Based Environmental Screening Tool map of the project site, indicating sensitivities for the Avian Wind theme. The classification should be changed to High sensitivity based on the presence of a Verreaux's Eagle nest within 3.7km from the development area.

#### 6.3 Protected Areas

The project site does not fall within a formally protected area.

## 6.4 Biomes and vegetation types

The project site, within which the development area is located, falls within the Nama Karoo biome (Mucina & Rutherford 2006). It consists of a flat plain with a number of inselbergs containing steep, boulder-strewn slopes, exposed rocky ridges and low cliffs. Two vegetation types are found in the development site, the dominant one being Eastern Upper Karoo, which is found on the plains and Upper Karoo Hardeveld occurring on the ridges (Mucina & Rutherford 2006). Eastern Upper Karoo is dominated by dwarf mycrophyllus shrubs, with white grasses of the genera Aristida and Eragrostis. On the steep slopes, mountain ridges and koppies, Upper Karoo Hardeveld is found which is characterised by dwarf Karoo scrub with drought tolerant grasses of genera such as Aristida, Eragrostis and Stipagrostis (Mucina & Rutherford 2006). The project site contains several large earth dams.

The Angora Wind Farm development area itself is located on a plain and contains a number of ridges. There are no large earth dams on the development area itself, but there are two large dams on the border of the site to the west and south that hold water periodically. The only permanent sources of surface water are a number of boreholes with water troughs.

Temperatures in the project site range between 30°C in January (summer) and 0°C in July (winter), and average rainfall happens mostly between November and April and averages about 400mm per year, which makes for a fairly arid climate. Winters are very dry. The land is used for sheep and game farming.

Whilst the distribution and abundance of the bird species in the development area are typical of the broad vegetation type, it is also necessary to examine bird habitats in more detail as it may influence the distribution and behaviour of priority species. These are discussed in more detail below. The priority species most likely associated with the various bird habitat features are listed in Table 2.

#### 6.5 Bird habitat

#### 6.5.1 Nama Karoo

The vegetation at the development area consists of Karoo shrub.

#### 6.5.2 Surface water

The development area contains one source of permanent surface water, namely boreholes with water troughs. There are also two large dams on the western and southern border of the site, and one large dam on the development area itself. The dams contain water periodically. When they did contain water, flocks of Blue Cranes were observed roosting in them at night, as well as a number of Greater Flamingos.

#### 6.5.3 High voltage lines

There are a number of high voltage lines that run to the north-west of the development area. Transmission lines are an important breeding substrate for raptors in the Karoo, due to the lack of large trees (Jenkins *et al.* 2013). There is a Tawny Eagle nest (FPTE1) situated approximately 6.3km from the development area border on the Droërivier – Hydra 2 400kV transmission line (see Appendix 2). The nest was last inspected in July 2021, when an adult bird was recorded on the nest.

#### 6.5.4 Rocky ridges

The development area ridges contain two ridges with steep, boulder-strewn slopes and exposed rock faces. One of the ridges extend beyond the development area in an easterly direction and contains a Verreaux's Eagle nest (FPVE3) (-31.425449° 23.702398°) approximately 2.5km from the closest border of the development area. There is also a Jackal Buzzard nest (-31.453311° 23.679073°) on a rocky outcrop.

## 6.5.5 Agricultural lands

Cultivation in the development area is limited to a few irrigated lands in the south of the development area where lucerne is cultivated.

#### 6.5.6 Alien trees

The development area is largely devoid of trees, except for alien trees which have been planted in rows between the lucerne fields and at the homestead.

See Appendix 2 for photographic record of habitat features in the development area and immediate surroundings.

## 7 AVIFAUNA IN THE DEVELOPMENT AREA

## 7.1 South African Bird Atlas Project 2

The SABAP2 data indicates that a total of 165 bird species could potentially occur within the broader area – Appendix 1 provides a comprehensive list of all the species. Of these, 24 species are classified as priority species (see definition of priority species in section 4) and 12 of these are South African Red List species. Of the priority species, 17 are likely to occur regularly in the development area (see Table 2 below).

Table 2 below lists all the priority species that are likely to occur regularly and the possible impact on the respective species by the proposed wind farm. The following abbreviations and acronyms are used:

- NT = Near threatened
- VU = Vulnerable
- EN = Endangered

Table 2: Priority species potentially occurring at the development area (Red List species are shaded).

		SABA	SABAP2 reporting Conservation status			surveys	<b>=</b>	Habitat feature						Potential impact				
Species	Taxonomic name	Full protocol reporting rate	ad hoc protocol reporting rate	Global status	Regional status	Recorded during su	Likelihood of regular occurrence	Nama Karoo	Surface water	Agriculture	Ridges	Alien trees	HV lines	Collisions with turbines	Displacement: Disturbance	Displacement: Habitat transformation	Electrocution: MV lines	Collisions: MV OHL
African Fish Eagle	Haliaeetus vocifer	2.08	0.00				L		Х			Х		х			х	
African Harrier-Hawk	Polyboroides typus	6.25	3.03			Х	M	Х	х			Х		х			х	
Black Harrier	Circus maurus	2.08	0.00	EN	EN		L	Х	х					х				
Black Stork	Ciconia nigra	4.17	0.00	LC	VU	Х	М		Х		Х			х			х	Х
Black-winged Kite	Elanus caeruleus	2.08	0.00				L	х		х		х		х			х	
Blue Crane	Grus paradisea	62.50	18.18	VU	NT	Х	Н	Х	Х	Х				х	Х	Х		Х
Booted Eagle	Hieraaetus pennatus	6.25	0.00			Х	М	Х	х			Х		х			х	
Common Buzzard	Buteo buteo	2.08	7.58			Х	М	Х	х	Х		х	Х	х			х	
Greater Flamingo	Phoenicopterus roseus	4.17	1.52	LC	NT	х	М		х					Х				х
Greater Kestrel	Falco rupicoloides	31.25	3.03			Х	Н	Х				Х	Χ	Х			Х	
Jackal Buzzard	Buteo rufofuscus	43.75	16.67			Х	Н	Х	Х		Х	Х	Х	Х			Х	
Karoo Korhaan	Eupodotis vigorsii	52.08	7.58	LC	NT	Х	Н	Х						Х	Х	Х		Х
Lanner Falcon	Falco biarmicus	2.08	3.03	LC	VU	Х	M	Х	Х	Х	Х	Х	Χ	Х			Х	
Lesser Kestrel	Falco naumanni	2.08	1.52			Х	L	Х		Х		Х	Х	Х			Х	
Ludwig's Bustard	Neotis ludwigii	45.83	7.58	EN	EN	Х	Н	Х		Х				х	х	Х		Х
Martial Eagle	Polemaetus bellicosus	10.42	1.52	VU	EN	Х	Н	Х	х			х	х	х			х	
Northern Black Korhaan	Afrotis afraoides	72.92	21.21			х	Н	Х						х	х	х		х
Pale Chanting Goshawk	Melierax canorus	45.83	13.64			х	Н	Х	Х			х	х	х			х	
Secretarybird	Sagittarius serpentarius	12.50	6.06	VU	VU		L	Х	Х					х				х
Spotted Eagle-Owl	Bubo africanus	8.33	0.00				М	Х				Х		Х	Х		Х	
Tawny Eagle	Aquila rapax	12.50	3.03	VU	EN	Х	Н	Х	Х			Х	Х	Х			Х	
Verreaux's Eagle	Aquila verreauxii	18.75	1.52	LC	VU	Х	Н		Х		Х		Χ	Х			Х	
Western Barn Owl	Tyto alba	2.08	0.00				L			Х		Х		х			х	
Cape Vulture	Gyps coprotheres	0.00	0.00	EN	EN	Х	L	Х			Х		Χ	Х			Х	

#### 8 IMPACT ASSESSMENT

The effects of a wind farm on birds are highly variable and depend on a wide range of factors, including the specification of the development, the topography of the surrounding land, the habitats affected and the number and species of birds present. With so many variables involved, the impacts of each wind farm must be assessed individually. The principal areas of concern with regard to effects on birds are listed below. Each of these potential effects can interact with each other, either increasing the overall impact on birds or, in some cases, reducing a particular impact (for example where habitat loss or displacement causes a reduction in birds using an area which might then reduce the risk of collision):

- Mortality due to collisions with the wind turbines
- Displacement due to disturbance during construction and operation of the wind farm
- Displacement due to habitat change and loss at the wind farm
- Mortality due to electrocution on the medium voltage overhead lines
- Mortality due to collisions with the medium voltage overhead lines

It should be noted that the assessment is made on the *status quo* as it is currently on site. The possible change in land use in the broader development site is not taken into account because the extent and nature of future developments (not only wind energy development) are unknown at this stage. It is however highly unlikely that the land use will change in the foreseeable future due to climatic limitations.

## 8.1 Collision mortality on wind turbines<sup>2</sup>

Wind energy generation has experienced rapid worldwide development over recent decades as its environmental impacts are considered to be relatively lower than those caused by traditional energy sources, with reduced environmental pollution and water consumption (Saidur *et al.*, 2011). However, bird fatalities due to collisions with wind turbines have been consistently identified as a main ecological drawback to wind energy (Drewitt and Langston, 2006).

Collisions with wind turbines appear to kill fewer birds than collisions with other man-made infrastructure, such as power lines, buildings or even traffic (Calvert *et al.* 2013; Erickson *et al.* 2005). Nevertheless, estimates of bird deaths from collisions with wind turbines worldwide range from 0 to almost 40 deaths per turbine per year (Sovacool, 2009). The number of birds killed varies greatly between sites, with some sites posing a higher collision risk than others, and with some species being more vulnerable (e.g. Hull *et al.* 2013; May *et al.* 2012a). These numbers may not reflect the true magnitude of the problem, as some studies do not account for detectability biases such as those caused by scavenging, searching efficiency and search radius (Bernardino *et al.* 2013; Erickson *et al.* 2005; Huso and Dalthorp 2014). Additionally, even for low fatality rates, collisions with wind turbines may have a disproportionate effect on some species. For long-lived species with low productivity and slow maturation rates (e.g. raptors), even low mortality rates can have a significant impact at the population level (e.g. Carrete *et al.* 2009; De Lucas *et al.* 2012a; Drewitt and Langston, 2006). The situation is even more critical for species of conservation concern, which sometimes are most at risk (e.g. Osborn *et al.* 1998).

<sup>&</sup>lt;sup>2</sup> This section is based largely on a (2014) review paper by Ana Teresa Marques, Helena Batalha, Sandra Rodrigues, Hugo Costa, Maria João Ramos Pereira, Carlos Fonseca, Miguel Mascarenhas, Joana Bernardino. *Understanding bird collisions at wind farms: An updated review on the causes and possible mitigation strategies*. Biological Conservation 179 (2014) 40–52.

High bird fatality rates at several wind farms have raised concerns among the industry and scientific community. High profile examples include the Altamont Pass Wind Resource Area (APWRA) in California because of high fatality of Golden eagles (*Aquila chrysaetos*), Tarifa in Southern Spain for Griffon vultures (*Gyps fulvus*), Smøla in Norway for White-tailed eagles (*Haliaatus albicilla*), and the port of Zeebrugge in Belgium for gulls (*Larus* sp.) and terns (*Sterna* sp.) (Barrios and Rodríguez, 2004; Drewitt and Langston, 2006; Everaert and Stienen, 2008; May *et al.* 2012a; Thelander *et al.* 2003). Due to their specific features and location, and characteristics of their bird communities, these wind farms have been responsible for a large number of fatalities that culminated in the deployment of additional measures to minimize or compensate for bird collisions. However, currently, no simple formula can be applied to all sites; in fact, mitigation measures must inevitably be defined according to the characteristics of each wind farm and the diversity of species occurring there (Hull *et al.* 2013; May *et al.* 2012b). An understanding of the factors that explain bird collision risk and how they interact with one another is therefore crucial to proposing and implementing valid mitigation measures.

## Species-specific factors

#### Morphological features

Certain morphological traits of birds, especially those related to size, are known to influence collision risk with structures such as power lines and wind turbines. Janss (2000) identified weight, wing length, tail length and total bird length as being collision risk determinant. Wing loading (ratio of body weight to wing area) and aspect ratio (ratio of wing span squared to wing area) are particularly relevant, as they influence flight type and thus collision risk (Bevanger, 1994; De Lucas et al. 2008; Herrera-Alsina et al. 2013; Janss, 2000). Birds with high wing loading, such as the Griffon Vulture (*Gyps fulvus*), seem to collide more frequently with wind turbines at the same sites than birds with lower wing loadings, such as Common Buzzards (*Buteo buteo*) and Short-toed Eagles (*Circaetus gallicus*), and this pattern is not related with their local abundance (Barrios and Rodríguez, 2004; De Lucas et al. 2008). High wing-loading is associated with low flight manoeuvrability (De Lucas et al. 2008), which determines whether a bird can escape an encountered object fast enough to avoid collision.

Information on the wing loading of the priority species potentially occurring regularly at the Angora Wind Farm was not available at the time of writing. However, based on general observations, and research on related species, it can be confidently assumed that priority species that could potentially be vulnerable to wind turbine collisions due to morphological features (high wing loading) are bustards and vultures, making them less manoeuvrable (Keskin *et al.* 2019).

#### Sensorial perception

Birds are assumed to have excellent visual acuity, but this assumption is contradicted by the large numbers of birds killed by collisions with man-made structures (Drewitt and Langston, 2008; Erickson *et al.* 2005). A common explanation is that birds collide more often with these structures in conditions of low visibility, but recent studies have shown that this is not always the case (Krijgsveld *et al.* 2009). The visual acuity of birds seems to be slightly superior to that of other vertebrates (Martin, 2011; McIsaac, 2001). Unlike humans, who have a broadhorizontal binocular field of 120°, some birds have two high acuity areas that overlap in a very narrow horizontal binocular field (Martin, 2011). Relatively small frontal binocular fields have been described for several species that are particularly vulnerable to power line collisions, such as vultures (Gyps sp.) cranes and bustards (Martin and Katzir, 1999; Martin et.al, 2010; Martin, 2012, 2011; O'Rourke *et al.* 2010). Furthermore, for some species, their high resolution vision areas are often found in the lateral fields of view,

rather than frontally (e.g. Martin et.al, 2010; Martin, 2012, 2011; O'Rourke *et al.* 2010). Finally, some birds tend to look downwards when in flight, searching for conspecifics or food, which puts the direction of flight completely inside the blind zone of some species (Martin et.al, 2010; Martin, 2011).

Some of the regularly occurring priority species at the proposed Angora Wind Farm have high resolution vision areas found in the lateral fields of view, rather than frontally, e.g., the vultures, bustards and cranes. The exceptions to this are the priority raptors which all have wider binocular fields, although as pointed out by Martin (2011, 2012), this does not necessarily result in these species being able to avoid obstacles better.

#### Phenology

Recent studies have shown that, within a wind farm, raptor collision risk and fatalities are higher for resident than for migrating birds of the same species. An explanation for this may be that resident birds generally use the wind farm area several times while a migrant bird crosses it just once (Krijgsveld *et al.* 2009). However, other factors like bird behaviour are certainly relevant. Katzner *et al.* (2012) showed that Golden Eagles performing local movements fly at lower altitudes, putting them at a greater risk of collision than migratory eagles. Resident eagles flew more frequently over cliffs and steep slopes, using low altitude slope updrafts, while migratory eagles flew more frequently over flat areas and gentle slopes where thermals are generated, enabling the birds to use them to gain lift and fly at higher altitudes.

South Africa is at the end of the migration path for summer migrants; therefore, the phenomenon of migratory flyways where birds are concentrated in large numbers for a limited period of time, e.g. the African Rift Valley or Mediterranean Red Sea flyways, is not a feature of the landscape. The migratory priority species which could occur at the proposed Angora Wind Farm with some regularity, e.g., Booted Eagle, Lesser Kestrel and Common Buzzard will behave much the same as the resident birds once they arrive in the area. The same is valid for local migrants such as the Ludwig's Bustard, Cape Vulture and Greater Flamingo. It is expected that, for the period when they are present, these species will be exposed to the same risks as resident species.

#### Bird behaviour

Flight type seems to play an important role in collision risk, especially when associated with hunting and foraging strategies. Kiting flight (hanging in the wind with almost motionless wings), which is used in strong winds and occurs in rotor swept zones, has been highlighted as a factor explaining the high collision rate of Redtailed Hawks *Buteo jamaicensis* at APWRA (Hoover and Morrison, 2005), and could also be a factor in contributing to the high collision rate for Jackal Buzzards in South Africa (Ralston-Paton & Camagu 2019). The hovering behaviour exhibited by Common Kestrels *Falco tinnunculus* when hunting may also explain the fatality levels of this species at wind farms in the Strait of Gibraltar (Barrios and Rodríguez, 2004). This may also explain the high mortality rate of Rock Kestrels *Falco rupicolus* at wind farms in South Africa (Ralston-Paton & Camagu 2019). Kiting and hovering are associated with strong winds, which often produce unpredictable gusts that may suddenly change a bird's position (Hoover and Morrison, 2005). Additionally, while birds are hunting and focused on prey, they might lose track of wind turbine positions (Krijgsveld *et al.* 2009; Smallwood *et al.* 2009). In the case of raptors, aggressive interactions may play an important role in turbine fatalities, in that birds involved in these interactions are momentarily distracted, putting them at risk. At least one eye-witness account of a Martial Eagle getting killed by a turbine in South Africa in this fashion is on record (Simmons & Martins 2016)

Social behaviour may also result in a greater collision risk with wind turbines due to a decreased awareness of the surroundings. Several authors have reported that flocking behaviour increases collision risk with power lines as opposed to solitary flights (e.g. Janss, 2000). However, caution must be exercised when comparing the particularities of wind farms with power lines, as some species appear to be vulnerable to collisions with power lines but not with wind turbines, e.g. indications are that bustards, which are highly vulnerable to power line collisions, are not prone to wind turbine collisions – a Spanish database of over 7000 recorded turbine collisions contains no Great Bustards *Otis tarda* (A. Camiña 2012a). Similarly, in South Africa, very few bustard collisions with wind turbines have been reported to date, all Ludwig's Bustards (Ralston-Paton & Camagu 2019). No Denham's Bustards *Neotis denhami* turbine fatalities have been reported to date, despite the species occurring at several wind farm sites.

The priority species which could occur with some regularity at the proposed Angora Wind Farm can be classified as either terrestrial species, soaring species or occasional long-distance fliers. Terrestrial species spend most of the time foraging on the ground. They do not fly often and when they do, they generally fly for short distances at low to medium altitude. At the application site, Ludwig Bustard and Karoo Korhaan are included in this category. Occasional long-distance fliers generally behave as terrestrial species but can and do undertake long distance flights on occasion. Species in this category are Ludwig's Bustard, Blue Crane and Greater Flamingo. Soaring species spend a significant time on the wing in a variety of flight modes including soaring, kiting, hovering and gliding at medium to high altitudes. At the project site, these include all the raptors, vultures and storks which could occur i.e., Cape Vulture, Lanner Falcon, Booted Eagle, Martial Eagle, Greater Kestrel, Pale Chanting Goshawk, Tawny Eagle, Verreaux's Eagle, Black Stork and Blue Crane (which soars on occasion). Based on the time spent potentially flying at rotor height, soaring species are likely to be at greater risk of collision.

#### Avoidance behaviours

Two types of avoidance have been described (Furness *et al.*, 2013): 'macro-avoidance' whereby birds alter their flight path to keep clear of the entire wind farm (e.g. Desholm and Kahlert, 2005; Plonczkier and Simms, 2012; Villegas-Patraca *et al.* 2014), and 'micro-avoidance' whereby birds enter the wind farm but take evasive actions to avoid individual wind turbines (Band *et al.* 2007). This may differ between species and may have a significant impact on the size of the risk associated with a specific species. It is generally assumed that 95-98% of birds will successfully avoid the turbines (SNH 2010).

It is anticipated that most birds at the proposed Angora Wind Farm will avoid the wind turbines, as is generally the case at all wind farms (SNH 2010). Exceptions already mentioned are raptors that engage in hunting which might serve to distract them and place them at risk of collision, birds engaged in display behaviour or inter- and intraspecific aggressive interaction. Complete macro-avoidance of the wind farm is unlikely for any of the priority species likely to occur at the proposed WEF.

#### Bird abundance

Some authors suggest that fatality rates are related to bird abundance, density or utilization rates (Carrete *et al.* 2012; Kitano and Shiraki, 2013; Smallwood and Karas, 2009), whereas others point out that, as birds use their territories in a non-random way, fatality rates do not depend on bird abundance alone (e.g. Ferrer *et al.* 2012; Hull *et al.* 2013). Instead, fatality rates depend on other factors such as differential use of specific areas within a wind farm (De Lucas *et al.* 2008). For example, at Smøla, White-tailed Eagle flight activity is correlated with collision fatalities (Dahl *et al.* 2013). In the APWRA, Golden Eagles, Red-tailed Hawks and American

Kestrels (*Falco spaverius*) have higher collision fatality rates than Turkey Vultures (*Cathartes aura*) and Common Raven (*Corvus corax*), even though the latter are more abundant in the area (Smallwood *et al.* 2009), indicating that fatalities are more influenced by each species' flight behaviour and turbine perception. Also, in southern Spain, bird fatality was higher in the winter, even though bird abundance was higher during the pre-breeding season (De Lucas *et al.* 2008).

The abundance of priority species at the proposed Angora Wind Farm will fluctuate depending on the season of the year, and especially in response to rainfall e.g., Ludwig's Bustard, Greater Flamingo, Lesser Kestrel and Blue Crane.

## Site-specific factors

#### Landscape features

Susceptibility to collision can also heavily depend on landscape features at a wind farm site, particularly for soaring birds that predominantly rely on wind updrafts to fly. Some landforms such as ridges, steep slopes and valleys may be more frequently used by some birds, for example for hunting or during migration (Barrios and Rodríguez, 2004; Drewitt and Langston, 2008; Katzner *et al.* 2012; Thelander *et al.* 2003). In APWRA, Red-tailed Hawk fatalities occur more frequently than expected by chance at wind turbines located on ridge tops and swales, whereas Golden Eagle fatalities are higher at wind turbines located on slopes (Thelander *et al.* 2003). Other birds may follow other landscape features, such as peninsulas and shorelines, during dispersal and migration periods. Kitano and Shiraki (2013) found that the collision rate of White-tailed Eagles along a coastal cliff was extremely high, suggesting an effect of these landscape features on fatality rates.

The project site does not contain many landscape features as it is situated on a vast, slightly undulating plain, but there are ridges which provide potential for slope soaring for raptors. The most significant landscape features from a collision risk perspective are the ground dams (when full) and drinking troughs. Surface water attracts many birds, including Red List species such as Martial Eagle, Tawny Eagle, Blue Crane, Greater Flamingo, Black Stork and Lanner Falcon.

#### Flight paths

For territorial raptors like Golden Eagles (and Verreaux's Eagles – see Ralston-Patton 2017)), foraging areas are preferably located near to the nest, when compared to the rest of their home range. For example, in Scotland 98% of Golden Eagle movements were registered at ranges less than 6 km from the nest, and the core areas were located within a 2 - 3 km radius (McGrady *et al.* 2002). These results, combined with the terrain features selected by Golden Eagles to forage such as areas close to ridges, can be used to predict the areas used by the species to forage (McLeod *et al.* 2002), and therefore provide a sensitivity map and guidance to the development of new wind farms (Bright *et al.* 2006).

The Verreaux's Eagle nest (-31.425449° 23.702398°) situated 2.5km to the east of the development area is the hub of the flight activity for the pair of eagles. There is also a Jackal Buzzard nest (-31.453311° 23.679073°) on a rocky outcrop. The dams are likely to act as a focal point for flight activity as birds converge on the dam, e.g. Blue Crane to roost and Greater Flamingo to forage.

#### Food availability

Factors that increase the use of a certain area or that attract birds, like food availability; also play a role in collision risk. For example, the high density of raptors at the APWRA and the high collision fatality due to collision with turbines is thought to result, at least in part, from high prey availability in certain areas (Hoover and Morrison, 2005; Smallwood *et al.* 2001). This may be particularly relevant for birds that are less aware of obstructions such as wind turbines while foraging (Krijgsveld *et al.* 2009; Smallwood *et al.* 2009). It is speculated that the mortality of three Verreaux's Eagles in 2015 at a wind farm site in South Africa may have been linked to the availability of food (Smallie 2015).

The occurrence of Cape Vultures at the project site could be linked to the availability of food.

#### Summary

The proposed Angora Wind Farm will pose a collision risk to several priority species which could occur regularly at the site. Species exposed to this risk are large terrestrial species i.e., mostly bustards such as Karoo Korhaan, Northern Black Korhaan, Ludwig's Bustard, and Blue Crane, although bustards and cranes generally seem to be not as vulnerable to turbine collisions as was originally anticipated (Ralston-Paton & Camagu 2019). Soaring priority species, i.e., species such as Tawny Eagle, Cape Vulture, Martial Eagle, Pale Chanting Goshawk, Lanner Falcon, Booted Eagle, Verreaux's Eagle, Greater Kestrel and Black Stork are most at risk of all the priority species likely to occur at the project site. In summary, the following priority species could be at risk of collisions with the turbines: African Fish Eagle, African Harrier-Hawk, Black Harrier, Black Stork, Black-winged Kite, Blue Crane, Booted Eagle, Common Buzzard, Greater Flamingo, Greater Kestrel, Jackal Buzzard, Karoo Korhaan, Lanner Falcon, Lesser Kestrel, Ludwig's Bustard, Martial Eagle, Northern Black Korhaan, Pale Chanting Goshawk, Secretarybird, Spotted Eagle-Owl, Tawny Eagle, Verreaux's Eagle, Western Barn Owl and Cape Vulture.

## 8.2 Displacement due to disturbance

The displacement of birds from areas within and surrounding wind farms due to visual intrusion and disturbance in effect can amount to habitat loss. Displacement may occur during both the construction and operation phases of wind farms, and may be caused by the presence of the turbines themselves through visual, noise and vibration impacts, or as a result of vehicle and personnel movements related to site maintenance. The scale and degree of disturbance will vary according to site- and species-specific factors and must be assessed on a site-by-site basis (Drewitt & Langston 2006).

Unfortunately, few studies of displacement due to disturbance are conclusive, often because of the lack of before- and-after and control-impact (BACI) assessments. Indications are that Great Bustard *Otis tarda* could be displaced by wind farms up to one kilometre from the facility (Langgemach 2008). An Austrian study found displacement for Great Bustards up to 600m (Wurm & Kollar as quoted by Raab *et al.* 2009). However, there is also evidence to the contrary; information on Great Bustard received from Spain points to the possibility of continued use of leks at operational wind farms (Camiña 2012b). The same situation seems to prevail at wind farms in the Eastern Cape where Denham's Bustard are still using wind farm sites as leks.<sup>3</sup> Research on small grassland species in North America indicates that permanent displacement is uncommon and very species specific (e.g. see Stevens et.al 2013, Hale et.al 2014). There also seems to be little evidence for a persistent decline in passerine populations at wind farm sites in the UK (despite some evidence of turbine

<sup>&</sup>lt;sup>3</sup> Personal communication by Wessel Rossouw, bird monitor based in Jeffreys Bay, from on personal observations in the Kouga municipal area.

avoidance), with some species, including Skylark, showing increased populations after wind farm construction (see Pierce-Higgins et. al 2012). Populations of Thekla Lark *Galerida theklae* were found to be unaffected by wind farm developments in Southern Spain (see Farfan *et al.* 2009).

The consequences of displacement for breeding productivity and survival are crucial to whether or not there is likely to be a significant impact on population size. However, studies of the impact of wind farms on breeding birds are also largely inconclusive or suggest lower disturbance distances, though this apparent lack of effect may be due to the high site fidelity and long life-span of the breeding species studied. This might mean that the true impacts of disturbance on breeding birds will only be evident in the longer term, when new recruits replace existing breeding birds. Few studies have considered the possibility of displacement for short-lived passerines (such as larks), although Leddy et al. (1999) found increased densities of breeding grassland passerines with increased distance from wind turbines, and higher densities in the reference area than within 80m of the turbines. A review of minimum avoidance distances of 11 breeding passerines were found to be generally <100m from a wind turbine ranging from 14 – 93m (Hötker et al. 2006). A comparative study of nine wind farms in Scotland (Pearce-Higgens et al. 2009) found unequivocal evidence of displacement: Seven of the 12 species studied exhibited significantly lower frequencies of occurrence close to the turbines, after accounting for habitat variation, with equivocal evidence of turbine avoidance in a further two. No species were more likely to occur close to the turbines. Levels of turbine avoidance suggest breeding bird densities may be reduced within a 500m buffer of the turbines by 15-53%, with Common Buzzard Buteo buteo, Hen Harrier Circus cyaneus, Golden Plover Pluvialis apricaria, Snipe Gallinago gallinago, Curlew Numenius arquata and Wheatear Oenanthe oenanthe most affected. In a follow-up study, monitoring data from wind farms located on unenclosed upland habitats in the United Kingdom were collated to test whether breeding densities of upland birds were reduced as a result of wind farm construction or during wind farm operation. Red Grouse Lagopus lagopus scoticus, Snipe Gallinago gallinago and Curlew Numenius arquata breeding densities all declined on wind farms during construction. Red Grouse breeding densities recovered after construction, but Snipe and Curlew densities did not. Post-construction Curlew breeding densities on wind farms were also significantly lower than reference sites. Conversely, breeding densities of Skylark Alauda arvensis and Stonechat Saxicola torquata increased on wind farms during construction. Overall, there was little evidence for consistent post-construction population declines in any species, suggesting that wind farm construction can have greater impacts upon birds than wind farm operation (Pierce-Higgens et al. 2012).

It is inevitable that a measure of displacement will take place for all priority species during the construction phase, due to the disturbance factor associated with the construction activities. This is likely to affect ground nesting species the most, as this could temporarily disrupt their reproductive cycle. Species which fall in this category are Ludwig's Bustard, Blue Crane, Karoo Korhaan, Northern Black Korhaan and Spotted Eagle-Owl. Some raptors might also be affected, e.g, Greater Kestrel which often breeds on crow nests which have been constructed on wind pumps. Some species might be able to recolonise the area after the completion of the construction phase, but for some species, this might only be partially the case, resulting in lower densities than before once the WEF is operational, due to the disturbance factor of the operational turbines. In summary, the following species could be impacted by disturbance during the construction phase: Blue Crane, Karoo Korhaan, Ludwig's Bustard, Northern Black Korhaan, Spotted Eagle-Owl and Greater Kestrel.

## 8.3 Displacement due to habitat loss

The scale of permanent habitat loss resulting from the construction of a wind farm and associated infrastructure depends on the size of the project but, in general, it is likely to be small per turbine base. Typically, actual habitat loss amounts to 2–5% of the total development site (Fox *et al.* 2006 as cited by Drewitt & Langston 2006), though effects could be more widespread where developments interfere with hydrological

patterns or flows on wetland or peatland sites (unpublished data). Some changes could also be beneficial. For example, habitat changes following the development of the Altamont Pass wind farm in California led to increased mammal prey availability for some species of raptor (for example through greater availability of burrows for Pocket Gophers *Thomomys bottae* around turbine bases), though this may also have increased collision risk (Thelander *et al.* 2003 as cited by Drewitt & Langston 2006).

However, the results of habitat transformation may be more subtle, whereas the actual footprint of the wind farm may be small in absolute terms, the effects of the habitat fragmentation brought about by the associated infrastructure (e.g. power lines and roads) may be more significant. Sometimes Great Bustard can be seen close to or under power lines, but a study done in Spain (Lane *et al.* 2001 as cited by Raab *et al.* 2009) indicates that the total observation of Great Bustard flocks was significantly higher further from power lines than at control points. Shaw (2013) found that Ludwig's Bustard generally avoid the immediate proximity of roads within a 500m buffer. Bidwell (2004) found that Blue Cranes select nesting sites away from roads. This means that power lines and roads also cause loss and fragmentation of the habitat used by the population in addition to the potential direct mortality. The physical encroachment increases the disturbance and barrier effects that contribute to the overall habitat fragmentation effect of the infrastructure (Raab *et al.* 2010). It has been shown that fragmentation of natural grassland in Mpumalanga (in that case by afforestation) has had a detrimental impact on the densities and diversity of grassland species (Alan *et al.* 1997).

The network of roads is likely to result in significant habitat fragmentation, and it could have an effect on the density of several species, particularly larger terrestrial species such as Ludwig's Bustard, Blue Crane, Northern Black Korhaan and Karoo Korhaan. Given the expected density of the proposed turbine layout and associated road infra-structure, it is not expected that any priority species will be permanently displaced from the development site. The building infrastructure and substations will all be situated in the same habitat, i.e., Karoo scrub. The habitat is not particularly sensitive, as far as avifauna is concerned; therefore, the impact of the habitat transformation will be low given the extent of available habitat and the small size of the footprint. In summary, the following species are likely to be affected by habitat transformation: Blue Crane, Karoo Korhaan, Northern Black Korhaan, Ludwig's Bustard.

## 8.4 Electrocution on the medium voltage network

Electrocution refers to the scenario where a bird is perched or attempts to perch on the electrical structure and causes an electrical short circuit by physically bridging the air gap between live components and/or live and earthed components (van Rooyen 2000). The electrocution risk is largely determined by the design of the electrical hardware.

While the intention is to place the medium voltage reticulation network underground where possible, there are areas where the lines might have to run above ground, for technical reasons. In these instances, the poles could potentially pose an electrocution risk to raptors. In summary, the following priority species are expected to be vulnerable to electrocution: Spotted Eagle-Owl, Greater Kestrel, Pale Chanting Goshawk, Jackal Buzzard, Martial Eagle, Tawny Eagle, Verreaux's Eagle, African Fish Eagle, African Harrier-Hawk, Black Stork, Black-winged Kite, Booted Eagle, Common Buzzard, Lanner Falcon, Lesser Kestrel, Western Barn Owl and Cape Vulture.

#### 8.5 Collisions with the medium voltage network

Collisions are the biggest threat posed by transmission lines to birds in southern Africa (Van Rooyen 2004). Most heavily impacted upon are bustards, storks, cranes, and various species of waterbirds, and to a lesser extent, vultures. These species are mostly heavy-bodied birds with limited manoeuvrability, which makes it difficult for them to take the necessary evasive action to avoid colliding with transmission lines (Van Rooyen 2004, Anderson 2001).

From incidental record keeping by the Endangered Wildlife Trust, it is possible to give a measure of what species are generally susceptible to power line collisions in South Africa (see Figure 5 below).

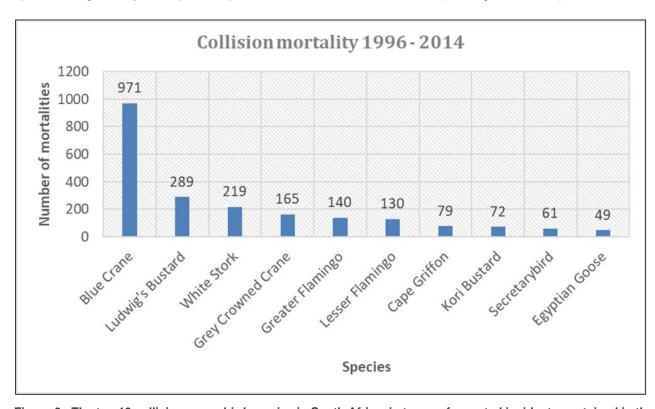


Figure 6: The top 10 collision prone bird species in South Africa, in terms of reported incidents contained in the Eskom/Endangered Wildlife Trust Strategic Partnership central incident register 1996 - 2014 (EWT unpublished data)

Power line collisions are generally accepted as a key threat to bustards (Raab *et al.* 2009; Raab *et al.* 2010; Jenkins & Smallie 2009; Barrientos *et al.* 2012, Shaw 2013). In one study, carcass surveys were performed under high voltage transmission lines in the Karoo for two years, and low voltage distribution lines for one year (Shaw 2013). Ludwig's Bustard was the most common collision victim (69% of carcasses), with bustards generally comprising 87% of mortalities recovered. Total annual mortality was estimated at 41% of the Ludwig's Bustard population, with Kori Bustards *Ardeotis kori* also dying in large numbers (at least 14% of the South African population killed in the Karoo alone). Karoo Korhaan was also recorded, but to a much lesser extent than Ludwig's Bustard. The reasons for the relatively low collision risk of this species probably include their smaller size (and hence greater agility in flight) as well as their more sedentary lifestyles, as local birds are familiar with their territory and are less likely to collide with power lines (Shaw 2013).

Using a controlled experiment spanning a period of nearly eight years (2008 to 2016), the Endangered Wildlife Trust (EWT) and Eskom tested the effectiveness of two types of line markers in reducing power line collision mortalities of large birds on three 400kV transmission lines near Hydra substation in the Karoo. Marking was highly effective for Blue Cranes, with a 92% reduction in mortality, and large birds in general with a 56% reduction in mortality, but not for bustards, including the endangered Ludwig's Bustard. The two different marking devices were approximately equally effective, namely spirals and bird flappers, they found no evidence supporting the preferential use of one type of marker over the other (Shaw et al. 2017).

While the intention is to place the majority of the medium voltage reticulation network underground at the wind farm, there are areas where the lines will run above ground. Priority species which most at risk of collisions with the medium voltage powerlines are the following: Black Stork, Blue Crane, Karoo Korhaan, Northern Black Korhaan, Ludwig's Bustard, Greater Flamingo, Secretarybird. Large dams and agricultural fields are particular high-risk areas.

#### 9 IMPACT RATING

Table 3 below is a summarised scoping level assessment of the anticipated impacts.

Table 3: Summarised scoping level assessment of the anticipated impacts

Impact	Nature of Impact	Extent of Impact	Significance (pre-mitigation)	No-Go Areas	Mitigation measures
During construction: Displacement due to disturbance associated with the construction of the wind turbines and associated infrastructure.	It is inevitable that a measure of displacement will take place for all priority species during the construction phase, due to the disturbance factor associated with the construction activities. This is likely to affect ground nesting species the most, as this could temporarily disrupt their reproductive cycle. Species which fall in this category are Ludwig's Bustard, Blue Crane, Karoo Korhaan, Northern Black Korhaan and Spotted Eagle-Owl. Some raptors might also be affected, e.g, Greater Kestrel which often breeds on crow nests which have been constructed on wind pumps. Some species might be able to recolonise the area after the completion of the construction phase, but for some species this might only be partially the case, resulting in lower densities than before once the WEF is operational, due to the disturbance factor of the operational turbines. In summary, the following species could be impacted by disturbance during the construction phase: Blue Crane, Karoo Korhaan, Ludwig's Bustard, Northern Black Korhaan, Spotted Eagle-Owl and Greater Kestrel.	Local	High	No avifaunal no-go areas were determined necessary for the mitigation of this anticipated impact.	Construction activity should be restricted to the immediate footprint of the infrastructure as far as possible.  Access to the remainder of the site should be strictly controlled to prevent unnecessary disturbance of priority species.  Measures to control noise and dust should be applied according to current best practice in the industry.
During construction: Displacement of priority species due to habitat transformation associated with construction of the wind turbines and associated infrastructure.	The network of roads is likely to result in significant habitat fragmentation, and it could have an effect on the density of several species, particularly larger terrestrial species such as Ludwig's Bustard, Blue Crane, Northern Black Korhaan and Karoo Korhaan. Given the expected density of the proposed turbine layout and associated road infrastructure, it is not expected that any priority species will be permanently displaced from the	Local	Low	No avifaunal no-go areas were determined necessary for the mitigation of this anticipated impact.	Maximum use should be made of existing access roads and the construction of new roads should be kept to a minimum.  The mitigation measures proposed by the vegetation specialist, including rehabilitation,

	development site. The building infrastructure and substations will all be situated in the same habitat, i.e., Karoo scrub. The habitat is not particularly sensitive, as far as avifauna is concerned, therefore the impact of the habitat transformation will be low given the extent of available habitat and the small size of the footprint. In summary, the following species are likely to be affected by habitat transformation: Blue Crane, Karoo Korhaan, Northern Black Korhaan, Ludwig's Bustard.				must be strictly implemented.
During operation: Mortality of priority species due to collisions with wind turbines.	The proposed development will pose a collision risk to several priority species which could occur regularly at the site. Species exposed to this risk are large terrestrial species i.e., mostly bustards such as Karoo Korhaan, Northern Black Korhaan, Ludwig's Bustard, and Blue Crane, although bustards and cranes generally seem to be not as vulnerable to turbine collisions as was originally anticipated (Ralston-Paton & Camagu 2019). Soaring priority species, i.e., species such as Tawny Eagle, Cape Vulture, Martial Eagle, Pale Chanting Goshawk, Lanner Falcon, Booted Eagle, Verreaux's Eagle, Greater Kestrel and Black Stork are most at risk of all the priority species likely to occur at the project site. In summary, the following priority species could be at risk of collisions with the turbines: African Fish Eagle, African Harrier-Hawk, Black Harrier, Black Stork, Black-winged Kite, Blue Crane, Booted Eagle, Common Buzzard, Greater Flamingo, Greater Kestrel, Jackal Buzzard, Karoo Korhaan, Lanner Falcon, Lesser Kestrel, Ludwig's Bustard, Martial Eagle, Northern Black Korhaan, Pale Chanting Goshawk, Secretarybird, Spotted Eagle-Owl, Tawny Eagle, Verreaux's Eagle, Western Barn Owl and Cape Vulture.	Local	High	A 3.7km No-Go zone should be implemented around the Verreaux's Eagle (FPVE3) nest at (-31.425449° 23.702398°).  A 750m No-Go zone should be implemented around the Jackal Buzzard nest at (-31.453311° 23.679073°)  An 800m turbine exclusion zone should be implemented at the large dam situated at -31.463982° 23.653370°  A 200m turbine exclusion zone should be implemented around the following boreholes:  -31.440357° 23.652781°  -31.455040° 23.701173°  -31.471173° 23.709321°  -31.462194° 23.727307°  -31.493728° 23.682023°	It is recommended that suitable pro-active mitigation be implemented at all turbines within a 5.2 km radius around all Verreaux's Eagle nests during daylight hours, once the wind farm commences with operations, to reduce the risk of collisions of Verreaux's Eagles with the turbines. Suitable pro-active mitigation measures should be selected prior to commencement of operation, informed by best-available information at the time of implementation.  All infilling for road construction should be compacted and all lose rock piles at the base or periphery of such infilling should be covered and packed down so as to eliminate all potential crevices and shelter for small mammals such as

				-31.487559° 23.722568° -31.486654° 23.727702°	Rock Hyraxes (the primary source of food for the Verreaux's Eagles).  Live-bird monitoring and carcass searches should be implemented in the operational phase, as per the most recent edition of the Best Practice Guidelines at the time (Jenkins et al. 2015) to assess collision rates.  If estimated annual collision rates indicate unacceptable mortality levels of priority species, i.e., if it exceeds the mortality threshold determined by the avifaunal specialist after consultation with other avifaunal specialists and BirdLife South Africa, additional measures will have to be implemented which could include shut down on demand or other proven mitigation measures.
During operation: Mortality of priority species due to electrocution on the medium voltage internal reticulation network	While the intention is to place the medium voltage reticulation network underground where possible, there are areas where the lines might have to run above ground, for technical reasons. In these instances, the poles could potentially pose an electrocution risk to raptors. In summary, the following priority species are expected to be vulnerable to electrocution: Spotted Eagle-Owl, Greater Kestrel, Pale Chanting Goshawk, Jackal Buzzard, Martial Eagle, Tawny Eagle, Verreaux's Eagle, African	Regional	High	No avifaunal no-go areas were determined necessary for the mitigation of this anticipated impact.	A raptor -friendly pole design must be used, and the pole design must be approved by the avifaunal specialist.

	Fish Eagle, African Harrier-Hawk, Black Stork, Black-winged Kite, Booted Eagle, Common Buzzard, Lanner Falcon, Lesser Kestrel, Western Barn Owl and Cape Vulture.				
During operation: Mortality of priority species due to collisions with the medium voltage internal reticulation network	While the intention is to place the majority of the medium voltage reticulation network underground at the wind farm, there are areas where the lines will run above ground. Priority species which most at risk of collisions with the medium voltage powerlines are the following: Black Stork, Blue Crane, Karoo Korhaan, Northern Black Korhaan, Ludwig's Bustard, Greater Flamingo, Secretarybird.	Regional	High	No reticulation lines should be constructed within 300m of the large dam at -31.463982° 23.653370°.	All internal medium voltage lines must be marked with Eskom approved Bird Flight Diverters according to the Eskom standard.

### 9.1 Environmental sensitivities

The following specific environmental sensitivities were identified from an avifaunal perspective:

#### • Large dams: 800m turbine No-Go zone

Surface water in this semi-arid habitat is crucially important for priority avifauna and many non-priority species. It is important to leave open space with no turbines for birds to access and leave the surface water area unhindered. Blue Cranes are also likely to at times roost in the larger dams and could fly in and out of these areas before dawn / after dusk which further necessitates a sufficient buffer around the dams.

#### • Boreholes: 200m turbine No-Go zone

Surface water in this semi-arid habitat is crucially important for priority avifauna and many non-priority species. It is important to leave open space with no turbines for birds to access and leave the surface water area unhindered.

### Verreaux's Eagle nest: 3.7km all infrastructure No-Go zone and 5.2km medium sensitivity zone

A 3.7km infrastructure free buffer zone must be implemented around the Verreaux's Eagle (SA status: Vulnerable) nest at -31.425449° 23.702398°. This is to reduce the collision risk. It is recommended that suitable pro-active mitigation be implemented at all turbines within a 5.2 km radius around the Verreaux's Eagle nest during daylight hours, once the wind farm commences with operations, to reduce the risk of collisions of Verreaux's Eagles with the turbines. Suitable pro-active mitigation measures should be selected prior to commencement of operation, informed by best-available information at the time of implementation.

#### Jackal Buzzard nest: 750m No-Go zone

A 750m No-Go zone should be implemented around the Jackal Buzzard nest at (-31.453311° 23.679073°) to reduce the risk of collisions.

See Figure 6 for the avifaunal sensitivities identified from a wind energy perspective.

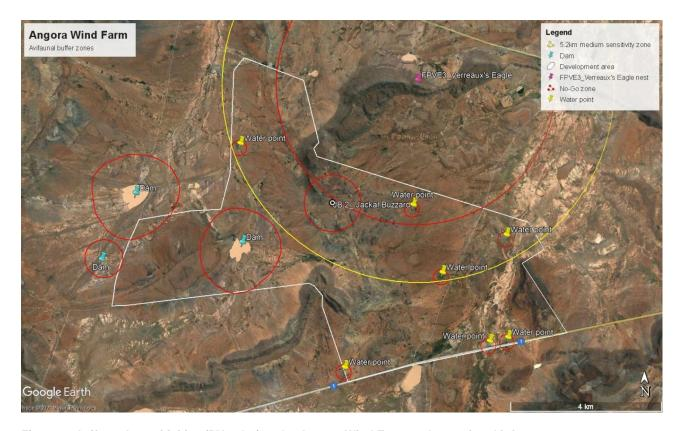


Figure 7: Avifaunal sensitivities (PV solar) at the Angora Wind Farm and associated infrastructure.

## 10 EIA PHASE

## 10.1 Plan of study

The following are proposed for the EIA Phase:

- The implementation of six avifaunal surveys, utilising transects, vantage point watches, focal points and incidental counts, to inform the assessment of the potential impacts of the planned infrastructure within the development footprint (see Appendix 3)<sup>4</sup>. The monitoring protocol is guided by the following:
  - Procedures for the Assessment and Minimum criteria for reporting on identified environmental themes in terms of sections 24(5)(a) and (h) and 44 of NEMA when applying for Environmental Authorisation (Gazetted October 2020)
  - Protocol for the specialist assessment and minimum report content requirements for environmental impacts om avifaunal species by onshore wind energy generation facilities where the electricity output is 20MW or more (Government Gazette No. 43110 – 20 March 2020).
  - Verreaux's Eagle Best Practice Guidelines (Ralston-Patton S. 2017. Verreaux's Eagles and Wind Farms.
     Guidelines for impact assessment, monitoring and mitigation. BirdLife South Africa, March 2017).
- The avifaunal specialists report will be structured around the following terms of reference:
  - Description of the affected environment from an avifaunal perspective.
  - Discussion of gaps in baseline data and other limitations.
  - o Description of the methodology that was used for the field surveys.

<sup>&</sup>lt;sup>4</sup> This is currently ongoing with three of the six surveys having been completed to date.

- Comparison of the site sensitivity recorded in the field with the sensitivity classification in the DFFE National Screening Tool and adjustment if necessary.
- o Provision of an overview of all applicable legislation.
- Provision of an overview of assessment methodology.
- Identification and assessment of the potential impacts of the proposed development on avifauna including cumulative impacts.
- Provision of sufficient mitigation measures to include in the Environmental Management Programme (EMPr).
- o Conclusion with an impact statement whether the PV facility is fatally flawed or may be authorised.

## 10.2 Environmental Management Programme

For each anticipated impact, management recommendations for the design, construction, and operational phase (where appropriate) will be drafted for inclusion in the project EMPr.

### 11 PRELIMINARY CONCLUSIONS

The proposed 140 MW Angora Wind Farm will have an anticipated high and low pre-mitigation negative impact on priority avifauna, which is expected to be reduced to medium and low with appropriate mitigation. No fatal flaws are expected to be discovered during the investigations.

### 12 REFERENCES

- ALONSO, J. A. AND ALONSO, J. C. 1999 Collision of birds with overhead transmission lines in Spain. Pp. 57–82 in Ferrer, M. and Janss, G. F. E., eds. Birds and power lines: Collision, electrocution and breeding. Madrid, Spain: Quercus.Google Scholar
- Altamont Pass Avian Monitoring Team. 2008. Bird Fatality Study at Altamont Pass Wind Resource Area October 2005 – September 2007. Draft Report prepared for the Almeda County Scientific Review Committee
- ANIMAL DEMOGRAPHY UNIT. 2021. The southern African Bird Atlas Project 2. University of Cape Town. http://sabap2.adu.org.za.
- AVIAN POWER LINE INTERACTION COMMITTEE (APLIC). 2012. Mitigating Bird Collisions with Power Lines: The State of the Art in 2012. Edison Electric Institute. Washington D.C.
- BARRIENTOS R, PONCE C, PALACIN C, MARTÍN CA, MARTÍN B, ET AL. 2012. Wire marking results in a small but significant reduction in avian mortality at power lines: A BACI Designed Study. PLoS ONE 7(3): e32569. doi:10.1371/journal.pone.0032569.
- BARRIENTOS, R., ALONSO, J.C., PONCE, C., PALACÍN, C. 2011. Meta-Analysis of the effectiveness of marked wire in reducing avian collisions with power lines. Conservation Biology 25: 893-903.
- Barrios, L. & Rodríguez, A. 2004. Behavioural and environmental correlates of soaring-bird mortality at onshore wind turbines. Journal of Applied Ecology. Volume 41. Issue 1. pp72-81.
- BEAULAURIER, D.L. 1981. Mitigation of bird collisions with transmission lines. Bonneville Power Administration. U.S. Dept. of Energy.
- BERNARDINO, J., BEVANGER, K., BARRIENTOS, R., DWYER, J.F. MARQUES, A.T., MARTINS, R.C., SHAW, J.M., SILVA, J.P., MOREIRA, F. 2018. Bird collisions with power lines: State of the art and priority areas for research. https://doi.org/10.1016/j.biocon.2018.02.029. Biological Conservation 222 (2018) 1 13.

- CARETTE, M., ZAPATA-SANCHEZ, J.A., BENITEZ, R.J., LOBON, M. & DONAZAR, J.A. (In press) Large scale risk-assessment of wind farms on population viability of a globally endangered long-lived raptor. Biol. Cons. (2009), doi: 10.1016/j.biocon.2009.07.027.
- DE LUCAS, M., JANSS, G.F.E., WHITFIELD, D.P. & FERRER, M. 2008. Collision fatality of raptors in wind farms does not depend on raptor abundance. Journal of Applied Ecology 45, 1695 1703.
- DREWITT, A.L. & LANGSTON, R.H.W. 2006. Assessing the impacts of wind farms on birds. Ibis 148, 29-
- ENDANGERED WILDLIFE TRUST. 2014. Central incident register for powerline incidents. Unpublished data.
- ERICKSON, W. P., G. D. JOHNSON, AND D. P. YOUNG, JR. 2005. A summary and comparison of bird mortality form anthropogenic causes with an emphasis on collisions. U.S. Department of Agriculture Forest Service General Technical Report PSW-GTR-191, Albany, California, USA.
- ERICKSON, W. P., G. D. JOHNSON, M. D. STRICKLAND, D. P. YOUNG, JR., K. J. SERNKA, AND R. E. GOOD. 2001. Avian collisions with wind turbines: a summary of existing studies and comparisons to other sources of avian collision mortality in the United States. National Wind Coordinating Committee, c/o RESOLVE, Washington, D.C., USA.
- EVERAERT, J., DEVOS, K. & KUIJKEN, E. 2001. Windturbines en vogels in Vlaanderen: Voorlopige Onderzoeksresultaten En Buitenlandse Bevindingen [Wind Turbines and Birds in Flanders (Belgium): Preliminary Study Results in a European Context]. Instituut Voor Natuurbehoud. Report R.2002.03. Brussels B.76pp. Brussels, Belgium: Institut voor Natuurbehoud.
- EWEA 2003. Wind Energy The Facts. Volume 4: Environment. The European Wind Energy Association (EWEA), and the European Commission's Directorate General for Transport and Energy (DG TREN). pp182-184. (www.ewea.org/documents/)
- FARFÁN M.A., VARGAS J.M., DUARTE J. AND REAL R. (2009). What is the impact of wind farms on birds? A case study in southern Spain. Biodiversity Conservation. 18:3743-3758.
- FERRER, M., DE LUCAS, M., JANSS, G.F.E., CASADO, E., MUNOZ, A.R., BECHARD, M.J., CALABUIG,C.P. 2012. Weak relationship between risk assessment studies and recorded mortality on wind farms. Journal of Applied Ecology. 49. p38-46.
- FOX, A.D., DESHOLM, M., KAHLERT, J., CHRISTENSEN, T.K. & KRAG PETERSEN, I.B. 2006. Information needs to support environmental impact assessments of the effects of European marine offshore wind farms on birds. In Wind, Fire and Water: Renewable Energy and Birds. Ibis 148 (Suppl. 1): 129–144.
- HARRISON, J.A., ALLAN, D.G., UNDERHILL, L.G., HERREMANS, M., TREE, A.J., PARKER, V & BROWN, C.J. (eds). 1997. The atlas of southern African birds. Vol 1 & 2. BirdLife South Africa, Johannesburg.
- HOBBS, J.C.A. & LEDGER J.A. 1986a. The Environmental Impact of Linear Developments; Power lines and Avifauna. Proceedings of the Third International Conference on Environmental Quality and Ecosystem Stability. Israel, June 1986.
- HOBBS, J.C.A. & LEDGER J.A. 1986b. Power lines, Birdlife and the Golden Mean. Fauna and Flora, 44:23-27.
- HOCKEY, P.A.R., DEAN, W.R.J, AND RYAN, P.G. 2005. Robert's Birds of Southern Africa, seventh edition. Trustees of the John Voelcker Bird Book Fund, Cape Town.
- HÖTKER, H., THOMSEN, K.-M. & H. JEROMIN. 2006. Impacts on biodiversity of exploitation of renewable energy sources: the example of birds and bats - facts, gaps in knowledge, demands for further research, and ornithological guidelines for the development of renewable energy exploitation. Michael-Otto-Institut im NABU, Bergenhusen.

- HOWELL, J.A. & DIDONATO, J.E. 1991. Assessment of avian use and mortality related to wind turbine operations: Altamont Pass, Alameda and Contra Costa Counties, California, September 1988 Through August 1989. Final report prepared for Kenentech Windpower.
- HUNT, W.G. 2001. Continuing studies of golden eagles at Altamont Pass. Proceedings of the National Avian-Wind Power Planning Meeting IV.
- HUNT, W.G., JACKMAN, R.E., HUNT, T.L., DRISCOLL, D.E. & CULP, L. 1999. A Population Study of Golden Eagles in the Altamont Pass Wind Resource Area: Population Trend Analysis 1994–97. Report to National Renewable Energy Laboratory, Subcontract XAT-6-16459–01. Santa Cruz: University of California.
- JENKINS A R; VAN ROOYEN C S; SMALLIE J J; ANDERSON M D & SMIT H A. 2015. Best practice guidelines for avian monitoring and impact mitigation at proposed wind energy development sites in southern Africa. Endangered Wildlife Trust and Birdlife South Africa.
- JENKINS, A. & SMALLIE, J. 2009. Terminal velocity: the end of the line for Ludwig's Bustard? Africa Birds and Birding. Vol 14, No 2.
- JENKINS, A., DE GOEDE, J.H. & VAN ROOYEN, C.S. 2006. Improving the products of the Eskom Electric Eagle Project. Unpublished report to Eskom. Endangered Wildife Trust.
- JENKINS, A.R., DE GOEDE, J.H., SEBELE, L. & DIAMOND, M. 2013. Brokering a settlement between eagles and industry: sustainable management of large raptors nesting on power infrastructure. Bird Conservation International 23: 232-246.
- JENKINS, A.R., SMALLIE, J.J. & DIAMOND, M. 2010. Avian collisions with power lines: a global review of causes and mitigation with a South African perspective. Bird Conservation International 20: 263-278.
- JOHNSON, G.D., STRICKLAND, M.D., ERICKSON, W.P. & YOUNG, D.P. 2007. Use of data to develop mitigation measures for wind power impact on birds. In: De Lucas, M., Janss, G.F.E., & Ferrer, M eds: Birds and Wind Farms Risk Assessment and Mitigation. Quercus, Madrid.
- JOHNSON, G.D., STRICKLAND, M.D., ERICKSON, W.P., SHEPERD, M.F. & SHEPERD D. A. 2000. Avian Monitoring Studies at the Buffalo Ridge, Minnesota Wind Resource Area: Results of a four-year study. Technical Report prepared for Northern States Power Company, Minneapolis, MN 262pp.
- KESKIN, G., DURMUS, S., ŐZELMAS, Ű AND KARAKAYA, M. 2019. Effects of wing loading on take-off and turning performance which is a decisive factor in the selection of resting location of the Great Bustard (*Otis tarda*). Biological Diversity and Conservation 12(3):28-32. DOI: 10.5505/biodicon.2019.69875
- KOOPS, F.B.J. & DE JONG, J. 1982. Vermindering van draadslachtoffers door markering van hoogspanningsleidingen in de omgeving van Heerenveen. Electrotechniek 60 (12): 641 646.
- Kruckenberg, H. & Jaene, J. 1999. Zum Einfluss eines Windparks auf die Verteilung weidender Bläßgänse im Rheiderland (Landkreis Leer, Niedersachsen). Natur Landsch. 74: 420–427.
- KRUGER, R. & VAN ROOYEN, C.S. 1998. Evaluating the risk that existing power lines pose to large raptors by using risk assessment methodology: The Molopo Case Study. Proceedings of the 5th World Conference on Birds of Prey and Owls. August 4-8,1998. Midrand, South Africa.
- KRUGER, R. 1999. Towards solving raptor electrocutions on Eskom Distribution Structures in South Africa. Bloemfontein (South Africa): University of the Orange Free State. (M. Phil. Mini-thesis)
- LANGGEMACH, T. 2008. Memorandum of Understanding for the Middle-European population of the Great Bustard, German National Report 2008. Landesumweltamt Brandenburg (Brandenburg State Office for Environment).
- LANGSTON, R.H.W. & PULLAN, J.D. 2003. Wind farms and birds: an analysis of the effects of wind farms on birds, and guidance on environmental assessment criteria and site selection issues. Report written by Birdlife International on behalf of the Bern Convention. Council Europe Report T-PVS/Inf
- LARSEN, J.K. & MADSEN, J. 2000. Effects of wind turbines and other physical elements on field utilization by pink-footed geese (*Anser brachyrhynchus*): A landscape perspective. Landscape Ecol. 15: 755–764.

- LEDDY, K.L., HIGGINS, K.F., NAUGLE, D.E., 1999. Effects of wind turbines on upland nesting birds in conservation reserve program grasslands. Wilson Bulletin 11, 100–104.
- LEDGER, J. 1983. Guidelines for Dealing with Bird Problems of Transmission Lines and Towers. Eskom Test and Research Division. (Technical Note TRR/N83/005).
- LEDGER, J.A. & ANNEGARN H.J. 1981. Electrocution Hazards to the Cape Vulture (Gyps coprotheres) in South Africa. Biological Conservation 20:15-24.
- LEDGER, J.A. 1984. Engineering Solutions to the Problem of Vulture Electrocutions on Electricity Towers. The Certificated Engineer, 57:92-95.
- LEDGER, J.A., J.C.A. HOBBS & SMITH T.V. 1992. Avian Interactions with Utility Structures: Southern African Experiences. Proceedings of the International Workshop on Avian Interactions with Utility Structures. Miami (Florida), Sept. 13-15, 1992. Electric Power Research Institute.
- MADDERS, M & WHITFIELD, D.P. Upland raptors and the assessment of wind farm impacts. 2006. Ibis.
   Volume 148, Issue Supplement s1. pp 43-56.
- MARNEWICK M.S., RETIEF, E.F., THERON, N.T., WRIGHT, D.R., & ANDERSON, T.A. 2015. Important Bird and Biodiversity Areas of South Africa. Johannesburg: BirdLife South Africa.
- MARTIN, G., SHAW, J., SMALLIE J. & DIAMOND, M. 2010. Bird's eye view How birds see is key to avoiding power line collisions. Eskom Research Report. Report Nr: RES/RR/09/31613.
- MUCINA. L. & RUTHERFORD, M.C. (EDS) 2006. The vegetation of South Africa, Lesotho and Swaziland. Strelitzia 19. South African National Biodiversity Institute, Pretoria.
- ORLOFF, S. & FLANNERY, A. 1992. Wind turbine effects on avian activity, habitat use and mortality in Altamont Pass and Solano County Wind Resource Areas, 1989–91. California. Energy Commission.
- PEARCE-HIGGINS J.W, STEPHEN L, LANGSTON R.H.W, BAINBRIDGE, I.P.& R BULLMAN. The distribution of breeding birds around upland wind farms. Journal of Applied Ecology 2009, 46, 1323–1331
- PEARCE-HIGGINS, J.W., STEPHEN, L., DOUSE, A., & LANGSTON, R.H.W. Greater impacts on bird populations during construction than subsequent operation: result of multi-site and multi-species analysis. Journal of Applied Ecology 2012, 49, 396-394.
- PEDERSEN, M.B. & POULSEN, E. 1991. Impact of a 90 m/2MW wind turbine on birds. Avian responses to the implementation of the Tjaereborg wind turbine at the Danish Wadden Sea. Danske Vildtunderogelser Haefte 47. Rønde, Denmarks Danmarks Miljøundersøgelser.
- PEROLD V, RALSTON-PATON S & RYAN P (2020): On a collision course? The large diversity of birds killed by wind turbines in South Africa, Ostrich, DOI: 10.2989/00306525.2020.1770889
- RAAB, R., JULIUS, E., SPAKOVSZKY, P. & NAGY, S. 2009. Guidelines for best practice on mitigating
  impacts of infrastructure development and afforestation on the Great Bustard. Prepared for the
  Memorandum of Understanding on the conservation and management of the Middle-European population
  of the Great Bustard under the Convention on Migratory species (CMS). Birdlife International. European
  Dvision.
- RAAB, R., SPAKOVSZKY, P., JULIUS, E., SCHÜTZ, C. & SCHULZE, C. 2010. Effects of powerlines on flight behaviour of the West-Pannonian Great Bustard *Otis tarda* population. Bird Conservation International. Birdlife International.
- RALSTON-PATTON S. 2017. Verreaux's Eagles and Wind Farms. Guidelines for impact assessment, monitoring and mitigation. BirdLife South Africa, March 2017
- RALSTON-PATTON, M & CAMAGU, N. 2019. Birds & Renewable Energy Update for 2019. Birds and Renewable Energy Forum, 10 October 2019. BirdLife South Africa.
- RETIEF E.F., DIAMOND M, ANDERSON M.D., SMIT, H.A., JENKINS, A & M. BROOKS. 2012. Avian Wind Farm Sensitivity Map. Birdlife South Africa <a href="http://www.birdlife.org.za/conservation/birds-and-wind-energy/windmap">http://www.birdlife.org.za/conservation/birds-and-wind-energy/windmap</a>.

- SCOTTISH NATURAL HERITAGE (2005, revised 2010) Survey methods for use in assessing the impacts
  of onshore windfarms on bird communities. SNH Guidance. SNH, Battleby.
- SCOTTISH NATURAL HERITAGE. 2010. Use of Avoidance Rates in the SNH Wind Farm Collision Risk Model. SNH Avoidance Rate Information & Guidance Note.
- SHAW, J.M. 2013. Power line collisions in the Karoo: Conserving Ludwig's Bustard. Unpublished PhD thesis. Percy FitzPatrick Institute of African Ornithology, Department of Biological Sciences, Faculty of Science University of Cape Town May 2013.
- SHAW, J.M., PRETORIUS, M.D., GIBBONS, B., MOHALE, O., VISAGIE, R., LEEUWNER, J.L.& RYAN, P.G. 2017. The effectiveness of line markers in reducing power line collisions of large terrestrial birds at De Aar, Northern Cape. Eskom Research, Testing and Development. Research Report. RES/RR/17/1939422.
- SMALLWOOD, K. S. (2013), Comparing bird and bat fatality-rate estimates among North American windenergy projects. Wildlife Society Bulletin, 37: 19–33. doi: 10.1002/wsb.260.
- South African Bird Atlas Project 2. Accessed on 30 June 2021. http://sabap2.adu.org.za.
- SPORER, M.K., DWYER, J.F., GERBER, B.D, HARNESS, R.E, PANDEY, A.K. 2013. Marking Power Lines to Reduce Avian Collisions Near the Audubon National Wildlife Refuge, North Dakota. Wildlife Society Bulletin 37(4):796–804; 2013; DOI: 10.1002/wsb.329
- STEWART, G.B., COLES, C.F. & PULLIN, A.S. 2004. Effects of Wind Turbines on Bird Abundance. Systematic Review no. 4. Birmingham, UK: Centre for Evidence-based Conservation.
- STEWART, G.B., PULLIN, A.S. & COLES, C.F. 2007. Poor evidence-base for assessment of windfarm impacts on birds. Environmental Conservation. 34, 1-11.
- TAYLOR, M.R., PEACOCK F, & WANLESS R.W (eds.) 2015. The Eskom Red Data Book of Birds of South Africa, Lesotho and Swaziland. BirdLife South Africa, Johannesburg, South Africa.
- TAYLOR, M.R., PEACOCK F, & WANLESS R.W (eds.) 2015. The Eskom Red Data Book of Birds of South Africa, Lesotho and Swaziland. BirdLife South Africa, Johannesburg, South Africa.
- THELANDER, C.G., SMALLWOOD, K.S. & RUGGE, L. 2003. Bird Risk Behaviours and Fatalities at the Altamont Pass Wind Resource Area. Report to the National Renewable Energy Laboratory, Colorado.
- UGORETZ, S. 2001. Avian mortalities at tall structures. In: Proceedings of the National Avian Wind Power Planning Meeting IV pp. 165-166. National Wind Coordinating Committee. Washington DC.
- VAN ROOYEN, C.S. & LEDGER, J.A. 1999. Birds and utility structures: Developments in southern Africa.
   Pp 205-230, in Ferrer, M. & G.F.M. Janns. (eds.). Birds and Power lines. Quercus, Madrid (Spain). Pp 238.
- VAN ROOYEN, C.S. & TAYLOR, P.V. 1999. Bird Streamers as probable cause of electrocutions in South Africa. EPRI Workshop on Avian Interactions with Utility Structures 2-3 December 1999. Charleston, South Carolina
- VAN ROOYEN, C.S. 1998. Raptor mortality on power lines in South Africa. Proceedings of the 5th World Conference on Birds of Prey and Owls. Midrand (South Africa), Aug.4 8, 1998.
- VAN ROOYEN, C.S. 1999. An overview of the Eskom-EWT Strategic Partnership in South Africa. EPRI Workshop on Avian Interactions with Utility Structures Charleston (South Carolina), Dec. 2-3 1999.
- Van Rooyen, C.S. 2000. An overview of Vulture Electrocutions in South Africa. Vulture News, 43: 5-22. (Vulture Study Group, Johannesburg, South Africa).
- VAN ROOYEN, C.S. 2000. An overview of Vulture Electrocutions in South Africa. Vulture News, 43: 5-22. (Vulture Study Group, Johannesburg, South Africa).
- VAN ROOYEN, C.S. 2004. The Management of Wildlife Interactions with overhead lines. In: The fundamentals and practice of Overhead Line Maintenance (132kV and above), pp217-245. Eskom Technology, Services International, Johannesburg.

- VAN ROOYEN, C.S. 2007. Eskom-EWT Strategic Partnership: Progress Report April-September 2007. Endangered Wildlife Trust, Johannesburg.
- VAN ROOYEN, C.S. VOSLOO, H.F. & R.E. HARNESS. 2002. Eliminating bird streamers as a cause of faulting on transmission lines in South Africa. Proceedings of the IEEE 46th Rural Electric Power Conference. Colorado Springs (Colorado), May. 2002.
- VERDOORN, G.H. 1996. Mortality of Cape Griffons Gyps coprotheres and African Whitebacked Vultures
   *Pseudogyps africanus* on 88kV and 132kV power lines in Western Transvaal, South Africa, and mitigation
   measures to prevent future problems. Proceedings of the 2nd International Conference on Raptors: Urbino
   (Italy), Oct. 2-5, 1996.

# APPENDIX 1: SABAP 2 SPECIES LIST FOR THE BROADER AREA

		Full protocol reporting ate	ad hoc protocol reporting rate	Global status	Regional status
Species	Taxonomic name	Full pr	d hoc eporti	ilobal	egior
Acacia Pied Barbet	Tricholaema leucomelas	50.00	9.09		Ľ
African Fish Eagle	Haliaeetus vocifer	2.08	0.00		
African Harrier-Hawk	Polyboroides typus	6.25	3.03		
African Hoopoe	Upupa africana	16.67	3.03		
African Palm Swift	Cypsiurus parvus	8.33	3.03		
African Pipit	Anthus cinnamomeus	20.83	3.03		
African Red-eyed Bulbul	Pycnonotus nigricans	60.42	13.64		
African Reed Warbler	Acrocephalus baeticatus	10.42	0.00		
African Rock Pipit	Anthus crenatus	8.33	0.00	NT	NT
African Sacred Ibis	Threskiornis aethiopicus	12.50	0.00	INI	INI
African Spoonbill	Platalea alba	6.25	4.55		
African Stonechat	Saxicola torquatus	2.08	0.00		
Alpine Swift	Tachymarptis melba	4.17	0.00		
•	Myrmecocichla formicivora	62.50	25.76		
Ant-eating Chat					
Barn Swallow Black Harrier	Hirundo rustica Circus maurus	29.17	12.12	EN	EN
Black Stork		2.08 4.17	0.00	LC	VU
	Ciconia nigra	1		LC	VU
Black-eared Sparrow-Lark	Eremopterix australis	18.75	3.03		
Black-headed Canary Black-headed Heron	Serinus alario	25.00 12.50	0.00		
	Ardea melanocephala  Vanellus armatus		4.55		
Blacksmith Lapwing		37.50	1.52		
Black-throated Canary	Crithagra atrogularis Elanus caeruleus	25.00			
Black-winged Kite		2.08	0.00		
Black-winged Stilt	Himantopus himantopus	12.50	1.52	1/11	NIT
Blue Crane	Grus paradisea	62.50	18.18	VU	NT
Bokmakierie	Telophorus zeylonus	56.25	13.64		
Booted Eagle	Hieraaetus pennatus	6.25	0.00		
Brown-hooded Kingfisher Brown-throated Martin	Halcyon albiventris Riparia paludicola	4.17 14.58	0.00		
Buffy Pipit	Anthus vaalensis				
Cape Bunting	Emberiza capensis	6.25 37.50	0.00 4.55		
			3.03		
Cape Canary	Serinus canicollis	12.50			
Cape Crow Cape Penduline Tit	Corvus capensis	8.33	4.55		
•	Anthoscopus minutus	29.17	4.55		
Cape Robin-Chat	Cossypha caffra	31.25	3.03		
Cape Shoveler	Spatula smithii	2.08	1.52		
Cape Sparrow	Passer melanurus	83.33	16.67		
Cape Teal	Anas capensis	4.17	3.03		
Cape Turtle Dove	Streptopelia capicola	62.50	6.06		
Cape Wagtail Cape Weaver	Motacilla capensis	64.58	4.55		
CAUE VVEAVEL	Ploceus capensis	4.17	1.52	Ī	Ì
Cape White-eye	Zosterops virens	10.42	1.52		

Species	Taxonomic name	Full protocol reporting rate	ad hoc protocol reporting rate	Global status	Regional status
Chat Flycatcher	Melaenornis infuscatus	54.17	7.58		
Chestnut-vented Warbler	Curruca subcoerulea	16.67	1.52		
Common Buzzard	Buteo buteo	2.08	7.58		
Common Greenshank	Tringa nebularia	10.42	1.52		
Common Moorhen	Gallinula chloropus	2.08	0.00		
Common Sandpiper	Actitis hypoleucos	2.08	0.00		
Common Swift	Apus apus	2.08	1.52		
Common Waxbill	Estrilda astrild	14.58	1.52		
Desert Cisticola	Cisticola aridulus	22.92	3.03		
Diederik Cuckoo	Chrysococcyx caprius	10.42	1.52		
Double-banded Courser	Rhinoptilus africanus	4.17	0.00		
Dusky Sunbird	Cinnyris fuscus	25.00	0.00		
Eastern Clapper Lark	Mirafra fasciolata	70.83	21.21		
Egyptian Goose	Alopochen aegyptiaca	37.50	6.06		
European Bee-eater	Merops apiaster	16.67	0.00		
Fairy Flycatcher	Stenostira scita	12.50	1.52		
Familiar Chat	Oenanthe familiaris	27.08	6.06		
Fiscal Flycatcher	Melaenornis silens	33.33	3.03		
•	Dicrurus adsimilis	6.25	1.52		
Fork-tailed Drongo			1.52	LC	NT
Greater Flamingo	Phoenicopterus roseus	4.17		LC	INI
Greater Kestrel	Falco rupicoloides	31.25	3.03		
Greater Striped Swallow	Cecropis cucullata	33.33	10.61		
Grey Heron	Ardea cinerea	8.33	1.52		
Grey Tit	Melaniparus afer	18.75	4.55		
Grey-backed Cisticola	Cisticola subruficapilla	29.17	6.06		
Grey-backed Sparrow-Lark	Eremopterix verticalis	39.58	15.15		
Grey-winged Francolin	Scleroptila afra	8.33	1.52		
Hadada Ibis	Bostrychia hagedash	33.33	1.52		
Hamerkop	Scopus umbretta	8.33	1.52		
Helmeted Guineafowl	Numida meleagris	12.50	1.52		
House Sparrow	Passer domesticus	22.92	3.03		
Jackal Buzzard	Buteo rufofuscus	43.75	16.67		
Karoo Chat	Emarginata schlegelii	25.00	6.06		
Karoo Eremomela	Eremomela gregalis	2.08	6.06		
Karoo Korhaan	Eupodotis vigorsii	52.08	7.58	LC	NT
Karoo Lark	Calendulauda albescens	2.08	0.00		
Karoo Long-billed Lark	Certhilauda subcoronata	54.17	9.09		
Karoo Prinia	Prinia maculosa	43.75	7.58		
Karoo Scrub Robin	Cercotrichas coryphoeus	83.33	19.70		
Karoo Thrush	Turdus smithi	39.58	3.03		
Kittlitz's Plover	Charadrius pecuarius	6.25	1.52		
Lanner Falcon	Falco biarmicus	2.08	3.03	LC	VU
Large-billed Lark	Galerida magnirostris	50.00	13.64		
Lark-like Bunting	Emberiza impetuani	72.92	19.70		
Laughing Dove	Spilopelia senegalensis	35.42	7.58		
Layard's Warbler	Curruca layardi	25.00	1.52		
Lesser Kestrel	Falco naumanni	2.08	1.52		
Lesser Swamp Warbler	Acrocephalus gracilirostris	12.50	0.00		
Levaillant's Cisticola	Cisticola tinniens	6.25	0.00		

Species	Taxonomic name	Full protocol reporting ate	ad hoc protocol reporting rate	Global status	Regional status
Little Bittern	Ixobrychus minutus	2.08	0.00		
Little Grebe	Tachybaptus ruficollis	4.17	0.00		
Little Stint	Calidris minuta	4.17	0.00		
Little Swift	Apus affinis	22.92	3.03		
Long-billed Crombec	Sylvietta rufescens	14.58	0.00		
Ludwig's Bustard	Neotis ludwigii	45.83	7.58	EN	EN
Malachite Sunbird	Nectarinia famosa	8.33	0.00		
Marsh Sandpiper	Tringa stagnatilis	2.08	0.00		
Martial Eagle	Polemaetus bellicosus	10.42	1.52	VU	EN
Mountain Wheatear	Myrmecocichla monticola	43.75	6.06	10	
Namaqua Dove	Oena capensis	14.58	10.61		
Namaqua Sandgrouse	Pterocles namagua	29.17	3.03		
Neddicky	Cisticola fulvicapilla	0.00	1.52		
Nicholson's Pipit	Anthus nicholsoni	14.58	1.52		
Northern Black Korhaan	Afrotis afraoides	72.92	21.21		
Orange River White-eye	Zosterops pallidus	4.17	0.00		
Pale Chanting Goshawk	Melierax canorus	45.83	13.64		
Pale-winged Starling	Onychognathus nabouroup	62.50	3.03		
Pearl-breasted Swallow	Hirundo dimidiata	4.17	0.00		
Pied Avocet	Recurvirostra avosetta	16.67	6.06		
Pied Crow	Corvus albus	81.25	48.48		
Pied Starling	Lamprotornis bicolor	35.42	9.09		
Pink-billed Lark	Spizocorys conirostris	2.08	0.00		
Pin-tailed Whydah	Vidua macroura	16.67	1.52		
Plain-backed Pipit	Anthus leucophrys	18.75	1.52		
Pririt Batis	Batis pririt	2.08	1.52		
Red-billed Quelea	Quelea quelea	29.17	3.03		
Red-billed Teal	Anas erythrorhyncha	14.58	3.03		
Red-capped Lark	Calandrella cinerea	20.83	0.00		
Red-eyed Dove	Streptopelia semitorquata	35.42	4.55		
Red-faced Mousebird	Urocolius indicus	14.58	3.03		
Red-headed Finch	Amadina erythrocephala	4.17	9.09		
Red-knobbed Coot	Fulica cristata	6.25	0.00		
Red-winged Starling	Onychognathus morio	20.83	4.55		
Reed Cormorant	Microcarbo africanus	2.08	0.00		
Rock Kestrel	Falco rupicolus	41.67	3.03		
Rock Martin	Ptyonoprogne fuligula	58.33	7.58		
Rufous-cheeked Nightjar	Caprimulgus rufigena	4.17	0.00		
Rufous-eared Warbler	Malcorus pectoralis	75.00	28.79		
Sabota Lark	Calendulauda sabota	52.08	9.09		
Scaly-feathered Weaver	Sporopipes squamifrons	0.00	3.03	1/11	\/  \
Secretarybird	Sagittarius serpentarius  Monticola brevipes	12.50	6.06	VU	VU
	WORTHOUS DIEVIDES	2.08	1.52	ļ	
Short-toed Rock Thrush		EG OF	7.50		
Sickle-winged Chat	Emarginata sinuata	56.25	7.58		
		56.25 12.50 47.92	7.58 6.06 4.55		

Species	Taxonomic name	Full protocol reporting rate	ad hoc protocol reporting rate	Global status		Regional status
Southern Double-collared	Oissussia abababasa	0.00	0.00			
Sunbird Southern Grey-headed	Cinnyris chalybeus	2.08	0.00			
Sparrow	Passer diffusus	35.42	4.55			
Southern Masked Weaver	Ploceus velatus	66.67	10.61			
Southern Red Bishop	Euplectes orix	31.25	7.58			
Speckled Pigeon	Columba guinea	54.17	10.61			
Spike-heeled Lark Spotted Eagle-Owl	Chersomanes albofasciata Bubo africanus	77.08 8.33	18.18			
Spotted Thick-knee	Burhinus capensis	2.08	1.52			
Spur-winged Goose	Plectropterus gambensis	8.33	4.55			
Tawny Eagle	Aguila rapax	12.50	3.03	VU	EN	
Three-banded Plover	Charadrius tricollaris	33.33	0.00			
Tractrac Chat	Emarginata tractrac	2.08	4.55			
Verreaux's Eagle	Aquila verreauxii	18.75	1.52	LC	VU	
Wattled Starling	Creatophora cinerea	4.17	0.00			
Western Barn Owl	Tyto alba	2.08	0.00			
Western Cattle Egret	Bubulcus ibis	2.08	0.00			
White-backed Mousebird	Colius colius	45.83	7.58			
White-breasted Cormorant	Phalacrocorax lucidus	4.17	0.00			
White-necked Raven	Corvus albicollis	35.42	10.61			
White-rumped Swift	Apus caffer	14.58	9.09			
White-throated Canary	Crithagra albogularis	62.50	10.61			
White-throated Swallow	Hirundo albigularis	14.58	1.52			
Yellow Canary	Crithagra flaviventris	16.67	4.55			
Yellow-bellied Eremomela	Eremomela icteropygialis	39.58	9.09			
Yellow-billed Duck	Anas undulata	20.83	3.03			

## **APPENDIX 2: HABITAT FEATURES AT THE PROJECT SITE**



Figure 1: Typical Nama Karoo habitat at the project site, which comprises the vast majority of the project site.



Figure 2: A Tawny Eagle nest (FPTE1) on the Droërivier Hydra 400kV transmission line



Figure 3: An example of a large dam at the project site



Figure 4: An example of alien trees at the project site



Figure 5: Rocky ridges and inselbergs at the project site



Figure 6: A borehole with a water reservoir at the project site

#### **APPENDIX 3: PRE-CONSTRUCTION MONITORING**

Monitoring is conducted in the following manner:

- Two drive transects were identified totalling 14km on the development site and one drive transect in the control site with a total length of 7.59km.
- Two monitors travelling slowly (± 10km/h) in a vehicle record all birds on both sides of the transect. The
  observers stop at regular intervals (every 500m) to scan the environment with binoculars. Drive transects are
  counted three times per sampling session.
- In addition, 8 walk transects of 1km each were identified at the wind development areas, and 9 transects of 1km each at the solar development area, and two at the control site. The wind transects are counted 4 times per each seasonal sampling season. The PV transects are counted 4 times in spring and then again 4 times in autumn. All birds are recorded during walk transects.
- The following variables were recorded:
  - Species
  - o Number of birds
  - Date
  - Start time and end time
  - Estimated distance from transect
  - Wind direction
  - Wind strength (estimated Beaufort scale)
  - Weather (sunny; cloudy; partly cloudy; rain; mist)
  - Temperature (cold; mild; warm; hot)
  - Behaviour (flushed; flying-display; perched; perched-calling; perched-hunting; flying-foraging; flying-commute; foraging on the ground) and
  - o Co-ordinates (priority species only)

The aim with drive transects is primarily to record large priority species (i.e. raptors and large terrestrial species), while walk transects are primarily aimed at recording small passerines. The objective of the transect monitoring is to gather baseline data on the use of the site by birds in order to measure potential displacement by the wind and solar farm activities.

- Eight vantage points (VPs) were identified from which the majority of the wind buildable area can be observed, to record the flight altitude and patterns of priority species. One VP was also identified on the control site. The following variables are recorded for each flight:
  - Species
  - Number of birds
  - o Date
  - Start time and end time
  - Wind direction
  - Wind strength (estimated Beaufort scale 1-7)
  - Weather (sunny; cloudy; partly cloudy; rain; mist)
  - Temperature (cold; mild; warm; hot)
  - o Flight altitude (high i.e. above rotor height; medium i.e. rotor height; low i.e. below rotor height)
  - Flight mode (soar; flap; glide; kite; hover) and
  - Flight time (in 15 second intervals).

The objective of vantage point counts is to measure the potential collision risk with the turbines.

A total of twelve potential focal points (FPs) of bird activity were identified and are being monitored. The focal points are as follows:

- FP ME1: Martial Eagle nest on Droërivier Hydra 1 400kV
- FPME 2: Martial Eagle nest on Droërivier Hydra 1 400kV
- FP TE1: Tawny Eagle nest on Droërivier Hydra 2 400kV
- FP TE2: Tawny Eagle nest on Droërivier Hydra 1 400kV
- FP TE3: Tawny Eagle nest on Droërivier Hydra 2 400kV
- FP TE4: Tawny Eagle nest on Droërivier Hydra 1 400kV
- FP VE1: Verreaux's Eagle nest on cliff
- FP VE2: Verreaux's Eagle nest on cliff
- FP VE3: Verreaux's Eagle nest on cliff
- FP VE4: Verreaux's Eagle nest on cliff
- CFP VE: Verreaux's Eagle nest on cliff at control site
- FP5 FP9: Earth dams

Figure 1 below indicates the location of the transects, vantage points and focal points where monitoring is taking place.

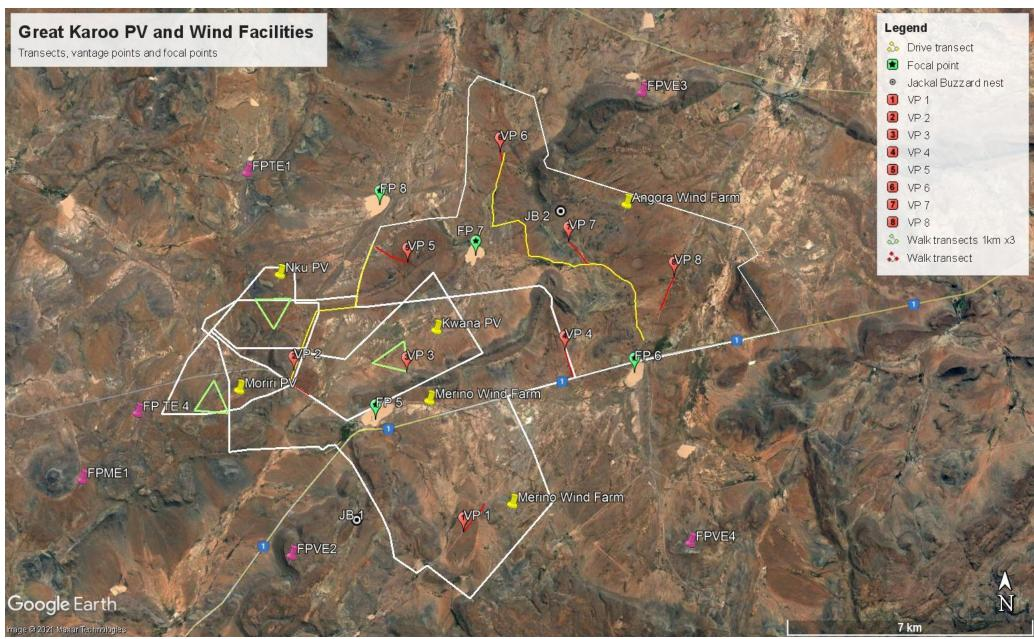


Figure 1: Area where monitoring is taking place, with position of VPs, focal points, drive transects, walk transects and development areas.

.