BUILDING/S:	Tourism and Recreation, B-Lab	APPLICABLE LEGISLATION					
ARCHITECT/S:	Piet Van den Berg	DATE:	c.1960	OLDER THAN 60 YEARS:	Х	S.27	S.34
CURRENT USE:	Academic buildings						



HERITAGE VALUES

RARITY:		ARCHITECTURAL:	Low
AGE:	Χ	SOCIO-HISTORICAL:	Medium
EXCELLENCE:		ENVIRONMENTAL/CONTEXTUAL:	High
INTEGRITY:	Χ	SCIENTIFIC/TECHNOLOGICAL:	Low
AESTHETIC:	Χ	CULTURAL:	Low
SYMBOLIC:		INTRINSIC:	Medium
ASSOCIATIONAL:		ARCHAEOLOGICAL:	None

HERITAGE ANALYSIS

SITE & STRUCTURE DESCRIPTION:

These single storey rather modest "bungalow" type buildings with decorative brise-soleils, plasterwork patterns are the first academic buildings constructed on the university campus. The architect of the spatial development plan and earlier buildings on the UniZulu campus was Piet van den Berg, who also designed the University-college of the North (Turfloop), now the University of Limpopo. These buildings add to the spatial significance of the main university avenue. The brise soleil along the facade of the B-Lab building has been removed.



STATEMENT OF

These buildings were the first academic buildings constructed on the UniZulu campus. They are both architecturally intact and set the pattern of university buildings with its form, height, materiality and detailing. These buildings have associated significance with the earlier

"bantu" education laws.

Grade IIIB

PROPOSED GRADING:

OPPORTUNITIES & THREATS:

SIGNIFICANCE:

Alterations to the structure should be controlled by the heritage guidelines. The building has a strong presence on the main academic avenue. The brick screen should be reinstated along the facade of the B-Lab building (preferably repurposed from the demolished

residences) to match others along the avenue.

RECOMMENDATION:

The building should be formally listed as Grade IIIB.

Trees of stature along academic avenue should be retained.

REFERENCES:



X S.38.1





- 1 Tourism and Recreation Building
- 2 Tourism and Recreation Building
- 3 B-Lab Building showing removed brise-soleil

^{*} Compulsory confirmation of all Title Deed Restrictions required. LEGEND: NHRA: National Heritage Resources Act (1999)

IMAGES:

BUILDING/S:	Eastern Residences - Type 1 - Mkhonto Kayise House &	APPLICABLE LEGISLATION							
ARCHITECT/S:	Piet Van den Berg	DATE:	c.1960	OLDER THAN 60 YEARS:	Х	S.27	S.34	Х	S.38.1
CURRENT USE:	Residential buildings								



HERITAGE VALUES

RARITY:		ARCHITECTURAL:	Low
AGE:	Χ	SOCIO-HISTORICAL:	Medium
EXCELLENCE:		ENVIRONMENTAL/CONTEXTUAL:	High
INTEGRITY:	Χ	SCIENTIFIC/TECHNOLOGICAL:	Low
AESTHETIC:	Χ	CULTURAL:	Low
SYMBOLIC:		INTRINSIC:	Medium
ASSOCIATIONAL:		ARCHAEOLOGICAL:	None

HERITAGE ANALYSIS

SITE & STRUCTURE DESCRIPTION:

These two buildings are the first residential buildings constructed on the university campus. Single storey rather modest "bungalow" type buildings with decorative brise-soleils, plasterwork patterns, and some with internal courtyards and circular lapas at the building entrances. The spatial relationship between the bungalows and the valley below are important to retain.



PHYSICAL CONDITION: Good.

STATEMENT OF SIGNIFICANCE:

These buildings were the first residential buildings constructed on the UniZulu campus. They are both architecturally intact and play a significant role to the contextual environment. The buildings have associated significance with the earlier "bantu" education laws.

PROPOSED GRADING:

......


OPPORTUNITIES & THREATS:

Alterations to the structure should be controlled by the heritage guidelines. These buildings have a strong presence along the western edge of the university, overlooking the valley below.

RECOMMENDATION:

The building should be formally listed as Grade IIIB. Trees of stature should be retained.

REFERENCES:



Grade IIIB





- 1 External facades of the two earlier residences
- 2 Passageways with built-in benches and brise-soleil
- 3 Internal courtyard

BUILDING/S:	Geography, Physics, Botany, Agriculture	APPLICABLE LEGISLATION						
ARCHITECT/S:	Piet Van den Berg	DATE:	c.1961 - 1969	OLDER THAN 60 YEARS:	Χ	S.27	S.34	
CURRENT USE:	Academic buildings							



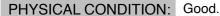
HERITAGE VALUES

RARITY:		ARCHITECTURAL:	Low
AGE:	Х	SOCIO-HISTORICAL:	Medium
EXCELLENCE:		ENVIRONMENTAL/CONTEXTUAL:	High
INTEGRITY:	Χ	SCIENTIFIC/TECHNOLOGICAL:	Low
AESTHETIC:	Х	CULTURAL:	Low
SYMBOLIC:		INTRINSIC:	Medium
ASSOCIATIONAL:		ARCHAEOLOGICAL:	None

HERITAGE ANALYSIS

SITE & STRUCTURE DESCRIPTION:

These single storey rather modest "bungalow" type buildings with decorative brise-soleils, plasterwork patterns are the first academic buildings constructed on the university campus. The architect of the spatial development plan and earlier buildings on the UniZulu campus was Piet van den Berg, who also designed the University-college of the North (Turfloop), now the University of Limpopo. These buildings add to the spatial significance of the main university avenue, with large green expanses and mature trees between the buildings and the street. The brise-soleil along the front of the Botany building has been removed and replaced with a new street-facing addition.



STATEMENT OF SIGNIFICANCE:

These buildings followed the academic buildings constructed on the UniZulu campus. Architecturally intact and set the pattern of university buildings with its form, height, materiality and detailing.

PROPOSED GRADING:

Grade IIIB

OPPORTUNITIES & THREATS:

Alterations to the structure should be controlled by the heritage guidelines. The building has a strong presence on the main academic avenue. The brick screen should be reinstated along the facade of the Botany building (preferably repurposed from the demolished residences) to match others along the avenue.

RECOMMENDATION:

The building should be formally listed as Grade IIIB.

Trees of stature along academic avenue should be retained.

REFERENCES:



X S.38.1





- 1 Botany building with front addition. Green expanse and mature trees between building and avenue.
- 2 Internal passage leading from front of building to back exit
- 3 Brise-soleil with laminated wooden beams

^{*} Compulsory confirmation of all Title Deed Restrictions required. LEGEND: NHRA: National Heritage Resources Act (1999)

IMAGES:

BUILDING/S:	Agricultural building and outbuilding	APPLICABLE LEGISLATION					
ARCHITECT/S:	Piet Van den Berg	DATE:	c.1961 - 1969	OLDER THAN 60 YEARS:	Х	S.27	
CURRENT USE:	Academic building and derelict building		-				



HERITAGE VALUES

RARITY:		ARCHITECTURAL:	Low
AGE:	Х	SOCIO-HISTORICAL:	Medium
EXCELLENCE:		ENVIRONMENTAL/CONTEXTUAL:	Low
INTEGRITY:		SCIENTIFIC/TECHNOLOGICAL:	Low
AESTHETIC:		CULTURAL:	Low
SYMBOLIC:		INTRINSIC:	Low
ASSOCIATIONAL:		ARCHAEOLOGICAL:	None

HERITAGE ANALYSIS

SITE & STRUCTURE DESCRIPTION:

These single storey rather modest "bungalow" type buildings with decorative brise-soleils, plasterwork patterns are the first academic buildings constructed on the university campus.





X S.38.1

PHYSICAL CONDITION: Good.

STATEMENT OF SIGNIFICANCE:

The buildings were the first academic buildings constructed on the UniZulu campus. They are both architecturally intact and set the pattern of university buildings with its form, height, materiality and detailing. The building has associated significance with the earlier "bantu"

education laws.

Grade IIIC

PROPOSED GRADING:

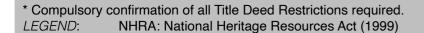
OPPORTUNITIES & THREATS:

RECOMMENDATION:

The building should be formally listed as Grade IIIC.

Trees of stature along academic avenue should be retained.

REFERENCES:





- 1 Agricultural building
- 2 Outbuilding

BUILDING/S: Eastern Residences - Type 2 - Hlalanenkosi House, etc

ARCHITECT/S: Unknown DATE: c.1961 - 1969

CURRENT USE: Residential building

HERITAGE VALUES

RARITY:		ARCHITECTURAL:	Low
AGE:	Х	SOCIO-HISTORICAL:	Low
EXCELLENCE:		ENVIRONMENTAL/CONTEXTUAL:	Medium
INTEGRITY:	Х	SCIENTIFIC/TECHNOLOGICAL:	Low
AESTHETIC:		CULTURAL:	Low
SYMBOLIC:		INTRINSIC:	Low
ASSOCIATIONAL:		ARCHAFOLOGICAL:	None

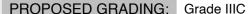
HERITAGE ANALYSIS

SITE & STRUCTURE DESCRIPTION:

Double and triple storey residential buildings overlooking the valley below. These residences are plastered rectangular buildings with central courtyards and square-patterned briese-soleils. These buildings are located alongside the oldest residential buildings, overlooking the valley below.



These buildings are amongst the oldest on the university but hold no inherent significances.



OPPORTUNITIES

& THREATS:

STATEMENT OF

SIGNIFICANCE:

These buildings have a strong presence along the western edge of the university, overlooking the valley below. These buildings can be replaced but it is important to retain the contextual relationship between the building position and the valley below.

RECOMMENDATION:

The building should be formally listed as Grade IIIC. Trees of stature should be retained.

REFERENCES:

* Compulsory confirmation of all Title Deed Restrictions required. LEGEND: NHRA: National Heritage Resources Act (1999)



OLDER THAN 60 YEARS:

X S.27

7

S.34

X S.38.1





IMAGES:

- 1 Residential building with green expanse and mature trees
- 2 Residential building showing brise-soleil facade

BUILDING/S: Western Residence - Type 2

ARCHITECT/S: Unknown

Residential building

DATE: c.1961 - 1969

OLDER THAN 60 YEARS:

APPLICABLE LEGISLATION

X S.27

S.34

S.38.1 X



HERITAGE VALUES

CURRENT USE:

RARITY:		ARCHITECTURAL:	Low
AGE:	Х	SOCIO-HISTORICAL:	Low
EXCELLENCE:		ENVIRONMENTAL/CONTEXTUAL:	Low
INTEGRITY:	Х	SCIENTIFIC/TECHNOLOGICAL:	Low
AESTHETIC:		CULTURAL:	Low
SYMBOLIC:		INTRINSIC:	Medium
ASSOCIATIONAL:		ARCHAFOLOGICAL:	None

HERITAGE ANALYSIS

SITE & STRUCTURE DESCRIPTION:

Ten storey residential block with elaboratively patterned windows on northern and southern facades. This building, like those constructed prior to it, has overhanging eaves and a brightly painted plastered exterior. This building is located at the extreme western end of the university campus.



STATEMENT OF

SIGNIFICANCE:

N/A

PROPOSED GRADING: Not Conservation Worthy

PHYSICAL CONDITION: Medium.

OPPORTUNITIES & THREATS:

RECOMMENDATION: Despite being older than 60, this building shows little heritage value and should therefore by

graded as Not Conservation Worthy.

REFERENCES:

* Compulsory confirmation of all Title Deed Restrictions required. LEGEND: NHRA: National Heritage Resources Act (1999)









- 1 Southern facade
- 2 Western facade
- 3 Northern facade



BUILDING/S: Arts Lecture Halls DATE: c.1978 - 1984 ARCHITECT/S: Unknown **CURRENT USE:** Academic building



HERITAGE VALUES

RARITY:		ARCHITECTURAL:	Low
AGE:		SOCIO-HISTORICAL:	Low
EXCELLENCE:		ENVIRONMENTAL/CONTEXTUAL:	Medium
INTEGRITY:	Х	SCIENTIFIC/TECHNOLOGICAL:	Low
AESTHETIC:		CULTURAL:	Low
SYMBOLIC:		INTRINSIC:	Low
ASSOCIATIONAL:		ARCHAEOLOGICAL:	None

HERITAGE ANALYSIS

SITE & STRUCTURE **DESCRIPTION:**

Glass, exposed brick and plastered brick building along southern university road. The building has a Cross-shaped building plan.

PHYSICAL CONDITION: Good.

STATEMENT OF SIGNIFICANCE:

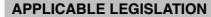
N/A

PROPOSED GRADING: Not Conservation Worthy

OPPORTUNITIES & THREATS:

RECOMMENDATION: The building is not older than 60, and should be graded Not Conservation Worthy.

REFERENCES:



OLDER THAN 60 YEARS:

S.27

S.34









- 1 Western facade
- 2 Northern side of building, with pedestrian avenue located between Arts Lecture Halls and Arts Block
- 3 & 4 Southern facade along the southern avenue

^{*} Compulsory confirmation of all Title Deed Restrictions required. LEGEND: NHRA: National Heritage Resources Act (1999) LEGEND:

IMAGES:

BUILDING/S:	Legal Services and Centre for Cooperative Education & E	APPLICABLE LEGISLATION							
ARCHITECT/S:	Piet Van den Berg	DATE:	c.1961 - 1969	OLDER THAN 60 YEARS:	Х	S.27	S.34	Х	S.38
CURRENT USE:	Academic building								



HERITAGE VALUES

RARITY:		ARCHITECTURAL:	Low
AGE:	Х	SOCIO-HISTORICAL:	Medium
EXCELLENCE:		ENVIRONMENTAL/CONTEXTUAL:	Low
INTEGRITY:	Х	SCIENTIFIC/TECHNOLOGICAL:	Low
AESTHETIC:	Х	CULTURAL:	Low
SYMBOLIC:		INTRINSIC:	Medium
ASSOCIATIONAL:		ARCHAEOLOGICAL:	None

HERITAGE ANALYSIS

SITE & STRUCTURE DESCRIPTION:

These single storey rather modest "bungalow" type buildings with decorative brise-soleils, plasterwork patterns are the first academic buildings constructed on the university campus.



PHYSICAL CONDITION: Good.

STATEMENT OF SIGNIFICANCE:

The buildings were the first academic buildings constructed on the UniZulu campus. They are both architecturally intact and set the pattern of university buildings with its form, height, materiality and detailing. The building has associated significance with the earlier "bantu" education laws.

education lav

PROPOSED GRADING:

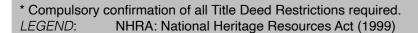
OPPORTUNITIES & THREATS:

RECOMMENDATION:

The building should be formally listed as Grade IIIC.

Trees of stature along academic avenue should be retained.

REFERENCES:



Grade IIIC



- 1 Facade facing the university avenue
- 2 Detail of facade, showing the brise-soleil

BUILDING/S:	Facilities Management & Law Clinic Buildings					
ARCHITECT/S:	Unknown	DATE:	c.1961 - 1969	OLI		
CURRENT USE:	Admin buildings					



HERITAGE VALUES

RARITY:		ARCHITECTURAL:	Low
AGE:	Х	SOCIO-HISTORICAL:	Low
EXCELLENCE:		ENVIRONMENTAL/CONTEXTUAL:	Low
INTEGRITY:		SCIENTIFIC/TECHNOLOGICAL:	Low
AESTHETIC:		CULTURAL:	Low
SYMBOLIC:		INTRINSIC:	Low
ASSOCIATIONAL:		ARCHAEOLOGICAL:	None

HERITAGE ANALYSIS

SITE & STRUCTURE **DESCRIPTION:**

A series of single storey plastered building clusters located close to the university entrance.



STATEMENT OF SIGNIFICANCE:

N/A

PROPOSED GRADING: Not Conservation Worthy

OPPORTUNITIES & THREATS:

RECOMMENDATION:

Despite being older than 60, these buildings show little heritage value and should therefore by graded as Not Conservation Worthy.

REFERENCES:

* Compulsory confirmation of all Title Deed Restrictions required. LEGEND: NHRA: National Heritage Resources Act (1999) LEGEND:



DER THAN 60 YEARS:

X S.27

S.34

S.38.1 X









- 1 Front building, as seen from road next to King Bekhuzulu Hall2 Oldest portion of open store on left of image, with Law Clinic Buildings on the right
- 3 Facilities Management Offices

IMAGES:

BUILDING/S: Old Facilities Management ARCHITECT/S: Unknown

Admin buildings

DATE: c.1970 - 1977

S.27

S.34



HERITAGE VALUES

CURRENT USE:

RARITY:		ARCHITECTURAL:	Low
AGE:		SOCIO-HISTORICAL:	Low
EXCELLENCE:		ENVIRONMENTAL/CONTEXTUAL:	Low
INTEGRITY:	Х	SCIENTIFIC/TECHNOLOGICAL:	Low
AESTHETIC:		CULTURAL:	Low
SYMBOLIC:		INTRINSIC:	Low
ASSOCIATIONAL:		ARCHAEOLOGICAL:	None

HERITAGE ANALYSIS

SITE & STRUCTURE **DESCRIPTION:**

This single storey plastered building located at the parking lot of the older Facilities Management buildings.

PHYSICAL CONDITION: Good.

STATEMENT OF SIGNIFICANCE:

N/A

PROPOSED GRADING: Not Conservation Worthy

OPPORTUNITIES & THREATS:

RECOMMENDATION: These buildings are Not Conservation Worthy.

REFERENCES:

* Compulsory confirmation of all Title Deed Restrictions required. LEGEND: NHRA: National Heritage Resources Act (1999) LEGEND:



OLDER THAN 60 YEARS:

S.38.1







- 1 Northern Facade
 - 2 Western Facade
 - 3 Southern Facade

BUILDING/S:	Western Residence - Type 3 - Mtshali House					
ARCHITECT/S:	Unknown DATE: c.1970 - 1977					
CURRENT USE:	Residential building					

APPLICABLE LEGISLATION OLDER THAN 60 YEARS: S.27 S.34 S.38.1

HERITAGE VALUES

RARITY:		ARCHITECTURAL:	Low
AGE:		SOCIO-HISTORICAL:	Low
EXCELLENCE:		ENVIRONMENTAL/CONTEXTUAL:	Low
INTEGRITY:	Х	SCIENTIFIC/TECHNOLOGICAL:	Low
AESTHETIC:		CULTURAL:	Low
SYMBOLIC:		INTRINSIC:	Low
ASSOCIATIONAL:		ARCHAEOLOGICAL:	None

HERITAGE ANALYSIS

SITE & STRUCTURE DESCRIPTION:

Five storey exposed brick residential block located parallel to Type 2 Western Residence, connected with single-storey link between.



STATEMENT OF N/A

SIGNIFICANCE:

PROPOSED GRADING: Not Conservation Worthy

OPPORTUNITIES & THREATS:

RECOMMENDATION: This building should be graded Not Conservation Worthy.

REFERENCES:







- 1 Northern Facade of main building, with single storey link
- 2 Western Facade, with balconies
- 3 Northern Facade

^{*} Compulsory confirmation of all Title Deed Restrictions required. LEGEND: NHRA: National Heritage Resources Act (1999)

IMAGES:

BUILDING/S: Western Residence - Type 4 - Madiba Flat DATE: c.1970 - 1977 ARCHITECT/S: Unknown **CURRENT USE:** Residential building

S.38.1

HERITAGE VALUES

RARITY:		ARCHITECTURAL:	Low
AGE:		SOCIO-HISTORICAL:	Low
EXCELLENCE:		ENVIRONMENTAL/CONTEXTUAL:	Low
INTEGRITY:	Χ	SCIENTIFIC/TECHNOLOGICAL:	Low
AESTHETIC:		CULTURAL:	Low
SYMBOLIC:		INTRINSIC:	Low
ASSOCIATIONAL:		ARCHAEOLOGICAL:	None

HERITAGE ANALYSIS

SITE & STRUCTURE **DESCRIPTION:**

Four storey exposed dark brick building, with central courtyard. Located alongside older western residences.

PHYSICAL CONDITION: Good.

STATEMENT OF SIGNIFICANCE:

N/A.

PROPOSED GRADING: Not Conservation Worthy

OPPORTUNITIES & THREATS:

RECOMMENDATION:

These buildings are Not Conservation Worthy.

REFERENCES:

* Compulsory confirmation of all Title Deed Restrictions required. LEGEND: NHRA: National Heritage Resources Act (1999)



OLDER THAN 60 YEARS:

S.27

S.34







- 1 Northern Facade
 - 2 Eastern and Southern Facade
 - 3 Southern and Western Facade

BUILDING/S: **Unknown Outbuildings** DATE: c.1970 - 1977 ARCHITECT/S: Unknown **CURRENT USE:** Miscelaneous buildings

S.34 S.38.1

HERITAGE VALUES

RARITY:	ARCHITECTURAL:	Low
AGE:	SOCIO-HISTORICAL:	Low
EXCELLENCE:	ENVIRONMENTAL/CONTEXTUAL:	Low
INTEGRITY:	SCIENTIFIC/TECHNOLOGICAL:	Low
AESTHETIC:	CULTURAL:	Low
SYMBOLIC:	INTRINSIC:	Low
ASSOCIATIONAL:	ARCHAEOLOGICAL:	None

HERITAGE ANALYSIS

SITE & STRUCTURE **DESCRIPTION:**

Exposed brick buildings with overhanging eaves and temporary building along southern end of looping university road.

PHYSICAL CONDITION: Good.

N/A. STATEMENT OF

SIGNIFICANCE:

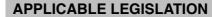
PROPOSED GRADING: Not Conservation Worthy

OPPORTUNITIES & THREATS:

RECOMMENDATION: These buildings are Not Conservation Worthy.

REFERENCES:

* Compulsory confirmation of all Title Deed Restrictions required. LEGEND: NHRA: National Heritage Resources Act (1999) LEGEND:



OLDER THAN 60 YEARS:

S.27









- 1 View of buildings to the right of image
 - 2 Building 1, with overhanging eaves and perforated brick.
 - 3 Building 1

IMAGES:

BUILDING/S:	Western Residence - Type 4 - Khethomthandayo House, etc				
ARCHITECT/S:	Unknown	DATE:	c.1961 - 1969		
CURRENT USE:	Residential buildings				

APPLICABLE LEGISLATION

OLDER THAN 60 YEARS:

X S.27

S.34

S.38.1 X



HERITAGE VALUES

RARITY:		ARCHITECTURAL:	Low
AGE:	Χ	SOCIO-HISTORICAL:	Low
EXCELLENCE:		ENVIRONMENTAL/CONTEXTUAL:	Low
INTEGRITY:	Χ	SCIENTIFIC/TECHNOLOGICAL:	Low
AESTHETIC:		CULTURAL:	Low
SYMBOLIC:		INTRINSIC:	Low
ASSOCIATIONAL:		ARCHAEOLOGICAL:	None



SITE & STRUCTURE **DESCRIPTION:**

Triple storey residential buildings located on western end of campus. These residences are plastered wing shaped buildings with overhanging eaves, square-patterned briese-soleils and patterned tiling.



PHYSICAL CONDITION: Good.

STATEMENT OF SIGNIFICANCE:

These buildings are amongst the oldest on the university but hold no inherent significances.


PROPOSED GRADING: Not Conservation Worthy

OPPORTUNITIES & THREATS:

RECOMMENDATION:

These buildings are Not Conservation Worthy.

REFERENCES:







- IMAGES:
- 1 Southern facade of Khethomthandayo House
- 2 Western facade of other residential building
- 3 Northern facade of Khethomthandayo House

BUILDING/S: Western and Eastern Residences - Type 5 DATE: c.1978 - 1984 ARCHITECT/S: Unknown

Residential buildings

ARCHAEOLOGICAL:

APPLICABLE LEGISLATION

OLDER THAN 60 YEARS:

S.27


S.34

S.38.1

HERITAGE VALUES

CURRENT USE:

ARCHITECTURAL: Low RARITY: AGE: SOCIO-HISTORICAL: Low **EXCELLENCE**: ENVIRONMENTAL/CONTEXTUAL: Low **INTEGRITY**: X SCIENTIFIC/TECHNOLOGICAL: Low **AESTHETIC:** CULTURAL: Low SYMBOLIC: INTRINSIC: Low





HERITAGE ANALYSIS

ASSOCIATIONAL:

SITE & STRUCTURE **DESCRIPTION:**

Triple and four storey residential exposed brick buildings, with large fenced openings facing onto the valley on either side.

None

PHYSICAL CONDITION: Good.

STATEMENT OF SIGNIFICANCE:

N/A

PROPOSED GRADING: Not Conservation Worthy

OPPORTUNITIES & THREATS:

RECOMMENDATION:

These buildings are Not Conservation Worthy.

REFERENCES:

* Compulsory confirmation of all Title Deed Restrictions required. NHRA: National Heritage Resources Act (1999) LEGEND:







IMAGES:

1 - Block C Northern Facade 2 & 3 - Block D Southern Facade

3 - Southern view towards residences

BUILDING/S: Western and Eastern Residences - Type 6 DATE: c.1985 - 1997 ARCHITECT/S: Unknown **CURRENT USE:** Residential buildings



HERITAGE VALUES

RARITY:		ARCHITECTURAL:	Low
AGE:		SOCIO-HISTORICAL:	Low
EXCELLENCE:		ENVIRONMENTAL/CONTEXTUAL:	Low
INTEGRITY:	Χ	SCIENTIFIC/TECHNOLOGICAL:	Low
AESTHETIC:	Χ	CULTURAL:	Low
SYMBOLIC:		INTRINSIC:	Low
ASSOCIATIONAL:		ARCHAEOLOGICAL:	None

HERITAGE ANALYSIS

SITE & STRUCTURE **DESCRIPTION:**

Four storey residential buildings overlooking the valley below. These residences are exposed brick buildings, with plastered detailing.



STATEMENT OF

N/A SIGNIFICANCE:

PROPOSED GRADING: Not Conservation Worthy

OPPORTUNITIES & THREATS:

RECOMMENDATION:

These buildings are Not Conservation Worthy.

REFERENCES:



OLDER THAN 60 YEARS:

S.27

S.34







- 1 Northern facade of Ruth First House on Western Residence side
- 2 Eastern facade of Ruth First House on Western Residence side
- 3 Northern facades of residences onn Eastern Residence side

^{*} Compulsory confirmation of all Title Deed Restrictions required. NHRA: National Heritage Resources Act (1999) LEGEND:

IMAGES:

BUILDING/S: W Gcabashe Chapel DATE: c.1970 - 1977 ARCHITECT/S: Unknown **CURRENT USE:** Religious building

APPLICABLE LEGISLATION S.27 **OLDER THAN 60 YEARS:**

S.34

S.38.1

HERITAGE VALUES

RARITY:		ARCHITECTURAL:	High
AGE:		SOCIO-HISTORICAL:	Medium
EXCELLENCE:		ENVIRONMENTAL/CONTEXTUAL:	Low
INTEGRITY:	Х	SCIENTIFIC/TECHNOLOGICAL:	Low
AESTHETIC:	Х	CULTURAL:	Low
SYMBOLIC:		INTRINSIC:	Medium
ASSOCIATIONAL:		ARCHAEOLOGICAL:	None

HERITAGE ANALYSIS

SITE & STRUCTURE **DESCRIPTION:**

Single-storey exposed brick chapel, with exposed concrete beam detail and narrow window openings.



PHYSICAL CONDITION: Good.

STATEMENT OF SIGNIFICANCE:

This is the only chapel located on campus, and a good examples of Regionalist architecture.

PROPOSED GRADING: Grade IIIB

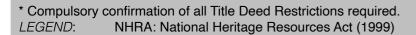
OPPORTUNITIES & THREATS:

Alterations to the structure should be controlled by the heritage guidelines. The building has a strong architectural presence.

RECOMMENDATION:

Despite not being older than 60, this building should be formally listed as Grade IIIB. Trees of stature surrounding this building should be retained.

REFERENCES:



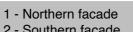




^{2 -} Southern facade

^{3 -} Eastern facade







BUILDING/S:	Eastern and Western Residence Warden's Houses					
ARCHITECT/S:	Piet Van den Berg	DATE:	c.1960	C		
CURRENT USE:	Residential buildings					

HERITAGE VALUES

RARITY:		ARCHITECTURAL:	Low
AGE:	Х	SOCIO-HISTORICAL:	Medium
EXCELLENCE:		ENVIRONMENTAL/CONTEXTUAL:	Low
INTEGRITY:		SCIENTIFIC/TECHNOLOGICAL:	Low
AESTHETIC:		CULTURAL:	Low
SYMBOLIC:		INTRINSIC:	Low
ASSOCIATIONAL:		ARCHAEOLOGICAL:	None

HERITAGE ANALYSIS

SITE & STRUCTURE **DESCRIPTION:**

These single storey modest "bungalow" type buildings with decorative brise-soleils, plasterwork patterns match the first academic buildings constructed on the university campus. They were constructed for the wardens on campus at the time, and part of the first collection of buildings constructed on the university campus. The building cluster on the eastern end is still in good condition, while part of the building cluster on the western end has been burned internally recently.



PHYSICAL CONDITION: West Residence - Derelict; East Residence - Good.

STATEMENT OF SIGNIFICANCE:

The buildings were the first staff residences constructed on the UniZulu campus. The eastern building is architecturally intact and contributes to the pattern of residential buildings with its form, height, materiality and detailing. The building has associated significance with the earlier "bantu" education laws.


PROPOSED GRADING: IIIC

OPPORTUNITIES & THREATS:

RECOMMENDATION:

The buildings located on the eastern residence end should be graded IIIC.

REFERENCES:



OLDER THAN 60 YEARS:

X S.27

S.34 S.38.1 X







- 1 Western Residence Warden's House
 - 2 Western Residence Warden's House, showing recently burned building
 - 3 Eastern Residence Warden's House

^{*} Compulsory confirmation of all Title Deed Restrictions required. LEGEND: NHRA: National Heritage Resources Act (1999)

UNIVERSITY OF ZULULAND BUILDING/S: Unknown **APPLICABLE LEGISLATION** DATE: c.1970 - 1977 ARCHITECT/S: Unknown **OLDER THAN 60 YEARS: CURRENT USE:** Miscelaneous **HERITAGE VALUES** ARCHITECTURAL: Low RARITY: AGE: SOCIO-HISTORICAL: Low **EXCELLENCE**: ENVIRONMENTAL/CONTEXTUAL: Low **INTEGRITY**: SCIENTIFIC/TECHNOLOGICAL: Low **CULTURAL**: **AESTHETIC:** Low SYMBOLIC: INTRINSIC: Low ARCHAEOLOGICAL: ASSOCIATIONAL: None **HERITAGE ANALYSIS** These single storey exposed brick buildings are located centrally within the eastern SITE & STRUCTURE residence area. **DESCRIPTION:** PHYSICAL CONDITION: Derelict N/A STATEMENT OF SIGNIFICANCE: PROPOSED GRADING: Not Conservation Worthy **OPPORTUNITIES** & THREATS: RECOMMENDATION: These buildings are Not Conservation Worthy. **REFERENCES:**



S.27

S.34

S.38.1

IMAGES:

1 - Southern view towards buildings, showing broken down roof.

NHRA: National Heritage Resources Act (1999)

* Compulsory confirmation of all Title Deed Restrictions required.

LEGEND:

BUILDING/S: Unknown ARCHITECT/S: Unknown

Miscelaneous

APPLICABLE LEGISLATION

OLDER THAN 60 YEARS:

S.27

S.34

S.38.1

CURRENT USE:

EXCELLENCE:

HERITAGE VALUES

RARITY: ARCHITECTURAL: Low AGE:

SOCIO-HISTORICAL: Low ENVIRONMENTAL/CONTEXTUAL: Low

INTEGRITY: SCIENTIFIC/TECHNOLOGICAL: Low

AESTHETIC: CULTURAL: Low SYMBOLIC: INTRINSIC: Low

ARCHAEOLOGICAL: ASSOCIATIONAL: None

HERITAGE ANALYSIS

SITE & STRUCTURE **DESCRIPTION:**

These single storey exposed brick buildings are located centrally within both the eastern and western residence areas.

DATE: c.1985 - 1997

PHYSICAL CONDITION: Good

STATEMENT OF SIGNIFICANCE:

N/A

PROPOSED GRADING: Not Conservation Worthy

OPPORTUNITIES & THREATS:

RECOMMENDATION:

These buildings are Not Conservation Worthy.

REFERENCES:

* Compulsory confirmation of all Title Deed Restrictions required. LEGEND: NHRA: National Heritage Resources Act (1999)







- 1 Buildings on Eastern Residence side
- 2 Buildings on Western Residence side



Eastern Residences - Type 3 BUILDING/S: Unknown DATE: c.1970 - 1977 ARCHITECT/S: **CURRENT USE:** Residential building

HERITAGE VALUES

RARITY:		ARCHITECTURAL:	Low
AGE:		SOCIO-HISTORICAL:	Low
EXCELLENCE:		ENVIRONMENTAL/CONTEXTUAL:	Low
INTEGRITY:	Χ	SCIENTIFIC/TECHNOLOGICAL:	Low
AESTHETIC:		CULTURAL:	Low
SYMBOLIC:		INTRINSIC:	Low
ASSOCIATIONAL:		ARCHAEOLOGICAL:	None

HERITAGE ANALYSIS

SITE & STRUCTURE **DESCRIPTION:**

Four storey exposed brick building, with central courtyard. Located at the back entrance to the western residences.

PHYSICAL CONDITION: Good.

STATEMENT OF SIGNIFICANCE:

N/A.

PROPOSED GRADING: Not Conservation Worthy

OPPORTUNITIES & THREATS:

RECOMMENDATION:

These buildings are Not Conservation Worthy.


REFERENCES:



OLDER THAN 60 YEARS:

S.27

S.34







- 1 Eastern facade
- 2 Eastern facade showing perforated brick detail at the top of the stairwell
- 3 Southern facade

^{*} Compulsory confirmation of all Title Deed Restrictions required. LEGEND: NHRA: National Heritage Resources Act (1999) LEGEND:

IMAGES:

BUILDING/S: Tourism and Recreation, B-Lab DATE: Post 1997 ARCHITECT/S: Unknown **CURRENT USE:** Residential building



HERITAGE VALUES

RARITY:		ARCHITECTURAL:	Low
AGE:		SOCIO-HISTORICAL:	Low
EXCELLENCE:		ENVIRONMENTAL/CONTEXTUAL:	Low
INTEGRITY:	Х	SCIENTIFIC/TECHNOLOGICAL:	Low
AESTHETIC:		CULTURAL:	Low
SYMBOLIC:		INTRINSIC:	Low
ASSOCIATIONAL:		ARCHAEOLOGICAL:	None

HERITAGE ANALYSIS

SITE & STRUCTURE **DESCRIPTION:**

Triple storey exposed brick buildings located towards the eastern-most end of the eastern residence area.

PHYSICAL CONDITION: Good.

STATEMENT OF SIGNIFICANCE:

N/A

PROPOSED GRADING: Not Conservation Worthy

OPPORTUNITIES & THREATS:

RECOMMENDATION:

These buildings are Not Conservation Worthy.

REFERENCES:

* Compulsory confirmation of all Title Deed Restrictions required. LEGEND: NHRA: National Heritage Resources Act (1999) LEGEND:



OLDER THAN 60 YEARS:

S.27

S.34









- 1 Southern view towards buildings
- 2 Western view towards building
- 3 Northern view towards buildings

IMAGES:

BUILDING/S: Prefabricated Offices

ARCHITECT/S: Unknown

DATE: Post 1997

OLDER THAN 60 YEARS: S.27 S.34

CURRENT USE: Academic buildings



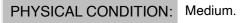
HERITAGE VALUES

RARITY:	ARCHITECTURAL:	Low
AGE:	SOCIO-HISTORICAL:	Low
EXCELLENCE:	ENVIRONMENTAL/CONTEXTUAL:	Low
INTEGRITY:	SCIENTIFIC/TECHNOLOGICAL:	Low
AESTHETIC:	CULTURAL:	Low
SYMBOLIC:	INTRINSIC:	Low
ASSOCIATIONAL:	ARCHAEOLOGICAL:	None

HERITAGE ANALYSIS

SITE & STRUCTURE DESCRIPTION:

A single storey plastered building, along with a temporary construction office. Located central to the academic core, between the Education Faculty and the Geography Building.



STATEMENT OF N/A

SIGNIFICANCE:

PROPOSED GRADING: Not Conservation Worthy

OPPORTUNITIES & THREATS:

RECOMMENDATION:

These buildings are Not Conservation Worthy.

REFERENCES:







- 1 Northern facade of building 1
- 2 Western facade of building 1
- 3 Northern facade of building 2

^{*} Compulsory confirmation of all Title Deed Restrictions required. LEGEND: NHRA: National Heritage Resources Act (1999)

IMAGES:

BUILDING/S: Prefabricated Offices

APPLICABLE LEGISLATION

ARCHITECT/S: Unknown

DATE: Post 1997

OLDER THAN 60 YEARS: S.27 S.34 S.38.1

CURRENT USE: Academic buildings



HERITAGE VALUES

RARITY:	ARCHITECTURAL:	Low
AGE:	SOCIO-HISTORICAL:	Low
EXCELLENCE:	ENVIRONMENTAL/CONTEXTUAL:	Low
INTEGRITY:	SCIENTIFIC/TECHNOLOGICAL:	Low
AESTHETIC:	CULTURAL:	Low
SYMBOLIC:	INTRINSIC:	Low
ASSOCIATIONAL:	ARCHAEOLOGICAL:	None

HERITAGE ANALYSIS

SITE & STRUCTURE DESCRIPTION:

A simple single storey plastered building. Located central to the academic core, between the Education Faculty and the Botany Building.



STATEMENT OF N/A

SIGNIFICANCE:

PROPOSED GRADING: Not Conservation Worthy

OPPORTUNITIES & THREATS:

RECOMMENDATION:

This building should be graded Not Conservation Worthy.

REFERENCES:

* Compulsory confirmation of all Title Deed Restrictions required. LEGEND: NHRA: National Heritage Resources Act (1999)







- 1 Northern facade
 - 2 Western facade
 - 3 Southern facade

IMAGES:

BUILDING/S: Lecture Hall DATE: Post 1997 ARCHITECT/S: Unknown **CURRENT USE:** Academic buildings



HERITAGE VALUES

RARITY:		ARCHITECTURAL:	Low
AGE:		SOCIO-HISTORICAL:	Low
EXCELLENCE:		ENVIRONMENTAL/CONTEXTUAL:	Low
INTEGRITY:	Χ	SCIENTIFIC/TECHNOLOGICAL:	Low
AESTHETIC:		CULTURAL:	Low
SYMBOLIC:		INTRINSIC:	Low
ASSOCIATIONAL:		ARCHAEOLOGICAL:	None

HERITAGE ANALYSIS

SITE & STRUCTURE **DESCRIPTION:**

This newly constructed exposed brick building, with aluminium and timber cladding is located in the academic end of the southern road.

PHYSICAL CONDITION: Good.

STATEMENT OF SIGNIFICANCE:

N/A.

PROPOSED GRADING: Not Conservation Worthy


OPPORTUNITIES & THREATS:

RECOMMENDATION:

This building is Not Conservation Worthy.

REFERENCES:

* Compulsory confirmation of all Title Deed Restrictions required. LEGEND: NHRA: National Heritage Resources Act (1999) LEGEND:



OLDER THAN 60 YEARS:

S.27

S.34







- IMAGES:
- 1 Southern facade of new Lecture Hall
- 2 Pedestrian walkway between southern street and Library
- 3 North Western view of Lecture Hall

BUILDING/S: Stores ARCHITECT/S: Unknown

Miscellaneous

APPLICABLE LEGISLATION

DATE: c.1970 - 1977

OLDER THAN 60 YEARS:

S.27

S.34

S.38.1



HERITAGE VALUES

CURRENT USE:

RARITY:		ARCHITECTURAL:	Low
AGE:		SOCIO-HISTORICAL:	Low
EXCELLENCE:		ENVIRONMENTAL/CONTEXTUAL:	Low
INTEGRITY:	Х	SCIENTIFIC/TECHNOLOGICAL:	Low
AESTHETIC:		CULTURAL:	Low
SYMBOLIC:		INTRINSIC:	Low
ASSOCIATIONAL:		ARCHAEOLOGICAL:	None

HERITAGE ANALYSIS

SITE & STRUCTURE **DESCRIPTION:**

This glass and steel clad building has recently been renovated. Located on the southern end of the southern road.



PHYSICAL CONDITION: Good.

STATEMENT OF SIGNIFICANCE:

N/A.

PROPOSED GRADING: Not Conservation Worthy

OPPORTUNITIES & THREATS:

RECOMMENDATION:

This building should be graded Not Conservation Worthy.

REFERENCES:

* Compulsory confirmation of all Title Deed Restrictions required. LEGEND: NHRA: National Heritage Resources Act (1999) LEGEND:



- 1 Northern view of Store taken in July 20222 Northern facade of store, taken in March 2022

Zoology Building BUILDING/S: ARCHITECT/S: Unknown

Academic buildings

DATE: c.1970 - 1977

S.34

S.38.1



HERITAGE VALUES

CURRENT USE:

RARITY:		ARCHITECTURAL:	High
AGE:		SOCIO-HISTORICAL:	Low
EXCELLENCE:		ENVIRONMENTAL/CONTEXTUAL:	Low
INTEGRITY:	Х	SCIENTIFIC/TECHNOLOGICAL:	Medium
AESTHETIC:	Х	CULTURAL:	Low
SYMBOLIC:		INTRINSIC:	Low
ASSOCIATIONAL:		ARCHAEOLOGICAL:	None

HERITAGE ANALYSIS

SITE & STRUCTURE **DESCRIPTION:**

This building has a simple exposed brick base with an interesting suspended squarepatterned briese-soleil exterior over the top three floors. This building is located along the eastern edge of the academic core.



STATEMENT OF SIGNIFICANCE:

This building displays a good example of the use of the contextually relevant brise-soleil bricks on a more modern building. A good examples of Regionalist architecture.

PROPOSED GRADING: IIIC

OPPORTUNITIES & THREATS:

Alterations to the structure should be controlled by the heritage guidelines.

RECOMMENDATION:

Despite not being older than 60, this building should be formally listed as Grade IIIC.

REFERENCES:



S.27









- IMAGES:
- 1 Southern facade
- 2 Detail of screen over ground floor base
- 3 Western facade

4 - Eastern facade, with steel firestair

^{*} Compulsory confirmation of all Title Deed Restrictions required. LEGEND: NHRA: National Heritage Resources Act (1999)

BUILDING/S: **Natural Sciences APPLICABLE LEGISLATION** DATE: c.1978 - 1984 S.27 S.34 ARCHITECT/S: Unknown **OLDER THAN 60 YEARS: CURRENT USE:** Academic buildings

HERITAGE VALUES

RARITY:		ARCHITECTURAL:	High
AGE:		SOCIO-HISTORICAL:	Medium
EXCELLENCE:		ENVIRONMENTAL/CONTEXTUAL:	Low
INTEGRITY:	Х	SCIENTIFIC/TECHNOLOGICAL:	Medium
AESTHETIC:	Х	CULTURAL:	Low
SYMBOLIC:		INTRINSIC:	Medium
ASSOCIATIONAL:		ARCHAEOLOGICAL:	None

HERITAGE ANALYSIS

SITE & STRUCTURE **DESCRIPTION:**

The natural sciences building is constructed of exposed brick, square-patterned briese-soleil and exposed concrete. Located on the eastern end of the academic core.

PHYSICAL CONDITION: Good.

STATEMENT OF SIGNIFICANCE:

The natural sciences building is a good example of Brutalist architecture on the university campus. The brutalist building is not older than 60 but contributes significantly to the architectural history of South African Universities, as they represent a particular moment in time both, globally and locally.

PROPOSED GRADING: IIIC

OPPORTUNITIES & THREATS:

Alterations to the structure should be controlled by the heritage guidelines.

RECOMMENDATION:

This building should be graded IIIC, despite it not being older than 60.

REFERENCES:







- 1 Front of southern facade
- 2 East facing perforated brick portion and concrete core
- 3 Building entrance, with concrete beam above

^{*} Compulsory confirmation of all Title Deed Restrictions required. LEGEND: NHRA: National Heritage Resources Act (1999)

IMAGES:

BUILDING/S: Education Faculty

ARCHITECT/S: Unknown DATE: c.1978 - 1984 OLD

CURRENT USE: Academic buildings

APPLICABLE LEGISLATION

OLDER THAN 60 YEARS: S.27 S.34 S.38.1



HERITAGE VALUES

RARITY:		ARCHITECTURAL:	High
AGE:		SOCIO-HISTORICAL:	Medium
EXCELLENCE:		ENVIRONMENTAL/CONTEXTUAL:	Medium
INTEGRITY:	Χ	SCIENTIFIC/TECHNOLOGICAL:	Medium
AESTHETIC:	Χ	CULTURAL:	Low
SYMBOLIC:		INTRINSIC:	Medium
ASSOCIATIONAL:		ARCHAEOLOGICAL:	None

HERITAGE ANALYSIS

SITE & STRUCTURE DESCRIPTION:

The education faculty is constructed of exposed brick, suspended square-patterned briese-soleil screens and exposed concrete. Located along the southern side of the academic core.



PHYSICAL CONDITION: Good.

STATEMENT OF SIGNIFICANCE:

The education faculty is a good example of Brutalist architecture on the university campus. The brutalist building is not older than 60 but contributes significantly to the architectural history of South African Universities, as they represent a particular moment in time both, globally and locally.

PROPOSED GRADING:

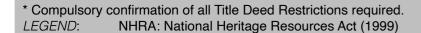
OPPORTUNITIES & THREATS:

Alterations to the structure should be controlled by the heritage guidelines.

RECOMMENDATION:

This building should be graded IIIB, despite it not being older than 60.

REFERENCES:



IIIB





- IMAGES:
- 1 Tourism and Recreation Building
- 2 Tourism and Recreation Building
- 3 B-Lab Building showing removed brise-soleil

BUILDING/S: Administration Block & Student Registration **APPLICABLE LEGISLATION** DATE: c.1970 - 1977 ARCHITECT/S: Unknown **CURRENT USE:** Academic buildings



HERITAGE VALUES

RARITY:		ARCHITECTURAL:	High
AGE:		SOCIO-HISTORICAL:	Medium
EXCELLENCE:		ENVIRONMENTAL/CONTEXTUAL:	Medium
INTEGRITY:	Х	SCIENTIFIC/TECHNOLOGICAL:	Medium
AESTHETIC:	Х	CULTURAL:	Low
SYMBOLIC:		INTRINSIC:	Medium
ASSOCIATIONAL:		ARCHAEOLOGICAL:	None

HERITAGE ANALYSIS

SITE & STRUCTURE **DESCRIPTION:**

The Administration Block & Student Registration building is constructed of exposed brick, square-patterned briese-soleil, painted concrete and exposed concrete. Located on the western end of the academic core.



STATEMENT OF SIGNIFICANCE:

The Administration Block & Student Registration building are excellent examples of Brutalist architecture on the university campus. The brutalist building is not older than 60 but contributes significantly to the architectural history of South African Universities, as they represent a particular moment in time both, globally and locally.

PROPOSED GRADING:


OPPORTUNITIES & THREATS:

Alterations to the structure should be controlled by the heritage guidelines. Surrounding vegetation should be retained.

RECOMMENDATION:

This building should be graded IIIB, despite it not being older than 60.

REFERENCES:



OLDER THAN 60 YEARS:

S.27

S.34







- 1 Southern view of Admin Block
- 2 Entrance to Admin Block
- 3 Northern facade of Student Registration

^{*} Compulsory confirmation of all Title Deed Restrictions required. NHRA: National Heritage Resources Act (1999) LEGEND:

IMAGES:

Arts Block BUILDING/S: ARCHITECT/S: Unknown

Academic buildings

APPLICABLE LEGISLATION

OLDER THAN 60 YEARS:

S.27

S.34

S.38.1



CURRENT USE:

HERITAGE VALUES

RARITY:		ARCHITECTURAL:	Medium
AGE:		SOCIO-HISTORICAL:	Low
EXCELLENCE:		ENVIRONMENTAL/CONTEXTUAL:	Medium
INTEGRITY:	Χ	SCIENTIFIC/TECHNOLOGICAL:	Medium
AESTHETIC:	Х	CULTURAL:	Low
SYMBOLIC:		INTRINSIC:	Medium
ASSOCIATIONAL:		ARCHAEOLOGICAL:	None

HERITAGE ANALYSIS

SITE & STRUCTURE **DESCRIPTION:**

The Arts Block is constructed of exposed brick, square-patterned briese-soleil, and painted concrete. Located towards the eastern end of the academic core.

DATE: c.1970 - 1977



STATEMENT OF SIGNIFICANCE:

& THREATS:

A good example of Regionalist architecture.

PROPOSED GRADING: IIIC

OPPORTUNITIES

Alterations to the structure should be controlled by the heritage guidelines.

RECOMMENDATION:

This building should be graded IIIC, despite it not being older than 60.

REFERENCES:







- 1 Northern facade with interesting brick detailing
- 2 Eastern facade, with blue concrete external stair
- 3 Northern facade with staircase leading to ground level

^{*} Compulsory confirmation of all Title Deed Restrictions required. LEGEND: NHRA: National Heritage Resources Act (1999)

IMAGES:

BUILDING/S: King Bekhuzulu Hall

ARCHITECT/S: Unknown DATE: c.1978 - 1984

CURRENT USE: Recreational building

HERITAGE VALUES

RARITY:		ARCHITECTURAL:	High
AGE:	Х	SOCIO-HISTORICAL:	Medium
EXCELLENCE:		ENVIRONMENTAL/CONTEXTUAL:	High
INTEGRITY:	Х	SCIENTIFIC/TECHNOLOGICAL:	Medium
AESTHETIC:	Х	CULTURAL:	Medium
SYMBOLIC:		INTRINSIC:	Medium
ASSOCIATIONAL:		ARCHAEOLOGICAL:	None

HERITAGE ANALYSIS

SITE & STRUCTURE DESCRIPTION:

The King Bekhuzulu Hall is a good example of Brutalist architecture on the university campus. The building is round in shape, built over the stepped site and constructed of exposed brick, square-patterned briese-soleil, painted and exposed concrete, with a concrete dome.. Located alongside the rugby field.

The King Bhekuzulu Hall forms the campus gateway with the Admin building to the main movement spine, and is a counterpoint to the post-modern Library Building.



STATEMENT OF SIGNIFICANCE:

The brutalist buildings constructed during this era are not older than 60 but contribute to the architectural history of South African Universities, representing a particular moment in time both, globally and locally. It has landmark significance in forming the campus gateway with the Admin building, and is a counterpoint to the post-modern Library Building.

PROPOSED GRADING: IIIA

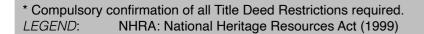
OPPORTUNITIES & THREATS:

Alterations to the structure should be controlled by the heritage guidelines. Surrounding vegetation should be retained.

RECOMMENDATION:

This building should be graded IIIA, despite it not being older than 60.

REFERENCES:






OLDER THAN 60 YEARS:

S.27

S.34

1







- 1 Western view of Bhekuzulu Hall, showing the stepped site
- 2 Southern extrance to the Hall
- 3 View from opposite end of the sports field, showing the lower northern view of the Hall

IMAGES:

BUILDING/S:	Language Laboratory, Business Economics, Commerce, Administration and Law				
ARCHITECT/S:	Unknown	DATE:	c.1961 - 1970s		
CURRENT USE:	Academic buildings				

APPLICABLE LEGISLATION OLDER THAN 60 YEARS: X S.27 S.34 S.38.1 X



HERITAGE VALUES

RARITY:		ARCHITECTURAL:	Medium
AGE:	Χ	SOCIO-HISTORICAL:	Low
EXCELLENCE:		ENVIRONMENTAL/CONTEXTUAL:	Low
INTEGRITY:	Χ	SCIENTIFIC/TECHNOLOGICAL:	Low
AESTHETIC:		CULTURAL:	Low
SYMBOLIC:		INTRINSIC:	Medium
ASSOCIATIONAL:		ARCHAEOLOGICAL:	None

HERITAGE ANALYSIS

SITE & STRUCTURE **DESCRIPTION:**

Five storey building with elaboratively patterned windows on all facades. This cross-shaped building has a brightly painted plastered exterior, with protruding elements. Located towards the eastern end of the academic core.



PHYSICAL CONDITION: Good.

STATEMENT OF SIGNIFICANCE:

Although similar to the residential building within the western residence, this building is in far better condition and contributes to the architectural quality of the university.

PROPOSED GRADING: Grade IIIC

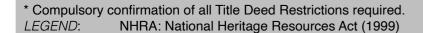
OPPORTUNITIES & THREATS:

Alterations to the structure should be controlled by the heritage guidelines.

RECOMMENDATION:

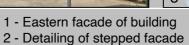
The building should be formally listed as Grade IIIC.

REFERENCES:









3 - Northern building facade, as seen from internal street

BUILDING/S:	Esangweni Staff Houses	APPLICABLE LEGISLATION							
ARCHITECT/S:	Unknown	DATE:	c.1960	OLDER THAN 60 YEARS:	Х	S.27	S.34		S.38.1
CURRENT USE:	Residential buildings								

HERITAGE VALUES

RARITY:		ARCHITECTURAL:	Low
AGE:	Х	SOCIO-HISTORICAL:	Low
EXCELLENCE:		ENVIRONMENTAL/CONTEXTUAL:	Medium
INTEGRITY:	Х	SCIENTIFIC/TECHNOLOGICAL:	Low
AESTHETIC:		CULTURAL:	Low
SYMBOLIC:		INTRINSIC:	Low
ASSOCIATIONAL:		ARCHAEOLOGICAL:	None

HERITAGE ANALYSIS

SITE & STRUCTURE **DESCRIPTION:**

Simple residential cottages located towards the front end of the university entrance, south of the main entrance road. These cottages are standardised plastered nbrick structures, with pitched roofs.



PHYSICAL CONDITION: Good.

STATEMENT OF SIGNIFICANCE:

N/A


PROPOSED GRADING: Not Conservation Worthy

OPPORTUNITIES & THREATS:

RECOMMENDATION:

This building should be graded Not Conservation Worthy.

REFERENCES:







IMAGES: 1, 2 & 3 - Staff residences with vast grass expanses and fenses between properties.

BUILDING/S:	Thandanani Staff Residences 1	APPLICABLE LEGISLATION					
ARCHITECT/S:	Unknown	DATE:	c.1960	OLDER THAN 60 YEARS:	Х	S.27	S.34
CURRENT USE:	Residential buildings						



HERITAGE VALUES

RARITY:		ARCHITECTURAL:	Low
AGE:	Χ	SOCIO-HISTORICAL:	Low
EXCELLENCE:		ENVIRONMENTAL/CONTEXTUAL:	Medium
INTEGRITY:	Χ	SCIENTIFIC/TECHNOLOGICAL:	Low
AESTHETIC:		CULTURAL:	Low
SYMBOLIC:		INTRINSIC:	Low
ASSOCIATIONAL:		ARCHAEOLOGICAL:	None

HERITAGE ANALYSIS

SITE & STRUCTURE **DESCRIPTION:**

Simple residential cottages located east of the looping road. These cottages are standardised plastered brick structures, with pitched roofs.

PHYSICAL CONDITION: Good.

N/A STATEMENT OF SIGNIFICANCE:

PROPOSED GRADING: Not Conservation Worthy

OPPORTUNITIES & THREATS:

RECOMMENDATION: This building should be graded Not Conservation Worthy.

REFERENCES:



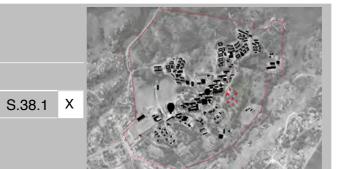




1, 2 & 3 - Staff residences with gardens and paved driveway

^{*} Compulsory confirmation of all Title Deed Restrictions required. LEGEND: NHRA: National Heritage Resources Act (1999) LEGEND:

BUILDING/S:	Thandanani Staff Residences 2	APPLICABLE LEGISLATION				
ARCHITECT/S: Unknown		DATE:	c.1960 - 1969	OLDER THAN 60 YEARS:	Χ	S.27
CURRENT USE:	Residential buildings					



HERITAGE VALUES

RARITY:		ARCHITECTURAL:	Low
AGE:	Χ	SOCIO-HISTORICAL:	Low
EXCELLENCE:		ENVIRONMENTAL/CONTEXTUAL:	Medium
INTEGRITY:	Χ	SCIENTIFIC/TECHNOLOGICAL:	Low
AESTHETIC:		CULTURAL:	Low
SYMBOLIC:		INTRINSIC:	Low
ASSOCIATIONAL:		ARCHAEOLOGICAL:	None

HERITAGE ANALYSIS

SITE & STRUCTURE **DESCRIPTION:**

Simple residential cottages located east of the looping road. These cottages are standardised plastered brick structures, with brise-soleil panels and pitched roofs.

PHYSICAL CONDITION: Good.

STATEMENT OF SIGNIFICANCE:

N/A

PROPOSED GRADING: Not Conservation Worthy

OPPORTUNITIES & THREATS:

RECOMMENDATION:

This building should be graded Not Conservation Worthy.

REFERENCES:

* Compulsory confirmation of all Title Deed Restrictions required. LEGEND: NHRA: National Heritage Resources Act (1999) LEGEND:



S.34



IMAGES: 1 & 2 - Buildings amongst the trees, as seen from university road

BUILDING/S: **Human Movement Sciences** DATE: c.1970 - 1977 ARCHITECT/S: Unknown

Recreational building

APPLICABLE LEGISLATION

OLDER THAN 60 YEARS:

S.27

S.34

S.38.1



HERITAGE VALUES

CURRENT USE:

RARITY:		ARCHITECTURAL:	Medium
AGE:		SOCIO-HISTORICAL:	Low
EXCELLENCE:		ENVIRONMENTAL/CONTEXTUAL:	Medium
INTEGRITY:	Х	SCIENTIFIC/TECHNOLOGICAL:	Low
AESTHETIC:		CULTURAL:	Low
SYMBOLIC:		INTRINSIC:	Low
ASSOCIATIONAL:		ARCHAEOLOGICAL:	None

HERITAGE ANALYSIS

SITE & STRUCTURE **DESCRIPTION:**

The Human Movement Sciences is constructed of exposed brick and painted concrete. The southern side of the building has been designed as seating that faces onto thr soccer field. Located towards the entrance of the university.

PHYSICAL CONDITION: Good.

STATEMENT OF SIGNIFICANCE:

A good example of Regionalist architecture.


PROPOSED GRADING: IIIC

OPPORTUNITIES & THREATS:

RECOMMENDATION:

This building should be graded IIIC.

REFERENCES:







IMAGES: 1, 2 & 3 - Building seen from university avenue across the soccer field

Agricultural Building BUILDING/S: **APPLICABLE LEGISLATION** DATE: c.1970 - 1977 **OLDER THAN 60 YEARS:** S.27 S.34 S.38.1 ARCHITECT/S: Unknown **CURRENT USE:** Academic buildings



HERITAGE VALUES

RARITY:		ARCHITECTURAL:	Low
AGE:		SOCIO-HISTORICAL:	Low
EXCELLENCE:		ENVIRONMENTAL/CONTEXTUAL:	Medium
INTEGRITY:	Х	SCIENTIFIC/TECHNOLOGICAL:	Low
AESTHETIC:		CULTURAL:	Low
SYMBOLIC:		INTRINSIC:	Low
ASSOCIATIONAL:		ARCHAEOLOGICAL:	None

HERITAGE ANALYSIS

SITE & STRUCTURE **DESCRIPTION:**

The Agricultural Building is constructed of exposed brick and painted concrete. Located towards the eastern end of the academic core.

PHYSICAL CONDITION: Good.

STATEMENT OF SIGNIFICANCE:

N/A

PROPOSED GRADING: Not Conservation Worthy

OPPORTUNITIES & THREATS:

RECOMMENDATION:

This building should be graded Not Conservation Worthy.

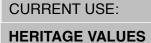
REFERENCES:



1 - Western view of building, showing back facade

^{*} Compulsory confirmation of all Title Deed Restrictions required. LEGEND: NHRA: National Heritage Resources Act (1999) LEGEND:

BUILDING/S:	Student Centre and SRC			APPLICABLE LEGISLATION							
ARCHITECT/S:	Unknown	DATE:	c.1960 - 1969	OLDER THAN 60 YEARS:	Х	S.27		S.34		S.38.1	Χ
CURRENT USE:	Recreational buildings										

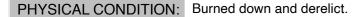


RARITY:		ARCHITECTURAL:	Low
AGE:	Х	SOCIO-HISTORICAL:	Medium
EXCELLENCE:		ENVIRONMENTAL/CONTEXTUAL:	Medium
INTEGRITY:		SCIENTIFIC/TECHNOLOGICAL:	Low
AESTHETIC:		CULTURAL:	Medium
SYMBOLIC:		INTRINSIC:	Medium
ASSOCIATIONAL:		ARCHAEOLOGICAL:	None

HERITAGE ANALYSIS

SITE & STRUCTURE DESCRIPTION:

These single storey modest Student Centre and SRC buildings, with decorative brise-soleils and plasterwork patterns match the first academic buildings constructed on the university campus. This cluster of buildings were constructed as part of the first collection of buildings constructed on the university campus. Many of the buildings are in bad condition and not worthy of restoration or retention.



STATEMENT OF SIGNIFICANCE:

The buildings were amongst the first constructed on the UniZulu campus.

PROPOSED GRADING: Not Conservation Worthy

OPPORTUNITIES & THREATS:

RECOMMENDATION: This building should be graded Not Conservation Worthy.

REFERENCES:

* Compulsory confirmation of all Title Deed Restrictions required. LEGEND: NHRA: National Heritage Resources Act (1999)









- 1 Southern view of derelict student centre, as seen from the library
- 2 Northern side of building, showing pedestrian link to main avenue
- 3 Northern end of building

IMAGES:

BUILDING/S: Library

ARCHITECT/S: Unknown DATE: c.1984 - 1997

CURRENT USE: Academic buildings



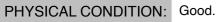
HERITAGE VALUES

RARITY:	Х	ARCHITECTURAL:	High
AGE:		SOCIO-HISTORICAL:	Medium
EXCELLENCE:		ENVIRONMENTAL/CONTEXTUAL:	High
INTEGRITY:	Х	SCIENTIFIC/TECHNOLOGICAL:	Medium
AESTHETIC:	Х	CULTURAL:	Medium
SYMBOLIC:		INTRINSIC:	High
ASSOCIATIONAL:		ARCHAEOLOGICAL:	None

HERITAGE ANALYSIS

SITE & STRUCTURE DESCRIPTION:

The Library, with it's hexagonal forms, green plastered decorative concrete elements and symmetrical internal sphere is heavily influenced by Louis Khan's Exeter Library in the USA. Creating an environment that is pleasant to its users, with concern for natural light and colourful elements throughout. Located centrally in the academic core, along the northern avenue.



STATEMENT OF SIGNIFICANCE:

The Library is an excellent example of Post-modern architecture. Although constructed within the last 60 years, the building contributes significantly to the architectural history of South African and global Universities, representing a particular moment in time both, globally and locally.

loc

OPPORTUNITIES

& THREATS:

PROPOSED GRADING:

Alterations to the structure should be controlled by the heritage guidelines.

RECOMMENDATION:

This building should be graded IIIA.

REFERENCES:

IIIA



OLDER THAN 60 YEARS:

S.27

S.34

34 X

X S.38.1







- IMAGES:
- 1 Southern view of Library from pedestrian pathways
- 2 Detail of building
- 3 Post-modern interior of library

^{*} Compulsory confirmation of all Title Deed Restrictions required. LEGEND: NHRA: National Heritage Resources Act (1999)