
Created	2021-09-20 14:29:41 UTC by Jaco van der Walt
Updated	2021-11-12 04:53:50 UTC by Jaco van der Walt
Location	-24.6422044, 31.0402407

### **Identification and Location**

Project Name	Acorn City
Field Number	AC139
Period/Age	Recent Past/Modern
Number of graves	2
Site Dimensions	4 x 4m
General site description	2 Possible graves situated under a large termite mound. The graves were indicated by the local community members. No grave features were identified.

Photos



Possible graves under a large termite mound.





#### General site.

Significance Rating	
Statement of Significance	High
Field Rating	Local Significance (LS) Grade 3A High significance Conservation



Created	2021-09-20 14:35:02 UTC by Jaco van der Walt
Updated	2021-11-12 04:54:04 UTC by Jaco van der Walt
Location	-24.643425, 31.040157

### **Identification and Location**

Project Name	Acorn City
Field Number	AC140
Period/Age	Recent Past/Modern
Number of graves	1
Site Dimensions	3x3m
General site description	Possible grave situated under a large termite mound and an illegal dumping site. The grave was indicated by the local community members.

Photos



Possible grave under a large termite mound.





General site - Local community dumping illegally.

Significance Rating	
Statement of Significance	High
Field Rating	Local Significance (LS) Grade 3A High significance Conservation



Created	2021-09-20 14:44:19 UTC by Jaco van der Walt
Updated	2021-11-12 04:56:58 UTC by Jaco van der Walt
Location	-24.6405388, 31.0419435

### **Identification and Location**

Project Name	Acorn City
Field Number	AC141
Period/Age	Recent Past/Modern
Number of graves	2
Site Dimensions	3 x 3m
General site description	Possible graves located under a large termite mound near the main road. The graves were indicated by the local community. No grave features were idendified.

Photos



Possible graves near the main road under a large termite mound.





General site.



Large termite mound.



Significance Rating	
Statement of Significance	High
Field Rating	Local Significance (LS) Grade 3A High significance Conservation



Created	2021-09-20 12:36:33 UTC by Jaco van der Walt
Updated	2021-09-29 15:35:53 UTC by Jaco van der Walt
Location	-24.6323337, 31.0409627

### **Identification and Location**

Project Name	Acorn City
Field Number	AC120
Period/Age	Recent Past/Modern
Number of graves	1
Site Dimensions	1,5 x 2m
General site description	A single cement grave positioned under two large trees near the R40. The grave



Large cement grave situated under two large trees near the R40.





General site - No inscription.



Grave situated near the R40.



Significance Rating	
Statement of Significance	High
Field Rating	Local Significance (LS) Grade 3A High significance Conservation



Created	2021-09-20 12:48:43 UTC by Jaco van der Walt
Updated	2021-09-29 15:39:30 UTC by Jaco van der Walt
Location	-24.6323379, 31.038767

### **Identification and Location**

Project Name	Acorn City
Field Number	AC121
Period/Age	Recent Past/Modern
Number of graves	1
Site Dimensions	4 x 4m
General site description	Possible grave that was indicated by local community members. Only a large rock and a piece of broken metal are visible. No grave features were identified.

Photos



 $\label{possible grave situated within a large thicket.} \\$ 





General site - Sicklebush thicket.

Significance Rating	
Statement of Significance	High
Field Rating	Local Significance (LS) Grade 3A High significance Conservation



Created	2021-09-20 12:53:03 UTC by Jaco van der Walt
Updated	2021-09-29 15:40:22 UTC by Jaco van der Walt
Location	-24.6323374, 31.0386979

### **Identification and Location**


Project Name	Acorn City
Field Number	AC122
Period/Age	Recent Past/Modern
Number of graves	1
Site Dimensions	2 x 2m
General site description	Possible grave under a large termite mound indicated by the local community. No grave features are present. The area is situated within a densily wooded area.

Photos



Possible grave situated under a termite mound.





General site - Wooded area.

Significance Rating	
Statement of Significance	High
Field Rating	Local Significance (LS) Grade 3A High significance Conservation



Created	2021-09-20 13:03:50 UTC by Jaco van der Walt
Updated	2021-09-29 15:46:43 UTC by Jaco van der Walt
Location	-24.6331308, 31.0381323

### **Identification and Location**

Project Name	Acorn City
Field Number	AC123
Period/Age	Recent Past/Modern
Number of graves	1
Site Dimensions	20 x 20m
General site description	Possible grave located within a dense thicket that was indicated by the local community. No grave features were present.

Photos



Possible grave indicated in a dense thicket.

### Significance Rating

Statement of Significance	High
Field Rating	Local Significance (LS) Grade 3A High significance Conservation



Created	2021-09-20 13:16:04 UTC by Jaco van der Walt
Updated	2021-09-29 15:50:47 UTC by Jaco van der Walt
Location	-24.6350942, 31.0412953

### **Identification and Location**

Project Name	Acorn City
Field Number	AC124
Period/Age	Recent Past/Modern
Number of graves	2
Site Dimensions	4 x 4m
General site description	Possible graves situated inside a dense thicket of Dichrostachys cinerea under a large termite mound. No grave features are visible. The graves were indicated by local community members.



Large termite mound indicated by the local community to be graves.





Possible graves situated within a Dichrostachys cinerea thicket.

Significance Rating	
Statement of Significance	High
Field Rating	Local Significance (LS) Grade 3A High significance Conservation



Created	2021-09-20 13:24:51 UTC by Jaco van der Walt
Updated	2021-09-29 15:53:18 UTC by Jaco van der Walt
Location	-24.6359536, 31.0381638

### **Identification and Location**

Project Name	Acorn City
Field Number	AC125
Period/Age	Recent Past/Modern
Number of graves	3
Site Dimensions	5 x 5m
General site description	Three graves located on an open field within a small thicket of small trees. Two of the graves have the remnants of packed stone borders. These graves were indicated by the local communities.

Photos



Packed stone grave situated under a small thicket of trees.





General site.

Significance Rating	
Statement of Significance	High
Field Rating	Local Significance (LS) Grade 3A High significance Conservation



Created	2021-09-20 13:30:52 UTC by Jaco van der Walt
Updated	2021-09-29 15:52:59 UTC by Jaco van der Walt
Location	-24.6370802, 31.038942

### **Identification and Location**

Project Name	Acorn City
Field Number	AC126
Period/Age	Recent Past/Modern
Number of graves	2
Site Dimensions	3 x 3 m
General site description	Possible graves situated under a termite mound. These graves were indicated by the local communities. No grave features are present.



Large termite mound with 2 possible graves.





General area - Site marked out by danger tape against the trees.

Significance Rating	
Statement of Significance	High
Field Rating	Local Significance (LS) Grade 3A High significance Conservation




Created	2021-09-20 13:35:28 UTC by Jaco van der Walt
Updated	2021-09-29 15:56:21 UTC by Jaco van der Walt
Location	-24.6371913, 31.0381185

### **Identification and Location**


Project Name	Acorn City
Field Number	AC127
Period/Age	Recent Past/Modern
Number of graves	1
Site Dimensions	2 x 3m
General site description	A single grave located near a Sisal thicket under a large tree. Some packed stones still remain.

Photos



Remnants of a packed stone grave under a large tree.





General site - Open area with some trees and a Sisal thicket.

Significance Rating	
Statement of Significance	High
Field Rating	Local Significance (LS) Grade 3A High significance Conservation




Created	2021-09-20 13:41:46 UTC by Jaco van der Walt
Updated	2021-09-29 15:58:54 UTC by Jaco van der Walt
Location	-24.6370856, 31.0386226

### **Identification and Location**

Project Name	Acorn City
Field Number	AC128
Period/Age	Recent Past/Modern
Number of graves	1
Site Dimensions	2 x 1m
General site description	Possible grave indicated by the local community situated within a thicket of trees. The feature is identified by a small mound marked with 2 x R2 coins placed on the grave.

Photos



Possible graves/small mounds marked by 2 x R2 coins.





General site - R2 coins placed on the grave.

Significance Rating	
Statement of Significance	High
Field Rating	Local Significance (LS) Grade 3A High significance Conservation



Created	2021-09-20 13:51:43 UTC by Jaco van der Walt
Updated	2021-09-29 16:03:11 UTC by Jaco van der Walt
Location	-24.6370498, 31.0404453

### **Identification and Location**

Project Name	Acorn City
Field Number	AC129
Period/Age	Recent Past/Modern
Number of graves	2
Site Dimensions	5 x 5m
General site description	2 x Possible graves situated near a small thicket. The graves are marked with a single stone each. No other grave markers visible. These graves were indicated by the local community.

Photos



Possible graves with a single marker stone.





Possible graves with a single marker stone.

Significance Rating	
Statement of Significance	High
Field Rating	Local Significance (LS) Grade 3A High significance Conservation



Created	2021-09-20 13:56:20 UTC by Jaco van der Walt
Updated	2021-09-29 16:09:15 UTC by Jaco van der Walt
Location	-24.6370308, 31.0404347

### **Identification and Location**


Project Name	Acorn City
Field Number	AC130
Period/Age	Recent Past/Modern
Number of graves	1
Site Dimensions	2 x 2 m
General site description	A single grave situated under a large tree with a cement marker. The grave was indicated by the local community.

Photos




Possible grave marked by a cement marker.





General site.



Large tree situated near the possible grave.



Significance Rating	
Statement of Significance	High
Field Rating	Local Significance (LS) Grade 3A High significance Conservation



Created	2021-09-20 13:59:02 UTC by Jaco van der Walt
Updated	2021-09-29 16:16:15 UTC by Jaco van der Walt
Location	-24.637904, 31.04046


### **Identification and Location**

Project Name	Acorn City
Field Number	AC131
Period/Age	Recent Past/Modern
Number of graves	1
Site Dimensions	3 x 3m
General site description	A single grave situated under a termite mound near a large tree and thicket. The grave was indicated by the local community members.




General site - Large tree





Possible grave situated under a large tree.



General site - Wooded thicket.



Significance Rating	
Statement of Significance	High
Field Rating	Local Significance (LS) Grade 3A High significance Conservation



Created	2021-09-20 14:01:36 UTC by Jaco van der Walt
Updated	2021-09-29 16:22:26 UTC by Jaco van der Walt
Location	-24.6380389, 31.0405329

### **Identification and Location**

Project Name	Acorn City
Field Number	AC132
Period/Age	Recent Past/Modern
Number of graves	4
Site Dimensions	10 x 10m
General site description	4 graves situated within an area that seems to contain the remnants of multiple structures/foundations. The graves are marked with various items such as stones and glass bottles. The graves were indicated by the local community members.

Photos



Possible grave situated under a termite mound.





Possible grave marked by a single stone.



Possible grave marked by various items.





Remnants of a possible foundations/mudbrick wall.



Possible grave marked by small stones.



Significance Rating	
Statement of Significance	High
Field Rating	Local Significance (LS) Grade 3A High significance Conservation



Created	2021-09-20 14:08:01 UTC by Jaco van der Walt
Updated	2021-09-29 16:27:09 UTC by Jaco van der Walt
Location	-24.638184, 31.039875

### **Identification and Location**

Project Name	Acorn City
Field Number	AC133
Period/Age	Recent Past/Modern
Number of graves	2
Site Dimensions	4 x 4m
General site description	2 Graves situated within a wooded thicket under a large tree near a termite mound.  The graves are marked with metal markers with inscriptions painted in red.



General site - 2 graves situated within a wooded thicket.





Grave 1 - Mr Nomboro Moropane



Grave 2 - Mokokobali Sekgobela





Large termite mound near the graves.

Significance Rating	
Statement of Significance	High
Field Rating	Local Significance (LS) Grade 3A High significance Conservation



Created	2021-09-20 14:11:37 UTC by Jaco van der Walt
Updated	2021-09-29 17:20:58 UTC by Jaco van der Walt
Location	-24.6382986, 31.0403509

### **Identification and Location**

Project Name	Acorn City
Field Number	AC134
Site Type	Historical
Description	A large lower grinding stone half buried under the soil within a wooded area.



Large lower grinding stone.





Large lower grinding stone.



General site.



Significance Rating	
Statement of Significance - Field rating	Low - Generally protected C (CP.C)
Significance Rational	Isolated Find



Created	2021-09-20 14:14:10 UTC by Jaco van der Walt
Updated	2021-09-29 16:30:31 UTC by Jaco van der Walt
Location	-24.6393119, 31.0401786

### **Identification and Location**

Project Name	Acorn City
Field Number	AC135
Period/Age	Recent Past/Modern
Number of graves	2
Site Dimensions	2 x 2m
General site description	Two large graves situated within a wooded area. These graves consist of a large cement grave cover with no headstones present. Some grave items were placed on the grave



2 Large graves with built cement cover.





Cement graves situated under a large tree.

Significance Rating	
Statement of Significance	High
Field Rating	Local Significance (LS) Grade 3A High significance Conservation



Created	2021-09-20 14:16:59 UTC by Jaco van der Walt
Updated	2021-09-29 16:35:11 UTC by Jaco van der Walt
Location	-24.639737, 31.039445

### **Identification and Location**

Project Name	Acorn City
Field Number	AC136
Period/Age	Recent Past/Modern
Number of graves	1
Site Dimensions	2 x 2m
General site description	Possible grave situated under a large termite mound. The grave was indicated by the local community. No grave features were identified.

Photos



Possible grave situated under a large termite mound.

## Significance Rating

Statement of Significance	High
Field Rating	Local Significance (LS) Grade 3A High significance Conservation



Created	2021-09-20 14:19:56 UTC by Jaco van der Walt
Updated	2021-09-29 16:38:42 UTC by Jaco van der Walt
Location	-24.640425, 31.039817

### **Identification and Location**

Project Name	Acorn City
Field Number	AC137
Period/Age	Recent Past/Modern
Number of graves	1
Site Dimensions	2 x 2m
General site description	Possible grave situated within a dense wooded area/thicket. No grave features were identified.



Wooded area - Possible grave .





General site.

Significance Rating	
Statement of Significance	High
Field Rating	Local Significance (LS) Grade 3A High significance Conservation



Created	2021-09-20 14:24:47 UTC by Jaco van der Walt
Updated	2021-09-29 16:45:07 UTC by Jaco van der Walt
Location	-24.641437, 31.040576

### **Identification and Location**

Project Name	Acorn City
Field Number	AC138
Period/Age	Recent Past/Modern
Number of graves	2
Site Dimensions	3 x 3m
General site description	2 Possible graves situated under a large termite mound. The graves were identified by the local community members. No grave features were identified.

Photos



Possible graves located under a termite mound.





General site - wooded area.

Significance Rating	
Statement of Significance	High
Field Rating	Local Significance (LS) Grade 3A High significance Conservation

