APPENDIX A – PUBLIC PARTICIPATION

INZALO CRUSHING AND AGGREGATES (PTY) LTD INTENDS TO APPLY FOR A MINING RIGHT TO MINE 25.4 HA OF THE REMAINING EXTENT OF THE FARM BLOEMHOF 14, PARYS, WHICH FALLS IN THE NGWATHE LOCAL MUNICIPALITY IN THE PARYS ADMINISTRATIVE DISTRICT, FREE STATE PROVINCE.

REF NO: FS30/5/1/2/2/10045MR



EXAMPLE OF THE BACKGROUND INFORMATION DOCUMENT SENT TO INFORM THE STAKEHOLDERS AND I&AP'S

DMR Reference Number: FS 30/5/1/3/2/ MR



BACKGROUND INFORMATION DOCUMENT

Applicant: Inzalo Crushing and Aggregates (Pty) Ltd PO Box 26730 East Rand Kempton Park 1462 Tel: 011 966 4300

Dear Sir

RE: NOTICE OF APPLICATIONS IN TERMS OF SECTION 22 OF THE MINERALS AND PETROLEUM RESOURCES DEVELOPMENT ACT, 2002 (ACT NO 28 OF 2002) AND THE NATIONAL ENVIRONMENTAL MANAGEMENT ACT, 1998 (ACT NO 107 OF 1998 NEMA) AS WELL AS THE ENVIRONMENTAL IMPACT ASSESSMENT REGULATIONS OF 2014 (AS AMENDED BY GNR 326 EFFECTIVE 7 APRIL 2017)

Inzalo Crushing and Aggregates (Pty) Ltd intends to apply for a mining right to mine 25.4 ha of the remaining extent of the farm Bloemhof 14, Parys, which falls in the Ngwathe Local Municipality in the Parys administrative district, Free State Province.

SITE DESCRIPTION

The remaining extent of the farm Bloemhof 14 is situated approximately 75 km North of Kroonstad, Free State Province. The site is located of the N1 at the R723 Heilbron / Vredefort off ramp. Turn right on the R723 and left in the direction of Heilbron. Continue approximately 1.2 km and turn left at the road towards the Bloemhof Farm continue 1.7km to the farm gates. The area earmarked for the proposed mining falls on a section of the farm that was previously used as an existing quarry and the intention of this application is to increase the existing quarry.

the goal isn't to live forever, it is to protect a planet that will

Greenmined Environmental (Pty) Ltd |Tel: 021 851 2673 | Fax: 086 546 0579 Office No 36, Baker Square Block 1, De Beers Avenue, Paardevlei, Somerset West, 7130 Postnet Suite 62, Private Bag X15, Somerset West, 7129 Directors: S Smit; R L Shedlock; C Weideman | Reg No: 2012/055565/07 | VAT No. 4040263032

The GPS coordinates of the proposed mining area are as follow:

Preferred Alternative									
Decimal Degrees	Degrees; Minutes: Seconds								
► A27.0548894°S; 27.5625444°E	A27°3'17.6018"S; 27°33'45.1598"E								
▶ B27.0513029°S; 27.5650583°E	► B27 [°] 3'4.6904"S; 27 [°] 33'54.2099"E								
C27.0483198℃; 27.5596529℃	C27 ² '53.9513"S; 27 ³ 3'34.7504"E								
▶ D27.0502365°S; 27.5575594°E	D27 [°] 3'0.8514"S; 27 [°] 33'27.2138"E								
► A27.0548894°S; 27.5625444°E	A27'3'17.6018"S; 27'33'45.1598"E								

ALTERNATIVE SITE DESCRIPTION

The following alternative site was assessed for the proposed mining but found not environmentally and practically suitable. The site still has a green status and the natural area will need to be disturbed for the quarry to be established.

Site Alternative									
Decimal Degrees	Degrees; Minutes; Seconds								
A27.05248°S; 27.5601234℃	A27°3'8.928"S; 27°33'36.4442"E								
■ B27.0497502°S; 27.5622447°E	B272'59.1007"S; 2733'44.0809"E								
C27.0518223℃; 27.5660146℃	C273'6.5603"S; 2733'57.6526"E								
▶ D27.0560016 [°] S; 27.5637109 [°] E	D273'21.6058"S; 2733'49.3592"E								
A27.05248 [°] S; 27.5601234 [°] E	A27°3'8.928"S; 27°33'36.4442"E								

LEGAL COMPLAINCE

An application for a mining right in terms of Section 22 of the Mineral and Petroleum Resources Development Act, 2002 (Act No. 28 of 2002) [MPRDA] will be submitted to the Department of Mineral Resources (DMR).

The proposed project triggers the following listed activities in terms of the National Environmental Management Act, 1998 (Act No.107 of 1998) [NEMA] and the Environmental Impact Assessment (EIA) Regulations (as amended by GNR 326 effective 7 April 2017), and therefore requires a basic assessment process to obtain environmental authorisation:

GNR 325 Environmental Impact Assessment Regulations Listing Notice 2 of 2014 Activity 17 (Mining Right area):

Any activity including the operation of that activity which requires a mining right in terms of section 22 of the Mineral and Petroleum Resources Development Act, 2002 (act No. 28 of 2002), including associated infrastructure, structures and earthworks directly related to the extraction of a mineral resource or the primary processing of a mineral resource including winning, extraction, classifying, concentrating, crushing, screening or washing but excluding the secondary processing of a mineral resource, including the smelting, beneficiation, reduction, refining, calcining or gasification of the mineral resource in which case activity 6 in this Notice applies.

GNR 327 Environmental Impact Assessment Regulations Listing Notice 1 of 2014 Activity 22 (Mining Area):

The decommissioning of any activity requiring -

(i) a closure certificate in terms of section 43 of the Mineral and Petroleum Resources Development Act, 2002 (Act No. 28 of 2002); or

(ii) a prospecting right, mining right, mining permit, production right or exploration right, where the throughput of the activity has reduced by 90% or more over a period of 5 years excluding where the competent authority has in writing agreed that such reduction in throughput does not constitute closure;

but excluding the decommissioning of an activity relating to the secondary processing of a -

(a) mineral resource, including the smelting, beneficiation, reduction, refining, calcining or gasification of the mineral resource; or

(b) petroleum resource, including the refining of gas, beneficiation, oil or petroleum products; -

in which case activity 31 in this Notice applies.

GNR 327 Environmental Impact Assessment Regulations Listing Notice 1 of 2014 Activity 27 (Mining and Stockpile Area):

The clearance of an area of 1 hectares or more, but less than 20 hectares of indigenous vegetation.

GNR 327 Environmental Impact Assessment Regulations Listing Notice 1 of 2014 Activity 28 (Mining and Stockpile area):

Residential, mixed, retail, commercial, industrial or institutional developments where such land was used for agriculture, game farming, equestrian purposes or afforestation on or before 01 April 1998 and where such development will occur outside an urban area, where the total land to be developed is bigger than 1 hectare.

GNR 327 Environmental Impact Assessment Regulations Listing Notice 1 of 2014 Activity 35 (Mining and Stockpile area)

The expansion of residential, retail, recreational, tourism, commercial or institutional developments on land previously used for mining or heavy industrial purposes, where the increased development footprint will exceed 1 000 square meters; excluding—

(i) where such land has been remediated in terms of part 8 of the National Environmental Management: Waste Act, 2008 (Act No. 59 of 2008) in which case the National Environmental Management: Waste Act, 2008 applies; or

(ii) where an environmental authorisation has been obtained for the decommissioning of such a mine or industry in terms of this Notice or any previous NEMA notice; or

(iii) where a closure certificate has been issued in terms of section 43 of the Mineral and Petroleum Resources Development Act, 2002 (Act No. 28 of 2002) for such land.

Other legislation triggered by the proposed project includes:

An application for a Mining Right in terms of Section 22 of the Mineral and Petroleum Resources Development Act, 2002 (Act No. 28 of 2002) has been submitted to the Department of Mineral Resource.

PROJECT DESCRIPTION

The proposed mining site will be an extension of the existing quarry pit previously distributed by stone aggregate mining activities. The mining methods will make use of blasting means of explosives in order to loosen the hard rock, the material is then loaded and hauled out of the excavation to the mobile crushing and screening plants. The aggregate will be stockpiles and transported to clients via trucks and trailers. All activities will be contained within the boundaries of the site.

The proposed mining area is approximately 25.4 ha in extent and the applicant, Inzalo Crushing and Aggregates (Pty) Ltd, intents to win material from the area for at least 20 years. The aggregate / stone gravel to be removed from the quarry will be used for road construction in the vicinity. The proposed quarry will therefore contribute to the upgrading / maintenance of road infrastructure in and around the Kroonstad / Parys area.

The mining activities will consist out of the following:

- Stripping and stockpiling of topsoil;
- Blasting;
- Excavating;
- Crushing;
- Stockpiling and transporting;
- Sloping and landscaping upon closure of the site; and
- Replacing the topsoil and vegetation the disturbed area.

The mining site will contain the following:

- Drilling equipment;
- Excavating equipment;
- Earth moving equipment; and
- Mobile crushing and screening plants.

DUST:

- Speed on the access road will be limited to 30 km/h to prevent the generation of excess dust.
- Roads will be sprayed with water or an environmentally friendly dust-allaying agent that contains no PCB's (e.g. DAS products) if dust is generated above acceptable limits.
- All disturbed or exposed areas will be re-vegetated as soon as possible during mining to prevent any dust source from being created.
- Water from the existing pit will be pumped out of the quarry and reused for mineral processing and dust suppression.

NOISE:

- It will be ensured that employees and staff conduct themselves in an acceptable manner while on site.
- All mining vehicles will be equipped with silencers and maintained in a road worthy condition in terms of the Road Transport Act.
- The noise generated form the mining machinery will be similar to noise generated along the N1 by public vehicles. Blasting noise will be instantaneous and of short duration. This will only occur once every two to three weeks.
- The type, duration and timing of the blasting procedures will be planned with due cognisance of other land users and structures in the vicinity.
- Surrounding land owners will be notified in writing prior to blasting occasions.

ACCESS ROUTE:

- Informal roads already exist on site and no new roads will be constructed. Vehicular movement will be restricted to existing access routes to prevent crisscrossing of tracks through undisturbed areas.
- Should any other access roads to the mining area be required it will be established in consultation with the landowner however existing roads will be used as far as practicable.

SURFACE AND GROUND WATER:

The proposed activities are not expected to have a negative impact on any surface and ground water of the area.

VEGETATION:

Undulating plains supporting short grassland, in natural condition dominated by Themeda triandra while Eragrostis curvula and E. chloromelas become dominant in degraded habitats. Dwarf karoo bushes establish in severely degraded clayey bottomlands. Overgrazed and trampled low-lying areas with heavy clayey soils are prone to Acacia karroo encroachment.

DUST:

- Speed on the access road will be limited to 30 km/h to prevent the generation of excess dust.
- Roads will be sprayed with water or an environmentally friendly dust-allaying agent that contains no PCB's (e.g. DAS products) if dust is generated above acceptable limits.
- All disturbed or exposed areas will be re-vegetated as soon as possible during mining to prevent any dust source from being created.
- Water from the existing pit will be pumped out of the quarry and reused for mineral processing and dust suppression.

NOISE:

- It will be ensured that employees and staff conduct themselves in an acceptable manner while on site.
- All mining vehicles will be equipped with silencers and maintained in a road worthy condition in terms of the Road Transport Act.
- The noise generated form the mining machinery will be similar to noise generated along the N1 by public vehicles. Blasting noise will be instantaneous and of short duration. This will only occur once every two to three weeks.
- The type, duration and timing of the blasting procedures will be planned with due cognisance of other land users and structures in the vicinity.
- Surrounding land owners will be notified in writing prior to blasting occasions.

ACCESS ROUTE:

- Informal roads already exist on site and no new roads will be constructed. Vehicular movement will be restricted to existing access routes to prevent crisscrossing of tracks through undisturbed areas.
- Should any other access roads to the mining area be required it will be established in consultation with the landowner however existing roads will be used as far as practicable.

SURFACE AND GROUND WATER:

The proposed activities are not expected to have a negative impact on any surface and ground water of the area.

VEGETATION:

Undulating plains supporting short grassland, in natural condition dominated by Themeda triandra while Eragrostis curvula and E. chloromelas become dominant in degraded habitats. Dwarf karoo bushes establish in severely degraded clayey bottomlands. Overgrazed and trampled low-lying areas with heavy clayey soils are prone to Acacia karroo encroachment.

GEOLOGY & SOILS:

Sedimentary mudstones and sandstone mainly of the Adelaide Subgroup (Beaufort Group, Karoo Supergroup) as well as those of the Ecca Group (Karoo Supergroup) found in the extreme northern section of this grassland, giving rise to vertic, melanic and red soils (typical forms are Arcadia, Bonheim, Kroonstad, Valsrivier and Rensburg)—typical of Dc land type (dominating the landscape). The less common intrusive dolerites of the Jurassic Karoo Dolerite Suite support dry clayey soils typical of the Ea land type.

CLIMATE:

According to SA Explorer, the area normally receives about 467mm of rain per year, with most rainfall occuring mainly during mid summer. The chart below (lower left) shows the average rainfall values for the area per month. It receives the lowest rainfall (0mm) in July and the highest (85mm) in January. The monthly distribution of average daily maximum temperatures (centre chart below) shows that the average midday temperatures for the area range from 17°C in June to 28°C in January. Th e region is the coldest during June when the mercury drops to 0°C on average during the night. Consult the chart below (lower right) for an indication of the monthly variation of average minimum daily temperatures.

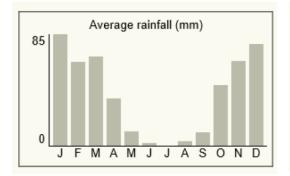


Figure 1: Average rainfall for the area

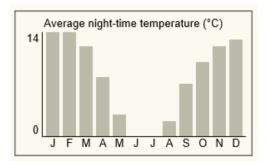


Figure 3: Average night-time temperature

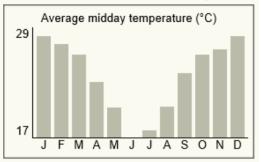


Figure 2: Average midday temperature

SENSITIVE LANDSCAPES:

- No sensitive landscapes under statutory protection occur on the site.
- There are no protected areas (game parks/ nature reserves or monument) in close proximity to the proposed site.

SITES OF ARCHAEOLOGICAL AND CULTURAL INTEREST:

No sites of archaeological or cultural importance were identified during the site inspection as the site has been extensively used for mining and sugar cane farming purposes.

FAUNA:

- No animals where spotted during the site inspection. Animals that may occur in the area will be very similar to those found around Koppies. The area was previously disturbed for the recovery of gravel. Small mammals, reptiles and insects will occur in the area.
- The fauna at the site will not be impacted by the proposed mining activity as they will be able to move away or through the site, without being harmed. Workers should be educated and managed to ensure that no fauna at the site is harmed.

VISUAL EXPOSURE:

- The mining area was identified to constitute the lowest possible visual impact on the surrounding environment. The surrounding area has previously been disturbed by mining activities, and this application entails the extension of the existing mining area.
- The site will be visible from the N1.
- The applicant should however ensure that housekeeping is managed to standard, as this will mitigate the visual impacts during the operational phase of the mine.
- Upon closure the site will be rehabilitated and sloped to insure that the visual impact on the aesthetic value of the area is kept to a minimum.
- The site will have a neat appearance and be kept in good condition at all times.

ABLUTION, WASTE WATER & WASTE DISPOSAL:

- Ablution facilities will consist of chemical toilets hired from a contractor and serviced regularly.
- Any effluents containing oil, grease or other industrial substances will be collected in a suitable receptacle and removed from the site, either for resale or for appropriate disposal at a recognised facility.
- Spills would be cleaned up immediately to the satisfaction of the Regional Manager by removing the spillage together with the polluted soil and by disposing of them at a recognised facility.
- No mining waste will be generated. General waste will be disposed at the authorised Parys / Kroonstad / Koppies Disposal facility.

- Non-biodegradable refuse such as glass bottles, plastic bags, metal scrap, etc., will be stored in a container at a collecting point and collected on a regular basis and disposed of at a recognised landfill site.
- Biodegradable refuse generated will be handled as indicated above.
- No waste will be burned or buried on site.

FINAL REHABILITATION:

- Rehabilitation of the surface area shall entail landscaping, levelling, top dressing, land preparation, seeding (if required), and weed / alien clearing.
- All infrastructures, equipment, and other items used during the mining period will be removed from the site (section 44 of the MPRDA).
- Waste material of any description, including receptacles, scrap, rubble and tyres, will be removed entirely from the mining area and disposed of at a recognised landfill facility. It will not be permitted to be buried or burned on the site.
- Weed / Alien clearing will be done in a sporadic manner during the life of the mining activities. Species categorised as weeds according to the National Environmental Management: Biodiversity Act (Act No. 10 of 2004) [NEMBA] Alien and Invasive Species Regulation GNR 598 and 599 of 2014 Species regarded as need to be eradicated from the site on final closure.
- Final rehabilitation shall be completed within a period specified by the Regional Manager.

The applicant will make use of temporary infrastructure during the mining operations. Workers will be transported to and from the site daily.

PUBLIC INVOLVEMENT

This document is to inform you about the proposed activity and to determine whether there are any concerns or objections from Interested and Affected Parties (I&AP's) that need to be considered.

As an Interested and Affected Party you are kindly requested to complete the comments form and give any comment, concern or input with regard to the current land use of the area, the environment as well as socio-economic conditions that you feel might be affected by the proposed activity. When submitting response please provide suggestions to mitigate the anticipated impact of each identified activity.

Please contact Sonette Smit at the contact details as presented in the letterhead or at Sonette.s@greenmined.co.za through any means should you need more information, have concerns or comments that need to be considered or if you want to be registered as an interested and / or affected party and would like to receive a copy of the Draft Basic Assessment Report (DBAR) on or before **13 April 2018.** If we do not receive any comments from you within 30 days of receipt of this notice, it will be accepted that you do not have any objections / comments with regard to the project.

Interested and Affected Parties (I&AP's) are invited to provide written comments. I&AP's must provide their comments with their name and contact details to the environmental consultant indicated below within 30 days from the date of this notice (13th March 2018). Should additional information be required it could be obtained from Greenmined Environmental.

Interested and Affected Parties (I&AP's) are invited to attend the public meeting on 27th of March 2018.

- Location: The remaining extent of the farm Bloemhof 14 (The proposed application area)
- Time: 11:00

A register of interested and affected parties (I&AP's) will be opened and maintained containing the names, contact details and addresses of all persons who have submitted written comments, attended meetings or have in writing requested to be registered and all organs of state which have jurisdiction in respect of the activity. Please note that only registered I&AP's and stakeholders will be entitled to comment on reports and plans to be submitted to the Department provided that the party provides its name, contact details and address and discloses any direct business, financial, personal or other interest which he/she may have in the approval or refusal of the applications.

The Draft Scoping Report (DSR) will be submitted to the Department of Mineral Resources (DMR) – Welkom for review purposes. This report will also be made available to the public for a 30 days' review period. An electronic copy of the report will be published on the Greenmined Environmental website (www.greenmined.com). All registered I&AP's and stakeholders will be notified of the commenting period in advance as above.

The DSR will then be updated to reflect the comments received during the public commenting period. Thereafter, the Final Scoping Report (FSR) will be submitted to the DMR for its consideration as part of the authorization process in terms of the NEMA 2014 regulations (as amended by GNR 326 effective 7 April 2017). A copy of the final report will be made available on the Greenmined Environmental website. Once the Final Scoping Report has been accepted by the DMR, the Draft Environmental Impact Assessment Report (DEIAR) will be prepared and also made available to the public for a 30-day commenting period. An electronic copy of the DEIAR report will also be published on the Greenmined Environmental Website. All registered I&AP's and stakeholders will be notified of the commenting period in advance.

Upon expiry of the commenting period the DEIAR will be updated to reflect the comments received during the public commenting period. Thereafter, the Final EIAR will be submitted to the DMR for its consideration as part of the authorization process in terms of the NEMA 2014 regulations (as amended by GNR 326 effective 7 April 2017). A copy of the final report will be made available on the Greenmined Environmental website. All registered I&AP's and stakeholders will be notified in writing within 14 days of the date of the decision of the outcome of the application, including the reasons for the decision and the right of appeal.

CONTACT DETAILS:

Name/Naam	
Organisation/Instansie	
Interest/Belange	
Postal Address/Pos Adres	
Tel	
Fax/Faks	
E-mail/E-pos	

COMMENTS/ OPMERKINGS:

No Objection:	
Request additi	ional
information:	
Concerns:	

Signature:	

Are there any other organisations or individuals that you feel should be invited to comment? If so, please provide their contact details:

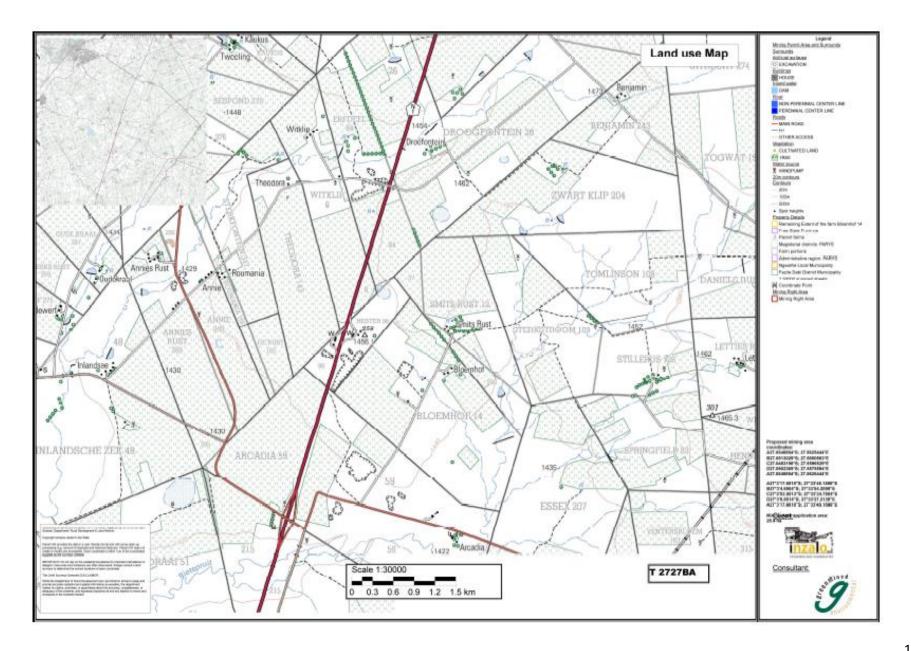
Contact name:		
Organisation (if applicable):		
Address:		
Tel:		
Fax		
E-mail		

Contact name:			
Organisation (if applicable):		 	
Address:			
Tel:			
Fax			
E-mail			

Your feedback is valued and will be addressed appropriately.

Kind Regards

Sonette Smit Greenmined Environmental



PROOF OF LAND CLAIM RECEIVED ON 13TH OCTOBER 2017



OFFICE OF THE REGIONAL LAND CLAIMS COMMISSIONER: FREE STATE Original from Post Bank Building, cm Defecutive and East Burger Breet, Biosenhauser, UCO Tail: (0E1) 430 (2002)2529

Enquiries: Vuyane Tshawane

Marlene Lingenfelder Greenmined Environmental Postnet Suite 62 Private Bag X15 Somerset West 7129

Dear Mr/Ms Lingenfelder

LAND CLAIMS ENQUIRY:

- 1. THE REMAINING EXTENT BLOEMHOF 14, PARYS DISTRICT, FREE STATE PROVINCE IN EXTENT: 4.9 HECTARES
- 2. THE REMAINING EXTENT OF THE FARM BLOEMHOF 14, KROONSTAD DISTRICT, FREE STATE PROVINCE

We refer to your letter sent to our office on the 05 October 2017.

We confirm that as at the date of this letter no land claims appear on our database in respect of the Property. This includes the database for claims lodged by 31 December 1998; and those lodged between 1 July 2014 and 27 July 2016 in terms of the Restitution of Land Rights Amendment Act, 2014. Whilst the Commission takes reasonable care to ensure the accuracy of the information it provides, there are various factors that are beyond the Commission's control, particularly relating to claims that have been lodged but not yet been gazetted such as:

- Some Claimants referred to properties they claim dispossession of rights in land against using historical property descriptions which may not match the current property description; and
- Some Claimants provided the geographic descriptions of the land they claim without mentioning the particular actual property description they claim dispossession of rights in land against.

The Commission therefore does not accept any liability whatsoever if through the process of further investigation of claims it is found that there is in fact a land claim in respect of the above property.

If you are aware of any change in the description of the above property after 19 June 1913 kindly supply us with such description so as to enable us to do a further search.

Yours faithfully

THE REAL PROPERTY AND INCOME. and the contract of

MR KB MAHLATJI DEPUTY DIRECTOR: INFORMATION MANAGEMENT UNIT LAND RESTITUTION SUPPORT: FS DATE: XS 1291.201.

PROOF OF LAND OWNER CONSENT

HEADS OF AGREEMENT, BETWEEN

Inzalo Crushing and Aggregates (Pty) Ltd REG.. NO. 2008/008952/07 Herein represented by

SANDILE MAZIBUKO

(Director Operations)

He being duly authorized thereto by resolution Of 93 Maple Street, Pomona P 0 Box 26730, East Rand 1462 Fax no (011) 979 1125

AND

JACOB PETRUS COETZEE ID NO. 551102 5033 086 Of 25 Rulten Street P 0 Box 5 Parys 9585 Fax no (056) 8112239

For the re-establishment of a quarry on the farm Bloemhof no. 14 situated in the Parys Magisterial District.

Mr. Jacob Petrus Coetzee (*Owner*) hereby give permission to Inzalo Crushing and Aggregates (Pty) Ltd. (*Contractor*) to extend the existing quarry on his farm for the purposes of constructing, tar roads in the Parys and Koppies region under the following conditions:

1 Dobb

- 1. The quarry will be extended on the southern side towards the N1 National Road.
- 2. The area used during the construction period will be completely fenced off with a suitable stock proof fence. On completion of operations the quarry (the existing quarry as well as new additions thereto) will again be fenced off in a similar manner as present. The temporary stock proof fence will then be removed. An access gate for the Owner, similar to the existing gate, will again be placed in the fence and the Contractor will see that the Owner has access to the water level by vehicle as discussed.

In addition:

The Contractor will see that there is no trespassing by his employees onto the property of the Owner. Such employees will also not be entitled to utilize any amenities of the Owner. The Contractor indemnifies the Owner for any damages in this regard.

The Contractor shall undertake all the activities referred to in this agreement and all costs in this regard shall be borne and paid by the Contractor.

3. The area will only be used for the purposes of crushing and stockpilling of aggregates. The asphalt plant will not be erected on the property.

Access to the quarry will only be through the existing access to the existing quarry.

- 4. In addition to its other responsibilities/duties as herein set out and as laid down by law, the Contractor shall at all times:
 - 4.1 be cognizant of the fact that the property is used by the Owner for purposes of farming and bass fishing;
- 4.2 exercise its rights expeditiously and in such manner as to cause the minimum disturbance to the activities of the Owner;
 - 4.3 as far as possible comply with nature conservation principles;
- 4.4 be responsible for the conduct of its representatives, employees or invitees, and indemnifies the owner in respect of any damages arising from the conduct of any such representatives, employees or invitees;
 - 4.5 take whatever reasonable steps as may be necessary to secure the safety and well-being of the animals and people on the property. All costs incurred in this connection shall be borne and paid by the Contractor;
 - 4.6 ensure that the Property is restored to a condition which is, according to the EMP, conducive to the safety and well-being f the animals and people on the properly;
 - 4.7 clean up all areas attended an and remove all waste matter including wiring and rubble after completion of the agreement, should their operations cause stones/rocks to fall outside the quarry area, such stones/rocks shall also be removed by the Contractor at his costs after completion of the contract.

1 Am

- 5. A royalty of R5.00 (Five Rand) exclusive of VAT, for each ton sold by the Contractor will be paid to the Owner for the rights to the land and tone. All amounts will exclude VAT. The actual quantity of material sold will be weighed over a weighbridge and the totals given to the Owner monthly in arrears. The Owner will then submit a Tax Invoice from a registered VAT vendor for payment within 7 (Seven) days.
- 6. The Contractor will pay compensation to the Owner in the amount of R70 000,00 (Seventy Thousand Rand) plus VAT to restock the quarry with fish at the end of the contract period. Payment of this amount shall be effected within 7 days after the Contractor having completed his crushing operations.

Upon payment of the amount set out herein, the Contractor will be exonerated of all liability regarding the handling and replacement of any fish that may reside in the water of the quarry.

7. This agreement will run concurrent with the Mining Licence/Mining Right. Once our project has been secured, a program may be agreed. The intent is to target projects in the area as they become available.

8. The access road from Parys Greenlands (R723) turn-off to the quarry must be maintained during the whole operation of the quarry as well as during the period when material is being drawn from it. The access road shall be maintained and eventually returned to at least the same standard as it was found in on date of signing of this Agreement. All costs will be for the Contractor.

All period of time to be calculated as from date of notice shall be calculated as from the date of porting of such notice or the handing over thereof in terms of this subparagraph.

This agreement is signed by the Owner at Parys on

This agreement is signed by the Contractor at Pomona on HAPALL 2018

ZEE

INŹALO CRUSHING AND AGGREGATES (PTY) LTD.

WITNESS

WITNESS

20

RESOLUTION

Resolution passed at a meeting of the Board of Directors of

INZALO CRUSHING AND AGGREGATES (PTY) LTD

REGISTRATION NUMBER 2008/008952/07

.

held at Pomona on the 4th April 2018.

RESOLVED:

THAT the Company hereby authorized Wellington Sandile Mazibuko (ID No. 760715 5326 08 8) to sign the Head of Agreement between Inzalo Crushing and Aggregates (Pty) Ltd. and Jacob Petrus Coetzee (Owner) on behalf of Inzalo Crushing and Aggregates (Pty) Ltd.

Signed by the majority of the Board of Directors.

Albeetleck

DIRECTOR

NOTIFICATION OF LANDOWNER, NEIGHBOURS AND OTHER I&AP'S

Name	Organisation
Mr. JP Coetzee	Land Owner
Mrs Martie Boden	Boden Family Trust
Mr Johannes Jurie Human	MinMet Group

CORRESPONDENCE WITH MNR. JP COETZEE ON THE 2ND OF MARCH 2018



DMR Reference Number: FS 30/5/1/3/2/ MR

BACKGROUND INFORMATION DOCUMENT

Applicant: Inzalo Crushing and Aggregates (Pty) Ltd PO Box 26730 East Rand Kempton Park 1462 Tel: 011 966 4300

Tel: 056 811 2136

2 March 2018

Attention: Mnr. JP Coetzee

Dear Sir

Parys 9585

RE: NOTICE OF APPLICATIONS IN TERMS OF SECTION 22 OF THE MINERALS AND PETROLEUM RESOURCES DEVELOPMENT ACT, 2002 (ACT NO 28 OF 2002) AND THE NATIONAL ENVIRONMENTAL MANAGEMENT ACT, 1998 (ACT NO 107 OF 1998 NEMA) AS WELL AS THE ENVIRONMENTAL IMPACT ASSESSMENT REGULATIONS OF 2014 (AS AMENDED BY GNR 326 EFFECTIVE 7 APRIL 2017)

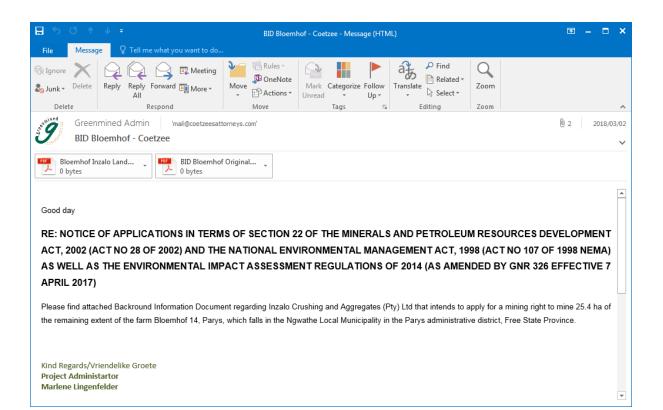
Inzalo Crushing and Aggregates (Pty) Ltd intends to apply for a mining right to mine 25.4 ha of the remaining extent of the farm Bloemhof 14, Parys, which falls in the Ngwathe Local Municipality in the Parys administrative district, Free State Province.

SITE DESCRIPTION

The remaining extent of the farm Bloemhof 14 is situated approximately 75 km North of Kroonstad, Free State Province. The site is located of the N1 at the R723 Heilbron / Vredefort off ramp. Turn right on the R723 and left in the direction of Heilbron. Continue approximately 1.2 km and turn left at the road towards the Bloemhof Farm continue 1.7km to the farm gates. The area earmarked for the proposed mining falls on a section of the farm that was previously used as an existing quarry and the intention of this application is to increase the existing quarry. The GPS coordinates of the proposed mining area are as follow:

the goal isn't to live forever, it is to protect a planet that will

Greenmined Environmental (Pty) Ltd |Tel: 021 851 2673 | Fax: 086 546 0579 Office No 36, Baker Square Block 1, De Beers Avenue, Paardevlei, Somerset West, 7130 Postnet Suite 62, Private Bag X15, Somerset West, 7129 Directors: S Smit, R L Shedlock; C Weideman | Reg No: 2012/055565/07 | VAT No. 4040263032



E 5) (5 ↑ ↓ Report	Ŧ		Delivered: BID E	Bloemhof	- Coetzee - Report	?	F –		×
Delete	Forward More Respond	Move * Rules *	Mark Categorize Follow Unread • Up •	✓ Find Related ▼ Select ▼ Find	Q Zoom Zoom					^
From To Subject	Mail Delivery Syste Greenmined Admin Delivered: BID Blo		n@mail1.exim.smtpcorp.com>				Sent Fr	2018/03/0	2 03:5	51 PM
mail@	r message ha	<u>ys.com</u>	ivered to the followin	g recipients	FI.					

CORRESPONDENCE WITH BODEN FAMILY TRUST (MRS MARTIE BODEN) ON THE 2ND OF MARCH 2018



DMR Reference Number: FS 30/5/1/3/2/ MR

BACKGROUND INFORMATION DOCUMENT

Applicant: Inzalo Crushing and Aggregates (Pty) Ltd PO Box 26730 East Rand Kempton Park 1462 Tel: 011 966 4300

Boden Family Trust
Posbus 201
Parys
9585

Tel: 082 940 3587

2 March 2018

Attention: Mrs Martie Boden

Dear Madam

RE: NOTICE OF APPLICATIONS IN TERMS OF SECTION 22 OF THE MINERALS AND PETROLEUM RESOURCES DEVELOPMENT ACT, 2002 (ACT NO 28 OF 2002) AND THE NATIONAL ENVIRONMENTAL MANAGEMENT ACT, 1998 (ACT NO 107 OF 1998 NEMA) AS WELL AS THE ENVIRONMENTAL IMPACT ASSESSMENT REGULATIONS OF 2014 (AS AMENDED BY GNR 326 EFFECTIVE 7 APRIL 2017)

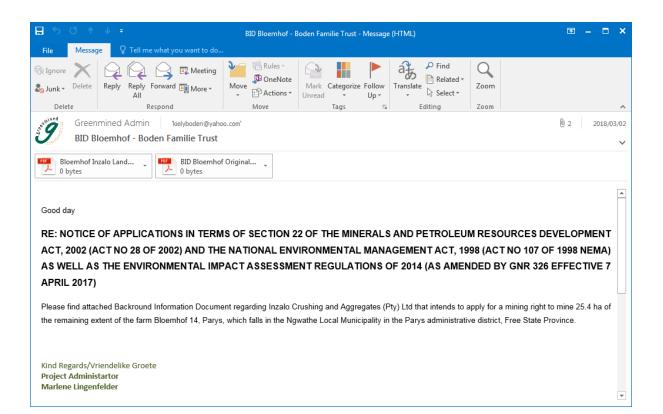
Inzalo Crushing and Aggregates (Pty) Ltd intends to apply for a mining right to mine 25.4 ha of the remaining extent of the farm Bloemhof 14, Parys, which falls in the Ngwathe Local Municipality in the Parys administrative district, Free State Province.

SITE DESCRIPTION

The remaining extent of the farm Bloemhof 14 is situated approximately 75 km North of Kroonstad, Free State Province. The site is located of the N1 at the R723 Heilbron / Vredefort off ramp. Turn right on the R723 and left in the direction of Heilbron. Continue approximately 1.2 km and turn left at the road towards the Bloemhof Farm continue 1.7km to the farm gates. The area earmarked for the proposed mining falls on a section of the farm that was previously used as an existing quarry and the intention of this application is to increase the existing quarry.

the goal isn't to live forever, it is to protect a planet that will

Greenmined Environmental (Pty) Ltd [Tel: 021 851 2673 | Fax: 086 546 0579 Office No 36, Baker Square Block 1, De Beers Avenue, Paardevlei, Somerset West, 7130 Postnet Suite 62, Private Bag X15, Somerset West, 7129 Directors: S Smit; R L Shedlock; C Weideman | Reg No: 2012/055565/07 | VAT No. 4040263032



E 5	日 う び ↑ ↓ 〒 Delivered: BID Bloemhof - Boden Familie Trust - Report File <mark>Report</mark>								1	? [3 –			×			
Delete	Forward Respo	More	Move • Rules • OneNote Move	Mark Ca Unread	ategorize Follow Up + Tags	✓ Find Related ▼ Select ▼ Find	Q Zoom Zoom										^
From To	Mail Delive Greenmine	ry Syste d Admin	m <mailer-daemo< td=""><td></td><td>ocorp.com></td><td>Ting</td><td>20011</td><td></td><th></th><th></th><th></th><th>Sent</th><th>Fri 20</th><th>18/03/</th><th>02 03</th><td>3:48</td><td></td></mailer-daemo<>		ocorp.com>	Ting	20011					Sent	Fri 20	18/03/	02 03	3:48	
kielyt	oden@ya	hoo.co			the followin	g recipient	5:										

CORRESPONDENCE WITH MINMET GROUP (MR JOHANNES JURIE HUMAN) ON THE 2ND OF MARCH 2018



DMR Reference Number: FS 30/5/1/3/2/ MR

BACKGROUND INFORMATION DOCUMENT

Applicant: Inzalo Crushing and Aggregates (Pty) Ltd PO Box 26730 East Rand Kempton Park 1462 Tel: 011 966 4300

> Tel: 056 811 2136 2 March 2018

Attention: Mnr. JP Coetzee

Dear Sir

9585

RE: NOTICE OF APPLICATIONS IN TERMS OF SECTION 22 OF THE MINERALS AND PETROLEUM RESOURCES DEVELOPMENT ACT, 2002 (ACT NO 28 OF 2002) AND THE NATIONAL ENVIRONMENTAL MANAGEMENT ACT, 1998 (ACT NO 107 OF 1998 NEMA) AS WELL AS THE ENVIRONMENTAL IMPACT ASSESSMENT REGULATIONS OF 2014 (AS AMENDED BY GNR 326 EFFECTIVE 7 APRIL 2017)

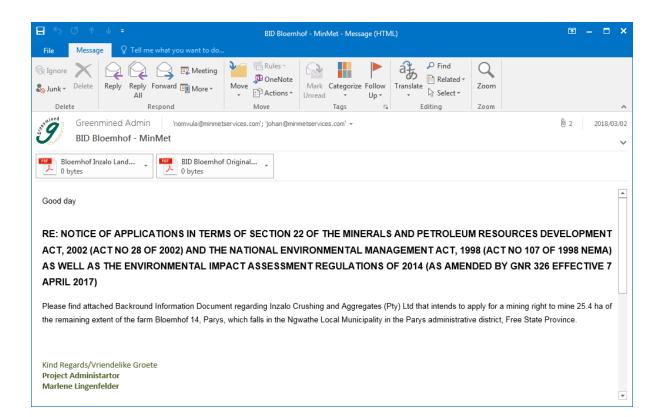
Inzalo Crushing and Aggregates (Pty) Ltd intends to apply for a mining right to mine 25.4 ha of the remaining extent of the farm Bloemhof 14, Parys, which falls in the Ngwathe Local Municipality in the Parys administrative district, Free State Province.

SITE DESCRIPTION

The remaining extent of the farm Bloemhof 14 is situated approximately 75 km North of Kroonstad, Free State Province. The site is located of the N1 at the R723 Heilbron / Vredefort off ramp. Turn right on the R723 and left in the direction of Heilbron. Continue approximately 1.2 km and turn left at the road towards the Bloemhof Farm continue 1.7km to the farm gates. The area earmarked for the proposed mining falls on a section of the farm that was previously used as an existing quarry and the intention of this application is to increase the existing quarry. The GPS coordinates of the proposed mining area are as follow:

the goal isn't to live forever, it is to protect a planet that will

Greenmined Environmental (Pty) Ltd [Tel: 021 851 2673 | Fax: 086 546 0579 Office No 36, Baker Square Block 1, De Beers Avenue, Paardevlei, Somerset West, 7130 Postnet Suite 62, Private Bag X15, Somerset West, 7129 Directors: S Smit, R L Shedlock; C Weideman | Reg No: 2012/055565/07 | VAT No. 4040263032



E 5	ර ↑ ↓ Report	↓ = Read: BID Bloemhof - MinMet - Report								×
X Delete	Forward More	Move • E Rules •	Mark Categorize Follow Unread • Up •	✓ Find Related ▼ Select ▼	Q Zoom					
Delete From To Subject	Respond Johan Human <jo Greenmined Admir Read: BID Bloem</jo 			Find	Zoom	Se	nt Fri 20	18/03/02	2 04:0	• 9 PM
To: Sul Sei	oject: Read: BID nt: 02 March 201	8 04:11:50 PM	nMet I (UTC+02:00) Harare, Pret 15 PM (UTC+02:00) Harare							

NOTIFICATION OF STAKEHOLDERS

Organisation	Name
Department of Economic Small Business Development, Tourism and Environmental Affairs (DETEA)	Ms Gasela P/A Mr Thamela
Department of Public Works and Infrastructure	Mr Mwseoke P/A Ms Kekeletso
Department of Agriculture and Rural Development	Mr Mbana Peter Thabethe P/A Ms Mamphona
Department of Labour	Mr Nomfundo Douwjack P/A Janine Janse v Rensburg
Department of Police, Roads and Transport	Mr SS Mtakati P/A Timbe
Department of Water & Sanitation	Mr TP Ntili
Ngwathe Local Municipality	Mr Pule Tshekedi (Acting)
Ngwathe Local Municipality Ward 8	Councillor SM Gobidolo.
Fezile Dabi District Municipality	MS LM Molibeli
Eskom	Officer Environmental Management Mr Earl Craig Daniels MeRene du Bruin
Sanral	Me Judy Marx
South African Heritage Resource Agency	Heritage Officer

CORRESPONDENCE WITH THE DEPARTMENT OF ECONOMIC SMALL BUSINESS DEVELOPMENT, TOURISM AND ENVIRONMENTAL AFFAIRS (DETEA) ON THE 2ND OF MARCH 2018

DMR Reference Number: FS 30/5/1/3/2/ MR

BACKGROUND INFORMATION DOCUMENT

Applicant: Inzalo Crushing and Aggregates (Pty) Ltd PO Box 26730 East Rand Kempton Park 1462 Tel: 011 966 4300

Department of Economic Small Business Development, Tourism and Environmental Affairs

113 St Andrews Sentrum St Andrews Street:3rd Floor Bloemfontein 9301

enmineo

Tel 086 110 2185 2 March 2018

Good day

Attention Ms Gasela

Dear Madam

RE: NOTICE OF APPLICATIONS IN TERMS OF SECTION 22 OF THE MINERALS AND PETROLEUM RESOURCES DEVELOPMENT ACT, 2002 (ACT NO 28 OF 2002) AND THE NATIONAL ENVIRONMENTAL MANAGEMENT ACT, 1998 (ACT NO 107 OF 1998 NEMA) AS WELL AS THE ENVIRONMENTAL IMPACT ASSESSMENT REGULATIONS OF 2014 (AS AMENDED BY GNR 326 EFFECTIVE 7 APRIL 2017)

Inzalo Crushing and Aggregates (Pty) Ltd intends to apply for a mining right to mine 25.4 ha of the remaining extent of the farm Bloemhof 14, Parys, which falls in the Ngwathe Local Municipality in the Parys administrative district, Free State Province.

SITE DESCRIPTION

The remaining extent of the farm Bloemhof 14 is situated approximately 75 km North of Kroonstad, Free State Province. The site is located of the N1 at the R723 Heilbron / Vredefort off ramp. Turn right on the R723 and left in the direction of Heilbron. Continue approximately 1.2 km and turn left at the road towards the Bloemhof Farm continue 1.7km to the farm gates. The area earmarked for the proposed mining falls on a section of the farm that was previously used as an existing quarry and the intention of this application is to increase the existing quarry.

the goal isn't to live forever, it is to protect a planet that will

Greenmined Environmental (Pty) Ltd [Tel: 021 851 2673 | Fax: 086 546 0579 Office No 36, Baker Square Block 1, De Beers Avenue, Paardevlei, Somerset West, 7130 Postnet Suite 62, Private Bag X15, Somerset West, 7129 Directors: S Smit, R L Shedlock; C Weideman | Reg No: 2012/055565/07 | VAT No. 4040263032

⊟ਿਓਿ∱↓∓	BID Bloemhof - Message (HTML)	困 – ■ ×									
File Message 💱 Tell me what you want to do											
Reply Reply Forward I More ▼	Move → Actions → Actions	loom									
Delete Respond	Move Tags 🕞 Editing Z	coom 🔺									
BID Bloemhof											
You forwarded this message on 2018/03/02 03:36 PM.		~									
Bloemhof Inzalo Land BID Bloemho	f Original										
		A									
Good day											
RE: NOTICE OF APPLICATIONS IN TERM	IS OF SECTION 22 OF THE MINERALS AND PETROLEUM F	RESOURCES DEVELOPMENT									
ACT, 2002 (ACT NO 28 OF 2002) AND TH	E NATIONAL ENVIRONMENTAL MANAGEMENT ACT, 1998	(ACT NO 107 OF 1998 NEMA)									
AS WELL AS THE ENVIRONMENTAL IM	PACT ASSESSMENT REGULATIONS OF 2014 (AS AMENDE	ED BY GNR 326 EFFECTIVE 7									
APRIL 2017)											
Please find attached Backround Information Document regarding Inzalo Crushing and Aggregates (Pty) Ltd that intends to apply for a mining right to mine 25.4 ha of the remaining extent of the farm Bloemhof 14, Parys, which falls in the Ngwathe Local Municipality in the Parys administrative district, Free State Province.											
Kind Regards/Vriendelike Groete Project Administartor											

E 5	ර් ↑ ↓ Report	↓ = Delivered: BID Bloemhof - Report			? 🖪 –	□ ×		
X Delete	Forward More	ConeNote	Mark Categorize Follow Unread • Up •	P Find ■ Related ▼ B Select ▼	Zoom			
Delete From To Subject	Respond Mail Delivery Sys Greenmined Adn Delivered: BID I	iin	Tags	Find	Zoom	Sent	Fri 2018/03/0	A 12 03:09 PM
hod o	r message office@detea.fs ct: BID Bloeml	s.gov.za	ivered to the followin	g recipient	s:			

CORRESPONDENCE WITH THE DEPARTMENT OF PUBLIC WORKS AND INFRASTRUCTURE ON THE 2ND OF MARCH 2018



DMR Reference Number: FS 30/5/1/3/2/ MR

BACKGROUND INFORMATION DOCUMENT

Applicant: Inzalo Crushing and Aggregates (Pty) Ltd PO Box 26730 East Rand Kempton Park 1462 Tel: 011 966 4300

Department of Public Works and Infrastructure Cnr Markgraaf & St Andrew's Streets Bloemfontein 9301

Tel: 051 405 4692 2 March 2018

Attention: Mr Mwseoke Dear Sir

RE: NOTICE OF APPLICATIONS IN TERMS OF SECTION 22 OF THE MINERALS AND PETROLEUM RESOURCES DEVELOPMENT ACT, 2002 (ACT NO 28 OF 2002) AND THE NATIONAL ENVIRONMENTAL MANAGEMENT ACT, 1998 (ACT NO 107 OF 1998 NEMA) AS WELL AS THE ENVIRONMENTAL IMPACT ASSESSMENT REGULATIONS OF 2014 (AS AMENDED BY GNR 326 EFFECTIVE 7 APRIL 2017)

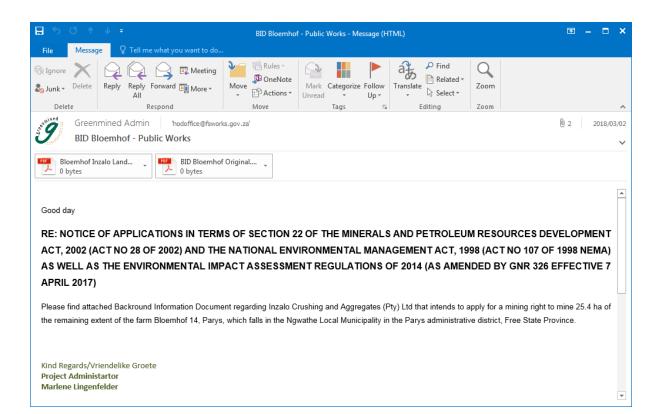
Inzalo Crushing and Aggregates (Pty) Ltd intends to apply for a mining right to mine 25.4 ha of the remaining extent of the farm Bloemhof 14, Parys, which falls in the Ngwathe Local Municipality in the Parys administrative district, Free State Province.

SITE DESCRIPTION

The remaining extent of the farm Bloemhof 14 is situated approximately 75 km North of Kroonstad, Free State Province. The site is located of the N1 at the R723 Heilbron / Vredefort off ramp. Turn right on the R723 and left in the direction of Heilbron. Continue approximately 1.2 km and turn left at the road towards the Bloemhof Farm continue 1.7km to the farm gates. The area earmarked for the proposed mining falls on a section of the farm that was previously used as an existing quarry and the intention of this application is to increase the existing quarry.

the goal isn't to live forever, it is to protect a planet that will

Greenmined Environmental (Pty) Ltd [Tel: 021 851 2673 | Fax: 086 546 0579 Office No 36, Baker Square Block 1, De Beers Avenue, Paardevlei, Somerset West, 7130 Postnet Suite 62, Private Bag X15, Somerset West, 7129 Directors: S Smit; R L Shedlock; C Weideman | Reg No: 2012/055565/07 | VAT No. 4040263032



日うびかり File Report	らび か し テ Delivered: BID Bloemhof - Public Works - Report			? 🖬 – 🗖 🗙	
Delete Forward Mor		Mark Categorize Follow	✓ Find Related ▼ Select ▼	Zoom	
Delete Respond	Move	Tags	Find	Zoom	~
From Mail Delivery Sy To Greenmined Adr Subject Delivered: BID					Sent Fri 2018/03/02 03:26 PM
hodoffice@fsworks. Subject: BID Bloem	-				

CORRESPONDENCE WITH THE DEPARTMENT OF AGRICULTURE AND RURAL DEVELOPMENT ON THE 2ND OF MARCH 2018



DMR Reference Number: FS 30/5/1/3/2/ MR

BACKGROUND INFORMATION DOCUMENT

Applicant: Inzalo Crushing and Aggregates (Pty) Ltd PO Box 26730 East Rand Kempton Park 1462 Tel: 011 966 4300

Department of Agriculture and Rural Development

Gielie Joubert street Glen 9360

Tel 051 861 8509

2 March 2018

Attention Mr Mbana Peter Thabethe

Dear Sir

RE: NOTICE OF APPLICATIONS IN TERMS OF SECTION 22 OF THE MINERALS AND PETROLEUM RESOURCES DEVELOPMENT ACT, 2002 (ACT NO 28 OF 2002) AND THE NATIONAL ENVIRONMENTAL MANAGEMENT ACT, 1998 (ACT NO 107 OF 1998 NEMA) AS WELL AS THE ENVIRONMENTAL IMPACT ASSESSMENT REGULATIONS OF 2014 (AS AMENDED BY GNR 326 EFFECTIVE 7 APRIL 2017)

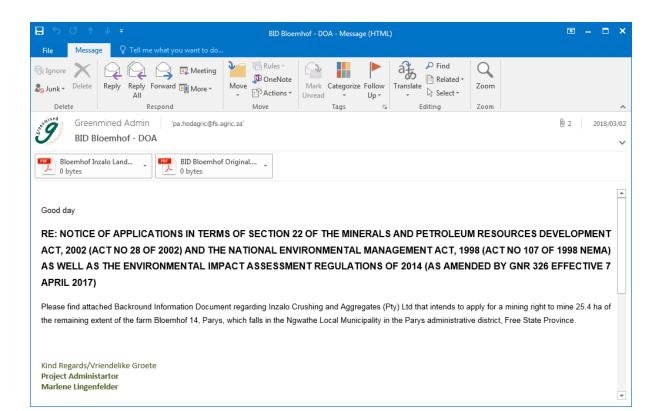
Inzalo Crushing and Aggregates (Pty) Ltd intends to apply for a mining right to mine 25.4 ha of the remaining extent of the farm Bloemhof 14, Parys, which falls in the Ngwathe Local Municipality in the Parys administrative district, Free State Province.

SITE DESCRIPTION

The remaining extent of the farm Bloemhof 14 is situated approximately 75 km North of Kroonstad, Free State Province. The site is located of the N1 at the R723 Heilbron / Vredefort off ramp. Turn right on the R723 and left in the direction of Heilbron. Continue approximately 1.2 km and turn left at the road towards the Bloemhof Farm continue 1.7km to the farm gates. The area earmarked for the proposed mining falls on a section of the farm that was previously used as an existing quarry and the intention of this application is to increase the existing quarry.

the goal isn't to live forever, it is to protect a planet that will

Greenmined Environmental (Pty) Ltd [Tel: 021 851 2673 | Fax: 086 546 0579 Office No 36, Baker Square Block 1, De Beers Avenue, Paardevlei, Somerset West, 7130 Postnet Suite 62, Private Bag X15, Somerset West, 7129 Directors: S Smit; R L Shedlock; C Weideman | Reg No: 2012/055565/07 | VAT No. 4040263032



E 4	C ↑ ↓ Report	₹ Read: BID Bloemhof - DOA - Report					?	A –	□ ×	Ċ	
Delete	Forward More Respond	Move - Rules - OneNote Move	Mark Categorize Follow Unread • Up •	✓ Find Related ▼ Select ▼ Find	Zoom Zoom						
From To	pa.hodagric <pa.h Greenmined Admir Read: BID Bloemi</pa.h 	nodagric@fs.agric.					:	Sent Mon	2018/03/0		
To Su Se	bject: Read: BID nt: 05 March 201	8 10:24:31 AM	DA 1 (UTC+02:00) Harare, Pret 58 AM (UTC+02:00) Harare								

CORRESPONDENCE WITH THE DEPARTMENT OF LABOUR ON THE 2ND OF MARCH 2018

environe

DMR Reference Number: FS 30/5/1/3/2/ MR

BACKGROUND INFORMATION DOCUMENT

Applicant: Inzalo Crushing and Aggregates (Pty) Ltd PO Box 26730 East Rand Kempton Park 1462 Tel: 011 966 4300

2 March 2018

Tel: 051 534 3789

Attention Mr Nomfundo Douwjack

Dear Sir

9301

Laboria House 43 Maitland Street Bloemfontein

RE: NOTICE OF APPLICATIONS IN TERMS OF SECTION 22 OF THE MINERALS AND PETROLEUM RESOURCES DEVELOPMENT ACT, 2002 (ACT NO 28 OF 2002) AND THE NATIONAL ENVIRONMENTAL MANAGEMENT ACT, 1998 (ACT NO 107 OF 1998 NEMA) AS WELL AS THE ENVIRONMENTAL IMPACT ASSESSMENT REGULATIONS OF 2014 (AS AMENDED BY GNR 326 EFFECTIVE 7 APRIL 2017)

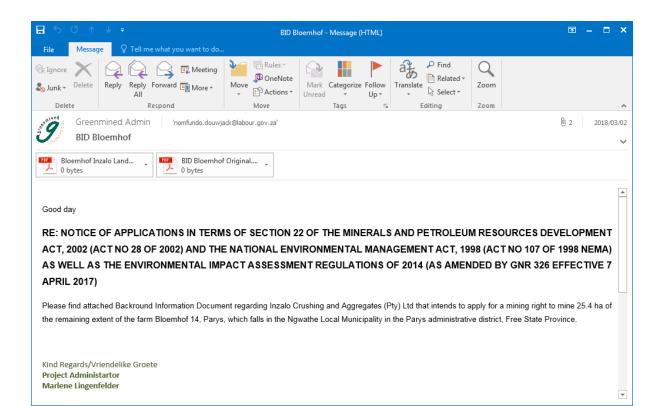
Inzalo Crushing and Aggregates (Pty) Ltd intends to apply for a mining right to mine 25.4 ha of the remaining extent of the farm Bloemhof 14, Parys, which falls in the Ngwathe Local Municipality in the Parys administrative district, Free State Province.

SITE DESCRIPTION

The remaining extent of the farm Bloemhof 14 is situated approximately 75 km North of Kroonstad, Free State Province. The site is located of the N1 at the R723 Heilbron / Vredefort off ramp. Turn right on the R723 and left in the direction of Heilbron. Continue approximately 1.2 km and turn left at the road towards the Bloemhof Farm continue 1.7km to the farm gates. The area earmarked for the proposed mining falls on a section of the farm that was previously used as an existing quarry and the intention of this application is to increase the existing quarry.

the goal isn't to live forever, it is to protect a planet that will

Greenmined Environmental (Pty) Ltd |Tel: 021 851 2673 | Fax: 086 546 0579 Office No 36, Baker Square Block 1, De Beers Avenue, Paardevlei, Somerset West, 7130 Postnet Suite 62, Private Bag X15, Somerset West, 7129 Directors: S Smit; R L Shedlock; C Weideman | Reg No: 2012/055565/07 | VAT No. 4040263032



File	C5 ↑ Report	↓ =		Delivered	: BID Bloemhof - Report	?	—		×
X Delete	Forward Mo	. In OneNote		✔ Find Related ▼ ♦ Select ▼	Zoom				
Delete From To Subject	Respond Mail Delivery S Greenmined A Delivered: BII	iystem <mailer-daemo dmin</mailer-daemo 	Tags	Find	Zoom	Sent Fri	2018/03/0	2 03:1	5 PM
nom		ck@labour.gov.za	livered to the followin	g recipient	S:				

CORRESPONDENCE WITH THE DEPARTMENT OF POLICE, ROADS AND TRANSPORT ON THE 2ND OF MARCH 2018



DMR Reference Number: FS 30/5/1/3/2/ MR

BACKGROUND INFORMATION DOCUMENT

Applicant: Inzalo Crushing and Aggregates (Pty) Ltd PO Box 26730 East Rand Kempton Park 1462 Tel: 011 966 4300

Department of Police, Roads and Transport P O Box 119 Bloemfontein

9300

Tel: 051 409 8737

2 March 2018

Attention: Mr S Msibi

Dear Sir

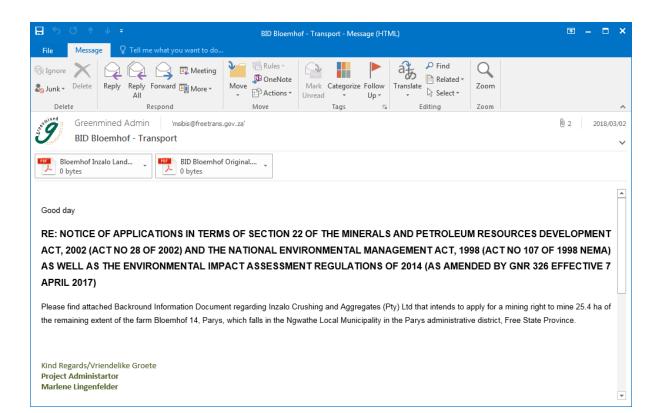
RE: NOTICE OF APPLICATIONS IN TERMS OF SECTION 22 OF THE MINERALS AND PETROLEUM RESOURCES DEVELOPMENT ACT, 2002 (ACT NO 28 OF 2002) AND THE NATIONAL ENVIRONMENTAL MANAGEMENT ACT, 1998 (ACT NO 107 OF 1998 NEMA) AS WELL AS THE ENVIRONMENTAL IMPACT ASSESSMENT REGULATIONS OF 2014 (AS AMENDED BY GNR 326 EFFECTIVE 7 APRIL 2017)

Inzalo Crushing and Aggregates (Pty) Ltd intends to apply for a mining right to mine 25.4 ha of the remaining extent of the farm Bloemhof 14, Parys, which falls in the Ngwathe Local Municipality in the Parys administrative district, Free State Province.

SITE DESCRIPTION

The remaining extent of the farm Bloemhof 14 is situated approximately 75 km North of Kroonstad, Free State Province. The site is located of the N1 at the R723 Heilbron / Vredefort off ramp. Turn right on the R723 and left in the direction of Heilbron. Continue approximately 1.2 km and turn left at the road towards the Bloemhof Farm continue 1.7km to the farm gates. The area earmarked for the proposed mining falls on a section of the farm that was previously used as an existing quarry and the intention of this application is to increase the existing quarry.

the goal isn't to live forever, it is to protect a planet that will



⊟ ਿ5 0 ↑ ↓ ≑ File Report	Delivered: BID Bloemhof - Transport - Report	? 🗷 – 🗖 🗙
Delete Forward More Construction of the second sec	Ze Follow Up → Find Up → Find Related → L3 Select → Zoom	
Delete Respond Move Tags	Find Zoom	^
From Mail Delivery System <mailer-daemon@mail2.exim.smtpc To Greenmined Admin Subject Delivered: BID Bloemhof - Transport</mailer-daemon@mail2.exim.smtpc 	orp.com>	Sent Fri 2018/03/02 03:31 PM
Your message has been delivered to the msibis@freetrans.gov.za Subject: BID Bloemhof - Transport	ionowing recipients.	

CORRESPONDENCE WITH THE DEPARTMENT OF WATER & SANITATION ON THE 2ND OF MARCH 2018

DMR Reference Number: FS 30/5/1/3/2/ MR



BACKGROUND INFORMATION DOCUMENT

Applicant: Inzalo Crushing and Aggregates (Pty) Ltd PO Box 26730 East Rand Kempton Park 1462 Tel: 011 966 4300

Department of Water Affairs & Sanitation C/O East Burger & Charlotte Maxeke Street Bioemplaza 2nd Floor 9300

Tel: 051 405 9000

Attention: Mr TP Ntili

Dear Sir

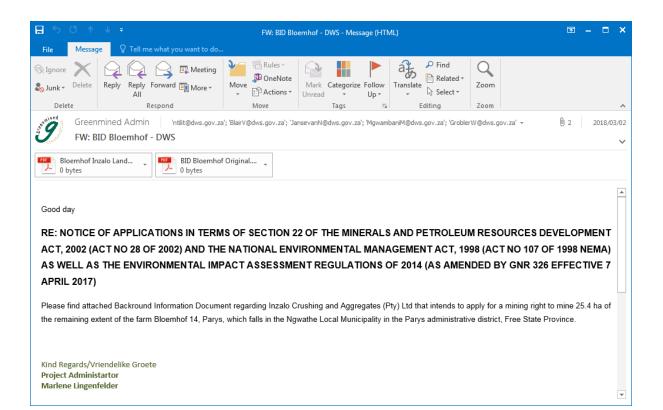
RE: NOTICE OF APPLICATIONS IN TERMS OF SECTION 22 OF THE MINERALS AND PETROLEUM RESOURCES DEVELOPMENT ACT, 2002 (ACT NO 28 OF 2002) AND THE NATIONAL ENVIRONMENTAL MANAGEMENT ACT, 1998 (ACT NO 107 OF 1998 NEMA) AS WELL AS THE ENVIRONMENTAL IMPACT ASSESSMENT REGULATIONS OF 2014 (AS AMENDED BY GNR 326 EFFECTIVE 7 APRIL 2017)

Inzalo Crushing and Aggregates (Pty) Ltd intends to apply for a mining right to mine 25.4 ha of the remaining extent of the farm Bloemhof 14, Parys, which falls in the Ngwathe Local Municipality in the Parys administrative district, Free State Province.

SITE DESCRIPTION

The remaining extent of the farm Bloemhof 14 is situated approximately 75 km North of Kroonstad, Free State Province. The site is located of the N1 at the R723 Heilbron / Vredefort off ramp. Turn right on the R723 and left in the direction of Heilbron. Continue approximately 1.2 km and turn left at the road towards the Bloemhof Farm continue 1.7km to the farm gates. The area earmarked for the proposed mining falls on a section of the farm that was previously used as an existing quarry and the intention of this application is to increase the existing quarry.

the goal isn't to live forever, it is to protect a planet that will



⊟ 5	ଏ ↑ ଏ	÷		Delivered: BI	D Bloemhof - DWS - Report	? 📧	- (×
File	Report							
X Delete	Forward Mor	Move *	Mark Categorize Follow Unread • Up •	P Find ■ Related ▼ B Select ▼	Zoom			
Delete	Respond	Move	Tags	Find	Zoom			~
То	Greenmined Adr		on@www.smtpcorp.com>			ient Fri 2018/	03/02 03	3:21 PM
Your	message	has been del	ivered to the followin	g recipient	s:			
<u>ntilit@</u>	dws.gov.za							
<u>BlairV(</u>	@dws.gov.za							
Jansev	/anN@dws.go	<u>v.za</u>						
Mgwar	mbaniM@dws	.gov.za						
Groble	rW@dws.gov	. <u>za</u>						
Subjec	t: FW: BID B	oemhof - DWS						

CORRESPONDENCE WITH THE NGWATHE LOCAL MUNICIPALITY THE 2ND OF MARCH 2018

BACKGROUND INFORMATION DOCUMENT

environe environe

DMR Reference Number: FS 30/5/1/3/2/ MR

Applicant: Inzalo Crushing and Aggregates (Pty) Ltd PO Box 26730 East Rand Kempton Park 1462

Ngwathe Local Munipality Liebenburg Street Parys 9585

Tel: 056 816 2700 2 March 2018

Tel: 011 966 4300

Attention: Mr Pule Tshekedi Dear Sir

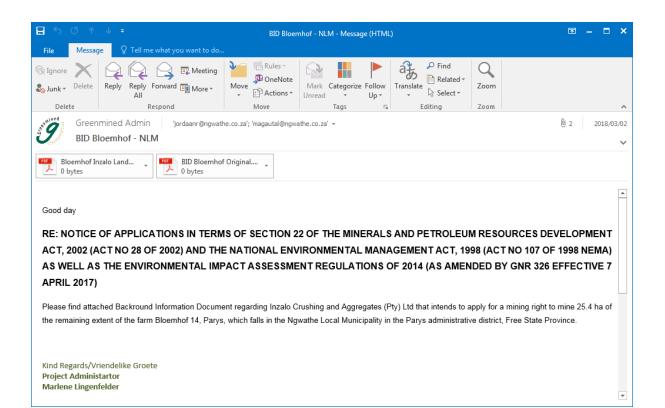
RE: NOTICE OF APPLICATIONS IN TERMS OF SECTION 22 OF THE MINERALS AND PETROLEUM RESOURCES DEVELOPMENT ACT, 2002 (ACT NO 28 OF 2002) AND THE NATIONAL ENVIRONMENTAL MANAGEMENT ACT, 1998 (ACT NO 107 OF 1998 NEMA) AS WELL AS THE ENVIRONMENTAL IMPACT ASSESSMENT REGULATIONS OF 2014 (AS AMENDED BY GNR 326 EFFECTIVE 7 APRIL 2017)

Inzalo Crushing and Aggregates (Pty) Ltd intends to apply for a mining right to mine 25.4 ha of the remaining extent of the farm Bloemhof 14, Parys, which falls in the Ngwathe Local Municipality in the Parys administrative district, Free State Province.

SITE DESCRIPTION

The remaining extent of the farm Bloemhof 14 is situated approximately 75 km North of Kroonstad, Free State Province. The site is located of the N1 at the R723 Heilbron / Vredefort off ramp. Turn right on the R723 and left in the direction of Heilbron. Continue approximately 1.2 km and turn left at the road towards the Bloemhof Farm continue 1.7km to the farm gates. The area earmarked for the proposed mining falls on a section of the farm that was previously used as an existing quarry and the intention of this application is to increase the existing quarry.

the goal isn't to live forever, it is to protect a planet that will



File	ර ර ↑ Report		Ŧ			Delivered: BI) Bloemho	of - NLM - Report	?	Ā	3 -	C		×
X Delete	Forward 1	*	Move - Rules - ConeNote	Mark Unread	Categorize Follow v Up v	l∂ Select -	Zoom							
Delete From To Subject	Greenmined	y Syster I Admin	Move n <mailer-daemor emhof - NLM</mailer-daemor 	n@www.sn	Tags ntpcorp.com>	Find	Zoom		Sent I	Fri 201	18/03/	02 03	3:25	PM
jorda maga	r messag anr@ngwa autal@ngwa act: BID Blc	the.co. athe.co	<u>.za</u>).za	vered t	to the followi	ng recipient	s:							

CORRESPONDENCE WITH THE NGWATHE LOCAL MUNICIPALITY WARD 8 THE 2ND OF MARCH 2018



DMR Reference Number: FS 30/5/1/3/2/ MR

BACKGROUND INFORMATION DOCUMENT

Applicant: Inzalo Crushing and Aggregates (Pty) Ltd PO Box 26730 East Rand Kempton Park 1462 Tel: 011 966 4300

Ngwathe Local Munipality Ward 8 Liebenburg Street Parys 9585

Tel: 078 362 7683

2 March 2018

Attention: Councillor SM Gobidolo

Dear Sir

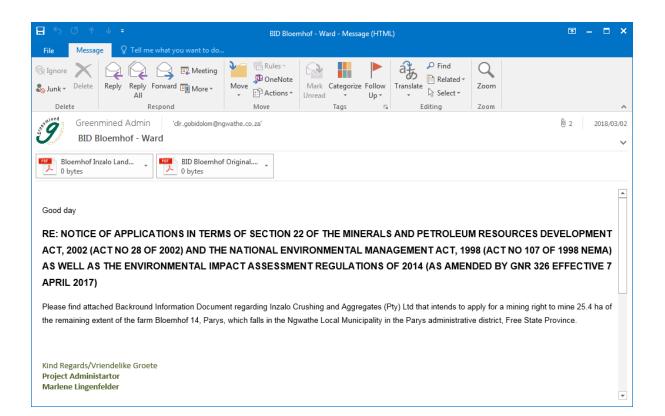
RE: NOTICE OF APPLICATIONS IN TERMS OF SECTION 22 OF THE MINERALS AND PETROLEUM RESOURCES DEVELOPMENT ACT, 2002 (ACT NO 28 OF 2002) AND THE NATIONAL ENVIRONMENTAL MANAGEMENT ACT, 1998 (ACT NO 107 OF 1998 NEMA) AS WELL AS THE ENVIRONMENTAL IMPACT ASSESSMENT REGULATIONS OF 2014 (AS AMENDED BY GNR 326 EFFECTIVE 7 APRIL 2017)

Inzalo Crushing and Aggregates (Pty) Ltd intends to apply for a mining right to mine 25.4 ha of the remaining extent of the farm Bloemhof 14, Parys, which falls in the Ngwathe Local Municipality in the Parys administrative district, Free State Province.

SITE DESCRIPTION

The remaining extent of the farm Bloemhof 14 is situated approximately 75 km North of Kroonstad, Free State Province. The site is located of the N1 at the R723 Heilbron / Vredefort off ramp. Turn right on the R723 and left in the direction of Heilbron. Continue approximately 1.2 km and turn left at the road towards the Bloemhof Farm continue 1.7km to the farm gates. The area earmarked for the proposed mining falls on a section of the farm that was previously used as an existing quarry and the intention of this application is to increase the existing quarry.

the goal isn't to live forever, it is to protect a planet that will



🗄 5 ଓ ↑ ↓ Ŧ	BID Bloemhof - Ward - Message (HTML)	团 – □ ×
File Message Q Tell me what you want to do.		
Ignore Image: A state of the state of t	Move Boles - Mark Categorize Follow Translate Categorize Follow	
All Delete Respond	Terread Unread Up Veread Up Veread Ve	^
Greenmined Admin imgobidolo.za@g		2 Wed 04/04
BID Bloemhof - Ward		~
Bloemhof Inzalo Land BID Bloemho 0 bytes 0 bytes	f Original 🖕	
Good day		
	IS OF SECTION 22 OF THE MINERALS AND PETROLEUM RESOU	
, , , ,	E NATIONAL ENVIRONMENTAL MANAGEMENT ACT, 1998 (ACT I PACT ASSESSMENT REGULATIONS OF 2014 (AS AMENDED BY	
AS WELL AS THE ENVIRONMENTAL IM APRIL 2017)	FACT ASSESSMENT REGULATIONS OF 2014 (AS AMENDED BT	GNR 320 EFFEC IIVE /
Please find attached Restraund Information Desum	ent regarding Inzalo Crushing and Aggregates (Pty) Ltd that intends to apply for a n	aining right to mine 25.4 ha of
	s, which falls in the Ngwathe Local Municipality in the Parys administrative district, F	
Kind Regards/Vriendelike Groete		
Project Administartor Marlene Lingenfelder		
		•

⊟ 5	ር ተ ቀ	÷		Delivered: BII) Bloemho	f - Ward - Report		? 🖻 – 🗖 🗙
File	Report							
X Delete	Forward More	Move • Rules •	Mark Categorize Follow Unread • Up •	 ✓ Find Related ▼ Select ▼ 	Q Zoom			
Delete	Respond	Move	Tags	Find	Zoom			~
	Mail Delivery Syste Greenmined Admin		n@www.smtpcorp.com>				Sent	Wed 2018/04/04 02:52 PM
	Delivered: BID Blo							
mgobi	message ha	<u>com</u>	ivered to the followi	ng recipient	5:			

CORRESPONDENCE WITH THE FEZILE DABI DISTRICT MUNICIPALITY THE 2ND OF MARCH 2018

DMR Reference Number: FS 30/5/1/3/2/ MR



BACKGROUND INFORMATION DOCUMENT

Applicant: Inzalo Crushing and Aggregates (Pty) Ltd PO Box 26730 East Rand Kempton Park 1462 Tel: 011 966 4300

Fezile Dabi District Municiaplity John Vorster Road Sasolburg 1947

Tel: 016 970 8600 2 March 2018

Attention: MS LM Molibeli

Dear Madam

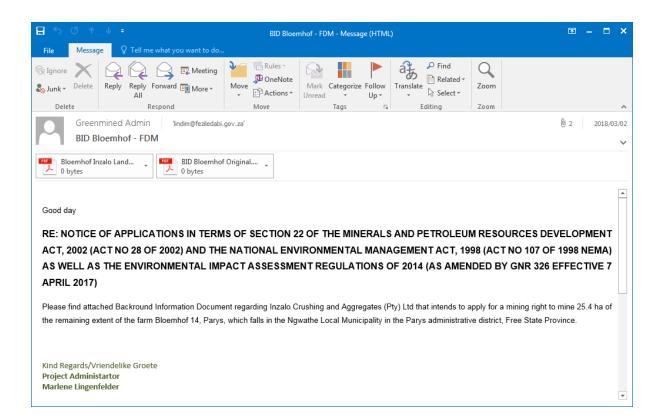
RE: NOTICE OF APPLICATIONS IN TERMS OF SECTION 22 OF THE MINERALS AND PETROLEUM RESOURCES DEVELOPMENT ACT, 2002 (ACT NO 28 OF 2002) AND THE NATIONAL ENVIRONMENTAL MANAGEMENT ACT, 1998 (ACT NO 107 OF 1998 NEMA) AS WELL AS THE ENVIRONMENTAL IMPACT ASSESSMENT REGULATIONS OF 2014 (AS AMENDED BY GNR 326 EFFECTIVE 7 APRIL 2017)

Inzalo Crushing and Aggregates (Pty) Ltd intends to apply for a mining right to mine 25.4 ha of the remaining extent of the farm Bloemhof 14, Parys, which falls in the Ngwathe Local Municipality in the Parys administrative district, Free State Province.

SITE DESCRIPTION

The remaining extent of the farm Bloemhof 14 is situated approximately 75 km North of Kroonstad, Free State Province. The site is located of the N1 at the R723 Heilbron / Vredefort off ramp. Turn right on the R723 and left in the direction of Heilbron. Continue approximately 1.2 km and turn left at the road towards the Bloemhof Farm continue 1.7km to the farm gates. The area earmarked for the proposed mining falls on a section of the farm that was previously used as an existing quarry and the intention of this application is to increase the existing quarry.

the goal isn't to live forever, it is to protect a planet that will



⊟ 5 ଓ ↑ ↓ ∓	FW: BID Bloemhof - FDM - Message (HTML)	困 – □ ×
File Message 🛛 Tell me what you want to do		
Ignore Ignore <td>↓ Dread ↓ Up + ↓ Select +</td> <td>pom A</td>	↓ Dread ↓ Up + ↓ Select +	pom A
Greenmined Admin riptica@fezileda		() 2 Wed 04/04
FW: BID Bloemhof - FDM	-	~
Bloemhof Inzalo Land V BID Bloemho 0 bytes 0 bytes	of Original	
ACT, 2002 (ACT NO 28 OF 2002) AND TH AS WELL AS THE ENVIRONMENTAL IM APRIL 2017) Please find attached Backround Information Docum	MS OF SECTION 22 OF THE MINERALS AND PETROLEUM R IE NATIONAL ENVIRONMENTAL MANAGEMENT ACT, 1998 (PACT ASSESSMENT REGULATIONS OF 2014 (AS AMENDE nent regarding Inzalo Crushing and Aggregates (Pty) Ltd that intends to apply s, which falls in the Ngwathe Local Municipality in the Parys administrative di	(ACT NO 107 OF 1998 NEMA) D BY GNR 326 EFFECTIVE 7
Kind Regards/Vriendelike Groete Project Administartor Marlana Linganfalder		V

CORRESPONDENCE WITH ESKOM ON THE 2ND OF MARCH 2018



DMR Reference Number: FS 30/5/1/3/2/ MR

BACKGROUND INFORMATION DOCUMENT

Applicant: Inzalo Crushing and Aggregates (Pty) Ltd PO Box 26730 East Rand Kempton Park 1462 Tel: 011 966 4300

Eskom 120 Henry Street City Centre, Bloemfontein 9301

Tel: 0514045759

2 March 2018

Attention: Mr Earl Craig Daniels

Dear Sir

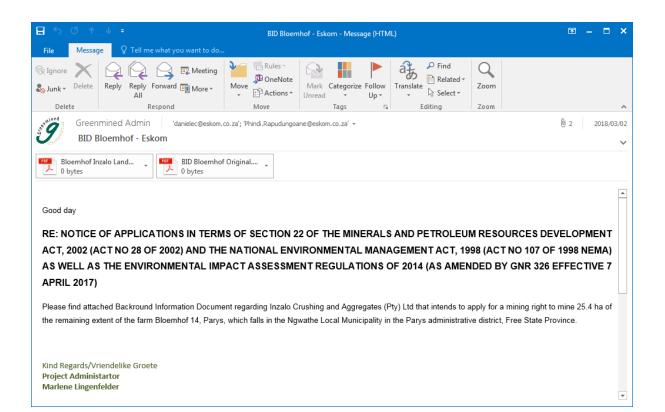
RE: NOTICE OF APPLICATIONS IN TERMS OF SECTION 22 OF THE MINERALS AND PETROLEUM RESOURCES DEVELOPMENT ACT, 2002 (ACT NO 28 OF 2002) AND THE NATIONAL ENVIRONMENTAL MANAGEMENT ACT, 1998 (ACT NO 107 OF 1998 NEMA) AS WELL AS THE ENVIRONMENTAL IMPACT ASSESSMENT REGULATIONS OF 2014 (AS AMENDED BY GNR 326 EFFECTIVE 7 APRIL 2017)

Inzalo Crushing and Aggregates (Pty) Ltd intends to apply for a mining right to mine 25.4 ha of the remaining extent of the farm Bloemhof 14, Parys, which falls in the Ngwathe Local Municipality in the Parys administrative district, Free State Province.

SITE DESCRIPTION

The remaining extent of the farm Bloemhof 14 is situated approximately 75 km North of Kroonstad, Free State Province. The site is located of the N1 at the R723 Heilbron / Vredefort off ramp. Turn right on the R723 and left in the direction of Heilbron. Continue approximately 1.2 km and turn left at the road towards the Bloemhof Farm continue 1.7km to the farm gates. The area earmarked for the proposed mining falls on a section of the farm that was previously used as an existing quarry and the intention of this application is to increase the existing quarry.

the goal isn't to live forever, it is to protect a planet that will



日う File	ර ↑ Report		Ŧ				Read: BID BI	oemhof -	- Eskom - Report		?	Ē] _	C	-	×
X Delete	Forward N	*	Move ▼ Rules ▼ OneNote	Mark Unread		low	O Find ☐ Related → √ Select →	Zoom								
Delete From To Subject	Respon Phindi Rapud Greenmined Read: BID E	dungoar Admin	Move ne <ndarap@esk of - Eskom</ndarap@esk 	:om.co.za>	Tags >		Find	Zoom			Sent Th	iu 201	.8/03/	8 07	:23	AM
To: Sub Sen	t: Thursday	y, Maro			И (UTC+02:00) 11 АМ (UTC+0			oria.								

	5 (5 ↑ ↓	÷ F	Read: BID Bloemhof - Eskom - Report	? 🗈 – 🗖 🗙
File	Report			
X Delete	Forward More	Mark Categorize Follow Unread • Up •	P Find Q Related + Zoom Zoom	
Delete	Respond	Move Tags	Find Zoom	~
From To	Earl Daniels <dani Greenmined Admin</dani 	IEC@eskom.co.za>	Sent	Sat 2018/03/03 12:57 PM
	Read: BID Bloemi	of - Eskom		
To: Sul Sei	oject: BID Bloem nt: Saturday, Mai	nof - Eskom ch 3, 2018 12:58:21 PM (UTC+02:00) Harare r, March 3, 2018 12:57:19 PM (UTC+02:00) H		

CORRESPONDENCE WITH SANRAL ON THE 2ND OF MARCH 2018



DMR Reference Number: FS 30/5/1/3/2/ MR

BACKGROUND INFORMATION DOCUMENT

Applicant: Inzalo Crushing and Aggregates (Pty) Ltd PO Box 26730 East Rand Kempton Park 1462 Tel: 011 966 4300

SANRAL Regional Offices 58 van Eck Place Mkondeni Pietermaritzburg 3201

Tel: 033 392 8100

2 March 2018

Attention: Me Judy Marx

Dear Madam

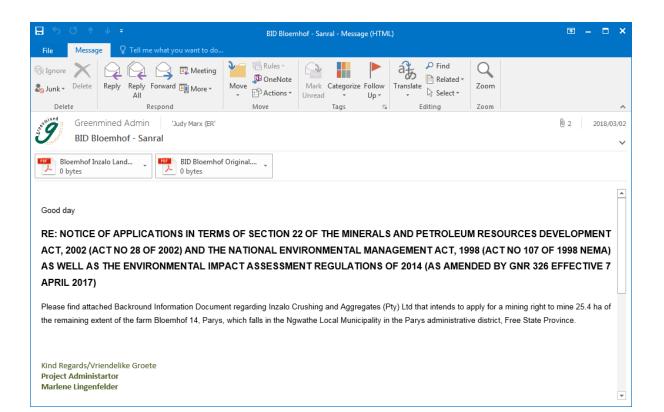
RE: NOTICE OF APPLICATIONS IN TERMS OF SECTION 22 OF THE MINERALS AND PETROLEUM RESOURCES DEVELOPMENT ACT, 2002 (ACT NO 28 OF 2002) AND THE NATIONAL ENVIRONMENTAL MANAGEMENT ACT, 1998 (ACT NO 107 OF 1998 NEMA) AS WELL AS THE ENVIRONMENTAL IMPACT ASSESSMENT REGULATIONS OF 2014 (AS AMENDED BY GNR 326 EFFECTIVE 7 APRIL 2017)

Inzalo Crushing and Aggregates (Pty) Ltd intends to apply for a mining right to mine 25.4 ha of the remaining extent of the farm Bloemhof 14, Parys, which falls in the Ngwathe Local Municipality in the Parys administrative district, Free State Province.

SITE DESCRIPTION

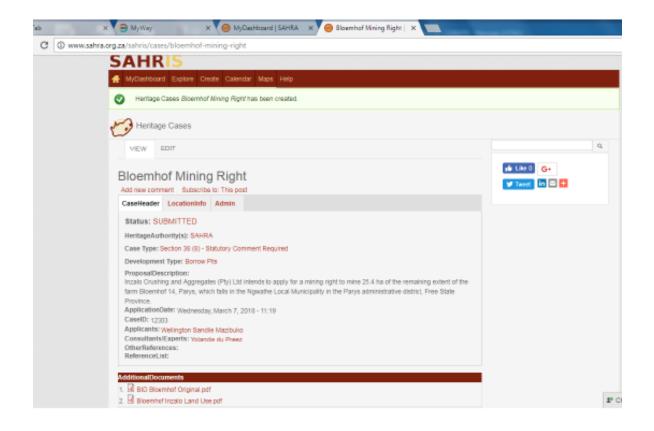
The remaining extent of the farm Bloemhof 14 is situated approximately 75 km North of Kroonstad, Free State Province. The site is located of the N1 at the R723 Heilbron / Vredefort off ramp. Turn right on the R723 and left in the direction of Heilbron. Continue approximately 1.2 km and turn left at the road towards the Bloemhof Farm continue 1.7km to the farm gates. The area earmarked for the proposed mining falls on a section of the farm that was previously used as an existing quarry and the intention of this application is to increase the existing quarry.

the goal isn't to live forever, it is to protect a planet that will



ES (ე ↑ ↓ Report	Ŧ		Read: BID B	loemhof - Sanral - Report	?	A –		×
Delete For	ward More	Move - Rules -	Mark Categorize Follow Unread • Up •	Find Find Related ▼ Select ▼	Zoom				
Delete	Respond	Move	Tags	Find	Zoom				~
To Gre	dy Marx (ER) <№ eenmined Admin ad: BID Bloemh		>			Sent Mon	2018/03/0	5 10:15	AM
Sent: N	t: BID Bloemi Ionday, Marc	h 5, 2018 10:1	15:16 AM (UTC+02:00) Har 8 10:15:10 AM (UTC+02:00		oria.				

UPLOAD ONTO SAHRIS ON THE 7TH OF MARCH 2018



ACKNOWLEDGEMENT RECEIVED FROM SAHRIS ON THE 26TH OF MARCH 2018





ADVERT PLACED IN THE PARYS GAZETTE ON 15TH OF MARCH 2018





KENNISGEWINGS • NOTICES

NOTICE OF MINING RIGHT APPLICATION

NOTICE IS HEREBY GIVEN IN TERMS OF SECTION 22 OF THE MINERAL AND PETROLEUM RESOURCES DEVELOPMENT ACT, 2002 (ACT NO. 28 OF 2002) [MPR-DA] AND THE NATIONAL ENVIRONMENTAL MANAGEMENT ACT, 1998 (ACT NO. 107 OF 1998) [NEMA] AS WELL AS THE ENVIRONMENTAL IMPACT ASSESSMENT (EIA) REGULATIONS OF 2014 (AS AMENDED BY GNR 326 EFFECTIVE 7 APRIL 2017) OF THE INTENTION TO CARRY OUT THE FOLLOWING:

- THE APPLICANT, INZALO CRUSHING AND AGGREGATES (PTY) LTD, INTENDS TO APPLY FOR A MINING RIGHT TO MINE 25.4HA OF THE REMAINING EXTENT OF THE FARM BLOEMHOF 14, PARYS, FREE STATE PROVINCE. THE APPLICANT WILL INCREASE THE EXISTING QUARRY. THE MINING METHOD WILL MAKE USE OF BLASTING MEANS OF EXPLOSIVES IN ORDER TO LOOSEN THE HARD ROCK. THE MATERIAL IS THEN LOADED AND HAULED OUT OF THE EXCAVATION TO THE MOBILE CRUSHING AND SCREENING PLANTS. THE AGGREGATE WILL BE STOCKPILED AND TRANSPORTED TO CLIENTS VIA TRUCKS AND TRAILERS. ALL ACTIVITIES WILL BE CONTAINED WITHIN THE BOUNDARIES OF THE SITE.
- SUBMIT AN APPLICATION FOR A MINING RIGHT IN TERMS OF SECTION 22 OF THE MINERAL AND PETROLEUM RESOURCES DEVELOPMENT ACT, 2002 (ACT NO 28 OF 2002) TO THE DEPARTMENT OF MINERAL RESOURCES.

THE PROPOSED PROJECT TRIGGERS THE FOLLOWING LISTED ACTIVITIES IN TERMS OF NEMA, 1998 AND THE EIA REGULATIONS (AS AMENDED BY GNR 326 EFFECTIVE 7 APRIL 2017) AND THEREFORE REQUIRES AN ENVIRONMENTAL IMPACT ASSESSMENT PROCESS TO OBTAIN ENVIRONMENTAL AUTHORIZATION:

- * GNR 325 ENVIRONMENTAL IMPACT ASSESSMENT REGULATIONS LISTING NOTICE 2 OF 2014 ACTIVITY 17 (MINING RIGHT AREA): ANY ACTIVITY INCLUDING THE OPERATION OF THAT ACTIVITY WHICH REQUIRES A MINING RIGHT IN TERMS OF SECTION 22 OF THE MINERAL AND PETROLEUM RESOURCES DEVELOPMENT ACT, 2002 (ACT NO. 28 OF 2002), INCLUDING ASSOCIATED INFRASTRUCTURE, STRUCTURES AND EARTH-WORKS DIRECTLY RELATED TO THE EXTRACTION OF A MINERAL RESOURCE OR THE PRIMARY PROCESSING OF A MINERAL RESOURCE INCLUDING WINNING, EXTRACTION, CLASSIFYING, CONCENTRATING, CRUSHING, SCREENING OR WASHING BUT EXCLUDING THE SECONDARY PROCESSING OF A MINERAL RESOURCE, INCLUDING THE SMELTING, BENEFICIATION, REDUCTION, REFINING, CALCINING OR GASIFICATION OF THE MINERAL RESOURCE IN WHICH CASE ACTIVITY 6 IN THIS NOTICE APPLIES.
- GNR 327 ENVIRONMENTAL IMPACT ASSESSMENT REGULATIONS LISTING NOTICE 1 OF 2017 ACTIVITY 22:

THE DECOMMISSIONING OF ANY ACTIVITY REQUIRING A CLOSURE CERTIFICATE IN TERMS OF SECTION 43 OF THE MINERAL AND PETROLEUM RESOURCES DEVELOPMENT ACT, 2002 (ACT NO. 28 OF 2002.

 GNR 327 ENVIRONMENTAL IMPACT ASSESSMENT REGULATIONS LISTING NOTICE 1 OF 2014 ACTIVITY 27: THE CLEARANCE OF AN AREA OF 1 HECTARE OR MORE, BUT LESS THAN 20 HECTARES OF INDIGENOUS VEGETATION.

٠	GNR 327 ENVIRONMENTAL IMPACT ASSESSMENT B	EGULATIONS LISTING
	NOTICE 1 OF 2014 ACTIVITY 28:	
	COMMERCIAL AND INDUSTRIAL DEVELOPMENTS	WHERE SUCH LAND WAS
	USED FOR AGRICULTURE OR AFFORESTATION ON (OR AFTER 01 APRIL 1998
	AND WHERE SUCH DEVELOPMENT WILL OCCUR O	UTSIDE AN URBAN
	AREA, WHERE THE TOTAL LAND TO BE DEVELOPEI	D IS BIGGER THAN 1
	HECTARE.	
٠	GNR 327 ENVIRONMENTAL IMPACT ASSESSMENT R	EGULATIONS LISTING
	NOTICE 1 OF 2017 ACTIVITY 35:	
	THE EXPANSION OF RESIDENTIAL, RETAIL, RECREA	
	COMMERCIAL OR INSTITUTIONAL DEVELOPMENTS	
	USED FOR MINING OR HEAVY INDUSTRIAL PURPOSES	
	DEVELOPMENT FOOTPRINT WILL EXCEED 1 000 SQ	UARE METERS.
IN	TERESTED AND AFFECTED PARTIES (I&AP'S) ARI	E INVITED TO PROVIDE
W	RITTEN COMMENTS. I&AP'S MUST PROVIDE THEIR.	COMMENTS WITH THEIR
N/	AME AND CONTACT DETAILS TO THE ENVIRON	MENTAL CONSULTANT
IN	DICATED BELOW WITHIN 30 DAYS FROM THE DATE O	OF THIS NOTICE. SHOULD
AL	DITIONAL INFORMATION BE REQUIRED IT CAN BE	OBTAINED FROM GREEN-
М	NED ENVIRONMENTAL.	
TN	TERESTED AND AFFECTED PARTIES (I&AP'S) ARE IN	VITED TO ATTEND THE
	BLIC MEETING ON THE 27TH OF MARCH 2018.	
	LOCATION: THE REMAINING EXTENT OF THE FA	RMBLOEMHOF
	14 - (THE PROPOSED APPLICATION AREA)	
	TIME: 11:00	
AT	REGISTER OF L&AP'S THAT SUBMITTED WRITTEN CO	MMENTS OR REQUESTED
	BE REGISTERED WILL BE OPENED. ALL ORGANS	
JU	RISDICTION IN RESPECT OF THE ACTIVITY WILL A	LSO BE LISTED ON THE
RE	GISTER. PLEASE NOTE THAT ONLY REGISTERED 1&	AP'S WILL BE ENTITLED
TC	COMMENT ON REPORTS AND PLANS TO BE SUBI	ATTED TO THE DEPART-
	ENT, PROVIDED THAT THE PARTY PROVIDES ITS N.	
	ID ADDRESS AND DISCLOSES ANY DIRECT BUSINESS	
	OTHER INTEREST WHICH THE PARTY MAY HAV	
	FUSAL OF THE APPLICATION. THE REGISTERED I&	
	THIN 14 DAYS OF THE DATE OF THE DECISION BE NO	
	THE APPLICATION INCLUDING THE REASONS FOR	THE DECISION AND THE
RI(GHT TO APPEAL.	
	VIRONMENTAL CONSULTANT AND CONTACT PER	
		INZALO CRUSHING AND
	NETTE SMIT	AGGREGATES (PTY) LTD
	STNET SUITE 62, PRIVATE BAG X15	PO BOX 26730
	MERSET WEST,7129	EAST RAND
_	L: 021 8512673 X: 086 546 0579	KEMPTON PARK 1462
	LL: 084 5855706	1402 TEL: 011 966 4314
	MAIL: sonette.s@greenmined.co.za	FAX: 086 510 3501
1-21	aratis. souene.s@greenninec.co.za	PALA, 060 310 3301
		P1

KENNISGEWINGS • NOTICES

ON-SITE NOTICES OF MINING RIGHT APPLICATION

_	NOTICE OF MINING RIGHT APPLICATION
Ma	tice is hereby given in terms of Section 22 of the Mineral and Petroleum Resources Development Act, 2002 (Act No 28 of 2002) [MPRDA] and the National Environment nagement Act, 1998 (Act No. 107 of 1998) [NEMA] as well as the Environmental Impact Assessment (EIA) Regulations of 2014 (as amended by GNR 326 effective 7 Ap 17) intent to carry out the following activity.
	e applicant, Inzalo Crushing and Aggregates (Pty) Ltd, intents to apply for a mining right to mine 25.4ha of the remaining extent of the farm Bloemhof 14, which falls in th wathe Local Municipality in the Parys administrative district, Free State Province.
Vre to t to t	e remaining extent of the farm Bloemhof 14 is situated approximately 75 km North of Kroonstad, Free State Province. The site is located of the N1 at the R723 Heilbror selefort off ramp. Turn right on the R723 and left in the direction of Heilbron. Continue approximately 1.2km and turn left at the road towards the Bloemhof Farm continue 1.7k he farm gates. The mining method will make use of blasting means of explosives in order to loosen the hard rock, the material is then loaded and hauled out of the excavatio he mobile crushing and screening plants. The aggregate will be stockpiles and transported to clients via trucks and trailers. All activities will be contained within the boundari he site.
	e proposed project triggers the following listed activities in terms of NEMA, 1998 and the EIA Regulations (as amended by GNR 326 effective 7 April 2017) and therefo uires an environmental impact assessment process to obtain environmental authorization:
×	GNR 325 Environmental Impact Assessment Regulations Listing Notice 2 of 2014 Activity 17 (Mining Right area):
	Any activity including the operation of that activity which requires a mining right in terms of section 22 of the Mineral and Petroleum Resources Development Act, 2002 (a No. 28 of 2002), including associated infrastructure, structures and earthworks directly related to the extraction of a mineral resource or the primary processing of a miner resource including winning, extraction, classifying, concentrating, crushing, screening or washing but excluding the secondary processing of a mineral resource, including the secondary processing of a mineral resource, including the secondary processing of a mineral resource, including the secondary processing of a mineral resource including beneficiation, reduction, refining, calching or gasification of the mineral resource in which case activity 6 in this Notice applies.
	GNR 327 Environmental Impact Assessment Regulations Listing Notice 1 of 2014 Activity 22 (Mining Area):
	The decommissioning of any activity requiring –
	(i) a closure certificate in terms of section 43 of the Mineral and Petroleum Resources Development Act, 2002 (Act No. 28 of 2002); or
	(ii) a prospecting right, mining right, mining permit, production right or exploration right, where the throughput of the activity has reduced by 90% or more over a period o years excluding where the competent authority has in writing agreed that such reduction in throughput does not constitute closure;
	years excluding where the competent authority has in writing agreed that such reduction in throughput does not constitute closure; but excluding the decommissioning of an activity relating to the secondary processing of a -
	(a) mineral resource, including the smelling, beneficiation, reduction, refining, calcining or gasification of the mineral resource; or
	(b) petroleum resource, including the refining of gas, beneficiation, oil or petroleum products; -
	in which case activity 31 in this Notice applies.
×	GNR 327 Environmental Impact Assessment Regulations Listing Notice 1 of 2014 Activity 27 (Mining and Stockpile Area):
	The clearance of an area of 1 hectares or more, but less than 20 hectares of indigenous vegetation.
×	GNR 327 Environmental Impact Assessment Regulations Listing Notice 1 of 2014 Activity 28 (Mining and Stockpile area):
	- Residential, mixed, retail, commercial, industrial or institutional developments where such land was used for agriculture, game farming, equestrian purposes or afforestati
	on or before 01 April 1998 and where such development will occur outside an urban area, where the total land to be developed is bigger than 1 hectare.
×	GNR 327 Environmental Impact Assessment Regulations Listing Notice 1 of 2014 Activity 35 (Mining and Stockoile area)
	The expansion of residential, retail, recreational, tourism, commercial or institutional developments on land previously used for mining or heavy industrial purposes, whe
	the increased development footprint will exceed 1 000 square meters; excluding—
	(i) where such land has been remediated in terms of part 8 of the National Environmental Management: Waste Act, 2008 (Act No. 59 of 2008) in which case the Nation
	Environmental Management: Waste Act, 2008 applies; or (ii) where an environmental authorisation has been obtained for the decommissioning of such a mine or industry in terms of this Notice or any previous NEMA notice; or
	(ii) where an environmental authorisation has been obtained for the decommissioning of such a mine or industry in terms of this whole of any previous NEAM house, or (iii) where a closure certificate has been issued in terms of section 43 of the Mineral and Petroleum Resources Development Act, 2002 (Act No. 28 of 2002) for such land
Ott	ner legislation triggered by the proposed project includes: An application for a Mining Right in terms of Section 22 of the Mineral and Petroleum Resources Development Act, 2002 (Act No. 28 of 2002) will be submitted to t Department of Mineral Resource.
	. rested and Affected Parties (I&AP's) are invited to provide written comments. I&AP's must provide their comments with their name and contact details to the environmen
En	rsultant indicated below within 30 days from the date of this notice (13 th March 2018). Should additional information be required it could be obtained from Greenminv vironmental. rested and Affected Parties (I&AP's) are invited to attend the public meeting on 27 th of March 2018.
	Location: The remaining extent of the farm Bloemhof 14 – (The proposed application area) Time: 11:00
be pro app	egister of I&AP's that submitted written comments or requested to be registered will be opened. All organs of state which have jurisdiction in respect of the activity will al listed on the register. Please note that only registered I&AP's will be entitled to comment on reports and plans to be submitted to the Department, provided that the pa wides its name, contact details and address and discloses any direct business, financial, personal or other interest which the party may have in the approval or refusal of t plication. The registered I&AP's will, in writing, within 14 days of the date of the decision be notified of the outcome of the application including the reasons for the decisi d the right to appeal.
	e contact consultant is Greenmined Environmental, Suite 62, Private Bag X15, Somerset West, 7129 or contact Sonette Smit at (084) 585 5706 or Tel (021) 851 2673, F: (8) 546 0579, E-Mail: <u>sonette softerremmined co za</u>
An	nined
Inz	alo Crushing and Aggregates (Pty) Ltd
	180x 26730 st Rand
	mpton Park 29 7 S
146	


ON-SITE NOTICES PLACED AT THE ENTRANCE TO THE SITE ON 13TH OF MARCH 2018



NOTICES WERE PLACED AT THE ENGEN GARAGE IN KROONVAAL ON THE $13^{\rm TH}$ OF MARCH 2018



ATTENDANCE REGISTER FOR SITE MEETING HELD ON 27TH MARCH 2018



Attendance register for the public meeting conducted on the 27th March 2018 for the mining right application to mine 25.4ha of the remaining extent of the farm Bloemhof 14, Parys, which falls in the Ngwathe Local Municipality in the Parys administrative district, Free State Province.

NAME:	COMPANY:	CELL NO .:	SIGNATURE:	POSTAL ADRESS:	E-MAIL ADDRESS:		
yolandie Coefgre	Gleenmined Environmetal	082 734 671 3	for	Refined Quite 62, Phylade Bag X15, Somered WCBt 7433	yolanovie. Cegrennined co. cn.		
Каны Олито	PAZZMATAZZ	076 243 3295	D		/wjj1@1922 co.20		
oemhof Quarry I	Mining Right Application				27 March 2018		

-END OF PUBLIC PARTICIPATION-

APPENDIX A – SECOND PHASE PUBLIC PARTICIPATION



EXAMPLE OF THE DRAFT SCOPING REPORT NOTIFICATION SENT ON THE 19^{TH} OF APRIL 2018

Ref No.: FS 30/5/1/3/2/1/ MR



19 April 2017

Department of Agriculture and Rural Development Gielie Joubert street Glen 9360

Tel: 051 861 8509

Mr Mbana Peter Thabethe

Dear Sir

RE: DRAFT SCOPING REPORT SUBMITTED IN SUPPORT OF THE ENVIRONMENTAL AUTHORIZATION LODGED IN RESPECT OF THE REMAINING EXTENT OF THE FARM BLOEMHOF 14, PARYS, WHICH FALLS IN THE NGWATHE LOCAL MUNICIPALITY IN THE PARYS ADMINISTRATIVE DISTRICT, FREE STATE PROVINCE.

The Draft Scoping Report in terms of NEMA for the mining of 25.4 ha of aggregate on the remaining extent of the farm Bloemhof 14, Parys, which falls in the Ngwathe Local Municipality in the Parys administrative district, Free State Province is now available for your perusal. A copy of the document can be obtained from Greenmined upon request or downloaded from the website at www.greenmined.com.

Should you be interested your comments are kindly requested on this report. A thirty-day commenting period, ending on 21 May 2018, will be allowed for comments. Your comments must be in writing and can be submitted via facsimile, e-mail and/or mail. Please do not hesitate to contact us in the event of any uncertainties and please ensure that your contact details are included with your comments.

the goal isn't to live forever, it is to protect a planet that will



If we do not receive any comments from you before the end of the commenting period, it will be accepted that you do not have any additional objections/comments with regard to the project. We trust that you find it in order and kindly await your comments on this report.

We trust that you will find this in order. Please do not hesitate to contact us in the event of any uncertainties.

Kind Regards

Junte

Yolandie Coetzee Greenmined Environmental Yolandie.c@greenmined.co.za

NOTIFICATION OF LANDOWNER, NEIGHBOURS AND OTHER I&AP'S

Name	Organisation
Mr. JP Coetzee	Land Owner
Mrs Martie Boden	Boden Family Trust
Mr Johannes Jurie Human	MinMet Group

CORRESPONDENCE WITH MR. JP COETZEE (LAND OWNER) ON THE 19TH OF APRIL 2018

Ref No.: FS 30/5/1/3/2/1/ MR



19 April 2017 056 811 2136

Posbus 5 Parys 9585

Attention: Mnr. JP Coetzee Dear Sir

RE: DRAFT SCOPING REPORT SUBMITTED IN SUPPORT OF THE ENVIRONMENTAL AUTHORIZATION LODGED IN RESPECT OF THE REMAINING EXTENT OF THE FARM BLOEMHOF 14, PARYS, WHICH FALLS IN THE NGWATHE LOCAL MUNICIPALITY IN THE PARYS ADMINISTRATIVE DISTRICT, FREE STATE PROVINCE.

The Draft Scoping Report in terms of NEMA for the mining of 25.4 ha of aggregate on the remaining extent of the farm Bloemhof 14, Parys, which falls in the Ngwathe Local Municipality in the Parys administrative district, Free State Province is now available for your perusal. A copy of the document can be obtained from Greenmined upon request or downloaded from the website at www.greenmined.com.

Should you be interested your comments are kindly requested on this report. A thirty-day commenting period, ending on 21 May 2018, will be allowed for comments. Your comments must be in writing and can be submitted via facsimile, e-mail and/or mail. Please do not hesitate to contact us in the event of any uncertainties and please ensure that your contact details are included with your comments.

the goal isn't to live forever, it is to protect a planet that will

E = (
File Message Image: Tell me what you want to do Ignore Image: Tell me what you want to do Image: Tell me what you want to do Ignore Image: Tell me what you want to do Image: Tell me what you want to do Ignore Image: Tell me what you want to do Image: Tell me what you want to do Ignore Image: Tell me what you want to do Image: Tell me what you want to do Ignore Image: Tell me what you want to do Image: Tell me what you want to do Ignore Image: Tell me what you want to do Image: Tell me what you want to do Ignore Image: Tell me what you want to do Image: Tell me what you want to do Ignore Image: Tell me what you want to do Image: Tell me what you want to do Image: Ignore Image: Tell me what you want to do Image: Tell me what you want to do Image: Ignore Image: Tell me what you want to do Image: Tell me what you want to do Image: Ignore Image: Tell me what you want to do Image: Tell me what you want to do Image: Ignore Image: Tell me what you want to do Image: Tell me what you want to do Image: Ignore Image: Tell me what you want to do Image: Tell me what you want to do Image: Ignore Image: Tell me what you want to do Image: Tell me what you want t	Image: Select * Mark Categorize Follow Find Q Move Mark Categorize Follow Translate Select * Zoom Move Move Tags rs Editing Zoom	^							
Greenmined Admin Imail@coetzeesattorneys.com 0 1 Thu 04/19									
DSR Notice.pdf 0 bytes									
Good day RE: DRAFT SCOPING REPORT SUBMITTED IN SUPPORT OF THE ENVIRONMENTAL AUTHORIZATION LODGED IN RESPECT OF THE REMAINING EXTENT OF THE FARM BLOEMHOF 14, PARYS, WHICH FALLS IN THE NGWATHE LOCAL MUNICIPALITY IN THE PARYS ADMINISTRATIVE DISTRICT, FREE STATE PROVINCE.									
Please find attached notification that the Draft Scoping Report in terms of NEMA for the mining of 25.4 ha of aggregate on the remaining extent of the farm Bloemhof 14, Parys, which falls in the Ngwathe Local Municipality in the Parys administrative district, Free State Province is now available for your perusal. A copy of the document can be obtained from Greenmined upon request or downloaded from the website at <u>www.greenmined.com</u> .									
Kind Regards/Vriendelike Groete Project Administartor Marlene Lingenfelder		•							

CORRESPONDENCE WITH BODEN FAMILY TRUST (MRS MARTIE BODEN) ON THE 19TH OF APRIL 2018

Ref No.: FS 30/5/1/3/2/1/ MR



19 April 2017

Boden Family Trust Posbus 201 Parys 9585 Attention: Mrs Martie Boden

082 940 3587

Dear Madam

RE: DRAFT SCOPING REPORT SUBMITTED IN SUPPORT OF THE ENVIRONMENTAL AUTHORIZATION LODGED IN RESPECT OF THE REMAINING EXTENT OF THE FARM BLOEMHOF 14, PARYS, WHICH FALLS IN THE NGWATHE LOCAL MUNICIPALITY IN THE PARYS ADMINISTRATIVE DISTRICT, FREE STATE PROVINCE.

The Draft Scoping Report in terms of NEMA for the mining of 25.4 ha of aggregate on the remaining extent of the farm Bloemhof 14, Parys, which falls in the Ngwathe Local Municipality in the Parys administrative district, Free State Province is now available for your perusal. A copy of the document can be obtained from Greenmined upon request or downloaded from the website at www.greenmined.com.

Should you be interested your comments are kindly requested on this report. A thirty-day commenting period, ending on 21 May 2018, will be allowed for comments. Your comments must be in writing and can be submitted via facsimile, e-mail and/or mail. Please do not hesitate to contact us in the event of any uncertainties and please ensure that your contact details are included with your comments.

the goal isn't to live forever, it is to protect a planet that will

🕞 5 (5 1 1 4 7 FW: Bloemhof MR DSR - Boden Familie Trust - Message (HTML) 📧 🗕								
File Message Q Tell me what you want to do								
Registration of the second sec	Balates → BoneNote → → → → → → → → → → → → → → → → → → →							
Sunk - Delete Reply Reply Forward En More - All	Move Mark Categorize Follow Translate Select Zoom							
Delete Respond	Move Tags 🖓 Editing Zoom	^						
Greenmined Admin kielyboden@yaho	o.com'	1 Thu 04/19						
FW: Bloemhof MR DSR - Boden Familie Trust								
DSR Notice.pdf 0 bytes								
								
Good day								
RE: DRAFT SCOPING REPORT SUBMITT	ED IN SUPPORT OF THE ENVIRONMENTAL AUTHORIZATION LODGED IN RESPEC	T OF THE						
	MHOF 14, PARYS, WHICH FALLS IN THE NGWATHE LOCAL MUNICIPALITY IN TH	IE PARYS						
ADMINISTRATIVE DISTRICT, FREE STATE P	ROVINCE.							
Please find attached notification that the Draft S	coping Report in terms of NEMA for the mining of 25.4 ha of aggregate on the remaining e	xtent of the						
	athe Local Municipality in the Parys administrative district, Free State Province is now availa							
perusal. A copy of the document can be obtaine	d from Greenmined upon request or downloaded from the website at <u>www.greenmined.con</u>	<u>]</u> .						
Kind Regards/Vriendelike Groete								
Project Administartor								
Marlene Lingenfelder		-						

🗧 🕤 🔿 🕂 4 🔻 Delivered: Bloemhof MR DSR - Boden Familie Trust - Report						?	A	i —		×			
File	Report												
X Delete	Forward More	Move • Rules •	Mark Cate	egorize Follow	Find Find Related ▼ Select ▼	Zoom							
Delete	Respond	Move		Tags	Find	Zoom							~
From To Subject	Mail Delivery Syste Greenmined Admin Delivered: Bloemi								Sent Th	iu 201	8/04/19	03:2	28 PM
	r message ha		ivered to t	the followin	g recipient	s:							
	oden@yahoo.co		oden Familie	Trust									

CORRESPONDENCE WITH MINMET GROUP (MR JOHANNES JURIE HUMAN) ON THE 19TH OF APRIL 2018

Ref No.: FS 30/5/1/3/2/1/ MR



19 April 2017 016 428 2566

MinMet Services (Pty) Ltd 211 Ringweg Duncanville 1939

Attention: Mr. Johannes Jurie Human

Dear Sir

RE: DRAFT SCOPING REPORT SUBMITTED IN SUPPORT OF THE ENVIRONMENTAL AUTHORIZATION LODGED IN RESPECT OF THE REMAINING EXTENT OF THE FARM BLOEMHOF 14, PARYS, WHICH FALLS IN THE NGWATHE LOCAL MUNICIPALITY IN THE PARYS ADMINISTRATIVE DISTRICT, FREE STATE PROVINCE.

The Draft Scoping Report in terms of NEMA for the mining of 25.4 ha of aggregate on the remaining extent of the farm Bloemhof 14, Parys, which falls in the Ngwathe Local Municipality in the Parys administrative district, Free State Province is now available for your perusal. A copy of the document can be obtained from Greenmined upon request or downloaded from the website at <u>www.greenmined.com</u>.

Should you be interested your comments are kindly requested on this report. A thirty-day commenting period, ending on 21 May 2018, will be allowed for comments. Your comments must be in writing and can be submitted via facsimile, e-mail and/or mail. Please do not hesitate to contact us in the event of any uncertainties and please ensure that your contact details are included with your comments.

the goal isn't to live forever, it is to protect a planet that will

⊟ 5 ♂ ↑ ↓ =	Bloemhof MR DSR - MinMet Services (Pty) Ltd - Message (HTML)								
File Message Tell me what you want to do Image: Second	Move Move Move Move Move Move Move	~							
Greenmined Admin 'nomvula@minmetservices.com' - 0 1 Thu 04, Bloemhof MR DSR - MinMet Services (Pty) Ltd									
DSR Notice.pdf Dytes									
Good day RE: DRAFT SCOPING REPORT SUBMITTED IN SUPPORT OF THE ENVIRONMENTAL AUTHORIZATION LODGED IN RESPECT OF THE REMAINING EXTENT OF THE FARM BLOEMHOF 14, PARYS, WHICH FALLS IN THE NGWATHE LOCAL MUNICIPALITY IN THE PARYS ADMINISTRATIVE DISTRICT, FREE STATE PROVINCE. Please find attached notification that the Draft Scoping Report in terms of NEMA for the mining of 25.4 ha of aggregate on the remaining extent of the farm Bloemhof 14, Parys, which falls in the Ngwathe Local Municipality in the Parys administrative district, Free State Province is now available for your perusal. A copy of the document can be obtained from Greenmined upon request or downloaded from the website at www.greenmined.com.									
Kind Regards/Vriendelike Groete Project Administartor Marlene Lingenfelder		¥							

E 5 File									×
X Delete	Forward More	Move - Rules - OneNote	Mark Categorize Follow Unread • Up •	✓ Find ind ind<	Zoom				
Delete	Respond	Move	Tags	Find	Zoom				~
From To Subject									
Your	message								
Ser	oject: Read: Bloe nt: 19 April 2018	03:45:11 PM (R - MinMet Services (Pty) L UTC+02:00) Harare, Preto I PM (UTC+02:00) Harare,	ria					

NOTIFICATION OF STAKEHOLDERS

Organisation	Name
Department of Economic Small Business Development, Tourism and Environmental Affairs (DETEA)	Ms Gasela P/A Mr Thamela
Department of Public Works and Infrastructure	Mr Mwseoke P/A Ms Kekeletso
Department of Agriculture and Rural Development	Mr Mbana Peter Thabethe P/A Ms Mamphona
Department of Labour	Mr Nomfundo Douwjack P/A Janine Janse v Rensburg
Department of Police, Roads and Transport	Mr SS Mtakati P/A Timbe
Department of Water & Sanitation	Mr TP Ntili
Ngwathe Local Municipality	Mr Pule Tshekedi (Acting)
Ngwathe Local Municipality Ward 8	Councillor SM Gobidolo.
Fezile Dabi District Municipality	MS LM Molibeli
Eskom	Officer Environmental Management Mr Earl Craig Daniels Me Rene du Bruin
Sanral	Me Judy Marx
South African Heritage Resource Agency	Heritage Officer

PROOF OF DELIVERY OF A HARD AND ELECTRONIC COPY OF THE DSR SENT TO THE DEPARTMENT OF ECONOMIC SMALL BUSINESS DEVELOPMENT, TOURISM AND ENVIRONMENTAL AFFAIRS (DETEA) ON THE 16TH OF APRIL 2018

Reference Number: FS 30/5/1/3/2/ MR



Department of Economic Small Business Development,Tourism and Environmental Affairs 113 St Andrews Sentrum St Andrews Street 3rd Floor Bloemfontein 9301

051 400 4831

16 April 2018

Attention: Ms D Makoena

Dear Madam

RE: APPLICATION FOR A MINING RIGHT IN TERMS OF SECTION 22 OF THE MINERAL AND PETROLEUM RESOURCES DEVELOPMENT ACT, 2002 (AS AMENDED BY SECTION 18 OF ACT 49 OF 2008) AND ENVIRONMENTAL AUTHORIZATION IN TERMS OF THE NATIONAL ENVIRONMENTAL MANAGEMENT ACT (AS AMENDED): OF THE REMAINING EXTENT OF THE FARM BLOEMHOF 14, PARYS, WHICH FALLS IN THE NGWATHE LOCAL MUNICIPALITY IN THE PARYS ADMINISTRATIVE DISTRICT, FREE STATE PROVINCE.

Please find enclosed herewith one hard and one electronic copy of the Draft Scoping Report (DSR) for the proposed mining of 25.4 ha of aggregate on 25.4 ha of the remaining extent of the farm Bloemhof 14, Parys, which falls in the Ngwathe Local Municipality in the Parys administrative district, Free State Province.

We trust that you will find this in order. Please do not hesitate to contact us in the event of any uncertainties.

Kind Regards

Jutin

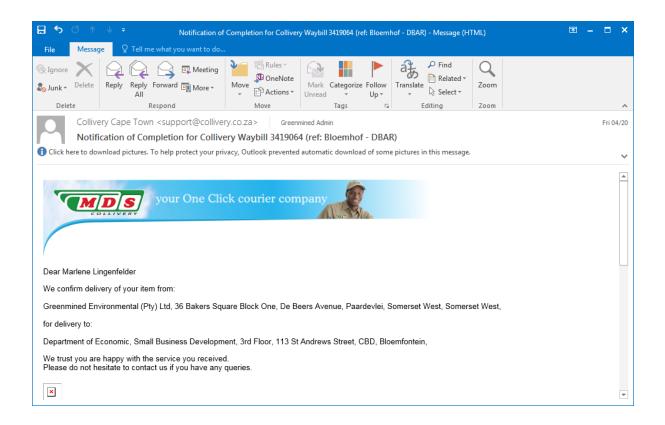
Yolandie Coetzee Greenmined Environmental Yolandie.c@greenmined.co.za

the goal isn't to live forever, it is to protect a planet that will

PROOF OF DELIVERY TO THE DEPARTMENT OF ECONOMIC SMALL BUSINESS DEVELOPMENT, TOURISM AND ENVIRONMENTAL AFFAIRS (DETEA) ON THE 19TH OF APRIL 2018

Customer ref	behalf of . Greenmined Environmental Bioemhof - DBAR	(Pty) Ltd	Waybill No. 34190
Collect From	Greenminel Environmental (Pty) Ltd 36 Bakers Square Block One De Beers Avenue, Pasidevlei Somerset West Somerset West	Deliver To	Department of Hoohomic, Small Business Development 3rd Floor 113 St Andrews Street Bloemfontein
Contact Person Telephone No. Collect After	Daryn Price 0218512873 / 0827633867 Time 13:00 Date 18 Apr 2018	Contact Person Telephone No. Deliver Before	Me D Makoena 0514004831 Time 16:00 Dale 19 Apr 2018
Sender's Name Signature	M. Lingenfèlder	Receiver's Name Signature	RECEIVED IN GOOD ORDER MIC CONDITIO
Time & Date	104	Time & Date	
No. items sont		No. Items received	Please record any discrepa in space below
Type of Parcel : E Collecting Driver	nvelope (C-2-0-ONX) s Signature	Delivery Drivers's	Signature
Special Instructions Customer ref Deliver before Deliver to	Bioemhol'- DBAR Time 18:00 Date 19 Apr 2018 Department of Economic, Small Business Dor Street, Bioemfontein	velopmont, 3rd Floor, 11	3 St Andrews 3419064
		ia iline Company TH MBCA	
		NG SYST	NAMES AND ADDRESS OF A DESCRIPTION OF A

Contact us - Tal: 0801 MDS(007) 000 | Enrail: support@collivery.co.za



CORRESPONDENCE WITH THE DEPARTMENT OF PUBLIC WORKS AND INFRASTRUCTURE ON THE 19TH OF APRIL 2018

Ref No.: FS 30/5/1/3/2/1/ MR



19 April 2017 Tel: 051 405 4692

Department of Public Works and Infrastructure Cnr Markgraaf & St Andrew's Streets Bloemfontein 9301

Attention: Mr Mwseoke

Dear Sir

RE: DRAFT SCOPING REPORT SUBMITTED IN SUPPORT OF THE ENVIRONMENTAL AUTHORIZATION LODGED IN RESPECT OF THE REMAINING EXTENT OF THE FARM BLOEMHOF 14, PARYS, WHICH FALLS IN THE NGWATHE LOCAL MUNICIPALITY IN THE PARYS ADMINISTRATIVE DISTRICT, FREE STATE PROVINCE.

The Draft Scoping Report in terms of NEMA for the mining of 25.4 ha of aggregate on the remaining extent of the farm Bloemhof 14, Parys, which falls in the Ngwathe Local Municipality in the Parys administrative district, Free State Province is now available for your perusal. A copy of the document can be obtained from Greenmined upon request or downloaded from the website at www.greenmined.com.

Should you be interested your comments are kindly requested on this report. A thirty-day commenting period, ending on 21 May 2018, will be allowed for comments. Your comments must be in writing and can be submitted via facsimile, e-mail and/or mail. Please do not hesitate to contact us in the event of any uncertainties and please ensure that your contact details are included with your comments.

the goal isn't to live forever, it is to protect a planet that will

E 5 0 ↑ ↓ ∓ Bloemhof MR DSR - Infrastructure - Message (HTML)										
File Message Q Tell me what you want to do										
🕞 Ignore 🗙 📿 🎑 🔂 🖬 Meeting	[™]									
Sunk - Delete Reply Reply Forward I More -	Move Mark Categorize Follow Translate Zoom Zoom									
Delete Respond	Move Tags Tag Editing Zoom	~								
Greenmined Admin hodoffice@fsworks.	.gov.za'	🛛 1 Thu 04/19								
Bloemhof MR DSR - Infrastructure		~								
DSR Notice.pdf bytes										
										
Good day										
RE: DRAFT SCOPING REPORT SUBMITTE	D IN SUPPORT OF THE ENVIRONMENTAL AUTHORIZATION LODGED	IN RESPECT OF THE								
REMAINING EXTENT OF THE FARM BLOEM	HOF 14, PARYS, WHICH FALLS IN THE NGWATHE LOCAL MUNICIPA	LITY IN THE PARYS								
ADMINISTRATIVE DISTRICT, FREE STATE PR	ROVINCE.									
Please find attached notification that the Draft Sco	oping Report in terms of NEMA for the mining of 25.4 ha of aggregate on the	remaining extent of the								
	he Local Municipality in the Parys administrative district, Free State Province is	-								
perusal. A copy of the document can be obtained	from Greenmined upon request or downloaded from the website at www.gree	enmined.com.								
Kind Regards/Vriendelike Groete										
Project Administartor Marlene Lingenfelder										
· · · · · · · · · · · · · · · · · · ·	·	•								

File								<u></u> 五 —	C	×
X Delete	Forward More	Move • Rules •	Mark Categorize Follow Unread • Up •	✓ Find Elated ▼ Select ▼	Zoom					
Delete	Respond	Move	Tags	Find	Zoom					~
From To Subjec										
hode	ffice@fsworks.c	<u>IOV.Za</u>	ivered to the followin	.a Lecihiqur	5.					

CORRESPONDENCE WITH THE DEPARTMENT OF AGRICULTURE AND RURAL DEVELOPMENT ON THE 19TH OF APRIL 2018

Ref No.: FS 30/5/1/3/2/1/ MR



19 April 2017

Department of Agriculture and Rural Development Gielie Joubert street Glen 9360

Tel: 051 861 8509

Mr Mbana Peter Thabethe

Dear Sir

RE: DRAFT SCOPING REPORT SUBMITTED IN SUPPORT OF THE ENVIRONMENTAL AUTHORIZATION LODGED IN RESPECT OF THE REMAINING EXTENT OF THE FARM BLOEMHOF 14, PARYS, WHICH FALLS IN THE NGWATHE LOCAL MUNICIPALITY IN THE PARYS ADMINISTRATIVE DISTRICT, FREE STATE PROVINCE.

The Draft Scoping Report in terms of NEMA for the mining of 25.4 ha of aggregate on the remaining extent of the farm Bloemhof 14, Parys, which falls in the Ngwathe Local Municipality in the Parys administrative district, Free State Province is now available for your perusal. A copy of the document can be obtained from Greenmined upon request or downloaded from the website at www.greenmined.com.

Should you be interested your comments are kindly requested on this report. A thirty-day commenting period, ending on 21 May 2018, will be allowed for comments. Your comments must be in writing and can be submitted via facsimile, e-mail and/or mail. Please do not hesitate to contact us in the event of any uncertainties and please ensure that your contact details are included with your comments.

the goal isn't to live forever, it is to protect a planet that will

🖬 🕤 🗇 🖣 = 🛛 Bloemhof MR DSR - DOA - Message (HTML) 🗔 🗕 🗖										
File Message Q Tell me what you want to do.										
Ignore Ignore <td>Move Move</td> <td><u>,</u></td>	Move Move	<u>,</u>								
Delete Respond		0 1 Thu 04/19								
Bloemhof MR DSR - DOA	agric.za	© 1 110 04/19								
DSR Notice.pdf										
0 bytes										
Good day RE: DRAFT SCOPING REPORT SUBMITTED IN SUPPORT OF THE ENVIRONMENTAL AUTHORIZATION LODGED IN RESPECT OF THE REMAINING EXTENT OF THE FARM BLOEMHOF 14, PARYS, WHICH FALLS IN THE NGWATHE LOCAL MUNICIPALITY IN THE PARYS ADMINISTRATIVE DISTRICT, FREE STATE PROVINCE.										
Please find attached notification that the Draft Scoping Report in terms of NEMA for the mining of 25.4 ha of aggregate on the remaining extent of the farm Bloemhof 14, Parys, which falls in the Ngwathe Local Municipality in the Parys administrative district, Free State Province is now available for your perusal. A copy of the document can be obtained from Greenmined upon request or downloaded from the website at <u>www.greenmined.com</u> .										
Kind Regards/Vriendelike Groete Project Administartor Marlene Lingenfelder		Y								

⊟ 5 File	ර් ↑ ↓ Report	Ŧ	Read: Bloemhof MR DSR - DOA - Report				? 📧	- 🗆 ×
X Delete	Forward More	Move - Rules -	Mark Categorize Follow Unread	✓ Find Related ▼ Select ▼	Zoom			
Delete From To Subject	rom pa.hodagric <pa.hodagric@fs.agric.za> Sent Fr</pa.hodagric@fs.agric.za>							4/20 11:25 AM
To: Sub Ser		11:04:37 AM (R - DOA (UTC+02:00) Harare, Pretoi 8 AM (UTC+02:00) Harare,					

CORRESPONDENCE WITH THE DEPARTMENT OF LABOUR ON THE 19TH OF APRIL 2018

environ et a

Ref No.: FS 30/5/1/3/2/1/ MR

19 April 2017

Department of Labour Laboria House 43 Maitland Street Bloemfontein 9301

Tel: 051 534 3789

Mr Nomfundo Douwjack

Dear Sir

RE: DRAFT SCOPING REPORT SUBMITTED IN SUPPORT OF THE ENVIRONMENTAL AUTHORIZATION LODGED IN RESPECT OF THE REMAINING EXTENT OF THE FARM BLOEMHOF 14, PARYS, WHICH FALLS IN THE NGWATHE LOCAL MUNICIPALITY IN THE PARYS ADMINISTRATIVE DISTRICT, FREE STATE PROVINCE.

The Draft Scoping Report in terms of NEMA for the mining of 25.4 ha of aggregate on the remaining extent of the farm Bloemhof 14, Parys, which falls in the Ngwathe Local Municipality in the Parys administrative district, Free State Province is now available for your perusal. A copy of the document can be obtained from Greenmined upon request or downloaded from the website at www.greenmined.com.

Should you be interested your comments are kindly requested on this report. A thirty-day commenting period, ending on 21 May 2018, will be allowed for comments. Your comments must be in writing and can be submitted via facsimile, e-mail and/or mail. Please do not hesitate to contact us in the event of any uncertainties and please ensure that your contact details are included with your comments.

the goal isn't to live forever, it is to protect a planet that will

E ∽ ^{(J} ↑ ↓ ₹ Bloemhof MR DSR - DOL - Message (HTML)										
File Message Q Tell me what you want to do.	n									
🕞 Ignore 🗙 🎑 🎑 🖳 Meeting										
So Junk - Delete Reply Reply Forward I More -	Move PActions → Upread → Up → Zoom									
Delete Respond	Move Tags Fi Editing Zoom	~								
Greenmined Admin 'nomfundo.douwj	iack@labour.gov.za'	🛛 1 Thu 04/19								
Bloemhof MR DSR - DOL		~								
DSR Notice.pdf bytes										
Good day										
RE: DRAFT SCOPING REPORT SUBMIT	TED IN SUPPORT OF THE ENVIRONMENTAL AUTHORIZATION LODGED	IN RESPECT OF THE								
REMAINING EXTENT OF THE FARM BLOE	MHOF 14, PARYS, WHICH FALLS IN THE NGWATHE LOCAL MUNICIPA	ALITY IN THE PARYS								
ADMINISTRATIVE DISTRICT, FREE STATE	PROVINCE.									
Please find attached notification that the Draft \$	Scoping Report in terms of NEMA for the mining of 25.4 ha of aggregate on the	remaining extent of the								
	athe Local Municipality in the Parys administrative district, Free State Province is	-								
perusal. A copy of the document can be obtained	ed from Greenmined upon request or downloaded from the website at www.gree	enmined.com.								
Kind Regards/Vriendelike Groete										
Project Administartor Marlene Lingenfelder										
· · · · · · · · · · · · · · · · · · ·		¥								

E 5	금 등 전 수 부 후 Delivered: Bloemhof MR DSR - DOL - Report File Report				?	Ā	-		×					
X Delete	Forward N	Aore	Move ▼ E Rules ▼ C OneNote	Mark Unread	Categorize Follow	✓ Find Image: Provide the matrix of the field of the matrix of the field of the matrix of the field of the fiel	Q Zoom							
Delete	Respon	d	Move		Tags	Find	Zoom							~
From To Subject								t Thu	2018/04	1/19 0)3:14	PM		
nomf	undo.douwj	jack@l	labour.gov.za		to the followin									

CORRESPONDENCE WITH THE DEPARTMENT OF POLICE, ROADS AND TRANSPORT ON THE 19TH OF APRIL 2018

Ref No.: FS 30/5/1/3/2/1/ MR



Department of Police, Roads and Transport P O Box 119 Bloemfontein 9300 19 April 2017 051 409 8737

Attention: Mr SS Mtakati Dear Sir

REMAINING EXTENT OF THE FARM BLOEMHOF 14, PARYS, WHICH FALLS IN THE NGWATHE LOCAL MUNICIPALITY IN THE PARYS ADMINISTRATIVE DISTRICT, FREE STATE PROVINCE.

The Draft Scoping Report in terms of NEMA for the mining of 25.4 ha of aggregate on the remaining extent of the farm Bloemhof 14, Parys, which falls in the Ngwathe Local Municipality in the Parys administrative district, Free State Province is now available for your perusal. A copy of the document can be obtained from Greenmined upon request or downloaded from the website at www.greenmined.com.

Should you be interested your comments are kindly requested on this report. A thirty-day commenting period, ending on 21 May 2018, will be allowed for comments. Your comments must be in writing and can be submitted via facsimile, e-mail and/or mail. Please do not hesitate to contact us in the event of any uncertainties and please ensure that your contact details are included with your comments.

the goal isn't to live forever, it is to protect a planet that will

⊟ਿਤਿੰ∩ੇ∳∓	Bloemhof MR DSR - Transport - Message (HTML)								
File Message 🛛 Tell me what you want to do									
Reply Reply All Forward Im More ▼	PActions Vinread Vince Up Vince Select Vince								
Delete Respond	Move Tags Fa Editing Zoom	^							
	v.za'	🕘 1 🛛 Thu 04/19							
Bloemhof MR DSR - Transport		~							
DSR Notice.pdf bytes									
Good day RE: DRAFT SCOPING REPORT SUBMITTED IN SUPPORT OF THE ENVIRONMENTAL AUTHORIZATION LODGED IN RESPECT OF THE REMAINING EXTENT OF THE FARM BLOEMHOF 14, PARYS, WHICH FALLS IN THE NGWATHE LOCAL MUNICIPALITY IN THE PARYS ADMINISTRATIVE DISTRICT, FREE STATE PROVINCE.									
Please find attached notification that the Draft Scoping Report in terms of NEMA for the mining of 25.4 ha of aggregate on the remaining extent of the farm Bloemhof 14, Parys, which falls in the Ngwathe Local Municipality in the Parys administrative district, Free State Province is now available for your perusal. A copy of the document can be obtained from Greenmined upon request or downloaded from the website at <u>www.greenmined.com</u> .									
Kind Regards/Vriendelike Groete Project Administartor Marlene Lingenfelder		V							

E 5								- E		×
X Delete	Forward More	Move • E Rules •	Mark Categorize Follow Unread • Up •	P Find Related ▼ Select ▼	Zoom					
Delete	Respond	Move	Tags	Find	Zoom					~
From To Subject								.0 PM		
	otsom@freetrans	-	ort							

CORRESPONDENCE WITH THE DEPARTMENT OF WATER & SANITATION ON THE 19TH OF APRIL 2018

Ref No.: FS 30/5/1/3/2/1/ MR



19 April 2017

Tel: 051 405 9000

Department of Water Affairs & Sanitation C/O East Burger & Charlotte Maxeke Street Bloemplaza 2nd Floor 9300

Mr TP Ntili

Dear Sir

RE: DRAFT SCOPING REPORT SUBMITTED IN SUPPORT OF THE ENVIRONMENTAL AUTHORIZATION LODGED IN RESPECT OF THE REMAINING EXTENT OF THE FARM BLOEMHOF 14, PARYS, WHICH FALLS IN THE NGWATHE LOCAL MUNICIPALITY IN THE PARYS ADMINISTRATIVE DISTRICT, FREE STATE PROVINCE.

The Draft Scoping Report in terms of NEMA for the mining of 25.4 ha of aggregate on the remaining extent of the farm Bloemhof 14, Parys, which falls in the Ngwathe Local Municipality in the Parys administrative district, Free State Province is now available for your perusal. A copy of the document can be obtained from Greenmined upon request or downloaded from the website at www.greenmined.com.

Should you be interested your comments are kindly requested on this report. A thirty-day commenting period, ending on 21 May 2018, will be allowed for comments. Your comments must be in writing and can be submitted via facsimile, e-mail and/or mail. Please do not hesitate to contact us in the event of any uncertainties and please ensure that your contact details are included with your comments.

the goal isn't to live forever, it is to protect a planet that will

🗄 S ଓ 🔶 🗸 🕫	FW:	Bloemhof MR DSR - DWS - Message	(HTML)	团 – □ ×					
File Message	Tell me what you want to do								
Grignore X Solution Delete Reply	Reply Forward	ules - neNote ctions - Mark Categorize Follow Unread - Up -	Translate ↓ Translate	1					
Delete	Respond Mov	Tags	Editing Zoom	1 A					
Greenmined Admin 'ntilit@dws.gov.za'; 'BlairV@dws.gov.za'; 'JansevanN@dws.gov.za'; 'MgwambaniM@dws.gov.za'; 'GroblerW@dws.gov.za' • 🕅 1 Thu 04/19									
DSR Notice.pdf	•								
	VING REPORT SUBMITTED IN SUF T OF THE FARM BLOEMHOF 14,								
	STRICT, FREE STATE PROVINCE.	ARTS, WHICH FALLS IN		INICIPALITY IN THE PARTS					
Please find attached notification that the Draft Scoping Report in terms of NEMA for the mining of 25.4 ha of aggregate on the remaining extent of the farm Bloemhof 14, Parys, which falls in the Ngwathe Local Municipality in the Parys administrative district, Free State Province is now available for your perusal. A copy of the document can be obtained from Greenmined upon request or downloaded from the website at www.greenmined.com .									
Kind Regards/Vriendeli Project Administartor Marlene Lingenfelder	e Groete			¥					

File Report	S O ↑ ↓ ₹ Delivered: Bloemhof MR DSR - DWS - Report File Report							□ ×
Delete Forward More	Move ▼ E Rules ▼ M OneNote	Mark Categorize Follow	✓ Find Related ▼ Select ▼	Zoom				
Delete Respond	Move	Tags	Find	Zoom				~
To Greenmined Admin								
Your message har ntilit@dws.gov.za BlairV@dws.gov.za JansevanN@dws.gov.z MgwambaniM@dws.gov.za GroblerW@dws.gov.za Subject: FW: Bloemhof	<u>a</u> <u>w.za</u>	vered to the followin	g recipients	S:				

CORRESPONDENCE WITH THE NGWATHE LOCAL MUNICIPALITY ON THE 19TH OF APRIL 2018

Ref No.: FS 30/5/1/3/2/1/ MR



19 April 2017

Tel: 056 816 2700

Ngwathe Local Munipality Liebenburg Street Parys 9585

Attention: Mr Pule Tshekedi

Dear Sir

RE: DRAFT SCOPING REPORT SUBMITTED IN SUPPORT OF THE ENVIRONMENTAL AUTHORIZATION LODGED IN RESPECT OF THE REMAINING EXTENT OF THE FARM BLOEMHOF 14, PARYS, WHICH FALLS IN THE NGWATHE LOCAL MUNICIPALITY IN THE PARYS ADMINISTRATIVE DISTRICT, FREE STATE PROVINCE.

The Draft Scoping Report in terms of NEMA for the mining of 25.4 ha of aggregate on the remaining extent of the farm Bloemhof 14, Parys, which falls in the Ngwathe Local Municipality in the Parys administrative district, Free State Province is now available for your perusal. A copy of the document can be obtained from Greenmined upon request or downloaded from the website at www.greenmined.com.

Should you be interested your comments are kindly requested on this report. A thirty-day commenting period, ending on 21 May 2018, will be allowed for comments. Your comments must be in writing and can be submitted via facsimile, e-mail and/or mail. Please do not hesitate to contact us in the event of any uncertainties and please ensure that your contact details are included with your comments.

the goal isn't to live forever, it is to protect a planet that will

ਙਿਤਿਰਾ↑↓∓	al S O ↑ ↓ ∓ Bloemhof MR DSR - NLM - Message (HTML)										
File Message Q Tell me what you want to do.											
Ignore Image: Constraint of the second sec	Image: Second										
Greenmined Admin 'jordaanr@ngwathe.co.za'; 'magautal@ngwathe.co.za' -											
Bloemhof MR DSR - NLM											
Vou forwarded this message on 2018/04/19 03:29 PM.		× .									
DSR Notice.pdf 0 bytes											
		<u> </u>									
Good day											
RE: DRAFT SCOPING REPORT SUBMIT	ED IN SUPPORT OF THE ENVIRONMENTAL AUTHORIZATION LODGE	D IN RESPECT OF THE									
	MHOF 14, PARYS, WHICH FALLS IN THE NGWATHE LOCAL MUNICI	PALITY IN THE PARYS									
ADMINISTRATIVE DISTRICT, FREE STATE F	ROVINCE.										
Please find attached notification that the Draft S	Scoping Report in terms of NEMA for the mining of 25.4 ha of aggregate on the	he remaining extent of the									
, ,, ,	athe Local Municipality in the Parys administrative district, Free State Province	,									
perusal. A copy of the document can be obtained	ed from Greenmined upon request or downloaded from the website at www.gr	reenmined.com.									
Kind Regards/Vriendelike Groete											
Project Administartor Marlene Lingenfelder		¥									

E 5	ර ↑ ↓ Report	Ŧ		Delivered: Bloen	nhof MR DSR - NLM - Report		? 🗷 –	□ ×
X Delete	Forward More	Move - Rules - OneNote	Mark Categorize Follow Unread • Up •	P Find Related ▼ Select ▼	Zoom			
Delete	Respond	Move	Tags	Find	Zoom			~
From To Subject	Mail Delivery Syste Greenmined Admin Delivered: Bloemi		n@www.smtpcorp.com>			Sent	Thu 2018/04/19	9 03:16 PM
jorda: <u>maga</u>	r message ha	<u>.za</u> 0.za	ivered to the followin	g recipients	5:			

CORRESPONDENCE WITH THE NGWATHE LOCAL MUNICIPALITY WARD 8 ON THE 19TH OF APRIL 2018

Ref No.: FS 30/5/1/3/2/1/ MR



19 April 2017 Tel: 078 362 7683

Ngwathe Local Munipality Ward 8 Liebenburg Street Parys 9585

Attention: Councillor SM Gobidolo

Dear Sir

RE: DRAFT SCOPING REPORT SUBMITTED IN SUPPORT OF THE ENVIRONMENTAL AUTHORIZATION LODGED IN RESPECT OF THE REMAINING EXTENT OF THE FARM BLOEMHOF 14, PARYS, WHICH FALLS IN THE NGWATHE LOCAL MUNICIPALITY IN THE PARYS ADMINISTRATIVE DISTRICT, FREE STATE PROVINCE.

The Draft Scoping Report in terms of NEMA for the mining of 25.4 ha of aggregate on the remaining extent of the farm Bloemhof 14, Parys, which falls in the Ngwathe Local Municipality in the Parys administrative district, Free State Province is now available for your perusal. A copy of the document can be obtained from Greenmined upon request or downloaded from the website at www.greenmined.com.

Should you be interested your comments are kindly requested on this report. A thirty-day commenting period, ending on 21 May 2018, will be allowed for comments. Your comments must be in writing and can be submitted via facsimile, e-mail and/or mail. Please do not hesitate to contact us in the event of any uncertainties and please ensure that your contact details are included with your comments.

the goal isn't to live forever, it is to protect a planet that will

E 5 ♂ ↑ ↓ = Bloemhof MR DSR - Ward - Message (HTML)									
File Message Q Tell me what you want to do									
Ignore Ignore Junk + Delete Delete Reply Respond	Image: Release with the second sec								
sond		0							
Greenmined Admin 'dlr.gobidolom@ngwathe.co.za' () 1 Thu 04/19 Bloemhof MR DSR - Ward									
DSR Notice.pdf 0 bytes									
ADMINISTRATIVE DISTRICT, FREE STATE F	MHOF 14, PARYS, WHICH FALLS IN THE NGWATHE LOCAL MUNICIP PROVINCE.	ALITY IN THE PARYS							
Please find attached notification that the Draft Scoping Report in terms of NEMA for the mining of 25.4 ha of aggregate on the remaining extent of the farm Bloemhof 14, Parys, which falls in the Ngwathe Local Municipality in the Parys administrative district, Free State Province is now available for your perusal. A copy of the document can be obtained from Greenmined upon request or downloaded from the website at www.greenmined.com .									
Kind Regards/Vriendelike Groete Project Administartor Marlene Lingenfelder		¥							

E 5 File	O ↑ ↓ ∓ Delivered: Bloemhof MR DSR - Ward - Report						?	Æ	-	×				
X Delete	Forward	More	Move - Rules - MoneNote	Mark Unread	Categorize Follow	✓ Find ind Related ▼ is Select ▼	Zoom							
Delete	Respo	nd	Move		Tags	Find	Zoom							~
From To Subject														
<u>cllr.g</u>	obidolom@	ongwat		ivered.	to the followin	g recipient	5.							

CORRESPONDENCE WITH THE FEZILE DABI DISTRICT MUNICIPALITY ON THE 19TH OF APRIL 2018

Ref No.: FS 30/5/1/3/2/1/ MR



19 April 2017 Tel: 016 970 8600

Fezile Dabi District Municiaplity John Vorster Road Sasolburg 1947

Ms LM Molibeli

Dear Madam

RE: DRAFT SCOPING REPORT SUBMITTED IN SUPPORT OF THE ENVIRONMENTAL AUTHORIZATION LODGED IN RESPECT OF THE REMAINING EXTENT OF THE FARM BLOEMHOF 14, PARYS, WHICH FALLS IN THE NGWATHE LOCAL MUNICIPALITY IN THE PARYS ADMINISTRATIVE DISTRICT, FREE STATE PROVINCE.

The Draft Scoping Report in terms of NEMA for the mining of 25.4 ha of aggregate on the remaining extent of the farm Bloemhof 14, Parys, which falls in the Ngwathe Local Municipality in the Parys administrative district, Free State Province is now available for your perusal. A copy of the document can be obtained from Greenmined upon request or downloaded from the website at <u>www.greenmined.com</u>.

Should you be interested your comments are kindly requested on this report. A thirty-day commenting period, ending on 21 May 2018, will be allowed for comments. Your comments must be in writing and can be submitted via facsimile, e-mail and/or mail. Please do not hesitate to contact us in the event of any uncertainties and please ensure that your contact details are included with your comments.

the goal isn't to live forever, it is to protect a planet that will

금 🕤 ♂ ↑ ↓ ÷ Bloemhof MR DSR - FDDM - Message (HTML) 団 🗖 🗕 🗖 🗙										
File Message Q Tell me what you want to do.										
Relignore X	📔 🖥 Rules - 🕞 🔛 🕨 🎼 🌔 a 🏭 🔍									
So Junk - Delete Reply Reply Forward More -	Move → Actions → Unread → Up → Select → Zoom									
Delete Respond	Move Tags Fi Editing Zoom	^								
Greenmined Admin lindim@feziledabi	.gov.za'	🕘 1 Thu 04/19								
Bloemhof MR DSR - FDDM		~								
DSR Notice.pdf bytes										
		A								
Good day										
RE: DRAFT SCOPING REPORT SUBMIT	TED IN SUPPORT OF THE ENVIRONMENTAL AUTHORIZATION LODGED	IN RESPECT OF THE								
	MHOF 14, PARYS, WHICH FALLS IN THE NGWATHE LOCAL MUNICIPA									
ADMINISTRATIVE DISTRICT, FREE STATE	PROVINCE.									
Please find attached notification that the Draft \$	Scoping Report in terms of NEMA for the mining of 25.4 ha of aggregate on the	remaining extent of the								
	athe Local Municipality in the Parys administrative district, Free State Province									
perusal. A copy of the document can be obtained	ed from Greenmined upon request or downloaded from the website at www.gre	enmined.com.								
Kind Regards/Vriendelike Groete										
Project Administartor Marlene Lingenfelder										
		•								

CORRESPONDENCE WITH ESKOM ON THE 19TH OF APRIL 2018



Ref No.: FS 30/5/1/3/2/1/ MR

19 April 2017

Eskom 120 Henry Street City Centre, Bloemfontein 9301

Tel: 0514045759

Mr Earl Craig Daniels

Dear Sir

RE: DRAFT SCOPING REPORT SUBMITTED IN SUPPORT OF THE ENVIRONMENTAL AUTHORIZATION LODGED IN RESPECT OF THE REMAINING EXTENT OF THE FARM BLOEMHOF 14, PARYS, WHICH FALLS IN THE NGWATHE LOCAL MUNICIPALITY IN THE PARYS ADMINISTRATIVE DISTRICT, FREE STATE PROVINCE.

The Draft Scoping Report in terms of NEMA for the mining of 25.4 ha of aggregate on the remaining extent of the farm Bloemhof 14, Parys, which falls in the Ngwathe Local Municipality in the Parys administrative district, Free State Province is now available for your perusal. A copy of the document can be obtained from Greenmined upon request or downloaded from the website at www.greenmined.com.

Should you be interested your comments are kindly requested on this report. A thirty-day commenting period, ending on 21 May 2018, will be allowed for comments. Your comments must be in writing and can be submitted via facsimile, e-mail and/or mail. Please do not hesitate to contact us in the event of any uncertainties and please ensure that your contact details are included with your comments.

the goal isn't to live forever, it is to protect a planet that will

E 5 O ↑ ↓ 7 Bloemhof MR DSR - ESkom - Message (HTML)										
File Message Q Tell me what you want to do										
Ignore Ignore <td>Image: Rules * Image: Rules</td> <td>^</td>	Image: Rules * Image: Rules	^								
send	o.za'; 'Phindi.Rapudunqoane@eskom.co.za' +	0 1 Thu 04/19								
Bloemhof MR DSR - ESkom	Bloembof MR DSR - ESkom									
		~								
DSR Notice.pdf bytes										
REMAINING EXTENT OF THE FARM BLOEN ADMINISTRATIVE DISTRICT, FREE STATE PR	ED IN SUPPORT OF THE ENVIRONMENTAL AUTHORIZATION LODGED MHOF 14, PARYS, WHICH FALLS IN THE NGWATHE LOCAL MUNICIP ROVINCE.	ALITY IN THE PARYS								
farm Bloemhof 14, Parys, which falls in the Ngwa perusal. A copy of the document can be obtained Kind Regards/Vriendelike Groete Project Administartor	the Local Municipality in the Parys administrative district, Free State Province difference of the state of t	is now available for your								
Marlene Lingenfelder 		T								

	5 (5 † 4	÷		l	Delivered: Bloem	hof MR D	DSR - ESkom - Report		? क	- 1	×
File	Report										
X Delete	Forward More	Move • Rules •	Mark Catego		P Find ■ Related ▼ B Select ▼	Zoom					
Delete	Respond	Move	Tag		Find	Zoom					~
From	Mail Delivery Syste		n@mail1.exim.smt	pcorp.com>				Sent	Thu 2018	/04/19 03	3:21 PM
To Subject	o Greenmined Admin ubject Delivered: Bloemhof MR DSR - ESkom										
danie	r message ha	1		ə followin	g recipient	5:					

8 S	v Q ↓ ↑	÷		Delivered: Bloen	nhof MR DS	SR - ESkom - Report			? 📧	i —		×
File	Report											
X Delete	Forward More	Move • E Rules •	Mark Categorize Follo Unread • Up •		Zoom							
Delete	Respond	Move	Tags	Find	Zoom							~
From			on@mail1.exim.smtpcorp.com>					Sent	Thu 201	.8/04/19	9 03:20	6 PM
To Subject	Greenmined Admin Delivered: Bloem		kom									
You	r message ha	as been deli	ivered to the follow	ing recipient	S:							
Phind	li.Rapudungoane	@eskom.co.za	1									
Subic	ect: Bloemhof MF	DSR - ESkom										
Subje	CL. DIDEITITOI MP	CDSK - ESKOIII	1									

RESPONSE RECEIVED FROM ESKOM ON THE 3RD OF MAY 2018

E ← ⑦ ↑ ↓ ÷ RE: Bloemhof MR DSR - ESkom - Message (HTML)										
File Messag	e 🛛 🖓 Tell me what	you want to do								
Grignore X So Junk ▼ Delete	Reply Reply Forwa	Meeting Move	💼 Rules → 🔊 OneNote 🖹 Actions →	Mark Categorize	Follow Up •	Zoom				
Delete	Respon	d l	Move	Tags	ra Editi	ng Zoom 🔺				
Rene De Bruin <dbruiner@eskom.co.za> on behalf of Land Development <lanc <b="">36 1 - 1 3 2018/05/03 RE: Bloemhof MR DSR - ESkom</lanc></dbruiner@eskom.co.za>										
Tou forwarded to	nis message on 2018/05	/08 09:20 AIVI.				~				
DSR Notice. 0 bytes	odf 🔹	Greenmined Environn 0 bytes	n 🔹 🔽	Greenmined Enviror 0 bytes	ım 🕌					
Good afternoon										
Please find my c	omments regarding	our rights, however Ea	rl Daniels will	comment on the E	nvironmental asp	pects				
Kind Regards										
Rene Rene de Bruin	Rene Dese de Bruin									
Land Development Technologist FSOU										
Tel: 051-404 2467										
Cell: 082 087 86										
Fax: 086 539 033	36					•				



Greenmined Environmental Private Bag X15 Somerset West 7129

Date: 3 May 2018 Enquiries: R. de Bruin Tel: 051-404 2467 E-mail: dbruiner@eskom.co.za

Attention: Yolandie Coetzee

Your Ref: FS 30/5/1/3/2/1/MR Our Ref: Greenmined Environmental

Dear Sir / Madam

DRAFT SCOPING REPORT SUBMITTED IN SUPPORT OF THE ENVIRONMENTAL AUTHORIZATION LODGED IN RESPECT OF THE REMAINING EXTENT OF THE FARM BLOEMHOF 14, PARYS, WHICH FALLS IN THE NGWATHE LOCAL MUNICIPALITY IN THE PARYS ADMINISTRATIVE DISTRICT, FREE STATE PROVINCE

Your letter and mail dated 19 April 2018 regarding above mentioned project hereby refers. As per the attached sketch, Eskom's network is affected, however Distribution (Dx) will raise no objection to the proposed works, as long as you adhere to Eskom's conditions and treat the powerlines as live at all times.

The lines affected are :

• 2 X Parys Rural - TVL 11kV

Please find Eskom's conditions which must always be respected when working near or closer to our services:

- 1. Eskom Dx shall at all times retain unobstructed access to and egress from its servitudes.
- 2. Eskom Dx's consent does not relieve the applicant from obtaining the necessary statutory, land owner or municipal approvals.
- 3. The applicant will adhere to all relevant environmental legislation. Any cost incurred by Eskom Dx as a result of non-compliance will be charged to the applicant.
- 4. No drilling shall take place within 11 metres from any Eskom Dx power line structure,
- 5. All work within Eskom Dx's servitude areas shall comply with the relevant Eskom earthing standards in force at the time.
- 6. If Eskom Dx has to incur any expenditure in order to comply with statutory clearances or other regulations as a result of the applicant's activities or because of the presence of his equipment or installation within the servitude area, the applicant shall pay such costs to Eskom Dx on demand.

Free State Operating Unit Land Development 120 Henry Street Bloemfontein P.O. Box 356 Bloemfontein 9300 SA Tel +27 51 404 2013 Fax +27 51 404 2972 www.eskom.co.za

- 7. The use of explosives of any type within 500metres of Eskom Dx's services shall only occur with Eskom Dx's prior written permission. If such permission is granted the applicant must give at least fourteen working days prior notice of the commencement of blasting. This allows time for arrangements to be made for supervision and/or precautionary instructions to be issued in terms of the blasting process. If blasting becomes necessary, application in this regard should be made separately.
- Changes in ground level may not infringe statutory ground to conductor clearances or statutory visibility clearances. After any changes in ground level, the surface shall be rehabilitated and stabilised so as to prevent erosion. The measures taken shall be to Eskom Dx's requirements.
- 9. Eskom Dx shall not be liable for the death of or injury to any person or for the loss of or damage to any property whether as a result of the encroachment or of the use of the servitude area by the applicant, his/her agent, contractors, employees, successors in title, and assigns. The applicant indemnifies Eskom Dx against loss, claims or damages including claims pertaining to consequential damages by third parties and whether as a result of damage to or interruption of or interference with Eskom Dx's services or apparatus or otherwise. Eskom Dx will not be held responsible for damage to the applicant's equipment.
- 10. No mechanical equipment, including mechanical excavators or high lifting machinery, shall be used in the vicinity of Eskom Dx's apparatus and/or services, without prior written permission having been granted by Eskom. If such permission is granted the applicant must give at least seven working days prior notice of the commencement of work. This allows time for arrangements to be made for supervision and/or precoautionary instructions to be issued by the relevant Technical Service Centre.
- No work shall commence unless Eskom Dx has received the applicant's written acceptance of the conditions specified in the letter of consent and/or permit.
- 12. Eskom Dx's rights and duties in the servitude shall be accepted as having prior right at all times and shall not be obstructed or interfered with. Note: Where an electrical outage is required, at least fourteen work days are required to arrange same.
- 13. Under no circumstances shall rubble, earth or other material be dumped within the servitude area. The applicant shall maintain the area concerned to Eskom Dx's satisfaction. The applicant shall be liable to Eskom Dx for the cost of any remedial action which has to be carried out by Eskom Dx.
- 14. The clearances between Eskom Dx's live electrical equipment and the proposed construction work shall be observed as stipulated by Regulation 16 of the Electrical Machinery Regulations of the Occupational Health and Safety Act, 1993 (Act 85 of 1993).
- Eskom shall be regarded electrically live and therefore dangerous at all times.
- 16. In spite of the restrictions stipulated by Regulation 15 of the Electrical Machinery Regulations of the Occupational Health and Safety Act, 1993 (Act 85 of 1993), as additional safety precaution, Eskom Dx will not approve the erection of houses or structures occupied or frequented by human beings under the power lines or within the servitude area.
- Eskom Dx may stipulate any additional requirements to illuminate any possible exposure to Customers or Public to coming into contact or be exposed to any dangers to Eskom plant.
- It is required of the applicant to familiarise him/herself with all safety hazards related to Electrical plant.

Should the applicant or his/her contractor damage any of Eskom's services during execution of any work whatsoever, the incident must be reported to Eskom's Technical service centre, Trompie Terblanohe @ 058-819 1082 or 082 8951 041 Immediately. The same person must be contacted before commencement of the project as well.

For the re-location of any Eskom's services, our customer service centre should be contacted on 061-404 2211.

The above conditions should be accepted in writing before any work within Eskom Services commences and the Technical service centre must be informed of the future activities...

For any further information please contact the writer at the above mentioned telephone number.

Yours sincerely

Helmin

R de Bruin For Land Development Manager



RESPONSE SEND TO ESKOM ON THE 12TH OF JUNE 2018

From: Yolandie Coetzee
Sent: Tuesday, June 12, 2018 2:17 PM
To: dBruinER@eskom.co.za
Cc: Greenmined Admin <admin@greenmined.co.za>; Lloyd Barnes <Lloyd.B@greenmined.co.za>
Subject: RE: Bloemhof MR DSR - ESkom

Good Afternoon Rene,

Thank you for your comments regarding the Bloemhof MR DSR.

Eskom will be notified if any work is to proceed within the Eskom 11m restriction area.

Kind Regards / Vriendelike Groete

Yolandie Coetzee Environmental Consultant



Tel: 011 966 4390 Cell: 082 734 5113 Fax: 086 546 0579

Physical: 93/94 Maple Street, Pomona, Kempton Park, 1619 Postal: Postnet Suite 62, Private Bag X15, Somerset West, 7129

"the goal isn't to live forever, it is to protect a planet that will"

Let Greenmined Environmental help you with your business debt to planet earth.



CORRESPONDENCE WITH SANRAL ON THE 19TH OF APRIL 2018



Ref No.: FS 30/5/1/3/2/1/ MR

19 April 2017

Tel: 033 392 8100

SANRAL Regional Offices 58 van Eck Place Mkondeni Pietermaritzburg 3201

Attention: Me Judy Marx

Dear Madam

RE: DRAFT SCOPING REPORT SUBMITTED IN SUPPORT OF THE ENVIRONMENTAL AUTHORIZATION LODGED IN RESPECT OF THE REMAINING EXTENT OF THE FARM BLOEMHOF 14, PARYS, WHICH FALLS IN THE NGWATHE LOCAL MUNICIPALITY IN THE PARYS ADMINISTRATIVE DISTRICT, FREE STATE PROVINCE.

The Draft Scoping Report in terms of NEMA for the mining of 25.4 ha of aggregate on the remaining extent of the farm Bloemhof 14, Parys, which falls in the Ngwathe Local Municipality in the Parys administrative district, Free State Province is now available for your perusal. A copy of the document can be obtained from Greenmined upon request or downloaded from the website at www.greenmined.com.

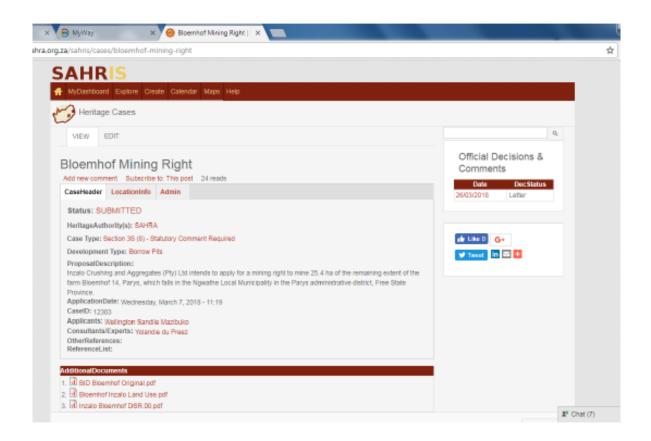
Should you be interested your comments are kindly requested on this report. A thirty-day commenting period, ending on 21 May 2018, will be allowed for comments. Your comments must be in writing and can be submitted via facsimile, e-mail and/or mail. Please do not hesitate to contact us in the event of any uncertainties and please ensure that your contact details are included with your comments.

the goal isn't to live forever, it is to protect a planet that will

ਜ਼ਿ 5 ਾ ↑ ↓ ∓	E 5 C 1 + 7 Bloemhof MR DSR - Sanral - Message (HTML) E - C ×											
File Message Q Tell me what you want to do.												
Ignore Image: Constraint of the second se	Move Move Categorize Follow Translate Categorize Follow											
All	→ E ³ Actions → Unread → Up → → Select →											
Delete Respond	Move Tags 🕞 Editing Zoom	•										
		🛛 1 Thu 04/19										
Bloemhof MR DSR - Sanral		~										
DSR Notice.pdf												
REMAINING EXTENT OF THE FARM BLOE ADMINISTRATIVE DISTRICT, FREE STATE I	TED IN SUPPORT OF THE ENVIRONMENTAL AUTHORIZATION LODGED EMHOF 14, PARYS, WHICH FALLS IN THE NGWATHE LOCAL MUNICIPA PROVINCE. Scoping Report in terms of NEMA for the mining of 25.4 ha of aggregate on the	LITY IN THE PARYS										
, ,, ,	vathe Local Municipality in the Parys administrative district, Free State Province is ed from Greenmined upon request or downloaded from the website at <u>www.gree</u>	-										
Marlene Lingenfelder		•										

File	C ↑ N Report	÷		Read: Bloemh	of MR DSR - Sanral - Report	? 🗉 – 🗆 X	
X Delete	Forward Mor	Move ▼ Rules ▼ © OneNote	Mark Categorize Follow Unread • Up •	Find Find Related ▼ Select ▼	Zoom		
Delete	Respond	Move	Tags	Find	Zoom	~	
From To Subject							
Your message To: Subject: Bloemhof MR DSR - Sanral Sent: Friday, April 20, 2018 6:37:24 AM (UTC+02:00) Harare, Pretoria was read on Friday, April 20, 2018 6:37:15 AM (UTC+02:00) Harare, Pretoria.							

UPLOAD ONTO SAHRIS ON THE ON THE 20TH OF APRIL 2018



EXAMPLE OF EMAIL NOTIFICATION OF THE FINAL SCOPING REPORT THAT WAS SEND TO THE STAKEHOLDERS AND I&AP's ON THE 25th of JUNE 2018

Marlene Lingenfelder

From: Sent: To:	Marlene Lingenfelder 25 June 2018 11:58 AM 'hod_office@detea.fs.gov.za'; 'hodoffice@fsworks.gov.za'; 'pa.hodagric@fs.agric.za'; 'nomfundo.douwjack@labour.gov.za'; 'tsotsotsom@freetrans.gov.za'; 'ntilit@dws.gov.za'; 'BlairV@dws.gov.za'; 'JansevanN@dws.gov.za'; 'MgwambaniM@dws.gov.za'; 'GroblerW@dws.gov.za'; 'jordaanr@ngwathe.co.za'; 'magautal@ngwathe.co.za'; 'mgobidolo.za@gmail.com'; Maggie Chiwaura; Maggie Chiwaura; 'lindim@feziledabi.gov.za'; 'Judy Marx (ER'; 'danielec@eskom.co.za';
Subject:	'Phindi.Rapudungoane@eskom.co.za' FSR Bloemhof - FS30/5/1/2/2/10045MR

RE: FINAL SCOPING REPORT SUBMITTED IN SUPPORT OF THE ENVIRONMENTAL AUTHORIZATION LODGED IN RESPECT OF THE REMAINING EXTENT OF THE FARM BLOEMHOF 14, PARYS, WHICH FALLS IN THE NGWATHE LOCAL MUNICIPALITY IN THE PARYS ADMINISTRATIVE DISTRICT, FREE STATE PROVINCE.

Please take notice that Scoping Report in terms of NEMA for the mining of 25.4 ha of aggregate on the remaining extent of the farm Bloemhof 14, Parys, which falls in the Ngwathe Local Municipality in the Parys administrative district, Free State Province has been updated to reflect comments received from interested and affected parties to date. The Final Scoping Report will now be submitted to the Department of Mineral Resources.

A copy of the document can be obtained from Greenmined upon request or downloaded from the website at www.greenmined.com.

We trust you will find this in order.

Kind Regards/Vriendelike Groete Project Administartor Marlene Lingenfelder



Cell: 021 851 25/3 Cell: 082 354 1996 Fax: 086 546 0579 Unit MO1, No 36 AECI site Baker Square, Paardevlei De Beers Avenue Somerset West, 7130

Suite 62, Private Bag x15 Somerset West, 7129

"the goal isn't to live forever, it is to protect a planet that will"

PROOF OF DELIVERY OF EMAIL NOTIFICATION OF THE FINAL SCOPING REPORT THAT WAS SEND TO THE STAKEHOLDERS ON THE 25th OF JUNE 2018

Marlene Lingenfelder					
From: To: Sent:	Mail Delivery System <mailer-daemon@mail2.exim.smtpcorp.com> hod_office@detea.fs.gov.za; hodoffice@fsworks.gov.za; nomfundo.douwjack@labour.gov.za; tsotsotsom@freetrans.gov.za; ntilit@dws.gov.za; BlairV@dws.gov.za; JansevanN@dws.gov.za; MgwambaniM@dws.gov.za; GroblerW@dws.gov.za; pa.hodagric@fs.agric.za; jordaanr@ngwathe.co.za; magautal@ngwathe.co.za; mgobidolo.za@gmail.com; MarxJ@nra.co.za; danielec@eskom.co.za; Phindi.Rapudungoane@eskom.co.za 25 June 2018 11:57 AM</mailer-daemon@mail2.exim.smtpcorp.com>				
Subject:	Delivered: FSR Bloemhof - FS30/5/1/2/2/10045MR				
Your message has been d	elivered to the following recipients:				
hod_office@detea.fs.gov.za					
hodoffice@fsworks.gov.za					
nomfundo.douwiack@labour.gov.	Za				
tsotsotsom@freetrans.cov.za					
ntilit@dws.qov.za					
BlairV@dws.gov.za					
JansevanN@dws.oov.za					
MawambaniM@dws.gov.za					
<u>GroblerW@dws.gov.za</u>					
pa.hodaoric@fs.aoric.za					
iordaanr@ngwathe.co.za					
magautal@ngwathe.co.za					
mqobidolo.za@qmail.com					
MarxJ@nra.co.za					
danielec@eskom.co.za					
Phindi.Rapudungoane@eskom.co	22				
Subject: FSR Bloemhof - FS30/5/1/2/2/10045MR					

1

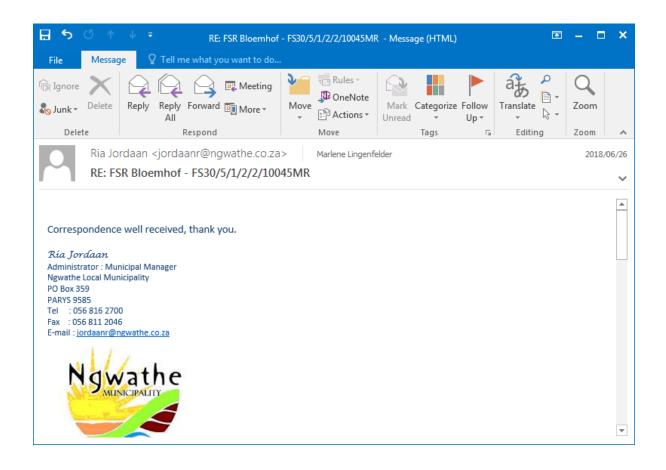
PROOF OF READ RECEIPTS OF EMAIL NOTIFICATION OF THE FINAL SCOPING REPORT THAT WAS SEND TO THE STAKEHOLDERS AND I&AP'S ON THE 25th OF JUNE 2018

8 S			Read	I: FSR Bloemhof	- FS30/5/1	L/2/2/10045MR - Report	?	<u></u> –	. 🗆	×
File	Report									
Delete	Forward More Respond	Move * Rules *	Mark Categorize Follow Unread Up •	✓ Find Related ▼ Select ▼ Find	Q Zoom Zoom					~
From To Subject	Maggie Chiwaura Marlene Lingenfeld Read: FSR Bloeml		2/10045MR			Sent	Mon 2	018/06/	25 12:0)1 PM
To: Sub Sen	Your message To: Maggie Chiwaura Subject: FSR Bloemhof - FS30/5/1/2/2/10045MR Sent: Monday, June 25, 2018 11:55:02 AM (UTC+02:00) Harare, Pretoria was read on Monday, June 25, 2018 11:55:13 AM (UTC+02:00) Harare, Pretoria.									

85			Read	l: FSR Bloemhof	- FS30/5/1/2/2/10045MR - Report		? 🗈 – 🗖 🗙				
File	Report										
Delete	Forward More		Mark Categorize Follow Unread • Up •	✓ Find Related ▼ Select ▼ Find	Zoom		~				
From To Subject	From pa.hodagric <pa.hodagric@fs.agric.za> Sent Mon 2018/06/25 01:37 PM</pa.hodagric@fs.agric.za>										
To: Sub Ser	Subject Read: FSR Bloemhof - FS30/5/1/2/2/10045MR Your message To: Subject: FSR Bloemhof - FS30/5/1/2/2/10045MR Sent: Monday, June 25, 2018 1:37:15 PM (UTC+02:00) Harare, Pretoria was read on Monday, June 25, 2018 1:36:44 PM (UTC+02:00) Harare, Pretoria.										

🗄 ५ ७ 🛧	🔱 🔻 Read: FSR Bloemho	of - FS30/5/1/2/2/10045N	IR - Message (HTML)	团 – □ ×					
File Messag	ge 🛛 🖓 Tell me what you want to do								
ि Ignore X So Junk ▼ Delete	Reply Reply Forward More -	Move	Mark Categorize Follow Unread • Up •	Translate					
Delete	Respond	Move	Tags 🕞	Editing Zoom 🔺					
	the HoD of DARD <pa.hodagric(FSR Bloemhof - FS30/5/1/2/2/1</pa.hodagric(2	larlene Lingenfelder						
ATT00001 • 0 bytes									

⊟	05 ↑ ↓	÷	Read	: FSR Bloemhof	- FS30/5/1/2/2/10045MR - Report		? 🖻 – 🗖 🗙				
File	Report										
Delete	Forward More Respond	Move • Rules • OneNote Move	Mark Categorize Follow Unread • Up • Tags	✔ Find Find Related ▼ ↓ Select ▼ Find	Q Zoom Zoom		~				
From To Subject	To Marlene Lingenfelder										
To: Sub Ser		25, 2018 3:08	1/2/2/10045MR 3:57 PM (UTC+02:00) Harai 8 3:05:00 PM (UTC+02:00)		ria.						



EXAMPLE OF EMAIL NOTIFICATION OF THE FINAL SCOPING REPORT THAT WAS SEND TO THE I&AP'S ON THE 25th OF JUNE 2018

Marlene Lingenfelder Marlene Lingenfelder From: Sent: 25 June 2018 11:59 AM To: 'mail@coetzeesattorneys.com'; 'kielyboden@yahoo.com'; 'mailto:johan@minmetservices.com'; 'nomvula@minmetservices.com'; 'iohan@minmetservices.com' Subject: FSR Bloemhof - FS30/5/1/2/2/10045MR Tracking: Recipient Delivery 'mail@coetzeesattorneys.com' 'kielyboden@yahoo.com' 'mailto:johan@minmetservices.com' 'nomvula@minmetservices.com' 'johan@minmetservices.com' mailto;johan@minmetservices.com Failed: 2018/06/25 11:56 AM

Good day

RE: FINAL SCOPING REPORT SUBMITTED IN SUPPORT OF THE ENVIRONMENTAL AUTHORIZATION LODGED IN RESPECT OF THE REMAINING EXTENT OF THE FARM BLOEMHOF 14, PARYS, WHICH FALLS IN THE NGWATHE LOCAL MUNICIPALITY IN THE PARYS ADMINISTRATIVE DISTRICT, FREE STATE PROVINCE.

Please take notice that Scoping Report in terms of NEMA for the mining of 25.4 ha of aggregate on the remaining extent of the farm Bloemhof 14, Parys, which falls in the Ngwathe Local Municipality in the Parys administrative district, Free State Province has been updated to reflect comments received from interested and affected parties to date. The Final Scoping Report will now be submitted to the Department of Mineral Resources.

A copy of the document can be obtained from Greenmined upon request or downloaded from the website at www.greenmined.com.

1

We trust you will find this in order.

Kind Regards/Vriendelike Groete Project Administartor Marlene Lingenfelder

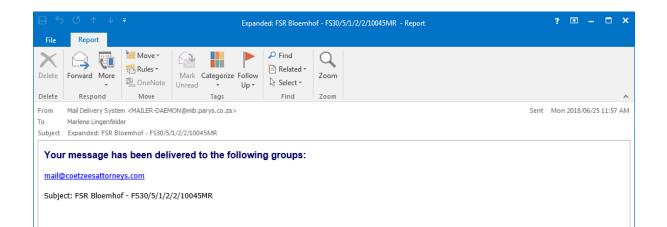


Tel: 021 851 2673 Cell: 082 354 1996 Fax: 086 546 0579

Unit MO1, No 36 AECI site Baker Square, Paardevlei De Beers Avenue Somerset West, 7130

PROOF OF DELIVERY OF EMAIL NOTIFICATION OF THE FINAL SCOPING REPORT THAT WAS SEND TO THE I&AP's ON THE 25th OF JUNE 2018

E 5	ර් ↑ ↓ Report	Ŧ		Delivered: FSR Bloem	nof - FS30/	5/1/2/2/10045MR - Report	?	F.	- (□ ×
Delete Delete	Forward More Respond		Mark Categorize F	Follow Up → Find Select → Find	Q Zoom Zoom					~
From To Subject	Marlene Lingenfeld	m <mailer-daemon@\ ler pemhof - FS30/5/1/2,</mailer-daemon@\ 		•		Sent	Mon	018/06	/25 11	1:57 AM
<u>kielyb</u>	oden@yahoo.co			lowing recipien	S:					



X Delete	Forward More	Move - Rules - ConeNote	Mark Categorize Follow Unread • Up •	P Find Related ▼ Select ▼	Zoom		
Delete	Respond	Move	Tags	Find	Zoom		~
To Subject	Marlene Lingenfeld Relayed: FSR Blog		/2/2/10045MR				
Deli	very to these		or groups is comple	te, but no d	elivery notification wa	is sent by the destination serve	er:

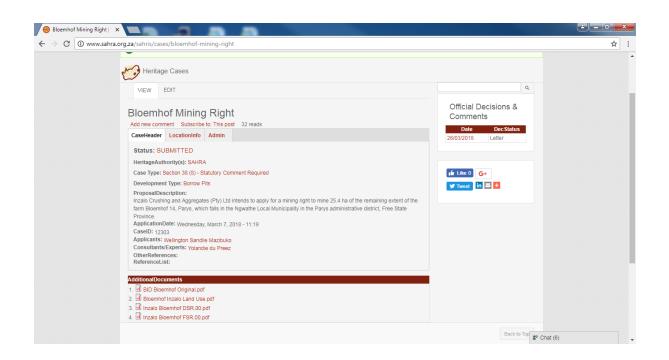
X Delete	Forward More	Move ▼ Rules ▼ Mage OneNote	Mark Categorize F	Follow Up ▼ Find Related ▼ Select ▼	Zoom	
Delete	Respond	Move	Tags	Find	Zoom	
Subject	Relayed: FSR Bloe			mplete, but no de	elivery notification was sent by the	destination conver
Deliv	very to these	recipients of	si groups is coi			uesunation server.
	very to these	· ·	or groups is cor	• /		uesunauon server.

PROOF OF READ RECEIPT OF EMAIL NOTIFICATION OF THE FINAL SCOPING REPORT THAT WAS SEND TO THE I&AP'S ON THE 25th OF JUNE 2018


8 s	J (J ↑ ↓	÷	Read	d: FSR Bloemhof	- FS30/5/1/2/2/10045M	1R - Report			?	Ā	-	□ ×
File	Report											
Delete	Forward More	Move *	Mark Categorize Follow Unread • Up •	✓ Find ind Related ▼ ind Select ▼	Q Zoom Zoom							
From To Subject	rom Johan Human <johan@minmetservices.com> Sent Mon 2018/06/25 12:09 PM o Marlene Lingenfelder; Marlene Lingenfelder</johan@minmetservices.com>											
To: Sub Ser	it: 25 June 2018	12:09:46 PM (830/5/1/2/2/10045MR UTC+02:00) Harare, Pretor 8 PM (UTC+02:00) Harare,									

H 5			Ŧ	Rea	d: FSR Bloer	mhof -	- FS30/	5/1/2/2/10045	VIR - Mes	sage (HTM	IL)		A	- 5	×
File	Messag	ge 🦷	🛛 Tell m	e what y	ou want to	do									
ि Ignore रि Junk र	X Delete	Reply	Reply All	Forward	🖳 Meetir	ng	Move	real Rules → P OneNote Actions →	Mark Unread		e Follow Up +	af Translate	♀ ∎ • ⊳ •	Zoom	
Delet	te		R	Respond				Move		Tags	G.	Editi	ng	Zoom	~
					eesattorr 30/5/1/2/				Lingenfel	der			01	2018	×/06/25
ATT00001 0 bytes															

UPLOAD ONTO SAHRIS ON THE ON THE 27TH OF JUNE 2018



REQUEST FOR HIA RECEIVED FROM SAHRIS ON THE 5TH OF JULY 2018





Acting Manager: Archaeology, Palaeontology and Meteorites Unit South African Heritage Resources Agency

ADMIN:

Direct URL to case: http://www.sahra.org.za/node/488719

Terms & Conditions:

- 1. This approval does not econerate the applicant from obtaining local authority approval or any other necessary approval for proposed work. 2. If any hertage resources, including graves or human remains, are encountered they must be reported to SAHRA immediately.
- 3. SAHRA reserves the right to request additional information as required.

EXAMPLE OF THE NOTIFICATION OF THE DRAFT ENVIRONMENTAL IMPACT ASSESSMENT REPORT THAT WAS SEND TO THE STAKEHOLDERS AND I&AP'S ON THE 18th OF JULY 2018



Reference Number: FS 30/5/1/2/3/2/1/10045 MR

To Whom It May Concern:

18 July 2018

Dear Sir / Madam

RE: SUBMISSION OF DRAFT ENVIRONMENTAL IMPACT ASSESMENT REPORT AND ENVIRONMENTAL MANAGEMENT PROGRAMME FOR ENVIRONMENTAL AUTHORIZATION IN TERMS OF THE NATIONAL ENVIRONMENTAL MANAGEMENT ACT, 1998 (ACT NO. 107 OF 1998) NEMA AND THE ENVIRONMENTAL IMPACT ASSESSMENT (EIA) REGULATIONS 2017, IN RESPECT OF THE LISTED ACTIVITIES THAT HAVE BEEN TRIGGERED BY THE APPLICATION, THE REMAINING EXTENT OF THE FARM BLOEMHOF 14, PARYS, WHICH FALLS IN THE NGWATHE LOCAL MUNICIPALITY IN THE PARYS ADMINISTRATIVE DISTRICT, FREE STATE PROVINCE.

The draft DEIAR & EMPR in terms of NEMA for the proposed mining of aggregate the remaining extent of the Farm Bloemhof 14, Parys, Which Falls in The Ngwathe Local Municipality in The Parys Administrative District, Free State Province, with reference number FS 30/5/1/2/3/2/1/10045 MR is now available for your perusal. A copy of the document can be obtained from Greenmined upon request or downloaded from the website at www.greenmined.com.

Should you be interested your comments are kindly requested on this report. A thirty days commenting period, ending on the 21rd of August 2018, will be allowed for stakeholders and I&AP's to submit their comments. All comments received on the DEIAR & EMPR will be incorporated in the Final EIAR & EMPR to be submitted to DMR. All comments must be in writing and can be submitted via facsimile, email and/or mail.

If we do not receive any comments from you before the end of the commenting period, it will be accepted that you do not have any additional objections/comments with regards to the project. We trust you will find this in order. Please do not hesitate to contact us in the event of any uncertainties.

We trust you will find this in order. Please do not hesitate to contact us in the event of any uncertainties.

Kind Regards

Yolandie Coetzee Greenmined Environmental Yolandie.c@greenmined.co.za

the goal isn't to live forever, it is to protect a planet that will

Greenmined Environmental (Pty) Ltd [Tel: 021 851 2673 | Fax: 086 546 0579 Office No 36, Baker Square Block 1, De Beers Avenue, Paardevlei, Somerset West, 7130 Postnet Suite 62, Private Bag X15, Somerset West, 7129 Directors: S Smit; R L Shedlock; C Weideman | Reg No: 2012/055565/07 | VAT No. 4040263032

NOTIFICATION OF LANDOWNER, NEIGHBOURS AND OTHER I&AP'S

Name	Organisation
Mr. JP Coetzee	Land Owner
Mrs Martie Boden	Boden Family Trust
Mr Johannes Jurie Human	MinMet Group

CORRESPONDENCE WITH MR. JP COETZEE ON THE 18TH OF JULY 2018



Reference Number: FS 30/5/1/2/3/2/1/10045 MR

To Whom It May Concern:

18 July 2018

Dear Sir / Madam

RE: SUBMISSION OF DRAFT ENVIRONMENTAL IMPACT ASSESMENT REPORT AND ENVIRONMENTAL MANAGEMENT PROGRAMME FOR ENVIRONMENTAL AUTHORIZATION IN TERMS OF THE NATIONAL ENVIRONMENTAL MANAGEMENT ACT, 1998 (ACT NO. 107 OF 1998) NEMA AND THE ENVIRONMENTAL IMPACT ASSESSMENT (EIA) REGULATIONS 2017, IN RESPECT OF THE LISTED ACTIVITIES THAT HAVE BEEN TRIGGERED BY THE APPLICATION, THE REMAINING EXTENT OF THE FARM BLOEMHOF 14, PARYS, WHICH FALLS IN THE NGWATHE LOCAL MUNICIPALITY IN THE PARYS ADMINISTRATIVE DISTRICT, FREE STATE PROVINCE.

The draft DEIAR & EMPR in terms of NEMA for the proposed mining of aggregate the remaining extent of the Farm Bloemhof 14, Parys, Which Falls in The Ngwathe Local Municipality in The Parys Administrative District, Free State Province, with reference number FS 30/5/1/2/3/2/1/10045 MR is now available for your perusal. A copy of the document can be obtained from Greenmined upon request or downloaded from the website at www.greenmined.com.

Should you be interested your comments are kindly requested on this report. A thirty days commenting period, ending on the 21st of August 2018, will be allowed for stakeholders and I&AP's to submit their comments. All comments received on the DEIAR & EMPR will be incorporated in the Final EIAR & EMPR to be submitted to DMR. All comments must be in writing and can be submitted via facsimile, email and/or mail.

If we do not receive any comments from you before the end of the commenting period, it will be accepted that you do not have any additional objections/comments with regards to the project. We trust you will find this in order. Please do not hesitate to contact us in the event of any uncertainties.

We trust you will find this in order. Please do not hesitate to contact us in the event of any uncertainties.

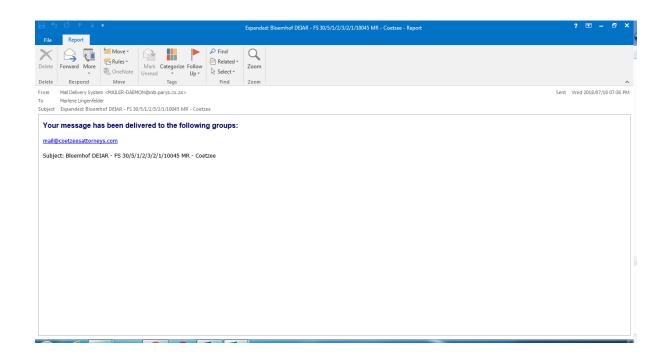
Kind Regards

Yolandie Coetzee Greenmined Environmental Yolandie.c@greenmined.co.za

the goal isn't to live forever, it is to protect a planet that will

Greenmined Environmental (Pty) Ltd [Tel: 021 851 2673 | Fax: 086 546 0579 Office No 36, Baker Square Block 1, De Beers Avenue, Paardevlei, Somerset West, 7130 Postnet Suite 62, Private Bag X15, Somerset West, 7129 Directors: S Smit, R L Shedlock; C Weideman | Reg No: 2012/055565/07 | VAT No. 4040263032

File Message 🛛 Tell me what you want to do											
Ignore Image: Construction of the second	~										
Marlene Lingenfelder 'mail@coetzeesattorneys.com'	18										
Bloemhof DEIAR - FS 30/5/1/2/3/2/1/10045 MR - Coetzee											
	~										
Bloemhof DEIAR Notic											
Good Day, Please find attached notification that the draft DEIAR & EMPR in terms of NEMA for the proposed mining of aggregate the remaining extent of the Farm Bloemhof 14, Parys, Which Falls in The Ngwathe Local Municipality in The Parys Administrative District, Free State Province, with reference number FS 30/5/1/2/3/2/1/10045 MR is now available for your perusal. A copy of the document can be obtained from Greenmined upon request or downloaded from the website at <u>www.greenmined.com</u> .											
Kind Regards/Vriendelike Groete											
Marlene Lingenfelder Proiect Administrator	Ŧ										



CORRESPONDENCE WITH MRS MARTIE BODEN ON THE 18TH OF JULY 2018



Reference Number: FS 30/5/1/2/3/2/1/10045 MR

To Whom It May Concern:

18 July 2018

Dear Sir / Madam

RE: SUBMISSION OF DRAFT ENVIRONMENTAL IMPACT ASSESMENT REPORT AND ENVIRONMENTAL MANAGEMENT PROGRAMME FOR ENVIRONMENTAL AUTHORIZATION IN TERMS OF THE NATIONAL ENVIRONMENTAL MANAGEMENT ACT, 1998 (ACT NO. 107 OF 1998) NEMA AND THE ENVIRONMENTAL IMPACT ASSESSMENT (EIA) REGULATIONS 2017, IN RESPECT OF THE LISTED ACTIVITIES THAT HAVE BEEN TRIGGERED BY THE APPLICATION, THE REMAINING EXTENT OF THE FARM BLOEMHOF 14, PARYS, WHICH FALLS IN THE NGWATHE LOCAL MUNICIPALITY IN THE PARYS ADMINISTRATIVE DISTRICT, FREE STATE PROVINCE.

The draft DEIAR & EMPR in terms of NEMA for the proposed mining of aggregate the remaining extent of the Farm Bloemhof 14, Parys, Which Falls in The Ngwathe Local Municipality in The Parys Administrative District, Free State Province, with reference number FS 30/5/1/2/3/2/1/10045 MR is now available for your perusal. A copy of the document can be obtained from Greenmined upon request or downloaded from the website at www.greenmined.com.

Should you be interested your comments are kindly requested on this report. A thirty days commenting period, ending on the 21st of August 2018, will be allowed for stakeholders and I&AP's to submit their comments. All comments received on the DEIAR & EMPR will be incorporated in the Final EIAR & EMPR to be submitted to DMR. All comments must be in writing and can be submitted via facsimile, email and/or mail.

If we do not receive any comments from you before the end of the commenting period, it will be accepted that you do not have any additional objections/comments with regards to the project. We trust you will find this in order. Please do not hesitate to contact us in the event of any uncertainties.

We trust you will find this in order. Please do not hesitate to contact us in the event of any uncertainties.

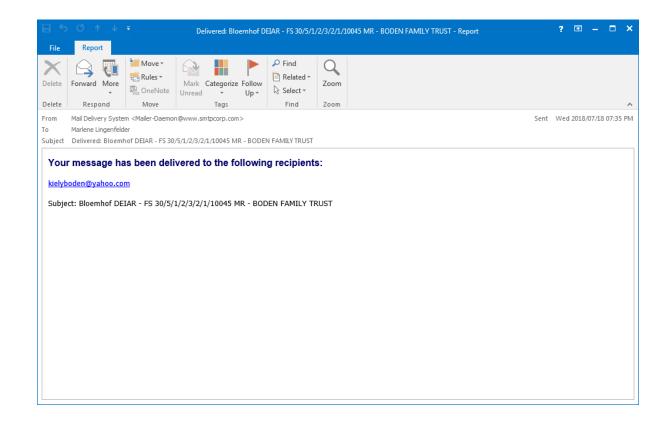
Kind Regards

Yolandie Coetzee Greenmined Environmental Yolandie.c@greenmined.co.za

the goal isn't to live forever, it is to protect a planet that will

Greenmined Environmental (Pty) Ltd [Tel: 021 851 2673 | Fax: 086 546 0579 Office No 36, Baker Square Block 1, De Beers Avenue, Paardevlei, Somerset West, 7130 Postnet Suite 62, Private Bag X15, Somerset West, 7129 Directors: S Smit, R L Shedlock; C Weideman | Reg No: 2012/055565/07 | VAT No. 4040263032

⊟ 5 0 ′	↓ ∓ Bloemhof DEIAR - FS 30/5/1/	2/3/2/1/10045 MR - BOD	EN FAMILY TRUST - Message	e (HTML)	– 🗆 🗙						
File Mess	age Q Tell me what you want to do.										
ि Ignore X	All	Move Actions *	Mark Categorize Follow Unread	Translate	Zoom						
Delete	Respond	Move	Tags	2	Zoom 🔺						
2 C 2	ene Lingenfelder kielyboden@ya			0 1	2018/07/18						
U Bloe	mhof DEIAR - FS 30/5/1/2/3/2/1	/10045 MR - BODEN	N FAMILY TRUST		~						
Bloemhof DEIAR Notic											
Good Day, Please find attached notification that the draft DEIAR & EMPR in terms of NEMA for the proposed mining of aggregate the remaining extent											
of the Farm Blo	emhof 14, Parys, Which Falls in The Ngv	wathe Local Municipality	in The Parys Administrative	District, Free State	Province,						
with reference	number FS 30/5/1/2/3/2/1/10045 MR is	now available for your p	perusal. A copy of the doc	ument can be obta	ained from						
Greenmined upon request or downloaded from the website at <u>www.greenmined.com</u> .											
Kind Regards/ Marlene Linge Proiect Admir					•						



CORRESPONDENCE WITH MR JOHANNES JURIE HUMAN ON THE 18TH OF JULY 2018



Reference Number: FS 30/5/1/2/3/2/1/10045 MR

To Whom It May Concern:

18 July 2018

Dear Sir / Madam

RE: SUBMISSION OF DRAFT ENVIRONMENTAL IMPACT ASSESMENT REPORT AND ENVIRONMENTAL MANAGEMENT PROGRAMME FOR ENVIRONMENTAL AUTHORIZATION IN TERMS OF THE NATIONAL ENVIRONMENTAL MANAGEMENT ACT, 1998 (ACT NO. 107 OF 1998) NEMA AND THE ENVIRONMENTAL IMPACT ASSESSMENT (EIA) REGULATIONS 2017, IN RESPECT OF THE LISTED ACTIVITIES THAT HAVE BEEN TRIGGERED BY THE APPLICATION, THE REMAINING EXTENT OF THE FARM BLOEMHOF 14, PARYS, WHICH FALLS IN THE NGWATHE LOCAL MUNICIPALITY IN THE PARYS ADMINISTRATIVE DISTRICT, FREE STATE PROVINCE.

The draft DEIAR & EMPR in terms of NEMA for the proposed mining of aggregate the remaining extent of the Farm Bloemhof 14, Parys, Which Falls in The Ngwathe Local Municipality in The Parys Administrative District, Free State Province, with reference number FS 30/5/1/2/3/2/1/10045 MR is now available for your perusal. A copy of the document can be obtained from Greenmined upon request or downloaded from the website at www.greenmined.com.

Should you be interested your comments are kindly requested on this report. A thirty days commenting period, ending on the 21st of August 2018, will be allowed for stakeholders and I&AP's to submit their comments. All comments received on the DEIAR & EMPR will be incorporated in the Final EIAR & EMPR to be submitted to DMR. All comments must be in writing and can be submitted via facsimile, email and/or mail.

If we do not receive any comments from you before the end of the commenting period, it will be accepted that you do not have any additional objections/comments with regards to the project. We trust you will find this in order. Please do not hesitate to contact us in the event of any uncertainties.

We trust you will find this in order. Please do not hesitate to contact us in the event of any uncertainties.

Kind Regards

Yolandie Coetzee Greenmined Environmental Yolandie.c@greenmined.co.za

the goal isn't to live forever, it is to protect a planet that will

Greenmined Environmental (Pty) Ltd |Tel: 021 851 2673 | Fax: 086 546 0579 Office No 36, Baker Square Block 1, De Beers Avenue, Paardevlei, Somerset West, 7130 Postnet Suite 62, Private Bag X15, Somerset West, 7129 Directors: S Smit; R L Shedlock; C Weideman | Reg No: 2012/055565/07 | VAT No. 4040263032

ដ 5 ប ↑	↓ 👻 Bloemhof DEIAR - FS 30/5/1/	2/3/2/1/10045 MR - Min	Met Services (Pty) Ltd - Mess	age (HTML) 🖪	– 🗆 🗙
File Messag	ge 🛛 🛛 🖓 Tell me what you want to do.				
ि Ignore ↓ Delete Delete	Reply Reply Forward I More *	Move Move Move	Mark Categorize Follow Unread * Up *	Translate	Zoom
rond		netservices.com'; 'johan@m	-	0 1	2018/07/18
20	nhof DEIAR - FS 30/5/1/2/3/2/1			0 1	2010/07/10
Diden	11101 DEIAR - F3 30/3/1/2/3/2/1	10043 1016 - 101111016	et Services (Fty) Ltu		~
Bloemhof D	EIAR Notic				
Good Day,					A
of the Farm Bloer with reference nu	ed notification that the draft DEIAR & E nhof 14, Parys, Which Falls in The Ngv imber FS 30/5/1/2/3/2/1/10045 MR is request or downloaded from the websit	wathe Local Municipality now available for your p	in The Parys Administrative perusal. A copy of the doc	District, Free State	Province,
Kind Regards/Vr Marlene Lingen Proiect Adminis					¥

8 4				Re	ead: Bloemh	of DEIAF	R - FS 30/5/1/2/3	/2/1/1004	5 MR - MinMet Services (Pty) Ltd - Report 🛛 ? 📧 🗕 🗖 🗙
File	Repo	rt							
X Delete	Forward	More V	Move • Rules •	Mark Unread	Categorize	Follow Up +	P Find ■ Related ▼ B Select ▼	Zoom	
Delete			Move		Tags		Find	Zoom	*
From To Subject	Marlene L	ingenfeld	nan@minmetservic ler DEIAR - FS 30/5/1/		0045 MR - M	linMet Se	rvices (Pty) Ltd		Sent Thu 2018/07/19 02:24 AM
Your	r message								
Se	ibject: Rea int: 19 July	2018	mhof DEIAR - 02:24:16 AM (U 2018 02:24:06	JTC+02:0	00) Harare	, Pretor	ia	ervices (F	
									ESET Endpoint Security × × Virus signature database successfully updated to version 17912 (20180820).

NOTIFICATION OF STAKEHOLDERS

Organisation	Name
Department of Economic Small Business Development, Tourism and Environmental Affairs (DETEA)	Ms Gasela P/A Mr Thamela
Department of Public Works and Infrastructure	Mr Mwseoke P/A Ms Kekeletso
Department of Agriculture and Rural Development	Mr Mbana Peter Thabethe P/A Ms Mamphona
Department of Labour	Mr Nomfundo Douwjack P/A Janine Janse v Rensburg
Department of Police, Roads and Transport	Mr SS Mtakati P/A Timbe
Department of Water & Sanitation	Mr TP Ntili
Ngwathe Local Municipality	Mr Pule Tshekedi (Acting)
Ngwathe Local Municipality Ward 8	Councillor SM Gobidolo.
Fezile Dabi District Municipality	MS LM Molibeli
Eskom	Officer Environmental Management Mr Earl Craig Daniels Me Rene du Bruin
Sanral	Me Judy Marx

CORRESPONDENCE WITH DEPARTMENT OF ECONOMIC SMALL BUSINESS DEVELOPMENT, TOURISM AND ENVIRONMENTAL AFFAIRS (DETEA) ON THE 18TH OF JULY 2018



Reference Number: FS 30/5/1/2/3/2/1/10045 MR

Department of Economic Small Business Development, Tourism and Environmental Affairs (DETEA) 113 St Andrews Sentrum St Andrews Street 3rd Floor Bloemfontein 9301

051 400 4731

18 July 2018

Attention: Head of Department

Dear Sir/Madam

RE: SUBMISSION OF DRAFT ENVIRONMENTAL IMPACT ASSESMENT REPORT AND ENVIRONMENTAL MANAGEMENT PROGRAMME FOR ENVIRONMENTAL AUTHORIZATION IN TERMS OF THE NATIONAL ENVIRONMENTAL MANAGEMENT ACT, 1998 (ACT NO. 107 OF 1998) NEMA AND THE ENVIRONMENTAL IMPACT ASSESSMENT (EIA) REGULATIONS 2017, IN RESPECT OF THE LISTED ACTIVITIES THAT HAVE BEEN TRIGGERED BY THE APPLICATION, THE REMAINING EXTENT OF THE FARM BLOEMHOF 14, PARYS, WHICH FALLS IN THE NGWATHE LOCAL MUNICIPALITY IN THE PARYS ADMINISTRATIVE DISTRICT, FREE STATE PROVINCE.

The draft DEIAR & EMPR in terms of NEMA for the proposed mining of aggregate the remaining extent of the Farm Bloemhof 14, Parys, Which Falls in The Ngwathe Local Municipality in The Parys Administrative District, Free State Province, with reference number FS 30/5/1/2/3/2/1/10045 MR is now available for your perusal.

The identified stakeholders and I&AP's were again notified of the availability of the DEIAR & EMPR for their perusal. A thirty days commenting period, ending on the 21st of August 2018, will be allowed for stakeholders and I&AP's to submit their comments. All comments received on the DEIAR & EMPR will be incorporated in the Final EIAR & EMPR to be submitted to DMR. All comments must be in writing and can be submitted via facsimile, email and/or mail.

If we do not receive any comments from you before the end of the commenting period, it will be accepted that you do not have any additional objections/comments with regards to the project. We trust you will find this in order. Please do not hesitate to contact us in the event of any uncertainties.

the goal isn't to live forever, it is to protect a planet that will

Greenmined Environmental (Pty) Ltd [Tel: 021 851 2673 | Fax: 086 546 0579 Office No 36, Baker Square Block 1, De Beers Avenue, Paardevlei, Somerset West, 7130 Postnet Suite 62, Private Bag X15, Somerset West, 7129 Directors: S Smit; R L Shedlock; C Weideman | Reg No: 2012/055565/07 | VAT No. 4040263032



This package includes:

1 hard copy

1 electronic copy

We trust you will find this in order. Please do not hesitate to contact us in the event of any uncertainties.

Kind Regards

We trust you will find this in order. Please do not hesitate to contact us in the event of any uncertainties. Kind Regards

Juntu

Yolandie Coetzee Greenmined Environmental Yolandie.c@greenmined.co.za

c			
Delivery pr	behalf of : B&E International (Pty) Ltd		Waybill No. 3553654
ustomer ref	B cembol DBAR	- 1	Custom ID : 10045MR
	Greenmined Environmental (Pty) Ltc		Department of Comprise Small Sustriess Development
	36 Bakers Square Block One	Deliver To	Startess Development
ollect From	De Beers Avenue, Paardevisi	Deriver 10	113 St Andrews Street
	Somerset West		Bigemfontein
	30 nel sectivos:		
ontact Person	Daryn Frice	Contact Person	Head of Department
elephone No.	0218512673 / 0827833567	Telephone No.	0514004731
ollect After	Time 05:00 Date 19 Jul 2018	Doliver Before	Time 16:00 Date 20 Jul 2018
ender's Name	M. Lingenfelder	Receiver's Name	LEBU
sinder S Marine	The congent of the		A
ilgnature	4. 1	Signature	A.
	At		o data ano a
ime & Cate		Time & Date	80/07/18 12:30
property contrapy		No, items received	Please record any discrepancy
lo, items sent		Teo, neeros recuerves	in space below
ype of Parcel : E	nvelope (C-0-0-ONX)		
Collecting Driver'	s Signature	Delivery Drivers's	Signature
Special Instructions	Ek e nº o' DBAR	in,	
Instructions Customer ref Deliver before	Ek e uhoʻ DBAR Timo 1600 Data 20 Jul 2016		
Instructions Customer ref	Ekenho ² DBAR		13 BLANdrews 355-3854
Instructions Customer ref Deliver before	Elsenho ² DBAR Time 1800 Date 20 Jul 2018 Department of Economic, Secal Business De		13 BLACINEWS 35:53654
Instructions Customer ref Deliver before	Elsenho ² DBAR Time 1800 Date 20 Jul 2018 Department of Economic, Secal Business De		13 St Andrews 35-53654
Instructions Customer ref Deliver before	Elsenho ² DBAR Time 1800 Date 20 Jul 2018 Department of Economic, Secal Business De	velopment. 3rd Fleor, 1'	13 St Andrews 35,53654
Instructions Customer ref Deliver before	Elsenho ² DBAR Time 1800 Date 20 Jul 2018 Department of Economic, Secal Business De		13 St Andrews 3553654
Instructions Customer ref Deliver before	Elsenho ² DBAR Time 1800 Date 20 Jul 2018 Department of Economic, Secal Business De	velopment. 3rd Fleor, 1'	13 BLAndrews 35-53654
Instructions Customer ref Deliver before	Elsenho ² DBAR Time 1800 Date 20 Jul 2018 Department of Economic, Secal Business De	velopment. 3rd Fleor, 1'	13 St Andrews 35-53654
Instructions Customer ref Deliver before	Elsenho ² DBAR Time 1800 Date 20 Jul 2018 Department of Economic, Secal Business De	velopment. 3rd Fleor, 1'	13 BLAndrews 355-3654
Instructions Customer ref Deliver before	Elsenho ² DBAR Time 1800 Date 20 Jul 2018 Department of Economic, Secal Business De	velopment. 3rd Fleor, 1'	13 St Andrews 35-53654
Instructions Customer ref Deliver before	Elsenho ² DBAR Time 1800 Date 20 Jul 2018 Department of Economic, Secal Business De	velopment. 3rd Fleor, 1'	13 BLANdrews 355-3654
Instructions Customer ref Deliver before	Elsenho ² DBAR Time 1800 Date 20 Jul 2018 Department of Economic, Secal Business De	velopment. 3rd Fleor, 1'	13 St Andrews 35-53654
Instructions Customer ref Deliver before	Elsenho ² DBAR Time 1800 Date 20 Jul 2018 Department of Economic, Secal Business De	velopment. 3rd Fleor, 1'	13 BLANdrews
Instructions Customer ref Deliver before	Elsenho ² DBAR Time 1800 Date 20 Jul 2018 Department of Economic, Secal Business De	velopment. 3rd Fleor, 1'	13 BI Andrews 35.53654
Instructions Customer ref Deliver before	Elsenho ² DBAR Time 1800 Date 20 Jul 2018 Department of Economic, Secal Business De	velopment. 3rd Fleor, 1'	13 St Andrews 35-53654
Instructions Customer ref Deliver before	Elsenho ² DBAR Time 1800 Date 20 Jul 2018 Department of Economic, Secal Business De	velopment. 3rd Fleor, 1'	's SI Andrews 3553854
Instructions Customer ref Deliver before	Elsenho ² DBAR Time 1800 Date 20 Jul 2018 Department of Economic, Secal Business De	velopment 3rd Fleor, 1	
Instructions Customer ref Deliver before	El: e nho ² DBAR Time 1800 Date 20 Jul 2018 Department of Economic, Senall Rusiness De Strect, Bioemformein	velopment 3rd Fleor, 1	
Instructions Customer ref Deliver before	El: e nho ² DBAR Time 1800 Date 20 Jul 2018 Department of Economic, Senall Rusiness De Strect, Bioemformein	velopment 3rd Fleor, 1	
Instructions Customer ref Deliver before	El: e nho ² DBAR Time 1800 Date 20 Jul 2018 Department of Economic, Senall Rusiness De Strect, Bioemformein	velopment 3rd Fleor, 1	798 FY .600.2#

_

CORRESPONDENCE WITH DEPARTMENT OF PUBLIC WORKS AND INFRASTRUCTURE ON THE 18TH OF JULY 2018



Reference Number: FS 30/5/1/2/3/2/1/10045 MR

To Whom It May Concern:

18 July 2018

Dear Sir / Madam

RE: SUBMISSION OF DRAFT ENVIRONMENTAL IMPACT ASSESMENT REPORT AND ENVIRONMENTAL MANAGEMENT PROGRAMME FOR ENVIRONMENTAL AUTHORIZATION IN TERMS OF THE NATIONAL ENVIRONMENTAL MANAGEMENT ACT, 1998 (ACT NO. 107 OF 1998) NEMA AND THE ENVIRONMENTAL IMPACT ASSESSMENT (EIA) REGULATIONS 2017, IN RESPECT OF THE LISTED ACTIVITIES THAT HAVE BEEN TRIGGERED BY THE APPLICATION, THE REMAINING EXTENT OF THE FARM BLOEMHOF 14, PARYS, WHICH FALLS IN THE NGWATHE LOCAL MUNICIPALITY IN THE PARYS ADMINISTRATIVE DISTRICT, FREE STATE PROVINCE.

The draft DEIAR & EMPR in terms of NEMA for the proposed mining of aggregate the remaining extent of the Farm Bloemhof 14, Parys, Which Falls in The Ngwathe Local Municipality in The Parys Administrative District, Free State Province, with reference number FS 30/5/1/2/3/2/1/10045 MR is now available for your perusal. A copy of the document can be obtained from Greenmined upon request or downloaded from the website at www.greenmined.com.

Should you be interested your comments are kindly requested on this report. A thirty days commenting period, ending on the 21st of August 2018, will be allowed for stakeholders and I&AP's to submit their comments. All comments received on the DEIAR & EMPR will be incorporated in the Final EIAR & EMPR to be submitted to DMR. All comments must be in writing and can be submitted via facsimile, email and/or mail.

If we do not receive any comments from you before the end of the commenting period, it will be accepted that you do not have any additional objections/comments with regards to the project. We trust you will find this in order. Please do not hesitate to contact us in the event of any uncertainties.

We trust you will find this in order. Please do not hesitate to contact us in the event of any uncertainties.

Kind Regards

Yolandie Coetzee Greenmined Environmental Yolandie.c@greenmined.co.za

the goal isn't to live forever, it is to protect a planet that will

Greenmined Environmental (Pty) Ltd |Tel: 021 851 2673 | Fax: 086 546 0579 Office No 36, Baker Square Block 1, De Beers Avenue, Paardevlei, Somerset West, 7130 Postnet Suite 62, Private Bag X15, Somerset West, 7129 Directors: S Smit; R L Shedlock; C Weideman | Reg No: 2012/055565/07 | VAT No. 4040263032

ដ 5 ଓ ↑	↓ = Bloemhof DEIAR - FS 30/5/	/1/2/3/2/1/10045 MR - Inf	rastructure - Message (HTML) 🖻 – 🗖 🗙
File Messa	ge 🛛 💡 Tell me what you want to do.			
ि Ignore X S Junk ▼ Delete	Reply Reply Forward I More *	Move Move Move	Mark Categorize Follow Unread v Up v	Translate
			Tags 🕞	-
2 G 2	ene Lingenfelder hodoffice@fsw	-		0 1 2018/07/18
Bloer	nhof DEIAR - FS 30/5/1/2/3/2/1,	/10045 MR - Infrast	ructure	~
Bloemhof D 0 bytes	DEIAR Notic			
Good Day,				
of the Farm Bloer with reference no	ned notification that the draft DEIAR & E mhof 14, Parys, Which Falls in The Ngv umber FS 30/5/1/2/3/2/1/10045 MR is n request or downloaded from the websit	wathe Local Municipality now available for your p	in The Parys Administrative I perusal. A copy of the docu	District, Free State Province,
Kind Regards/V Marlene Lingen Proiect Adminis				•

	5 ↑ ↓ Report	Ŧ	Delivere	d: Bloemhof	DEIAR - FS 30	/5/1/2/3/2	2/1/10045 MR - Infrastructure - Report	? 🛛	-	□ ×
	ward More	Move • Rules • OneNote Move	Mark Categorize	Follow	O Find P Related → Select → Find	Q Zoom Zoom				~
From Mai To Mai	il Delivery Syste rlene Lingenfeld	m <mailer-daemoi er</mailer-daemoi 	n@mail1.exim.smtpcor			20011	Sent	Wed 20	18/07/1	8 07:41 PM
hodoffice	@fsworks.go	v.za	ivered to the f	_	-	5:				

CORRESPONDENCE WITH DEPARTMENT OF AGRICULTURE AND RURAL DEVELOPMENT ON THE 18TH OF JULY 2018



Reference Number: FS 30/5/1/2/3/2/1/10045 MR

To Whom It May Concern:

18 July 2018

Dear Sir / Madam

RE: SUBMISSION OF DRAFT ENVIRONMENTAL IMPACT ASSESMENT REPORT AND ENVIRONMENTAL MANAGEMENT PROGRAMME FOR ENVIRONMENTAL AUTHORIZATION IN TERMS OF THE NATIONAL ENVIRONMENTAL MANAGEMENT ACT, 1998 (ACT NO. 107 OF 1998) NEMA AND THE ENVIRONMENTAL IMPACT ASSESSMENT (EIA) REGULATIONS 2017, IN RESPECT OF THE LISTED ACTIVITIES THAT HAVE BEEN TRIGGERED BY THE APPLICATION, THE REMAINING EXTENT OF THE FARM BLOEMHOF 14, PARYS, WHICH FALLS IN THE NGWATHE LOCAL MUNICIPALITY IN THE PARYS ADMINISTRATIVE DISTRICT, FREE STATE PROVINCE.

The draft DEIAR & EMPR in terms of NEMA for the proposed mining of aggregate the remaining extent of the Farm Bloemhof 14, Parys, Which Falls in The Ngwathe Local Municipality in The Parys Administrative District, Free State Province, with reference number FS 30/5/1/2/3/2/1/10045 MR is now available for your perusal. A copy of the document can be obtained from Greenmined upon request or downloaded from the website at www.greenmined.com.

Should you be interested your comments are kindly requested on this report. A thirty days commenting period, ending on the 21st of August 2018, will be allowed for stakeholders and I&AP's to submit their comments. All comments received on the DEIAR & EMPR will be incorporated in the Final EIAR & EMPR to be submitted to DMR. All comments must be in writing and can be submitted via facsimile, email and/or mail.

If we do not receive any comments from you before the end of the commenting period, it will be accepted that you do not have any additional objections/comments with regards to the project. We trust you will find this in order. Please do not hesitate to contact us in the event of any uncertainties.

We trust you will find this in order. Please do not hesitate to contact us in the event of any uncertainties.

Kind Regards

Yolandie Coetzee Greenmined Environmental Yolandie.c@greenmined.co.za

the goal isn't to live forever, it is to protect a planet that will

Greenmined Environmental (Pty) Ltd [Tel: 021 851 2673 | Fax: 086 546 0579 Office No 36, Baker Square Block 1, De Beers Avenue, Paardevlei, Somerset West, 7130 Postnet Suite 62, Private Bag X15, Somerset West, 7129 Directors: S Smit, R L Shedlock; C Weideman | Reg No: 2012/055565/07 | VAT No. 4040263032

E 5 ଓ ↑	↓ = Bloemhof DEIAR - FS 3	80/5/1/2/3/2/1/10045 MR	- DOA - Message (HTML)	困 – ■ ×
File Messag	ge 🛛 🖓 Tell me what you want to do.			
Ignore X Solution Delete	Reply Reply Forward More *	Move	Mark Categorize Follow Unread • Up •	Translate
Delete	Respond	Move	Tags 🕞	
Marler	ne Lingenfelder 'pa.hodagric@f	fs.agric.za'		0 1 2018/07/18
Bloer	mhof DEIAR - FS 30/5/1/2/3/2/1	/10045 MR - DOA		~
Bloemhof D	EIAR Notic			
Good Day, Please find attach	ed notification that the draft DEIAR & E	MPR in terms of NEMA t	or the proposed mining of ag	gregate the remaining extent
	nhof 14, Parys, Which Falls in The Ngv			
with reference nu	mber FS 30/5/1/2/3/2/1/10045 MR is	now available for your p	perusal. A copy of the docu	iment can be obtained from
Greenmined upon	request or downloaded from the websit	te at <u>www.greenmined.co</u>	<u>m</u> .	
· · ·	iendelike Groete			
Marlene Lingen Proiect Adminis				•

	ত ণ		÷		Read: Bloer	nhof DEIAR - FS	30/5/1/2/:	3/2/1/10045 MR - DOA - Report	?	Ŧ	-		×
File Delete	Report	More	Move *	Mark Unread	Categorize Follow + Up + Tags	 Find Related • Select • Find 	Q Zoom Zoom						~
From To	pa.hodagi Marlene Li	ric <pa.h ngenfeld</pa.h 	odagric@fs.agric.			Tild	20011	Sent	Thu	2018/0)7/19	03:2	
To: Sul Sei	oject: Rea nt: 19 July	2018 ()3:27:17 PM (L	JTC+02:	/1/2/3/2/1/10045 M 00) Harare, Pretor C+02:00) Harare, I	ia							

CORRESPONDENCE WITH DEPARTMENT OF LABOUR ON THE 18TH OF JULY 2018



Reference Number: FS 30/5/1/2/3/2/1/10045 MR

To Whom It May Concern:

18 July 2018

Dear Sir / Madam

RE: SUBMISSION OF DRAFT ENVIRONMENTAL IMPACT ASSESMENT REPORT AND ENVIRONMENTAL MANAGEMENT PROGRAMME FOR ENVIRONMENTAL AUTHORIZATION IN TERMS OF THE NATIONAL ENVIRONMENTAL MANAGEMENT ACT, 1998 (ACT NO. 107 OF 1998) NEMA AND THE ENVIRONMENTAL IMPACT ASSESSMENT (EIA) REGULATIONS 2017, IN RESPECT OF THE LISTED ACTIVITIES THAT HAVE BEEN TRIGGERED BY THE APPLICATION, THE REMAINING EXTENT OF THE FARM BLOEMHOF 14, PARYS, WHICH FALLS IN THE NGWATHE LOCAL MUNICIPALITY IN THE PARYS ADMINISTRATIVE DISTRICT, FREE STATE PROVINCE.

The draft DEIAR & EMPR in terms of NEMA for the proposed mining of aggregate the remaining extent of the Farm Bloemhof 14, Parys, Which Falls in The Ngwathe Local Municipality in The Parys Administrative District, Free State Province, with reference number FS 30/5/1/2/3/2/1/10045 MR is now available for your perusal. A copy of the document can be obtained from Greenmined upon request or downloaded from the website at www.greenmined.com.

Should you be interested your comments are kindly requested on this report. A thirty days commenting period, ending on the 21st of August 2018, will be allowed for stakeholders and I&AP's to submit their comments. All comments received on the DEIAR & EMPR will be incorporated in the Final EIAR & EMPR to be submitted to DMR. All comments must be in writing and can be submitted via facsimile, email and/or mail.

If we do not receive any comments from you before the end of the commenting period, it will be accepted that you do not have any additional objections/comments with regards to the project. We trust you will find this in order. Please do not hesitate to contact us in the event of any uncertainties.

We trust you will find this in order. Please do not hesitate to contact us in the event of any uncertainties.

Kind Regards

Yolandie Coetzee Greenmined Environmental Yolandie.c@greenmined.co.za

the goal isn't to live forever, it is to protect a planet that will

Greenmined Environmental (Pty) Ltd [Tel: 021 851 2673] Fax: 086 546 0579 Office No 36, Baker Square Block 1, De Beers Avenue, Paardevlei, Somerset West, 7130 Postnet Suite 62, Private Bag X15, Somerset West, 7129 Directors: S Smit, R L Shedlock; C Weideman | Reg No: 2012/055565/07 | VAT No. 4040263032

🖶 ५ ७ 🛧 🗸 =	FW: Bloemhof DBAR - FS 30	/5/1/2/3/2/1/10045 MR - Labou	r - Message (HTML)		⊠ – ∂ ×
File Message Q Tell me what you want to do					
	Move to: ? G To Manager Team Email V Done Reply & Delete V Create New Quick Steps 5	→ □ ³ Actions → Unread	ategorize Follow	Find Q Related - Zoom 1g Zoom	^
Marlene Lingenfelder Marlene Lingenfeld FW: Bloemhof DBAR - FS 30/5/1/2/3/2/					0 1 1:16 PM
Bloemhof DEIAR Notic 297 KB					
From: Marlene Lingenfelder Sent: 13 July 2018 07:40 PM To: homfundo.dowijack@labour.gov.za' < <u>nomfundo</u> Subject: Bloemhof DEIAR - FS 30/5/1/2/3/2/1/10045					
Good Day,					
Please find attached notification that the draft DEIAR & EMP District, Free State Province, with reference number FS 30/5				• • •	
Kind Regards/Vriendelike Groete Marlene Lingenfelder Project Administrator					
Tet: 021 851 2673 Fax: 086 548 0579 Unit MO1, No 36 AECI site Bakar Square, Paardevie De Beers Avenue Somerset West				Microsoft Outdook Delivered: FW: Bloemhof DB. Your message has been deliv recipients:	

CORRESPONDENCE WITH DEPARTMENT OF POLICE, ROADS AND TRANSPORT ON THE 18TH OF JULY 2018



Reference Number: FS 30/5/1/2/3/2/1/10045 MR

To Whom It May Concern:

18 July 2018

Dear Sir / Madam

RE: SUBMISSION OF DRAFT ENVIRONMENTAL IMPACT ASSESMENT REPORT AND ENVIRONMENTAL MANAGEMENT PROGRAMME FOR ENVIRONMENTAL AUTHORIZATION IN TERMS OF THE NATIONAL ENVIRONMENTAL MANAGEMENT ACT, 1998 (ACT NO. 107 OF 1998) NEMA AND THE ENVIRONMENTAL IMPACT ASSESSMENT (EIA) REGULATIONS 2017, IN RESPECT OF THE LISTED ACTIVITIES THAT HAVE BEEN TRIGGERED BY THE APPLICATION, THE REMAINING EXTENT OF THE FARM BLOEMHOF 14, PARYS, WHICH FALLS IN THE NGWATHE LOCAL MUNICIPALITY IN THE PARYS ADMINISTRATIVE DISTRICT, FREE STATE PROVINCE.

The draft DEIAR & EMPR in terms of NEMA for the proposed mining of aggregate the remaining extent of the Farm Bloemhof 14, Parys, Which Falls in The Ngwathe Local Municipality in The Parys Administrative District, Free State Province, with reference number FS 30/5/1/2/3/2/1/10045 MR is now available for your perusal. A copy of the document can be obtained from Greenmined upon request or downloaded from the website at www.greenmined.com.

Should you be interested your comments are kindly requested on this report. A thirty days commenting period, ending on the 21st of August 2018, will be allowed for stakeholders and I&AP's to submit their comments. All comments received on the DEIAR & EMPR will be incorporated in the Final EIAR & EMPR to be submitted to DMR. All comments must be in writing and can be submitted via facsimile, email and/or mail.

If we do not receive any comments from you before the end of the commenting period, it will be accepted that you do not have any additional objections/comments with regards to the project. We trust you will find this in order. Please do not hesitate to contact us in the event of any uncertainties.

We trust you will find this in order. Please do not hesitate to contact us in the event of any uncertainties.

Kind Regards

Yolandie Coetzee Greenmined Environmental Yolandie.c@greenmined.co.za

the goal isn't to live forever, it is to protect a planet that will

Greenmined Environmental (Pty) Ltd [Tel: 021 851 2673 | Fax: 086 546 0579 Office No 36, Baker Square Block 1, De Beers Avenue, Paardevlei, Somerset West, 7130 Postnet Suite 62, Private Bag X15, Somerset West, 7129 Directors: S Smit, R L Shedlock; C Weideman | Reg No: 2012/055565/07 | VAT No. 4040263032

⊟ 5 ত ↑	↓ = Bloemhof DEIAR - FS 30/	/5/1/2/3/2/1/10045 MR - 1	Transport - Message (HTML)	⊡ – □ ×
File Messa	ge 🛛 🔉 Tell me what you want to do			
ि Ignore X So Junk → Delete	Reply Reply Forward More *	Move	Mark Categorize Follow Unread • Up •	Translate
Delete	Respond	Move	Tags 🖓	Editing Zoom 🛧
Marle	ne Lingenfelder 'tsotsotsom@f	reetrans.gov.za'		0 1 2018/07/18
Bloer	nhof DEIAR - FS 30/5/1/2/3/2/1	./10045 MR - Transp	ort	~
Bloemhof I 0 bytes	EIAR Notic			
Good Day,				<u> </u>
of the Farm Bloe with reference n	ned notification that the draft DEIAR & E mhof 14, Parys, Which Falls in The Ng umber FS 30/5/1/2/3/2/1/10045 MR is n request or downloaded from the websi	wathe Local Municipality now available for your p	in The Parys Administrative locution	District, Free State Province,
Kind Regards/V Marlene Linger Proiect Admini				Ŧ

85	<u>۲</u> ک	↓ =	Delivered: Bloer	mhof DEIAR - FS	30/5/1/2/3	3/2/1/10045 MR - Transport - Report	? [₽ -		×
File Delete	Report	re Move *	Mark Categorize Follow Unread • Up •	✓ Find Image: Provide the matrix of the matrix	Q Zoom Zoom					~
From To	Mail Delivery S Marlene Linger	ystem <mailer-daemo ifelder</mailer-daemo 	0/5/1/2/3/2/1/10045 MR - Trans		20011	Sent	Wed 20)18/07/1	18 07:3	
tsots	otsom@freetr	ans.gov.za	ivered to the followir		s:					
50036	ct. Diveninor	DELAR 13 30/3/	1/2/3/2/1/10043 Mix 11a	nspore						

RESPONSE RECEIVED FROM HANNES MAREE OF THE DEPARTMENT OF POLICE, ROADS AND TRANSPORT ON THE 27TH OF JULY 2018

From: Hannes Maree [mailto:MareeH@freetrans.gov.za] Sent: 27 July 2018 12:09 PM To: Yolandie Coetzee <yolandie.c@greenmined.co.za> Subject: DRAFT EIA AND EMPr: REMAINING EXTENT OF THE FARM BLOEMHOF 14, PARYS: NGWATHE LOCAL MUNICIPLAITY: FREE STATE

Good day Yolandie

I refer to your letter with reference number FS30/5/1/2/3/2/1/10045 MR dated 18 July 2018 refers.

The Department of Police, Roads and Transport is an affected parry with regard to the proposed mining of aggregate on the remaining extent of the farm Bloemhof 14, Parys, Free State.

It will be appreciated if you could provide this Department with a copy of the relevant documents to enable this Department to give thoughtful consideration to the application and to formulate and forward suitable comments in this regard.

Your assistance is greatly appreciated.

Regards

1

PROOF OF ELECTRONIC COPY THAT WAS SEND TO HANNES MAREE OF THE DEPARTMENT OF POLICE, ROADS AND TRANSPORT ON THE $30^{\rm TH}$ OF JULY 2018

	n behalf of : B&E International (Pty) Ltd Twin Youth CBAR & Bloemhof DEI		Waybill No. 3568216
ustomer ref ollect From	Greenmined Environmental (Pty) Ltd 36 Bakers Scuare Block One De Beers Avenue, Paartievlei Someraet West Someraet West	, Deliver To	Department of Police, Roads and Transport Medfontein Building 155 St Andrews street Bloemfontein
ontact Person Slephone No. ollect After	Daryn Price 0218512873 / 0827839867 Time 10:00 Date 30 Jul 2018	Contact Person Telephone No. Deliver Before	Hannes Maree 051 409 8275 / 082 0599 725 Time 18 00 Date 31 Jul 2018
ender's Name ignature ime & Date		Receiver's Name Signature Time & Date	Jewmaree See 01/08/2018
o. items sent	Envelope (C-0-0-ONX)	No. items received	Please record any discrepancy in space below
ollecting Driver	Contraction of the second s	Delivery Drivers's	Signature
	Fold !	2010 0 10 T 1 1 1 0 1 0 1 1 1 1	
Special nstructions ustomer ref eliver before	Twin Y Julh CBAR & Elsembor DE Time 16:00 Date 31 Jul 2018	*:c	
nstructions ustomer ref sliver batore	Twin Youth CBAR & Elsembor DE	*:c	
nstructions ustomer ref	Twin Youth CBAR & Elsembol DE Time 16:00 Date 31 Jul 2018 Department of Police, Roads and Transport,	*:c	
nstructions ustomer ref sliver before	Twin Youth CBAR & Elsembol DE Time 16:00 Date 31 Jul 2018 Department of Police, Roads and Transport,	*:c	

CORRESPONDENCE WITH DEPARTMENT OF WATER & SANITATION ON THE 18TH OF JULY 2018



Reference Number: FS 30/5/1/2/3/2/1/10045 MR

To Whom It May Concern:

18 July 2018

Dear Sir / Madam

RE: SUBMISSION OF DRAFT ENVIRONMENTAL IMPACT ASSESMENT REPORT AND ENVIRONMENTAL MANAGEMENT PROGRAMME FOR ENVIRONMENTAL AUTHORIZATION IN TERMS OF THE NATIONAL ENVIRONMENTAL MANAGEMENT ACT, 1998 (ACT NO. 107 OF 1998) NEMA AND THE ENVIRONMENTAL IMPACT ASSESSMENT (EIA) REGULATIONS 2017, IN RESPECT OF THE LISTED ACTIVITIES THAT HAVE BEEN TRIGGERED BY THE APPLICATION, THE REMAINING EXTENT OF THE FARM BLOEMHOF 14, PARYS, WHICH FALLS IN THE NGWATHE LOCAL MUNICIPALITY IN THE PARYS ADMINISTRATIVE DISTRICT, FREE STATE PROVINCE.

The draft DEIAR & EMPR in terms of NEMA for the proposed mining of aggregate the remaining extent of the Farm Bloemhof 14, Parys, Which Falls in The Ngwathe Local Municipality in The Parys Administrative District, Free State Province, with reference number FS 30/5/1/2/3/2/1/10045 MR is now available for your perusal. A copy of the document can be obtained from Greenmined upon request or downloaded from the website at www.greenmined.com.

Should you be interested your comments are kindly requested on this report. A thirty days commenting period, ending on the 21st of August 2018, will be allowed for stakeholders and I&AP's to submit their comments. All comments received on the DEIAR & EMPR will be incorporated in the Final EIAR & EMPR to be submitted to DMR. All comments must be in writing and can be submitted via facsimile, email and/or mail.

If we do not receive any comments from you before the end of the commenting period, it will be accepted that you do not have any additional objections/comments with regards to the project. We trust you will find this in order. Please do not hesitate to contact us in the event of any uncertainties.

We trust you will find this in order. Please do not hesitate to contact us in the event of any uncertainties.

Kind Regards

Yolandie Coetzee Greenmined Environmental Yolandie.c@greenmined.co.za

the goal isn't to live forever, it is to protect a planet that will

Greenmined Environmental (Pty) Ltd |Tel: 021 851 2673 | Fax: 086 546 0579 Office No 36, Baker Square Block 1, De Beers Avenue, Paardevlei, Somerset West, 7130 Postnet Suite 62, Private Bag X15, Somerset West, 7129 Directors: S Smit; R L Shedlock; C Weideman | Reg No: 2012/055565/07 | VAT No. 4040263032

🗄 5 O 🛧	↓ = Bloemhof DEIAR - FS 3	0/5/1/2/3/2/1/10045 MR - DWS - Message	(HTML) 📧	– 🗆 🗙				
File Messag	ge 🛛 🛛 🖓 Tell me what you want to do							
Grick Ignore X So Junk → Delete	Reply Reply Forward More +	Move Actions *	ize Follow Up •	Zoom				
Delete	Respond	Move Tags	🖬 Editing	Zoom 🔺				
Marlene Lingenfelder 'ntilit@dws.gov.za'; 'BlairV@dws.gov.za'; 'JansevanN@dws.gov.za'; + 2 - 🕅 1 2018/07/18								
Bloen	nhof DEIAR - FS 30/5/1/2/3/2/1/	/10045 MR - DWS		~				
Bloemhof DEIAR Notic								
Good Day,								
Please find attached notification that the draft DEIAR & EMPR in terms of NEMA for the proposed mining of aggregate the remaining extent of the Farm Bloemhof 14, Parys, Which Falls in The Ngwathe Local Municipality in The Parys Administrative District, Free State Province, with reference number FS 30/5/1/2/3/2/1/10045 MR is now available for your perusal. A copy of the document can be obtained from Greenmined upon request or downloaded from the website at <u>www.greenmined.com</u> .								
Kind Regards/Vriendelike Groete Marlene Lingenfelder Proiect Administrator								

E 5 0 1 5 Delivered: Bloemhof DEIAR - FS 30/5/1/2/3/2/1/10045 MR - DWS - Report		?	Ŧ] -	-)	×
File Report								
Nore Move Move P Find Q Forward More Mark Categorize Follow P Find Q Mark Categorize Follow Up * Vp * Vp *								
Delete Respond Move Tags Find Zoom								^
From Mail Delivery System Mail Delivery System Sen To Marlene Lingenfelder Subject Subject Delivered: Bloemhof DELAR - FS 30/5/1/2/3/2/1/10045 MR - DWS	it V	Wed	201	8/07	/18	07:	39	PM
Your message has been delivered to the following recipients:								
ntilit@dws.gov.za BlairV@dws.gov.za								
JansevanN@dws.gov.za								
MgwambaniM@dws.gov.za GroblerW@dws.gov.za								
Subject: Bloemhof DEIAR - FS 30/5/1/2/3/2/1/10045 MR - DWS								

CORRESPONDENCE WITH NGWATHE LOCAL MUNICIPALITY ON THE 18TH OF JULY 2018



Reference Number: FS 30/5/1/2/3/2/1/10045 MR

To Whom It May Concern:

18 July 2018

Dear Sir / Madam

RE: SUBMISSION OF DRAFT ENVIRONMENTAL IMPACT ASSESMENT REPORT AND ENVIRONMENTAL MANAGEMENT PROGRAMME FOR ENVIRONMENTAL AUTHORIZATION IN TERMS OF THE NATIONAL ENVIRONMENTAL MANAGEMENT ACT, 1998 (ACT NO. 107 OF 1998) NEMA AND THE ENVIRONMENTAL IMPACT ASSESSMENT (EIA) REGULATIONS 2017, IN RESPECT OF THE LISTED ACTIVITIES THAT HAVE BEEN TRIGGERED BY THE APPLICATION, THE REMAINING EXTENT OF THE FARM BLOEMHOF 14, PARYS, WHICH FALLS IN THE NGWATHE LOCAL MUNICIPALITY IN THE PARYS ADMINISTRATIVE DISTRICT, FREE STATE PROVINCE.

The draft DEIAR & EMPR in terms of NEMA for the proposed mining of aggregate the remaining extent of the Farm Bloemhof 14, Parys, Which Falls in The Ngwathe Local Municipality in The Parys Administrative District, Free State Province, with reference number FS 30/5/1/2/3/2/1/10045 MR is now available for your perusal. A copy of the document can be obtained from Greenmined upon request or downloaded from the website at www.greenmined.com.

Should you be interested your comments are kindly requested on this report. A thirty days commenting period, ending on the 21st of August 2018, will be allowed for stakeholders and I&AP's to submit their comments. All comments received on the DEIAR & EMPR will be incorporated in the Final EIAR & EMPR to be submitted to DMR. All comments must be in writing and can be submitted via facsimile, email and/or mail.

If we do not receive any comments from you before the end of the commenting period, it will be accepted that you do not have any additional objections/comments with regards to the project. We trust you will find this in order. Please do not hesitate to contact us in the event of any uncertainties.

We trust you will find this in order. Please do not hesitate to contact us in the event of any uncertainties.

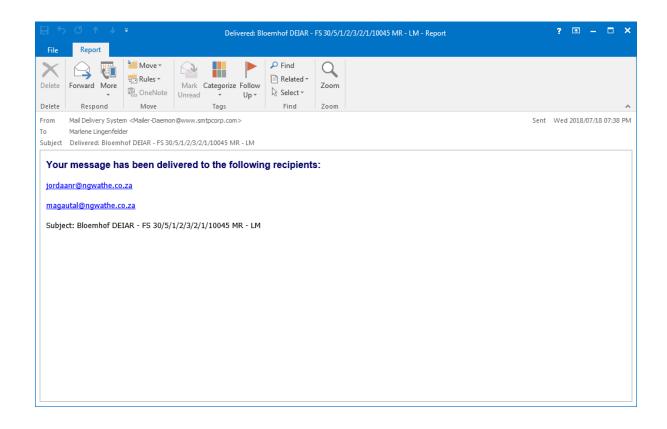
Kind Regards

Yolandie Coetzee Greenmined Environmental Yolandie.c@greenmined.co.za

the goal isn't to live forever, it is to protect a planet that will

Greenmined Environmental (Pty) Ltd [Tel: 021 851 2673] Fax: 086 546 0579 Office No 36, Baker Square Block 1, De Beers Avenue, Paardevlei, Somerset West, 7130 Postnet Suite 62, Private Bag X15, Somerset West, 7129 Directors: S Smit, R L Shedlock; C Weideman | Reg No: 2012/055565/07 | VAT No. 4040263032

묘 ち び ↑ ↓ ₹ Bloemhof DEIAR - FS	30/5/1/2/3/2/1/10045 MR - LM - Message (HTML)	⊠ – □ ×						
File Message 🛛 Tell me what you want to do								
Ignore Image: Constraint of the second se	Image: Balaction state Image: Balaction state Move Image: Balaction state Move Mark Categorize Follow Unread Vp * Move Tags	Translate						
Marlene Lingenfelder 'jordaanr@ngwathe.co.za'; 'magautal@ngwathe.co.za' • 🕅 1 2018/07/18								
Bloemhof DEIAR - FS 30/5/1/2/3/2/1		0 1 2010/07/10						
		~						
Bloemhof DEIAR Notic								
Good Day,								
Please find attached notification that the draft DEIAR & EMPR in terms of NEMA for the proposed mining of aggregate the remaining extent of the Farm Bloemhof 14, Parys, Which Falls in The Ngwathe Local Municipality in The Parys Administrative District, Free State Province, with reference number FS 30/5/1/2/3/2/1/10045 MR is now available for your perusal. A copy of the document can be obtained from Greenmined upon request or downloaded from the website at <u>www.greenmined.com</u> .								
Kind Regards/Vriendelike Groete Marlene Lingenfelder Project Administrator								



RESPONSE RECEIVED FROM NGWATHE LOCAL MUNICIPALITY ON THE $20^{\rm TH}$ OF JULY 2018

🗄 🔊 🔿 🕆	↓ = RE: Bloemhof DBAR - FS	30/5/1/2/3/2/1/10045 N	IR - LM - Message (HTML)	— –	- 🗆 🗙	
File Messa	ge 🛛 🛛 🛛 Tell me what you want to do					
ि Ignore X So Junk → Delete	Reply Reply Forward More *	Move	Mark Categorize Follow Up •	+ &+	oom	
Delete	Respond	Move	Tags 🕞	Editing Z	oom 🔺	
	ordaan <jordaanr@ngwathe.co.za< th=""><td></td><th>elder</th><td></td><td>2018/07/20</td></jordaanr@ngwathe.co.za<>		elder		2018/07/20	
KE: BI	loemhof DBAR - FS 30/5/1/2/3/2	2/1/10045 MR - LM			~	
Correspondence well received, thank you. <i>Ría Jordaan</i> Administrator : Municipal Manager Ngwathe Local Municipality PO Box 359 PARYS 9585 Tel : 056 816 2700 Fax : 056 811 2046 E-mail : jordaanr@ngwathe.co.za						

CORRESPONDENCE WITH NGWATHE LOCAL MUNICIPALITY WARD 8 ON THE 18TH OF JULY 2018



Reference Number: FS 30/5/1/2/3/2/1/10045 MR

To Whom It May Concern:

18 July 2018

Dear Sir / Madam

RE: SUBMISSION OF DRAFT ENVIRONMENTAL IMPACT ASSESMENT REPORT AND ENVIRONMENTAL MANAGEMENT PROGRAMME FOR ENVIRONMENTAL AUTHORIZATION IN TERMS OF THE NATIONAL ENVIRONMENTAL MANAGEMENT ACT, 1998 (ACT NO. 107 OF 1998) NEMA AND THE ENVIRONMENTAL IMPACT ASSESSMENT (EIA) REGULATIONS 2017, IN RESPECT OF THE LISTED ACTIVITIES THAT HAVE BEEN TRIGGERED BY THE APPLICATION, THE REMAINING EXTENT OF THE FARM BLOEMHOF 14, PARYS, WHICH FALLS IN THE NGWATHE LOCAL MUNICIPALITY IN THE PARYS ADMINISTRATIVE DISTRICT, FREE STATE PROVINCE.

The draft DEIAR & EMPR in terms of NEMA for the proposed mining of aggregate the remaining extent of the Farm Bloemhof 14, Parys, Which Falls in The Ngwathe Local Municipality in The Parys Administrative District, Free State Province, with reference number FS 30/5/1/2/3/2/1/10045 MR is now available for your perusal. A copy of the document can be obtained from Greenmined upon request or downloaded from the website at www.greenmined.com.

Should you be interested your comments are kindly requested on this report. A thirty days commenting period, ending on the 21st of August 2018, will be allowed for stakeholders and I&AP's to submit their comments. All comments received on the DEIAR & EMPR will be incorporated in the Final EIAR & EMPR to be submitted to DMR. All comments must be in writing and can be submitted via facsimile, email and/or mail.

If we do not receive any comments from you before the end of the commenting period, it will be accepted that you do not have any additional objections/comments with regards to the project. We trust you will find this in order. Please do not hesitate to contact us in the event of any uncertainties.

We trust you will find this in order. Please do not hesitate to contact us in the event of any uncertainties.

Kind Regards

Yolandie Coetzee Greenmined Environmental Yolandie.c@greenmined.co.za

the goal isn't to live forever, it is to protect a planet that will

Greenmined Environmental (Pty) Ltd |Tel: 021 851 2673 | Fax: 086 546 0579 Office No 36, Baker Square Block 1, De Beers Avenue, Paardevlei, Somerset West, 7130 Postnet Suite 62, Private Bag X15, Somerset West, 7129 Directors: S Smit; R L Shedlock; C Weideman | Reg No: 2012/055565/07 | VAT No. 4040263032

🗄 ५ ७ 🛧	🖬 🗢 O ↑ 🖤 ₹ Bloemhof DEIAR - FS 30/5/1/2/3/2/1/10045 MR - Ward Cllr - Message (HTML) 📧 🗕 🗖										
File Messag	ge 🛛 🛛 🖓 Tell me what you want to do										
ि Ignore X So Junk → Delete	Reply Reply Forward More *	Move	Mark Categorize Follow Unread • Up •	Translate							
Delete	Respond	Move	Tags 🖓		^						
sa Marle	ne Lingenfelder 🛛 🛛 'mgobidolo.za@)gmail.com'		0 1 2018/07/	/18						
	nhof DEIAR - FS 30/5/1/2/3/2/1/	/10045 MR - Ward (Clir		~						
Bloemhof D	EIAR Notic										
Good Day,					A						
Please find attached notification that the draft DEIAR & EMPR in terms of NEMA for the proposed mining of aggregate the remaining extent of the Farm Bloemhof 14, Parys, Which Falls in The Ngwathe Local Municipality in The Parys Administrative District, Free State Province, with reference number FS 30/5/1/2/3/2/1/10045 MR is now available for your perusal. A copy of the document can be obtained from Greenmined upon request or downloaded from the website at <u>www.greenmined.com</u> .											
Kind Regards/Vr Marlene Lingen Proiect Adminis				[¥						

El S c² ↑ ↓ ∓ File Report	Delivered: Inzalo Bloemhof Mining Right Application - Report				
Delete Respond Move	Mark Categorize Follow Unread v Up v Tags Find 2000 Select v Find Zoom	~			
From Mail Delivery System <mailer-daem To Marlene Lingenfelder Subject Delivered: Inzalo Bloemhof Minir</mailer-daem 	on@www.smtpcorp.com>	Sent Tue 2018/07/24 11:12 AM			
mgobidolo.za@gmail.com	livered to the following recipients:				
Subject: Inzalo Bloemhof Mining Ri	ght Application				

CORRESPONDENCE WITH FEZILE DABI DISTRICT MUNICIPALITY ON THE 18TH OF JULY 2018



Reference Number: FS 30/5/1/2/3/2/1/10045 MR

To Whom It May Concern:

18 July 2018

Dear Sir / Madam

RE: SUBMISSION OF DRAFT ENVIRONMENTAL IMPACT ASSESMENT REPORT AND ENVIRONMENTAL MANAGEMENT PROGRAMME FOR ENVIRONMENTAL AUTHORIZATION IN TERMS OF THE NATIONAL ENVIRONMENTAL MANAGEMENT ACT, 1998 (ACT NO. 107 OF 1998) NEMA AND THE ENVIRONMENTAL IMPACT ASSESSMENT (EIA) REGULATIONS 2017, IN RESPECT OF THE LISTED ACTIVITIES THAT HAVE BEEN TRIGGERED BY THE APPLICATION, THE REMAINING EXTENT OF THE FARM BLOEMHOF 14, PARYS, WHICH FALLS IN THE NGWATHE LOCAL MUNICIPALITY IN THE PARYS ADMINISTRATIVE DISTRICT, FREE STATE PROVINCE.

The draft DEIAR & EMPR in terms of NEMA for the proposed mining of aggregate the remaining extent of the Farm Bloemhof 14, Parys, Which Falls in The Ngwathe Local Municipality in The Parys Administrative District, Free State Province, with reference number FS 30/5/1/2/3/2/1/10045 MR is now available for your perusal. A copy of the document can be obtained from Greenmined upon request or downloaded from the website at www.greenmined.com.

Should you be interested your comments are kindly requested on this report. A thirty days commenting period, ending on the 21st of August 2018, will be allowed for stakeholders and I&AP's to submit their comments. All comments received on the DEIAR & EMPR will be incorporated in the Final EIAR & EMPR to be submitted to DMR. All comments must be in writing and can be submitted via facsimile, email and/or mail.

If we do not receive any comments from you before the end of the commenting period, it will be accepted that you do not have any additional objections/comments with regards to the project. We trust you will find this in order. Please do not hesitate to contact us in the event of any uncertainties.

We trust you will find this in order. Please do not hesitate to contact us in the event of any uncertainties.

Kind Regards

Yolandie Coetzee Greenmined Environmental Yolandie.c@greenmined.co.za

the goal isn't to live forever, it is to protect a planet that will

Greenmined Environmental (Pty) Ltd [Tel: 021 851 2673] Fax: 086 546 0579 Office No 36, Baker Square Block 1, De Beers Avenue, Paardevlei, Somerset West, 7130 Postnet Suite 62, Private Bag X15, Somerset West, 7129 Directors: S Smit, R L Shedlock; C Weideman | Reg No: 2012/055565/07 | VAT No. 4040263032

🕞 5 0 ↑ ↓ ₹ Bloemhof DEIAR - FS 30/5/1/2/3/2/1/10045 MR - DM - Message (HTML) 📧 🗕 🗖									
File Messag	ge 🛛 🖓 Tell me what you want to do.								
rि Ignore X Solunk → Delete Delete	Reply Reply Forward I More *	Move Move Move Move	Mark Categorize Follow Unread • Up•	Translate	Zoom				
			Tags 🕞	-					
200	ne Lingenfelder 'indim@fezileda	2		0 1	2018/07/18				
Bloer	mhof DEIAR - FS 30/5/1/2/3/2/1	L/10045 MR - DM			~				
Bloemhof D	EIAR Notic								
Good Day, Please find attached notification that the draft DEIAR & EMPR in terms of NEMA for the proposed mining of aggregate the remaining extent of the Farm Bloemhof 14, Parys, Which Falls in The Ngwathe Local Municipality in The Parys Administrative District, Free State Province, with reference number FS 30/5/1/2/3/2/1/10045 MR is now available for your perusal. A copy of the document can be obtained from Greenmined upon request or downloaded from the website at <u>www.greenmined.com</u> .									
Kind Regards/Vriendelike Groete Marlene Lingenfelder Project Administrator									

CORRESPONDENCE WITH ESKOM ON THE 18TH OF JULY 2018



Reference Number: FS 30/5/1/2/3/2/1/10045 MR

To Whom It May Concern:

18 July 2018

Dear Sir / Madam

RE: SUBMISSION OF DRAFT ENVIRONMENTAL IMPACT ASSESMENT REPORT AND ENVIRONMENTAL MANAGEMENT PROGRAMME FOR ENVIRONMENTAL AUTHORIZATION IN TERMS OF THE NATIONAL ENVIRONMENTAL MANAGEMENT ACT, 1998 (ACT NO. 107 OF 1998) NEMA AND THE ENVIRONMENTAL IMPACT ASSESSMENT (EIA) REGULATIONS 2017, IN RESPECT OF THE LISTED ACTIVITIES THAT HAVE BEEN TRIGGERED BY THE APPLICATION, THE REMAINING EXTENT OF THE FARM BLOEMHOF 14, PARYS, WHICH FALLS IN THE NGWATHE LOCAL MUNICIPALITY IN THE PARYS ADMINISTRATIVE DISTRICT, FREE STATE PROVINCE.

The draft DEIAR & EMPR in terms of NEMA for the proposed mining of aggregate the remaining extent of the Farm Bloemhof 14, Parys, Which Falls in The Ngwathe Local Municipality in The Parys Administrative District, Free State Province, with reference number FS 30/5/1/2/3/2/1/10045 MR is now available for your perusal. A copy of the document can be obtained from Greenmined upon request or downloaded from the website at www.greenmined.com.

Should you be interested your comments are kindly requested on this report. A thirty days commenting period, ending on the 21st of August 2018, will be allowed for stakeholders and I&AP's to submit their comments. All comments received on the DEIAR & EMPR will be incorporated in the Final EIAR & EMPR to be submitted to DMR. All comments must be in writing and can be submitted via facsimile, email and/or mail.

If we do not receive any comments from you before the end of the commenting period, it will be accepted that you do not have any additional objections/comments with regards to the project. We trust you will find this in order. Please do not hesitate to contact us in the event of any uncertainties.

We trust you will find this in order. Please do not hesitate to contact us in the event of any uncertainties.

Kind Regards

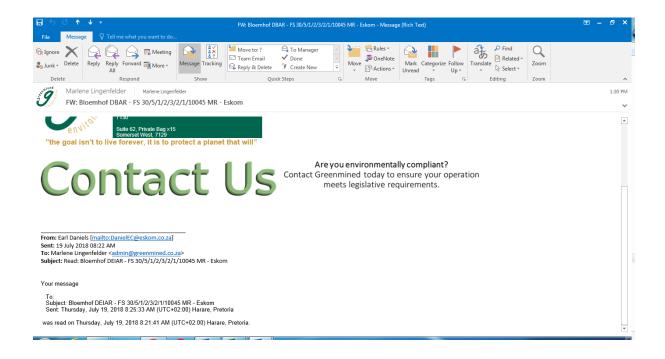
Justin

Yolandie Coetzee Greenmined Environmental Yolandie.c@greenmined.co.za

the goal isn't to live forever, it is to protect a planet that will

Greenmined Environmental (Pty) Ltd [Tel: 021 851 2673 | Fax: 086 546 0579 Office No 36, Baker Square Block 1, De Beers Avenue, Paardevlei, Somerset West, 7130 Postnet Suite 62, Private Bag X15, Somerset West, 7129 Directors: S Smit; R L Shedlock; C Weideman | Reg No: 2012/055565/07 | VAT No. 4040263032

🗄 5 O 🛧	↓ = Bloemhof DBAR - FS 30)/5/1/2/3/2/1/10045 MR -	Eskom - Message (HTML)	ॼ – ◻ ×				
File Messag	ge 🛛 🛛 🖓 Tell me what you want to do.							
Grignore X So Junk → Delete	Reply Reply Forward More *	Move	Mark Categorize Follow Unread • Up •	Translate				
Delete	Respond	Move	Tags 🖓	Editing Zoom 🔺				
so Marle	ne Lingenfelder danielec@esko	om.co.za'; 'Phindi.Rapudung	oane@eskom.co.za' 🔻	0 1 2018/07/18				
U Bloen	nhof DBAR - FS 30/5/1/2/3/2/1/	/10045 MR - Eskom		~				
Bloemhof D	EIAR Notic							
Good Day,								
Please find attached notification that the draft DEIAR & EMPR in terms of NEMA for the proposed mining of aggregate the remaining extent of the Farm Bloemhof 14, Parys, Which Falls in The Ngwathe Local Municipality in The Parys Administrative District, Free State Province, with reference number FS 30/5/1/2/3/2/1/10045 MR is now available for your perusal. A copy of the document can be obtained from Greenmined upon request or downloaded from the website at <u>www.greenmined.com</u> .								
Kind Regards/Vi Marlene Lingen Project Adminis				•				



FINAL COMMENTS RECEIVED FROM SAHRIS ON THE $13^{\rm TH}$ OF SEPTEMBER 2018





The stone caim that may indicate a grave is to be preserved in-situ with a 20 meter buffer zone. If this is not
possible, it must be proven that it is not a grave in which case no further actions are required.

 If any graves are located in future they should ideally be preserved in-situ or alternatively relocated according to existing legislation.

- Implementation of a chance find procedure.

Final comment

The SAHRA Archaeology, Palaeontology and Meteorites (APM) Unit endorses the recommendations in the HIA. In addition, the following conditions must be adhered to and must be incorporated into the Environmental Management Programme (EMPr) for implementation:

1. A section 36 permit must be obtained from SAHRA for the mitigation of graves.

Should any graves or objects of archaeological or palaeontological remains be found during construction activities, work must immediately stop in that area and the Environmental Control Officer (ECO) must be informed.

3. The ECO must inform the South African Heritage Recourse Agency (SAHRA) and contact an archaeologist and/or palaeontologist, depending on the nature of the find, to assess the importance and rescue them if necessary (with the relevant SAHRA permit). No work may be resumed in this area without the permission from the ECO and SAHRA.

If the newly discovered heritage resource is considered significant a Phase 2 assessment may be required. A permit from the responsible heritage authority will be needed.

5. A Chance Finds Procedures must be developed for the project to ensure that standard protocols and steps are followed should any heritage and/or fossil resources be uncovered during all phases of the project. These procedures should outline the steps and reporting structure to be followed in the instance that heritage resources are found. This must be included in the Environmental Awareness Plan.



Email: redelstorff@sahra.org.za CaseID: 12303

6. The EA must be submitted to the application If/when granted.

Should you have any further queries, please contact the designated official using the case number quoted. above in the case header.

Yours faithfully

Ragna Redelstor Heritage Officer South African Heritage Resources Agency

Philip Hine Acting Manager: Archaeology, Palaeontology and Meteorites Unit South African Heritage Resources Agency

ADMIN:

Direct URL to case: http://www.sahra.org.za/node/488719

Terms & Conditions:

- 1. This approval does not econerate the applicant from obtaining local authority approval or any other necessary approval for
- proposed work.
- 2. If any heritage resources, including greves or human remains, are encountered they must be reported to SAHRA immediately.
- 3. SAHRA reserves the right to request additional information as required.

EXAMPLE OF NOTIFICATION REGARDING THE RESUBMISSION OF FINAL FEIAR SENT TO INFORM THE STAKEHOLDERS AND I&AP'S ON THE 24TH OF JULY 2020



Reference Number: FS 30/5/1/2/3/2/1/10045 MR

To Whom It May Concern:

24 July 2020

Dear Sir / Madam

RE: RESUBMISSION OF FINAL ENVIRONMENTAL IMPACT ASSESMENT REPORT AND ENVIRONMENTAL MANAGEMENT PROGRAMME (DATED JULY 2020) FOR ENVIRONMENTAL AUTHORIZATION IN TERMS OF THE NATIONAL ENVIRONMENTAL MANAGEMENT ACT, 1998 (ACT NO. 107 OF 1998) NEMA AND THE ENVIRONMENTAL IMPACT ASSESSMENT (EIA) REGULATIONS 2017, IN RESPECT OF THE LISTED ACTIVITIES THAT HAVE BEEN TRIGGERED BY THE APPLICATION, THE REMAINING EXTENT OF THE FARM BLOEMHOF 14, PARYS, WHICH FALLS IN THE NGWATHE LOCAL MUNICIPALITY IN THE PARYS ADMINISTRATIVE DISTRICT, FREE STATE PROVINCE.

The FEIAR & EMPR in terms of NEMA for the proposed mining of aggregate the remaining extent of the Farm Bloemhof 14, Parys, Which Falls in The Ngwathe Local Municipality in The Parys Administrative District, Free State Province, with reference number FS 30/5/1/2/3/2/1/10045 MR is now available for your perusal. A copy of the document can be obtained from Greenmined upon request or downloaded from the website at <u>www.greenmined.com</u>. This will be available from Wednesday 29 July 2020.

Should you be interested your comments are kindly requested on this report. A thirty days commenting period, ending on 30 August 2020, will be allowed for stakeholders and I&AP's to submit their comments. All comments must be in writing and can be submitted via facsimile, email and/or mail.

If we do not receive any comments from you before the end of the commenting period, it will be accepted that you do not have any additional objections/comments with regards to the project.

We bust you will find this in order. Please do not hesitate to contact us in the event of any uncertainties.

Kind Regards

Sonette Smit Greenmined Environmental Sonette.s@greenmined.co.za

the goal isn't to live forever, it is to protect a planet that will

Greenmined Environmental (Pty) Ltd (Tel: 021 861 2673 | Fax: 088 548 0679 Office No 38, Baker Square Blook 1, De Beers Avenue, Paardevlei, Somerset West, 7130 Postnet Suite 82, Private Bag X16, Somerset West, 7129 Directors: 8 Smit; R L Shedlook; C Weideman | Reg No: 2012/065686/07 | VAT No. 4040263082

CORRESPONDENCE REGARDING THE RESUBMISSION OF FINAL FEIAR SENT TO INFORM ALL STAKEHOLDERS ON THE 24TH OF JULY 2020

Marlene Lingenfelder	
From:	Marlene Lingenfelder
Sent:	24 July 2020 01:33 PM
To:	'hod_office@detea.fs.gov.za'; 'hodoffice@fsworks.gov.za'; 'pa.hodagric@fs.agric.za';
	'nomfundo.douwjack@labour.gov.za'; 'tsotsotsom@freetrans.gov.za';
	'ntilit@dws.gov.za'; 'BlairV@dws.gov.za'; 'JansevanN@dws.gov.za'; 'MgwambaniM@dws.gov.za'; 'GroblerW@dws.gov.za'; 'Jordaanr@ngwathe.co.za';
	'magautal@ngwathe.co.za'; 'mgobidolo.za@gmail.com'; 'lindim@feziledabi.gov.za';
	'Judy Marx (ER'; 'danielec@eskom.co.za'; 'Phindl.Rapudungoane@eskom.co.za'
Subject	FEIAR Bloemhof 10045MR - Stakeholders
Dear Sir / Madam	
PROGRAMME (DATED JULY ENVIRONMENTAL MANAGEMI ASSESSMENT (EIA) REGULAT THE APPLICATION, THE REMA	ENVIRONMENTAL IMPACT ASSESMENT REPORT AND ENVIRONMENTAL MANAGEMENT 2020) FOR ENVIRONMENTAL AUTHORIZATION IN TERMS OF THE NATIONAL ENT ACT, 1998 (ACT NO. 107 OF 1998) NEMA AND THE ENVIRONMENTAL IMPACT IONS 2017, IN RESPECT OF THE LISTED ACTIVITIES THAT HAVE BEEN TRIGGERED BY JINING EXTENT OF THE FARM BLOEMHOF 14, PARYS, WHICH FALLS IN THE NGWATHE PARYS ADMINISTRATIVE DISTRICT, FREE STATE PROVINCE.
Which Falls in The Ngwathe Loca 30/5/1/2/3/2/1/10045 MR is now a	IEMA for the proposed mining of aggregate the remaining extent of the Farm Bloemhof 14, Parys, I Municipality in The Parys Administrative District, Free State Province, with reference number FS valiable for your perusal. A copy of the document can be obtained from Greenmined upon request t <u>www.greenmined.com</u> . This will be available from Wednesday 29 July 2020.
	nments are kindly requested on this report. A thirty days commenting period, ending on 30 August ders and I&AP's to submit their comments. All comments must be in writing and can be submitted
If we do not receive any comment additional objections/comments w	ts from you before the end of the commenting period, it will be accepted that you do not have any ith regards to the project.
We bust you will find this in order.	Please do not hesitate to contact us in the event of any uncertainties.
Kind Regards/Vriendelike Gro	zte
Marlene Lingenfelder	
Project Administrator	
ast and	el: 021 851 2673
	ax: 086 546 0579
- N 🖉 🖉 🚦	Init MO1. No 36 AECI sila
	aker Square, Peardavibi la Boars Avonua
	iomaisat West
	130
BUNN S	ulia 62, Privala Bagx15
	omariset West, 7129
"the goal isn't to live	forever, it is to protect a planet that will"
Please consider the environment	Lookna printing this o-mail
	1

5	Q 🕹 1	9, Q, Q	ج FEIAR Bloemhof 10045MR - Stakeholders - Message (HTML) ত - حجم المحافي ا	- @ ×
File	Message			
'Groble	Marlene FEIAR Bloe ffice@detea.fs rW@dws.gov.	/24 01:33 PM Lingenfelder mhof 10045MR - s.gov.za'; 'hodoffice za'; 'jordaanr@ngwa message on 2020/0	@Sworks.gov.za'; 'pa.hodagric@fs.agric.za'; 'momfundo.douvijack@labour.gov.za'; 'toototoom@freetrans.gov.za'; 'hilit@dvs.gov.za'; 'BlairV@dvs.gov.za'; 'JansevanN@dvs.gov.za'; 'MgwambanIM@dvs.gov.za'; athe.co.za'; 'magautal@ngwathe.co.za'; 'mgobidolo.za@gmal.com'; 'Indim@freziedabi.gov.za'; 'Judy Marx (ER'; 'danielec@eskom.co.za'; 'Phindl.Rapudungoane@eskom.co.za'	^
RE: RES ENVIRO	NMENTAL N	ANAGEMENT AC	RONMENTAL IMPACT ASSESMENT REPORT AND ENVIRONMENTAL MANAGEMENT PROGRAMME (DATED JULY 2020) FOR ENVIRONMENTAL AUTHORIZATION IN TERMS OF THE NAT CT, 1998 (ACT NO. 107 OF 1998) NEMA AND THE ENVIRONMENTAL IMPACT ASSESSMENT (EIA) REGULATIONS 2017, IN RESPECT OF THE LISTED ACTIVITIES THAT HAVE BEEN TRIGG ING EXTENT OF THE FARM BLOEMHOF 14, PARYS, WHICH FALLS IN THE NGWATHE LOCAL MUNICIPALITY IN THE PARYS ADMINISTRATIVE DISTRICT, FREE STATE PROVINCE.	
	FS 30/5/1/2/3		or the proposed mining of aggregate the remaining extent of the Farm Bloemhof 14, Parys, Which Falls in The Ngwathe Local Municipality in The Parys Administrative District, Free State Province, with re now available for your perusal. A copy of the document can be obtained from Greenmined upon request or downloaded from the website at <u>www.greenmined.com</u> . This will be available from Wednes	
can be s	ubmitted via f	facsimile, email and	ts are kindly requested on this report. A thirty days commenting period, ending on 30 August 2020 , will be allowed for stakeholders and I&AP's to submit their comments. All comments must be in writ reliable in a state of the commenting period, it will be accepted that you do not have any additional objections/comments with regards to the project.	ing and
We trust	you will find t	his in order. Pleas	se do not hesitate to contact us in the event of any uncertainties.	
Marlen Project	e Lingenfeld Administra	tor		
Č	envite goal isn'	Somers 7130 Suite 62 Somers	1851 2673 66 546 0579 9 garae, Paardevlei rs Avenue set West 2, Private Bag x15 set West, 7129 Ver, It is to protect a planet that will?"	
ale	a san isn			Ŧ
⊟ 5	ত ↑	ψ =	Delivered: FELAR Bloemhof 10045MR - Stakeholders - Report ? 📧 - 🗆 🗙	

H D C		Ŧ	Delivered: FEIAR Bloemhof 10045MR - Stakeholders - Report				? 📧 – 🗆 🗙
File	Report						
Delete For	orward More	Move *	Mark Categorize Follow Unread • Up • Tags	✔ Find Related ▼ Select ▼ Find	Zoom Zoom		~
			ion@smtpcorp.com>	TIIG	20011	Sent	Fri 2020/07/24 01:40 PM
	arlene Lingenfelde		ongamptorp.com/			Sent	111 2020/07/24 01.40 111
Subject De	elivered: FEIAR B	loemhof 10045	5MR - Stakeholders				
<u>Phindi.Ra</u>	apudungoane@	@eskom.co.z	livered to the followi	ng recipien	ts:		

CORRESPONDENCE REGARDING THE RESUBMISSION OF FINAL FEIAR SENT TO INFORM ALL NEIGHBOURS AND I&AP'S ON THE 24TH OF JULY 2020

Marlene Lingenfe	lder
From:	Marlene Lingenfelder
Sent:	24 July 2020 01:33 PM
To:	mail@coetzeesattorneys.com; kielyboden@yahoo.com;
	mailtojohan@minmetservices.com; nomvula@minmetservices.com;
	johan@minmetservices.com
Subject:	FEIAR Bloemhof 10045MR - Neighbours

Dear Sir / Madam

RE: RESUBMISSION OF FINAL ENVIRONMENTAL IMPACT ASSESMENT REPORT AND ENVIRONMENTAL MANAGEMENT PROGRAMME (DATED JULY 2020) FOR ENVIRONMENTAL AUTHORIZATION IN TERMS OF THE NATIONAL ENVIRONMENTAL MANAGEMENT ACT, 1998 (ACT NO. 107 OF 1998) NEMA AND THE ENVIRONMENTAL IMPACT ASSESSMENT (EIA) REGULATIONS 2017, IN RESPECT OF THE LISTED ACTIVITIES THAT HAVE BEEN TRIGGERED BY THE APPLICATION, THE REMAINING EXTENT OF THE FARM BLOEMHOF 14, PARYS, WHICH FALLS IN THE NGWATHE LOCAL MUNICIPALITY IN THE PARYS ADMINISTRATIVE DISTRICT, FREE STATE PROVINCE.

The FEIAR & EMPR in terms of NEMA for the proposed mining of aggregate the remaining extent of the Farm Bloemhof 14, Parys, Which Falls in The Ngwathe Local Municipality in The Parys Administrative District, Free State Province, with reference number FS 3015/1/2/3/2/1/10045 MR is now available for your perusal. A copy of the document can be obtained from Greenmined upon request or downloaded from the website at <u>www.greenmined.com</u>. This will be available from Wednesday 29 July 2020.

Should you be interested your comments are kindly requested on this report. A thirty days commenting period, ending on 30 August 2020, will be allowed for stakeholders and I&AP's to submit their comments. All comments must be in writing and can be submitted via facsimile, email and/or mail.

If we do not receive any comments from you before the end of the commenting period, it will be accepted that you do not have any additional objections/comments with regards to the project.

We bust you will find this in order. Please do not hesitate to contact us in the event of any uncertainties.

Kind Regards/Vriendelike Groete Marlene Lingenfelder Project Administrator



Please consider the environment before printing this e-mail

8	는 이 ↑ ↓ 유, 유, 우, 후 FEJAR Bloemhof 10045MR - Neighbours - Message (HTML) 团	- @ ×
File	Message 🛛 Tell me what you want to do	
	Fri 2020/07/24 01:33 PM Marlene Lingenfelder FRAR Bloemhof 10045MR - Nejabours al@coetzeesattameys.com; kelyboden@yahoo.com; malto;ohan@minmetservices.com; johan@minmetservices.com sitem was not completely updated during the last sync with the server. Click here to review other versions.	
-		^
Dear	r Sir / Madam	<u> </u>
RE: ENV	RESUBMISSION OF FINAL ENVIRONMENTAL IMPACT ASSESMENT REPORT AND ENVIRONMENTAL MANAGEMENT PROGRAMME (DATED JULY 2020) FOR ENVIRONMENTAL AUTHORIZATION IN TERMS OF THE N IRONMENTAL MANAGEMENT ACT, 1998 (ACT NO. 107 OF 1998) NEMA AND THE ENVIRONMENTAL IMPACT ASSESSMENT (EIA) REGULATIONS 2017, IN RESPECT OF THE LISTED ACTIVITIES THAT HAVE BEEN TR THE APPLICATION, THE REMAINING EXTENT OF THE FARM BLOEMHOF 14, PARYS, WHICH FALLS IN THE NGWATHE LOCAL MUNICIPALITY IN THE PARYS ADMINISTRATIVE DISTRICT, FREE STATE PROVINCE.	
num	FEIAR & EMPR in terms of NEMA for the proposed mining of aggregate the remaining extent of the Farm Bloemhof 14, Parys, Which Falls in The Ngwathe Local Municipality in The Parys Administrative District, Free State Province, with ber FS 3015/1/2/3/2/1/10045 MR is now available for your perusal. A copy of the document can be obtained from Greenmined upon request or downloaded from the website at <u>www.greenmined.com</u> . This will be available from Wed 2020.	reference tesday 29
can b	uld you be interested your comments are kindly requested on this report. A thirty days commenting period, ending on 30 August 2020 , will be allowed for stakeholders and I&AP's to submit their comments. All comments must be in v be submitted via facsimile, email and/or mail. do not receive any comments from you before the end of the commenting period, it will be accepted that you do not have any additional objections/comments with regards to the project.	witing and
We t	trust you will find this in order. Please do not hesitate to contact us in the event of any uncertainties.	
Mar Proj	i Regards/Vriendelike Groete Iene Lingenfelder ect Administrator	
9	Tel. 021 851 2673 Fax: 080 546 0679 Unit MO1, No 36 AcCl site Back regardered De Beers Avenue Somerset West 7130 Sunte S2, Private Bag x15 Somerset West, 7129	Ŧ
-		Ŧ

			Delivered: FEJAR Bloemhof 10045MR - Neighbours - Report					? 🗷 – 🗆 🗙
File	Report							
X Delete	Forward More	Move *	Mark Categorize Follow Unread • Up •	 ✓ Find ind <liind< li=""> ind <liind< li=""></liind<></liind<>	Q Zoom			
Delete	Respond	Move	Tags	Find	Zoom			~
From To Subject	Mail Delivery Syste Marlene Lingenfeld Delivered: FEIAR B	ler	ion@smtpcorp.com> 5MR - Neighbours				Sent	Fri 2020/07/24 01:34 PM
	message ha		livered to the follow	ing recipier	nts:			
	ct: FEIAR Bloem		- Neighbours					

	5 (5 ↑ ¥	Ŧ	Expanded: FEIAR Bloemhof 10045MR - Neighbours - Report					Æ	-		×
File Delete	Report	Move •	Mark Categorize Follow Unread • Up •	 ✓ Find Related ▼ Select ▼ 	Q Zoom						
Delete From To Subject	Respond Mail Delivery Syste Marlene Lingenfeld Expanded: FEIAR	er	Tags EMON@mib.parys.co.za> 5MR - Neighbours	Find	Zoom	Ser	nt Fri	i 2020/	/07/24	01:3	* 34 PM
mail	r message ha	<u>ys.com</u>	livered to the follow	ing groups:							

H 5	() 🛧 🤟 🛱 🛱 후 🦷 Read: FEIAR Bloemhof 10045MR - Neighbours - Message (HTML)	Ā	-	×
File	Message Q Tell me what you want to do			
	Fri 2020/07/24 02:06 PM Charine Van Zyl <j3@coetzeesattorneys.com> Read: FEIAR Bloemhof 10045MR - Neighbours</j3@coetzeesattorneys.com>			
To Marle	ne Lingenfelder			^
	TT00001 - bytes			

UPLOAD ONTO SAHRIS ON THE 27TH OF JULY 2020

Not secure sahrissahra.org.za/case/bloemhof-mining-right Not secure sahrissahra.org.za/case/bloemhof-mining-right Image: Construction of the second	g Right SAHRA × +	
Add new comment Subscribe to: This post 103 reads CaseHeader LocationInfo Admin Status: SUBMITTED HeritageAuthority(s): SAHRA HFS Case Type: Section 38 (8) - Statutory Comment Required Development Type: Borrow Pits ProposalDescription: Incalo Crushing and Aggregates (Pty) Ltd intends to apply for a mining right to mine 25.4 ha of the remaining extent of the farm Bloembol 14, Parys, which falls in the Ngwathe Local Municipality in the Parys administrative district, Free State Province. ApplicationDate: Wednesday, March 7, 2018 - 11:19 CaselD: 2030 ApplicationDate: Volament of the remaining right to mine 25.4 ha of the remaining extent of the farm Bloembol Aggregates (Pty) Ltd intends to apply for a mining right to mine 25.4 ha of the remaining extent of the farm Bloembol Aggregates (Pty) Ltd intends to apply a sommistrative district, Free State Province. ApplicationDate: Wednesday, March 7, 2018 - 11:19 CaselD: 2030 ApplicationBoord forginal pdf 8 1. Bloemhof Crignal pdf 2. Bloemhof forgal pdf 3. Inzalo Bloemhof DSR 00.pdf 3. Inzalo Bloemhof FSR 00.pdf 4. Inzalo Bloemhof FELAR 00.pdf 5.<) Not secure sahris.sahra.org.za/cases/bloemhof-mining-right	🏂 @ 🛧 🗾 🛤
Add new comment Subscribe to: This post 103 reads CaseHeader LocationInfo Admin Status: SUBMITTED HeritageAuthority[s]: SAHRA HFS Case Type: Section 30 (8) - Statutory Comment Required Development Type: Borrow Pits ProposalDescription: Incomment Superset (Pry) Ltd intends to apply for a mining right to mine 25.4 ha of the remaining extent of the farm Bloemhof 14, Parys, which falls in the Ngwathe Local Municipality in the Parys administrative district, Free State Province. ApplicationDate: Wednesday, March 7, 2018 - 11:19 CaseID: 12030 ApplicationBate: Wednesday, March 7, 2018 - 11:19 CaseID: 12030 Other Keferences: Heritage Reports: Heritage Reports: 1A Blo Bloemhof Criginal pdf A Blob Bloemhof OSR 00.pdf Section 30 Strong and Apple Cost of Strong and Apple Cost of Strong and Cost of Strong and Cost of Strong and Apple Cost of Strong and Cost of Strong apple A Blob Bloemhof OSR 00.pdf Incato Bloemhof FSR 00.pdf A Incato Bloemhof FELAR July 2020 pdf Incato Bloemhof FELAR July 2020 pdf	very 📀 New Tab 🔇 RSG Listen Live RSG	
CaseHeader LocationInfo Admin Status: SUBMITTED HeritageAuthority(s): SAHRA HFS Case Type: Section 38 (8) - Statutory Comment Required Development Type: Borow Pits ProposalDescription: Inzalo Crushing and Aggregates (Pty) Ltd intends to apply for a mining right to mine 25.4 ha of the remaining extent of the farm Bloemhof 14, Parys, which falls in the Ngwathe Local Municipality in the Parys administrative district, Free State Province. ApplicationDate: Wednesday, March 7, 2018 - 11:19 Casel 12:12303 Applicants: Wellington Sandile Mazibuko Consultants/Experts: Yolandie du Preez OtherReferences: MeferenceList: Meferences MeferenceList: Bloemhof Orginal pdf Bloemhof Das Do pdf Inzalo Bloemhof DSR:00 pdf A Inzalo Bloemhof DSR:00 pdf Inzalo Bloemhof FEAR 00 pdf A Inzalo Bloemhof DSR:00 pdf Inzalo Bloemhof FEAR 00 pdf	Disonnisi nining rugin	Comments
CaseHeader LocationInfo Admin Status: Status: SUBMITTED HeritageAuthority(s): SAHRA HS Case Type: Section 38 (8) - Statutory Comment Required Development Type: Sortion 918 ProposalDescription: Inzalo Crushing and Aggregates (Pty) Ltd intends to apply for a mining right to mine 25.4 ha of the remaining extent of the farm Bloemhof 14, Parys, which falls in the Ngwathe Local Municipality in the Parys administrative district. Free State Province. ApplicationDate: Wednesday, March 7, 2018 - 11:19 Casel 1:2303 ApplicationSamalite Mazibuoko Consultantis/Experits: Yolandie du Preez OtherReferences: Heritage Reports: HA Bloemhof Bloemhof Orginal pdf Bloemhof DSR.00.pdf Bloemhof DSR.00.pdf Inzalo Bloemhof FRR.00.pdf Bloemhof FRR.00.pdf Set Juszio Bloemhof FRA.00.pdf Bloemhof FRA.00.pdf Inzalo Bloemhof FRA.00.pdf Bloemhof FICAR 0.0.pdf Mazio Bloemhof FICAR 0.0.pdf	Add new comment Subscribe to: This post 103 reads	Data DecStatus
Status: SUBMITTED HeritageAuthority(s): SAHRA HFS Case Type: Section 38 (6): Statutory Comment Required Development Type: Borrow Pits ProposalDescription: Inzalo Crushing and Aggregates (Phy) Lid intends to apply for a mining right to mine 25.4 ha of the remaining extent of the farm Bloemhof 14, Parys, which falls in the Ngwathe Local Municipality in the Parys administrative district, Free State Province. ApplicationData: Wellington Sandle Mazibuko Consultantis/Experts: Yolding du Preez OtherReferences: Heritage Reports: HIA Bloemhof ReferenceLis: Method Bloemhof DSR 00.pdf 1. Is Bloemhof DSR 00.pdf 2. Inzalo Bloemhof FRA.00.pdf 3. Inzalo Bloemhof FELAR July 2020.pdf	CaseHeader LocationInfo Admin	
Status: SUBMITIED HeritageAutority(s): SAHRA HFS Case Type: Section 38 (8) - Statutory Comment Required Development Type: Borrow Pits ProposalDescription: Inzalo Crushing and Aggregates (Pty) Ltd intends to apply for a mining right to mine 25.4 ha of the remaining extent of the farm Bloemhof 14, Parys, which falls in the Ngwathe Local Municipality in the Parys administrative district, Free State Province. Application: Wedinesday, March 7, 2018 - 11:19 CaseID: 12303 Applicants: Wedington Sandile Mazibuko ConsultatifExperits: Yolandie du Preez OtherReferences: Heritage Reports: HIA Bloemhof ReferenceList: AdditionalDocuments 1. B DD Bloemhof Original.pdf 2. Bloemhof Instalu Land Use.pdf 3. Inzalo Bloemhof FSR.00.pdf 4. Inzalo Bloemhof FFLAR July 2020.pdf		
HeritageAuthority(s): SAHRA HFS Case Type: Section 38 (c) - Statutory Comment Required Development Type: Borrow Pits ProposalDescription: Inzalo Crushing and Aggregates (Pty) Ltd intends to apply for a mining right to mine 25.4 ha of the remaining extent of the farm Bloemhof 14, Parys, which falls in the Ngwathe Local Municipality in the Parys administrative district, Free State Province. ApplicationDate: Wednesday, March 7, 2018 - 11:19 CaseID: 12303 ApplicationBate: Wednesday, March 7, 2018 - 11:19 CaseID: 12303 Applicatis: Wellington Sandile Mazibuko Consultants! Experts: Yolandie du Preez OtherReferences: Heritage Reports: HA Bloemhof ReferenceList: MellionalDocuments 1. BID Bloemhof OSR 00.pdf 3. Pinzalo Bloemhof DSR 00.pdf 4. Inzalo Bloemhof FEIAR Joby 2020 pdf	Status: SUBMITTED	
Case Type: Section 38 (ii) - Statutory Comment Required Development Type: Borrow Pits ProposalDescription: Inzalo Crushing and Aggregates (Pty) Ltd intends to apply for a mining right to mine 25.4 ha of the remaining extent of the farm Bloemhof 14, Parys, which falls in the Ngwathe Local Municipality in the Parys administrative district, Free State Province. ApplicationDate: Wednesday, March 7, 2018 - 11:19 CaseID: 1203 Applicants: Welington Sandile Mazibuko Consultants/Experts: Yolancie du Preez OtherReferences: Heritage Reports: HIA Bloemhof ReferenceList: ModifionalDocuments 1. Bib Bloemhof DSR, 00, pdf 3. Pinzalo Bloemhof FSR, 00, pdf 4. Gi Inzalo Bloemhof FEIAR, July 2020, pdf		
Development Type: Borrow Pits ProposalDescription: Inzalo Crushing and Aggregates (Phy) Ltd intends to apply for a mining right to mine 25.4 ha of the remaining extent of the farm Bloemhof 14, Parys, which falls in the Ngwathe Local Municipality in the Parys administrative district, Free State Province. ApplicationDate: Wednesday, March 7, 2018 - 11:19 CaseID: 12303 Applicants: Wedington Sandile Mazibuko Consultants/Experts: Yolandie du Preez OtherReferences: Heritage Reports: HIA Bloemhof ReferenceList: AdditionalDocuments 1. Blo Bloemhof Driginal.pdf 2. Bloemhof DSR 00.pdf 3. Inzalo Bloemhof FSR.00.pdf 3. Inzalo Bloemhof FSR.00.pdf 4. Inzalo Bloemhof FELAR July 2020.pdf		
ProposalDescription: Inzalo Crushing and Aggregates (Pty) Ltd intends to apply for a mining right to mine 25.4 ha of the remaining extent of the farm Bloemhof 14, Parys, which falls in the Ngwathe Local Municipality in the Parys administrative district, Free State Province. ApplicationDate: Wednesday, March 7, 2018 - 11:19 CaseID: 12303 Applicants: Wellington Sandile Mazibuko Consultants/Experts: Yolandie du Preez OtherReferences: Heritage Reports: HIA Bloemhof ReferenceList: AdditionalDocuments 1. BiD Bloemhof Original.pdf 2. Bloemhof DSR.00.pdf 3. Inzalo Bloemhof FEIAR.00.pdf 5. Inzalo Bloemhof FEIAR.00.pdf 6. Inzalo Bloemhof FEIAR.00.pdf		
Inzalo Crushing and Aggregates (Pty) Ltd intends to apply for a mining right to mine 25.4 ha of the remaining extent of the farm Bloemhof 14, Parys, which falls in the Ngwathe Local Municipality in the Parys administrative district, Free State Province. ApplicationDate: Wednesday, March 7, 2018 - 11:19 CaseID: 12303 Applicants: Wellington Sandile Mazibuko Consultants/Experts: Yolandie du Preez OtherReferences: Heritage Reports: HIA Bloemhof ReferenceList: AdditionalDocuments 1. B DD Bloemhof Orginal.pdf 3. B Inzalo Bloemhof JSR.00.pdf 4. Inzalo Bloemhof FEIAR July 2020.pdf		📫 Like 0 😏 Tweet 🛛 in 🖂
farm Bloemhof 14, Parys, which falls in the Ngwathe Local Municipality in the Parys administrative district, Free State Province. ApplicationDate: Wednesday, March 7, 2018 - 11:19 CaseID: 12303 Applicants: Welington Sandile Mazibuko Consultants/Experts: Yolandie du Preez OtherReferences: Heritage Reports: HIA Bloemhof ReferenceList: AdditionalDocuments 1. I BID Bloemhof Original.pdf 2. Bloemhof DSR.00.pdf 3. Inzalo Bloemhof FSR.00.pdf 5. Inzalo Bloemhof FEIAR July 2020.pdf		+
Province. ApplicationDate: Wednesday, March 7, 2018 - 11:19 CaseID: 1203 Applicants: Wellington Sandile Mazibuko Consultants/Experts: Yolandie du Preez OtherReferences: Heritage Reports: HIA Bloemhof ReferenceList: AdditionalDocuments 1. Il BID Bloemhof Original.pdf 2. Il Blo Bloemhof Inzalo Land Use.pdf 3. Il Inzalo Bloemhof DSR.00.pdf 4. Inzalo Bloemhof FSR.00.pdf 5. Il Inzalo Bloemhof FEIAR.00.pdf 6. Il Inzalo Bloemhof FEIAR.00.pdf		
ApplicationDate: Wednesday, March 7, 2018 - 11:19 CaseID: 12303 Applicants: Wellington Sandile Mazibuko Consultants/Experts: Yolandie du Preez OtherReferences: Heritage Reports: HIA Bloemhof ReferenceList: AdditionalDocuments 1. BID Bloemhof Original.pdf 2. Bloemhof Inzalo Land Use.pdf 3. Inzalo Bloemhof FSR.00.pdf 4. Inzalo Bloemhof FEIAR.00.pdf 5. Inzalo Bloemhof FEIAR.00.pdf		
Applicants: Welington Sandile Mazibuko Consultants/Experts: Yolandie du Preez OtherReferences: Heritage Reports: HIA Bloemhof ReferenceList: AdditionalDocuments 1. I BID Bloemhof Original.pdf 2. Bloemhof Inzalo Land Use.pdf 3. Inzalo Bloemhof DSR.00.pdf 4. Inzalo Bloemhof FSR.00.pdf 5. Inzalo Bloemhof FEIAR 00.pdf 6. Inzalo Bloemhof FEIAR July 2020.pdf		
Consultants/Experts: Yolandie du Preez OtherReferences: Heritage Reports: HIA Bloemhof ReferenceList: AdditionalDocuments 1. Il BID Bloemhof Original.pdf 2. Il Bloemhof Inzalo Land Use.pdf 3. Il Inzalo Bloemhof DSR.00.pdf 4. Il Inzalo Bloemhof FSR.00.pdf 5. Il Inzalo Bloemhof FEIAR.00.pdf 6. Il Inzalo Bloemhof FEIAR.00.pdf		
OtherReferences: Heritage Reports: HIA Bloemhof ReferenceList: AdditionalDocuments 1. Image: BiD Bloemhof Original.pdf 2. Image: Bloemhof Data Land Use.pdf 3. Image: Bloemhof DSR.00.pdf 4. Image: Bloemhof FSR.00.pdf 5. Image: Bloemhof FEIAR.00.pdf 6. Image: Bloemhof FEIAR July 2020.pdf		
Heritage Reports: HIA Bloemhof ReferenceList: AdditionalDocuments 1. BID Bloemhof Original.pdf 2. Bloemhof Inzalo Land Use.pdf 3. Inzalo Bloemhof DSR.00.pdf 4. Inzalo Bloemhof FEIAR.00.pdf 5. Inzalo Bloemhof FEIAR.00.pdf 6. Inzalo Bloemhof FEIAR July 2020.pdf		
ReferenceList: AdditionalDocuments 1. Image: BID Bloemhof Original.pdf 2. Image: Bloemhof Inzalo Land Use.pdf 3. Image: Inzalo Bloemhof DSR.00.pdf 4. Image: Inzalo Bloemhof FISR.00.pdf 5. Image: Inzalo Bloemhof FEIAR.00.pdf 6. Image: Inzalo Bloemhof FEIAR.July 2020.pdf		
1. Image: BID Bloemhof Original.pdf 2. Image: Bloemhof Inzalo Land Use.pdf 3. Image: Bloemhof DSR.00.pdf 4. Image: Bloemhof FSR.00.pdf 5. Image: Bloemhof FEIAR.00.pdf 6. Image: Bloemhof FEIAR July 2020.pdf		
1. Image: BID Bloemhof Original.pdf 2. Image: Bloemhof Inzalo Land Use.pdf 3. Image: Bloemhof DSR.00.pdf 4. Image: Bloemhof FSR.00.pdf 5. Image: Bloemhof FEIAR 00.pdf 6. Image: Bloemhof FEIAR July 2020.pdf		
2. a Bloemhof Inzalo Land Use.pdf 3. a Inzalo Bloemhof DSR.00.pdf 4. a Inzalo Bloemhof FSR.00.pdf 5. a Inzalo Bloemhof FEIAR.00.pdf 6. a Inzalo Bloemhof FEIAR July 2020.pdf		
3. Inzalo Bloemhof DSR.00.pdf 4. Inzalo Bloemhof FSR.00.pdf 5. Inzalo Bloemhof FEIAR.00.pdf 6. Inzalo Bloemhof FEIAR July 2020.pdf		
4. Inzalo Bloemhof FSR.00.pdf 5. Inzalo Bloemhof FEIAR.00.pdf 6. Inzalo Bloemhof FEIAR July 2020.pdf		
5. d Inzalo Bloemhof FEIAR. 00.pdf 6. d Inzalo Bloemhof FEIAR July 2020.pdf		
6. Inzalo Bloemhof FEIAR July 2020.pdf		
1º Chat (7)	6. 🗹 Inzalo Bloemhof FEIAR July 2020.pdf	
		L Chat (7)

-END OF PUBLIC PARTICIPATION PROCESS-