SCREENING REPORT FOR AN ENVIRONMENTAL AUTHORIZATION AS REQUIRED BY THE 2014 EIA REGULATIONS – PROPOSED SITE ENVIRONMENTAL SENSITIVITY

EIA Reference number: 14//12/16/3/3/2/2152

Project name: Pofadder WEF 3 **Project title:** Pofadder WEF 3

Date screening report generated: 18/07/2022 09:56:18

Applicant: Pofadder Wind Energy Facility 3 (Pty) Ltd

Compiler: SiVEST

Compiler signature: VIII

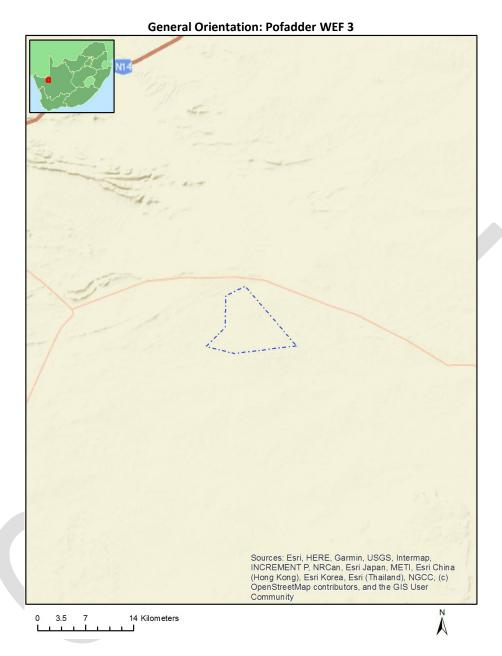
Application Category: Utilities Infrastructure | Electricity | Generation | Renewable | Wind

Table of Contents

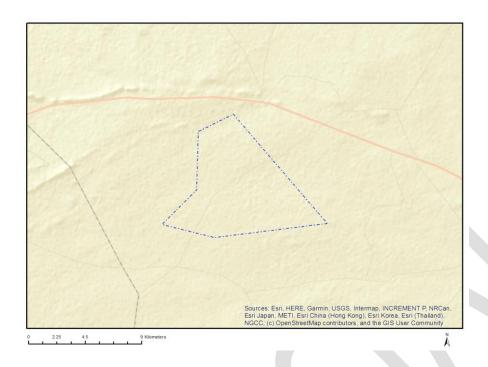
P	Proposed Project Location	3
	Orientation map 1: General location	3
١	Лар of proposed site and relevant area(s)	4
	Cadastral details of the proposed site	4
	Wind and Solar developments with an approved Environmental Authorisation or applications under consideration within 30 km of the proposed area	4
	Environmental Management Frameworks relevant to the application	5
E	nvironmental screening results and assessment outcomes	5
	Relevant development incentives, restrictions, exclusions or prohibitions	5
	Map indicating proposed development footprint within applicable development incentive, estriction, exclusion or prohibition zones	
	Proposed Development Area Environmental Sensitivity	7
	Specialist assessments identified	
F	Results of the environmental sensitivity of the proposed area.	10
	MAP OF RELATIVE AGRICULTURE THEME SENSITIVITY	10
	MAP OF RELATIVE ANIMAL SPECIES THEME SENSITIVITY	
	MAP OF RELATIVE AQUATIC BIODIVERSITY THEME SENSITIVITY	12
	MAP OF RELATIVE ARCHAEOLOGICAL AND CULTURAL HERITAGE THEME SENSITIVITY	13
	MAP OF RELATIVE AVIAN (WIND) THEME SENSITIVITY	14
	MAP OF RELATIVE BATS (WIND) THEME SENSITIVITY	15
	MAP OF RELATIVE CIVIL AVIATION (WIND) THEME SENSITIVITY	16
	MAP OF RELATIVE DEFENCE (WIND) THEME SENSITIVITY	17
	MAP OF RELATIVE FLICKER THEME SENSITIVITY	18
	MAP OF RELATIVE LANDSCAPE (WIND) THEME SENSITIVITY	19
	MAP OF RELATIVE PALEONTOLOGY THEME SENSITIVITY	20
	MAP OF RELATIVE NOISE THEME SENSITIVITY	21
	MAP OF RELATIVE PLANT SPECIES THEME SENSITIVITY	22
	MAP OF RELATIVE RFI (WIND) THEME SENSITIVITY	23
	MAP OF RELATIVE TERRESTRIAL BIODIVERSITY THEME SENSITIVITY	24

Proposed Project Location

Orientation map 1: General location



Map of proposed site and relevant area(s)



Cadastral details of the proposed site

Property details:

No	Farm Name	Farm/ Erf No	Portion	Latitude	Longitude	Property Type
1	GANNA-POORT	202	0	29°19'42.71S	19°41'12.96E	Farm
2	LOVEDALE	201	0	29°19'8.63S	19°45'25.99E	Farm
3	LOVEDALE	201	0	29°19'8.63S	19°45'25.99E	Farm Portion
4	GANNA-POORT	202	0	29°19'42.71S	19°41'12.96E	Farm Portion

Development footprint¹ vertices: No development footprint(s) specified.

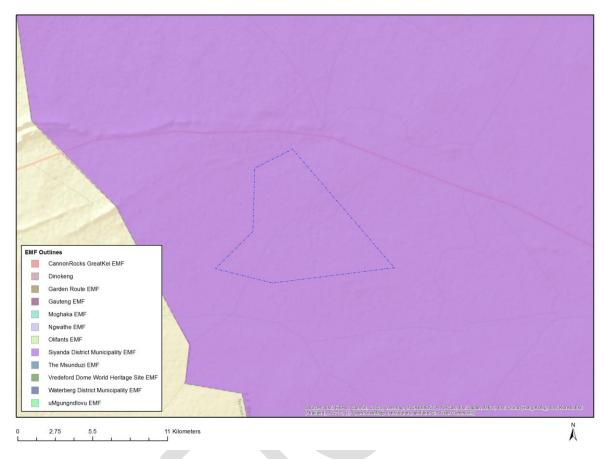
Wind and Solar developments with an approved Environmental Authorisation or applications under consideration within 30 km of the proposed area

No nearby wind or solar developments found.

Page 4 of 24

¹ "development footprint", means the area within the site on which the development will take place and incudes all ancillary developments for example roads, power lines, boundary walls, paving etc. which require vegetation clearance or which will be disturbed and for which the application has been submitted.

Environmental Management Frameworks relevant to the application



Environme ntal	LINK
Manageme	
nt	
Framework	
Siyanda District Municipality EMF	https://screening.environment.gov.za/ScreeningDownloads/EMF/SIYANDA_EMF_ REPORT_2008.doc

Environmental screening results and assessment outcomes

The following sections contain a summary of any development incentives, restrictions, exclusions or prohibitions that apply to the proposed development site as well as the most environmental sensitive features on the site based on the site sensitivity screening results for the application classification that was selected. The application classification selected for this report is: Utilities Infrastructure | Electricity | Generation | Renewable | Wind.

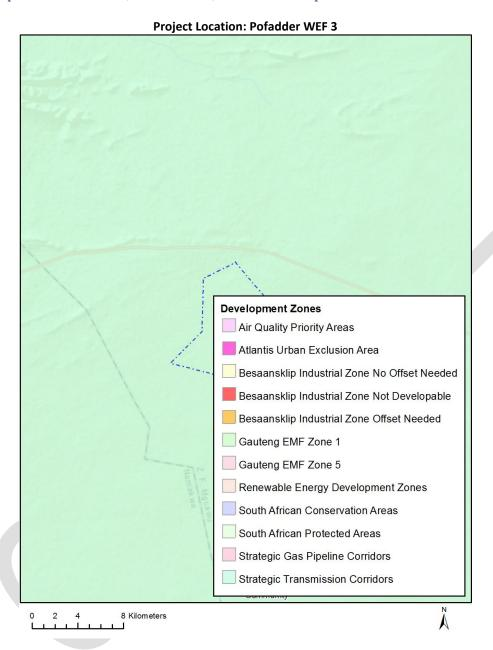
Relevant development incentives, restrictions, exclusions or prohibitions

The following development incentives, restrictions, exclusions or prohibitions and their implications that apply to this site are indicated below.

Incentive	Implication
, restrictio	
n or	
prohibiti	
on	
Strategic	https://screening.environment.gov.za/ScreeningDownloads/DevelopmentZones/Co
Transmissi	mbined EGI.pdf
on	
Corridor-	
Northern	
corridor	



Map indicating proposed development footprint within applicable development incentive, restriction, exclusion or prohibition zones



Proposed Development Area Environmental Sensitivity

The following summary of the development site environmental sensitivities is identified. Only the highest environmental sensitivity is indicated. The footprint environmental sensitivities for the proposed development footprint as identified, are indicative only and must be verified on site by a suitably qualified person before the specialist assessments identified below can be confirmed.

Theme	Very High sensitivity	High sensitivity	Medium sensitivity	Low sensitivity
Agriculture Theme			Χ	
Animal Species Theme		Х		

Page 7 of 24

<u>Disclaimer applies</u>
18/07/2022

Aquatic Biodiversity Theme	Х			
Archaeological and Cultural				Х
Heritage Theme				
Avian (Wind) Theme				Х
Bats (Wind) Theme		Х		
Civil Aviation (Wind) Theme				Х
Defence (Wind) Theme				Х
Flicker Theme	Х			
Landscape (Wind) Theme	Х			
Paleontology Theme			Х	
Noise Theme	Х			
Plant Species Theme			Х	
RFI (Wind) Theme	Х			
Terrestrial Biodiversity Theme	Х			

Specialist assessments identified

Based on the selected classification, and the environmental sensitivities of the proposed development footprint, the following list of specialist assessments have been identified for inclusion in the assessment report. It is the responsibility of the EAP to confirm this list and to motivate in the assessment report, the reason for not including any of the identified specialist study including the provision of photographic evidence of the site situation.

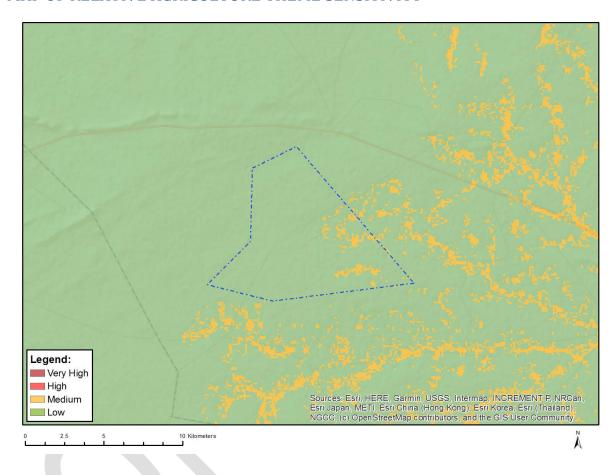
N Special Assessment Protocol o ist assess		Assessment Protocol
	ment	
1	Agricult ural Impact Assessm ent	https://screening.environment.gov.za/ScreeningDownloads/AssessmentProtocols/Gazetted WindAndSolar Agriculture Assessment Protocols.pdf
2	Landsca pe/Visu al Impact Assessm ent	https://screening.environment.gov.za/ScreeningDownloads/AssessmentProtocols/Gazetted General Requirement Assessment Protocols.pdf
3	Archaeo logical and Cultural Heritage Impact Assessm ent	https://screening.environment.gov.za/ScreeningDownloads/AssessmentProtocols/Gazetted General Requirement Assessment Protocols.pdf
4	Palaeon tology Impact Assessm ent	https://screening.environment.gov.za/ScreeningDownloads/AssessmentProtocols/Gazetted General Requirement Assessment Protocols.pdf
5	Terrestri al Biodiver sity Impact Assessm ent	https://screening.environment.gov.za/ScreeningDownloads/AssessmentProtocols/Gazetted_Terrestrial_Biodiversity_Assessment_Protocols.pdf

6	Aquatic Biodiver	https://screening.environment.gov.za/ScreeningDownloads/AssessmentProtocols
	sity	/Gazetted Aquatic Biodiversity Assessment Protocols.pdf
	Impact	
	Assessm	
7	ent Avian	https://screening.environment.gov.za/ScreeningDownloads/AssessmentProtocols
'	Impact	/Gazetted Avifauna Assessment Protocols.pdf
	Assessm	/Gazetted_Aviiaulia_Assessillent_Frotocois.pdi
	ent	
8	Civil	https://screening.environment.gov.za/ScreeningDownloads/AssessmentProtocols
	Aviation Assessm	/Gazetted_Civil_Aviation_Installations_Assessment_Protocols.pdf
	ent	
9	Defense	https://screening.environment.gov.za/ScreeningDownloads/AssessmentProtocols
	Assessm	/Gazetted Defence Installations Assessment Protocols.pdf
	ent	
1 0	RFI Assessm	https://screening.environment.gov.za/ScreeningDownloads/AssessmentProtocols
	ent	/Gazetted General Requirement Assessment Protocols.pdf
1	Noise	https://screening.environment.gov.za/ScreeningDownloads/AssessmentProtocols
1	Impact	/Gazetted Noise Impacts Assessment Protocol.pdf
	Assessm	
1	ent Flicker	https://screening.environment.gov.za/ScreeningDownloads/AssessmentProtocols
2	Assessm	/Gazetted General Requirement Assessment Protocols.pdf
	ent	/Gazetted General Requirement Assessment Protocols.pur
1	Traffic	https://screening.environment.gov.za/ScreeningDownloads/AssessmentProtocols
3	Impact	/Gazetted General Requirement Assessment Protocols.pdf
	Assessm ent	
1	Geotech	https://screening.environment.gov.za/ScreeningDownloads/AssessmentProtocols
4	nical	/Gazetted General Requirement Assessment Protocols.pdf
	Assessm	7 Care Care Care Care Care Care Care Care
1	ent Socio-	https://energing.com/ingrenert.com/s/forespineDevelopeds/AccessorestDectacele
5	Economi	https://screening.environment.gov.za/ScreeningDownloads/AssessmentProtocols
	C	/Gazetted General Requirement Assessment Protocols.pdf
	Assessm	
	ent	
1 6	Plant	https://screening.environment.gov.za/ScreeningDownloads/AssessmentProtocols
0	Species Assessm	/Gazetted Plant Species Assessment Protocols.pdf
	ent	
1	Animal	https://screening.environment.gov.za/ScreeningDownloads/AssessmentProtocols
7	Species	/Gazetted Animal Species Assessment Protocols.pdf
	Assessm	
	ent	

Results of the environmental sensitivity of the proposed area.

The following section represents the results of the screening for environmental sensitivity of the proposed site for relevant environmental themes associated with the project classification. It is the duty of the EAP to ensure that the environmental themes provided by the screening tool are comprehensive and complete for the project. Refer to the disclaimer.

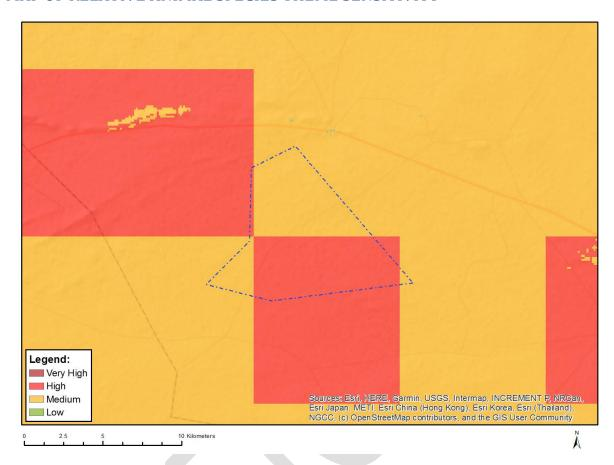
MAP OF RELATIVE AGRICULTURE THEME SENSITIVITY



Very High sensitivity	High sensitivity	Medium sensitivity	Low sensitivity
		X	

Sensitivity	Feature(s)		
Low Land capability;01. Very low/02. Very low/03. Low-Very low/04. Low-Very low/09.			
Medium Land capability;06. Low-Moderate/07. Low-Moderate/08. Moderate			

MAP OF RELATIVE ANIMAL SPECIES THEME SENSITIVITY

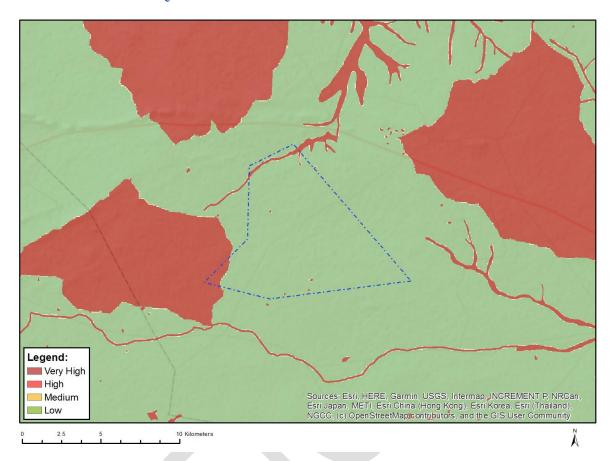


Where only a sensitive plant unique number or sensitive animal unique number is provided in the screening report and an assessment is required, the environmental assessment practitioner (EAP) or specialist is required to email SANBI at eiadatarequests@sanbi.org.za listing all sensitive species with their unique identifiers for which information is required. The name has been withheld as the species may be prone to illegal harvesting and must be protected. SANBI will release the actual species name after the details of the EAP or specialist have been documented.

Very High sensitivity	High sensitivity	Medium sensitivity	Low sensitivity
	X		

Sensitivity	Feature(s)	
High	Aves-Cursorius rufus	
Low	Subject to confirmation	
Medium	Aves-Neotis ludwigii	
Medium	Aves-Sagittarius serpentarius	

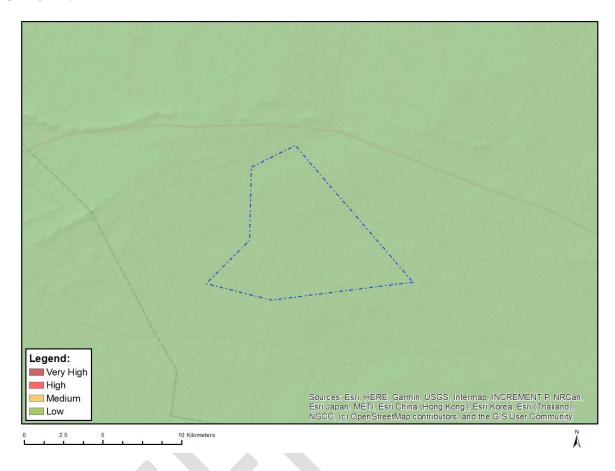
MAP OF RELATIVE AQUATIC BIODIVERSITY THEME SENSITIVITY



Very High sensitivity	High sensitivity	Medium sensitivity	Low sensitivity
X			

Sensitivity	Feature(s)
Low	Low sensitivity
Very High	Rivers
Very High	Wetlands and Estuaries
Very High	Freshwater ecosystem priority area quinary catchments

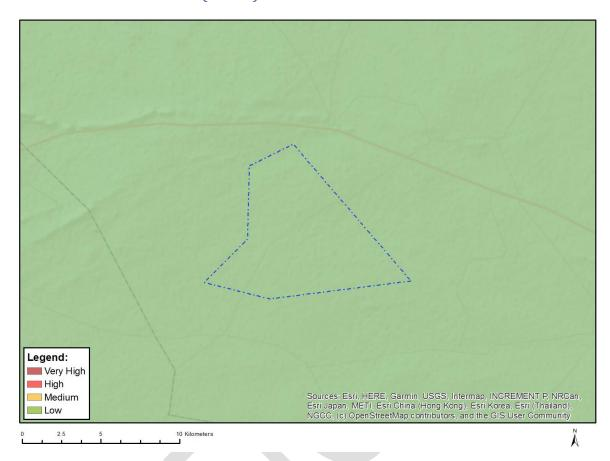
MAP OF RELATIVE ARCHAEOLOGICAL AND CULTURAL HERITAGE THEME SENSITIVITY



Very High sensitivity	High sensitivity	Medium sensitivity	Low sensitivity
			Χ

Sensitivity	Feature(s)	
Low	Low sensitivity	

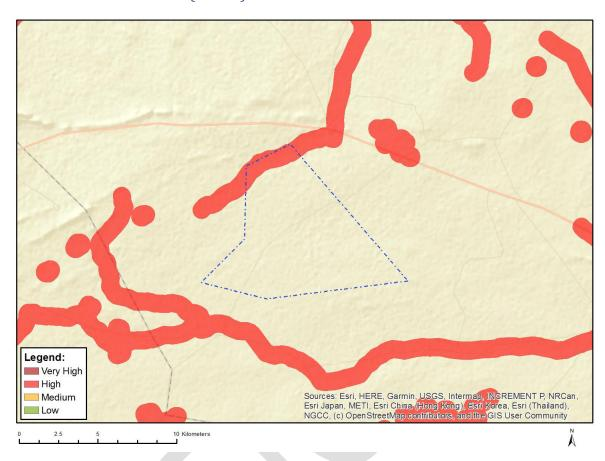
MAP OF RELATIVE AVIAN (WIND) THEME SENSITIVITY



Very High sensitivity	High sensitivity	Medium sensitivity	Low sensitivity
			Χ

Sensitivity	Feature(s)
Low	Area Outside Sensitivities

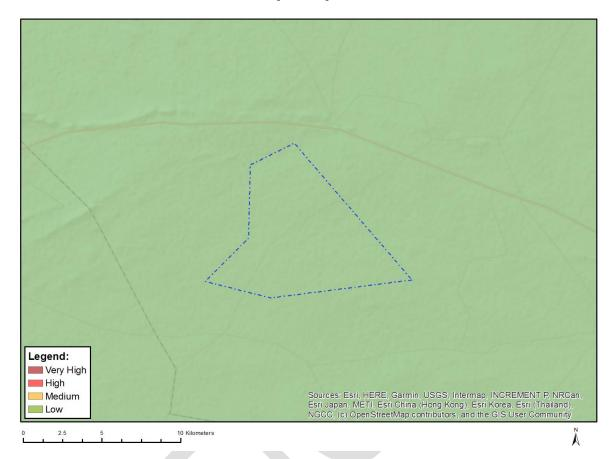
MAP OF RELATIVE BATS (WIND) THEME SENSITIVITY



Very High sensitivity	High sensitivity	Medium sensitivity	Low sensitivity
	X		

Sensitivity	Feature(s)
High	Within 500 m of a river

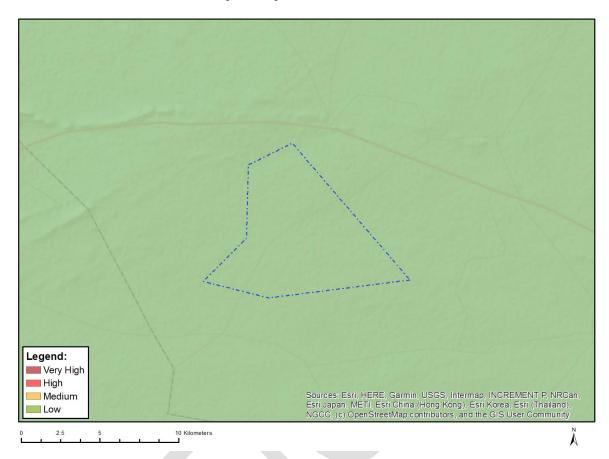
MAP OF RELATIVE CIVIL AVIATION (WIND) THEME SENSITIVITY



Very High sensitivity	High sensitivity	Medium sensitivity	Low sensitivity
			Χ

Sensitivity	Feature(s)	
Low	Low sensitivity	

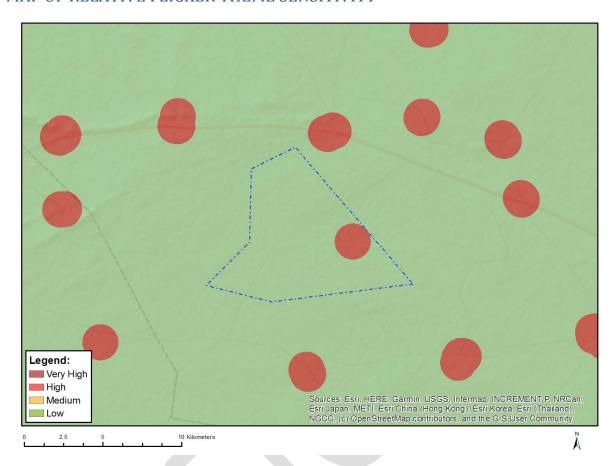
MAP OF RELATIVE DEFENCE (WIND) THEME SENSITIVITY



Very High sensitivity	High sensitivity	Medium sensitivity	Low sensitivity
			Χ

Sensitivity	Feature(s)	
Low	Low sensitivity	

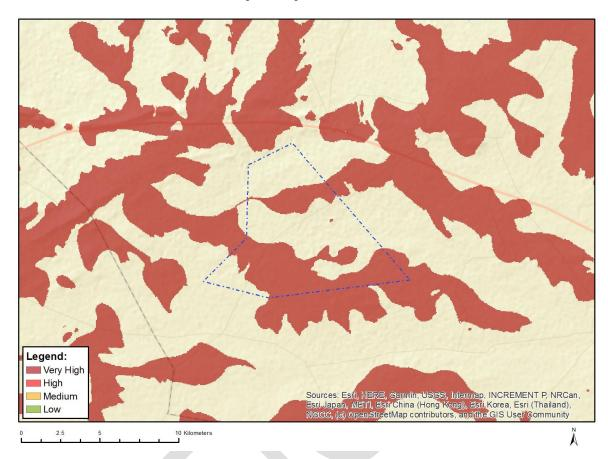
MAP OF RELATIVE FLICKER THEME SENSITIVITY



Very High sensitivity	High sensitivity	Medium sensitivity	Low sensitivity
X			

Sensitivity	Feature(s)
Low	Area of low sensitivity
Very High	Potential temporarily or permanently inhabited residence

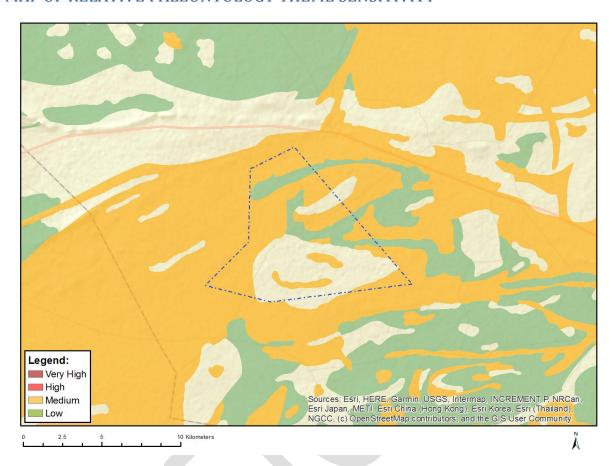
MAP OF RELATIVE LANDSCAPE (WIND) THEME SENSITIVITY



Very High sensitivity	High sensitivity	Medium sensitivity	Low sensitivity
X			

Sensitivity	Feature(s)
Very High	Mountain tops and high ridges

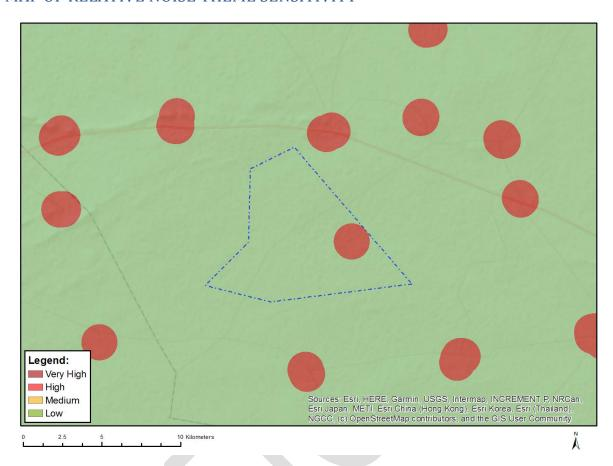
MAP OF RELATIVE PALEONTOLOGY THEME SENSITIVITY



Very High sensitivity	High sensitivity	Medium sensitivity	Low sensitivity
		Х	

Sensitivity	Feature(s)
Low	Features with a Low paleontological sensitivity
Medium	Features with a Medium paleontological sensitivity

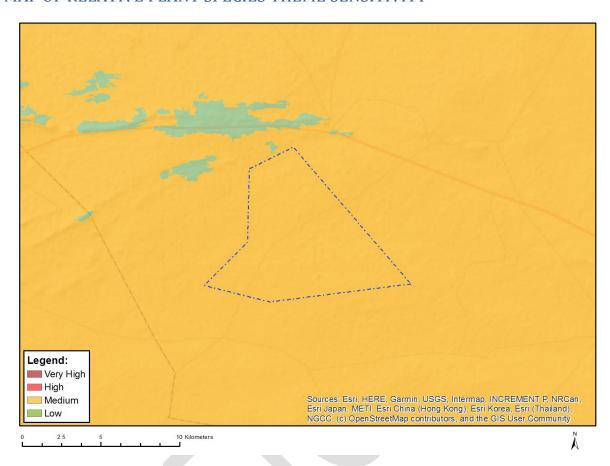
MAP OF RELATIVE NOISE THEME SENSITIVITY



Very High sensitivity	High sensitivity	Medium sensitivity	Low sensitivity
X			

Sensitivity	Feature(s)
Low	Area of low sensitivity
Very High	Potential temporarily or permanently inhabited residence

MAP OF RELATIVE PLANT SPECIES THEME SENSITIVITY

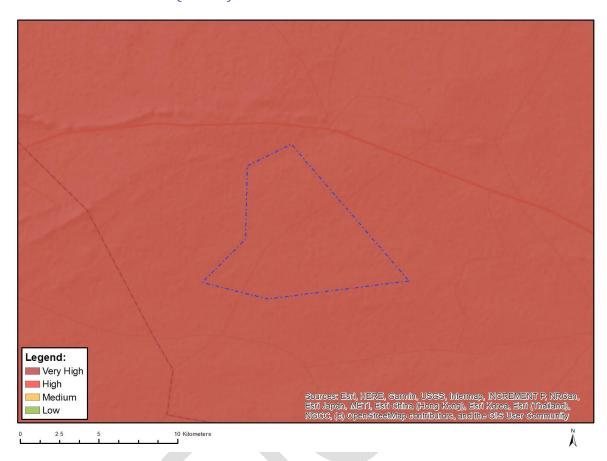


Where only a sensitive plant unique number or sensitive animal unique number is provided in the screening report and an assessment is required, the environmental assessment practitioner (EAP) or specialist is required to email SANBI at eiadatarequests@sanbi.org.za listing all sensitive species with their unique identifiers for which information is required. The name has been withheld as the species may be prone to illegal harvesting and must be protected. SANBI will release the actual species name after the details of the EAP or specialist have been documented.

Very High sensitivity	High sensitivity	Medium sensitivity	Low sensitivity
		Х	

Sensitivity	Feature(s)
Low	Low Sensitivity
Medium	Sensitive species 144

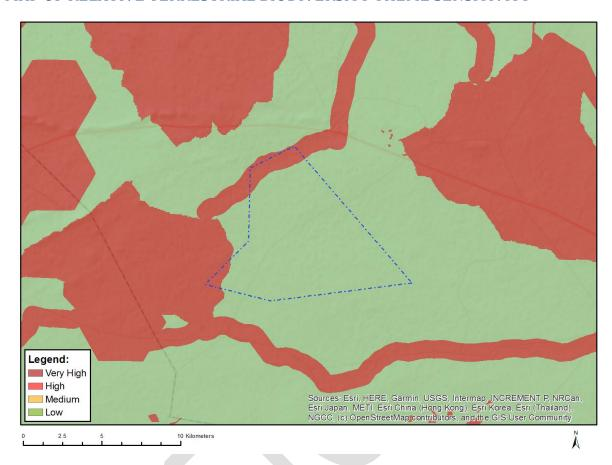
MAP OF RELATIVE RFI (WIND) THEME SENSITIVITY



Very High sensitivity	High sensitivity	Medium sensitivity	Low sensitivity
X			

Sensitivity	Feature(s)
High	Low sensitivity for telecommunications;Between 18 km and 26 km of the Radio Astronomy Advantage
	Area;More than 60 km from a Weather Radar installation
Medium	Low sensitivity for telecommunications; Between 26 and 48 km of the Radio Astronomy Advantage
	Area;More than 60 km from a Weather Radar installation
Very High	Low sensitivity for telecommunications;Inside or within 18 km of the Radio Astronomy Advantage
	Area;More than 60 km from a Weather Radar installation

MAP OF RELATIVE TERRESTRIAL BIODIVERSITY THEME SENSITIVITY



Very High sensitivity	High sensitivity	Medium sensitivity	Low sensitivity
X			

Sensitivity	Feature(s)	
Low	Low Sensitivity	
Very High	Ecological support area	
Very High	FEPA Subcatchments	