Appendix A: LOCALITY & SITE PLAN

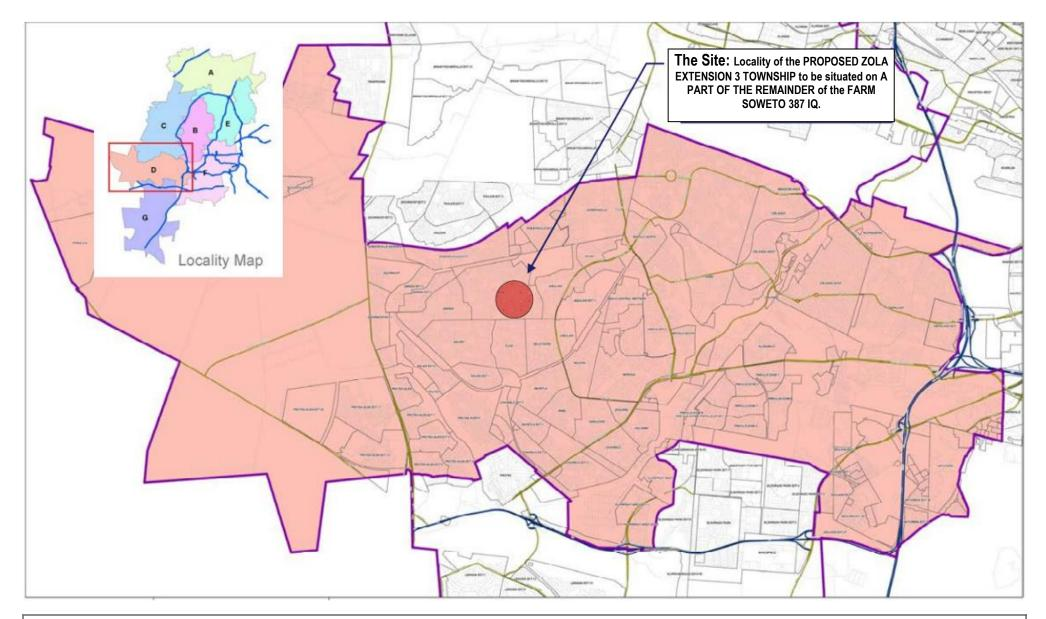
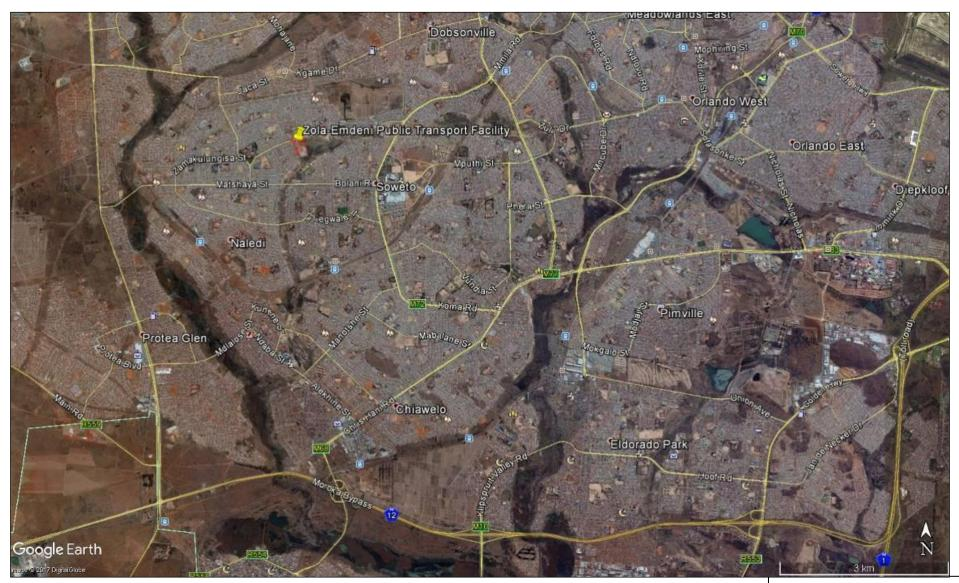


Figure 1: LOCALITY PLAN.

PROPOSED ZOLA EXTENSION 3 TOWNSHIP to be situated on A PART OF THE REMAINDER of the FARM SOWETO 387 IQ (City of Johannesburg - Gauteng).



GPS co-ordinates of centre-point of site: 26°14'32.59"S 27°50'23.25"E

Figure 2: LOCALITY GOOLE EARTH PLAN
PROPOSED ZOLA EXTENSION 3 TOWNSHIP to be situated on A PART OF THE REMAINDER of the FARM SOWETO 387 IQ (City of Johannesburg - Gauteng).



Figure 3: A Google Earth image close-up image showing the site in more detail (i.e. site boundary indicated with yellow line).

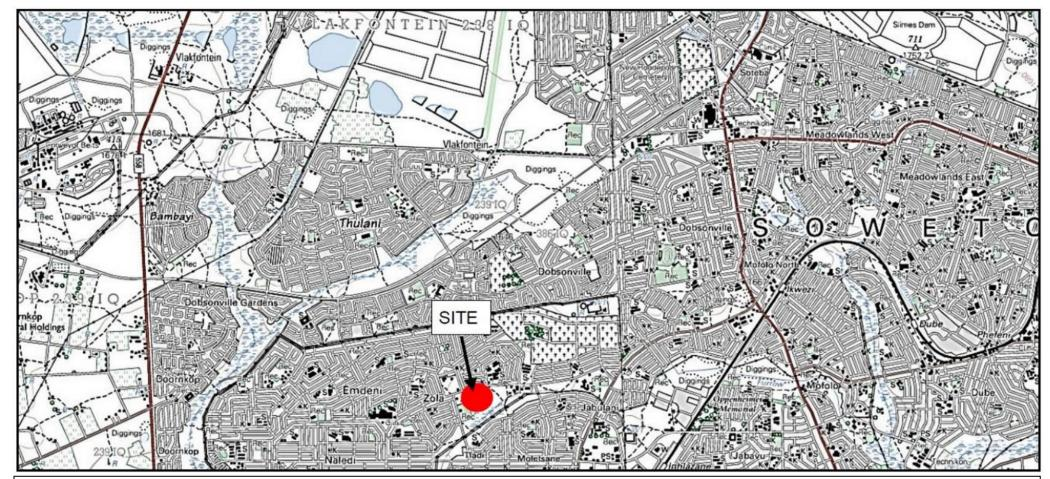


Figure 4: Topographical Map indicating the Locality of the PROPOSED ZOLA EXTENSION 3 TOWNSHIP to be situated on A PART OF THE REMAINDER of the FARM SOWETO 387 IQ.

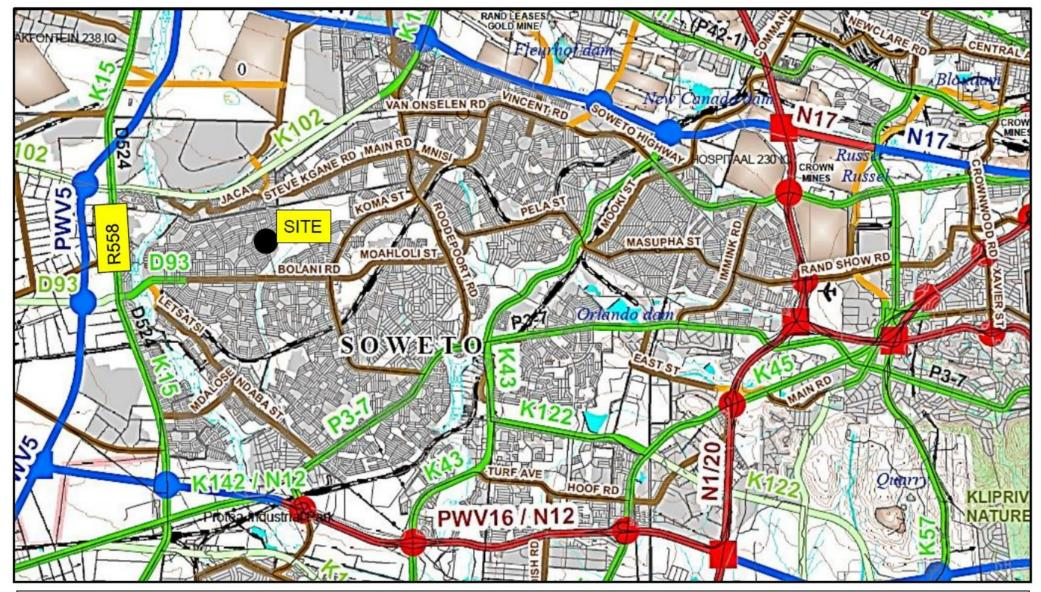


Figure 5: Topographical Map indicating the GAUTENG STRATEGIC MAJOR ROAD NETWORK in relation to the study area (GPDRT, 2010).

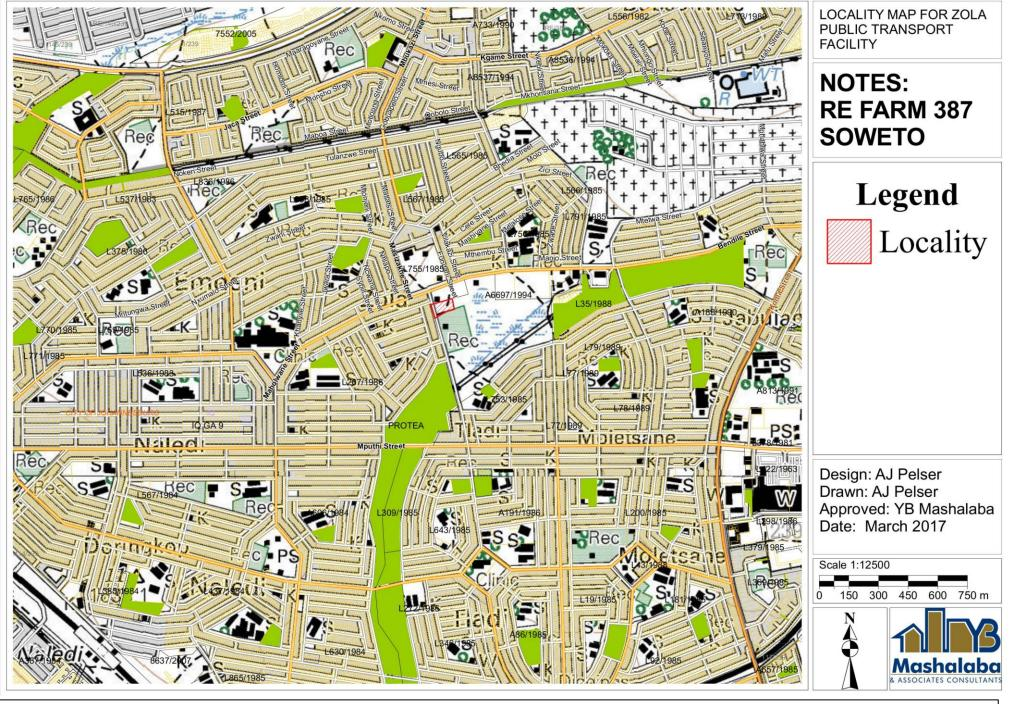
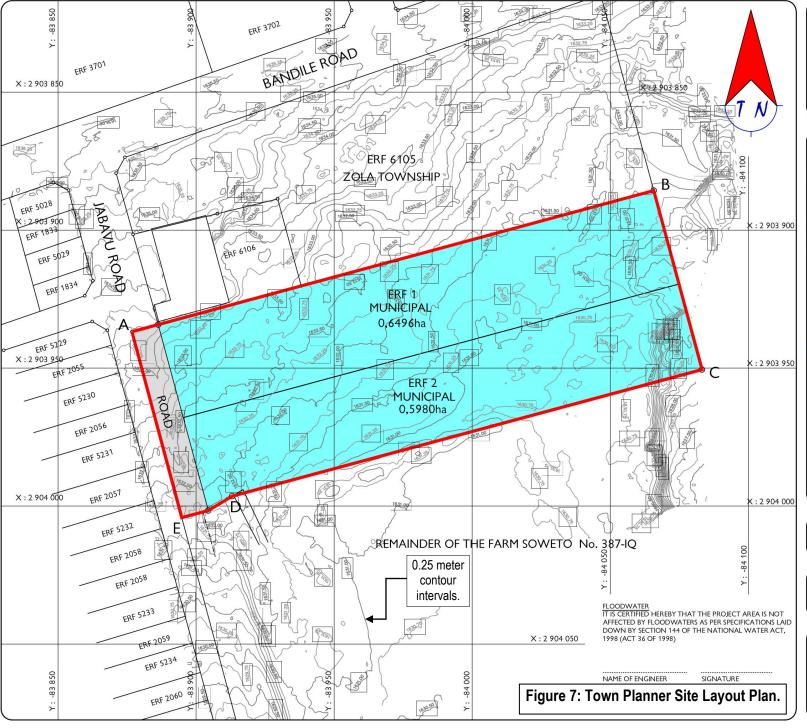


Figure 6: Topographical Map indicating the study area in relation to the residential area.



PROJECT

PROPOSED TOWNSHIP ZOLA EXT.3 SITUATED ON A PART OF THE REMAINDER OF THE FARM SOWETO 378 I.Q



LAND USE TABLE

	NO. OF Stand	AREA	%
MUNICIPAL	2	1,2476	94,76
PUBLIC ROAD		0,0702	5,24
TOTAL	2	1,3178ha	100%

FIGURE A - E REPRESENTS PROPOSED TOWNSHIP
ZOLA EXT.3 SITUATED ON A PART OF THE REMAINDER OF
THE FARM SOWETO 378 I.Q

ERF 1 & 2 TO BE CONSOLIDATED AFTER PROCLAMATION



DESIGNED	HT	APPROVED		SCALE 1:1000 (A3)	
DRAWN	ET	DATE	APRIL 2019	COPYRIGHT RESERVED	
DRAWING No. B1901K / SOWETO / 1					

53 Conrad Street Florida North E-mail: khare.inc@iafrica.com Telno: (011)472-5665

Fax: 086 645 3444



DEVELOPMENT FACILITATORS

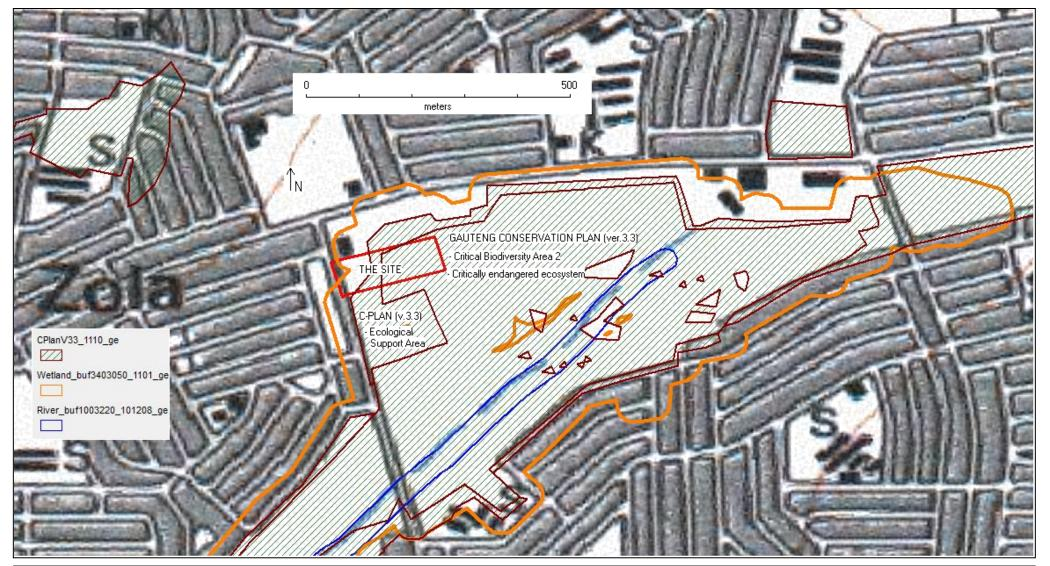


Figure 9: ECOSYSTEM SENSITIVITY MAP OF THE SITE:

Gauteng Department: Agriculture and Rural Development GAUTENG CONSERVATION PLAN VERSION 3, 2011.

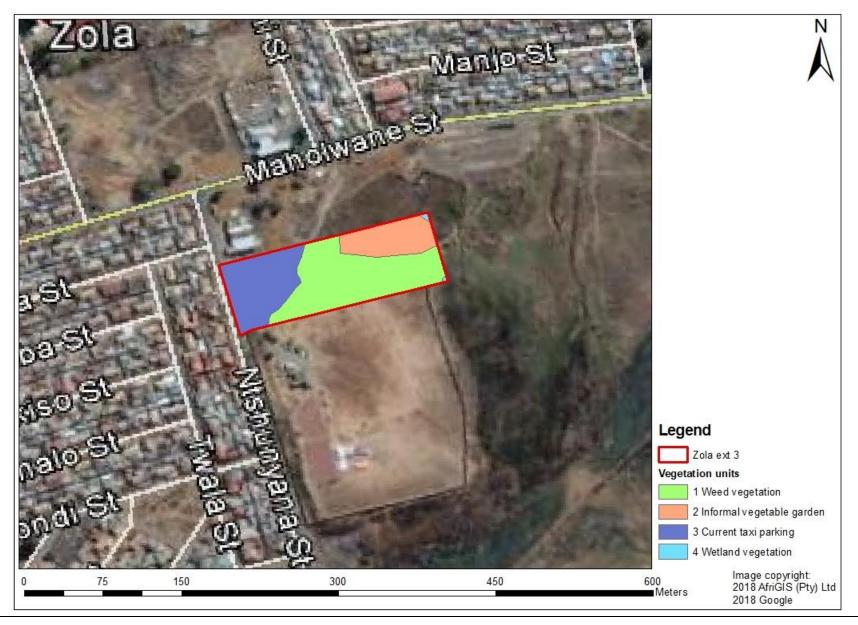


Figure 10: Vegetation / ecosystem map of the site.

Copied from i.e: 'A vegetation assessment of the site proposed for development of the Emdeni Public transport Facility in Soweto'

- by G.J. Bredenkamp - Commissioned by Pierre Joubert Landscape Architect and Environmental Planner [Eco-Agent CC; PO Box 23355; Monument Park; 0181. Tel 012 3463180 / Fax 012 460 2525 / Cell 082 5767046]. January 2021.)'.



Figure 11: Ecological sensitivity of the mapping units.

Copied from i.e: 'A vegetation assessment of the site proposed for development of the Emdeni Public transport Facility in Soweto'
- by G.J. Bredenkamp - Commissioned by Pierre Joubert Landscape Architect and Environmental Planner

Eco-Agent CC; PO Box 23355; Monument Park; 0181. Tel 012 3463180 / Fax 012 460 2525 / Cell 082 5767046]. January 2021.)'.

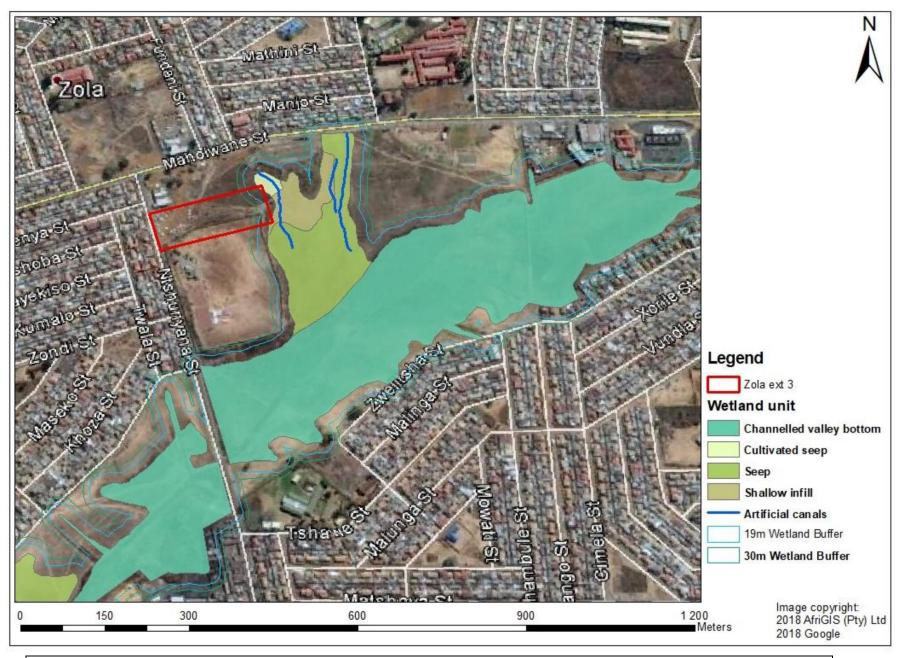
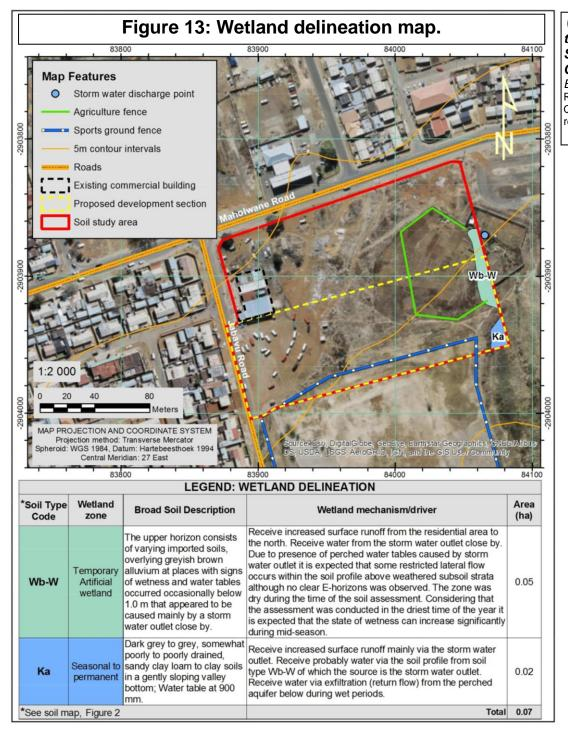


Figure 12: The wetland areas in proximity to the site.

Copied from i.e: 'A wetland assessment of the site proposed for development of the Emdeni Public transport Facility in Soweto'
- by G.J. Bredenkamp & CE Venter (Commissioned by Pierre Joubert Landscape Architect and Environmental Planner
[Eco-Agent CC; PO Box 23355; Monument Park; 0181. Tel 012 3463180 / Fax 012 460 2525 / Cell 082 5767046]. April 2020.)'.



(Copied from i.e: 'REPORT Soil and hydropedological assessment of the proposed Zola Public Transport Facility development area in Soweto, Gauteng Province Requested By Ecotone Freshwater Consultants Compiled By Rehab Green Monitoring Consultants CC. Environmental and Rehabilitation Monitoring Consultant cc P.I. Steenekamp (Cert. Sci. Nat.). Report No: RG/2019/08/02/1. Date: 11 December 2019. Status: Edition 1. PO Box 12636, Queenswood, 0121. Pretoria. Cell: 082 560 0592. Fax: 086 678 1690. E-mail: rehabgreen@ee-sa.com'

