



PROPOSED DEVELOPMENT OF A 132 KV TRANSMISSION LINE (FROM THE EXISTING HARVARD 132 KV LINE TO NOORDSTAD) AS WELL AS 6 SUB-STATIONS, BLOEMFONTEIN, MANGAUNG METROPOLITAN MUNICIPALITY, FREE STATE PROVINCE

Photo Report

May 2017

Prepared for:



Mr A.N. (Andries) Mgoqi ceo@centlec.co.za ceo.secretary@centlec.co.za 051 412 2608

Prepared by:

Rikus Lamprecht rikus@enviroworks.co.za 086 198 8895

Today's Impact | Tomorrow's Legacy



THE FOLLOWING PHOTOGRAPHS PROVIDE A VISUAL ILLUSTRATION OF THE PROPOSED PROJECT AREA FROM THE EIGHT COMPASS DIRECTIONS

1. PROPOSED 132 KV TRANSMISSION LINE MAIN LOOP STARTING POINT

The GPS coordinates/location where the photographs were taken from is: 29°05′ 58.14″S 26°07′ 52.82″E





NORTH-EAST



EAST



SOUTH-EAST



SOUTH



SOUTH-WEST



WEST



NORTH-WEST



2. PROPOSED 132 KV TRANSMISSION LINE MAIN LOOP REMAINING EXTENT OF THE FARM FREEWATER NO 2505 (SG: F0030000000250500000)


The GPS coordinates/location where the photographs were taken from is:

29°04′59.84″S 26°08′01.35″E

NORTH



NORTH-EAST



EAST



SOUTH-EAST



SOUTH



SOUTH-WEST



WEST



NORTH-WEST



3. PROPOSED 132 KV TRANSMISSION LINE MAIN LOOP SOUTH OF THE R 64 ROAD CROSSING The GPS coordinates/location where the photographs were taken from is: 29°04′03.48″S 26°08′14.30″E

NORTH



NORTH-EAST



EAST



SOUTH-EAST



SOUTH



SOUTH-WEST



WEST




NORTH-WEST




4. PROPOSED 132 KV TRANSMISSION LINE MAIN LOOP SPLIT AWAY FROM EXISTING LINE ON PORTION 17 OF THE FARM KNOCKACREE NO 1111 (SG: F0030000000111100011)

The GPS coordinates/location where the photographs were taken from is: 29°03′15.96″S 26°08′19.53″E





NORTH-EAST



EAST



SOUTH-EAST



SOUTH



SOUTH-WEST



WEST



NORTH-WEST




5. PROPOSED 132 KV TRANSMISSION LINE MAIN LOOP SPLIT AWAY TO OUTSPAN DISTRIBUTION CENTRE POISITION


The GPS coordinates/location where the photographs were taken from is:

29°03′32.16″S 26°08′13.49″E

NORTH



NORTH-EAST



EAST



SOUTH-EAST



SOUTH



SOUTH-WEST



WEST



NORTH-WEST



6. PROPOSED OUTSPAN DISTRIBUTION CENTRE ON THE REMAINING EXTENT OF THE FARM OUTSPAN NO 1960 (SG: F0030000000196000000)

The GPS coordinates/location where the photographs were taken from is:

29°04′11.19″S 26°08′28.34″E

NORTH



NORTH-EAST



EAST



SOUTH-EAST



SOUTH



SOUTH-WEST



WEST



NORTH-WEST




7. PROPOSED ROOIDAM DISTRIBUTION CENTRE ON THE REMAINING EXTENT OF THE FARM KNOCKACREE NO 1111 (SG: F0030000000111100000)

The GPS coordinates/location where the photographs were taken from is:

29°02′22.22″S 26°07′52.98″E





NORTH-EAST



EAST



SOUTH-EAST



SOUTH



SOUTH-WEST



WEST



NORTH-WEST



8. PROPOSED OLIVIER DISTRIBUTION CENTRE ON PORTION 12 OF THE FARM GROENVLEI NO 2844 (SG: F0030000000284400012)

The GPS coordinates/location where the photographs were taken from is:

29°03′01.97"S 26°10′10.92"E





NORTH-EAST



EAST



SOUTH-EAST



SOUTH



SOUTH-WEST



WEST



NORTH-WEST



9. PROPOSED TEVREDE DISTRIBUTION CENTRE ON THE REMAINING EXTENT OF THE FARM GENOEGTEVREDE NO 2974 (SG: F0030000000297400000)

The GPS coordinates/location where the photographs were taken from is: 29°01′08.42″S 28°10′17.38″E

NORTH



NORTH-EAST



EAST



SOUTH-EAST



SOUTH



SOUTH-WEST



WEST




NORTH-WEST



10. PROPOSED 132 KV TRANSMISSION LINE MAIN LOOP R 700 ROAD CROSSING The GPS coordinates/location where the photographs were taken from is: 28°59'32.92"S 26°12'13.20"E

NORTH



NORTH-EAST



EAST



SOUTH-EAST



SOUTH



SOUTH-WEST



WEST



NORTH-WEST



11. PROPOSED MIMOSA DISTRIBUTION CENTRE ON PORTION 7 OF THE FARM FAIRVIEW NO 2845 (SG: F0030000000284500007)

The GPS coordinates/location where the photographs were taken from is:

29°00'41.66"S 26°13'57.69"E

NORTH



NORTH-EAST



EAST



SOUTH-EAST



SOUTH



SOUTH-WEST



WEST



NORTH-WEST



12. PROPOSED 132 KV TRANSMISSION LINE MAIN LOOP FIRST N 1 ROAD CROSSING The GPS coordinates/location where the photographs were taken from is: 29°01′41.80″S 26°14′53.29″E

NORTH



NORTH-EAST



EAST



SOUTH-EAST



SOUTH



SOUTH-WEST



WEST



NORTH-WEST



13. PROPOSED 132 KV TRANSMISSION LINE MAIN LOOP END POINT

The GPS coordinates/location where the photographs were taken from is:

29º 04' 26.63"S 26º 14' 41.19"E

NORTH



14. PROPOSED SECOND SPLIT-OFF STARTING POINT ALTERNATIVE 2

The GPS coordinates/location where the photographs were taken from is: 29°03′14.43″S 26°13′37.94″E

NORTH



NORTH-EAST



EAST



SOUTH-EAST



SOUTH



SOUTH-WEST



WEST



NORTH-WEST



15. PROPOSED SECOND SPLIT-OFF SECOND N 1 ROAD CROSSING OF ALTERNATIVE 1 The GPS coordinates/location where the photographs were taken from is: 29°02′27.6″S 26°13′06.42″E

NORTH




NORTH-EAST




EAST



SOUTH-EAST



SOUTH



SOUTH-WEST



WEST



NORTH-WEST



16. PROPOSED HILLANDALE DISTRIBUTION CENTRE ON THE REMAINING EXTENT OF THE FARM BERGENDAL NO 1706 (SG: F00300000000170600000)

The GPS coordinates/location where the photographs were taken from is:

29°02'17.41"S 26°12'46.07"E

NORTH




NORTH-EAST



EAST



SOUTH-EAST



SOUTH



SOUTH-WEST



WEST



NORTH-WEST

