
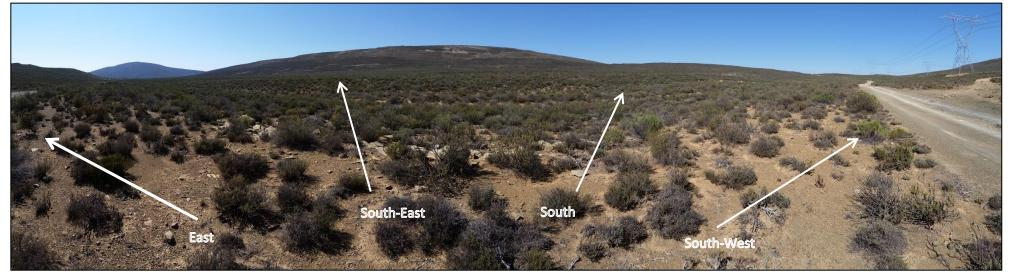
APPENDIX B - SITE PHOTOGRAPHS



Panorama: North Face.



Panorama: South Face.



Homestead at: 32°57'10.21"S; 20°30'21.68"E.



Existing Eskom 400kV and 765kV transmission lines.



Dry drainage lines, typical of this region.



Typical vegetation of this region.






Plate 1: Photographs of the Proposed Location for Substation Alternative 6.