
Colour photographs from the centre of the VLNR Lodge

North



Examples of the Limpopo Ridge Bushveld habitat type

North-east



Examples of the Limpopo Ridge Bushveld habitat type

Colour photographs from the centre of the VLNR Lodge

East



Examples of the Limpopo Ridge Bushveld habitat type

South-east



Examples of the Limpopo Ridge Bushveld habitat type

Colour photographs from the centre of the VLNR Lodge

South



Examples of the Limpopo Ridge Bushveld habitat type. The Lizzulea Dam is visible in the background.

Sout-west



Examples of the Limpopo Ridge Bushveld habitat type

Colour photographs from the centre of the VLNR Lodge

West



Examples of the Limpopo Ridge Bushveld habitat type

North-west




Examples of the Limpopo Ridge Bushveld habitat type

Photographs of archaeological finds

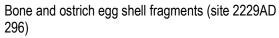




Dorsal and ventral views of lithics illustrating the range of raw material used at Waypoint 172. MSA broken point on the left and LSA backed blade on the right. Recorded at Waypoint 172



Small ashy patch at Waypoint 174






Possible grain bin foundation (site 2229AD 296)

Upper grinding stone on wall at Waypoint 178.

Photographs of soils found



Soil horizons identified within the assessment corridor. A and B) Alluvial deposits. C and D) Glenrosa soil form with limited topsoil (TBC1, 2020)