

Archaetnos Culture & Cultural Resource Consultants BK 98 09854/23

#### A REPORT ON A CULTURAL HERITAGE IMPACT ASSESSMENT FOR A PROPOSED DEVELOPMENT OF A SHOOL AT OLIFANTSNEK, RUSTENBURG LOCAL MUNICIPALITY, NORTH WEST PROVINCE

For:

HYDRO SCIENCE PO Box 1322 Ruimsig 1732 E-mail: paulette@hydroscience.co.za

#### **REPORT NO.: AE01935V**

By:

Prof. A.C. van Vollenhoven (L.AKAD.SA.) Accredited member of ASAPA (Accreditation number: 166) Accredited member of SASCH (Accreditation number: CH001) & Johan Smit, BA (Hons)

#### 15 July 2019

Archaetnos P.O. Box 55 GROENKLOOF 0027 Tel: 083 291 6104 Fax: 086 520 4173 E-mail: antonv@archaetnos.co.za

Member: AC van Vollenhoven BA, BA (Hons), DTO, NDM, MA (Archaeology) [UP], MA (Culture History) [US], DPhil (Archaeology) [UP], Man Dip [TUT], D Phil (History) [US]

#### SUBMISSION OF REPORT

Please note that the South African Heritage Resources Agency (SAHRA) or one of its subsidiary bodies needs to comment on this report.

It is the client's responsibility to do the submission via the SAHRIS System on the SAHRA website.

Clients are advised not to proceed with any action before receiving the necessary comments from SAHRA.

#### DISCLAIMER

Although all possible care is taken to identify all sites of cultural importance during the survey of study areas, the nature of archaeological and historical sites is such that it always is possible that hidden or subterranean sites could be overlooked during the study. Archaetnos and its personnel will not be held liable for such oversights or for costs incurred as a result thereof.

Should it be necessary to visit a site again as a result of the above mentioned, an additional appointment is required.

Reasonable editing of the report will be done upon request by the client, if received within 60 days of the report date. However, editing, will only be done once and clients are therefore requested to send all possible changes in one request. Any format changes or changes requested due to insufficient or faulty information provided to Archaetnos on appointment, will only be done by additional appointment.

Any changes to the scope of a project will require an additional appointment.

#### ©Copyright Archaetnos

The information contained in this report is the sole intellectual property of Archaetnos CC. It may only be used for the purposes it was commissioned for by the client.

#### **EXECUTIVE SUMMARY**

Archaetnos cc was requested by Hydro Science to conduct a cultural heritage impact assessment (HIA) for a proposed development of a school 62 of the farm Commissiedrift 327JQ. The location of the site is at Olifantsnek, close to the town of Rustenburg in the North West Province.

The methodology for the study includes a survey of literature and a field survey. The latter was conducted according to generally accepted HIA practices and was aimed at locating all possible objects, sites and features of cultural significance in the area of proposed development.

If required, the location/position of any site was determined by means of a Global Positioning System (GPS), while photographs were also taken where needed. The survey was undertaken by doing a physical survey via off-road vehicle and on foot and covered as much as possible of the area to be studied. Certain factors, such as accessibility, density of vegetation, etc. may however influence the coverage.

All sites, objects, features and structures identified were documented according to the general minimum standards accepted by the archaeological profession. Co-ordinates of individual localities were determined by means of the Global Positioning System (GPS). The information was added to the description in order to facilitate the identification of each locality.

Public consultation was handled by Hydro Science. This is a full public participation process and is dealt with as per NEMA requirements.

No sites of heritage significance were located in the surveyed area.

The following is recommended:

- The proposed development may continue only after approval of this report by SAHRA and after mitigation has been done.
- Sites 1 and 3 has low cultural significance. The description in this phase 1 heritage report is seen as sufficient recording and it may be granted destruction at the discretion of the relevant heritage authority without a formal permit application, subjected to the granting of Environmental Authorisation.
- Site 2 is of medium cultural significance. It should be included in the heritage register. Mitigation is subject to a permit application lodged with the relevant heritage authority. This means that the stone can be removed if approved by the heritage authority.
- After mitigation had been done, the development may proceed. The necessary authorization can therefore be given.

 It should be noted that the subterranean presence of archaeological and/or historical sites, features or artifacts is always a distinct possibility. Due to the density of vegetation, it also is possible that some sites may only become known later on. Operating controls and monitoring should therefore be aimed at the possible unearthing of such features. Care should therefore be taken when development commences that if any of these are discovered, a qualified archaeologist be called in to investigate the occurrence.

# CURRICULUM VITAE: Prof. Anton Carl van Vollenhoven

# PERSONAL INFORMATION

- Born: 20 January 1966, Pretoria, RSA
- Address: Archaetnos, PO Box 55, Groenkloof, 0027
- Cell phone: 083 291 6104
- Nationality: RSA
- E-mail: antonv@archaetnos.co.za

# TERTIARY EDUCATION

- BA 1986, University of Pretoria
- BA (HONS) Archaeology 1988 (cum laude), University of Pretoria
- MA Archaeology 1992, University of Pretoria
- Post-Graduate Diploma in Museology 1993 (cum laude), University of Pretoria
- Diploma Tertiary Education 1993, University of Pretoria
- DPhil Archaeology 2001, University of Pretoria.
- MA Cultural History 1998 (cum laude), University of Stellenbosch
- Management Diploma 2007 (cum laude), Tshwane University of Technology
- DPhil History 2010, University of Stellenbosch

# EMPLOYMENT HISTORY

- 1988-1991: Fort Klapperkop Military Museum Researcher
- 1991-1999: National Cultural History Museum. Work as Archaeologist, as well as Curator/Manager of Pioneer Museum (1994-1997)
- *1999-2002:* City Council of Pretoria. Work as Curator: Fort Klapperkop Heritage Site and Acting Deputy Manager Museums and Heritage.
- 2002-2007: City of Tshwane Metropolitan Municipality. Work as Deputy Manager Museums and Heritage.
- August 2007 present Managing Director for Archaetnos Archaeologists.
- *1988-2003*: Part-time lecturer in Archaeology at the University of Pretoria and a part-time lecturer on Cultural Resources Management in the Department of History at the University of Pretoria.
- 2014-2015: Part-time lecturer for the Honours degree in Museum Sciences in the Department of History and Heritage Studies at the University of Pretoria
- Since 2015: Extraordinary Professor of History at the Mahikeng campus of the Northwest University

# <u>OTHER</u>

• Has published 34 peer-reviewed and 42 popular articles.

- Has written 11 books/book contributions/conference proceedings .
- Has been the author and co-author of over 911 unpublished reports on cultural resources surveys and archaeological work.
- Has delivered more than 72 papers and lectures at national and international conferences.
- Member of SAHRA Council for 2003 2006.
- Member of the South African Academy for Science and Art.
- Member of Association for South African Professional Archaeologists.
- Member of the South African Society for Cultural History (Chairperson 2006-2008; 2012-2014; 2018-2020).
- Has been editor for the SA Journal of Cultural History 2002-2004.
- Editorial member of various scientific journals.
- Member of the Provincial Heritage Resources Agency, Gauteng's Council.
- Member of Provincial Heritage Resources Agency, Gauteng's HIA adjudication committee (Chairperson 2012-2019).

A list of reports can be viewed on <u>www.archaetnos.co.za</u>.

# DECLARATION OF INDEPENDENCE

I, Anton Carl van Vollenhoven from Archaetnos, hereby declare that I am an independent specialist within the field of heritage management.

follow have

Signed:

Date: 15 July 2019

# LIST OF ACRONYMS:

- AIA Archaeological Impact Assessment
- CMP Cultural Management Plan
- EAP Environmental Assessment Practitioner
- EIA Environmental Impact Assessment
- HIA Heritage Impact Assessment
- PIA Palaeontological Impact Assessment

SAHRA – South African Heritage Resources Agency

# CONTENTS

# Page

EXECUTIVE SUMMARY CURRICULUM VITAE OF SPECIALIST DECLARATION OF INDEPENDENCE LIST OF ACRONYMS CONTENTS	5 6 6
1. INTRODUCTION	8
2. TERMS OF REFERENCE	11
3. LEGISLATIVE REQUIREMENTS	12
4. METHODOLOGY	16
5. CONDITIONS AND ASSUMPTIONS	18
6. DESCRIPTION OF THE PHYSICAL ENVIRONMENT	18
7. HISTORICAL CONTEXT	20
8. DISCUSSION OF SITES IDENTIFIED DURING THE SURVE	Y22
9. CONCLUSIONS AND RECOMMENDATIONS	29
10.REFERENCES	30
APPENDIX A – DEFENITION OF TERMS APPENDIX B – DEFINITION/ STATEMENT OF SIGNIFICANCE APPENDIX C – SIGNIFICANCE AND FIELD RATING APPENDIX D – PROTECTION OF HERITAGE RESOURCES APPENDIX E – HERITAGE MANAGEMENT IMPACT	33 34 36
ASSESSMENT PHASES	

# 1. INTRODUCTION

Archaetnos cc was requested by Hydro Science to conduct a cultural heritage impact assessment (HIA) for a proposed development of a school 62 of the farm Commissiedrift 327JQ. The location of the site is at Olifantsnek, close to the town of Rustenburg in the North West Province (Figure 1-4).

The HIA forms part of the Basic Assessment start of the process. The client indicated the area to be surveyed and the field work was confined thereto.

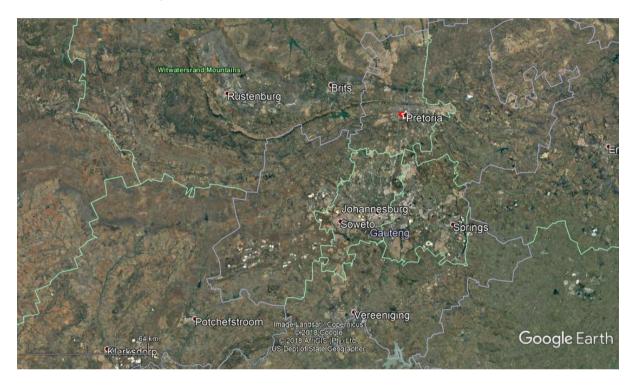


FIGURE 1: LOCATION OF RUSTENBURG IN THE NORTH WEST PROVINCE.

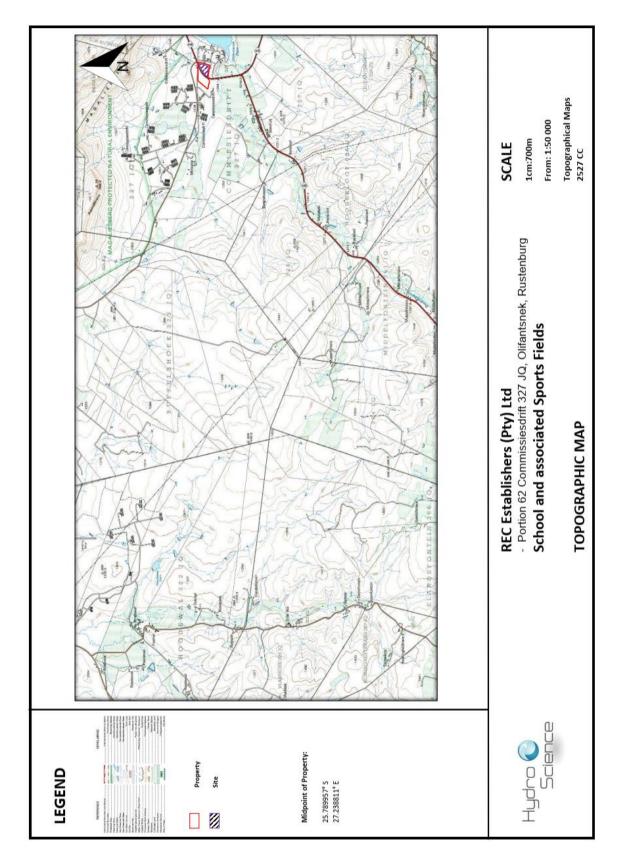


FIGURE 2: LOCALITY MAP (HYDRO SCIENCE).

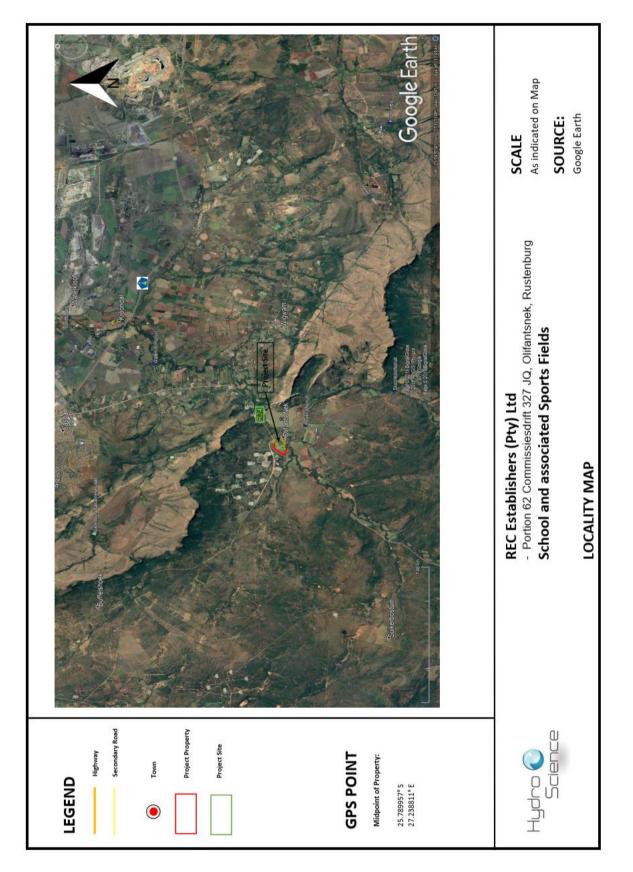


FIGURE 3: LOCATION MAP INDICATING GEOGRAPHICAL FEATURES.



# FIGURE 4: DETAILED VIEW OF THE SITE.

### 2. TERMS OF REFERENCE

The Terms of Reference for the survey were to:

- Identify objects, sites, occurrences and structures of an archaeological or historical nature (cultural heritage sites) located on the property (see Appendix A).
- 2. Document the found cultural heritage sites according to best practice standards for heritage related studies.
- 3. Study background information on the area to be developed.
- Assess the significance of the cultural resources in terms of their archaeological, historical, scientific, social, religious, aesthetic and tourism value (see Appendix B).
- 5. Describe the possible impact of the proposed development on these cultural remains, according to a standard set of conventions.
- 6. Recommend suitable mitigation measures to minimize possible negative impacts on the cultural resources by the proposed development.

7. Review applicable legislative requirements.

# 3. LEGISLATIVE REQUIREMENTS

Aspects concerning the conservation of cultural resources are dealt with mainly in two acts. The first of these are the National Heritage Resources Act (Act 25 of 1999), which deals with the cultural heritage of the Republic of South Africa. The second is the National Environmental Management Act (Act 107 of 1998), which inter alia deals with cultural heritage as part of the Environmental Impact Assessment process.

# 3.1 The National Heritage Resources Act

According to the above-mentioned act the following is protected as cultural heritage resources:

- a. Archaeological artifacts, structures and sites older than 100 years
- b. Ethnographic art objects (e.g. prehistoric rock art) and ethnography
- c. Objects of decorative and visual arts
- d. Military objects, structures and sites older than 75 years
- e. Historical objects, structures and sites older than 60 years
- f. Proclaimed heritage sites
- g. Grave yards and graves older than 60 years
- h. Meteorites and fossils
- i. Objects, structures and sites or scientific or technological value.

The national estate (see Appendix D) includes the following:

- a. Places, buildings, structures and equipment of cultural significance
- b. Places to which oral traditions are attached or which are associated with living heritage
- c. Historical settlements and townscapes
- d. Landscapes and features of cultural significance
- e. Geological sites of scientific or cultural importance
- f. Archaeological and paleontological importance
- g. Graves and burial grounds
- h. Sites of significance relating to the history of slavery
- i. Movable objects (e.g. archaeological, paleontological, meteorites, geological specimens, military, ethnographic, books etc.)

A Heritage Impact Assessment (HIA) is the process to be followed in order to determine whether any heritage resources are located within the area to be developed as well as the possible impact of the proposed development thereon. An Archaeological Impact Assessment (AIA) only looks at archaeological resources.

A Palaeontological Impact Assessment (PIA) is an assessment of palaeontological heritage. Palaeontology is a different field of study, and although also sometimes

required by the South African Heritage Resources Agency (SAHRA)<sup>1</sup>, should be done by a professional palaeontologist.

The different phases during the HIA process are described in Appendix E. An HIA must be done under the following circumstances:

- a. The construction of a linear development (road, wall, power line, canal etc.) exceeding 300m in length
- b. The construction of a bridge or similar structure exceeding 50m in length
- c. Any development or other activity that will change the character of a site and exceed 5 000m<sup>2</sup> or involve three or more existing erven or subdivisions thereof
- d. Re-zoning of a site exceeding 10 000 m<sup>2</sup>
- e. Any other category provided for in the regulations of SAHRA or a provincial heritage authority

#### **Structures**

Section 34 (1) of the mentioned act states that no person may demolish any structure or part thereof which is older than 60 years without a permit issued by the relevant provincial heritage resources authority.

A structure means any building, works, device or other facility made by people and which is fixed to land, and includes any fixtures, fittings and equipment associated therewith.

Alter means any action affecting the structure, appearance or physical properties of a place or object, whether by way of structural or other works, by painting, plastering or the decoration or any other means.

#### Archaeology, palaeontology and meteorites

Section 35(4) of this act deals with archaeology, palaeontology and meteorites. The act states that no person may, without a permit issued by the responsible heritage resources authority (national or provincial):

- a. destroy, damage, excavate, alter, deface or otherwise disturb any archaeological or paleontological site or any meteorite;
- destroy, damage, excavate, remove from its original position, collect or own any archaeological or paleontological material or object or any meteorite;
- c. trade in, sell for private gain, export or attempt to export from the Republic any category of archaeological or paleontological material or object, or any meteorite; or
- d. bring onto or use at an archaeological or paleontological site any excavation equipment or any equipment that assists in the detection or

<sup>&</sup>lt;sup>1</sup> Please consult SAHRA to determine whether a PIA is necessary.

recovery of metals or archaeological and paleontological material or objects, or use such equipment for the recovery of meteorites.

e. alter or demolish any structure or part of a structure which is older than 60 years as protected.

The above mentioned may only be disturbed or moved by an archaeologist, after receiving a permit from the South African Heritage Resources Agency (SAHRA). In order to demolish such a site or structure, a destruction permit from SAHRA will also be needed.

#### <u>Human remains</u>

Graves and burial grounds are divided into the following:

- a. ancestral graves
- b. royal graves and graves of traditional leaders
- c. graves of victims of conflict
- d. graves designated by the Minister
- e. historical graves and cemeteries
- f. human remains

In terms of Section 36(3) of the National Heritage Resources Act, no person may, without a permit issued by the relevant heritage resources authority:

- a. destroy, damage, alter, exhume or remove from its original position or otherwise disturb the grave of a victim of conflict, or any burial ground or part thereof which contains such graves;
- b. destroy, damage, alter, exhume or remove from its original position or otherwise disturb any grave or burial ground older than 60 years which is situated outside a formal cemetery administered by a local authority; or
- c. bring onto or use at a burial ground or grave referred to in paragraph (a) or (b) any excavation, or any equipment which assists in the detection or recovery of metals.

Unidentified/unknown graves are also handled as older than 60 until proven otherwise.

Human remains that are less than 60 years old are subject to provisions of the Human Tissue Act (Act 65 of 1983) and to local regulations. Exhumation of graves must conform to the standards set out in the **Ordinance on Exhumations** (**Ordinance no. 12 of 1980**) (replacing the old Transvaal Ordinance no. 7 of 1925).

Permission must also be gained from the descendants (where known), the National Department of Health, Provincial Department of Health, Premier of the Province and local police. Furthermore, permission must also be gained from the various landowners (i.e. where the graves are located and where they are to be relocated) before exhumation can take place. Human remains can only be handled by a

registered undertaker or an institution declared under the **National Health Act** (Act 61 of 2003).

# 3.2 The National Environmental Management Act

This act (Act 107 of 1998) states that a survey and evaluation of cultural resources must be done in areas where development projects, that will change the face of the environment, will be undertaken. The impact of the development on these resources should be determined and proposals for the mitigation thereof are made.

Environmental management should also take the cultural and social needs of people into account. Any disturbance of landscapes and sites that constitute the nation's cultural heritage should be avoided as far as possible and where this is not possible the disturbance should be minimized and remedied.

# 3.3 The International Finance Corporations' Performance Standard for Cultural Heritage

This standard recognizes the importance of cultural heritage for current and future generations. It aims to ensure that clients protect cultural heritage in the course of their project activities.

This is done by clients abiding to the law and having heritage surveys done in order to identify and protect cultural heritage resources via field studies and the documentation of such resources. These need to be done by competent professionals (e.g. archaeologists and cultural historians). Any possible chance finds, encountered during the project development, also needs to be managed by not disturbing it and by having it assessed by professionals.

Impacts on the cultural heritage should be minimized. This includes the possible maintenance of such sites in situ, or when not possible, the restoration of the functionality of the cultural heritage in a different location. When cultural historical and archaeological artifacts and structures need to be removed, this should be done by professionals and by abiding to the applicable legislation. The removal of cultural heritage resources may, however, only be considered if there are no technically or financially feasible alternatives. In considering the removal of cultural resources, it should be outweighed by the benefits of the overall project to the affected communities. Again professionals should carry out the work and adhere to the best available techniques.

Consultation with affected communities should be conducted. This entails that such communities should be granted access to their cultural heritage if this is applicable. Compensation for the loss of cultural heritage should only be given in extra-ordinary circumstances.

Critical cultural heritage may not be impacted on. Professionals should be used to advise on the assessment and protection thereof. Utilization of cultural heritage resources should always be done in consultation with the affected communities in order to be consistent with their customs and traditions and to come to agreements with relation to possible equitable sharing of benefits from commercialization.

# 4. METHODOLOGY

# 4.1 Survey of literature

A survey of literature was undertaken in order to obtain background information regarding the area. Sources consulted in this regard are indicated in the bibliography.

# 4.2 Reference to other specialist studies

A Palaeontological Impact Assessment 9PIA) has been done for the area (Durand 2019). No heritage related reports were previously done on Olifantsnek or the farm Commissiedrift (SAHRIS database).

#### 4.3 Public consultation and stakeholder engagement

Public consultation is handled by Hydro Science and the necessary report can be requested from them. This included engagement with property owners and owners of adjacent properties, public meetings and open days and engagement with interested and affected parties. This is a full public participation process and is dealt with as per NEMA requirements.

#### 4.4 Physical field survey

The survey was conducted according to generally accepted HIA practices and was aimed at locating all possible objects, sites and features of cultural significance in the area of proposed development. One regularly looks a bit wider than the demarcated area, as the surrounding context needs to be taken into consideration.

If required, the location/position of any site was determined by means of a Global Positioning System (GPS)<sup>2</sup>, while photographs were also taken where needed. The survey was undertaken by doing a physical survey via off-road vehicle and on foot and covered as much as possible of the area to be studied (Figure 5).

Certain factors, such as accessibility, density of vegetation, etc. may however influence the coverage. In this instance, the under footing was extremely dense, and the vegetation cover medium high. Accordingly, both the horizontal and the vertical archaeological visibility was influenced negatively. Field work was done during the winter (June 2019) and the survey took 4 hours to complete.

<sup>&</sup>lt;sup>2</sup> A Garmin Oregon 550 with an accuracy factor of a few meters.



# FIGURE 5: GPS TRACK OF THE SURVEYED AREA.

#### 4.5 Documentation

All sites, objects, features and structures identified were documented according to the general minimum standards accepted by the archaeological profession. Co-ordinates of individual localities were determined by means of the Global Positioning System (GPS). The information was added to the description in order to facilitate the identification of each locality.

#### 4.6 Evaluation of Heritage sites

The evaluation of heritage sites is done by giving a field rating of each (see Appendix C) using the following criteria:

- The unique nature of a site
- The integrity of the archaeological deposit
- The wider historic, archaeological and geographic context of the site
- The location of the site in relation to other similar sites or features
- The depth of the archaeological deposit (when it can be determined or is known)
- The preservation condition of the site
- Uniqueness of the site and
- Potential to answer present research questions.

# 5. CONDITIONS AND ASSUMPTIONS

The following conditions and assumptions have a direct bearing on the survey and the resulting report:

- Cultural Resources are all non-physical and physical man-made occurrences, as well as natural occurrences associated with human activity (Appendix A). These include all sites, structures and artifacts of importance, either individually or in groups, in the history, architecture and archaeology of human (cultural) development. Graves and cemeteries are included in this.
- 2. The significance of the sites, structures and artifacts is determined by means of their historical, social, aesthetic, technological and scientific value in relation to their uniqueness, condition of preservation and research potential. The various aspects are not mutually exclusive, and the evaluation of any site is done with reference to any number of these aspects.
- 3. Cultural significance is site-specific and relates to the content and context of the site. Sites regarded as having low cultural significance have already been recorded in full and require no further mitigation. Sites with medium cultural significance may or may not require mitigation depending on other factors such as the significance of impact on the site. Sites with a high cultural significance require further mitigation (see Appendix C).
- 4. The latitude and longitude of any archaeological or historical site or feature, is to be treated as sensitive information by the developer and should not be disclosed to members of the public.
- 5. All recommendations are made with full cognizance of the relevant legislation.
- 6. It has to be mentioned that it is almost impossible to locate all the cultural resources in a given area, as it will be very time consuming. Developers should however note that the report should make it clear how to handle any other finds that might occur.
- 7. In this particular case, large parts of the surveyed area have been disturbed by recent human interventions. Accordingly, these areas are seen as low risk areas to reveal heritage sites.

# 6. DESCRIPTION OF THE PHYSICAL ENVIRONMENT

The area that was surveyed shows signs of having been disturbed by recent human activities. The vegetation is a mixture of endemic and pioneer plants. Disturbance includes the planting of alien trees and landscaped areas (Figure 6-7) as well as fairly recently built structures and farm infrastructure (Figure 8). Vegetation cover was limited to mainly short grass and small shrubs with open patches in between.

Resultingly the horizontal archaeological visibility was good and the vertical archaeological visibility fair to good.

The topography of the surveyed area is fairly flat. It does however have a gentle slope in a southernly direction.



FIGURE 6: GENERAL VIEW OF THE SURVEYED AREA.



FIGURE 7: VIEW OF LANDSCAPED AREA ON SITE.



FIGURE 8: REMAINS OF FAIRLY RECENTLY BUILT STRUCTURE ON THE PROPERTY.

# 7. HISTORICAL CONTEXT

Three sites of cultural heritage significance were located during the survey. Some background information is given in order to place these and the surveyed area in a historical context and to contextualize possible finds that could be unearthed during construction activities.

As indicated above, no heritage reports could be found related to Olifantsnek or the farm Commissiedrift. However, quite a large number of reports were written about the Rustenburg area. These documents describe indicate very few heritage sites. Those found are mainly graves, but none of these are applicable to the current study (SAHRA's SAHRIS database; Archaetnos database).

#### 7.1 Stone Age

The Stone Age is the period in human history when lithic material was mainly used to produce tools (Coertze & Coertze 1996: 293). In South Africa, the Stone Age can be divided into three periods. It is, however, important to note that dates are relative and only provide a broad framework for interpretation. The division for the Stone Age according to Korsman & Meyer (1999: 93-94) is as follows:

- Early Stone Age (ESA) 2 million 150 000 years ago;
- Middle Stone Age (MSA) 150 000 30 000 years ago; and
- Late Stone Age (LSA) 40 000 years ago 1850 A.D.

The closest known Stone Age site in the vicinity of the surveyed area is a rock art site to the northeast of Rustenburg, not close to this development. A number of Late Stone Age sites are also known from the Magaliesberg Mountains. Rock engravings are found to the south and east of Rustenburg. These date back to the Late Stone Age (Bergh 1999: 4-5).

No natural shelter exists on the property, but the Magaliesberg Mountain Range is only a few kilometers to the west of the site. The area probably provided good grazing and therefore it is possible that Stone Age people may have utilized the site for hunting purposes. One may therefore find Stone Age material out of context lying around, but since the site has been disturbed it will not have much significance.

# 7.2 Iron Age

The Iron Age is the name given to the period of human history when metal was mainly used to produce metal artifacts (Coertze & Coertze 1996: 346). In South Africa it can be divided in two separate Iron ages according to Van der Ryst & Meyer (1999: 96-98), namely:

- Early Iron Age (EIA) 200 1000 A.D; and
- Late Iron Age (LIA) 1000 1850 A.D.

Huffman (2007: xiii) however, indicates that a Middle Iron Age should be included. His dates, which now seem to be widely accepted in archaeological circles, are:

- Early Iron Age (EIA) 250 900 A.D.;
- Middle Iron Age (MIA) 900 1300 A.D.; and
- Late Iron Age (LIA) 1300 1840 A.D.

Many Late Iron Age sites have been identified in the area around the towns of Rustenburg, Koster and Groot Marico as well as in the Waterberg Mountains, which excludes the surveyed area (Bergh 1999: 7-8). During earlier times, this part of the Northwest Province was inhabited by Tswana groups, namely the Fokeng and Kwena. These people fled from Mzilikazi during the Difaquane, but later on returned (Bergh 1999: 9-11).

Since the environment has been totally disturbed, one would not expect to find large Iron Age sites. The close proximity to the Magaliesberg Mountain may, however, mean that people used the plains and therefore isolated pottery may well be present. Again it is possible that isolated decontextualized finds may be present, but these will not have significance.

# 7.3 Historical Age

The historical age began with the first recorded oral histories in the area. It includes the moving into the area of people that were literate. This era is often referred to as the Colonial era, or the recent past.

Due to factors such as population growth and a decrease in mortality rates, more people inhabited the country during the recent historical past. Therefore, much more cultural heritage resources from this era have been left on the landscape. It is important to note that all cultural resources older than 60 years are potentially regarded as part of the heritage and that detailed studies are required in order to determine whether these indeed have cultural significance. Factors to be considered include aesthetic, scientific, cultural and religious value of such resources.

Early travelers have moved through this part of the Northwest Province. This included Coenraad de Buys in 1821 and 1825, David Hume in 1825, Robert Scoon and William McLuckie in 1827 and 1829 and Dr. Robert Moffat and Reverend James Archbell in 1829 (Bergh 1999: 12, 117-119).

Hume again moved through this area in 1830 followed by the expedition of Dr. Andrew Smith in 1835 (Bergh 1999: 13, 120-121). Hume again moved through the area with Scoon in 1835. In 1836 William Cornwallis Harris visited the area. The well-known explorer Dr. David Livingston passed through this area in 1847 (Bergh 1999: 13, 119-122).

In 1837 the Voortrekkers also moved through the Swartruggens area (Bergh 1999: 11). During this year, a Voortrekker commando moved out against Mzilikazi and was engaged in a battle with his impi to the north of Swartruggens. The area surveyed was inhabited by white settlers as early as 1839 (Bergh 1999: 14-15).

The greater Magaliesberg and Rustenburg area was hotly contested during the Anglo-Boer War (1899-1902). British troops reached Rustenburg on 14 June 1900. Three battles occurred here during the War - the first at Buffelspoort on 3 December 1900, a further clash at Nooitgedacht on 13 December 1900 and third skirmish at Vlakfontein on 29 May 1901 (Bergh 1999: 51-52).

Historical structures, such as farm houses and infrastructure relating to these times, may be found in the surveyed area. It is also possible that graves associated with the above, may be present. Such structures were indeed identified close to the surveyed area during previous studies (Archaetnos database).

# 8. DISCUSSION OF SITES IDENTIFIED DURING THE SURVEY

As indicated, three sites of cultural importance were identified during the survey. These are discussed below.

# 8.1 Site 1 - Iron Age/ historical stone packed circle

The site consists of a stone packed circle of about 2 m in diameter. The wall is approximately 0,30 m high (Figure 9). No associated featured was noted.

GPS: 25°47'25.90"S 27°14'17.42"E



Figure 9: Stone circle.

# Cultural significance Table:

A place is considered to be part of the national estate if it has cultural significance because of -		Rating: 1 - Negligible/ 2 -Low/ 3 - Low-Medium/ 4 - Medium/ 5 - Medium-High/ 6 - High/ 7 - Very High
Its importance in the community or pattern of South Africa's history	N	-
Its possession of uncommon, rare, or endangered aspects of South Africa's natural or cultural history	N	-
Its potential to yield information that will contribute to an understanding of South Africa's natural or cultural heritage	N	-
Its importance in demonstrating the principal characteristics of a particular class of South Africa's natural or cultural places or objects	N	-
Its importance in exhibiting particular aesthetic characteristics valued by a community cultural group	N	-
Its importance in demonstrating a high degree of creative or	Ν	-

technical achievement at a particular period		
Its strong or special association with a particular community or cultural group for social, cultural or spiritual reasons	Y	L
Its strong or special association with the life or work of a person, group or organization of importance in the history of South Africa	N	-
Sites of significance relating to the history of slavery in South Africa	N	-
Reasoned assessment of signi	ficance using	2 – Low
appropriate indicators outlined	above:	

#### Integrity scale:

- 1 Bad state of preservation, but no contextual information
- 2 Bad state of preservation and includes contextual information
- 3 Reasonable state of preservation, but no contextual information
- 4 Reasonable state of preservation and includes contextual information
- 5 Good state of preservation, but no contextual information
- 6 Good state of preservation and includes contextual information
- 7 Excellent state of preservation, but no contextual information
- 8 Excellent state of preservation and includes contextual information

#### Field-rating = Cultural significance x Integrity

#### = 2 x 1 = 2

The site therefore has low cultural significance and receives a field rating of Local Grade IIIC: The description in the phase 1 heritage report is seen as sufficient recording and it may be granted destruction at the discretion of the relevant heritage authority without a formal permit application, subjected to the granting of Environmental Authorisation.

# 8.2 Site 2 – Stone monolith

The site consists of a single stone monolith of 0,6 m high (Figure 10). No associated featured was noted and this it may indicate a farm boundary marker.

GPS: 25°47'24.92"S 27°14'18.54"E



Figure 10: Stone monolith.

Cultural	significance	Table:
----------	--------------	--------

A place is considered to be part of the national estate if it has cultural significance because of -		Rating: 1 - Negligible/ 2 -Low/ 3 - Low-Medium/ 4 - Medium/ 5 - Medium-High/ 6 - High/ 7 - Very High
Its importance in the community or pattern of South Africa's history		-
Its possession of uncommon, rare, or endangered aspects of South Africa's natural or cultural history	Y	L
Its potential to yield information that will contribute to an understanding of South Africa's natural or cultural heritage	Ν	-
Its importance in demonstrating the principal characteristics of a particular class of South Africa's natural or cultural places or objects	Ν	-
Its importance in exhibiting particular aesthetic characteristics valued by a community cultural group	N	-

Africa Reasoned assessment of significance using appropriate indicators outlined above:		2 – Low
Sites of significance relating to the history of slavery in South	N	-
Its strong or special association with the life or work of a person, group or organization of importance in the history of South Africa	N	-
Its strong or special association with a particular community or cultural group for social, cultural or spiritual reasons	Y	L
Its importance in demonstrating a high degree of creative or technical achievement at a particular period	N	-

#### Integrity scale:

- 1 Bad state of preservation, but no contextual information
- 2 Bad state of preservation and includes contextual information
- 3 Reasonable state of preservation, but no contextual information
- 4 Reasonable state of preservation and includes contextual information
- 5 Good state of preservation, but no contextual information
- 6 Good state of preservation and includes contextual information
- 7 Excellent state of preservation, but no contextual information
- 8 Excellent state of preservation and includes contextual information

#### Field-rating = Cultural significance x Integrity

The site thus receives a field rating of Local Grade IIIB. It should be included in the heritage register and may be mitigated (high/ medium significance). Mitigation is subject to a permit application lodged with the relevant heritage authority. This means that the stone can be removed if approved by the heritage authority.

#### 8.3 Site 3 - Iron Age/ historical stone walling

The site consists of two stone walls barely sticking out from the ground (Figure 11-12). The area is overgrown making visibility of the walls difficult. The first wall is about 7 m long and runs from east to west, curving southwards. The second wall is about 2 m long, running south-east to north-west, leading into a stone pile of 2 m x 2 m.

# GPS: 25°47'26.57"S 27°14'16.70"E



Figure 11: Low stone walling at site no. 3.



Figure 12: second stone wall at site no. 3.

Cultural significance Table:		
A place is considered to be part of the national estate if it has cultural significance because of -	Applicable or not	Rating: 1 - Negligible/ 2 -Low/ 3 - Low-Medium/ 4 - Medium/ 5 - Medium-High/ 6 - High/ 7 - Very High
Its importance in the community	N	
or pattern of South Africa's history		-
Its possession of uncommon,	N	-
rare, or endangered aspects of South Africa's natural or cultural history		
Its potential to yield information that will contribute to an understanding of South Africa's natural or cultural heritage	N	-
Its importance in demonstrating the principal characteristics of a particular class of South Africa's natural or cultural places or objects	N	-
Its importance in exhibiting particular aesthetic characteristics valued by a community cultural group	N	-
Its importance in demonstrating a high degree of creative or technical achievement at a particular period	N	-
Its strong or special association with a particular community or cultural group for social, cultural or spiritual reasons	Y	L
Its strong or special association with the life or work of a person, group or organization of importance in the history of South Africa	N	-
Sites of significance relating to the history of slavery in South Africa	N	-
Reasoned assessment of signing appropriate indicators outlined		2 – Low

- Integrity scale: 1 Bad state of preservation, but no contextual information 2 Bad state of preservation and includes contextual information

- 3 Reasonable state of preservation, but no contextual information
- 4 Reasonable state of preservation and includes contextual information
- 5 Good state of preservation, but no contextual information
- 6 Good state of preservation and includes contextual information
- 7 Excellent state of preservation, but no contextual information
- 8 Excellent state of preservation and includes contextual information

#### Field-rating = Cultural significance x Integrity

= 2 x 1 = 2

The site therefore has low cultural significance and receives a field rating of Local Grade IIIC: The description in the phase 1 heritage report is seen as sufficient recording and it may be granted destruction at the discretion of the relevant heritage authority without a formal permit application, subjected to the granting of Environmental Authorisation.

# 9. CONCLUSION AND RECOMMENDATIONS

The survey of the indicated area was completed successfully. Three sites have been identified (Figure 13).



FIGURE 13: LOCATION OF SITES IDENTIFIED DURING THE SURVEY.

The following is recommended:

- The proposed development may continue only after approval of this report by SAHRA and after mitigation has been done.
- Sites 1 and 3 has low cultural significance. The description in this phase 1 heritage report is seen as sufficient recording and it may be granted destruction at the discretion of the relevant heritage authority without a formal permit application, subjected to the granting of Environmental Authorisation.
- Site 2 is of medium cultural significance. It should be included in the heritage register. Mitigation is subject to a permit application lodged with the relevant heritage authority. This means that the stone can be removed if approved by the heritage authority.
- After mitigation had been done, the development may proceed. The necessary authorization can therefore be given.
- It should be noted that the subterranean presence of archaeological and/or historical sites, features or artifacts is always a distinct possibility. Due to the density of vegetation, it also is possible that some sites may only become known later on. Operating controls and monitoring should therefore be aimed at the possible unearthing of such features. Care should therefore be taken when development commences that if any of these are discovered, a qualified archaeologist be called in to investigate the occurrence.

# 10.REFERENCES

Archaetnos database.

- Bergh, J.S. (red.). 1999. Geskiedenisatlas van Suid-Afrika. Die vier noordelike provinsies. Pretoria: J.L. van Schaik.
- Coertze, P.J. & Coertze, R.D. 1996. Verklarende vakwoordeboek vir Antropologie en Argeologie. Pretoria: R.D. Coertze.
- Durand, J.F. 2019. Proposed development of school and sports grounds on Portion 62 of the Farm Commissiedrift 327JQ Olifantsnek, Rustenburg, Northwest Province. Palaeontological desktop study. (Unpublished report).
- Huffman, T.N. 2007. Handbook to the Iron Age: The Archaeology of Pre-Colonial Farming Societies in Southern Africa. Scotsville: University of KwaZulu-Natal Press.
- International Finance Corporation. 2012. Overview of performance standards on Environmental and Social Sustainability. Performance Standard 8, Cultural Heritage. World Bank Group.
- Knudson, S.J. 1978. **Culture in retrospect.** Chicago: Rand McNally College Publishing Company.
- Korsman, S.A. & Meyer, A. 1999. Die Steentydperk en rotskuns. Bergh, J.S. (red.).

Geskiedenisatlas van Suid-Afrika. Die vier noordelike provinsies. Pretoria: J.L. van Schaik.

- Republic of South Africa. 1980. **Ordinance on Exhumations** (Ordinance no. 12 of 1980). The Government Printer: Pretoria.
- Republic of South Africa. 2003. **National Health Act** (No 61 of 2003). The Government Printer: Pretoria.
- Republic of South Africa. 1998. **National Environmental Management Act** (no 107 of 1998). Pretoria: The Government Printer.
- Republic of South Africa. 1999. **National Heritage Resources Act** (No 25 of 1999). Pretoria: the Government Printer.

SAHRA's SAHRIS database.

Van der Ryst, M.M. & Meyer, A. 1999. Die Ystertydperk. Bergh, J.S. (red.).

Geskiedenisatlas van Suid-Afrika. Die vier noordelike provinsies. Pretoria: J.L. van Schaik.

### **APPENDIX A**

#### **DEFINITION OF TERMS:**

Site: A large place with extensive structures and related cultural objects. It can also be a large assemblage of cultural artifacts, found on a single location.

Structure: A permanent building found in isolation or which forms a site in conjunction with other structures.

Feature: A coincidental find of movable cultural objects.

Object: Artifact (cultural object).

(Also see Knudson 1978: 20).

# **APPENDIX B**

#### **DEFINITION/ STATEMENT OF HERITAGE SIGNIFICANCE:**

- Historic value: Important in the community or pattern of history or has an association with the life or work of a person, group or organization of importance in history.
- Aesthetic value: Important in exhibiting particular aesthetic characteristics valued by a community or cultural group.
- Scientific value: Potential to yield information that will contribute to an understanding of natural or cultural history or is important in demonstrating a high degree of creative or technical achievement of a particular period.
- Social value: Have a strong or special association with a particular community or cultural group for social, cultural or spiritual reasons.
- Rarity: Does it possess uncommon, rare or endangered aspects of natural or cultural heritage.
- Representivity: Important in demonstrating the principal characteristics of a particular class of natural or cultural places or object or a range of landscapes or environments characteristic of its class or of human activities (including way of life, philosophy, custom, process, land-use, function, design or technique) in the environment of the nation, province region or locality.

# APPENDIX C

#### SIGNIFICANCE AND FIELD RATING:

#### Cultural significance:

- Negligible The site has no heritage significance, although it may be older than 60 years.
- Low A cultural object being found out of context, not being part of a site or without any related feature/structure in its surroundings. A site with minimal importance, which is decreased by its bad state of decay.
- Low-Medium A site of lesser importance, which is increased by a good state of preservation and contextual importance (e.g. a specific community).
- Medium Any site, structure or feature being regarded less important due to a number of factors, such as date and frequency. Also any important object found out of context.
- Medium-High A site that has high importance due to its age or uniqueness, but which decreases due to its bad state of decay.
- High Any site, structure or feature regarded as important because of its age or uniqueness. Also any important object found within a specific context.
- Very High A site of exceptional importance due to its age, uniqueness and good state of preservation.

#### Heritage significance:

- Grade I Heritage resources with exceptional qualities to the extent that they are of national significance
- Grade II Heritage resources with qualities giving it provincial or regional importance although it may form part of the national estate
- Grade III Other heritage resources of local importance and therefore worthy of conservation

#### Field ratings:

National Grade I significance: The site should be managed as part of the national estate, should be nominated as Grade I site, should be maintained in situ with a protected buffer zone and a CMP must be recommended. Score above 50.

Provincial Grade II significance: The site should be managed as part of the provincial estate, should be nominated as Grade II site, should be maintained in situ with a protected buffer zone and a CMP must be recommended. Score between 40 and 50.

Local Grade IIIA: The site should be included in the heritage register and not be mitigated (high significance), should be maintained in situ with a protected buffer zone and a CMP must be recommended. Score between 36 and 40.

Local Grade IIIB: The site should be included in the heritage register and may be mitigated (high/ medium significance). Mitigation is subject to a permit application lodged with the relevant heritage authority. Score between 6 and 35.

Local Grade IIIC: The description in the phase 1 heritage report is seen as sufficient recording (low significance) and it may be granted destruction at the discretion of the relevant heritage authority without a formal permit application, subjected to the granting of Environmental Authorisation. Score below 5.

# APPENDIX D

# **PROTECTION OF HERITAGE RESOURCES:**

#### Formal protection:

National heritage sites and Provincial heritage sites – grade I and II Protected areas - an area surrounding a heritage site Provisional protection – for a maximum period of two years Heritage registers – listing grades II and III Heritage areas – areas with more than one heritage site included Heritage objects – e.g. archaeological, palaeontological, meteorites, geological specimens, visual art, military, numismatic, books, etc.

#### **General protection:**

Objects protected by the laws of foreign states Structures – older than 60 years Archaeology, palaeontology and meteorites Burial grounds and graves Public monuments and memorials

# APPENDIX E

#### HERITAGE IMPACT ASSESSMENT PHASES

- 1. Pre-assessment or scoping phase establishment of the scope of the project and terms of reference.
- 2. Baseline assessment establishment of a broad framework of the potential heritage of an area.
- 3. Phase I impact assessment identifying sites, assess their significance, make comments on the impact of the development and makes recommendations for mitigation or conservation.
- 4. Letter of recommendation for exemption if there is no likelihood that any sites will be impacted.
- 5. Phase II mitigation or rescue planning for the protection of significant sites or sampling through excavation or collection (after receiving a permit) of sites that may be lost.
- 6. Phase III management plan for rare cases where sites are so important that development cannot be allowed.