### PROPOSED GEELSTERT GRID CONNECTION NEAR AGGENEYS IN THE NORTHERN CAPE

### **AVIFAUNAL SPECIALIST REPORT**



Red Lark Calendulauda burra



# PRODUCED FOR SAVANNAH ENVIRONMENTAL BY



Simon.Todd@3foxes.co.za

**July 2020** 

### **EXECUTIVE SUMMARY**

ABO Wind renewable energies (Pty) Ltd is proposing the development of a grid connection for the proposed Geelstert 1 and Geelstert 2 solar PV facilities located near to Aggeneys in the Northern Cape. The grid connection infrastructure falls within the Northern Strategic Transmission Corridor and the Springbok Renewable Energy Development Zone (REDZ 8). Savannah Environmental has appointed 3Foxes Biodiversity Solutions to undertake an avifaunal specialist study as part of the Basic Assessment (BA) process.

This specialist study details the avifaunal characteristics of the proposed grid connection corridor and the possible impacts on the local avifauna. The impacts for the various phases of the development of the proposed grid connection infrastructure are assessed, including the pre-construction, construction, operation and decommissioning phases. A number of mitigation measures related to these impacts are recommended in order to reduce the likely impact of the proposed development. A draft EMPr is also provided.

A full field assessment over three seasons as well as a desktop review of the available avifaunal information for the area was conducted in order to identify and characterise the avifaunal features along the grid connection corridor. Approximately 105 bird species have been recorded within the broader study area, of which 54 species were observed during two site visits in winter (June 2018 and 2020) and one site visit in summer (March 2019). Eight (8) of these are red-listed as Threatened while a further four (4) are Near-threatened. One species, the Vulnerable Red Lark *Calendulauda burra*, is endemic to South Africa, while fourteen (14) other species are near-endemic. Twelve species are listed as biome-restricted, and include a number of lark species in particular. The proposed grid connection infrastructure traverses the southern portion of an Important Bird Area (IBA) known as Haramoep and Black Mountain Mine. This IBA is one of only a few sites that provides protection to the globally threatened Red Lark. The IBA also supports a number of other red-listed species, and is also important for seasonally occurring nomadic larks.

The expected impacts of the proposed grid connection infrastructure include 1) minor habitat loss associated with the Bushmanland Sandy Grassland and Bushmanland Arid Grassland vegetation types, 2) disturbance caused during the construction and maintenance phases, and 3) direct mortality of avifauna colliding with power line structures as well as electrocutions with power line infrastructure. The species that will be the most negatively impacted by the proposed development include mostly large raptors and terrestrial birds that occasionally use the area for foraging. The impacts on the avifauna would normally be expected to be of high importance, but due to the low frequency of occurrence of priority red-listed species and the wide distribution and nomadic movements of many species, the impacts are likely to be medium to low and no high post-mitigation impacts are expected. The proposed grid connection corridor route is considered suitable from an avifaunal perspective for a number of reasons, 1) it is the shortest route connecting the Geelstert 1

and Geelstert 2 solar PV facilities to the Aggeneis Main Transmission Substation (MTS), 2) it follows the existing Aggeneys / Aries 400kV power line which may reduce the possibility of collisions between birds and the power lines, and 3) it traverses the northern margin of the dune habitat (High sensitivity) and will therefore not impact this habitat directly.

The primary mitigation measures required to reduce the potential impacts on priority avifaunal species would include 1) restrict habitat destruction and disturbance to within the footprint of the proposed grid connection corridor, 2) regular monitoring of the power line to determine collision hotspots involving priority species (especially during favourable periods when nomadic species are more abundant), and 3) fitment of bird diverters where necessary on sections of the erected power lines where collisions and electrocutions risks are high.

Considering that the affected area supports a typical Nama-Karoo bioregional avifaunal assemblage, and that there are no known breeding or roosting sites of large-bodied red-listed priority species within the study area, and that most near-endemics and biome-restricted species have wide distribution ranges, there are no impacts associated with the grid connection that are considered to be of high significance and which cannot be mitigated to a medium or low level. Therefore, there are no fatal flaws from an avifaunal perspective that should prevent the development from proceeding.

Cumulative impacts associated with the development may be of moderate concern due to increasing number of solar facility developments and associated grid connections proposed for the broader Aggeneys area. Considering that the vegetation and avifauna that occur in the area are rather typical of the Nama-Karoo bioregion, the overall cumulative avifaunal impact of the development is, however, considered likely to be low.

### **Avifaunal Impact Statement:**

The proposed Geelstert Grid Connection mostly traverses widespread habitat which supports a typical bioregional avifaunal assemblage with a relatively low species diversity and abundance in most years. Considering that there are no known breeding or roosting sites of red-listed priority species within the immediate vicinity of the proposed grid connection corridor, there are no impacts associated with the development of the power line and the collector substation that are considered to be of high residual significance and which cannot be mitigated to a low level. Consequently, it is the reasoned opinion of the specialist that the grid connection infrastructure can therefore be authorised, subject to the implementation of the recommended mitigation measures.

### **CONTENTS**

Execu	utive S	Summary	2
Conte	ents		4
Comp	oliance	e with Appendix 6 of the 2014 EIA Regulations, as Amended	6
Short	CV/S	ummary of Expertise	7
Speci	alist [	Declaration 1	10
Speci	alist [	Declaration 2	11
1	INT	RODUCTION	12
1.1	Sco	pe of Study	12
1.2	Rel	evant Aspects of the Development	14
2	ME	THODOLOGY	16
2.1	Dat	a Sourcing and Review	16
2.2	Site	e Visit & Field Methodology	16
2.3	Ser	nsitivity Mapping & Assessment	18
2.4	Sar	npling Limitations and Assumptions	18
3	DES	SCRIPTION OF THE AFFECTED ENVIRONMENT- BASELINE	19
3.1	Cor	ntext & Avifaunal Microhabitats of the Study Area	19
3.2	Ger	neral Avifauna	21
3.3	Rec	I-listed Species	25
3.4	Cur	rent Baseline & Cumulative Impact	30
3.5	Avi	an Sensitivity Assessment	31
4	IDE	NTIFICATION & NATURE OF IMPACTS	33
4.1	Ide	ntification of Potential Impacts and Damaging Activities	33
5	ASS	SESSMENT OF IMPACTS	36
5.1	Gee	elstert Grid Connection	36
5.1	1	Planning & Construction Phase Impacts	36
5.1	.2	Operational Phase Impacts	38
5.1	.3	Decommissioning Phase Impacts	39
5.1	4	Cumulative Impacts	40
6	CO	NCLUSION & RECOMMENDATIONS	42
7	AC	TIVITIES FOR INCLUSION IN DRAFT EMPR	44
Cons	tructi	on Phase Activities	45
Oper	ation	Phase Activities	46
Deco	mmis	ssioning Phase Activities	47

## Avifaunal Specialist Report

8	REFERENCES5	0
9 Ann	ex 1. List of Avifauna5	2

### COMPLIANCE WITH APPENDIX 6 OF THE 2014 EIA REGULATIONS, AS AMENDED

1. (1) A specialist report prepared in terms of these Regulations must contain-     a) details of-     i. the specialist who prepared the report; and     7-9	
the specialist who prepared the report; and	
ii. the expertise of that specialist to compile a specialist report including a curriculum vitae;	)
b) a declaration that the specialist is independent in a form as may be specified by the competent authority;	-11
prepared;	ction 1
(cA) an indication of the quality and age of base data used for the specialist report;	ction 2.1
(cB) a description of existing impacts on the site, cumulative impacts of the proposed development and levels of acceptable change;	ction 3
to the outcome of the assessment;	ction 2.2
out the specialised process <u>inclusive of equipment and modelling used;</u>	ction 2
f) <u>details of an assessment of</u> the specific identified sensitivity of the site related to the <u>proposed</u> activity <u>or activities</u> and its associated structures and infrastructure, <u>inclusive of a site plan identifying site alternatives</u> ;	ction 3
g) an identification of any areas to be avoided, including buffers; Sec	ction 3
avoided, including buffers;	ction 3
<ul> <li>i) a description of any assumptions made and any uncertainties or gaps in knowledge;</li> </ul>	ction 2.4
j) a description of the findings and potential implications of such findings on the impact of the proposed activity <u>or activities;</u>	ction 4
, , ,	ction 5
	ction 5
authorisation;	ction 5
n) a reasoned opinion- i. whether the proposed activity, <u>activities</u> or portions thereof should be authorised; (iA) regarding the acceptability of the proposed activity or activities and ii. if the opinion is that the proposed activity, <u>activities</u> or portions thereof	ction 6
should be authorised, any avoidance, management and mitigation measures that should be included in the EMPr, and where applicable, the closure plan;	
course of preparing the specialist report;	e Main Report
process and where applicable all responses thereto; and	e Main Report
q) any other information requested by the competent authority.	
2) Where a government notice gazetted by the Minister provides for any protocol or minimum information requirement to be applied to a specialist report, the requirements as indicated in such notice will apply.	A

### SHORT CV/SUMMARY OF EXPERTISE



Simon Todd Pr.Sci.Nat Director & Principle Scientist C: 082 3326502 0:0217820377 Simon.Todd@3foxes.co.za 60 Forrest Way

Glencairn

7975

#### Simon Todd

Simon Todd is Director and principal scientist at 3Foxes Biodiversity Solutions and has over 20 years of experience in biodiversity measurement, management and assessment. He has provided specialist ecological input on more than 200 different developments distributed widely across the country. This includes input on the Wind and Solar SEA (REDZ) as well as the Eskom Grid Infrastructure (EGI) SEA and Karoo Shale Gas SEA. He is on the National Vegetation Map Committee as representative of the Nama and Succulent Karoo Biomes. Simon Todd is a recognised ecological expert and is a past chairman and current deputy chair of the Arid-Zone Ecology Forum. He is registered with the South African Council for Natural Scientific Professions (No. 400425/11).

### Skills & Primary Competencies

- Research & description of ecological patterns & processes in Nama Karoo, Succulent Karoo, Thicket, Arid Grassland, Fynbos and Savannah Ecosystems.
- Ecological Impacts of land use on biodiversity
- Vegetation surveys & degradation assessment & mapping
- Long-term vegetation monitoring
- Faunal surveys & assessment.
- GIS & remote sensing

### **Tertiary Education:**

- 1992-1994 BSc (Botany & Zoology), University of Cape Town
- 1995 BSc Hons, Cum Laude (Zoology) University of Natal
- 1996-1997- MSc, Cum Laude (Conservation Biology) University of Cape Town

### **Employment History**

- 2009 Present Sole Proprietor of Simon Todd Consulting, providing specialist ecological services for development and research.
- 2007 Present Senior Scientist (Associate) Plant Conservation Unit, Department of Botany, University of Cape Town.

- 2004-2007 Senior Scientist (Contract) Plant Conservation Unit, Department of Botany,
   University of Cape Town
- 2000-2004 Specialist Scientist (Contract ) South African National Biodiversity Institute
- 1997 1999 Research Scientist (Contract) South African National Biodiversity Institute

#### A selection of recent work is as follows:

### **Strategic Environmental Assessments**

Co-Author. Chapter 7 - Biodiversity & Ecosystems - Shale Gas SEA. CSIR 2016.

Co-Author. Chapter 1 Scenarios and Activities – Shale Gas SEA. CSIR 2016.

Co-Author – Ecological Chapter – Wind and Solar SEA. CSIR 2014.

Co-Author – Ecological Chapter – Eskom Grid Infrastructure SEA. CSIR 2015.

Contributor – Ecological & Conservation components to SKA SEA. CSIR 2017.

### Recent Specialist Ecological Studies in the Vicinity of the Current Site

- Kathu Solar PV Facility. Fauna and Flora EIA Process. Cape EAPrac 2015.
- Mogobe Solar PV Facility. Fauna and Flora EIA Process. Cape EAPrac 2015.
- Legoko Solar PV Facility. Fauna and Flora EIA Process. Cape EAPrac 2015.
- RE Capital 10 Solar Power Plant, Postmasburg. Fauna and Flora EIA Proces. Cape EAPrac 2015.
- Walk-through study of Kumba Iron Ore expansion area at Dingleton, Northern Cape. MSA Group. 2017.
- Adams PV Project EIA process and follow-up vegetation survey. Aurora Power Solutions. 2016.
- Mamatwane Compilation Yard. Fauna and Flora EIA process. ERM. 2013.
- Olifantshoek-Emil 132kV power line, Olifantshoek. Fauna and Flora BA process. Savannah Environmental 2017.
- Gaetsewe Solar PV Facility, Kathu. Fauna and Flora EIA Process. Cape EAPrac 2018.
- Mogara Solar PV Facility, Kathu. Fauna and Flora EIA Process. Cape EAPrac 2018.
- Kathu Hyperion Solar PV Facility, Kathu. Fauna and Flora EIA Process. Cape EAPrac 2018.

#### **Eric Herrmann**

Eric Herrmann is an avifaunal specialist with over 15 years of experience in biodiversity research and conservation in the Northern Cape. He completed a B.Tech Degree in Nature Conservation (1999) at the Cape Technikon, followed by a Masters in Conservation Ecology at the University of Stellenbosch (2004). He has worked as a research assistant for the Endangered Wildlife Trust (1999-2001) in the Kgalagadi Transfrontier Park, and then for the Percy FitzPatrick Institute of African Ornithology (University of Cape Town) as project manager of a field research centre near Kimberley (2003 to 2006). In 2006 he joined the provincial Department of Environment and Nature Conservation (DENC) in Kimberley as a faunal scientist until 2012. Since 2016 he has been working independently as an avifaunal specialist largely on wind and solar energy projects in the Western and Northern Cape.

### **Tertiary Education:**

- 1994 1997 National Diploma: Nature Conservation (cum laude), Cape Technikon
- 1998 1999 B.Tech Degree: Nature Conservation (cum laude), Cape Technikon
- 2000 2004 MFor: Conservation Ecology (cum Laude), University of Stellenbosch

### **Employment History**

- 2016 Present Independent contractor, avifaunal specialist for renewable energy projects.
- 2006 2012 Senior Conservation Scientist, Department of Environment and Nature Conservation, Kimberley.
- 2003 2006 Research Assistant and Field Projects Manager, Percy Fitzpatrick Institute of African Ornithology, Cape Town
- 2001 2002 Field Researcher, Deciduous Fruit Producers Trust, Stellenbosch.
- 1999 2001 Research Assistant, Endangered Wildlife Trust, Johannesburg.

### Recent Specialist Avifaunal Studies include the following:

- Kathu Hyperion Solar PV Facility, Kathu. Fauna and Flora EIA Process. Cape EAPrac 2018/19.
- Allepad Solar PV Facility, Upington. Avifaunal Specialist Scoping and EIA Reports. Savannah Environmental 2018/19.
- Khunab Solar Facility, Upington. Avifaunal Specialist Scoping and EIA Reports. Savannah Environmental 2018/19.
- Gaetsewe Solar PV Facility, Kathu. Avifaunal Scoping Report. Cape EAPrac 2018.
- Mogara Solar PV Facility, Kathu. Avifaunal Scoping Report. Cape EAPrac 2018.
- Soventix Solar PV Facility (De Aar). Avifaunal Specialist Scoping and EIA Reports. Ecoleges. 2017.
- Olifantshoek-Emil 132kV power line, Olifantshoek. Fauna and Flora BA process. Savannah Environmental 2017.
- Klondike (Vryburg) Solar PV Facility. Ecological Specialist Report for EIA. Cape EAPrac 2016.

### SPECIALIST DECLARATION 1

I, ..Simon Todd......, as the appointed independent specialist, in terms of the 2014 EIA Regulations, hereby declare that I:

- I act as the independent specialist in this application;
- I perform the work relating to the application in an objective manner, even if this results in views and findings that are not favourable to the applicant;
- regard the information contained in this report as it relates to my specialist input/study to be true and correct, and do not have and will not have any financial interest in the undertaking of the activity, other than remuneration for work performed in terms of the NEMA, the Environmental Impact Assessment Regulations, 2014 and any specific environmental management Act;
- I declare that there are no circumstances that may compromise my objectivity in performing such work:
- I have expertise in conducting the specialist report relevant to this application, including knowledge of the Act, Regulations and any guidelines that have relevance to the proposed activity;
- I will comply with the Act, Regulations and all other applicable legislation;
- I have no, and will not engage in, conflicting interests in the undertaking of the activity;
- I have no vested interest in the proposed activity proceeding;
- I undertake to disclose to the applicant and the competent authority all material information in my
  possession that reasonably has or may have the potential of influencing any decision to be taken
  with respect to the application by the competent authority; and the objectivity of any report, plan or
  document to be prepared by myself for submission to the competent authority;
- I have ensured that information containing all relevant facts in respect of the specialist input/study was distributed or made available to interested and affected parties and the public and that participation by interested and affected parties was facilitated in such a manner that all interested and affected parties were provided with a reasonable opportunity to participate and to provide comments on the specialist input/study;
- I have ensured that the comments of all interested and affected parties on the specialist input/study were considered, recorded and submitted to the competent authority in respect of the application;
- all the particulars furnished by me in this specialist input/study are true and correct; and
- I realise that a false declaration is an offence in terms of regulation 48 and is punishable in terms of section 24F of the Act.

Signature of the specialist:	
Name of Specialist:Simon Todd	
Date:15 August 2020	

### **SPECIALIST DECLARATION 2**

I, ..Eric Herrmann....., as the appointed independent specialist, in terms of the 2014 EIA Regulations, hereby declare that I:

- I act as the independent specialist in this application;
- I perform the work relating to the application in an objective manner, even if this results in views and findings that are not favourable to the applicant;
- regard the information contained in this report as it relates to my specialist input/study to be true and correct, and do not have and will not have any financial interest in the undertaking of the activity, other than remuneration for work performed in terms of the NEMA, the Environmental Impact Assessment Regulations, 2014 and any specific environmental management Act;
- I declare that there are no circumstances that may compromise my objectivity in performing such work:
- I have expertise in conducting the specialist report relevant to this application, including knowledge of the Act, Regulations and any guidelines that have relevance to the proposed activity;
- I will comply with the Act, Regulations and all other applicable legislation;
- I have no, and will not engage in, conflicting interests in the undertaking of the activity;
- I have no vested interest in the proposed activity proceeding;
- I undertake to disclose to the applicant and the competent authority all material information in my
  possession that reasonably has or may have the potential of influencing any decision to be taken
  with respect to the application by the competent authority; and the objectivity of any report, plan or
  document to be prepared by myself for submission to the competent authority;
- I have ensured that information containing all relevant facts in respect of the specialist input/study was distributed or made available to interested and affected parties and the public and that participation by interested and affected parties was facilitated in such a manner that all interested and affected parties were provided with a reasonable opportunity to participate and to provide comments on the specialist input/study;
- I have ensured that the comments of all interested and affected parties on the specialist input/study were considered, recorded and submitted to the competent authority in respect of the application;
- all the particulars furnished by me in this specialist input/study are true and correct; and
- I realise that a false declaration is an offence in terms of regulation 48 and is punishable in terms of section 24F of the Act.

Signature of the specialist:	
Name of Specialist:Eric Herrmann	_
Date:15 August 2020	

И

### 1 INTRODUCTION

ABO Wind renewable energies (Pty) Ltd is proposing the development of a grid connection for the proposed Geelstert 1 and Geelstert 2 solar PV facilities on a site approximately 11km south-east of Aggeneys in the Northern Cape Province. The grid connection infrastructure falls within the Northern Strategic Transmission Corridor and the Springbok Renewable Energy Development Zone (REDZ 8). Savannah Environmental has appointed 3Foxes Biodiversity Solutions to undertake an avifaunal specialist study as part of the Basic Assessment (BA) process.

This specialist study details the avifaunal characteristics of the grid connection and the possible impacts on the local avifauna. The impacts for the various phases of the development of the proposed grid connection infrastructure are assessed, including the preconstruction, construction, operation and decommissioning phases. A number of mitigation measures related to these impacts are recommended in order to reduce the likely impact of the proposed development. A draft EMPr is also provided.

### 1.1 SCOPE OF STUDY

The assessment is conducted according to the 2014 EIA Regulations (Government Notice Regulation 326) in terms of the National Environmental Management Act (Act 107 of 1998) as amended (NEMA), as well as best-practice guidelines and principles for avifaunal assessments within solar energy facilities as outlined by Birdlife South Africa.

The scope of the study includes the following activities

- a description of the avifauna that may be affected by the activity and the manner in which the avifauna may be affected by the proposed project
- a description and evaluation of environmental issues and potential impacts on the avifauna (including assessment of direct, indirect and cumulative impacts) that have been identified
- a statement regarding the potential significance of the identified issues based on the evaluation of the issues/impacts
- an indication of the methodology used in determining the significance of potential impacts on the avifauna
- an assessment of the significance of direct, indirect and cumulative impacts in terms of the following criteria:
  - the nature of the impact, which shall include a description of what causes the effect, what will be affected, and how it will be affected
  - the extent of the impact, indicating whether the impact will be local (limited to the immediate area or site of development), regional, national or international

- the duration of the impact, indicating whether the lifetime of the impact will be of a short-term duration (0-5 years), medium-term (5-15 years), longterm (> 15 years, where the impact will cease after the operational life of the activity), or permanent
- the probability of the impact, describing the likelihood of the impact actually occurring, indicated as improbable (low likelihood), probable (distinct possibility), highly probable (most likely), or definite (Impact will occur regardless of any preventable measures)
- the severity/beneficial scale indicating whether the impact will be very severe/beneficial (a permanent change which cannot be mitigated/permanent and significant benefit with no real alternative to achieving this benefit), severe/beneficial (long-term impact that could be mitigated/long-term benefit), moderately severe/beneficial (medium- to long-term impact that could be mitigated/ medium- to long-term benefit), slight, or have no effect
- the significance which shall be determined through a synthesis of the characteristics described above and can be assessed as low medium or high
- o the status which will be described as either positive, negative or neutral
- o the degree to which the impact can be reversed
- o the degree to which the impact may cause irreplaceable loss of resources
- o the degree to which the impact can be mitigated
- a description and comparative assessment of all alternatives
- recommendations regarding practical mitigation measures for potentially significant impacts, for inclusion in the Environmental Management Programme (EMPr)
- an indication of the extent to which the issue could be addressed by the adoption of mitigation measures
- a description of any assumptions uncertainties and gaps in knowledge
- an environmental impact statement which contains:
  - o a summary of the key findings of the environmental impact assessment;
  - an assessment of positive and negative implications of the proposed activity;
  - o a comparative assessment of the positive and negative implications of identified alternatives.

#### **General Considerations:**

- Disclose any gaps in information or assumptions made.
- Identify recommendations for mitigation measures to minimise impacts.
- Outline additional management guidelines.
- Provide monitoring requirements, mitigation measures and recommendations in a table format as input into the EMPr for avifaunal related issues.

A description of the potential impacts of the development and recommended mitigation measures are to be provided, which will be separated into the following project phases:

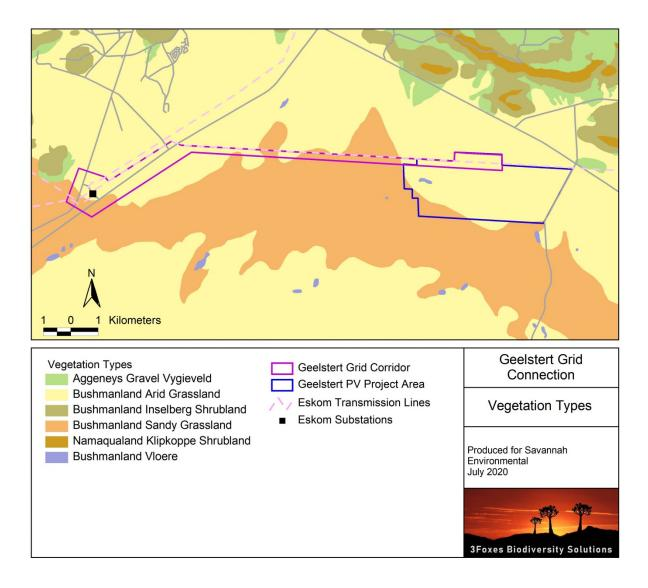
- Pre-construction and Construction Phase
- Operation Phase
- Decommissioning Phase

#### 1.2 RELEVANT ASPECTS OF THE DEVELOPMENT

The grid connection infrastructure assessed in this report is considered to be the grid connection solution for the proposed Geelstert 1 and 2 Solar PV Facilities and includes the development of specific infrastructure in order to enable the connection establishment. The infrastructure includes:

- » A new Collector Substation/Switching Station of up to 1.25ha in extent
- » A double-circuit power line of up to 220kV between the existing Aggeneis MTS and the Geelsert Collector Substation; and
- » A 6m wide access road to access the Geelstert Collector Substation and 4m wide jeep tracks to provide access to and along the power line servitude.
- » A single-circuit power line (of up to 220kV) to connect the authorised Aggeneys 1 and Geelstert Collector Substation to the proposed Geelstert Collector Substation, including a 6m wide access road along this power line

Only one corridor of up to 1km wide (extending to 2km at the Aggeneis Main Transmission Substation (MTS)) and 17.5km long corridor (known as the project development corridor) is being assessed to allow for the optimisation of the grid connection infrastructure to accommodate the environmental sensitivities identified within the corridor (). Hence no alternatives are being considered.



**Figure 1.** The layout of the Geelstert Grid Connection corridor, showing the vegetation of the broader area as context.

### 2 METHODOLOGY

### 2.1 DATA SOURCING AND REVIEW

A full field assessment as well as a desktop review of the available avifaunal information for the study area was conducted in order to identify and characterise the avifaunal features. Data sources from the literature consulted and used in the study include the following:

- The Southern African Bird Atlas Project 1 (SABAP 1; Harrison et al., 1997), which obtained bird distribution data between 1987 and 1992, was consulted to determine the bird species likely to occur within the study area. The relevant quarter-degree grid cell (QDGC) that covers the study area is 2918BD (69 cards, 159 species). More recent bird distribution data were also obtained from the second bird atlas project, been on-going since its inception in 2007 (SABAP http://sabap2.adu.org.za/). SABAP 2 employs a finer resolution using the pentad scale (5' latitude x 5' longitude), with the relevant pentad codes for the study area being 2915\_1855 (26 cards, 72 species), 2915\_1850 (3 cards, 41 species), and 2915\_1845 (7 cards, 86 species). These were consulted to determine the bird species likely to occur within the broader study area and the broader impact zone of the development.
- The Important Bird Areas of South Africa (IBA; Marnewick *et al.*, 2015) were consulted to determine the location of the nearest IBAs to the study area.
- The data from the Coordinated Avifaunal Roadcounts (CAR; Young *et al.*, 2003) were consulted to determine the location of the nearest CAR routes to the study area.
- The data from the Coordinated Waterbird Counts (CWAC; Taylor *et al.*, 1999) were consulted to determine the location of the nearest CWAC sites to the study area.
- The conservation status, and biology of all species considered likely to occur within the study area were determined from Hockey *et al.* (2005) and Taylor *et al.* (2015).
- The South African National Vegetation Map (Mucina & Rutherford, 2006) was consulted in order to determine the vegetation types and their conservation status that occur within the study area.

The literature review revealed that there is one Important Bird Area (IBA) that encompasses the study area, namely the Haramoep and Black Mountain Mine IBA. Apart from this IBA, there are no other areas of conservation concern or Coordinated Avifaunal Roadcounts (CAR) routes or Coordinated Waterbird Counts (CWAC) wetlands in the vicinity of the study area.

### 2.2 SITE VISIT & FIELD METHODOLOGY

The study area was visited on three occasions. Each field visit was two to three days, once in mid-winter (26 to 28 June 2018, and 23 to 24 June 2020) and in late summer (20 to 22

March 2019), to determine the *in situ* local avifauna and avian habitats present in the study area. Conditions for recording avifaunal species were considered optimal in the winter of 2018, as the area had received relatively good rains during late summer, resulting in large numbers of nomadic species occupying the study area and surrounds. In contrast, the conditions during the summer survey of 2019 were extremely dry and harsh owing to very poor rainfall, resulting in very low numbers of birds being recorded. Similarly harsh conditions were prevalent during the June 2020 site visit.

An intensive avifaunal survey was conducted within the Remaining Extent of the Bloemhoek 61 property which involved walking linear transects (30 transects in winter of 2018, 19 transects in summer of 2019) measuring 1km in length across the site. The number of birds seen or heard along each transect were recorded, as well as the perpendicular distance from the transect line to each bird detection. Other variables such as time of day and weather conditions were also recorded for each transect. The relative abundance of birds (number of birds/km) was calculated for each species. The walked transects served primarily to:

- Quantify aspects of the local avifauna (such as species diversity and relative abundance);
- Identify important avian features present in the area (such as nesting and roosting sites);
- Confirm the presence, abundance, habitat preference and movements (flyways) of priority species;
- Delineate any obvious, highly sensitive, no-go areas to be avoided by the development.

Apart from the fieldwork within the area in and around the solar PV facilities and on-site substations, the grid corridor was surveyed for birds during the field surveys. Additional information to inform the current study was also used where relevant, this includes avifaunal surveys that were conducted within the Black Mountain Conservation Area along the proposed corridor.

A list was compiled of all the avifaunal species likely to occur within the study area and the broader impact zone of the development, based on a combination of existing distributional data (SABAP 1 and SABAP 2) and species seen during the site visit. A short-list of priority bird species (including nationally and/or globally threatened, rare, endemic or range-restricted bird species) which could be affected by the proposed development was also compiled. These species will subsequently be considered as adequate surrogates for the local avifauna in general, and mitigation of impacts on these species will be considered likely to accommodate any less important bird populations that may also potentially be affected.

### 2.3 **SENSITIVITY MAPPING & ASSESSMENT**

An avifaunal sensitivity map of the study area was produced by integrating the available ecological and biodiversity information available in the literature and various spatial databases with mapping based on the satellite imagery of the site as well as personal knowledge of the site. This includes delineating different habitat units identified on the satellite imagery and assigning likely sensitivity values to the units based on their avifaunal value, conservation priority and the potential presence of avifaunal species of conservation concern. The avifaunal sensitivity of the different units identified in the mapping procedure was rated according to the following scale:

- Low Areas of natural or transformed habitat with low avifaunal sensitivity where
  there is likely to be a negligible impact on ecological processes and avifaunal
  biodiversity. Most development types can proceed within these areas with little
  ecological impact.
- **Medium** Areas of natural or previously transformed land where the impacts are likely to be largely local and the risk of secondary impacts are low. These areas usually comprise the bulk of avifaunal habitats within an area. Development within these areas can proceed with relatively little avifaunal impact provided that appropriate mitigation measures are taken.
- High Areas of natural or transformed land where a high impact is anticipated due
  to high avifaunal diversity, sensitivity or important avifaunal habitat role of the area.
  These areas may contain or be important habitat for avifaunal species or provide
  important services such as water flow regulation for wetlands or other important
  avifaunal habitats. Development within these areas is undesirable and should only
  proceed with caution as it may not be possible to mitigate all impacts appropriately.
- **Very High** Critical and unique avifaunal habitats that serve as habitat or nesting sites for rare/endangered species or represent other critical areas such as migration corridors. These areas are essentially no-go areas from a developmental perspective and should be avoided as much as possible.

### 2.4 SAMPLING LIMITATIONS AND ASSUMPTIONS

The current study consists of a relatively detailed field assessment (summer and winter) as well as a desktop study, which serves to significantly reduce the limitations and assumptions required for the study. However, it must be noted that there are limiting factors and these could detract from the accuracy of the predicted results:

• The SABAP 1 data for the relevant quarter degree squares covering the broader area are now >22 years old (Harrison et al., 1997). However, with over 36 cards being submitted for the three relevant pentads that cover the broader area during SABAP 2, relatively reliable data exist with respect to species reporting rates. In an attempt to ensure a conservative approach with regards to the species included on the final


- avifaunal list (Annexure 1), the species list derived from the literature was obtained from an area somewhat larger than the project site, and thus likely includes a much wider array of species than what actually occurs at the site.
- Limited time in the field and seasonal spread means that important components of the local avifauna (i.e. important nest sites or localised areas of key habitats for rare or threatened species) could have been missed. However, the extent of the study area is not that large and hence has been well-covered. Also, as it contains few large trees, it is highly unlikely that there are any significant nesting sites of larger species present within the affected area that would not have been detected.

### 3 DESCRIPTION OF THE AFFECTED ENVIRONMENT-BASELINE

#### 3.1 CONTEXT & AVIFAUNAL MICROHABITATS OF THE STUDY AREA

The vegetation of the study area lies within the range to two vegetation types, namely Bushmanland Sandy Grassland and Bushmanland Arid Grassland (Figure 1). The Bushmanland Arid Grassland is the second most extensive vegetation type in South Africa and extends from Aggeneys eastwards to Prieska. Due to the aridity of this vegetation type, it has not been significantly impacted by intensive agriculture with only 1% being transformed. The soils of this vegetation type are mostly shallow (<300mm deep), redyellow apedal (without structure) and freely drained. Grasses such as *Stipagrostis* and *Aristida* species dominate the vegetation, while small trees such as *Acacia mellifera* subsp. *detinens* and *Boscia foetida* occur. Along the central parts of grid connection corridor, the vegetation comprises Bushmanland Sandy Grassland, characterised by deep red sands (>300mm), forming dunes in places. Dominant grasses include *Stipagrostis* and *Schmidtia*, with conspicuous shrubs such as *Rhigozum trichotomum*. This vegetation type represents the primary habitat of the endemic and Vulnerable Red Lark that occurs within the area.

Two avifaunal microhabitats were identified within the affected area, and are directly associated with the two main vegetation types. The Bushmanland Arid Grassland vegetation type represents the plains habitat (, ), while the Bushmanland Sandy Grassland represents the dune habitat (). The Bushmanland Sandy Grassland habitat is restricted to the central section of the grid connection corridor, while the plains habitat occurs across the rest of the affected area.



**Figure 2**. The proposed Geelstert Grid Connection corridor lies mostly within the plains habitat within the Bushmanland Arid Grassland vegetation type, pictured here within the Geelstert 2 Solar Facility footprint area and showing the typical habitat that would be affected by the on-site collector substation.



**Figure 3**. Looking down the proposed Geelstert Grid Connection corridor towards the Eskom Aggeneis MTS, showing the typical plains habitat in this section of the route, as well as the Aggeneis/Aries 400kV Power Line and other power lines already present in the

vicinity of the Aggeneis MTS.




**Figure 4.** The dune habitat lies within the Bushmanland Sandy Grassland vegetation type, which lies mostly in the west of the study area. This is the primary habitat for the endemic and Vulnerable Red Lark.

#### 3.2 **GENERAL AVIFAUNA**

The bird assemblage recorded within the study area is typical of the Nama-Karoo bioregion. Approximately 105 bird species have been recorded within the broader study area, of which 54 species were observed during the three site visits. Eight of these are red-listed while a further four are Near-threatened. One species (Red Lark) is endemic to South Africa, while fourteen species are near-endemic. Twelve species are listed as biome-restricted, which include a number of lark species in particular. Numerous others that have been recorded are arid-zone species, which follow either resident or nomadic life strategies.

A total of 38 bird species were recorded during the transect surveys during both seasons, with 31 and 28 species recorded in winter and summer respectively. Small passerines species made up the majority (ca. 70%) of the species detected, compared to non-passerines. Significantly more species and birds were detected in winter compared to summer (), with total bird abundance being five times greater. The good veld conditions that prevailed during winter (June 2018) resulted in numerous nomadic species being attracted to the area, whereas the arid conditions in late summer (March 2019) and June

2020 resulted in many of these species being almost entirely absent. This illustrates the extremes in bird abundances that occur depending on local conditions and the corresponding response by nomadic bird species.



**Figure 5**. Comparison of transect observations during the field surveys in the winter of 2018 (n = 30 transects) and summer of 2019 (n = 19 transects) at the study area, with respect to number of species seen per transect, the number of detections per transect, and the total number of birds seen per transect.

The four most abundant species recorded during the transect surveys in winter were all highly nomadic passerine species, of which the most abundant was Grey-backed Sparrow-lark *Eremopterix verticalis*, with 10.8 birds/km being detected (). These highly nomadic species are known to respond to rainfall events (Dean 2000), becoming entirely absent again during unfavourably dry periods as witnessed in the study area. The second and third most abundant species were Lark-like Bunting *Emberiza impetuani* and Stark's Lark *Spizocorys starki*, with 4.5 and 4.1 birds/km, respectively. The fourth most abundant species was the Black-eared Sparrow-lark *Eremopterix australis*, with 2.8 birds/km detected. All these species exhibited dramatically reduced numbers during the summer survey of 2019 ().

**Table 1.** Summary of dominant passerine species recorded along line transects walked in the study area during the field survey in the winter of 2018 (n = 30) and the summer of 2019 (n = 19), with respect to the number of detections per species, the total number of birds detected per species, and the number of birds seen per kilometre, as a measure of relative abundance.

		Winter		Summer			
Species	No. of detections	No. of birds	Birds/km	No. of detections	No. of birds	Birds/km	
Bunting, Lark-like	76	135	4.50	3	3	0.16	
Chat, Ant-eating	6	7	0.23	7	12	0.63	
Chat, Karoo	-	-	-	7	10	0.53	
Chat, Tractrac	6	7	0.23	6	7	0.37	
Flycatcher, Chat	16	20	0.67	13	15	0.79	
Lark, Black-eared Sparrow-	51	84	2.80	1	5	0.26	
Lark, Cape Clapper	11	11	0.37	-	-		
Lark, Grey-backed Sparrow-	157	323	10.77	12	20	1.05	
Lark, Red	14	16	0.53	12	13	0.68	
Lark, Spike-heeled	31	51	1.70	6	14	0.74	
Lark, Stark's	71	122	4.07	2	3	0.16	
Warbler, Rufous-eared	10	14	0.47	6	6	0.32	

Species which were mostly resident in the area and which did exhibit drastic changes in abundance include Spike-heeled Lark *Chersomanes albofasciata*, Ant-eating *Myrmecocichla formicivora*, Tractrac Chat *Cercomela tractrac*, Rufous-eared warbler *Malcorus pectoralis*, Chat Flycatcher *Bradornis infuscatus*, and Red Lark. The Red Lark was detected at a rate of 0.53 birds/km in winter and 0.68 birds/km in summer, although considering that it was only recorded in the dune habitat and not within the plains habitat where most of the transects were walked, this relative abundance is rather unrepresentative of the species. In winter, Red Larks were recorded on six (6) of the 30 transects, with a total of 16 sightings, and exclusively within the dune habitat and the adjacent sandy flats characterised by red sands, tall grasses, and interspersed tall shrubs. In summer, Red Larks were recorded on seven (7) of the 19 transects (12 sightings), all within the same dune habitat as in winter. This suggests that the species is indeed common within the dune habitat, but mainly absent from the plains habitat of the study area.

Other red-listed passerine species that have been recorded in the greater area, but only during the SABAP 1 atlas period, include the Sclater's Lark *Spizocorys sclateri* and African Rock Pipit *Anthus crenatus*. Neither species were recorded during the site visits, nor have they been detected during SABAP 2. Sclater's Lark prefers quartz or stony gravel plains which are coarser than the sandy plains of the study area. African Rock Pipit prefers more mountainous terrain and would most likely be restricted to the neighbouring Gamsberg

inselberg, if it is present in the area. Both species are therefore unlikely to occur in the study area based on their habitat preferences, which is corroborated by the absence of SABAP 2 sightings for both these species within the pentads that covers the study area.

Of the 12 species listed as biome-restricted, only three species occur in the study area throughout the year in good numbers, including the Red Lark, Sociable Weaver *Philetairus socius* and Tractrac Chat. Species such as Karoo Long-billed Lark *Certhilauda subcoronata*, Pale-winged Starling *Onychognathus nabouroup*, and Karoo Chat *Cercomela schlegelii* are mostly marginal to the site, being recorded more frequently in the Bushmanland Arid Grassland. Species such as Ludwig's Bustard *Neotis ludwigii*, Black-eared Sparrowlark, Black-headed Canary *Serinus alario* and Stark's Lark are nomadic and therefore only occur in good numbers when conditions are favourable.

**Table 2.** Summary of non-passerines recorded along line transects in the study area during the field survey in the winter of 2018 (n = 30) and the summer of 2019 (n = 19), with respect to the number of detections per species, total number of birds detected per species, and number of birds seen per kilometre, as a measure of relative abundance.

		Winter		Summer			
Species	No. of detections	No. of birds	Birds/km	No. of detections	No. of birds	Birds/km	
Bustard, Ludwig's	2	2	0.07	-	-	-	
Courser, Burchell's	-	-	-	1	3	0.16	
Courser, Double-banded	1	2	0.07	-	-	-	
Dove, Namaqua	9	20	0.67	-	-	-	
Eagle, Black-chested Snake	-	-	-	1	1	0.05	
Eagle, Martial	1	1	0.03	1	1	0.05	
Eagle, Verreaux's	1	1	0.03	-	-	-	
Kestrel, Greater	4	6	0.20	2	3	0.16	
Korhaan, Karoo	-	-	-	1	2	0.11	
Korhaan, Northern Black	13	14	0.47	5	6	0.32	
Sandgrouse, Namaqua	9	15	0.50	7	39	2.05	

Amongst the non-passerines, only Namaqua Sandgrouse *Pterocles namaqua*, Northern Black Korhaan *Afrotis afraoides* and Greater Kestrel *Falco rupicoloides* were detected with similar frequency across the seasons, whereas other species were present in only one season (). For example, Namaqua Dove *Oena capensis* and Ludwig's Bustard were present only in winter. Rates of detection for other species were far too low to make meaningful deductions regarding seasonal changes.

### 3.3 **RED-LISTED SPECIES**

Red-listed species are considered fundamental to this study, because of their susceptibility to the threats posed by power lines, substations and associated infrastructure. A total of nine red-listed non-passerine species have been reported for the area during SABAP 1 and the SABAP 2 period. Of these, seven are listed as threatened and two as Near-Threatened (). The most important of these include Martial Eagle *Polemaetus bellicosus* (Endangered), Ludwig's Bustard (Endangered), Verreaux's Eagle Aquila verreauxii (Vulnerable) and Secretarybird Sagittarius serpentarius (Vulnerable), all of which are considered to have local populations of moderate importance. These species are considered prone to collisions with power line structures, and hence may be susceptible to increased developments in the area that involve the erection of power lines. Ludwig's Bustard and Martial Eagle were both seen foraging within the study area, while Verreaux's Eagle was seen directly adjacent to the site. An adult Martial Eagle was also seen roosting on the pylon structures of the existing Aggeneis/Aries 400kV Power Line power line that traverses the study area during both the winter and summer field survey. Two separate Martial Eagle nests are located on pylons to the north and the east of the proposed grid connection corridor (), the former being active with birds recorded nesting in June 2020. A Secretarybird nest is also known from the study area, and is located some 1.5km south of the proposed grid connection corridor.

Other red-listed species that may occur in the study area, and that are prone to collisions with powerlines, include (with SABAP2 reporting rates in parentheses) the Near-Threatened Kori Bustard *Ardeotis kori* (0%) and Karoo Korhaan *Eupodotis vigorsii* (15.4%). Kori Bustard were not recorded during the site visits and is probably scarce in the area, while Karoo Korhaan was recorded once, and will mostly likely be restricted to the plains habitat in the east of the study area. The species is considered to be scarce in the study area as it is generally readily detected in other areas. Other red-listed species that are not prone to collisions, include, the Vulnerable Lanner Falcon *Falco biarmicus* (3.9%), the near-endemic and Endangered Black Harrier *Circus maurus* (0%), and the Vulnerable Burchell's Courser *Cursorius rufus* (3.9%). Only Burchell's Courser was recorded once during the site visits, and will most likely only occur in the plains habitat or the ecotone between the plains and dune habitat.

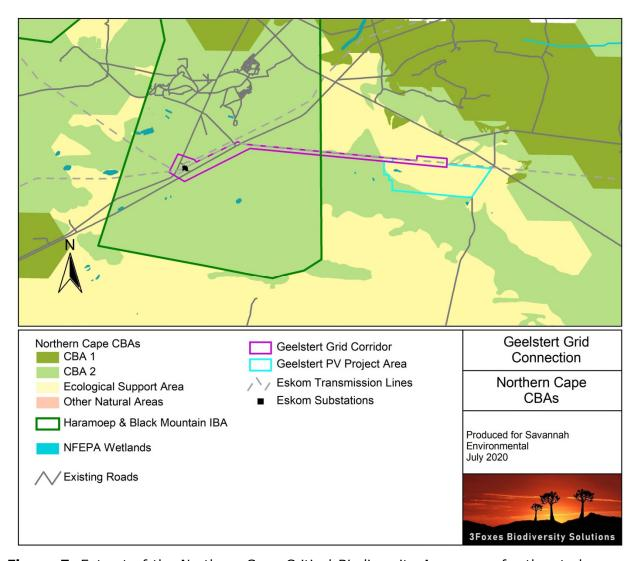


**Figure 6.** Location of two Martial Eagle nests (orange markers) and one Secretarybird nest (blue marker) in relation to the proposed Geelstert Grid Connection corridor. The Martial Eagle nest to the north of the proposed grid connection is active (June 2020) while the nest to the east appears to be derelict and unattended.

During the walking transects regular scans were made to detect any large flying birds to establish the presence of flight paths across the study area. Large raptors that have been seen foraging over the study area include Martial Eagle (three occasions), Black-chested Snake-eagle (one occasion) and Verreaux's Eagle (one occasion). No other red-list species were seen using the study area or flying routine flight paths. This may be due to the apparent absence of communal roosting and breeding sites, and hence birds may be traversing the study area on an ad-hoc basis. Besides the absence of communal nest sites, no individual nests were located during the field surveys other than the two Martial Eagle nests and the Secretarybird nest ().

The Haramoep and Black Mountain Mine IBA (Important Bird Area) occurs in the western half of the grid connection corridor (Figure 7). Besides this IBA, no Coordinated Avifaunal Roadcounts (CAR) routes, or Coordinated Waterbird Counts (CWAC) wetlands occur in the vicinity of the study area. The presence of the Haramoep and Black Mountain Mine IBA, however, highlights the need to investigate the cumulative impact of grid connection infrastructure in the broader study area, as this IBA's potential connectivity with other IBAs to the south should not be compromised by expansions of grid connections and additional solar energy projects. Marnewick *et al.* (2015) points out that the particular threats facing this IBA include overgrazing by livestock and subsequent habitat degradation, mining,

climate change, and additional power and transmission lines from the solar energy facilities to substations.



**Figure 7**. Extract of the Northern Cape Critical Biodiversity Areas map for the study area, showing the CBAs as well as the Haramoep and Black Mountain Mine IBA.

In essence, much of the avifauna within the study area appears similar to that found across the Nama-Karoo bioregion of the Northern Cape. Although a relatively high proportion of near-endemic and biome-restricted species occur at the site, many of these have wide ranges or are highly nomadic within the bioregion. The only passerine species of particular concern is the Red Lark, which occupies much of the red dune habitat of the study area. While a fair number of red-listed species also occur, most of these also have wide ranges across much of the bioregion and beyond. Some species, such as the large eagles and

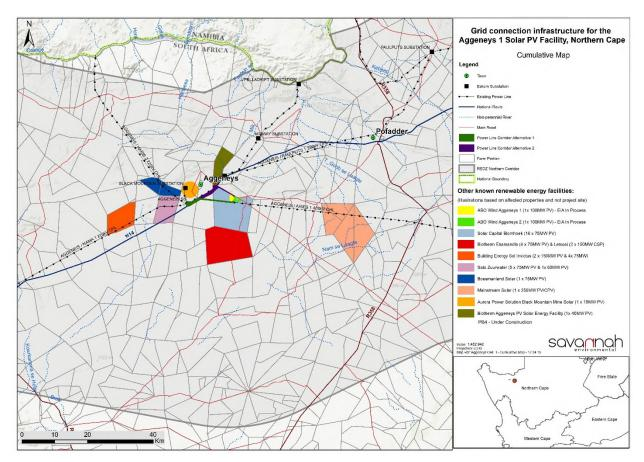
bustard, may use the area on occasion as part of their large ranges. However, since the study area appears not to directly support communally nesting red-listed species, the sensitivity of the study area in general can be considered to be of medium significance with respect to avifauna.

**Table 3.** Red-listed species recorded in the broader study area during SABAP 1 (1987-1992), SABAP 2 (2007 on-going) and the mid-winter (26 to 28 June 2018, and 23 to 24 June 2020) and late summer (20 to 22 March 2019) site visits, ranked according to their red-list status. Of the twelve species that have been recorded during the two bird atlasing periods, six species were recorded during the three field surveys.

English name	Taxonomic name	Red-list status	Regional endemism	Estimated importance of local population	Preferred habitat	Probability of occurrence	Threats
Bustard, Ludwig's	Neotis ludwigii	Endangered	-	Low	Semi-arid shrublands	Recorded	Habitat loss/Disturbance Collisions
Eagle, Martial	Polemaetus bellicosus	Endangered	-	Moderate	Savanna & shrublands	Recorded	Habitat loss/Disturbance Collisions/Electrocution
Harrier, Black	Circus maurus	Endangered	Near- endemic	Low	Fynbos, Karoo & grassland	Low	Habitat loss/Disturbance/Collisions
Courser, Burchell's	Cursorius rufus	Vulnerable	-	Low	Shrubland plains	Recorded	Habitat loss/Disturbance
Red Lark	Calendulauda burra	Vulnerable	Endemic	High	Red dunes & sandy plains	Recorded	Habitat loss, degradation & fragmentation
Eagle, Verreaux's	Aquila verreauxii	Vulnerable	-	Moderate	Mountainous and rocky areas	Recorded	Habitat loss/Disturbance Collisions/Electrocution
Falcon, Lanner	Falco biarmicus	Vulnerable	-	Low	Widespread	High	Habitat loss/Disturbance Collisions/Electrocution
Secretarybird	Sagittarius serpentarius	Vulnerable	-	Low	Open savanna & grassland	High	Habitat loss/Disturbance Collisions
Sclater's Lark	Spizocorys sclateri	Near-threatened	Near- endemic	Low	Quartz gravel or stony plains	Low	Habitat loss, degradation & fragmentation
Karoo Korhaan	Eupodotis vigorsii	Near- threatened	-	Low	Karoo shrubland	Recorded	Habitat loss/Disturbance Collisions
Bustard, Kori	Ardeotis kori	Near-threatened	-	Low	Open savanna	Low	Habitat loss/Disturbance Collisions
African Rock Pipit	Anthus crenatus	Near-threatened	-	Low	Arid koppies & mountains	Low	Habitat loss, degradation & fragmentation

### 3.4 CURRENT BASELINE & CUMULATIVE IMPACT

There are a number of proposed and approved solar energy developments in the Aggeneys area, concentrated mainly along the N14 road (Figure 8). The potential for cumulative impact of grid connection infrastructure in the area is therefore a potential concern given the large number of different proposed renewable energy developments in the area and the status of the area as a REDZ and EGI Transmission Corridor. Although there are currently few preferred bidders that are certain to be built, the projects are concentrated around the Aggeneys area and in the longer-term a node of development is likely to occur in this area (Figure 8). The total estimated direct footprint of the approved renewable energy projects is estimated at as much as 9000ha, should all proposed renewable energy projects in the area be established. This is largely concentrated within the plains habitat of the Bushmanland Arid Grassland vegetation type, which is a widespread habitat with relatively low avifaunal diversity. As Bushmanland Arid Grassland is one of the most extensive vegetation types in South Africa, the loss of 9000ha of this vegetation type is not significant regionally and the major concern would be with respect to the impacts on landscape connectivity more locally. The location of the current grid connection corridor adjacent to an existing power line is certainly a mitigating circumstance which would serve to reduce the cumulative impact associated with the development. This will also reduce the potential for collisions with large raptors and terrestrial birds (e.g. bustards) since the grid connection infrastructure will mostly run parallel to the existing power line. The footprint within the Bushmanland Sandy Grassland habitat (High sensitivity) is low, and should therefore have minimal negative impact on the Red Lark or its distribution within the area. The major ecological corridors of the area, such as the Koa River valley directly south of proposed grid connection corridor and the mountain chain north of the study area, would not be impacted by the grid connection infrastructure and are also still largely free from development impacts. As the broader area is still largely free from solar energy developments, the capacity of the area to support development is still considered generally quite high. Given the broad-scale over which most ecological processes in this area operate, the current levels of habitat fragmentation are still considered low and not a threat to ecological processes and avifauna in the area. The contribution of the proposed grid connection at approximately 17 km in length is considered relatively low and would result in a low additional contribution to cumulative impact in the area and as such is considered acceptable.



**Figure 8**. Map of renewable energy development facilities as well as current applications for the wider area. It is important to note that the map indicates the affected properties and not the extent of the facilities themselves.

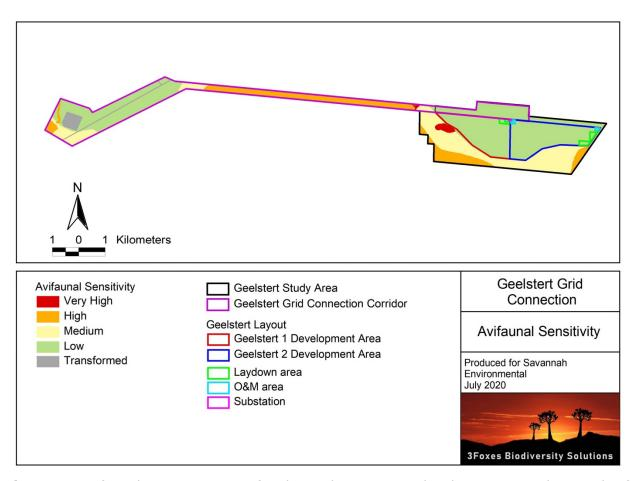
### 3.5 AVIAN SENSITIVITY ASSESSMENT

Important avian microhabitats in the study area play an integral role within the landscape, providing nesting, foraging and reproductive benefits to the local avifauna. In order to ensure that the grid connection does not have a long term negative impact on the local avifauna, it is important to delineate these avian microhabitats and features within the grid corridors. To this end an avian sensitivity map (Figure 9) was generated by integrating avian microhabitats present in the affected area and avifaunal information collected during the site visits.

The dune habitat restricted to the central section of proposed grid connection corridor is considered to be of High sensitivity, as this supports a healthy resident population of the Vulnerable Red Lark. The species is mainly susceptible to impacts associated with habitat transformation and degradation (Taylor *et al.*, 2015). The plains habitat along the remainder of the grid connection corridor and at the collector substation site does not currently appear to support any Red Larks based on the field surveys, and since it is a

widely distributed habitat, it is considered to have a Low sensitivity. There are parts of the plains habitat along the grid connection corridor as well as around the Aggeneis MTS that are considered to be of Medium sensitivity due to the presence of greater structural diversity (presence of *Boscia* trees), presence of previously used raptor nests in *Boscia* trees, and traversing minor drainage lines.

The only highly sensitive habitat within the study area that are considered a no-go from an avifaunal perspective is the minor wooded drainage line west of the Geelstert project area. As this is narrow, it will be acceptable for the line span this feature and an impact on the low trees within the drainage line which represent potential nesting sites for several bird species would not be impacted. The proposed grid connection corridor is the shortest route to the Aggeneis MTS, and as it only traverses the northern margin of the dune habitat along an existing power line corridor, it is expected to generate a low impact on avifauna, provided suitable mitigation measures are employed during construction and operation of the grid connection infrastructure.



**Figure 9.** Avifaunal sensitivity map for the grid connection development corridor. Much of the corridor is considered Low or Medium Sensitivity, and although it passes through the northern portion of the dune habitat considered to be High Sensitivity, the potential impact

on avifauna is considered to be low.

### 4 IDENTIFICATION & NATURE OF IMPACTS

In this section, the potential impacts and associated risk factors that may be generated by the proposed grid connection infrastructure are identified. In order to ensure that the impacts identified are broadly applicable and inclusive, all the likely or potential impacts that may be associated with the development are listed. The relevance and applicability of each potential impact to the current situation are then examined in more detail in the next section.

According to a position statement by Birdlife South Africa, the main concerns with grid connections related to PV facilities are the following:

- Collision and electrocution caused when perching on or flying into power line infrastructure.
- Habitat destruction and disturbance/exclusion of avifauna through construction (short-term) and maintenance (long-term) of new power line infrastructure.
- Habitat destruction and disturbance of birds caused by the construction and maintenance of new roads and other infrastructure.

### 4.1 IDENTIFICATION OF POTENTIAL IMPACTS AND DAMAGING ACTIVITIES

In this section each of the potential impacts on avifauna associated with the development of the Geelstert Grid Connection infrastructure is explored in more detail with reference to the features and characteristics of the area and the likelihood that each impact would occur given the characteristics of the site and the extent and nature of the development. The major risk factors and contributing activities associated with the development are identified and briefly outlined and summarised below before the impacts are assessed.

Potential avifaunal impacts resulting from the development of the Geelstert Grid Connection infrastructure would stem from a variety of different activities and risk factors associated with the pre-construction, construction and operational phases of the project including the following:

#### Pre-construction Phase

 Human presence and uncontrolled access to the final grid connection servitude may result in negative impacts on the avifauna through disturbance and specimen abstraction due to poaching and uncontrolled collection of all fauna and flora for traditional medicine or other purpose. • Site clearing and exploration activities for grid connection establishment may have a negative impact on avifauna if this is not conducted in a sensitive manner.

### Construction Phase

- Vegetation clearing for the pylons and access roads will impact the local avifauna directly through habitat loss. Vegetation clearing will therefore lead potentially to the loss of avifaunal species, habitats and ecosystems as birds are displaced from their habitat.
- Presence and operation of construction machinery in the vicinity of the grid connection servitude. This will create a physical impact as well as generate noise, pollution and other forms of disturbance in the vicinity of the grid connection servitude.
- Increased human presence can lead to poaching, illegal fauna collecting (especially larger avifaunal species) and other forms of disturbance such as fire.

### Operational Phase

- The operation of the grid connection infrastructure will generate minor disturbances which may deter some avifauna from the grid connection infrastructure, especially red-listed avifaunal species which are less tolerant of disturbances.
- Mortality among the local avifauna may result due to direct collisions and electrocutions with power line infrastructure (Lehman et al., 2007, Jenkins et al., 2010).

### **Cumulative Impacts**

- The development of the grid connection infrastructure will contribute to cumulative impacts in the area and may potentially affect the Haramoep and Black Mountain IBA as well as the more general ability to meet future conservation targets. However, the total footprint of the grid connection infrastructure would be less than 10ha (Assuming total vegetation loss along the 4m wide jeep track beneath the line), which is not considered to be a highly significant impact on the IBA and affected habitat types. It is however assessed as there are numerous other renewable energy facilities and associated grid connections proposed in the area and the cumulative impact of numerous power lines may generate a significant impact overall.
- Transformation of intact habitat would contribute to the fragmentation of the landscape and would potentially disrupt the connectivity of the landscape for avifauna and impair their ability to respond to environmental fluctuations. This is particularly a concern with regards to species and ecosystems with limited geographical distributions (Rudman *et al.*, 2017).

• The erection of new power lines can also have a cumulative impact, which may only become discernible over many years. However, where new power lines follow the same route as existing lines, the potential impacts can be reduced.

Project specific impacts on particular groups of avifauna are as follows:

### Habitat loss and disturbance of small passerines

For the smaller passerine species the most important impacts will involve temporary displacement from the area encompassed by the grid connection footprint as a result of habitat destruction and disturbance. While numerous species will be impacted, all of these species have large distribution ranges and due to the temporary nature of the impact, will therefore experience insignificant population declines in the area, and not regionally or nationally. Some of the most abundant species that will be impacted, and which are also common in neighbouring habitats, include Red Lark, Spike-heeled Lark, Rufous-eared Warbler, Chat Flycatcher, Tractrac Chat, and Karoo Chat. The loss of habitat and disturbance will be largely restricted to the construction phase and long-term impacts during the operation phase of the grid connection would be restricted largely to a small amount of habitat loss. The impacts in general can be expected to be minimal as these smaller species are far less susceptible to the associated impacts of power lines than larger-bodied species.

### Habitat loss and disturbance of medium terrestrial birds and raptors

Small to medium sized non-passerines that may be impacted to some extent due to habitat loss and displacement include resident raptors such as Greater Kestrel *Falco rupicoloides*, and the ground-dwelling Namaqua Sandgrouse, and Double-banded Courser *Rhinoptilus africanus*. While these species may be susceptible to collisions with power lines and substations, this is not expected to have a major impact on most of these species.

### Habitat loss, disturbance and collision risk of large terrestrial birds and raptors

The group of primary concern is the medium to large non-passerines, which include the large terrestrial birds and diurnal raptors. Many of these are also red-listed, such Martial Eagle, Ludwig's Bustard, Verreaux's Eagle, Secretarybird and Karoo Korhaan. Besides the minor loss of foraging habitat that these species will experience, disturbances during construction of the grid connection is also expected to have a negative impact. Most of these species are also highly susceptible to collisions with power lines owing to reduced ability to see the power lines and reduced manoeuvrability in flight to avoid collisions (Martin & Shaw, 2010; Jenkins *et al.*, 2010). All large terrestrial birds, including the red-listed species, are killed in substantial numbers by existing and newly erected power lines in the country (Jenkins *et al.*, 2010; Jenkin *et al.*, 2011; Shaw, 2013). An additional threat

faced by the large raptors is electrocution when perched or attempting to perch on power line structures (Lehman *et al.*, 2007).

### **5 ASSESSMENT OF IMPACTS**

The various identified avifaunal impacts are assessed below for the different phases of the proposed grid connection infrastructure. It is important to note that this is contingent on the grid connection corridor as provided and any changes to the grid connection corridor or project description would potentially invalidate the assessment.

### 5.1 GEELSTERT GRID CONNECTION

The following is an assessment of the Geelstert Grid Connection, for the planning and construction, operation and decommissioning phases of the grid connection infrastructure. The construction phase will result in limited direct loss of habitat due to clearing of vegetation and avifaunal microhabitats along the grid connection corridor. Disturbances will be caused by increased traffic of vehicles along the grid connection corridor during construction. Potential collisions and electrocutions along the grid connection corridor will be potential impacts during the operational phase, but may also contribute to the cumulative impacts of the grid connection infrastructure. The decommissioning phase of the grid connection infrastructure will also result in limited loss of habitat due to disturbance of vegetation and avifaunal microhabitats along the grid connection corridor. Disturbances will also be caused by increased traffic of vehicles along the grid connection corridor during the decommissioning phase.

### **5.1.1 Planning & Construction Phase Impacts**

Impact Nature: Direct avifaunal impacts during construction – habitat loss and disturbance						
	Without Mitigation	With Mitigation				
Extent	Local (1)	Local (1)				
Duration	Short-term (2)	Short-term (2)				
Magnitude	Moderate (5)	Moderate (5)				
Probability	High Likely (4)	Probable (3)				
Significance	Medium (32)	Low (24)				
Status	Negative	Negative				
Reversibility	High	High				
Irreplaceable loss of resources	Low	Low				

Can impacts be mitigated?	Although there will be some habitat loss that cannot be well mitigated, impacts on avifauna will be transient and of low magnitude during construction.
	Pre-construction walk-through of the power line route to identify areas of avifaunal sensitivity such as raptor nests in the proximity of the line route.
	<ul> <li>Prior to construction, the design and layout of any proposed power line and substation infrastructure must be endorsed by members of the Eskom-EWT Strategic Partnership, taking into account the mitigation guidelines recommended by Birdlife South Africa (Jenkins et al., 2017; Jenkins et al., 2016).</li> </ul>
	<ul> <li>Only power lines structures that are considered safe for birds should be erected to avoid the electrocutions of birds (particularly large raptors) perching or attempting to perch. Where necessary, deterrent devices such as bird guards should be mounted on relevant parts of the pylons to further reduce the possibility of electrocutions.</li> </ul>
	• The route that the power line will follow should be the shortest distance possible across an area where collisions are expected to be minimal, or follow existing power lines (as with this project), and be marked with bird diverters to make the lines as visible as possible to collision-susceptible species. Recommended bird diverters such as brightly coloured 'aviation' balls, thickened wire spirals, or flapping devices that increase the visibility of the lines should be fitted where considered necessary (collision hot-spots).
Mitigation	• The potential to 'stagger' the position of the power line pylons in relation to existing telephone or power line poles/pylons should be investigated, as this may assist in increasing the visibility of power lines to large flying birds such as bustards, which may regularly fly through the area.
	<ul> <li>All personnel should undergo environmental induction with regard to avifauna and in particular awareness about not harming, collecting or hunting ground-dwelling species (e.g. bustards, korhaans, thick-knees and coursers), and owls, which are often persecuted out of superstition.</li> </ul>
	<ul> <li>This induction should also include awareness as to no littering, appropriate handling of pollution and chemical spills, avoiding fire hazards, minimising wildlife interactions, remaining within demarcated construction areas etc.</li> </ul>
	All construction vehicles should adhere to clearly defined and demarcated roads. No off-road driving to be allowed outside of the construction area.
	The use of laydown areas within the footprint of the grid connection corridor should be used where feasible, to avoid habitat loss and disturbance to adjoining areas.
	<ul> <li>All building waste produced during the construction phase should be removed from the grid connection corridor and be disposed of at a designated waste management facility. Similarly, all liquid wastes should be contained in appropriately sealed vessels/ponds within the footprint of the development, and be disposed of at a designated waste management facility after use. Any liquid and chemical spills should be dealt with accordingly to avoid contamination of the environment.</li> </ul>
	<ul> <li>Any avifauna threatened by the construction activities should be removed to safety by the Environmental Officer (EO) or appropriately qualified person.</li> </ul>
	• If lights are to be used at night for ensuring that infrastructure on site is lit, this should

	be done with downward-directed low-UV type lights (such as most LEDs), which do not		
	attract insects. The use of lighting at night should be kept to a minimum, so as not to		
	unnecessarily attract invertebrates to the substation and possibly their avian		
	predators, and to minimise disturbance to birds flying over the facility at night.		
	• All vehicles (construction or other) accessing the site should adhere to a low speed		
	limit (40km/h max) to avoid collisions with susceptible avifauna, such as nocturnal and		
	crepuscular species (e.g. nightjars, thick-knees and owls) which sometimes forage o		
	rest on roads, especially at night.		
	• No construction activity should occur near active raptor nests should these be		
	discovered prior to or during the construction phase. If active nests are discovered		
	near construction areas, these should be reported to the EO and should be monitored		
	until the birds have finished nesting and the fledglings have left the nest.		
	• If holes or trenches need to be dug for cables or pylons, these should not be left open		
	for extended periods of time as ground-dwelling avifauna or their flightless young may		
	become entrapped therein. Holes should only be dug when they are required and		
	should be used and filled shortly thereafter.		
Cumulative Impacts	The development will contribute to cumulative impacts on avifaunal habitat loss, as well		
Camalative impacts	as collision risk with power line and substation infrastructure in the area.		
	The loss of habitat associated with the grid connection corridor is an unavoidable		
	consequence of the power line construction, and remains a residual impact even after		
	mitigation and avoidance of more sensitive areas. Although the sensitivity of the affected		
	habitat is High for the dune habitat, the overall residual impact on avifaunal habitat loss		
Residual Risks	remains low due to the small footprint of pylons and collector substation, while the power		
Nesidual Nisks	line will not pose a threat to the Red Lark. Although the use of power line structures that		
	are considered safe for large birds will contribute to reducing the potential impacts of the		
	power line, future collisions with power line will remain a risk. This can be reduced further		
	by 'staggering' the pylons in relation to existing pylons during construction, so that the		
	profile of the power line will be more visible to flying birds.		

# 5.1.2 Operational Phase Impacts

Impact Nature: Direct avifaunal impacts during operation – collisions, electrocution and disturbance			
	Without Mitigation With Mitigation		
Extent	Local (1)	Local (1)	
Duration	Long-term (4)	Long-term (4)	
Magnitude	Moderate (5)	Low (4)	
Probability	High Likely (4)	Probable (3)	
Significance	Medium (40)	Low (27)	
Status	Negative	Negative	

Reversibility	High/Medium	High
Irreplaceable loss of resources	Low	Low
Can impacts be mitigated?	To a large extent although bird flappers and other bird diverters are not 100% effective and so there would still be some residual impact.	
Mitigation	<ul> <li>Regular monitoring of power lines should be undertaken to detect bird carcasses, to enable the identification of any areas of high impact to be marked with bird diverters.</li> <li>Any movements by vehicle and personnel should be limited to within the footprint of the power line servitude and other associated infrastructure, especially during routine maintenance procedures.</li> <li>Any raptor nests that are discovered on the power line structures should be reported to the ECO, while utmost care should be taken to not disturb these nests during routine maintenance procedures.</li> </ul>	
Cumulative Impacts	The development will contribute to cumulative impacts on avifaunal habitat loss as well as collision and electrocution risk with power line infrastructure in the area.	
Residual Risks	Deterrent devices such as bird guards to reduce electrocutions, and flight diverters reduce the risk of collisions with power lines and substations are not 100% effective at some residual impact is likely to occur.	

### **5.1.3** Decommissioning Phase Impacts

The decommissioning phase will result in some disturbance and loss of avifaunal microhabitats due to removal and clearing of pylons, substation areas and associated infrastructure. Disturbances will be caused by increased traffic of vehicles, and particularly heavy machinery used for clearing the infrastructure.

Impact Nature: Avifaunal impacts due to decommissioning activities – some habitat disturbance/loss and disturbance due to			
traffic and presence of personnel.			
	Without Mitigation	With Mitigation	
Extent	Local (1)	Local (1)	
Duration	Short-term (2)	Short-term (2)	
Magnitude	Moderate (4)	Low to Moderate (3)	
Probability	Definite (5)	Definite (5)	
Significance	Medium (35)	Medium (30)	
Status	Negative Negative		
Reversibility	Moderate	Moderate	
Irreplaceable loss of resources	Low	Low	
Can impacts be mitigated?	Disturbance impact can be mitigated to an extent as it will be transient and have no long term impact.		

	All information about the cold because of from the cold constant of the cold cold in the cold cold cold in the cold cold in the cold cold in the cold cold cold cold cold in the cold cold cold cold cold cold cold cold		
	All infrastructure should be removed from the grid connection corridor and disposed of		
	in the appropriate manner.		
	All waste produced during decommissioning must be disposed of at a designated		
	waste management facility.		
	• Environmental induction for all personnel on site to ensure that basic environmental		
	principles are adhered to, and awareness about not harming or hunting ground-		
	dwelling species (e.g. bustards, korhaans, thick-knees and coursers), and owls, which		
	are often persecuted out of superstition.		
	All construction vehicles should adhere to clearly defined and demarcated roads. No		
	off-road driving to be allowed in undisturbed natural areas outside of the		
	decommissioning area.		
	• All construction vehicles should adhere to a low speed limit (40km/h on site) to avoid		
	collisions with susceptible species such nocturnal and crepuscular species (e.g.		
Mitigation	nightjars, thick-knees and owls) which sometimes forage or rest along roads.		
	Any avifauna threatened by the activities should be removed to safety by the ECO or		
	appropriately qualified environmental officer.		
	If holes or trenches need to be dug, these should not be left open for extended periods		
	of time as ground-dwelling avifauna or their flightless young may become entrapped in		
	them. Holes should only be dug when they are required and should be used and filled		
	shortly thereafter.		
	No activity should occur near to active raptor nests should these be discovered prior to		
	or during the decommissioning phase. If active nests are discovered near the		
	decommissioning areas, these should be reported to the ECO and should be monitored		
	until the birds have finished nesting and the fledglings left the nest.		
	All disturbed and cleared areas should be revegetated with indigenous perennial		
	shrubs and grasses from the local area.		
	There are no cumulative impacts associated with the decommissioning of the grid		
Cumulative Impacts	connection.		
	Disturbance during the decommissioning phase is an unavoidable consequence, but will		
	have low residual impact with implementation of the mitigations. Although the sensitivity		
Residual Risks	of the affected habitat ranges from Low to High, the overall residual impact on avifaunal		
	habitat loss remains low as the habitat can be readily rehabilitated due to small footprint		
	of the pylon infrastructure.		
	L		

#### 5.1.4 Cumulative Impacts

The following are the cumulative impacts that are assessed as being a likely consequence of the development of the Geelstert Grid Connection infrastructure. These are assessed in context of the extent of the current area, other developments in the area as well as general habitat loss and transformation resulting from other activities in the area. The potential long-term impact of the grid connection infrastructure during the operational phase of the project is also considered a cumulative impact.

**Impact Nature:** Impact on the Haramoep and Black Mountain IBA as well as avifaunal habitats, migration routes and nesting areas due to cumulative loss and fragmentation of habitat, as well collisions and electrocutions along the grid connection corridor.

	Overall impact of the proposed project   Cumulative impact of the project and oth		
	considered in isolation	projects in the area	
Extent	Local (1)	Local (2)	
Duration	Long-term (4)	Long-term (4)	
Magnitude	Low (4)	Moderate (5)	
Probability	Improbable (2)	Probable (3)	
Significance	Low (18)	Medium (33)	
Status	Negative	Negative	
Reversibility	Moderate	Moderate	
Irreplaceable loss of resources	Low	Low	
Can impacts be mitigated	To some degree, but the majority of the long-term impact results from the presence of the power line and other developments in the area which cannot be well-mitigated.		

#### Mitigation:

- Increased probability of bird collisions and electrocutions with new power lines may contribute to the cumulative impacts of the proposed development. However, considering that the proposed power line corridor follows the existing Aggeneis/Aries 400kV power line to the Aggeneis MTS, the potential impacts are not considered significantly accumulative.
- Initiate increased monitoring along power line corridors in the area during periods when numbers of large nomadic species (e.g. Ludwig's Bustard) are highest, to determine any areas along the power lines where there are potentially high collision rates. Such areas should be fitted with bird diverters to reduce collisions rates.

### 6 CONCLUSION & RECOMMENDATIONS

The proposed Geelstert Grid Connection traverses two vegetation types characterised by open plains and undulating dunes, which are considered to be of Low to Medium and High avifaunal sensitivity respectively. The substation is to be located within the low sensitivity plains habitat. The study area lies within the Nama-Karoo bioregion and supports the typical avifaunal assemblage expected for the area. The diversity and density of birds is generally low, but may increase dramatically during favourable years when significant numbers of nomadic species occupy the area.

The expected impacts of the proposed grid connection infrastructure will include the following, 1) some habitat loss and fragmentation associated with the Bushmanland Arid Grassland and Bushmanland Sandy Grassland, 2) limited disturbance and displacement caused during the construction and maintenance phases, 3) direct mortality of avifauna colliding with the power line and collector substation, as well as electrocutions with power line infrastructure, and 4) cumulative habitat loss at a broader scale from renewable energy developments and mining in the area. Mostly large non-passerine species, many of which are red-listed, may be impacted by the minor loss of foraging habitat and disturbances, and potential collisions with the power line structures and electrocutions. However, given the extensive national ranges of these species, the impact of the development is considered minimal and a long-term impact unlikely provided mitigation measures are taken.

The dune habitat is the primary habitat for the Vulnerable Red Lark in the area and is therefore considered to be of High sensitivity. Although the proposed corridor of the grid connection infrastructure skirts the northern margin of the dune habitat, the potential impact of the development is expected to be low for this species, which is not susceptible to collisions with power lines. However, species such as the collision-prone Ludwig's Bustard may be more common in the plains habitat of the Bushmanland Arid Grassland, and may therefore be more susceptible to collisions with the proposed power line where it traverses this habitat. However, the presence of existing power lines within the grid connection corridor should reduce the potential impact of collisions with the proposed power line.

Although eight Threatened and four Near-threatened species have been reported for the area, most of these are not common in the area and probably occur in low numbers. However, species such as Martial Eagle, Verreaux's Eagle and Ludwig's Bustard appear to frequent the study area fairly regularly as suitable habitat exists throughout the area. The site supports few species or features of concern, such as communal nesting or roosting sites of red-listed species. Impacts on avifauna with the development in this area are likely to be medium and no high post-mitigation impacts are likely.

Cumulative impacts in the area are a concern due to the proliferation of solar energy development in the Aggeneys area. In terms of habitat loss, both of the affected vegetation types are mostly intact. In terms of potential losses to landscape connectivity, the site is not considered to lie within an area that is considered a likely avifaunal movement corridor or along an important avifaunal habitat gradient. However, the presence of an IBA within the western half of the power line corridor, namely the Haramoep and Black Mountain Mine, is a potential concern. The grid connection considered in this study is adjacent to existing power lines where they traverse the IBA and as such the additional extent of habitat loss and likely long-term impact of the power line on avifauna within the IBA is considered to be low, especially for the target species of the IBA. As such, the impact of the development on the IBA is considered acceptable.

Several mitigation measures can be implemented during the construction and operational phase of the proposed grid connection to reduce the impacts on the avifauna. During the construction phase, displacement and disturbance of avifauna can be reduced by restricting habitat loss and disturbance strictly to within the footprint of the development corridor. During the operational phase, regular monitoring along the power line must be undertaken to identify areas of potential high collision risks. Monitoring intensity should be increased during periods when large nomadic species (e.g. Ludwig's Bustards) are more common in the area, to establish any potential areas with high collision risk. With the implementation of the mitigation measures, the impact of the development can be reduced to an acceptable level and as such there are no fatal flaws associated with the development that should prevent it from proceeding.

The proposed route of the grid corridor is therefore considered favourable, and there are no known impacts associated with the development that are considered to be of high significance and which cannot be mitigated to a low level.

#### **Avifaunal Impact Statement:**

The proposed Geelstert Grid Connection infrastructure mostly traverses widespread habitat which supports a typical bioregional avifaunal assemblage with a relatively low species diversity and abundance in most years. Considering that there are no known breeding or roosting sites of red-listed priority species within the immediate vicinity, there are no impacts associated with the development of the grid connection infrastructure that are considered to be of high residual significance and which cannot be mitigated to a low level. Consequently, it is the reasoned opinion of the specialist that grid connection corridor can be authorised, subject to the implementation of the recommended mitigation measures.

### 7 ACTIVITIES FOR INCLUSION IN DRAFT EMPR

An Environmental Management Programme (EMPr) provides a link between the predicted impacts and mitigation measures recommended within the BA and the implementation and operational activities of a project. As the construction and operation of the Geelstert Grid Connection infrastructure may impact the environment, activities that pose a threat should be managed and mitigated so that unnecessary or preventable environmental impacts do not result. The primary objective of the EMPr is to detail actions required to address the impacts identified in the BA during the establishment, operation and rehabilitation of the proposed infrastructure. The EMPr provides an elaboration of how to implement the mitigation measures documented in the BA. As such the purpose of the EMPr can be outlined as follows:

- To outline mitigation measures and environmental specifications which are required to be implemented for the planning, establishment, rehabilitation and operation/maintenance phases of the project in order to minimise and manage the extent of environmental impacts.
- To ensure that the establishment and operation phases of the grid connection do not result in undue or reasonably avoidable adverse environmental impacts, and ensure that any potential environmental benefits are enhanced.
- To identify entities who will be responsible for the implementation of the measures and outline functions and responsibilities.
- To propose mechanisms for monitoring compliance, and preventing long-term or permanent environmental degradation.
- To facilitate appropriate and proactive response to unforeseen events or changes in project implementation that were not considered in the BA process

Below are the avifaunally-orientated measures that should be implemented as part of the EMPr for the development to reduce the significance or extent of the above impacts. The measures below do not exactly match with the impacts that have been identified, as certain mitigation measures, such as limiting the loss of vegetation may be effective at combating several other impacts.

# **CONSTRUCTION PHASE ACTIVITIES**

<b>Objective: Limit</b>	disturbance and loss of avid	faunal microhab	itats during
construction			
Project component/s	All infrastructure and activities that intact vegetation:  » Vegetation clearing.  » Human presence.  » Operation of heavy machinery.		ce and loss of
Potential Impact	Disturbance and loss of avifaudisplacement and loss of resident avifa		, leading to
Activity/risk source	<ul><li>Habitat transformation during of the second process.</li><li>Presence of construction crews</li><li>Operation of heavy vehicles.</li></ul>		
Mitigation: Target/Objective	<ul><li>» Low footprint and low impact o</li><li>» Low disturbance of avifauna du</li><li>» Low disturbance and impact on</li></ul>	iring construction.	
Mitigation: Action/o	control	Responsibility	Timeframe
	n environmental induction for all rsonnel regarding basic environmental	ECO	Pre- construction
grid connection feasible, to avoid adjoining areas  All construction defined and der  All construction limit (40km/h susceptible sor crepuscular speed)  If holes or trended be left open for dwelling avifaur  No construction raptor nests shouring the construction	n vehicles should adhere to clearly marcated roads.  vehicles should adhere to a low speed on site) to avoid collisions with pecies especially nocturnal and cies, as well as reduce dust. ches are to be dug, these should not extended periods of time as grounding may become entrapped therein.  In activity should occur near active hould these be discovered prior to or truction phase.	Contractor	Construction
	and enforce ban on hunting and fauna or their products (e.g. eggs and threatened or injured by the	EO	Construction

- construction activities should be removed to safety by the EO or appropriately qualified person.
- » If active nests are discovered near construction areas, these should be reported to the ECO and should be monitored until the birds have finished nesting and the fledglings have left the nest.
- » All sources of night-lighting should use low-UV type lights (such as most LEDs), which do not attract insects. The lights should also be directed downwards and not result in large amounts of light pollution.

	_	•			
	» » »	<ul> <li>Low disturbance and impact on red-listed avifaunal species.</li> </ul>			
Performance Indicator	*	» No disturbance of breeding raptors (i.e. no nest abandonment due to disturbance).			
	» »	No poaching or collecting of avifauna or their products (e.g. eggs and nestlings) by construction personnel.  Removal to safety of entrapped/injured avifauna encountered during construction.			
Monitoring		to monitor for compliance during the construction phase. All			

### **OPERATION PHASE ACTIVITIES**

OBJECTIVE: Limit direct and indirect impacts and disturbances of avirauna during			
operation			
	All activities that result in disturbance	of avifauna, including	ng:
Project	» Avifaunal collisions and electro	cutions involving po	wer lines.
component/s	» Human presence.		
	» Vehicle traffic.		
Potential Impact	» Mortality of avifauna within the grid connection corridor due to collisions with power lines and electrocutions, and disturbance due to presence of personnel and vehicle traffic.		
Activity/risk	» Avifaunal collisions with power	lines and electrocut	ions.
source	» Presence of operational phase	personnel.	
Source	» Presence of personnel during p	ower line maintenar	nce activities.
Mitigation	Low disturbance and impact of a	vifauna and low	collision and
Mitigation:	electrocution rates of avifauna with	power line infrastr	ructure during
Target/Objective	operational phase.		
Mitigation: Action/o	control	Responsibility	Timeframe

OBJECTIVE. Limit divest and indivest impacts and disturbances of suifaces devices

power lines sh possible, inclu involved, the	collisions with and electrocution due to ould be recorded as meticulously as ding data related to the species exact date and location of collisions ridor, and suspected cause of death ctrocution).	ECO	Operation
limited to withing and other association mainter.  All vehicles accomped limit (4) susceptible species.  If birds nesting due to operation from accessing An avifaunal species.	s by vehicle and personnel should be in the corridor of the grid connection ciated infrastructure, especially during nance procedures.  essing the site should adhere to a low 0km/h max) to avoid collisions with cies such as nocturnal and crepuscular on infrastructure cannot be tolerated onal risks, birds should be prevented nesting sites using exclusion methods. ecialist should be consulted for advice ation if problems persist.	Contractors	Operation
Performance Indicator	<ul> <li>Low mortalities of avifauna due to collisions with power lines and electrocutions.</li> <li>No disturbance of breeding raptors, if present (i.e. no nest abandonment due to disturbance).</li> <li>No disturbance of red-listed avifaunal species perched or foraging in the vicinity of the grid corridor.</li> <li>No poaching or collecting of avifauna or their products (e.g. eggs and nestlings) by maintenance personnel.</li> <li>Removal to safety of entrapped/injured avifauna encountered during routine maintenance.</li> <li>Low impact on nocturnal and crepuscular species along roads.</li> </ul>		
Monitoring	Annual monitoring for compliance during the operational phase. All incidents to be noted.		

# **DECOMMISSIONING PHASE ACTIVITIES**

-	disturbance and loss of avifaunal microhabi	tats during
decommissioning	•	
Project	All infrastructure and activities that result in transformation	on and loss of
component/s	intact or rehabilitated avifauna microhabitats:	
component/s	» Removal and clearing of grid connection and relate	d

	<ul><li>infrastructure.</li><li>» Removal and clearing of camps &amp; other temporary infrastructure.</li><li>» Removal of access roads, where required.</li></ul>
Potential Impact	Disturbance and loss of avifaunal microhabitats, leading to displacement and loss of resident avifaunal species.
Activity/risk source	<ul> <li>Clearing and removal of grid connection and related infrastructure.</li> <li>Clearing and removal of camps and other temporary infrastructure.</li> <li>Removal of access roads.</li> <li>Presence of decommissioning crews.</li> <li>Operation of heavy vehicles.</li> </ul>
Mitigation: Target/Objective	<ul><li>» Low disturbance and impact on avifauna and avifaunal habitats.</li><li>» Low disturbance and impact on red-listed avifaunal species.</li></ul>

Mi	tigation: Action/control	Responsibility	Timeframe
*	The use of laydown areas within the footprint of the grid connection corridor should be used where feasible, to avoid habitat loss and disturbance to adjoining areas.		
*	The removal and clearing of the power line infrastructure should be done in such a manner that does not cause destruction and pollution of rehabilitated habitats on site or adjoining natural areas.		
*	All vehicles should adhere to clearly defined and demarcated roads.		
*	All vehicles on site should adhere to a low speed limit (40km/h) to avoid collisions with susceptible species such as nocturnal and crepuscular species, as well as reduce dust.		
*	If holes or trenches are to be dug, these should not be left open for extended periods of time as ground-dwelling avifauna may become entrapped therein.	Contractor	Decommissioning
*	No decommissioning activity should occur near to active raptor nests, should these be discovered prior to or during the decommissioning phase.		
» »	Environmental induction for all personnel regarding basic environmental principles.  EO to monitor and enforce ban on hunting and	ECO&EO	Decommissioning

collecting of	of avifauna	or the	ir products	(e.g.	eggs
and nestlin	gs).				

Any avifauna threatened or injured by the construction activities should be removed to safety by the EO or appropriately qualified person.

Performance Indicator	<ul> <li>Avifaunal microhabitat loss restricted to minimum in the footprint of the power line corridor.</li> <li>Low disturbance of avifauna within corridor and adjacent areas.</li> </ul>
Monitoring	<ul> <li>ECO to monitor construction to ensure that:         <ul> <li>Vegetation clearing is limited as far as possible within power line corridor and adjoining areas during decommissioning.</li> <li>No birds, eggs or nestlings are disturbed or removed by personnel.</li> <li>Any raptor nests (especially of red-listed species) discovered on site or nearby, are monitored weekly to ensure zero disturbances.</li> </ul> </li> </ul>

# 8 REFERENCES

- BirdLife International. 2018. State of the world's birds: taking the pulse of the planet. BirdLife International, Cambridge.
- Dean, W.R.J. 2000. Factors affecting bird diversity patterns in the Karoo, South Africa. South African Journal of Science 96: 609-616.
- Harrison, J.A., Allan, D.G., Underhill, L.G., Herremans, M., Tree, A.J., Parker, V. & Brown, C.J. (eds). 1997. The atlas of southern African birds. Vol. 1 & 2. BirdLife South Africa, Johannesburg.
- Hockey, P.A.R., Dean, W.R.J. & Ryan, P.G. (eds). 2005. Roberts Birds of Southern Africa, 7th edition. The Trustees of the John Voelcker Bird Book Fund, Cape Town.
- Jenkins, A.R., Ralston-Paton, S. & Smit-Robinson, H.A. 2017. Birds and solar energy. Guidelines for assessing and monitoring the impact of solar power generating facilities on birds in southern Africa. Birdlife South Africa, Johannesburg.
- Jenkins, A.R., Shaw, J.M., Smallie, J.J., Gibbons, B., Visagie, R. & Ryan, P.G. 2011. Estimating the impacts of power line collisions on Ludwig's Bustards Neotis ludwigii. Bird Conservation International 21: 303–310.
- Jenkins, A.R., Smallie, J.J. & Diamond, M. 2010. Avian collisions with power lines: a global review of causes and mitigation with a South African perspective. Bird Conservation International 20: 263-278.
- Lehman, R.N., Kennedy, P.L. & Savidge, J.A. 2007. The state of the art in raptor electrocution research: A global review. Biological Conservation 136: 159-174.
- Marnewick, M.D., Retief, E.F., Theron, N.T., Wright, D.R. & Anderson, T.A. 2015. Important Bird and Biodiversity Areas of South Africa. Birdlife South Africa, Johannesburg.
- Martin, G.R. & Shaw, J.M. 2010. Bird collisions with power lines: Failing to see the way ahead? Biological Conservation 143: 2695-2702.
- Mucina L. & Rutherford M.C. (eds) 2006. *The Vegetation of South Africa, Lesotho and Swaziland*. Strelitzia 19. South African National Biodiversity Institute, Pretoria.
- Rudman, J., Gauché, P., Esler, K.J. 2017. Direct environmental impacts of solar power in two arid biomes: An initial investigation. South African Journal of Science 113(11/12), Art. #2017-0113, 13 pages. <a href="http://dx.doi.org/10.17159/sajs.2017/20170113">http://dx.doi.org/10.17159/sajs.2017/20170113</a>.

- Shaw, J.M. 2013. Power line collisions in the Karoo: conserving Ludwig's Bustard. Unpublished PhD thesis, University of Cape Town, Cape Town.
- Southern African Bird Atlas Project 2 (SABAP2). <a href="http://sabap2.adu.org.za">http://sabap2.adu.org.za</a>. Accessed 17 July 2020.
- Taylor, M.R., Peacock, F. & Wanless, R.W. (eds) 2015. The 2015 Eskom Red Data Book of Birds of South Africa, Lesotho and Swaziland. Birdlife South Africa, Johannesburg.
- Taylor, P.B., Navarro, R.A., Wren-Sargent, M., Harrison, J.A. & Kieswetter, S.L. (eds) 1999. TOTAL CWAC Report: Coordinated Waterbird Counts in South Africa, 1992-1997. Avian Demography Unit, University of Cape Town, Cape Town.
- Visser, E. 2016. The impact of South Africa's largest photovoltaic solar energy facility on birds in the Northern Cape, South Africa. Unpublished MSc thesis, University of Cape Town, Cape Town.
- Visser, E., Perold, V., Ralston-Paton, S., Cardenal, A.C., & Ryan, P.G. 2018. Assessing the impacts of a utility-scale photovoltaic solar energy facility on birds in the Northern Cape, South Africa. Renewable Energy 133: 1285-1294.
- Young, D.J., Harrison, J.A., Navarro, R.A., Anderson, M.A. & Colahan, B.D. 2003. Big birds on farms: Mazda CAR report 1993-2001. Avian Demography Unit, Cape Town.

#### 9 ANNEX 1. LIST OF AVIFAUNA

A consolidated avifaunal list for the Geelstert Grid Connection study area, including records from SABAP 1, SABAP 2 and three site visits (winter and summer), and includes red-list status (Taylor *et al.*, 2015), regional endemism (Taylor *et al.*, 2015), and SABAP2 reporting rates. Species with a zero reporting rate were only recorded during SABAP 1 and not SABAP 2. Species highlighted in bold text were recorded during the site visits.

Common name	Taxonomic name	Red-list status	Regional endemism	Reporting Rate (%)
Barbet, Acacia Pied	Tricholaema leucomelas			11.5
Batis, Pririt	Batis pririt			3.9
Bee-eater, European	Merops apiaster			0
Bokmakierie	Telophorus zeylonus			50.0
Bulbul, African Red-eyed	Pycnonotus nigricans			0
Bunting, Cape	Emberiza capensis			38.5
Bunting, Lark-like	Emberiza impetuani			65.4
Bustard, Kori	Ardeotis kori	Near-Threatened		0
Bustard, Ludwig's	Neotis ludwigii	Endangered		11.5
Buzzard, Jackal	Buteo rufofuscus		Near-endemic	3.9
Buzzard, Common	Buteo vulpinus			0
Canary, Black-headed	Serinus alario		Near-endemic	15.4
Canary, Black-throated	Crithagra atrogularis			0
Canary, White-throated	Crithagra albogularis			69.2
Canary, Yellow	Crithagra flaviventris			19.2
Chat, Anteating	Myrmecocichla formicivora			96.2
Chat, Familiar	Cercomela familiaris			26.9
Chat, Karoo	Cercomela schlegelii			61.5
Chat, Sickle-winged	Cercomela sinuata		Near-endemic	15.4
Chat, Tractrac	Cercomela tractrac			15.4
Cisticola, Desert	Cisticola aridulus			3.9
Cisticola, Grey-backed	Cisticola subruficapilla			34.6
Courser, Burchell's	Cursorius rufus	Vulnerable		3.9
Courser, Double-banded	Rhinoptilus africanus			3.9
Crombec, Long-billed	Sylvietta rufescens			7.7
Crow, Cape	Corvus capensis			11.5
Crow, Pied	Corvus albus			61.5
Dove, Laughing	Streptopelia senegalensis			15.4
Dove, Namaqua	Oena capensis			38.5

Eagle, Booted	Aquila pennatus			7.7
Eagle, Martial	Polemaetus bellicosus	Endangered		3.9
Eagle, Verreaux's	Aquila verreauxii	Vulnerable		3.9
Eremomela, Karoo	Eremomela gregalis		Near-endemic	3.9
Eremomela, Yellow-bellied	Eremomela icteropygialis			23.1
Falcon, Lanner	Falco biarmicus	Vulnerable		3.9
Falcon, Pygmy	Polihierax semitorquatus			19.2
Finch, Red-headed	Amadina erythrocephala			23.1
Finch, Scaly-feathered	Sporopipes squamifrons			76.9
Fiscal, Southern	Lanius collaris			61.5
Flycatcher, Chat	Bradornis infuscatus			76.9
Flycatcher, Fairy	Stenostira scita		Near-endemic	0
Goshawk, Pale Chanting	Melierax canorus			61.5
Harrier, Black	Circus maurus	Endangered	Near-endemic	0
Kestrel, Greater	Falco rupicoloides			19.2
Kestrel, Rock	Falco rupicolus			42.3
Kite, Yellow-billed	Milvus aegyptius			0
Korhaan, Karoo	Eupodotis vigorsii	Near- Threatened		15.4
Korhaan, Northern Black	Afrotis afraoides			46.2
Lapwing, Crowned	Vanellus coronatus			3.9
Lark, Cape Clapper	Mirafra apiata		Near-endemic	15.4
Lark, Fawn-coloured	Calendulauda africanoides			38.5
Lark, Karoo Long-billed	Certhilauda subcoronata			65.4
Lark, Large-billed	Galerida magnirostris		Near-endemic	0
Lark, Pink-billed	Spizocorys conirostris			0
Lark, Red	Calendulauda burra	Vulnerable	Endemic	69.2
Lark, Red-capped	Calandrella cinerea			7.7
Lark, Sabota	Calendulauda sabota			26.9
Lark, Sclater's	Spizocorys sclateri	Near-Threatened	Near-endemic	0
Lark, Spike-heeled	Chersomanes albofasciata			65.4
Lark, Stark's	Spizocorys starki			7.7
Martin, Rock	Hirundo fuligula			80.8
Masked-weaver, Southern	Ploceus velatus			3.9
Mousebird, Red-faced	Urocolius indicus			0
Mousebird, White-backed	Colius colius			0
Owl, Barn	Tyto alba			0
Owl, Cape Eagle-				

Owl, Spotted Eagle-	Bubo africanus			3.9
Penduline-tit, Cape	Anthoscopus minutus			0
Pigeon, Speckled	Columba guinea			50.0
Pipit, African	Anthus cinnamomeus			0
Pipit, African Rock	Anthus crenatus	Near-Threatened		0
Pipit, Long-billed	Anthus similis			0
Plover, Three-banded	Charadrius tricollaris			0
Prinia, Black-chested	Prinia flavicans			19.2
Prinia, Karoo	Prinia maculosa		Near-endemic	0
Quail, Common	Coturnix coturnix			0
Sandgrouse, Namaqua	Pterocles namaqua			88.5
Scrub-robin, Karoo	Cercotrichas coryphoeus			46.2
Secretarybird	Sagittarius serpentarius	Vulnerable		0
Shelduck, South African	Tadorna cana			3.9
Shrike, Lesser Grey	Lanius minor			0
Snake-eagle, Black-chested	Circaetus pectoralis			11.5
Sparrow, Cape	Passer melanurus			76.9
Sparrow, House	Passer domesticus			0
Sparrow-weaver, White-browed	Plocepasser mahali			11.5
Sparrowlark, Black-eared	Eremopterix australis		Near-endemic	19.2
Sparrowlark, Grey-backed	Eremopterix verticalis			76.9
Starling, Pale-winged	Onychognathus nabouroup			80.8
Starling, Wattled	Creatophora cinerea			0
Sunbird, Dusky	Cinnyris fuscus			23.1
Sunbird, Southern Double-collared	Cinnyris chalybeus		Near-endemic	3.9
Swallow, Barn	Hirundo rustica			26.9
Swift, Alpine	Tachymarptis melba			7.7
Swift, Bradfield's	Apus bradfieldi			0
Swift, Common	Apus apus			0
Swift, Little	Apus affinis			3.9
Thick-knee, Spotted	Burhinus capensis			0
Turtle-dove, Cape	Streptopelia capicola			15.4
Wagtail, Cape	Motacilla capensis			0
Warbler, Cinnamon-breasted	Euryptila subcinnamomea		Near-endemic	0
Warbler, Rufous-eared	Malcorus pectoralis			73.1
Warbler, Layard's	Sylvia layardi		Near-endemic	0
Weaver, Sociable	Philetairus socius			80.8

# Avifaunal Specialist Report

Wheatear, Capped	Oenanthe pileata	11.5
Wheatear, Mountain	Myrmecocichla monticola	73.1