

PALAEONTOLOGICAL IMPACT ASSESSMENT FOR THE PROPOSED NBC COLLIERY GLISA AND PAARDEPLAATS MINING PROJECTS NEAR EMAKHAZENI (BELFAST), IN MPUMALANGA

Compiled for:

Commodity Inspections Group (Pty) Ltd PO Box 90482 Bertsham 2013

> Prepared by Banzai Environmental 31 August2021

Declaration of Independence

I, Elize Butler, declare that -

General declaration:

- I act as the independent palaeontological specialist in this application
- I will perform the work relating to the application in an objective manner, even if this results in views and findings that are not favorable to the applicant
- I declare that there are no circumstances that may compromise my objectivity in performing such work;
- I have expertise in conducting palaeontological impact assessments, including knowledge of the Act, Regulations and any guidelines that have relevance to the proposed activity;
- I will comply with the Act, Regulations and all other applicable legislation;
- I will take into account, to the extent possible, the matters listed in section 38 of the NHRA when preparing the application and any report relating to the application;
- I have no, and will not engage in, conflicting interests in the undertaking of the activity;
- I undertake to disclose to the applicant and the competent authority all material information in my possession that reasonably has or may have the potential of influencing - any decision to be taken with respect to the application by the competent authority; and - the objectivity of any report, plan or document to be prepared by myself for submission to the competent authority;
- I will ensure that information containing all relevant facts in respect of the application is distributed or made available to interested and affected parties and the public and that participation by interested and affected parties is facilitated in such a manner that all interested and affected parties will be provided with a reasonable opportunity to participate and to provide comments on documents that are produced to support the application;
- I will provide the competent authority with access to all information at my disposal regarding the application, whether such information is favorable to the applicant or not
- All the particulars furnished by me in this form are true and correct;
- I will perform all other obligations as expected a palaeontological specialist in terms of the Act and the constitutions of my affiliated professional bodies; and
- I realize that a false declaration is an offense in terms of regulation 71 of the Regulations and is punishable in terms of section 24F of the NEMA.

Disclosure of Vested Interest

I do not have and will not have any vested interest (either business, financial, personal or other) in the proposed activity proceeding other than remuneration for work performed in terms of the Regulations.

PALAEONTOLOGICAL CONSULTANT: CONTACT PERSON:

Banzai Environmental (Pty) Ltd Elize Butler Tel: +27 844478759 Email: elizebutler002@gmail.com

SIGNATURE:

The heritage impact assessment report has been compiled considering the National Environmental Management Act 1998 (NEMA) and Environmental Impact Regulations 2014 as amended, requirements for specialist reports, Appendix 6, as indicated in the table below.

	Table	1: NEMA	A Table
--	-------	---------	---------

		Comment
Requirements of Appendix 6 – GN R326 EIA	Relevant section in	where not
Regulations of 7 April 2017	report	applicable.
	Page ii and Section 2	-
	of Report – Contact	
	details and company	
1.(1) (a) (i) Details of the specialist who prepared the report	and Appendix A	
(ii) The expertise of that person to compile a specialist	Section 2 – refer to	-
report including a curriculum vita	Appendix A	
(b) A declaration that the person is independent in a form	Page ii of the report	-
as may be specified by the competent authority	Fage if of the report	
(c) An indication of the scope of, and the purpose for	Section 4 – Objective	-
which, the report was prepared		
	Section 5 –	-
	Geological and	
(cA) An indication of the quality and age of base data	Palaeontological	
used for the specialist report	history	
(cB) a description of existing impacts on the site,		-
cumulative impacts of the proposed development	Section 10	
and levels of acceptable change;		
(d) The duration, date and season of the site		
investigation and the relevance of the season to the	Section 1 and 11	
outcome of the assessment		
(e) a description of the methodology adopted in		-
preparing the report or carrying out the specialised	Section 7 Approach	
process inclusive of equipment and modelling used	and Methodology	
(f) details of an assessment of the specific identified		
sensitivity of the site related to the proposed activity		
or activities and its associated structures and		
infrastructure, inclusive of a site plan identifying site		
alternatives;	Section 1 and 11	
(g) An identification of any areas to be avoided, including	None	
buffers	Section 1 and 11	
(h) A map superimposing the activity including the	Section 5 –	
associated structures and infrastructure on the	Geological and	
environmental sensitivities of the site including areas	Palaeontological	
to be avoided, including buffers;	history	
	Section 7.1 –	-
(i) A description of any assumptions made and any	Assumptions and	
uncertainties or gaps in knowledge;	Limitation	

		Comment
Requirements of Appendix 6 – GN R326 EIA	Relevant section in	where not
Regulations of 7 April 2017	report	applicable.
(j) A description of the findings and potential implications	-	
of such findings on the impact of the proposed		
activity, including identified alternatives, on the	Section 1 and 11	
environment		
(k) Any mitigation measures for inclusion in the EMPr	Section 1 and 11	
(I) Any conditions for inclusion in the environmental		
authorisation	Section 12	
(m) Any monitoring requirements for inclusion in the		
EMPr or environmental authorisation	Section 12	
(n)(i) A reasoned opinion as to whether the proposed		
activity, activities or portions thereof should be		
authorised and	Section 1 and 11	
(n)(iA) A reasoned opinion regarding the acceptability		
of the proposed activity or activities; and		
(n)(ii) If the opinion is that the proposed activity,		-
activities or portions thereof should be		
authorised, any avoidance, management and	Section 1 and 11	
mitigation measures that should be included in		
the EMPr, and where applicable, the closure plan		
		Not
		applicable. A
		public
		consultation
		process will
		be conducted
(o) A description of any consultation process that was		as part of the
undertaken during the course of carrying out the		EIA and EMPr
study	N/A	process.
(p) A summary and copies if any comments that were		
received during any consultation process	N/A	
(q) Any other information requested by the competent		Not
authority.	N/A	applicable.
(2) Where a government notice by the Minister provides for	Section 3 compliance	
any protocol or minimum information requirement to be	with SAHRA	
applied to a specialist report, the requirements as indicated	guidelines	
in such notice will apply.	guidennes	

EXECUTIVE SUMMARY

Banzai Environmental was appointed by Commodity Inspections Group (Pty) Ltd (CIGroup) to conduct the Palaeontological Impact Assessment (PIA) to assess the Proposed Realignment of the D 2809 Provincial Road as well as the Mining Right Application for the Glisa and Paardeplaats Sections of the NBC Colliery (NBC) near Belfast (eMakhazeni), eMakhazeni Local Municipality, Nkangala District Municipality, Mpumalanga Province. To comply with the National Heritage Resources Act (No 25 of 1999, section 38) (NHRA), this PIA is necessary to verify if fossil material could potentially be present in the planned road alignment and Mining right Application and to evaluate the impact of the proposed development on the Palaeontological Heritage.

The proposed development is primarily underlain by the Permian Vryheid Formation of the Ecca Group (Karoo Supergroup) while two isolated patches of Quaternary alluvium is also present. According to the South African Heritage Resources Information System, the Palaeontological Sensitivity of the Vryheid Formation is Very High. This Formation is known for its rich assemblage of Glossopteris flora which is the source vegetation for this formation. Fish scales, non-marine bivalves and trace fossils are found in this formation.

A site-specific field survey of the development footprint was conducted on foot and by motor vehicle on 21 August 2021. No visible evidence of fossiliferous outcrops was identified. For this reason, an overall low palaeontological sensitivity is allocated to the development footprint. The scarcity of fossil heritage at the proposed development footprint indicates that the impact of the proposed development will be of a low significance in palaeontological terms. It is therefore considered that the proposed development is deemed appropriate and will not lead to detrimental impacts on the palaeontological reserves of the area. It is consequently recommended that no further palaeontological heritage studies, ground truthing and/or specialist mitigation are required pending the discovery of newly discovered fossils.

If fossil remains are discovered during any phase of construction, either on the surface or exposed by excavations the **Chance Find Protocol** must be implemented by the Environmental Control Officer (ECO) in charge of these developments. These discoveries ought to be protected (if possible, *in situ*) and the ECO must report to SAHRA (Contact details: SAHRA, 111 Harrington Street, Cape Town. PO Box 4637, Cape Town 8000, South Africa. Tel: 021 462 4502. Fax: +27 (0)21 462 4509. Web: <u>www.sahra.org.za</u>) so that correct mitigation (recording and collection) can be carry out by a paleontologist.

TABLE OF CONTENT

1					
1.1	The Section 102 Consolidation and IEA application focus on the following:				
1.2	Changes to existing infrastructure:				
1.3	Project description				
1.4	Currer	nt Activities	13		
	1.4.1	Glisa Section	13		
	1.4.2	Water Treatment Plant	15		
	1.4.3	Paardeplaats Section	17		
1.5	Mining	Method	18		
1.6	Propo	sed Activities	19		
	1.6.1	Existing Infrastructure Changes	19		
	1.6.2	New Infrastructure Required	19		
2	QUALI	FICATIONS AND EXPERIENCE OF THE AUTHOR	. 25		
3	LEGIS	LATION	. 25		
3.1	Nation	al Heritage Resources Act (25 of 1999)	25		
4	OBJECTIVE				
5	GEOLOGICAL AND PALAEONTOLOGICAL HISTORY				
6	GEOGRAPHICAL LOCATION OF THE SITE				
7	METHODS				
7.1	Assum	nptions and Limitations	39		
8	ADDITIONAL INFORMATION CONSULTED				
9	SITE V	1SIT	. 40		
10	IMPAC	T ASSESSMENT METHODOLOGY	. 43		
10.1	Signifi	cance Assessment	44		
10.2	2 Spatial Scale				
10.3	3 Duration Scale				
10.4	Degree of Probability 4				
10.5	5 Degree of Certainty 4				
10.6	6 Quantitative Description of Impacts				
10.7	SUMM	IARY OF IMPACT TABLES	48		
11	FINDIN	IGS AND RECOMMENDATIONS	. 48		
12	CHAN	CE FINDS PROTOCOL	. 49		

13	REFERENCES	51
12.4	Chance Find Procedure	50
12.3	Introduction	50
12.2	Background	49
12.1	Legislation	49

List of Figures

Figure 1: Municipal Location of the NBC Glisa, Paardeplaats and Eerstelingsfontein Sections.
Figure 2: Location of the NBC Glisa, Paardeplaats and Eerstelingsfontein Sections
Figure 3:Location of the Glisa Section, Paardeplaats Section and Portion 24 12
Figure 4: Location of the Integrated Paardeplaats Section
Figure 5: Existing Infrastructure Layout at the Glisa Section
Figure 6: WTP and Pipeline Location (GCS, 2014) 16
Figure 7: Existing Infrastructure Layout for the WTP (GCS, 2014) 17
Figure 8: 2021 LoM Plan 19
Figure.9: Proposed Site Layout around the Glisa Section CSWP
Figure 10:Proposed Site Layout on Portion 24 22
Figure 11:: Proposed Backfill Areas in the Glisa Section and DMF on Portion 24 22
Figure 12:: Proposed Gravel Roads and Dewatering Pipeline in the Active and Planned Mining
Areas
Figure 13: Location of Listed Activities24
Figure 14:NBC Road re-alignment24
Figure 15: Extract of the 2528 (Pretoria) and 2530 (Baberton) Geological Map (Council or
Geoscience) indicating the surface geology of the proposed development in white and orange.
Figure 16: Coalfields of Southern Africa, taken from Hancox and Götz (2014)
Figure 17: Glossopteris leaf
Figure 18: Mesosaurus sp. (National Museum, Bloemfontein specimen NMQR 3536)
Figure 19: Extract of the 1 in 250 000 SAHRIS PalaeoMap map (Council of Geosciences,
indicating the proposed development in black
Figure 20: Environmental screening tool's depiction of the palaeontological sensitivity of the
study area and surroundings
Figure 21: Starting point of the NBC Road re-alignment (D2809) 40
Figure 22: Middle section of the proposed NBC Road re-alignment (D2809) 41
Figure 23: End section of the proposed NBC Road re-alignment (D2809) 41
Figure 24: Grass covering the proposed mining development in the central portion of the
development
Figure 25: Tall as well as burnt grass in the proposed mining development (central portion) 42
Figure 26: Example of vegetation in the proposed development

List of Tables

Table 1: NEMA Table	iv
Table 2: Legend to Map and short explanation (Modified from the 1:250 000 2528 Preto	oria
(1978) and 2530 Baberton (1986) Geological Map (Council for Geosciences, Pretoria))	. 32
Table 3: Ecca Group and Formations. (Modified from Johnson et al, 2006)	. 35
Table 4:Position of the D 2809 Provincial Road realignment	. 39
Table 5: Quantitative rating and equivalent descriptors for the impact assessment criteria	. 44
Table 6: Description of the significance rating scale	. 44
Table 7: Description of the significance rating scale	. 46
Table 8: Description of the temporal rating scale	. 46
Table 9: Description of the degree of probability of an impact occurring	. 47
Table 10: Description of the degree of certainty rating scale	. 47
Table 11: Rating Ratings of the proposed development	. 48
Table 12: Impact Risk Classes	. 48

Appendix A: CV

1 INTRODUCTION

The following information was provided by CIGroup

1.1 The Section 102 Consolidation and IEA application focus on the following:

- Consolidation of the Glisa Section MR and Environmental Management Plan (EMP) into the Paardeplaats Section (MP 30/5/1/2/2/10090 MR);
- Inclusion of Portion 24 of the farm Paardeplaats 380 JT into the Paardeplaats Section MR; and
- IEA for listed activities triggered in terms of the NEMA and NEMWA within the MR areas and Portion 24 of the farm Paardeplaats 380 JT.

1.2 Changes to existing infrastructure:

- Expansion of the Crushing, Screening and Washing Plant (CSWP) on Portion 3 and 4 of the farm Paardeplaats 380 JT;
- Expansion of the existing Water Treatment Plant (WTP) pipeline network on all farm portions associated with the Integrated Paardeplaats Section; and
- Widening of haul roads between the mining sections and processing plants.

A Palaeontological Desktop assessment was conducted for the project in May 2021 by the author (Butler, 2021). The study found that the proposed development is underlain by the Vryheid Formation of the Ecca Group (Karoo Supergroup) as well as two isolated patches of Quaternary Alluvium. The South African Heritage Resources Information System indicates that the Vryheid Formation if the proposed development is in an area of very high Palaeontological Sensitivity and a full Environmental Impact Assessment (EIA) was recommended. This study is a result of the recommendation.

1.3 Project description

NBC consists of three (3) mining sections namely the Eerstelingsfontein Section, the Glisa Section, and the Paardeplaats Section. The focus of this report will be on the Glisa and Paardeplaats Sections (Error! Reference source not found. - Error! Reference source not found.).

A total of thirteen (13) farm portions relate to the Integrated Paardeplaats Section. Portion 1, 2, 3, 4, and 5 of the farm Paardeplaats 380 JT, apply to the Glisa Section MR, whilst the Remaining Extent of Portion 13, Portion 28, 29, 30 and 40 of the farm Paardeplaats 380 JT, and the Remaining Extent (RE) and Portion 2 of the farm Paardeplaats 425 JS, apply to the Paardeplaats Section.

Portion 24 of the farm Paardeplaats 380 JT is the additional portion being requested through this process.

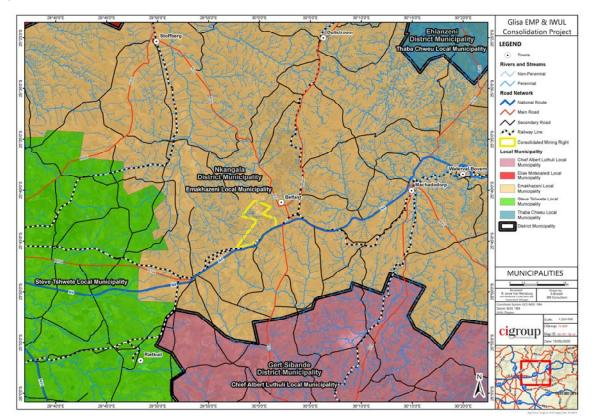


Figure 1: Municipal Location of the NBC Glisa, Paardeplaats and Eerstelingsfontein Sections.

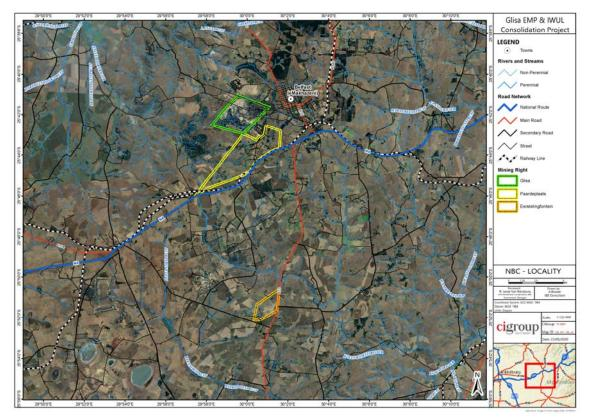


Figure 2: Location of the NBC Glisa, Paardeplaats and Eerstelingsfontein Sections.

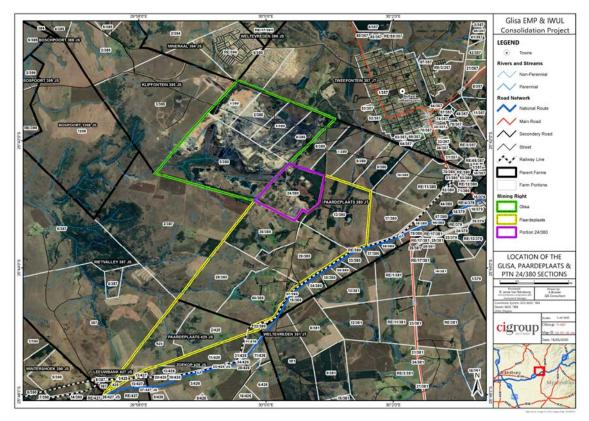


Figure 3:Location of the Glisa Section, Paardeplaats Section and Portion 24.

NBC Colliery Glisa and Paardeplaats Sections - PIA

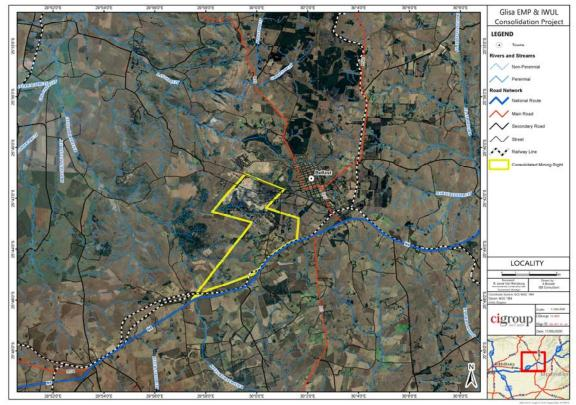


Figure 4: Location of the Integrated Paardeplaats Section.

1.4 Current Activities

1.4.1 Glisa Section

Mining started at the Glisa Section in 1890 using underground mining methods. From 2006 mining was undertaken by opencast mining methods with underground pillars being reclaimed. This opencast mining method is still in force at the Glisa Section. Coal is crushed and screened at stationary plants whilst other coal products are processed at the main Crushing, Screening and Washing Plant (CSWP) located in the Glisa Section. In addition to mining and coal processing, the Glisa Section also consists of infrastructure such as roads, offices, workshops, stockpiles, pipelines, and a Water Treatment Plant (WTP).

NBC has an existing supply agreement with Eskom to supply steady and secure coal for selected Eskom coal fired power stations. The Glisa Section has been the source of this coal for many years; however, the Glisa Section Life of Mine (LoM) is nearing its end and a resultant reduction in Run of Mine (RoM) coal is occurring. In order to meet its contractual obligations to Eskom, NBC intend to supply Eskom with coal from the adjoining Paardeplaats Section.

NBC, through the utilisation of the Glisa Section infrastructure, intends to limit the disturbance of additional natural areas in the Paardeplaats Section. In so doing, the utilisation of the existing

infrastructure at the Glisa Section is paramount. Existing infrastructure at the Glisa Section is licensed in terms of the MPRDA and the NEMA and all of the existing infrastructure at the Section will continue to be used in support of mining activities in the Integrated Paardeplaats Section. The infrastructure that will continued to be used and which <u>does not</u> require licensing in terms of this application includes, the following (Error! Reference source not found.):

- RoM stockpile areas at the crushing and screening plants, e.g. Gijima, and the main CSWP;
- Product stockpiles at the crushing and screening plants and main CSWP;
- Haul roads, including existing river diversions, culverts, and drains;
- Stormwater management infrastructure, including existing dams and channels;
- Magazine and explosives area;
- Workshops, administrative offices, mining contractor offices, and security offices, including ablution facilities, septic tanks, and French drains;
- Fuel bays, above and below ground diesel storage tanks, wash bays, and salvage areas; and
- Waste management areas.



Figure 5: Existing Infrastructure Layout at the Glisa Section.

1.4.2 Water Treatment Plant

The WTP for the Glisa Section spans an area of approximately 0.67 ha on Portion 24 of Paardeplaats 380JT and is fully operational. The design treatment capacity of the WTP is 1.5 megalitres per day (Ml/d) on average over a 30-day cycle, equating to an average of 62.5 cubic metres per hour (m³/h). Proxa designed and constructed the WTP on behalf of the previous mine owner, Exxaro, and have been operating the WTP since 2017. The WTP processes entail chemical precipitation in combination with Ultrafiltration (UF) and Reverse Osmosis (RO) technologies. Additional brine treatment is designed for to ensure a zero-brine discharge.

RO is a water treatment process whereby dissolved salts, such as sodium, chloride, calcium carbonate, and calcium sulphate may be separated from water by forcing the water through a semipermeable membrane under high pressure. The water diffuses through the membrane and the dissolved salts remain behind as the liquid by-product. The liquid by-product generated by the WTP process is routed to a filter press which produces *Gypsum by-product* (25% moisture content) which is stored within a concrete based, bunded storage area on site.

The process water pipelines (dirty water collection and product water pipelines) traverse Portions 2, 3, 4, 5 and 24 of Paardeplaats 380JT. The purpose of the WTP is to treat water within the dams and voids at the Glisa and Paardeplaats Sections which have been impacted on by historical and current mining activities. The WTP is supported by a significant pipeline network to transfer feed water from the collection points to the WTP for treatment, as well as the pipeline routes from the plant to the discharge point and clean water storage locations. The location of the WTP and the layout of the associated pipelines are shown in **Figure 6.** The collection points, represented by the red dots in Error! Reference source not found., are referred to as:

- Blue Gum Evaporation Dam;
- Block B, Void B1;
- Block C, Void C1; and
- Dirty Water Dam.

The collection points are located within un-rehabilitated voids from historical opencast mining by previous owners of the mine. These voids contain poor quality water mainly from runoff. The voids are licensed in terms of the current Glisa IWUL (License No.: 06/B41A/ABCFGIJ/1002; File No.: 27/2/2/B141/3/9). Water is collected from the collection points by means of sumps within which pumps are located.

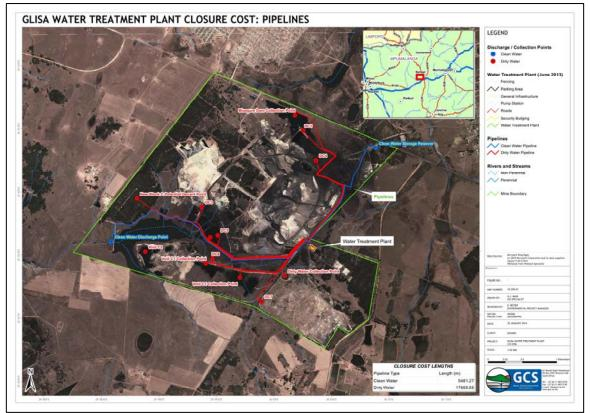


Figure 6: WTP and Pipeline Location (GCS, 2014).

Existing infrastructure at the WTP in the Glisa Section is licensed in terms of the MPRDA and the NEMA and all of the existing infrastructure for the WTP will continue to be used in support of the Paardeplaats Section mining activities. The infrastructure that will continued to be used and which <u>does not</u> require licensing in terms of this application includes, the following (Error! Reference source not found.):

- WTP and pipeline reticulation system, including discharge pipeline and electrical supply through a 500 Kilovolt Ampere (kVA) mini-substation;
- Gypsum storage areas at the WTP; and
- Waste management areas.



Figure 7: Existing Infrastructure Layout for the WTP (GCS, 2014).

1.4.3 Paardeplaats Section

The Paardeplaats Section is an operational section which adjoins the Glisa Section. Mining is undertaken by opencast mining methods. Mining at the Paardeplaats Section will focus on Portion 30 of the farm Paardeplaats 380 JT for the first ten (10) years of the MR, before expanding to other farm portions.

As RoM reduces at the Glisa Section, the shortfall will be addressed through coal mined at the Paardeplaats Section. The Paardeplaats Section is an open cast mining operation where bench mining techniques are employed to access the coal seams. The 2 Seam Burden is removed with Dozers doing roll-over of the 2 seam burden into the previous 2 seam voids, and the upper burden seams are removed with the truck and shove mining method. Coal seams 4, 3 and 2 will be mined for processing. Seam 1 appears in certain areas only and is highly weathered and contaminated with inseam shales and is not suitable to mined and will be left in situ in the pit. The Paardeplaats Section has an estimated RoM supply rate of 4.2 - 4.4 mtpa which relate to 2.4 - 2.6 mtpa of product, supplying Eskom's Komati and Arnot power stations, as well as an estimated RoM supply rate of 1.7 mtpa of export coal which equates to 1.0 mtpa of export product.

1.5 Mining Method

Mining at the Paardeplaats Section entails opencast mining. The open cast mining method was selected due to the shallowness of the target coal seams present within the MR area. The open cast mining will be undertaken as a hybrid of roll-over and bench/box cut mining techniques. The use of the two respective techniques is dependent on the number of seams present as well as the overburden thickness. The roll-over technique will be utilised where only a single seam is present and where the overburden has a corresponding thickness of less than 20 m. The bench/box-cut technique will be utilised where two or more seams are present, and the overburden has a thickness of greater than 20 m.

The creation of the opencast was initiated through a stripping operation which removes topsoil and exposes the overburden of the first proposed cut. Initial topsoil was hauled to a designated area and stored for use in rehabilitation. When steady state is reached, topsoil will be replaced in a continuous operation. The overburden is then drilled and blasted. The removal of overburden is undertaken in two phases namely, the top portion will be loaded and hauled, and the lower portion dozed. This will ensure that backfilling is adequately addressed, and that concurrent rehabilitation may take place.

Once the overburden has been removed and dozed, the coal seams are drilled and blasted and then transferred to the Glisa Section for mineral processing by means of standard load and hauls operations. It is anticipated that after the first four (4) cuts, a steady state will be reached.

At this point the pit is now in a ready state and no more material is stockpiled as it can now be accommodated in the pit. Concurrent rehabilitation can now logically follow as soon as the subsoil gets stripped in the front and replaced in the back. The same is true for the topsoil which gets placed over the subsoil in a continuous process.

Due to the proximity of the Glisa and Paardeplaats Sections, all mineral processing and waste disposal for the Paardeplaats Section is being undertake at the Glisa Section. For this reason, NBC require the consolidation of the Sections into the Integrated Paardeplaats Section to align with the Paardeplaats Section LoM which currently extends until 25 September 2038. Coal will be crushed at stationary plants prior to processing being undertaken at the main CSWP located in the Glisa Section. Water treatment will also be undertaken at the WTP in the Glisa Section. The 2021 LoM plan is presented in **Figure 8**.

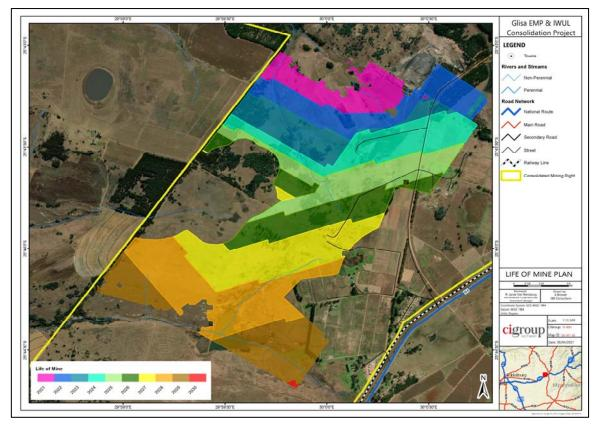


Figure 8: 2021 LoM Plan

1.6 Proposed Activities

1.6.1 Existing Infrastructure Changes

NBC require the following changes to existing infrastructure:

- Expansion of the CSWP on Portion 3 and 4 of the farm Paardeplaats 380 JT;
- Expansion of the existing WTP pipeline network on all farm portions associated with the Integrated Paardeplaats Section; and
- Widening of haul roads between the mining sections and processing plants.

1.6.2 New Infrastructure Required

In order to ensure the continuation of mineral processing and water treatment activities for the Integrated Paardeplaats Section in support of the mining activities taking place, NBC require new infrastructure within the Integrated Paardeplaats Section in support operation activities in the Section. This new infrastructure includes the following:

- A RoM pad on Portion 3 and 4 of the farm Paardeplaats 380 JT;
- A PCD at the CSWP on Portion 3 and 4 of the farm Paardeplaats 380 JT;

- Additional stormwater management infrastructure including diversion channels around the CSWP, and diversion channels around the administrative, contractor, workshop, and security offices on Portion 3 and 4 of the farm Paardeplaats 380 JT;
- Rerouting of a powerline at the CSWP on Portion 3 and 4 of the farm Paardeplaats 380 JT to ensure a clear footprint area for the PCD;
- A RoM pad on Portion 24 of the farm Paardeplaats 380 JT;
- An additional crushing and screening plant on Portion 24 of the farm Paardeplaats 380 JT;
- A mining contractors office, workshop, and conservancy tank on Portion 24 of the farm Paardeplaats 380 JT;
- A PCD on Portion 24 of the farm Paardeplaats 380 JT;
- Stormwater management infrastructure, including diversion channels, for the abovementioned infrastructure on Portion 24 of the farm Paardeplaats 380 JT;
- A powerline extension from the existing network to supply power to the infrastructure on Portion 24 of the farm Paardeplaats 380 JT;
- Pipelines between the PCD, Plant and the WTP on Portion 24 of the farm Paardeplaats 380 JT;
- A conveyor between the RoM Pad on Portion 24 of the farm Paardeplaats 380 JT and the CSWP on Portion 3 and 4 of the farm Paardeplaats 380 JT;
- An emulsion silo adjacent to the magazine yard on Portion 24 of the farm Paardeplaats 380 JT;
- Haul roads and a dewatering pipeline within the active mining area on Portion 30 of the farm Paardeplaats 380 JT and planned mining areas on Potion 13, 28, 29 and 40 of the the farm Paardeplaats 380 JT and Portion 2 and Remaining Extent of the farm Paardeplaats 425 JS;
- Backfill areas on Portion 1, 3, 4 and 5 of the farm Paardeplaats 380 JT; and
- Discard Management Facility (DMF) on Portion 24 of the farm Paardeplaats 380 JT.

Figure 9 presents the expansion, upgrade and new infrastructure that are required in and around the CSWP located in the Glisa Section. **Figure 10** presents the expansion and new infrastructure that are required on Portion 24. Error! Reference source not found. **11** presents the backfill areas in the Glisa Section and the proposed DMF on Portion 24. Finally, Error! Reference source not found. **12** presents the gravel roads and dewatering pipeline in the active mining area (Portion 30) and planned mining areas (Potion 13, 28, 29 & 40 of the farm Paardeplaats 380 JT and Portion 2 & RE of the farm Paardeplaats 425 JS).

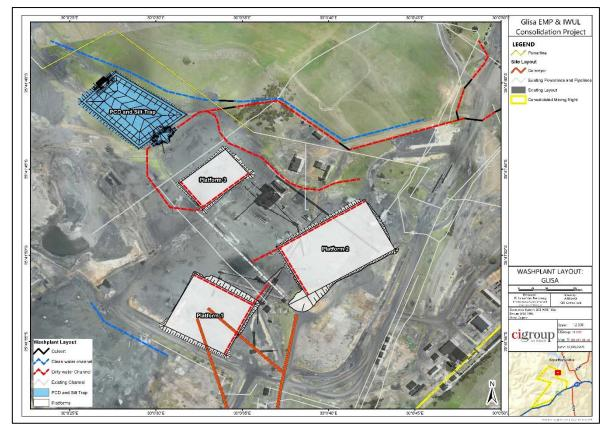


Figure.9: Proposed Site Layout around the Glisa Section CSWP.

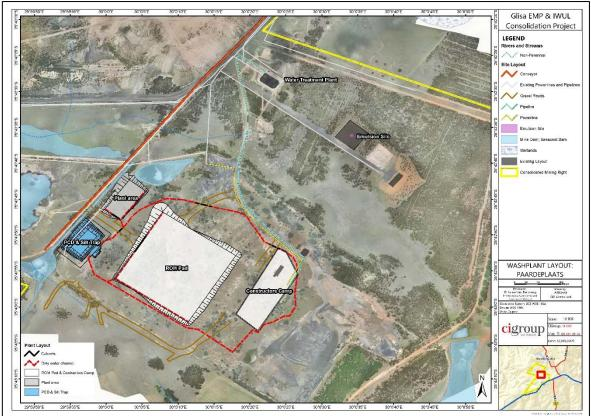


Figure 10: Proposed Site Layout on Portion 24.



Figure 11:: Proposed Backfill Areas in the Glisa Section and DMF on Portion 24.



Figure 12:: Proposed Gravel Roads and Dewatering Pipeline in the Active and Planned Mining Areas.



Figure 13: Location of Listed Activities.

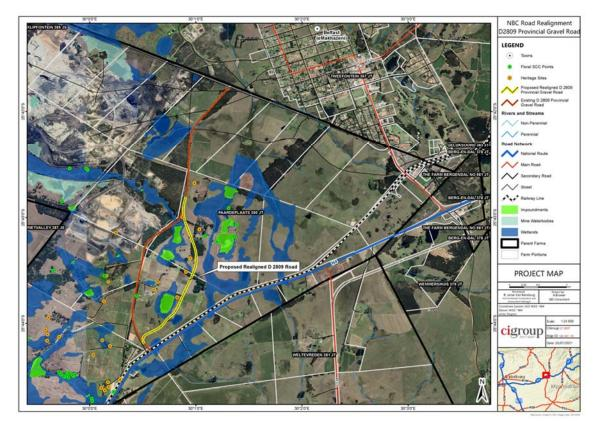


Figure 14:NBC Road re-alignment

2 QUALIFICATIONS AND EXPERIENCE OF THE AUTHOR

This present study has been conducted by Mrs Elize Butler. She has conducted approximately 300 palaeontological impact assessments for developments in the Free State, KwaZulu-Natal, Eastern, Central, and Northern Cape, Northwest, Gauteng, Limpopo, and Mpumalanga. She has an MSc (*cum laude*) in Zoology (specializing in Palaeontology) from the University of the Free State, South Africa and has been working in Palaeontology for more than twenty-five years. She has experience in locating, collecting, and curating fossils, including exploration field trips in search of new localities in the Karoo Basin. She has been a member of the Palaeontological Society of South Africa (PSSA) since 2006 and has been conducting PIAs since 2014.

3 LEGISLATION

3.1 National Heritage Resources Act (25 of 1999)

Cultural Heritage in South Africa, includes all heritage resources, is protected by the National Heritage Resources Act (Act 25 of 1999) (NHRA). Heritage resources as defined in Section 3 of the Act include "all objects recovered from the soil or waters of South Africa, including archaeological and palaeontological objects and material, meteorites and rare geological specimens".

The identification, evaluation and assessment of any cultural heritage site, artefact or finds in the South African context is required and governed by the following legislation:

- National Environmental Management Act (NEMA) Act 107 of 1998
- National Heritage Resources Act (NHRA) Act 25 of 1999
- Minerals and Petroleum Resources Development Act (MPRDA) Act 28 of 2002
- Notice 648 of the Government Gazette 45421- general requirements for undertaking an initial site sensitivity verification where no specific assessment protocol has been identified.

The next section in each Act is directly applicable to the identification, assessment, and evaluation of cultural heritage resources.

GNR 982 (Government Gazette 38282, 14 December 2014) promulgated under the National Environmental Management Act (NEMA) Act 107 of 1998

- Basic Assessment Report (BAR) Regulations 19 and 23
- Environmental Impacts Assessment (EIA) Regulation 23
- Environmental Scoping Report (ESR) Regulation 21
- Environmental Management Programme (EMPr) Regulations 19 and 23

National Heritage Resources Act (NHRA) Act 25 of 1999

- Protection of Heritage Resources Sections 34 to 36
- Heritage Resources Management Section 38

MPRDA Regulations of 2014

Environmental reports to be compiled for application of mining right - Regulation 48

- Contents of scoping report Regulation 49
- Contents of environmental impact assessment report Regulation 50
- Environmental management programme Regulation 51
- Environmental management plan Regulation 52

The NEMA (No 107 of 1998) states that an integrated EMP should (23:2 (b)) "...identify, predict and evaluate the actual and potential impact on the environment, socio-economic conditions and cultural heritage".

In agreement with legislative requirements, EIA rating standards as well as SAHRA policies the following comprehensive and legally compatible PIA report have been compiled.

Palaeontological heritage is exceptional and non-renewable and is protected by the NHRA. Palaeontological resources and may not be unearthed, broken moved, or destroyed by any development without prior assessment and without a permit from the relevant heritage resources authority as per section 35 of the NHRA.

This Palaeontological Impact assessment forms part of the Heritage Impact Assessment (HIA) and adhere to the conditions of the Act. According to **Section 38 (1)**, an HIA is required to assess any potential impacts to palaeontological heritage within the development footprint where:

- the construction of a road, wall, power line, pipeline, canal or other similar form of linear development or barrier exceeding 300 m in length;
- the construction of a bridge or similar structure exceeding 50 m in length;
- any development or other activity which will change the character of a site—
- (exceeding 5 000 m² in extent; or
- involving three or more existing erven or subdivisions thereof; or
- involving three or more erven or divisions thereof which have been consolidated within the past five years; or
- the costs of which will exceed a sum set in terms of regulations by SAHRA or a provincial heritage resources authority

- the re-zoning of a site exceeding 10 000 m² in extent;
- or any other category of development provided for in regulations by SAHRA or a Provincial heritage resources authority.

4 OBJECTIVE

The aim of a Palaeontological Impact Assessment (PIA) is to decrease the effect of the development on potential fossils at the development site.

According to the "SAHRA APM Guidelines: Minimum Standards for the Archaeological and Palaeontological Components of Impact Assessment Reports" the purpose of the PIA is: 1) to identify the palaeontological importance of the rock formations in the footprint; 2) to evaluate the palaeontological magnitude of the formations; 3) to clarify the **impact** on fossil heritage; and 4) to suggest how the developer might protect and lessen possible damage to fossil heritage.

The palaeontological status of each rock section is calculated as well as the possible impact of the development on fossil heritage by a) the palaeontological importance of the rocks, b) the type of development and c) the quantity of bedrock removed.

When the development footprint has a moderate to high palaeontological sensitivity a field-based assessment is necessary. The desktop and the field survey of the exposed rock determine the impact significance of the planned development and recommendations for further studies or mitigation are made. Destructive impacts on palaeontological heritage usually only occur during the construction phase while the excavations will change the current topography and destruct or permanently seal-in fossils at or below the ground surface. Fossil Heritage will then no longer be accessible for scientific research.

Mitigation usually precede construction or may occur during construction when potentially fossiliferous bedrock is exposed. Mitigation comprises the collection and recording of fossils. Preceding excavation of any fossils a permit from SAHRA must be obtained and the material will have to be housed in a permitted institution. When mitigation is applied correctly, a positive impact as possible because our knowledge of local palaeontological heritage may be increased

The terms of reference of a PIA are as follows:

General Requirements:

 Adherence to the content requirements for specialist reports in accordance with Appendix 6 of the EIA Regulations 2014, as amended.

- Adherence to all applicable best practice recommendations, appropriate legislation and authority requirements.
- Submit a comprehensive overview of all appropriate legislation, guidelines.
- Description of the proposed project and provide information regarding the developer and consultant who commissioned the study.
- Description and location of the proposed development and provide geological and topographical maps.
- Provide Palaeontological and geological history of the affected area.
- Identification sensitive areas to be avoided (providing shapefiles/kml's) in the proposed development.
- Evaluation of the significance of the planned development during the Pre-construction, Construction, Operation, Decommissioning Phases and Cumulative impacts. Potential impacts should be rated in terms of the direct, indirect and cumulative:
 - a. **Direct impacts** are impacts that are caused directly by the activity and generally occur at the same time and at the place of the activity.
 - b. **Indirect impacts** of an activity are indirect or induced changes that may occur as a result of the activity.
 - **c. Cumulative impacts** result from the incremental impact of the proposed activity on a common resource when added to the impacts of other past, present or reasonably foreseeable future activities.
- Fair assessment of alternatives (infrastructure alternatives have been provided):
- Recommend mitigation measures to minimise the impact of the proposed development; and

Implications of specialist findings for the proposed development (such as permits, licenses etc).

5 GEOLOGICAL AND PALAEONTOLOGICAL HISTORY

The proposed Glisa EMP and IWUL Consolidated Project near Emakhazeni, in Mpumalanga is depicted on the 1: 250 000 2528 Pretoria (1978) and 2530 Baberton (1986) Geological Map (Council for Geosciences, Pretoria) (Figure 14). The area is underlain by rocks of the Transvaal Supergroup (Rooiberg and Pretoria Groups) that is overlain by the Vryheid Formation (Ecca Group, Karoo Supergroup). Isolated areas are mantled by Quaternary alluvium (Figure 15).

The proposed development is close to the north-eastern margin of the main Karoo basin and located in the Witbank Coalfield. This Coalfield supplies more than 50% of South Africa's saleable coal. The Witbank Coalfield extends 190 km west-east between Brakpan and Belfast an approximately 60km north-south between Middelburg and Ermelo. In the Witbank Coalfield the coal-bearing Vryheid Formation reaches a thickness of between 70m to 200m.

Information provided by (CIGroup)

All five coal seams of the Witbank Coal Field occur within the Integrated Paardeplaats Section. The number 2 and 4 seams are more extensively developed than seams 1, 3 and 5. In the far north–east portion of the Paardeplaats Section a dolerite sill, likely a post depositional feature related to the Lesotho Basalts, is believed to have completely displaced coal seams (EIMS, 2014). The coal seams are relatively flat-lying, and the average seam thickness is as follows:

- The Number (No.) 1 seam has an average thickness of 0.34 metres (m);
- The No. 2 seam has an average thickness of 5.37 m;
- The No. 3 seam has an average of 0.78 m;
- The No. 4 seam has an average thickness of 3.04 m; and
- The No. 5 seam has an average thickness of 0.62 m.

The No. 1, 2, 4 and 5 seams can be mined whilst the No. 3 seam, although persistent across the entire coal filed, has been determined to be too thin to be considered an economically viable resource.

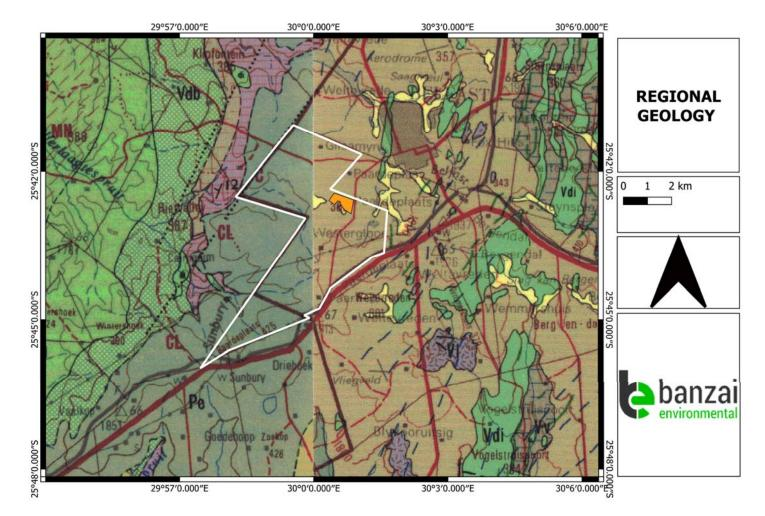
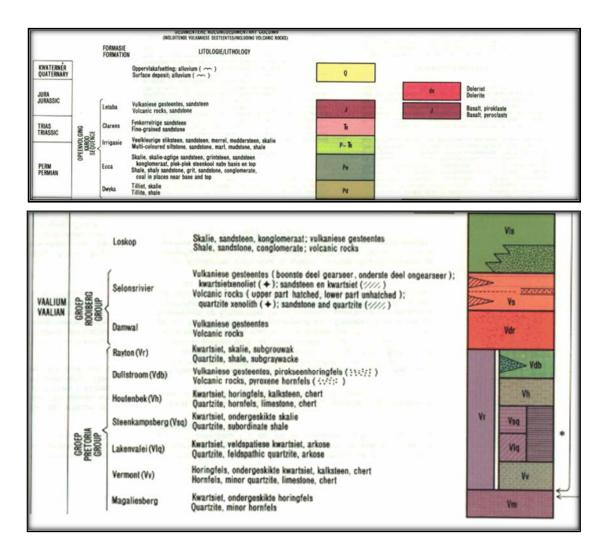


Figure 15: Extract of the 2528 (Pretoria) and 2530 (Baberton) Geological Map (Council of Geoscience) indicating the surface geology of the proposed development in white and orange.

NBC Colliery Glisa and Paardeplaats Sections – PIA



NBC Colliery Glisa and Paardeplaats Sections – PIA

 Table 2: Legend to Map and short explanation (Modified from the 1:250 000 2528 Pretoria (1978) and 2530 Baberton (1986) Geological Map (Council for Geosciences, Pretoria)).

Symbol	Lithology	Stratigraphy	Age
0	Surface deposit, alluvium		Quaternary
Po	Shale, Shaley sandstone, grit, sandstone, conglomerate, coal in places near top and bottom	Vryheid Formation, Ecca Group, Karoo Supergroup	Permian
đ	Diabase		Vaalian to post Mogolian Age
Vdb	Volcanic rocks, pyroxene hornfels	Dullstroom Formation, Pretoria Group, Transvaal Supergroup	Vaalian
Ysq	Quartzite, subordinate shale	Steenkampsberg Formation, Pretoria Group, Transvaal Supergroup	

Quaternary superficial deposits are the youngest geological deposits formed during the most recent period of geological time (approximately 2.6 million years ago to present). Most of the superficial deposits are unconsolidated sediments and consist of gravel, sand, silt and clay, and they form relatively thin, often discontinuous patches of sediments or larger spreads onshore. These sediments may include stream, channel and floodplain deposits, beach sand, talus gravels and glacial drift sediments (Partridge *et al*, 2006). Quaternary fossil assemblages are generally rare and low in diversity and occur over a wide-ranging geographic area. In the past palaeontologists did not focus on Caenozoic superficial deposits although they sometimes comprise of significant fossil deposits. These fossil assemblages resemble modern animals and may comprise of mammalian teeth, bones and horn corns, reptile skeletons and fragments of ostrich eggs. Microfossils, non-marine mollusc shells are also known from Quaternary deposits. Plant material such as foliage, wood, pollens and peats are recovered as well as trace fossils like vertebrate tracks, burrows, termitaria (termite heaps/ mounds) and rhizoliths (root casts).

Vryheid Formation

The coalfields of South African occur in the Main Karoo Basin or its associated sub-basins. The Main Karoo Basin forms part of a series of Gondwanan basins that was established along the southern boundary of Gondwana (Cole, 1992; De Wit and Ransome 1992; Veevers *et al.* 1994; Catuneanu *et al.* 1998). These basins include Beacon Basin in Antarctica, Bowen Basin in Australia as well as the Paraná Basin in South America. The Basins were formed between the Late Carboniferous and Middle Jurassic and their joint stratigraphies portray the best non-marine sedimentation record globally.

Most of the coal mined in South Africa originates in the Permian Vryheid Formation (Figure 15). The **Vryheid Formation** comprises mudrock, rhythmite, siltstone and fine- to coarse-grained sandstone (pebbly in places). The Formation contains up to five (mineable) coal seams. The different lithofacies are mainly arranged in upward-coarsening deltaic cycles (up to 80m thick in the southeast). Fining-upward fluvial cycles, of which up to six are present in the east, are typically sheet-like in geometry, although some form valley-fill deposits. They comprise coarse-grained to pebbly, immature sandstones - with an abrupt upward transition into fine-grained sediments and coal seams.

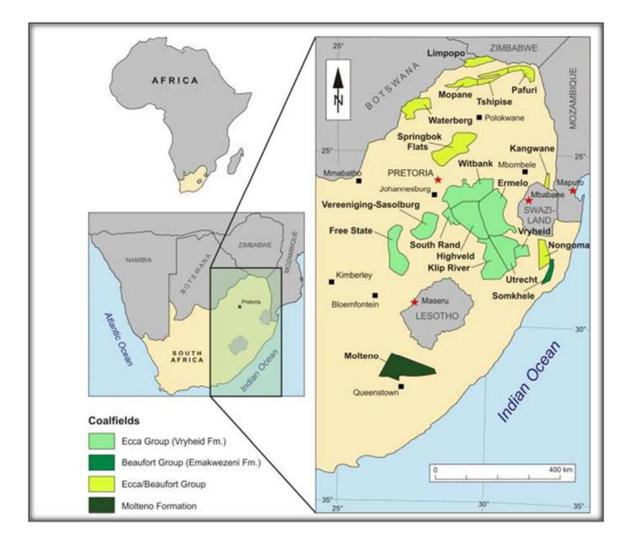


Figure 16: Coalfields of Southern Africa, taken from Hancox and Götz (2014).

The Vryheid Formation comprise of a rich assemblage of Glossopteris flora. After continental deglaciation took place Gymnospermous glossopterids (**Figure 17**) dominated the peat and non-peat accumulating Permian wetlands (Falcon, 1986, Greb *et al.*, 2006).

					Formation
Period	Supergroup	Group	Formation	Formation East	Mpumalanga / Free
i enou	Supergroup	Group	West of 24 ^o E	of 24º E	State / KwaZulu
					Natal
			Waterford	Waterford	
			Formation	Formation	
			Tierberg / Fort	Fort Brown	Volksrust Formation
			Brown	Formation	
			Formation		
			Laingsburg /	Rippon	
			Rippon	Formation	Vryheid Formation
			Formation	1 official	
			Collingham	Collingham	
	육		Formation	Formation	
	Jrou		Whitehill	Whitehill	Pietermaritzburg
	bed	dn	Formation	Formation	Formation
nian	o Sı	Gro	Prince Albert	Prince Albert	
Permian	Karoo Supergroup	Ecca Group	Formation	Formation	Mbizane Formation
	-				

Table 3: Ecca Group and Formations. (Modified from Johnson et al, 2006).

Recent paleobotanical studies in the Vryburg Formation include that of Bordy and Prevec (2008) and Prevec *et al.* (2008, 2009, 2010) and Prevec, (2011). Bamford (2011) described numerous plant fossils from this formation (e.g. *Azaniodendron fertile*, *Cyclodendron leslii, Sphenophyllum hammanskraalensis, Annularia sp., Raniganjia sp., Asterotheca spp., Liknopetalon enigmata, Hirsutum* sp., *Scutum* sp., *Ottokaria* sp., *Estcourtia* sp., *Arberia* sp., *Lidgetonnia* sp., *Noeggerathiopsis* sp., *Podocarpidites* sp as well as more than 20 Glossopteris species.

In the past, palynological studies have focused on the coal-bearing successions of the Vryheid Formation and include articles by Aitken (1994, 1998), and Millsteed (1994, 1999), while recent studies focussed on the Witbank Coalfield were conducted by Götz and Ruckwied (2014).

Bamford (2011) is of the opinion that only a small amount of data has been published on these potentially fossiliferous deposits and that most likely good material is present around coal mines and in other areas the exposures are poor and of little interest. When plant fossils do occur, they *NBC Colliery Glisa and Paardeplaats Sections - PIA* Page 35 are usually abundant. According to Bamford, it is not feasible to preserve all the sites but in the interests of science these sites ought to be well documented, researched and the collected fossils must be housed in an accredited institution.

To date no fossil vertebrates have been collected from the Vryheid formation. The occurrence of fossil insects is rare, while palynomorphs are diverse. Fish scales and non-marine bivalves have been reported. Trace fossils are found abundantly but the diversity is low. The mesosaurid reptile, *Mesosaurus* (Figure 18) has been found in the southern parts of the basin but may also be present in other areas of the Vryheid formation. Regardless of the rare and irregular occurrence of fossils in this biozone, a single fossil may be of scientific value as many fossil taxa are known from a single fossil.



Figure 17: Glossopteris leaf.



Figure 18: Mesosaurus sp. (National Museum, Bloemfontein specimen NMQR 3536)

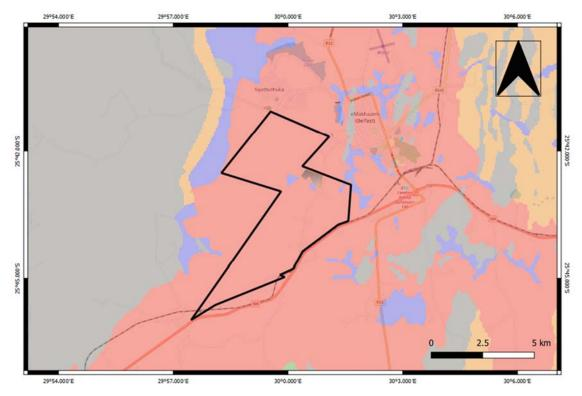


Figure 19: Extract of the 1 in 250 000 SAHRIS PalaeoMap map (Council of Geosciences) indicating the proposed development in black.

Colour	Sensitivity	Required Action	
RED	VERY HIGH	field assessment and protocol for finds is required	
ORANGE/YELLOW	HIGH	desktop study is required and based on the outcome of the desktop study; a field assessment is likely	
GREEN	MODERATE	desktop study is required	
BLUE	LOW	no palaeontological studies are required however a protocol for finds is required	
GREY	INSIGNIFICANT/ZERO	no palaeontological studies are required	
WHITE/CLEAR	UNKNOWN	these areas will require a minimum of a desktop study. As more information comes to light, SAHRA will continue to populate the map.	

According to the SAHRIS Palaeo Sensitivity map (**Figure** 1919) there is a very high chance of finding fossils in the red area.

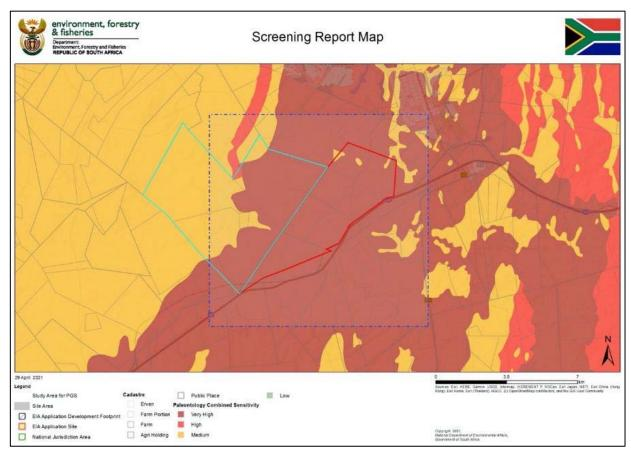


Figure 20: Environmental screening tool's depiction of the palaeontological sensitivity of the study area and surroundings.

6 GEOGRAPHICAL LOCATION OF THE SITE

The proposed development is near eMakhazeni (Belfast) in the Emakhazeni Local Municipality, Nkangala District Municipality, Mpumalanga Province. The proposed development area is about 3 km south of eMakhazeni (Belfast), and 33 km south-west of Dullstroom, while the N4 is situated on the eastern boundary of the proposed development.

The proposed development is situated on Portion 1, Portion 2, Portion 3, Portion 4, Portion 5, Portion 13, Portion 24, Portion 28, Portion 29, Portion 30 and Portion 40 of the farm Paardeplaats 380 JT, and the Remaining Extent and Portion 2 of the farm Paardeplaats 425 JS The development is about 2,463.78 ha intent.

The D2809 Provincial Road is runs from the Siyathuthuka Road in a southerly direction reaching the N4 toll road. The existing road lies east of the existing NBC opencast mining operations and traverses' portion 13, 29 and 30 of the Farm Paardeplaats 380 JT. The latest (2021) Life of Mine (LoM) plan from NBC runs beyond the current road, requiring permanent realignment of the road.

	Latitude [S]	Longitude [E[
Beginning	25° 42' 51.9"	30°00'53.41"
Middle	25° 43' 43.63	30°00'52.99"
End	25° 44' 11.67	30°00'31.02"

Table 4: Position of the D 2809 Provincial Road realignment

7 METHODS

The aim of a desktop study is to evaluate the risk to palaeontological heritage in the proposed development. This includes all trace fossils and fossils. All available information is consulted to compile a desktop study and includes Palaeontological Impact Assessment reports in the same area; aerial photos and Google Earth images, topographical as well as geological maps.

7.1 Assumptions and Limitations

The focal point of geological maps is the geology of the area and the sheet explanations were not meant to focus on palaeontological heritage. Many inaccessible regions of South Africa have never been reviewed by palaeontologists and data is generally based on aerial photographs alone. Locality and geological information of museums and universities databases have not been kept up to date or data collected in the past have not always been accurately documented.

Comparable Assemblage Zones in other areas is sourced to provide information on the existence of fossils in an area which was not documented in the past. When using similar Assemblage Zones and geological formations for Desktop studies it is generally **assumed** that exposed fossil heritage is present within the footprint. A field-assessment will thus improve the accuracy of the desktop assessment.

8 ADDITIONAL INFORMATION CONSULTED

In compiling this report the following sources were consulted:

- Geological map 1:100 000, Geology of the Republic of South Africa (Visser 1984)
- 1: 250 000 2530 Baberton Geological Map (1986) (Council of Geoscience)
- 1: 250 000 2528 Pretoria Geological Map (1978) (Council of Geoscience)
- A Google Earth map with polygons of the proposed development was obtained from PGS Consultants.
- Information provided by NBS Colliery (Universal Coal).

9 SITE VISIT

A site-specific field survey of the development footprint was conducted on foot and by motor vehicle on 21 August 2021. No visible evidence of fossiliferous outcrops was identified.



Figure 21: Starting point of the NBC Road re-alignment (D2809) GPS coordinates 25.712778S 30.042778E



Figure 22: Middle section of the proposed NBC Road re-alignment (D2809).



Figure 23: End section of the proposed NBC Road re-alignment (D2809). GPS coordinates 25.736111S 30.008333E



Figure 24: Grass covering the proposed mining development in the central portion of the development



Figure 25: Tall as well as burnt grass in the proposed mining development (central portion)



Figure 26: Example of vegetation in the proposed development.



Figure 27: Example of old shaft openings present on the development footprint GPS coordinates: 25,836389S, 29,990556E

10 IMPACT ASSESSMENT METHODOLOGY

The impact significance rating process serves two purposes: firstly, it helps to highlight the critical impacts requiring consideration in the management and approval process; secondly, it shows the primary impact characteristics, as defined above, used to evaluate impact significance.

The impacts will be ranked according to the methodology described below. Where possible, mitigation measures will be provided to manage impacts. In order to ensure uniformity, a standard impact assessment methodology will be utilised so that a wide range of impacts can be compared with each other. The impact assessment methodology makes provision for the assessment of impacts against the following criteria:

- Significance;
- Spatial scale;
- Temporal scale;
- Probability; and
- Degree of certainty.

A combined quantitative and qualitative methodology was used to describe impacts for each of the assessment criteria. A summary of each of the qualitative descriptors along with the equivalent quantitative rating scale for each of the aforementioned criteria is given in **Table 5**.

RATING	SIGNIFICANCE	EXTENT SCALE	TEMPORAL SCALE
1	VERY LOW	Proposed site	Incidental
2	LOW	Study area	Short-term
3	MODERATE	Local	Medium/High-term
4	HIGH	Regional / Provincial	Long-term
5	VERY HIGH	Global / National	Permanent

A more detailed description of each of the assessment criteria is given in the following sections.

10.1 Significance Assessment

Significance rating (importance) of the associated impacts embraces the notion of extent and magnitude but does not always clearly define these since their importance in the rating scale is very relative. For example, the magnitude (i.e. the size) of area affected by atmospheric pollution may be extremely large (1 000 km2) but the significance of this effect is dependent on the concentration or level of pollution. If the concentration is great, the significance of the impact would be HIGH or VERY HIGH, but if it is diluted it would be VERY LOW or LOW. Similarly, if 60 ha of a grassland type are destroyed the impact would be VERY HIGH if only 100 ha of that grassland type were known. The impact would be VERY LOW if the grassland type was common. A more detailed description of the impact significance rating scale is given below.

Table 6: Description of the significance rating scale

RATING DESCRIPTION		DESCRIPTION		
5	Very high	Of the highest order possible within the bounds of impacts which could		
		occur. In the case of adverse impacts: there is no possible mitigation and/or		
		remedial activity which could offset the impact. In the case of beneficial		
		impacts, there is no real alternative to achieving this benefit.		
4	High	Impact is of substantial order within the bounds of impacts, which could		
		occur. In the case of adverse impacts: mitigation and/or remedial activity is		
		feasible but difficult, expensive, time-consuming or some combination of		
		these. In the case of beneficial impacts, other means of achieving this		
		benefit are feasible but they are more difficult, expensive, time-consuming		
		or some combination of these.		
3	Moderate	Impact is real but not substantial in relation to other impacts, which might		
		take effect within the bounds of those which could occur. In the case of		
		adverse impacts: mitigation and/or remedial activity are both feasible and		
		fairly easily possible. In the case of beneficial impacts: other means of		
		achieving this benefit are about equal in time, cost, effort, etc.		
2	Low	Impact is of a low order and therefore likely to have little real effect. In the		
		case of adverse impacts: mitigation and/or remedial activity is either easily		
		achieved or little will be required, or both. In the case of beneficial impacts,		
		alternative means for achieving this benefit are likely to be easier, cheaper,		
		more effective, less time consuming, or some combination of these.		
1	Very low	Impact is negligible within the bounds of impacts which could occur. In the		
		case of adverse impacts, almost no mitigation and/or remedial activity are		
		needed, and any minor steps which might be needed are easy, cheap, and		
		simple. In the case of beneficial impacts, alternative means are almost all		
		likely to be better, in one or a number of ways, than this means of achieving		
		the benefit. Three additional categories must also be used where relevant.		
		They are in addition to the category represented on the scale, and if used,		
		will replace the scale.		
0	No impact	There is no impact at all - not even a very low impact on a party or system.		

10.2 Spatial Scale

The spatial scale refers to the extent of the impact i.e. will the impact be felt at the local, regional, or global scale. The spatial assessment scale is described in more detail below.

Table 7: Description of the significance rating scale

	RATING	DESCRIPTION	
5	Global/National	The maximum extent of any impact.	
4	Regional/Provincial	The spatial scale is moderate within the bounds of impacts possible and will be felt at a regional scale (District Municipality to Provincial Level).	
3	Local	The impact will affect an area up to 10 km from the proposed site.	
2	Study Site	The impact will affect an area not exceeding the NBC property.	
1	Proposed site	The impact will affect an area no bigger than the ash disposal site.	

10.3 Duration Scale

In order to accurately describe the impact, it is necessary to understand the duration and persistence of an impact in the environment. The temporal scale is rated according to criteria set out in **Table 8**.

Table 8: Description of the temporal rating scale

	RATING	DESCRIPTION	
1	Incidental	The impact will be limited to isolated incidences that are expected to occur very sporadically.	
2	Short-term	The environmental impact identified will operate for the duration of the construction phase or a period of less than 5 years, whichever is the greater.	
3	Medium/High term	The environmental impact identified will operate for the duration of life of facility.	
4	Long term	The environmental impact identified will operate beyond the life of operation.	
5	Permanent	The environmental impact will be permanent.	

10.4 Degree of Probability

Probability or likelihood of an impact occurring will be described as shown in Table 9 below.

RATING	DESCRIPTION		
1	Practically impossible		
2	Unlikely		
3	Could happen		
4	Very Likely		
5	It's going to happen / has occurred		

Table 9: Description of the degree of probability of an impact occurring.

10.5 Degree of Certainty

As with all studies it is not possible to be 100% certain of all facts, and for this reason a standard "degree of certainty" scale is used as discussed in **Table 10**. The level of detail for specialist studies is determined according to the degree of certainty required for decision-making. The impacts are discussed in terms of affected parties or environmental components.

 Table 10: Description of the degree of certainty rating scale

RATING	DESCRIPTION
Definite	More than 90% sure of a particular fact.
Probable	Between 70 and 90% sure of a particular fact, or of the likelihood of that impact occurring.
Possible	Between 40 and 70% sure of a particular fact or of the likelihood of an impact occurring.
Unsure	Less than 40% sure of a particular fact or the likelihood of an impact occurring.
Can't know	The consultant believes an assessment is not possible even with additional research.
Don't know	The consultant cannot, or is unwilling, to make an assessment given available information.

10.6 Quantitative Description of Impacts

To allow for impacts to be described in a quantitative manner in addition to the qualitative description given above, a rating scale of between 1 and 5 was used for each of the assessment criteria. Thus, the total value of the impact is described as the function of significance, spatial and temporal scale as described below:

Impact Risk = (SIGNIFICANCE (5)+ Spatial (2)+ Temporal(5)) X Probability4_)

5

An example of how this rating scale is applied is shown in **Table 11**.

Impact	Significance	Spatial Scale	Temporal Scale	Probability	Rating
	Very High	Study site	Permanent	Unlikely	
Impact	<u>5</u>	2	5	2	1.6

Table 11: Rating Ratings of the proposed development

Note: The significance, spatial and temporal scales are added to give a total of 12, that is divided by 3 to give a criteria rating of 4. The probability (2) is divided by 5 to give a probability rating of 0,4 The criteria rating of 4 is then multiplied by the probability rating (0,4) to give the final rating of 1.6.

The impact risk is classified according to five classes as described in the Table 12 below.

RATING	IMPACT CLASS	DESCRIPTION
0.1 – 1.0	1	Very Low
1.1 – 2.0	2	Low
2.1 – 3.0	3	Moderate
3.1 – 4.0	4	High
4.1 – 5.0	5	Very High

Table 12: Impact Risk Classes

Therefore, with reference to the example above, an impact rating of 3.2 will fall in the **Impact Class 2**, which will be considered to be a **Low impact**.

10.7 SUMMARY OF IMPACT TABLES

Only the site will be affected by the proposed development. The proposed development will have a negative impact on Fossil Heritage. The expected duration of the impact is assessed as potentially permanent to long term. It is Very Likely that the impact could occur. The significance of the impact occurring will be High.

11 FINDINGS AND RECOMMENDATIONS

The proposed development is primarily underlain by the Permian Vryheid Formation of the Ecca Group (Karoo Supergroup) while two isolated patches of Quaternary alluvium is also present. According to the South African Heritage Resources Information System, the Palaeontological Sensitivity of the Vryheid Formation is Very High. This Formation is known for its rich assemblage of Glossopteris flora which is the source vegetation for this formation. Fish scales, non-marine bivalves and trace fossils are found in this formation.

A site-specific field survey of the development footprint was conducted on foot and by motor vehicle on 21 August 2021. No visible evidence of fossiliferous outcrops was identified. For this reason, an overall low palaeontological sensitivity is allocated to the development footprint. The scarcity of fossil heritage at the proposed development footprint indicates that the impact of the proposed development will be of a low significance in palaeontological terms. It is therefore considered that the proposed development is deemed appropriate and will not lead to detrimental impacts on the palaeontological reserves of the area. It is consequently recommended that no further palaeontological heritage studies, ground truthing and/or specialist mitigation are required pending the discovery of newly discovered fossils.

If fossil remains are discovered during any phase of construction, either on the surface or exposed by excavations the **Chance Find Protocol** must be implemented by the Environmental Control Officer (ECO) in charge of these developments. These discoveries ought to be protected (if possible, *in situ*) and the ECO must report to SAHRA (Contact details: SAHRA, 111 Harrington Street, Cape Town. PO Box 4637, Cape Town 8000, South Africa. Tel: 021 462 4502. Fax: +27 (0)21 462 4509. Web: <u>www.sahra.org.za</u>) so that correct mitigation (recording and collection) can be carry out by a paleontologist.

12 CHANCE FINDS PROTOCOL

A following procedure will only be followed if fossils are uncovered during excavation.

12.1 Legislation

Cultural Heritage in South Africa (includes all heritage resources) is protected by the National Heritage Resources Act (Act 25 of 1999) (NHRA). According to Section 3 of the Act, all Heritage resources include "all objects recovered from the soil or waters of South Africa, including archaeological and palaeontological objects and material, meteorites and rare geological specimens".

Palaeontological heritage is unique and non-renewable and is protected by the NHRA and are the property of the State. It is thus the responsibility of the State to manage and conserve fossils on behalf of the citizens of South Africa. Palaeontological resources may not be excavated, broken, moved, or destroyed by any development without prior assessment and without a permit from the relevant heritage resources authority as per section 35 of the NHRA.

12.2 Background

A fossil is the naturally preserved remains (or traces) of plants or animals embedded in rock. These plants and animals lived in the geologic past millions of years ago. Fossils are extremely rare and *NBC Colliery Glisa and Paardeplaats Sections - PIA Page 49*

irreplaceable. By studying fossils, it is possible to determine the environmental conditions that existed in a specific geographical area millions of years ago.

12.3 Introduction

This informational document is intended for workmen and foremen on construction sites. It describes the actions to be taken when mining or construction activities accidentally uncovers fossil material.

It is the responsibility of the Environmental Site Officer (ESO) or site manager of the project to train the workmen and foremen in the procedure to follow when a fossil is accidentally uncovered. In the absence of the ESO, a member of the staff must be appointed to be responsible for the proper implementation of the chance find protocol as not to compromise the conservation of fossil material.

12.4 Chance Find Procedure

- If a chance find is made the person responsible for the find must immediately **stop working** and all work that could impact that finding must cease in the immediate vicinity of the find.
- The person who made the find must immediately report the find to his/her direct supervisor which in turn must report the find to his/her manager and the ESO or site manager. The ESO or site manager must report the find to the relevant Heritage Agency (South African Heritage Research Agency, SAHRA). (Contact details: SAHRA, 111 Harrington Street, Cape Town. PO Box 4637, Cape Town 8000, South Africa. Tel: 021 462 4502. Fax: +27 (0)21 462 4509. Web: www.sahra.org.za). The information to the Heritage Agency must include photographs of the find, from various angles, as well as the GPS co-ordinates.
- A preliminary report must be submitted to the Heritage Agency within 24 hours of the find and must include the following: 1) date of the find; 2) a description of the discovery and a 3) description of the fossil and its context (depth and position of the fossil), GPS coordinates.
- Photographs (the more the better) of the discovery must be of high quality, in focus, accompanied by a scale. It is also important to have photographs of the vertical section (side) where the fossil was found.

Upon receipt of the preliminary report, the Heritage Agency will inform the ESO (or site manager) whether a rescue excavation or rescue collection by a palaeontologist is necessary.

• The site must be secured to protect it from any further damage. **No attempt** should be made to remove material from their environment. The exposed finds must be stabilized and covered by a plastic sheet or sand bags. The Heritage agency will also be able to advise on the most suitable method of protection of the find.

- In the event that the fossil cannot be stabilized the fossil may be collected with extreme care by the ESO (site manager). Fossils finds must be stored in tissue paper and in an appropriate box while due care must be taken to remove all fossil material from the rescue site.
- Once Heritage Agency has issued the written authorization, the developer may continue with the development on the affected area.

13 REFERENCES

ADENDORFF, R. 2005. A revision of the ovuliferous fructifications of glossopterids from the Permian of South Africa. Unpublished PhD thesis, University of the Witwatersrand, Johannesburg, 421 pp

AITKEN, G.A., 1993. Palynology of the Number Five Seam in the Witbank/Highveld coalfields. Unpublished M.Sc. thesis, University of the Witwatersrand, Johannesburg, 231 pp. AITKEN, G.A., 1994. Permian palynomorphs from the Number Five Seam, Ecca Grop, Witbank/Highveld coalfields coalfields, South Africa. Palaeontologia Africana 31, 97-109.

ALMOND, J., PETHER, J, and GROENEWALD, G. 2013. South African National Fossil Sensitivity Map. SAHRA and Council for Geosciences..

BAMFORD, M. 2011. Desktop study Palaeontology Ermelo to Empangeni- Eskom powerline. Internal report Bernard Price Institute for Palaeontological Research, University of the Witwatersrand, 4 pp.

BORDY, E. M., and PREVEC, R., 2008. Sedimentology, palaeontology and palaeo-enviroments of the Middle (?) to Upper Permain Emakwenzini Formation (Karoo Supergroup, South Africa). South African Journal of Geology 111, 429-456.

BORDY, E.M., HANCOX, P.J., RUBIDGE, B.S., 2005. TURNER, B.R. AND THOMSON, K., Discussion on 'Basin development during deposition of the Elliot Formation (Late Triassic – Early Jurassic), Karoo Supergroup, South Africa' (South African Journal of Geology 107, 397–412) – A Reply. South African Journal of Geology 108, 454–461.

CAIRNCROSS, B., 1986. Depositional environments of the Permian Vryheid Formation in the East Witbank Coalfield, South Africa: A framework for coal seam stratigraphy, occurrence and distribution. Unpublished PhD Thesis, University of the Witwatersrand, Johannesburg, 232 pp.

CAIRNCROSS, B., 1990. Tectono-sedimentary settings and controls of the Karoo Basin Permian coals, South Africa. International Journal of Coal Geology 16, 175–178.

CAIRNCROSS, B., 2001. An overview of the Permian (Karoo) coal deposits of southern Africa. Journal of African Earth Sciences 33, 529–562.

DU TOIT, A. 1954. The geology of South Africa. xii + 611pp, 41 pls. Oliver & Boyd, Edinburg.

CAIRNCROSS, B., CADLE, A.B., 1987. A genetic stratigraphy for the Permian coal-bearing Vryheid Formation in the east Witbank Coalfield, South Africa. South African Journal of Geology 90, 219–230.

ERIKSSON, P.G., MCCOURT, S., SNYMAN, C.P., 1994. A note on the petrography of upper Karoo sandstones in the Natal Drakensberg: implications for the Clarens Formation palaeoenvironment. Transactions of the Geological Society of South Africa 97, 101–105.

FALCON, R.M.S., 1986. A brief review of the origin, formation, and distribution of coal in southern Africa, in: Anhaesser, C.R., Maske, S. (Eds.), Mineral Deposits of Southern Africa, Vol. II, Geological Society of South Africa, Johannesburg, pp. 1879–1898.

HANCOX, P.J., 2000. The Continental Triassic of South Africa. Zentralblatt für Geologie und Paläontologie. Teil I, Heft 11-12 (Vol 3), 1998, 1285–1324.

HANCOX, P.J., 2011. Independent geological report on the Eloff Project coal development, exploration and resources. Prepared For: Homeland Energy Group Limited by CCIC Coal (Pty) Limited, 106 pp.

HANCOX, P.J., RUBIDGE, B.S., 1997. The role of fossils in interpreting the development of the Karoo Basin. Palaeontologia africana 33, 41–54.

HANCOX, P.J., RUBIDGE, B.S., 2001. Breakthroughs in the biodiversity, biogeography, biostratigraphy and basin analysis of the Beaufort Group. Journal of African Earth Sciences 33 (3/4), 563–577.

HANCOX, P.J., GöTZ, A, E., 2014. South Africa's coalfields-a 2014 perspective. In: International Journal of Coal Geology, Vol. 132, 01.10.2014, p. 170-254

KENT, L. E., 1980. Part 1: Lithostratigraphy of the Republic of South Africa, South West Africa/Namibia and the Republics of Bophuthatswana, Transkei, and Venda. SACS, Council for Geosciences, Pp 535-574.

MACRAE, C. 1999. Life etched in stone. Fossils of South Africa. 305 pp. The Geological

Society of South Africa, Johannesburg.

SG 2.2 SAHRA APMHOB Guidelines, 2012. Minimum standards for palaeontological components of Heritage Impact Assessment Reports, Pp 1-15.

RUCKWIED, K., GOTZ, A.E., JONES, P. 2014. Palynological records of the Permian Ecca Group (South Africa): utilizing climatic icehouse-greenhouse signals for cross basin correlation. Palaeogeography, Palaeoclimtology, Palaeoecology. http://dx.doi.org/10.1016/j.palaeo.2014.05.003.

PREVEC, R., 2011. A structural re-interpretation and revision of the type material of the glossopterid ovuliferous fructification Scutum from South Africa. Palaeontologia Africana 46, 1–19.

PREVEC, R., MCLOUGHLIN, S., BAMFORD, M.K., 2008. Novel double wing morphology revealed in a South African ovuliferous glossopterid fructification. Review of Palaeobotany and Palynology 150, 22–36.

PREVEC, R., LABANDEIRA, C.C., NEVELING, J., GASTALDO, R.A., BAMFORD, M.K., LOOY, C.V., 2009. Portrait of a Gondwanan ecosystem: a new Late Permian locality from Kwazulu-Natal, South Africa. Review of Palaeobotany and Palynology 156, 454–493.

PREVEC, R., GASTALDO, R.A., NEVELING, J., REID, S.B., LOOY, C.V., 2010. An autochthonous glossopterid flora with latest Permian palynomorphs and its depositional setting in the Dicynodon Assemblage Zone of the southern Karoo Basin, South Africa. Palaeogeography, Palaeoclimatology, Palaeoecology 292(3-4), 391–408.

PREVEC, R., 2011. A structural re-interpretation and revision of the type material of glossopterid ovuliferous fructification Scutum from South Africa. Palaeontologia Africana 46, 1-19.

VISSER, D.J.L. (ed) 1984. Geological Map of South Africa 1:100 000. South African Committee for Stratigraphy, Council for Geoscience, Pretoria.

VISSER, D.J.L. (ed) 1989. Toeligting: Geologiese kaart (1:100 000). Die Geologie van die Republieke van Suid Afrika, Transkei, Bophuthatswana, Venda, Ciskei en die Koningkryke van Lesotho en Swaziland. South African Committee for Stratigraphy. Council for Geoscience, Pretoria, Pp 494.

Appendix A – Elize Butler CV

CURRICULUM VITAEELIZE BUTLERPROFESSION:PalaeontologistYEARS' EXPERIENCE:26 years in PalaeontologyEDUCATION:B.Sc Botany and Zoology, 1988
University of the Orange Free StateB.Sc (Hons) Zoology, 1991
University of the Orange Free StateManagement Course, 1991
University of the Orange Free State

M. Sc. *Cum laude* (Zoology), 2009 University of the Free State

Dissertation title: The postcranial skeleton of the Early Triassic non-mammalian Cynodont *Galesaurus planiceps*: implications for biology and lifestyle

MEMBERSHIP	
Palaeontological Society of South Africa (PSSA)	2006-currently
EMPLOYMENT HISTORY	
Part-time Laboratory assistant	Department of Zoology & Entomology University of the Free State Zoology 1989-1992
Part-time laboratory assistant	Department of Virology University of the Free State Zoology 1992
Research Assistant	National Museum, Bloemfontein 1993 – 1997
Principal Research Assistant and Collection Manager	National Museum, Bloemfontein 1998–currently

TECHNICAL REPORTS

Butler, E. 2014. Palaeontological Impact Assessment of the proposed development of private dwellings on portion 5 of farm 304 Matjesfontein Keurboomstrand, Knysna District, Western Cape Province. Bloemfontein.

Butler, E. 2014. Palaeontological Impact Assessment for the proposed upgrade of existing water supply infrastructure at Noupoort, Northern Cape Province. 2014. Bloemfontein.

Butler, E. 2015. Palaeontological impact assessment of the proposed consolidation, re-division and development of 250 serviced erven in Nieu-Bethesda, Camdeboo local municipality, Eastern Cape. Bloemfontein.

Butler, E. 2015. Palaeontological impact assessment of the proposed mixed land developments at Rooikraal 454, Vrede, Free State. Bloemfontein.

Butler, E. 2015. Palaeontological exemption report of the proposed truck stop development at Palmiet 585, Vrede, Free State. Bloemfontein.

Butler, E. 2015. Palaeontological impact assessment of the proposed Orange Grove 3500 residential development, Buffalo City Metropolitan Municipality East London, Eastern Cape. Bloemfontein.

Butler, E. 2015. Palaeontological Impact Assessment of the proposed Gonubie residential development, Buffalo City Metropolitan Municipality East London, Eastern Cape Province. Bloemfontein.

Butler, E. 2015. Palaeontological Impact Assessment of the proposed Ficksburg raw water pipeline. Bloemfontein.

Butler, E. 2015. Palaeontological Heritage Impact Assessment report on the establishment of the 65 mw Majuba Solar Photovoltaic facility and associated infrastructure on portion 1, 2 and 6 of the farm Witkoppies 81 HS, Mpumalanga Province. Bloemfontein.

Butler, E. 2015. Palaeontological Impact Assessment of the proposed township establishment on the remainder of portion 6 and 7 of the farm Sunnyside 2620, Bloemfontein, Mangaung metropolitan municipality, Free State, Bloemfontein.

Butler, E. 2015. Palaeontological Impact Assessment of the proposed Woodhouse 1 photovoltaic solar energy facilities and associated infrastructure on the farm Woodhouse729, near Vryburg, North West Province. Bloemfontein.

Butler, E. 2015. Palaeontological Impact Assessment of the proposed Woodhouse 2 photovoltaic solar energy facilities and associated infrastructure on the farm Woodhouse 729, near Vryburg, North West Province. Bloemfontein.

Butler, E. 2015.Palaeontological Impact Assessment of the proposed Orkney solar energy farm and associated infrastructure on the remaining extent of Portions 7 and 21 of the farm Wolvehuis 114, near Orkney, North West Province. Bloemfontein.

Butler, E. 2015. Palaeontological Impact Assessment of the proposed Spectra foods broiler houses and abattoir on the farm Maiden Manor 170 and Ashby Manor 171, Lukhanji Municipality, Queenstown, Eastern Cape Province. Bloemfontein.

Butler, E. 2016. Palaeontological Impact Assessment of the proposed construction of the 150 MW Noupoort concentrated solar power facility and associated infrastructure on portion 1 and 4 of the farm Carolus Poort 167 and the remainder of Farm 207, near Noupoort, Northern Cape. Prepared for Savannah Environmental. Bloemfontein.

Butler, E. 2016. Palaeontological Impact Assessment of the proposed Woodhouse 1 Photovoltaic Solar Energy facility and associated infrastructure on the farm Woodhouse 729, near Vryburg, North West Province. Bloemfontein.

Butler, E. 2016. Palaeontological Impact Assessment of the proposed Woodhouse 2 Photovoltaic Solar Energy facility and associated infrastructure on the farm Woodhouse 729, near Vryburg, North West Province. Bloemfontein.

Butler, E. 2016. Proposed 132kV overhead power line and switchyard station for the authorised Solis Power 1 CSP project near Upington, Northern Cape. Bloemfontein.

Butler, E. 2016. Palaeontological Impact Assessment of the proposed Senqu Pedestrian Bridges in Ward 5 of Senqu Local Municipality, Eastern Cape Province. Bloemfontein.

Butler, E. 2016. Recommendation from further Palaeontological Studies: Proposed Construction of the Modderfontein Filling Station on Erf 28 Portion 30, Founders Hill, City Of Johannesburg, Gauteng Province. Bloemfontein.

Butler, E. 2016. Recommendation from further Palaeontological Studies: Proposed Construction of the Modikwa Filling Station on a Portion of Portion 2 of Mooihoek 255 Kt, Greater Tubatse Local Municipality, Limpopo Province. Bloemfontein.

Butler, E. 2016. Recommendation from further Palaeontological Studies: Proposed Construction of the Heidedal filling station on Erf 16603, Heidedal Extension 24, Mangaung Local Municipality, Bloemfontein, Free State Province. Bloemfontein.

Butler, E. 2016. Recommended Exemption from further Palaeontological studies: Proposed Construction of the Gunstfontein Switching Station, 132kv Overhead Power Line (Single Or Double Circuit) and ancillary infrastructure for the Gunstfontein Wind Farm Near Sutherland, Northern Cape Province. Savannaha South Africa. Bloemfontein.

Butler, E. 2016. Palaeontological Impact Assessment of the proposed Galla Hills Quarry on the remainder of the farm Roode Krantz 203, in the Lukhanji Municipality, division of Queenstown, Eastern Cape Province. Bloemfontein.

Butler, E. 2016. Chris Hani District Municipality Cluster 9 water backlog project phases 3a and 3b: Palaeontology inspection at Tsomo WTW. Bloemfontein.

Butler, E. 2016. Palaeontological Impact Assessment of the proposed construction of the 150 MW Noupoort concentrated solar power facility and associated infrastructure on portion 1 and 4 of the farm Carolus Poort 167 and the remainder of Farm 207, near Noupoort, Northern Cape. Savannaha South Africa. Bloemfontein.

Butler, E. 2016. Palaeontological Impact Assessment of the proposed upgrading of the main road MR450 (R335) from the Motherwell to Addo within the Nelson Mandela Bay Municipality and Sunday's river valley Local Municipality, Eastern Cape Province. Bloemfontein.

Butler, E. 2016. Palaeontological Impact Assessment construction of the proposed Metals Industrial Cluster and associated infrastructure near Kuruman, Northern Cape Province. Savannaha South Africa. Bloemfontein.

Butler, E. 2016. Palaeontological Impact Assessment for the proposed construction of up to a 132kv power line and associated infrastructure for the proposed Kalkaar Solar Thermal Power Plant near Kimberley, Free State and Northern Cape Provinces. PGS Heritage. Bloemfontein.

Butler, E. 2016. Palaeontological Impact Assessment of the proposed development of two burrow pits (DR02625 and DR02614) in the Enoch Mgijima Municipality, Chris Hani District, Eastern Cape.

Butler, E. 2016. Ezibeleni waste Buy-Back Centre (near Queenstown), Enoch Mgijima Local Municipality, Eastern Cape. Bloemfontein.

Butler, E. 2016. Palaeontological Impact Assessment for the proposed construction of two 5 Mw Solar Photovoltaic Power Plants on Farm Wildebeestkuil 59 and Farm Leeuwbosch 44, Leeudoringstad, North West Province. Bloemfontein.

Butler, E. 2016. Palaeontological Impact Assessment for the proposed development of four Leeuwberg Wind farms and basic assessments for the associated grid connection near Loeriesfontein, Northern Cape Province. Bloemfontein.

Butler, E. 2016. Palaeontological impact assessment for the proposed Aggeneys south prospecting right project, Northern Cape Province. Bloemfontein.

Butler, E. 2016. Palaeontological impact assessment of the proposed Motuoane Ladysmith Exploration right application, Kwazulu Natal. Bloemfontein.

Butler, E. 2016. Palaeontological impact assessment for the proposed construction of two 5 MW solar photovoltaic power plants on farm Wildebeestkuil 59 and farm Leeuwbosch 44, Leeudoringstad, North West Province. Bloemfontein.

Butler, E. 2016: Palaeontological desktop assessment of the establishment of the proposed residential and mixed use development on the remainder of portion 7 and portion 898 of the farm Knopjeslaagte 385 Ir, located near Centurion within the Tshwane Metropolitan Municipality of Gauteng Province. Bloemfontein.

Butler, E. 2017. Palaeontological impact assessment for the proposed development of a new cemetery, near Kathu, Gamagara local municipality and John Taolo Gaetsewe district municipality, Northern Cape. Bloemfontein.

Butler, E. 2017. Palaeontological Impact Assessment Of The Proposed Development Of The New Open Cast Mining Operations On The Remaining Portions Of 6, 7, 8 And 10 Of The Farm Kwaggafontein 8 In The Carolina Magisterial District, Mpumalanga Province. Bloemfontein.

Butler, E. 2017. Palaeontological Desktop Assessment for the Proposed Development of a Wastewater Treatment Works at Lanseria, Gauteng Province. Bloemfontein.

Butler, E. 2017. Palaeontological Scoping Report for the Proposed Construction of a Warehouse and Associated Infrastructure at Perseverance in Port Elizabeth, Eastern Cape Province.

Butler, E. 2017. Palaeontological Desktop Assessment for the Proposed Establishment of a Diesel Farm and a Haul Road for the Tshipi Borwa mine Near Hotazel, In the John Taolo Gaetsewe District Municipality in the Northern Cape Province. Bloemfontein.

Butler, E. 2017. Palaeontological Desktop Assessment for the Proposed Changes to Operations at the UMK Mine near Hotazel, In the John Taolo Gaetsewe District Municipality in the Northern Cape Province. Bloemfontein.

Butler, E. 2017. Palaeontological Impact Assessment for the Development of the Proposed Ventersburg Project-An Underground Mining Operation near Ventersburg and Henneman, Free State Province. Bloemfontein.

Butler, E. 2017. Palaeontological desktop assessment of the proposed development of a 3000 MW combined cycle gas turbine (CCGT) in Richards Bay, Kwazulu-Natal. Bloemfontein.

Butler, E. 2017. Palaeontological Impact Assessment for the Development of the Proposed Revalidation of the lapsed General Plans for Elliotdale, Mbhashe Local Municipality. Bloemfontein.

Butler, E. 2017. Palaeontological assessment of the proposed development of a 3000 MW Combined Cycle Gas Turbine (CCGT) in Richards Bay, Kwazulu-Natal. Bloemfontein.

Butler, E. 2017. Palaeontological Impact Assessment of the proposed development of the new open cast mining operations on the remaining portions of 6, 7, 8 and 10 of the farm Kwaggafontein 8 10 in the Albert Luthuli Local Municipality, Gert Sibande District Municipality, Mpumalanga Province. Bloemfontein.

Butler, E. 2017. Palaeontological Impact Assessment of the proposed mining of the farm Zandvoort 10 in the Albert Luthuli Local Municipality, Gert Sibande District Municipality, Mpumalanga Province. Bloemfontein.

Butler, E. 2017. Palaeontological Desktop Assessment for the proposed Lanseria outfall sewer pipeline in Johannesburg, Gauteng Province. Bloemfontein.

Butler, E. 2017. Palaeontological Desktop Assessment of the proposed development of open pit mining at Pit 36W (New Pit) and 62E (Dishaba) Amandelbult Mine Complex, Thabazimbi, Limpopo Province. Bloemfontein.

Butler, E. 2017. Palaeontological impact assessment of the proposed development of the sport precinct and associated infrastructure at Merrifield Preparatory school and college, Amathole Municipality, East London. PGS Heritage. Bloemfontein.

Butler, E. 2017. Palaeontological impact assessment of the proposed construction of the Lehae training and fire station, Lenasia, Gauteng Province. Bloemfontein.

Butler, E. 2017. Palaeontological Desktop Assessment of the proposed development of the new open cast mining operations of the Impunzi mine in the Mpumalanga Province. Bloemfontein.

Butler, E. 2017. Palaeontological Desktop Assessment of the construction of the proposed Viljoenskroon Munic 132 KV line, Vierfontein substation and related projects. Bloemfontein.

Butler, E. 2017. Palaeontological Desktop Assessment of the proposed rehabilitation of 5 ownerless asbestos mines. Bloemfontein.

Butler, E. 2017. Palaeontological Desktop Assessment of the proposed development of the Lephalale coal and power project, Lephalale, Limpopo Province, Republic of South Africa. Bloemfontein.

Butler, E. 2017. Palaeontological Impact Assessment of the proposed construction of a 132KV powerline from the Tweespruit distribution substation (in the Mantsopa local municipality) to the Driedorp rural substation (within the Naledi local municipality), Free State province. Bloemfontein.

Butler, E. 2017. Palaeontological Desktop Assessment of the proposed development of the new coal-fired power plant and associated infrastructure near Makhado, Limpopo Province. Bloemfontein.

Butler, E. 2017. Palaeontological Impact Assessment of the proposed construction of a Photovoltaic Solar Power station near Collett substation, Middelburg, Eastern Cape. Bloemfontein.

Butler, E. 2017. Palaeontological Impact Assessment for the proposed township establishment of 2000 residential sites with supporting amenities on a portion of farm 826 in Botshabelo West, Mangaung Metro, Free State Province. Bloemfontein.

Butler, E. 2017. Palaeontological Desktop Assessment for the proposed prospecting right project without bulk sampling, in the Koa Valley, Northern Cape Province. Bloemfontein.

Butler, E. 2017. Palaeontological Desktop Assessment for the proposed Aroams prospecting right project, without bulk sampling, near Aggeneys, Northern Cape Province. Bloemfontein.

Butler, E. 2017. Palaeontological Impact Assessment of the proposed Belvior aggregate quarry II on portion 7 of the farm Maidenhead 169, Enoch Mgijima Municipality, division of Queenstown, Eastern Cape. Bloemfontein.

Butler, E. 2017. PIA site visit and report of the proposed Galla Hills Quarry on the remainder of the farm Roode Krantz 203, in the Lukhanji Municipality, division of Queenstown, Eastern Cape Province. Bloemfontein.

Butler, E. 2017. Palaeontological Impact Assessment of the proposed construction of Tina Falls Hydropower and associated power lines near Cumbu, Mthlontlo Local Municipality, Eastern Cape. Bloemfontein.

Butler, E. 2017. Palaeontological Desktop Assessment of the proposed construction of the Mangaung Gariep Water Augmentation Project. Bloemfontein.

Butler, E. 2017. Palaeontological Impact Assessment of the proposed Belvoir aggregate quarry II on portion 7 of the farm Maidenhead 169, Enoch Mgijima Municipality, division of Queenstown, Eastern Cape. Bloemfontein.

Butler, E. 2017. Palaeontological Impact Assessment of the proposed construction of the Melkspruit-Rouxville 132KV Power line. Bloemfontein.

Butler, E. 2017 Palaeontological Desktop Assessment of the proposed development of a railway siding on a portion of portion 41 of the farm Rustfontein 109 is, Govan Mbeki local municipality, Gert Sibande district municipality, Mpumalanga Province. Bloemfontein.

Butler, E. 2017. Palaeontological Impact Assessment of the proposed consolidation of the proposed Ilima Colliery in the Albert Luthuli local municipality, Gert Sibande District Municipality, Mpumalanga Province. Bloemfontein.

Butler, E. 2017. Palaeontological Desktop Assessment of the proposed extension of the Kareerand Tailings Storage Facility, associated borrow pits as well as a storm water drainage channel in the Vaal River near Stilfontein, North West Province. Bloemfontein.

Butler, E. 2017. Palaeontological Desktop Assessment of the proposed construction of a filling station and associated facilities on the Erf 6279, district municipality of John Taolo Gaetsewe District, Ga-Segonyana Local Municipality Northern Cape. Bloemfontein.

Butler, E. 2017. Palaeontological Desktop Assessment of the proposed of the Lephalale Coal and Power Project, Lephalale, Limpopo Province, Republic of South Africa. Bloemfontein.

Butler, E. 2017. Palaeontological Desktop Assessment of the proposed Overvaal Trust PV Facility, Buffelspoort, North West Province. Bloemfontein.

Butler, E. 2017. Palaeontological Impact Assessment of the proposed development of the H2 Energy Power Station and associated infrastructure on Portions 21; 22 And 23 of the farm Hartebeestspruit in the Thembisile Hani Local Municipality, Nkangala District near Kwamhlanga, Mpumalanga Province. Bloemfontein.

Butler, E. 2017. Palaeontological Impact Assessment of the proposed upgrade of the Sandriver Canal and Klippan Pump station in Welkom, Free State Province. Bloemfontein.

Butler, E. 2017. Palaeontological Impact Assessment of the proposed upgrade of the 132kv and 11kv power line into a dual circuit above ground power line feeding into the Urania substation in Welkom, Free State Province. Bloemfontein.

Butler, E. 2017. Palaeontological Desktop Assessment of the proposed Swaziland-Mozambique border patrol road and Mozambique barrier structure. Bloemfontein.

Butler, E. 2017. Palaeontological Impact Assessment of the proposed diamonds alluvial & diamonds general prospecting right application near Christiana on the remaining extent of portion 1 of the farm Kaffraria 314, registration division HO, North West Province. Bloemfontein.

Butler, E. 2017. Palaeontological Desktop Assessment for the proposed development of Wastewater Treatment Works on Hartebeesfontein, near Panbult, Mpumalanga. Bloemfontein.

Butler, E. 2017. Palaeontological Desktop Assessment for the proposed development of Wastewater Treatment Works on Rustplaas near Piet Retief, Mpumalanga. Bloemfontein.

Butler, E. 2018. Palaeontological Impact Assessment for the Proposed Landfill Site in Luckhoff, Letsemeng Local Municipality, Xhariep District, Free State. Bloemfontein.

Butler, E. 2018. Palaeontological Impact Assessment of the proposed development of the new Mutsho coal-fired power plant and associated infrastructure near Makhado, Limpopo Province. Bloemfontein.

Butler, E. 2018. Palaeontological Impact Assessment of the authorisation and amendment processes for Manangu mine near Delmas, Victor Khanye local municipality, Mpumalanga. Bloemfontein.

Butler, E. 2018. Palaeontological Desktop Assessment for the proposed Mashishing township establishment in Mashishing (Lydenburg), Mpumalanga Province. Bloemfontein.

Butler, E. 2018. Palaeontological Desktop Assessment for the Proposed Mlonzi Estate Development near Lusikisiki, Ngquza Hill Local Municipality, Eastern Cape. Bloemfontein.

Butler, E. 2018. Palaeontological Phase 1 Assessment of the proposed Swaziland-Mozambique border patrol road and Mozambique barrier structure. Bloemfontein.

Butler, E. 2018. Palaeontological Desktop Assessment for the proposed electricity expansion project and Sekgame Switching Station at the Sishen Mine, Northern Cape Province. Bloemfontein.

Butler, E. 2018. Palaeontological field assessment of the proposed construction of the Zonnebloem Switching Station (132/22kV) and two loop-in loop-out power lines (132kV) in the Mpumalanga Province. Bloemfontein.

Butler, E. 2018. Palaeontological Field Assessment for the proposed re-alignment and decommisioning of the Firham-Platrand 88kv Powerline, near Standerton, Lekwa Local Municipality, Mpumalanga province. Bloemfontein.

Butler, E. 2018. Palaeontological Desktop Assessment of the proposed Villa Rosa development In the Buffalo City Metropolitan Municipality, East London. Bloemfontein. **Butler, E. 2018.** Palaeontological field Assessment of the proposed Villa Rosa development In the Buffalo City Metropolitan Municipality, East London. Bloemfontein.

Butler, E. 2018. Palaeontological desktop assessment of the proposed Mookodi – Mahikeng 400kV line, North West Province. Bloemfontein.

Butler, E. 2018. Palaeontological Desktop Assessment for the proposed Thornhill Housing Project, Ndlambe Municipality, Port Alfred, Eastern Cape Province. Bloemfontein.

Butler, E. 2018. Palaeontological desktop assessment of the proposed housing development on portion 237 of farm Hartebeestpoort 328. Bloemfontein.

Butler, E. 2018. Palaeontological desktop assessment of the proposed New Age Chicken layer facility located on holding 75 Endicott near Springs in Gauteng. Bloemfontein.

Butler, E. 2018 Palaeontological Desktop Assessment for the development of the proposed Leslie 1 Mining Project near Leandra, Mpumalanga Province. Bloemfontein.

Butler, E. 2018. Palaeontological field assessment of the proposed development of the Wildealskloof mixed use development near Bloemfontein, Free State Province. Bloemfontein.

Butler, E. 2018. Palaeontological Field Assessment of the proposed Megamor Extension, East London. Bloemfontein

Butler, E. 2018. Palaeontological Impact Assessment of the proposed diamonds Alluvial & Diamonds General Prospecting Right Application near Christiana on the Remaining Extent of Portion 1 of the Farm Kaffraria 314, Registration Division HO, North West Province. Bloemfontein.

Butler, E. 2018. Palaeontological Impact Assessment of the proposed construction of a new 11kV (1.3km) Power Line to supply electricity to a cell tower on farm 215 near Delportshoop in the Northern Cape. Bloemfontein.

Butler, E. 2018. Palaeontological Field Assessment of the proposed construction of a new 22 kV single wood pole structure power line to the proposed MTN tower, near Britstown, Northern Cape Province. Bloemfontein.

Butler, E. 2018. Palaeontological Exemption Letter for the proposed reclamation and reprocessing of the City Deep Dumps in Johannesburg, Gauteng Province. Bloemfontein.

Butler, E. 2018. Palaeontological Exemption letter for the proposed reclamation and reprocessing of the City Deep Dumps and Rooikraal Tailings Facility in Johannesburg, Gauteng Province. Bloemfontein.

Butler, E. 2018. Proposed Kalabasfontein Mine Extension project, near Bethal, Govan Mbeki District Municipality, Mpumalanga. Bloemfontein.

Butler, E. 2018. Palaeontological Desktop Assessment for the development of the proposed Leslie 1 Mining Project near Leandra, Mpumalanga Province. Bloemfontein.

Butler, E. 2018. Palaeontological Desktop Assessment of the proposed Mookodi – Mahikeng 400kV Line, North West Province. Bloemfontein.

Butler, E. 2018. Environmental Impact Assessment (EIA) for the Proposed 325mw Rondekop Wind Energy Facility between Matjiesfontein And Sutherland In The Northern Cape Province.

Butler, E. 2018. Palaeontological Impact Assessment of the proposed construction of the Tooverberg Wind Energy Facility, and associated grid connection near Touws River in the Western Cape Province. Bloemfontein.

Butler, E. 2018. Palaeontological impact assessment of the proposed Kalabasfontein Mining Right Application, near Bethal, Mpumalanga.

Butler, E., 2019. Palaeontological Desktop Assessment of the proposed Westrand Strengthening Project Phase II.

Butler, E., 2019. Palaeontological Field Assessment for the proposed Sirius 3 Photovoltaic Solar Energy Facility near Upington, Northern Cape Province

Butler, E., 2019. Palaeontological Field Assessment for the proposed Sirius 4 Photovoltaic Solar Energy Facility near Upington, Northern Cape Province

Butler, E., 2019. Palaeontological Field Assessement for Heuningspruit PV 1 Solar Energy Facility near Koppies, Ngwathe Local Municipality, Free State Province.

Butler, E., 2019. Palaeontological Field Assessment for the Moeding Solar Grid Connection, North West Province.

Butler, E., 2019. Recommended Exemption from further Palaeontological studies for the Proposed Agricultural Development on Farms 1763, 2372 And 2363, Kakamas South Settlement, Kai! Garib Municipality, Mgcawu District Municipality, Northern Cape Province.

Butler, E., 2019. Recommended Exemption from further Palaeontological studies: of Proposed Agricultural Development, Plot 1178, Kakamas South Settlement, Kai! Garib Municipality

Butler, E., 2019. Palaeontological Desktop Assessment for the Proposed Waste Rock Dump Project at Tshipi Borwa Mine, near Hotazel, Northern Cape Province:

Butler, E., 2019. Palaeontological Exemption Letter for the proposed DMS Upgrade Project at the Sishen Mine, Gamagara Local Municipality, Northern Cape Province

Butler, E., 2019. Palaeontological Desktop Assessment of the proposed Integrated Environmental Authorisation process for the proposed Der Brochen Amendment project, near Groblershoop, Limpopo

Butler, E., **2019.** Palaeontological Desktop Assessment of the proposed updated Environmental Management Programme (EMPr) for the Assmang (Pty) Ltd Black Rock Mining Operations, Hotazel, Northern Cape

Butler, E., 2019. Palaeontological Desktop Assessment of the proposed Kriel Power Station Lime Plant Upgrade, Mpumalanga Province

Butler, E., 2019. Palaeontological Impact Assessment for the proposed Kangala Extension Project Near Delmas, Mpumalanga Province.

Butler, E., 2019. Palaeontological Desktop Assessment for the proposed construction of an iron/steel smelter at the Botshabelo Industrial area within the Mangaung Metropolitan Municipality, Free State Province.

Butler, E., 2019. Recommended Exemption from further Palaeontological studies for the proposed agricultural development on farms 1763, 2372 and 2363, Kakamas South settlement, Kai! Garib Municipality, Mgcawu District Municipality, Northern Cape Province.

Butler, E., 2019. Recommended Exemption from further Palaeontological Studies for Proposed formalisation of Gamakor and Noodkamp low cost Housing Development, Keimoes, Gordonia Rd, Kai !Garib Local Municipality, ZF Mgcawu District Municipality, Northern Cape Province.

Butler, E., 2019. Recommended Exemption from further Palaeontological Studies for proposed formalisation of Blaauwskop Low Cost Housing Development, Kenhardt Road, Kai !Garib Local Municipality, ZF Mgcawu District Municipality, Northern Cape Province.

Butler, E., 2019. Palaeontological Desktop Assessment of the proposed mining permit application for the removal of diamonds alluvial and diamonds kimberlite near Windsorton on a certain portion of Farm Zoelen's Laagte 158, Registration Division: Barkly Wes, Northern Cape Province.

Butler, E., 2019. Palaeontological Desktop Assessment of the proposed Vedanta Housing Development, Pella Mission 39, Khâi-Ma Local Municipality, Namakwa District Municipality, Northern Cape.

Butler, E., 2019. Palaeontological Desktop Assessment for The Proposed 920 Kwp Groenheuwel Solar Plant Near Augrabies, Northern Cape Province

Butler, E., 2019. Palaeontological Desktop Assessment for the establishment of a Super Fines Storage Facility at Amandelbult Mine, Near Thabazimbi, Limpopo Province

Butler, E., 2019. Palaeontological Impact Assessment for the proposed Sace Lifex Project, Near Emalahleni, Mpumalanga Province

Butler, E., 2019. Palaeontological Desktop Assessment for the proposed Rehau Fort Jackson Warehouse Extension, East London

Butler, E., 2019. Palaeontological Desktop Assessment for the proposed Environmental Authorisation Amendment for moving 3 Km Of the Merensky-Kameni 132KV Powerline

Butler, E., 2019. Palaeontological Impact Assessment for the proposed Umsobomvu Solar PV Energy Facilities, Northern and Eastern Cape

Butler, E., 2019. Palaeontological Desktop Assessment for six proposed Black Mountain Mining Prospecting Right Applications, without Bulk Sampling, in the Northern Cape.

Butler, E., 2019. Palaeontological field Assessment of the Filling Station (Rietvlei Extension 6) on the Remaining Portion of Portion 1 of the Farm Witkoppies 393JR east of the Rietvleidam Nature Reserve, City of Tshwane, Gauteng

Butler, E., 2019. Palaeontological Desktop Assessment Of The Proposed Upgrade Of The Vaal Gamagara Regional Water Supply Scheme: Phase 2 And Groundwater Abstraction

Butler, E., 2019. Palaeontological Desktop Assessment Of The Expansion Of The Jan Kempdorp Cemetry On Portion 43 Of Farm Guldenskat 36-Hn, Northern Cape Province

Butler, E., 2019. Palaeontological Desktop Assessment of the Proposed Residential Development On Portion 42 Of Farm Geldunskat No 36 In Jan Kempdorp, Phokwane Local Municipality, Northern Cape Province

Butler, E., 2019. Palaeontological Impact Assessment of the proposed new Township Development, Lethabo Park, on Remainder of Farm Roodepan No 70, Erf 17725 And Erf 15089, Roodepan Kimberley, Sol Plaatjies Local Municipality, Frances Baard District Municipality, Northern Cape

Butler, E., 2019. Palaeontological Protocol for Finds for the proposed 16m WH Battery Storage System in Steinkopf, Northern Cape Province

Butler, E., 2019. Palaeontological Exemption Letter of the proposed 4.5WH Battery Storage System near Midway-Pofadder, Northern Cape Province

Butler, E., 2019. Palaeontological Exemption Letter of the proposed 2.5ml Process Water Reservoir at Gloria Mine, Black Rock, Hotazel, Northern Cape

Butler, E., 2019. Palaeontological Desktop Assessment for the Establishment of a Super Fines Storage Facility at Gloria Mine, Black Rock Mine Operations, Hotazel, Northern Cape:

Butler, E., 2019. Palaeontological Desktop Assessment for the Proposed New Railway Bridge, and Rail Line Between Hotazel And The Gloria Mine, Northern Cape Province

Butler, E., 2019. Palaeontological Exemption Letter Of The Proposed Mixed Use Commercial Development On Portion 17 Of Farm Boegoeberg Settlement Number 48, !Kheis Local Municipality In The Northern Cape Province

Butler, E., 2019. Palaeontological Desktop Assessment of the Proposed Diamond Mining Permit Application Near Kimberley, Sol Plaatjies Municipality, Northern Cape Province

Butler, E., 2019. Palaeontological Desktop Assessment of the Proposed Diamonds (Alluvial, General & In Kimberlite) Prospecting Right Application near Postmasburg, Registration Division; Hay, Northern Cape Province

Butler, E., 2019. Palaeontological Desktop Assessment of the proposed diamonds (alluvial, general & in kimberlite) prospecting right application near Kimberley, Northern Cape Province.

Butler, E., 2019. Palaeontological Phase 1 Impact Assessment of the proposed upgrade of the Vaal Gamagara regional water supply scheme: Phase 2 and groundwater abstraction

Butler, E., 2019. Palaeontological Desktop Assessment of the proposed seepage interception drains at Duvha Power Station, Emalahleni Municipality, Mpumalanga Province

Butler, E., 2019. Palaeontological Desktop Assessment letter for the Proposed PV Solar Facility at the Heineken Sedibeng Brewery, near Vereeniging, Gauteng.

Butler, E., 2019. Palaeontological Phase 1 Assessment letter for the Proposed PV Solar Facility at the Heineken Sedibeng Brewery, near Vereeniging, Gauteng.

Butler, E., 2019. Palaeontological field Assessment for the Proposed Upgrade of the Kolomela Mining Operations, Tsantsabane Local Municipality, Siyanda District Municipality, Northern Cape Province, Northern Cape

Butler, E., 2019. Palaeontological Desktop Assessment of the proposed feldspar prospecting rights and mining application on portion 4 and 5 of the farm Rozynen 104, Kakamas South, Kai! Garib Municipality, Zf Mgcawu District Municipality, Northern Cape

Butler, E., 2019. Palaeontological Phase 1 Field Assessment of the proposed Summerpride Residential Development and Associated Infrastructure on Erf 107, Buffalo City Municipality, East London.

Butler, E., 2019. Palaeontological Desktop Impact Assessment for the proposed re-commission of the Old Balgray Colliery near Dundee, Kwazulu Natal.

Butler, E., 2019. Palaeontological Phase 1 Impact Assessment for the Proposed Re-Commission of the Old Balgray Colliery near Dundee, Kwazulu Nata.I

Butler, E., 2019. Palaeontological Desktop Assessment for the Proposed Environmental Authorisation and Amendment Processes for Elandsfontein Colliery.

Butler, E., 2019. Palaeontological Impact Assessment and Protocol for Finds of a Proposed New Quarry on Portion 9 (of 6) of the farm Mimosa Glen 885, Bloemfontein, Free State Province

Butler, E., 2019. Palaeontological Impact Assessment and Protocol for Finds of a proposed development on Portion 9 and 10 of the Farm Mimosa Glen 885, Bloemfontein, Free State Province

Butler, E., 2019. Palaeontological Exemption Letter for the proposed residential development on the Remainder of Portion 1 of the Farm Strathearn 2154 in the Magisterial District of Bloemfontein, Free State

Butler, E., 2019. Palaeontological Field Assessment for the Proposed Nigel Gas Transmission Pipeline Project in the Nigel Area of the Ekurhuleni Metropolitan Municipality, Gauteng Province

Butler, E., 2019. Palaeontological Desktop Assessment for five Proposed Black Mountain Mining Prospecting Right Applications, Without Bulk Sampling, in the Northern Cape.

Butler, E. 2019. Palaeontological Desktop Assessment for the Proposed Environmental Authorisation and an Integrated Water Use Licence Application for the Reclamation of the Marievale Tailings Storage Facilities, Ekurhuleni Metropolitan Municipality - Gauteng Province.

Butler, E., 2019. Palaeontological Impact Assessment for the Proposed Sace Lifex Project, near Emalahleni, Mpumalanga Province.

Butler, E., 2019. Palaeontological Desktop Assessment for the proposed Golfview Colliery near Ermelo, Msukaligwa Local Municipality, Mpumalanga Province

Butler, E., 2019. Palaeontological Desktop Assessment for the Proposed Kangra Maquasa Block C Mining development near Piet Retief, in the Mkhondo Local Municipality within the Gert Sibande District Municipality

Butler, E., 2019. Palaeontological Desktop Assessment for the Proposed Amendment of the Kusipongo Underground and Opencast Coal Mine in Support of an Environmental Authorization and Waste Management License Application.

Butler, E., 2019. Palaeontological Exemption Letter of the Proposed Mamatwan Mine Section 24g Rectification Application, near Hotazel, Northern Cape Province

Butler, E., 2020. Palaeontological Field Assessment for the Proposed Environmental Authorisation and Amendment Processes for Elandsfontein Colliery

Butler, E., 2020. Palaeontological Desktop Assessment for the Proposed Extension of the South African Nuclear Energy Corporation (Necsa) Pipe Storage Facility, Madibeng Local Municipality, North West Province

Butler, E., 2020. Palaeontological Field Assessment for the Proposed Piggery on Portion 46 of the Farm Brakkefontien 416, Within the Nelson Mandela Bay Municipality, Eastern Cape

Butler, E., 2020. Palaeontological field Assessment for the proposed Rietfontein Housing Project as part of the Rapid Land Release Programme, Gauteng Province Department of Human Settlements, City of Johannesburg Metropolitan Municipality

Butler, E., 2020. Palaeontological Desktop Assessment for the Proposed Choje Wind Farm between Grahamstown and Somerset East, Eastern Cape

Butler, E., 2020. Palaeontological Desktop Assessment of the Proposed Prospecting Right Application for the Prospecting of Diamonds (Alluvial, General & In Kimberlite), Combined with A Waste License Application, Registration Division: Gordonia And Kenhardt, Northern Cape Province

Butler, E., 2020. Palaeontological Impact Assessment for the Proposed Clayville Truck Yard, Ablution Blocks and Wash Bay to be Situated on Portion 55 And 56 Of Erf 1015, Clayville X11, Ekurhuleni Metropolitan Municipality, Gauteng Province

Butler, E., 2020. Palaeontological Desktop Assessment for the Proposed Hartebeesthoek Residential Development

Butler, E., 2020. Palaeontological Desktop Assessment for the Proposed Mooiplaats Educational Facility, Gauteng Province

Butler, E., 2020. Palaeontological Impact Assessment for the Proposed Monument Park Student Housing Establishment

Butler, E., 2020. Palaeontological Field Assessment for the Proposed Standerton X10 Residential and Mixed-Use Developments, Lekwa Local Municipality Standerton, Mpumalanga Province

Butler, E., 2020. Palaeontological Field Assessment for the Rezoning and Subdivision of Portion 6 Of Farm 743, East London

Butler, E., 2020. Palaeontological Field Assessment for the Proposed Matla Power Station Reverse Osmosis Plant, Mpumalanga Province

Butler, E., 2020. Palaeontological Desktop Assessment of the Proposed Prospecting Right Application Without Bulk Sampling for the Prospecting of Diamonds Alluvial near Bloemhof on Portion 3 (Portion 1) of the Farm Boschpan 339, the Remaining Extent of Portion 8 (Portion 1), Portion 9 (Portion 1) and Portion 10 (Portion 1) and Portion 17 (Portion 1) of the Farm Panfontein 270, Registration Division: Ho, North West Province

Butler, E., 2020. Palaeontological Desktop Assessment of the Proposed Prospecting Right Application Combined with a Waste Licence Application for the Prospecting of Diamonds Alluvial, Diamonds General and Diamonds near Wolmaransstad on the Remaining Extent, Portion 7 and Portion 8 Of Farm Rooibult 152, Registration Division: HO, North West Province.

Butler, E., 2020. Palaeontological Desktop Assessment of the Proposed Prospecting Right Application With Bulk Sampling combined with a Waste Licence Application for the Prospecting of Diamonds Alluvial (Da), Diamonds General (D), Diamonds (Dia) and Diamonds In Kimberlite (Dk) near Prieska On Portion 7, a certain Portion of the Remaining Extent of Portion 9 (Wouter), Portion 11 (De Hoek), Portion 14 (Stofdraai) (Portion of Portion 4), the Remaining Extent of Portion 16 (Portion Of Portion 9) (Wouter) and the Remaining Extent of Portion 18 (Portion of Portion 10) of the Farm Lanyon Vale 376, Registration Division: Hay, Northern Cape

Butler, E., 2020. Palaeontological Desktop Assessment of the Proposed Prospecting Right Area and Mining Permit Area near Ritchie on the Remaining Extent of Portion 3 (Anna's Hoop) of the Farm Zandheuvel 144, Registration Division: Kimberley, Northern Cape Province

Butler, E., 2020. Palaeontological Desktop Assessment of the Proposed Okapi Diamonds (Pty) Ltd Mining Right of Diamonds Alluvial (Da) & Diamonds General (D) Combined with a Waste Licence Application on the Remaining Extent of Portion 9 (Wouter) of the Farm Lanyon Vale 376; Registration Division: Hay; Northern Cape Province.

Butler, E., 2020. Palaeontological Field Assessment of the Proposed Prospecting Right Application for the Prospecting of Diamonds (Alluvial & General) between Douglas and Prieska on Portion 12, Remaining Extent of Portion 29 (Portion Of Portion 13) and Portion 31 (Portion Of Portion 29) on the Farm Reads Drift 74, Registration Division; Herbert, Northern Cape Province

Butler, E., 2020. Palaeontological Desktop Assessment for the Proposed Mining Permit Application Combined with a Waste License Application for the Mining of Diamonds (Alluvial) Near Schweitzer-Reneke on a certain Portion of Portion 12 (Ptn of Ptn 7) of the Farm Doornhoek 165, Registration Division: HO, North West Province

Butler, E., 2020. Palaeontological Desktop Assessment for Black Mountain Koa South Prospecting Right Application, Without Bulk Sampling, in the Northern Cape.

Butler, E., 2020. Palaeontological Impact Assessment of the Proposed AA Bakery Expansion, Sedibeng District Municipality, Gauteng.

Butler, E., 2020. Palaeontological Desktop Assessment for the Proposed Boegoeberg Township Expansion,! Kheis Local Municipality, ZF Mgcawu District Municipality, Northern Cape Province.

Butler, E., 2020. Palaeontological Desktop Assessment for the Proposed Gariep Township Expansion, !Kheis Local Municipality, ZF Mgcawu District Municipality, Northern Cape Province.

Butler, E., 2020. Palaeontological Desktop Assessment for the Proposed Groblershoop Township Expansion, !Kheis Local Municipality, Zf Mgcawu District Municipality, Northern Cape Province.

Butler, E., 2020. Palaeontological Desktop Assessment for the Proposed Grootdrink Township Expansion, !Kheis Local Municipality, ZF Mgcawu District Municipality, Northern Cape Province

Butler, E., 2020. Palaeontological Exemption Letter for the Proposed Opwag Township Expansion,! Kheis Local Municipality, ZF Mgcawu District Municipality, Northern Cape Province

Butler, E., 2020. Palaeontological Exemption Letter for the Proposed Topline Township Expansion, !Kheis Local Municipality, ZF Mgcawu District Municipality, Northern Cape Province

Butler, E., 2020. Palaeontological Desktop Assessment for the Proposed Wegdraai Township Expansion, !Kheis Local Municipality, Zf Mgcawu District Municipality, Northern Cape Province

Butler, E., 2020. Palaeontological field Assessment for the Proposed Establishment of an Emulsion Plant on Erf 1559, Hardustria, Harrismith, Free State.

Butler. 2020. Part 2 Environmental Authorisation (EA) Amendment Process for the Kudusberg Wind Energy Facility (WEF) near Sutherland, Western and Northern Cape Provinces- Palaeontological Impact Assessment

Butler, E., 2020. Proposed Construction and Operation of the Battery Energy Storage System (BESS) and Associated Infrastructure and inclusion of Additional Listed Activities for the Authorised Droogfontein 3 Solar Photovoltaic (PV) Energy Facility Located near Kimberley in the Sol Plaatje Local Municipality, Francis Baard District Municipality, in the Northern Cape Province of South Africa.

Butler, E., 2020. Palaeontological Impact Assessment for the Proposed Development of a Cluster of Renewable Energy Facilities between Somerset East and Grahamstown in the Eastern Cape

Butler, E., 2021. Palaeontological Desktop Assessment for the Proposed Amaoti Secondary School, Pinetown, Ethekwini Metropolitan Municipality Kwazulu Natal

Butler, E., 2021. Palaeontological Impact Assessment for the Proposed an Inland Diesel Depot, Transportation Pipeline and Associated Infrastructure on Portion 5 of the Farm Franshoek No. 1861, Swinburne, Free State Province

Butler, E., 2021. Palaeontological Impact Assessment for the proposed erosion control gabion installation at Alpine Heath Resort on the farm Akkerman No 5679 in the Bergville district Kwazulu-Natal.

Butler, E., 2021. Palaeontological Impact Assessment for the proposed Doornkloof Residential development on portion 712 of the farm Doornkloof 391 Jr, City of Tshwane Metropolitan Municipality in Gauteng, South Africa.

Butler, E., 2021. Palaeontological Desktop Assessment For The Proposed Expansion Of The Square *Kilometre* Array (SKA) Meerkat Project, on the Farms Mey's Dam RE/68, Brak Puts RE /66, Swartfontein RE /496 & Swartfontein 2/496, in the Kareeberg Local Municipality, Pixley Ka

Seme District Municipality, and the Farms Los Berg 1/73 & Groot Paardekloof RE /74, in the Karoo Hoogland Local Municipality, Namakwa District Municipality, Northern Cape Province

Butler, E., 2021. Palaeontological Desktop Assessment for De Beers Consolidated Mines: Proposed Drilling on Portion 6 of Scholtzfontein 165 and Farm Arnotsdale 175, Herbert District in the Northern Cape.

Butler, E., 2021. Palaeontological Desktop Assessment for De Beers Consolidated Mines: Proposed Drilling on the Remaining Extent of Biessie Laagte 96, and Portion 2 and 6 of Aasvogel Pan 141, Near Hopetown in the Northern Cape.

Butler, E., 2021. Palaeontological Desktop Assessment for De Beers Consolidated Mines: Proposed Drilling in the North West Province: on Portions 7 (RE) (Of Portion 3), 11, 12 (of Portion 3), 34 (of Portion 30), 35 (of Portion 7) of the Farm Holfontein 147 IO and Portions 1, 2 and the RE) of the Farm Kareeboschbult 76 Ip and Portions 1, 2, 4, 5, 6, (of Portion 3), 7 (of Portion 3), 13, 14, and the Re of the farm Oppaslaagte 100i P and portions 25 (of Portion 24) and 30 of the farm Slypsteen 102 IP.

CONFERENCE CONTRIBUTIONS

NATIONAL

PRESENTATION

Butler, E., Botha-Brink, J., and F. Abdala. A new gorgonopsian from the uppermost *Dicynodon Assemblage Zone*, Karoo Basin of South Africa.18 the Biennial conference of the PSSA 2014.Wits, Johannesburg, South Africa.

INTERNATIONAL

Attended the Society of Vertebrate Palaeontology 73th Conference in Los Angeles, America. October 2012.

CONFERENCES: POSTER PRESENTATION

NATIONAL

- Butler, E., and J. Botha-Brink. Cranial skeleton of *Galesaurus planiceps*, implications for biology and lifestyle. University of the Free State Seminar Day, Bloemfontein. South Africa. November 2007.
- Butler, E., and J. Botha-Brink. Postcranial skeleton of *Galesaurus planiceps*, implications for biology and lifestyle.14th Conference of the PSSA, Matjesfontein, South Africa. September 2008:
- Butler, E., and J. Botha-Brink. The biology of the South African non-mammaliaform cynodont *Galesaurus planiceps*.15th Conference of the PSSA, Howick, South Africa. August 2008.

INTERNATIONAL VISITS

Natural History Museum, London

July 2008

Paleontological Institute, Russian Academy of Science, Moscow

November 2014