SCREENING REPORT FOR AN ENVIRONMENTAL AUTHORIZATION OR FOR A PART TWO AMENDMENT OF AN ENVIRONMENTAL AUTHORISATION AS REQUIRED BY THE 2014 EIA REGULATIONS – PROPOSED SITE ENVIRONMENTAL SENSITIVITY

EIA Reference number:

Project name: Upilanga Solar ParkProject title: 100MW PV Sensitivity

Date screening report generated: 15/05/2020 16:01:07

Applicant: Emvelo Capital Projects (Pty) Ltd

Compiler: Savannah Environmental

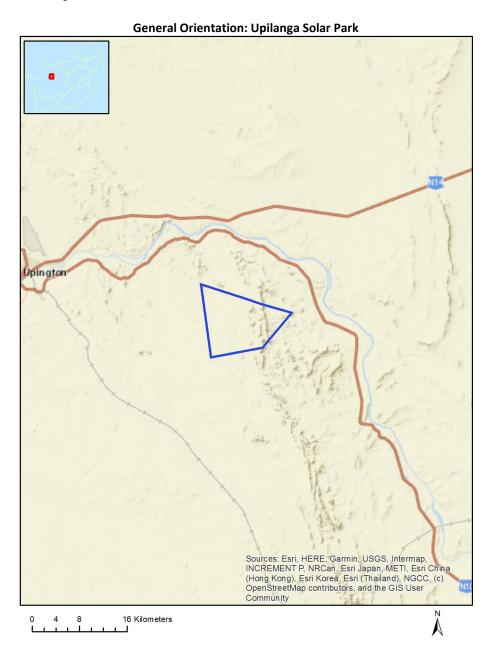
Compiler signature:

Table of Contents

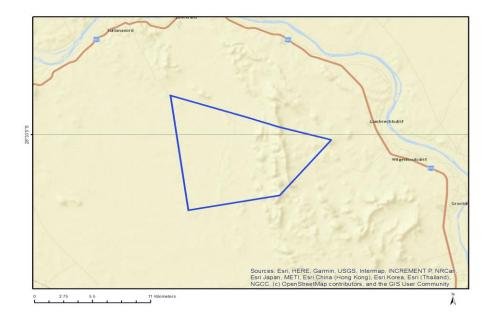
Proposed Project Location	3
Orientation map 1: General location	3
Map of proposed site and relevant area(s)	4
Cadastral details of the proposed site	4
Wind and Solar developments with an approved Environments under consideration within 30 km of the proposed area	
Environmental Management Frameworks relevant to the appl	cation5
Environmental screening results and assessment outcomes	5
Relevant development incentives, restrictions, exclusions or pro-	ohibitions6
Map indicating proposed development footprint within applicate restriction, exclusion or prohibition zones	•
Proposed Development Area Environmental Sensitivity	7
Specialist assessments identified	8
Results of the environmental sensitivity of the proposed area	10
MAP OF RELATIVE AGRICULTURE THEME SENSITIVITY	10
MAP OF RELATIVE ANIMAL SPECIES THEME SENSITIVITY	11
MAP OF RELATIVE AQUATIC BIODIVERSITY THEME SENSITIVITY	[′] 12
MAP OF RELATIVE ARCHAEOLOGICAL AND CULTURAL HERITAG	GE THEME SENSITIVITY13
MAP OF RELATIVE CIVIL AVIATION THEME SENSITIVITY	14
MAP OF RELATIVE PALEONTOLOGY THEME SENSITIVITY	15
MAP OF RELATIVE PLANT SPECIES THEME SENSITIVITY	16
MAP OF RELATIVE DEFENCE THEME SENSITIVITY	17
MAP OF RELATIVE TERRESTRIAL BIODIVERSITY THEME SENSITI	VITY 18

Proposed Project Location

Orientation map 1: General location



Map of proposed site and relevant area(s)



Cadastral details of the proposed site

Property details:

No	Farm Name	Farm/	Portion	Latitude	Longitude	Property
		Erf No				Type
1	KAROS SETTLEMENT	944	0	28°31'4.54S	21°34'22.64E	Erven
2	BOEGOEBERGNEDERSETTING	48	0	28°39'16.16S	21°45'49.16E	Farm
3	BOEGOEBERGNEDERSETTING	48	0	28°39'13.47S	21°45'48.83E	Farm
						Portion

Development footprint¹ vertices: No development footprint(s) specified.

Wind and Solar developments with an approved Environmental Authorisation or applications under consideration within 30 km of the proposed area

No	EIA Reference	Classification	Status of	Distance from proposed
	No		application	area (km)
1	14/12/16/3/3/2/619	Solar PV	Approved	10.9
2	14/12/16/3/3/2/290	Solar PV	Approved	3.3
3	12/12/20/2169	Solar PV	Approved	13.3
4	14/12/16/3/3/2/297	Solar CSP	Approved	3.3
5	14/12/16/3/3/2/291	Solar PV	Approved	3.3

¹ "development footprint", means the area within the site on which the development will take place and incudes all ancillary developments for example roads, power lines, boundary walls, paving etc. which require vegetation clearance or which will be disturbed and for which the application has been submitted.

6	14/12/16/3/3/2/639	Solar PV	Approved	10.9
7	14/12/16/3/3/2/292	Solar PV	Approved	3.3
8	14/12/16/3/3/2/618	Solar PV	Approved	10.9
9	12/12/20/2056	Solar CSP	Approved	0
10	14/12/16/3/3/2/293	Solar CSP	Approved	0
11	14/12/16/3/3/2/298	Solar CSP	Approved	3.3
12	14/12/16/3/3/2/289	Solar PV	Approved	3.3
13	14/12/16/3/3/2/614	Solar PV	Approved	11.5
14	14/12/16/3/3/2/821	Solar PV	Approved	15
15	12/12/20/2146	Solar PV	Approved	26.3
16	14/12/16/3/3/2/294	Solar CSP	Approved	0
17	14/12/16/3/3/2/296	Solar CSP	Approved	3.3

Environmental Management Frameworks relevant to the application



Environme ntal Manageme nt	LINK
Framework	
Siyanda	https://screening.environment.gov.za/ScreeningDownloads/EMF/SIYANDA_EMF_
District	REPORT 2008.doc
Municipality	
EMF	

Environmental screening results and assessment outcomes

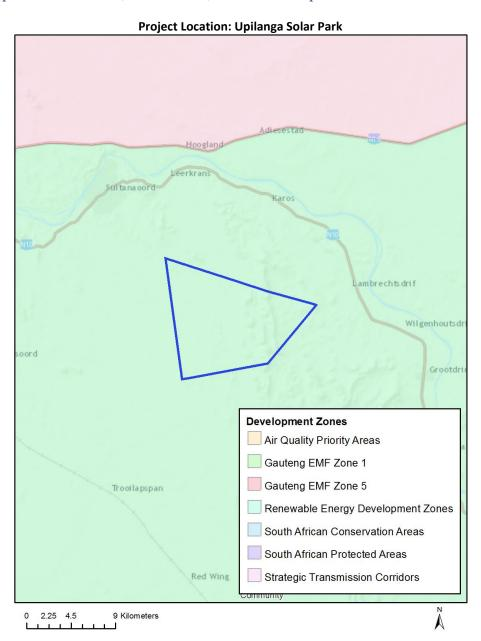
The following sections contain a summary of any development incentives, restrictions, exclusions or prohibitions that apply to the proposed development site as well as the most environmental sensitive features on the site based on the site sensitivity screening results for the application classification that was selected. The application classification selected for this report is:

Any activities within or close to a watercourse | Any activities within or close to a watercourse.

Relevant development incentives, restrictions, exclusions or prohibitions The following development incentives, restrictions, exclusions or prohibitions and their implications that apply to this site are indicated below.

Incentiv	Implication
е,	
restricti	
on or	
prohibit	
ion	
Strategic	https://screening.environment.gov.za/ScreeningDownloads/DevelopmentZones/GNR
Transmiss	350 of 13 April 2017.pdf
ion	
Corridor-	
Northern	
corridor	
Renewabl	https://screening.environment.gov.za/ScreeningDownloads/DevelopmentZones/GNR
e energy	350 of 13 April 2017.pdf
developm	
ent zones	
7-	
Upington	

Map indicating proposed development footprint within applicable development incentive, restriction, exclusion or prohibition zones



Proposed Development Area Environmental Sensitivity

The following summary of the development site environmental sensitivities is identified. Only the highest environmental sensitivity is indicated. The footprint environmental sensitivities for the proposed development footprint as identified, are indicative only and must be verified on site by a suitably qualified person before the specialist assessments identified below can be confirmed.

Theme	Very High sensitivity	High sensitivity	Medium sensitivity	Low sensitivity
Agriculture Theme			Χ	
Animal Species Theme				Χ

Page 7 of 18

<u>Disclaimer applies</u>
15/05/2020

Aquatic Biodiversity Theme	Х			
Archaeological and Cultural			Χ	
Heritage Theme				
Civil Aviation Theme				Χ
Paleontology Theme		Х		
Plant Species Theme			Χ	
Defence Theme			Х	
Terrestrial Biodiversity Theme	X			

Specialist assessments identified

Based on the selected classification, and the environmental sensitivities of the proposed development footprint, the following list of specialist assessments have been identified for inclusion in the assessment report. It is the responsibility of the EAP to confirm this list and to motivate in the assessment report, the reason for not including any of the identified specialist study including the provision of photographic evidence of the site situation.

N 0	Specia list assess	Assessment Protocol
	ment	
1	Landsca pe/Visu al Impact Assessm ent	https://screening.environment.gov.za/ScreeningDownloads/AssessmentProtocols /DraftGazetted General Requirement Assessment Protocols.pdf
2	Archaeo logical and Cultural Heritage Impact Assessm ent	https://screening.environment.gov.za/ScreeningDownloads/AssessmentProtocols /DraftGazetted General Requirement Assessment Protocols.pdf
3	Palaeon tology Impact Assessm ent	https://screening.environment.gov.za/ScreeningDownloads/AssessmentProtocols/ /DraftGazetted General Requirement Assessment Protocols.pdf
4	Terrestri al Biodiver sity Impact Assessm ent	https://screening.environment.gov.za/ScreeningDownloads/AssessmentProtocols /DraftGazetted Terrestrial Biodiversity Assessment Protocols.pdf
5	Aquatic Biodiver sity Impact Assessm ent	https://screening.environment.gov.za/ScreeningDownloads/AssessmentProtocols /DraftGazetted Aquatic Biodiversity Assessment.pdf
6	Hydrolo gy Assessm ent	https://screening.environment.gov.za/ScreeningDownloads/AssessmentProtocols /DraftGazetted General Requirement Assessment Protocols.pdf
7	Socio- Economi	https://screening.environment.gov.za/ScreeningDownloads/AssessmentProtocols

Page 8 of 18

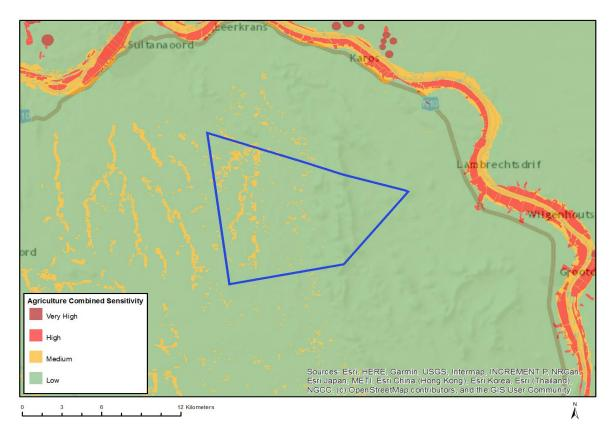
<u>Disclaimer applies</u>
15/05/2020

	c Assessm ent	/DraftGazetted_General_Requirement_Assessment_Protocols.pdf
8	Plant Species Assessm ent	https://screening.environment.gov.za/ScreeningDownloads/AssessmentProtocols /DraftGazetted General Requirement Assessment Protocols.pdf
9	Animal Species Assessm ent	https://screening.environment.gov.za/ScreeningDownloads/AssessmentProtocols /DraftGazetted_General_Requirement_Assessment_Protocols.pdf

Results of the environmental sensitivity of the proposed area.

The following section represents the results of the screening for environmental sensitivity of the proposed site for relevant environmental themes associated with the project classification. It is the duty of the EAP to ensure that the environmental themes provided by the screening tool are comprehensive and complete for the project. Refer to the disclaimer.

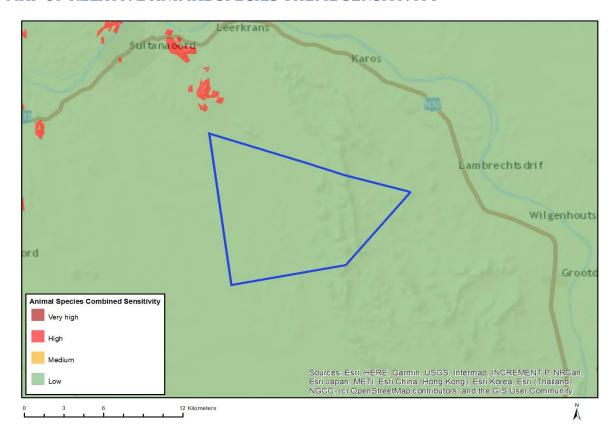
MAP OF RELATIVE AGRICULTURE THEME SENSITIVITY



Very High sensitivity	High sensitivity	Medium sensitivity	Low sensitivity
		X	

Sensitivity	Feature(s)
Low	Land capability;01. Very low/02. Very low/03. Low-Very low/04. Low-Very low/05. Low
Medium	Land capability;06. Low-Moderate/07. Low-Moderate/08. Moderate

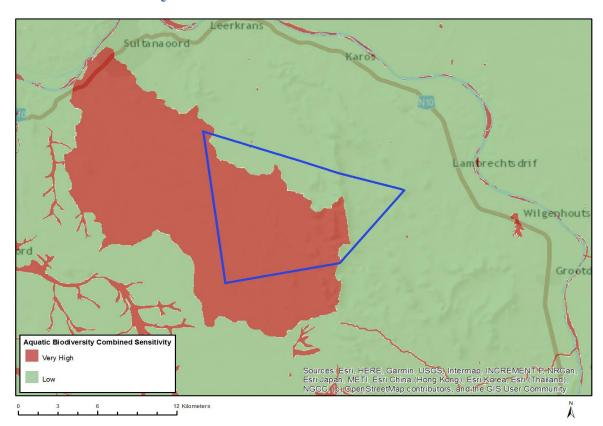
MAP OF RELATIVE ANIMAL SPECIES THEME SENSITIVITY



Very High sensitivity	High sensitivity	Medium sensitivity	Low sensitivity
			X

Sensitivity	Feature(s)
Low	Low sensitivity

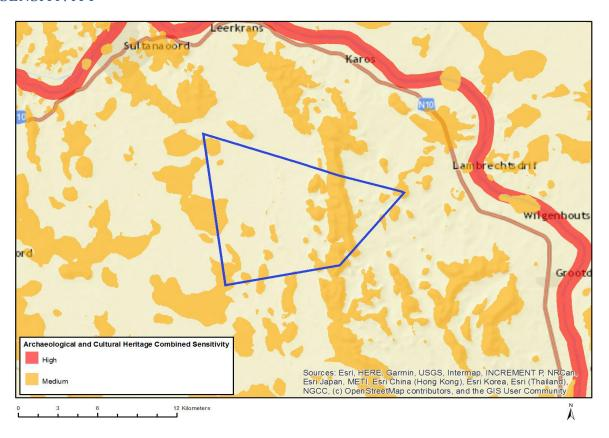
MAP OF RELATIVE AQUATIC BIODIVERSITY THEME SENSITIVITY



Very High sensitivity	High sensitivity	Medium sensitivity	Low sensitivity
Х			

Sensitivity	Feature(s)
Low	Low sensitivity
Very High	Wetlands and Estuaries
Very High	Freshwater ecosystem priority area quinary catchments

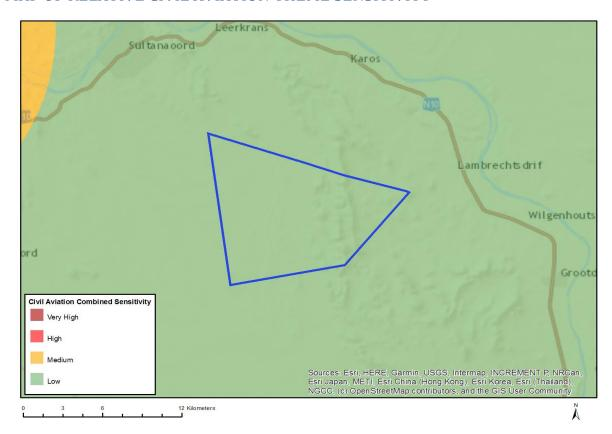
MAP OF RELATIVE ARCHAEOLOGICAL AND CULTURAL HERITAGE THEME SENSITIVITY



Very High sensitivity	High sensitivity	Medium sensitivity	Low sensitivity
		X	

Sensitivity	Feature(s)
Medium	Mountain or ridge

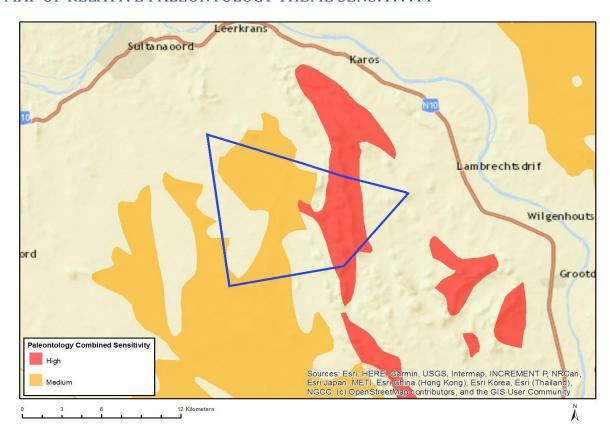
MAP OF RELATIVE CIVIL AVIATION THEME SENSITIVITY



Very High sensitivity	High sensitivity	Medium sensitivity	Low sensitivity
			X

Sensitivity	Feature(s)
Low	Low sensitivity

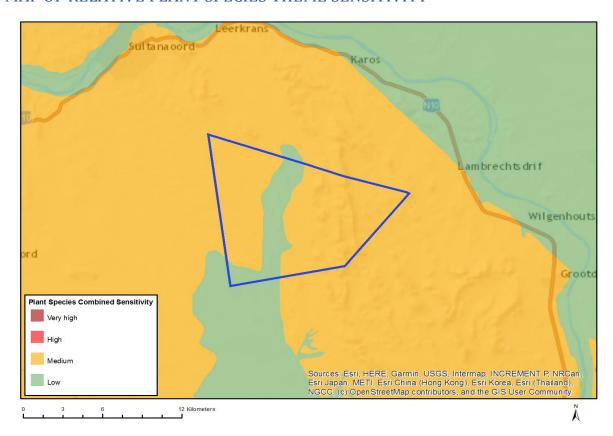
MAP OF RELATIVE PALEONTOLOGY THEME SENSITIVITY



Very High sensitivity	High sensitivity	Medium sensitivity	Low sensitivity
	Χ		

Sensitivity	Feature(s)
High	Rock units with a high paleontological sensitivity
Medium	Rock units with a medium paleontological sensitivity

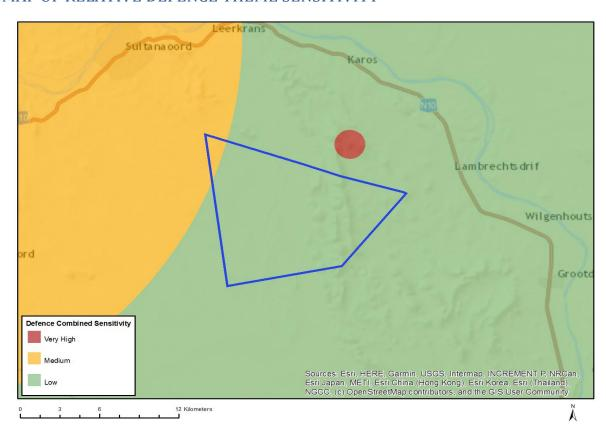
MAP OF RELATIVE PLANT SPECIES THEME SENSITIVITY



Very High sensitivity	High sensitivity	Medium sensitivity	Low sensitivity
		Х	

Sensitivity	Feature(s)
Low	Low sensitivity
Medium	Sensitive species 44

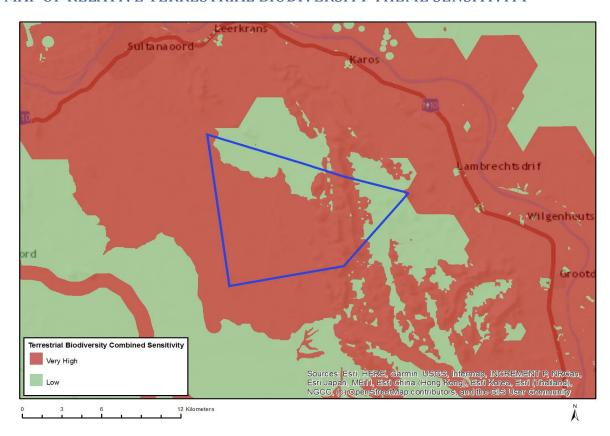
MAP OF RELATIVE DEFENCE THEME SENSITIVITY



Very High sensitivity	High sensitivity	Medium sensitivity	Low sensitivity
		Χ	

Sensitivity	Feature(s)	
Low	Low sensitivity	
Medium	Defence Site	

MAP OF RELATIVE TERRESTRIAL BIODIVERSITY THEME SENSITIVITY



Very High sensitivity	High sensitivity	Medium sensitivity	Low sensitivity
Х			

Sensitivity	Feature(s)
Low	Low sensitivity
Very High	Ecological Support Area
Very High	Freshwater ecosystem priority area quinary catchments

SCREENING REPORT FOR AN ENVIRONMENTAL AUTHORIZATION OR FOR A PART TWO AMENDMENT OF AN ENVIRONMENTAL AUTHORISATION AS REQUIRED BY THE 2014 EIA REGULATIONS – PROPOSED SITE ENVIRONMENTAL SENSITIVITY

EIA Reference number: TBC Project name: Upilanga PV1

Project title: Upilanga PV1 and Associated Infrastructure **Date screening report generated:** 02/07/2020 15:01:08

Applicant: Emvelo Capital Projects (Pty) Ltd **Compiler:** Savannah Environmental (Pty) Ltd

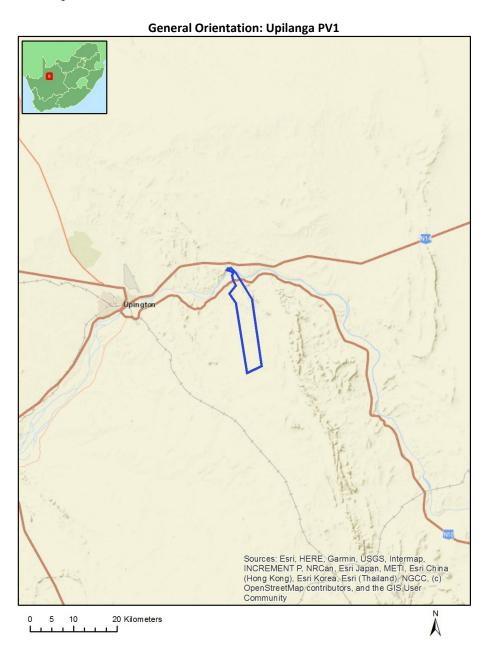
Compiler signature:

Table of Contents

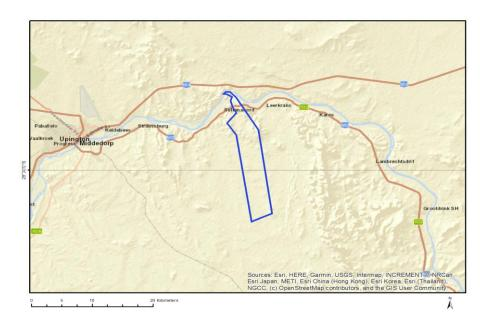
Proposed Project Location	3
Orientation map 1: General location	3
Map of proposed site and relevant area(s)	4
Cadastral details of the proposed site	4
Wind and Solar developments with an approved Environmental Authorisation or applications under consideration within 30 km of the proposed area	5
Environmental Management Frameworks relevant to the application	6
Environmental screening results and assessment outcomes	6
Relevant development incentives, restrictions, exclusions or prohibitions	6
Map indicating proposed development footprint within applicable development incentive, restriction, exclusion or prohibition zones	7
Proposed Development Area Environmental Sensitivity	8
Specialist assessments identified	8
Results of the environmental sensitivity of the proposed area	10
MAP OF RELATIVE AGRICULTURE THEME SENSITIVITY	10
MAP OF RELATIVE ANIMAL SPECIES THEME SENSITIVITY	11
MAP OF RELATIVE AQUATIC BIODIVERSITY THEME SENSITIVITY	12
MAP OF RELATIVE ARCHAEOLOGICAL AND CULTURAL HERITAGE THEME SENSITIVITY	13
MAP OF RELATIVE AVIAN THEME SENSITIVITY	14
MAP OF RELATIVE BATS THEME SENSITIVITY	15
MAP OF RELATIVE CIVIL AVIATION (SOLAR PV) THEME SENSITIVITY	16
MAP OF RELATIVE DEFENCE THEME SENSITIVITY	17
MAP OF RELATIVE LANDSCAPE (SOLAR) THEME SENSITIVITY	18
MAP OF RELATIVE PALEONTOLOGY THEME SENSITIVITY	19
MAP OF RELATIVE PLANT SPECIES THEME SENSITIVITY	20
MAP OF RELATIVE RFI THEME SENSITIVITY	21
MAP OF RELATIVE TERRESTRIAL BIODIVERSITY THEME SENSITIVITY	22

Proposed Project Location

Orientation map 1: General location



Map of proposed site and relevant area(s)



Cadastral details of the proposed site

Property details:

No	Farm Name	Farm/	Portion	Latitude	Longitude	Property
		Erf No				Туре
1	KAROS SETTLEMENT	90	0	28°23'37.19S	21°28'47.61E	Erven
2	KAROS SETTLEMENT	92	0	28°23'20.43S	21°27'52.35E	Erven
3	KAROS SETTLEMENT	106	0	28°23'41.58S	21°28'14.67E	Erven
4	KAROS SETTLEMENT	91	0	28°23'30.38S	21°28'40.16E	Erven
5	KAROS SETTLEMENT	104	0	28°23'33.6S	21°28'20.3E	Erven
6	KAROS SETTLEMENT	105	0	28°23'38.77S	21°28'21.37E	Erven
7	KAROS SETTLEMENT	680	0	28°23'44.93S	21°28'49.78E	Erven
8	KAROS SETTLEMENT	870	0	28°24'0.55S	21°28'13.41E	Erven
9	KAROS SETTLEMENT	925	0	28°25'17.21S	21°28'5.39E	Erven
10	KAROS SETTLEMENT	444	0	28°23'51.39S	21°28'10.92E	Erven
11	KAROS SETTLEMENT	445	0	28°23'12.63S	21°31'58.69E	Erven
12	KAROS SETTLEMENT	866	0	28°23'30.51S	21°28'3.02E	Erven
13	KAROS SETTLEMENT	760	0	28°23'42.28S	21°28'22.72E	Erven
14	KAROS SETTLEMENT	871	0	28°24'12.91S	21°28'12.83E	Erven
15	KAROS SETTLEMENT	1065	0	28°27'1.66S	21°32'53.18E	Erven
16	KAROS SETTLEMENT	944	0	28°31'4.54S	21°34'22.64E	Erven
17	KAROS SETTLEMENT	444	0	28°23'29.27S	21°28'16.21E	Erven
18	MATJESRIVIER	41	0	28°30'14.66S	21°27'56.97E	Farm
19	BOEGOEBERGNEDERSETTING	48	0	28°39'16.16S	21°45'49.16E	Farm
20	MATJESRIVIER	41	70	28°24'29.46S	21°28'23E	Farm
						Portion
21	MATJESRIVIER	41	2	28°30'14.66S	21°28'9E	Farm
						Portion
22	MATJESRIVIER	41	6	28°24'24.41S	21°28'22.41E	Farm
						Portion
23	MATJESRIVIER	41	3	28°24'6.72S	21°28'41.2E	Farm
						Portion
24	BOEGOEBERGNEDERSETTING	48	0	28°39'13.47S	21°45'48.83E	Farm
						Portion

25	MATJESRIVIER	41	71	28°24'25.16S	21°28'53.11E	Farm
						Portion
26	VAAL KOPPIES	40	3	28°25'50.71S	21°23'9.63E	Farm
						Portion
27	MATJESRIVIER	41	72	28°29'17.36S	21°30'7.86E	Farm
						Portion
28	MATJESRIVIER	41	23	28°23'35.5S	21°28'36.19E	Farm
						Portion

Development footprint¹ vertices: No development footprint(s) specified.

Wind and Solar developments with an approved Environmental Authorisation or applications under consideration within 30 km of the proposed area

No	EIA Reference	Classification	Status of	Distance from proposed
	No		application	area (km)
1	14/12/16/3/3/2/619	Solar PV	Approved	7
2	14/12/16/3/3/2/290	Solar PV	Approved	0
3	12/12/20/2169	Solar PV	Approved	1.5
4	14/12/16/3/3/2/297	Solar CSP	Approved	0
5	14/12/16/3/3/2/291	Solar PV	Approved	0
6	14/12/16/3/3/2/639	Solar PV	Approved	21.4
7	14/12/16/3/3/2/292	Solar PV	Approved	0
8	14/12/16/3/3/2/618	Solar PV	Approved	7
9	12/12/20/2056	Solar CSP	Approved	0
10	14/12/16/3/3/2/293	Solar CSP	Approved	0
11	14/12/16/3/3/2/298	Solar CSP	Approved	0
12	14/12/16/3/3/2/289	Solar PV	Approved	0
13	14/12/16/3/3/2/614	Solar PV	Approved	7.4
14	14/12/16/3/3/2/821	Solar PV	Approved	11.3
15	12/12/20/2146	Solar PV	Approved	19
16	14/12/16/3/3/2/294	Solar CSP	Approved	0
17	14/12/16/3/3/2/296	Solar CSP	Approved	0

Page 5 of 22

¹ "development footprint", means the area within the site on which the development will take place and incudes all ancillary developments for example roads, power lines, boundary walls, paving etc. which require vegetation clearance or which will be disturbed and for which the application has been submitted.

Environmental Management Frameworks relevant to the application



Environme ntal	LINK
Manageme	
_	
nt	
Framework	
Siyanda	https://screening.environment.gov.za/ScreeningDownloads/EMF/SIYANDA EMF
District	REPORT 2008.doc
Municipality	NEI ONI _ZOOGIAGO
EMF	

Environmental screening results and assessment outcomes

The following sections contain a summary of any development incentives, restrictions, exclusions or prohibitions that apply to the proposed development site as well as the most environmental sensitive features on the site based on the site sensitivity screening results for the application classification that was selected. The application classification selected for this report is:

Utilities Infrastructure | Electricity | Generation | Renewable | Solar | PV | Solar PV.

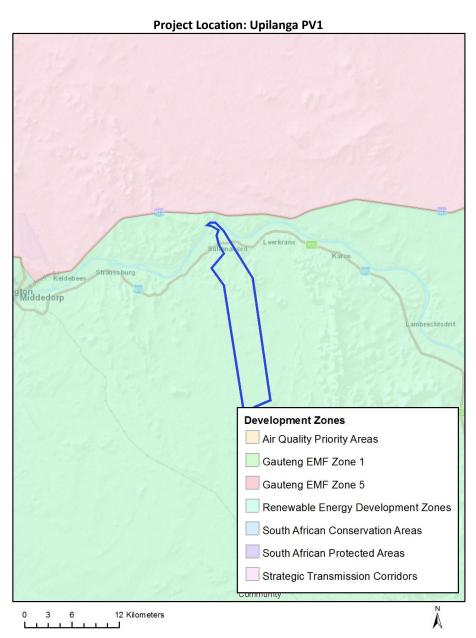
Relevant development incentives, restrictions, exclusions or prohibitions

The following development incentives, restrictions, exclusions or prohibitions and their implications that apply to this site are indicated below.

Incentiv	Implication
e,	
restricti	
on or	
prohibit	
ion	

Strategic	https://screening.environment.gov.za/ScreeningDownloads/DevelopmentZones/GNR
Transmiss	350 of 13 April 2017.pdf
ion	
Corridor-	
Northern	
corridor	
Renewabl	https://screening.environment.gov.za/ScreeningDownloads/DevelopmentZones/GNR
e energy	350 of 13 April 2017.pdf
developm	555 5. 25 7 p.m. 2527 par
ent zones	
7-	
Upington	

Map indicating proposed development footprint within applicable development incentive, restriction, exclusion or prohibition zones



Proposed Development Area Environmental Sensitivity

The following summary of the development site environmental sensitivities is identified. Only the highest environmental sensitivity is indicated. The footprint environmental sensitivities for the proposed development footprint as identified, are indicative only and must be verified on site by a suitably qualified person before the specialist assessments identified below can be confirmed.

Theme	Very High sensitivity	High sensitivity	Medium sensitivity	Low sensitivity
Agriculture Theme	-	Х	•	·
Animal Species Theme		Х		
Aquatic Biodiversity Theme	Х			
Archaeological and Cultural Heritage Theme		X		
Avian Theme		Х		
Bats Theme				Х
Civil Aviation (Solar PV) Theme				Х
Defence Theme			Х	
Landscape (Solar) Theme	Х			
Paleontology Theme			Х	
Plant Species Theme			Х	
RFI Theme				Х
Terrestrial Biodiversity Theme	Х			

Specialist assessments identified

Based on the selected classification, and the environmental sensitivities of the proposed development footprint, the following list of specialist assessments have been identified for inclusion in the assessment report. It is the responsibility of the EAP to confirm this list and to motivate in the assessment report, the reason for not including any of the identified specialist study including the provision of photographic evidence of the site situation.

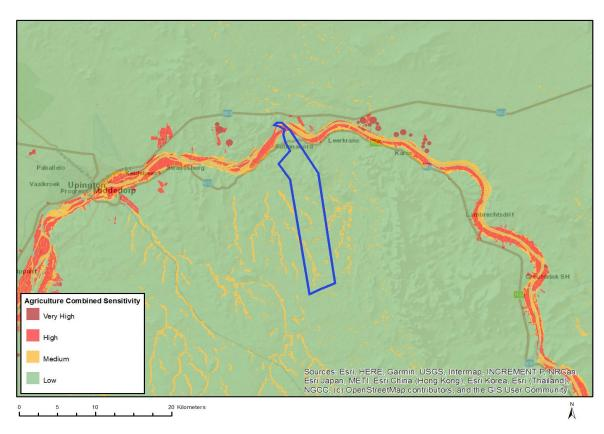
N	Specia	Assessment Protocol
0	list	
	assess	
	ment	
1	Agricult ural Impact Assess ment	https://screening.environment.gov.za/ScreeningDownloads/AssessmentProtocols /DraftGazetted Agriculture Assessment Protocols.pdf
2	Landsca pe/Visu al Impact Assess ment	https://screening.environment.gov.za/ScreeningDownloads/AssessmentProtocols /DraftGazetted General Requirement Assessment Protocols.pdf
3	Archaeo logical and Cultural Heritag e Impact Assess	https://screening.environment.gov.za/ScreeningDownloads/AssessmentProtocols /DraftGazetted General Requirement Assessment Protocols.pdf

	ment	
4	Palaeon tology Impact Assess ment	https://screening.environment.gov.za/ScreeningDownloads/AssessmentProtocols /DraftGazetted General Requirement Assessment Protocols.pdf
5	Terrestr ial Biodiver sity Impact Assess ment	https://screening.environment.gov.za/ScreeningDownloads/AssessmentProtocols/DraftGazetted Terrestrial Biodiversity Assessment Protocols.pdf
6	Aquatic Biodiver sity Impact Assess ment	https://screening.environment.gov.za/ScreeningDownloads/AssessmentProtocols/ DraftGazetted Aquatic Biodiversity Assessment.pdf
7	Avian Impact Assess ment	https://screening.environment.gov.za/ScreeningDownloads/AssessmentProtocols /DraftGazetted General Requirement Assessment Protocols.pdf
8	Civil Aviation Assess ment	https://screening.environment.gov.za/ScreeningDownloads/AssessmentProtocols /DraftGazetted Civil Aviation Installations Assessment Protocols.pdf
9	Defense Assess ment	https://screening.environment.gov.za/ScreeningDownloads/AssessmentProtocols/ /DraftGazetted_Defence_Installations_Assessment_Protocols.pdf
1 0	RFI Assess ment	https://screening.environment.gov.za/ScreeningDownloads/AssessmentProtocols/ /DraftGazetted_General_Requirement_Assessment_Protocols.pdf
1 1	Geotec hnical Assess ment	https://screening.environment.gov.za/ScreeningDownloads/AssessmentProtocols /DraftGazetted General Requirement Assessment Protocols.pdf
1 2	Socio- Econom ic Assess ment	https://screening.environment.gov.za/ScreeningDownloads/AssessmentProtocols/ /DraftGazetted General Requirement Assessment Protocols.pdf
1 3	Plant Species Assess ment	https://screening.environment.gov.za/ScreeningDownloads/AssessmentProtocols /DraftGazetted General Requirement Assessment Protocols.pdf
1 4	Animal Species Assess ment	https://screening.environment.gov.za/ScreeningDownloads/AssessmentProtocols /DraftGazetted General Requirement Assessment Protocols.pdf

Results of the environmental sensitivity of the proposed area.

The following section represents the results of the screening for environmental sensitivity of the proposed site for relevant environmental themes associated with the project classification. It is the duty of the EAP to ensure that the environmental themes provided by the screening tool are comprehensive and complete for the project. Refer to the disclaimer.

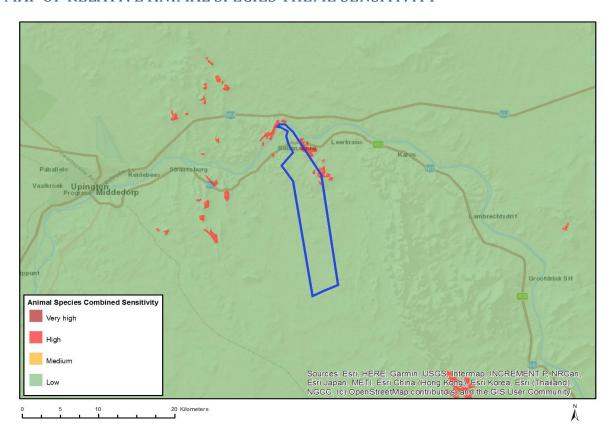
MAP OF RELATIVE AGRICULTURE THEME SENSITIVITY



Very High sensitivity	High sensitivity	Medium sensitivity	Low sensitivity
	Х		

Sensitivity	Feature(s)	
High	Annual Crop Cultivation / Planted Pastures Rotation;Land capability;06. Low-Moderate/07. Low-	
	Moderate/08. Moderate	
High	Annual Crop Cultivation / Planted Pastures Rotation;Land capability;01. Very low/02. Very low/03.	
	Low-Very low/04. Low-Very low/05. Low	
Low	Land capability;01. Very low/02. Very low/03. Low-Very low/04. Low-Very low/05. Low	
Medium	Land capability;06. Low-Moderate/07. Low-Moderate/08. Moderate	

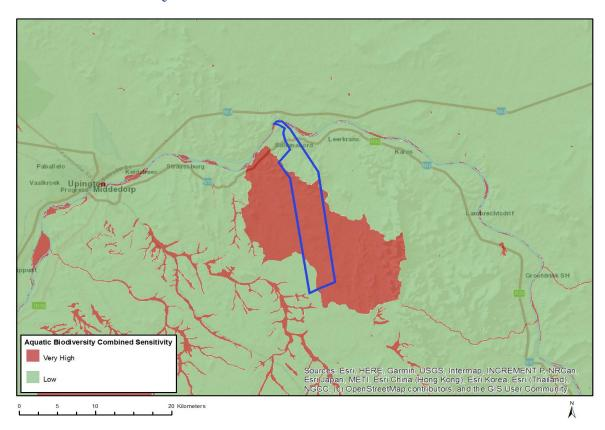
MAP OF RELATIVE ANIMAL SPECIES THEME SENSITIVITY



Very High sensitivity	High sensitivity	Medium sensitivity	Low sensitivity
	Χ		

Sensitivity	Feature(s)
High	Aves-Aquila verreauxii
Low	Low sensitivity

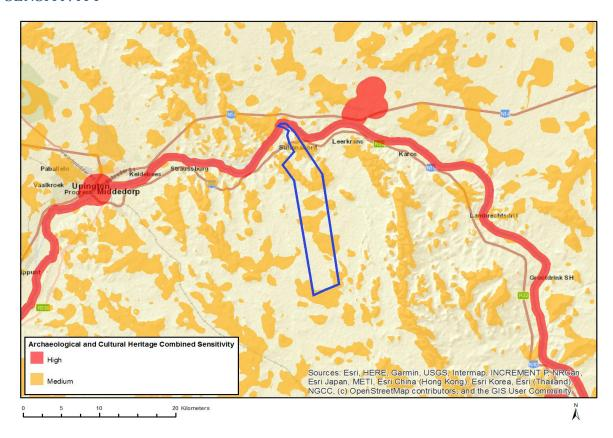
MAP OF RELATIVE AQUATIC BIODIVERSITY THEME SENSITIVITY



Very High sensitivity	High sensitivity	Medium sensitivity	Low sensitivity
Х			

Sensitivity	Feature(s)
Low	Low sensitivity
Very High	Wetlands and Estuaries
Very High	Freshwater ecosystem priority area quinary catchments

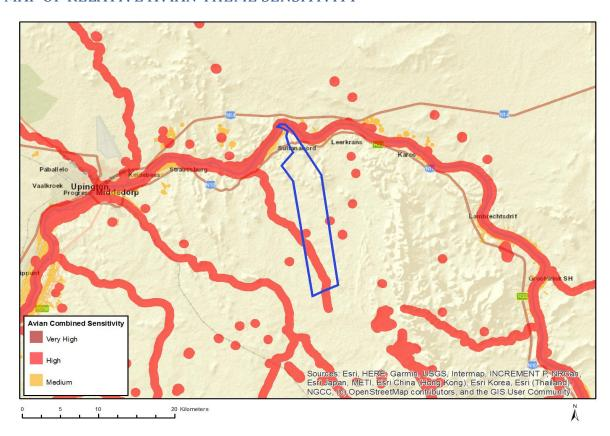
MAP OF RELATIVE ARCHAEOLOGICAL AND CULTURAL HERITAGE THEME SENSITIVITY



Very High sensitivity	High sensitivity	Medium sensitivity	Low sensitivity
	Х		

Sensitivity	Feature(s)
High	Within 500 m of an important river
Medium	Mountain or ridge

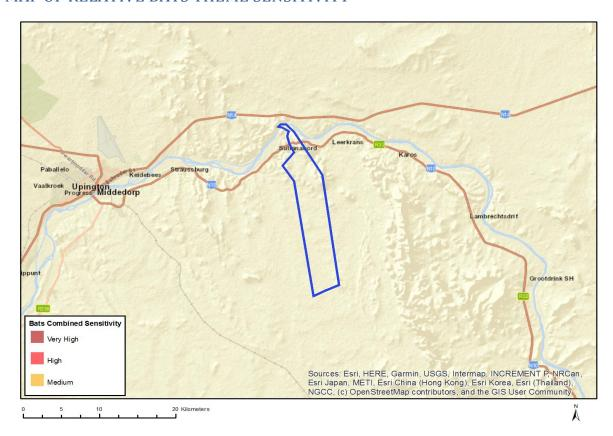
MAP OF RELATIVE AVIAN THEME SENSITIVITY



Very High sensitivity	High sensitivity	Medium sensitivity	Low sensitivity
	X		

Sensitivity	Feature(s)
High	Within 500 m of a river
High	Wetland
High	Within 500 m of a wetland
Medium	Croplands

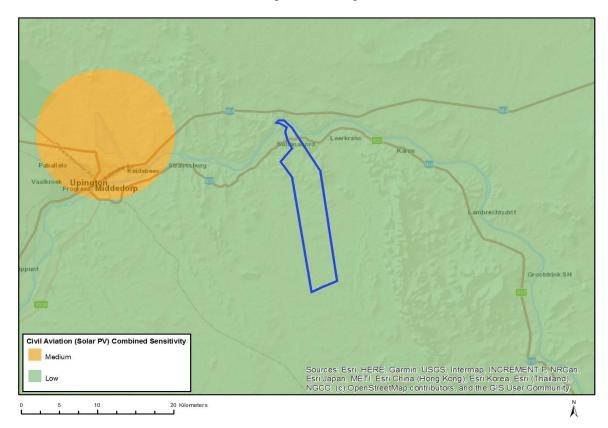
MAP OF RELATIVE BATS THEME SENSITIVITY



Very High sensitivity	High sensitivity	Medium sensitivity	Low sensitivity
			X

Sensitivity	Feature(s)	
Low	Low sensitivity	

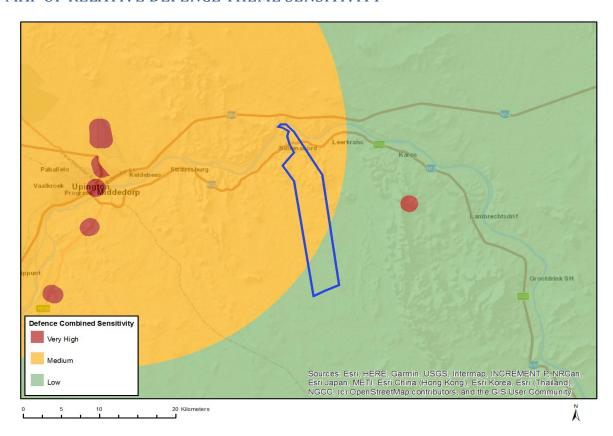
MAP OF RELATIVE CIVIL AVIATION (SOLAR PV) THEME SENSITIVITY



Very High sensitivity	High sensitivity	Medium sensitivity	Low sensitivity
			X

Sensitivity	Feature(s)
Low	No major or other types of civil aviation aerodromes

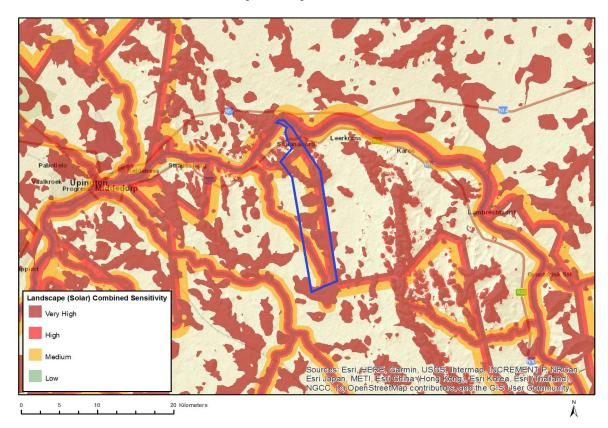
MAP OF RELATIVE DEFENCE THEME SENSITIVITY



Very High sensitivity	High sensitivity	Medium sensitivity	Low sensitivity
		Х	

Sensitivity	Feature(s)
Low	Low sensitivity
Medium	Defence Site

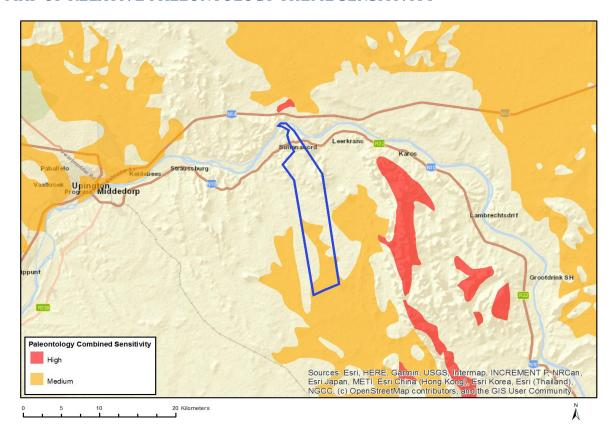
MAP OF RELATIVE LANDSCAPE (SOLAR) THEME SENSITIVITY



Very High sensitivity	High sensitivity	Medium sensitivity	Low sensitivity
Х			

Sensitivity	Feature(s)
High	Between 500 and 1000 m of a town or village
High	Slope between 1:4 and 1:10
High	Within 500 m of a river
Low	Slope less than 1:10
Medium	Between a and 2 km of a town or village
Medium	Within 1000 m of a wetland
Very High	Within 500 m of a town or village
Very High	Mountain tops and high ridges
Very High	Slope more than 1:4
Very High	Within 250 m of a river

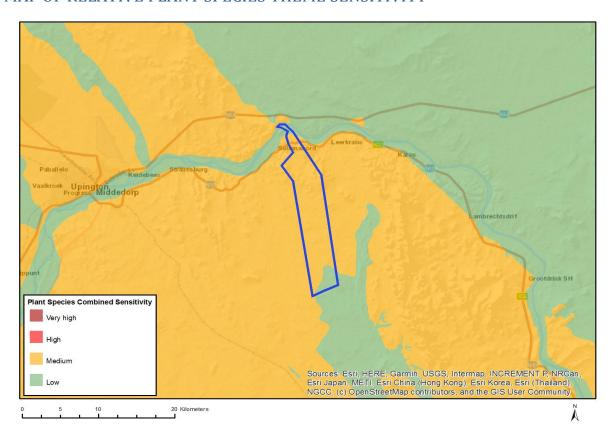
MAP OF RELATIVE PALEONTOLOGY THEME SENSITIVITY



Very High sensitivity	High sensitivity	Medium sensitivity	Low sensitivity
		X	

Sensitivity	Feature(s)
Medium	Rock units with a medium paleontological sensitivity

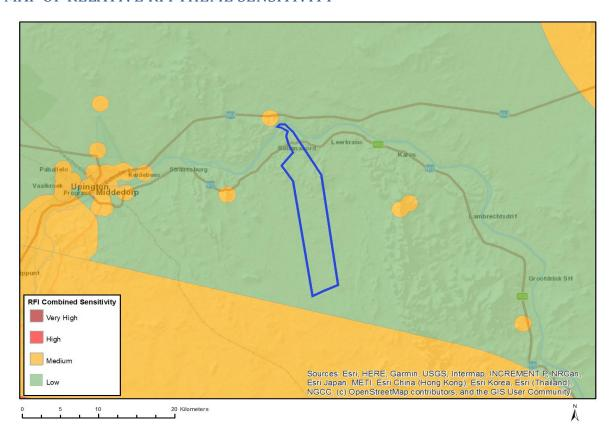
MAP OF RELATIVE PLANT SPECIES THEME SENSITIVITY



Very High sensitivity	High sensitivity	Medium sensitivity	Low sensitivity
		Х	

Sensitivity	Feature(s)
Low	Low sensitivity
Medium	Sensitive species 44
Medium	Sensitive species 271

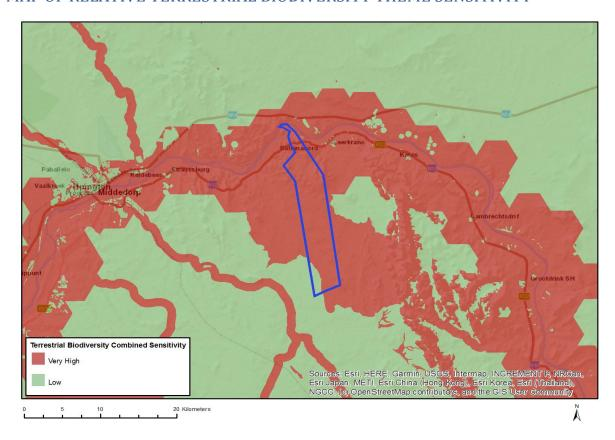
MAP OF RELATIVE RFI THEME SENSITIVITY



Very High sensitivity	High sensitivity	Medium sensitivity	Low sensitivity
			X

Sensitivity	Feature(s)	
Low	Low sensitivity	

MAP OF RELATIVE TERRESTRIAL BIODIVERSITY THEME SENSITIVITY



Very High sensitivity	High sensitivity	Medium sensitivity	Low sensitivity
X			

Sensitivity	Feature(s)
Low	Low sensitivity
Very High	Endangered ecosystem
Very High	Critical Biodiversity Area 1
Very High	Critical Biodiversity Area 2
Very High	Freshwater ecosystem priority area quinary catchments