SCREENING REPORT FOR AN ENVIRONMENTAL AUTHORIZATION AS REQUIRED BY THE 2014 EIA REGULATIONS – PROPOSED SITE ENVIRONMENTAL SENSITIVITY

EIA Reference number: TBC Project name: Pixley Park Cluster Project title: Pixley Park Cluster Date screening report generated: 06/09/2022 10:31:35 Applicant: Mulilo Compiler: Savannah Environmental Compiler signature:

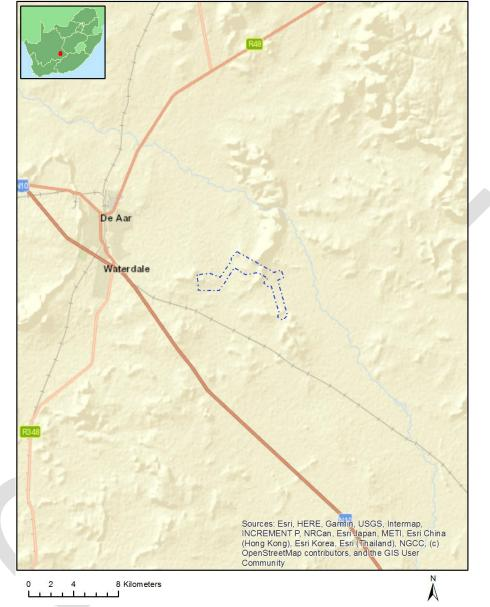
Application Category: Utilities Infrastructure | Electricity | Generation | Renewable | Solar | PV

Table of Contents

Proposed Project Location	3
Orientation map 1: General location	3
Map of proposed site and relevant area(s)	4
Cadastral details of the proposed site	4
Wind and Solar developments with an approved Environmental Authorisation or applications under consideration within 30 km of the proposed area	5
Environmental Management Frameworks relevant to the application	5
Environmental screening results and assessment outcomes	5
Relevant development incentives, restrictions, exclusions or prohibitions	5
Map indicating proposed development footprint within applicable development incentive, restriction, exclusion or prohibition zones	
Proposed Development Area Environmental Sensitivity	7
Specialist assessments identified	8
Results of the environmental sensitivity of the proposed area1	0
MAP OF RELATIVE AGRICULTURE THEME SENSITIVITY1	0
MAP OF RELATIVE ANIMAL SPECIES THEME SENSITIVITY1	1
MAP OF RELATIVE AQUATIC BIODIVERSITY THEME SENSITIVITY1	2
MAP OF RELATIVE ARCHAEOLOGICAL AND CULTURAL HERITAGE THEME SENSITIVITY	3
MAP OF RELATIVE AVIAN THEME SENSITIVITY	4
MAP OF RELATIVE CIVIL AVIATION (SOLAR PV) THEME SENSITIVITY1	5
MAP OF RELATIVE DEFENCE THEME SENSITIVITY1	6
MAP OF RELATIVE LANDSCAPE (SOLAR) THEME SENSITIVITY1	7
MAP OF RELATIVE PALEONTOLOGY THEME SENSITIVITY	8
MAP OF RELATIVE PLANT SPECIES THEME SENSITIVITY1	9
MAP OF RELATIVE RFI THEME SENSITIVITY2	0
MAP OF RELATIVE TERRESTRIAL BIODIVERSITY THEME SENSITIVITY	1

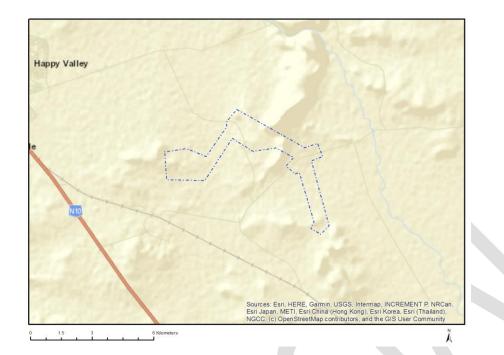
Proposed Project Location

Orientation map 1: General location



General Orientation: Pixley Park Cluster

Map of proposed site and relevant area(s)



Cadastral details of the proposed site

Property details:

No	Farm Name	Farm/ Erf No	Portion	Latitude	Longitude	Property Type
1	WAG `N BIETJIE ANNEX C	137	0	30°41'50.8S	24°5'51.96E	Farm
2	RIET FOUNTAIN	6	0	30°44'21.77S	24°11'32.54E	Farm
3	CAROLUS POORT	3	0	30°38'46.25S	24°9'29.39E	Farm
4	WAG EN BITTJE	5	0	30°42'53.16S	24°7'15.74E	Farm
5	VETLAAGTE	4	0	30°40'33.21S	24°5'44.13E	Farm
6	WAG EN BITTJE	5	0	30°42'15.12S	24°7'39.09E	Farm Portion
7	RIET FOUNTAIN	6	1	30°41'57.16S	24°9'56.18E	Farm Portion
8		3	0	30°39'18.54S	24°7'55.59E	Farm Portion
9		3	3	30°40'23.42S	24°10'7.4E	Farm Portion
10	VETLAAGTE	4	0	30°40'25.97S	24°5'43.86E	Farm Portion
11	RIET FOUNTAIN	6	4	30°43'45.95S	24°10'40.31E	Farm Portion
12	WAG `N BIETJIE ANNEX C	137	0	30°41'29.79S	24°6'10.62E	Farm Portion

Development footprint¹ vertices: No development footprint(s) specified.

¹ "development footprint", means the area within the site on which the development will take place and incudes all ancillary developments for example roads, power lines, boundary walls, paving etc. which require vegetation clearance or which will be disturbed and for which the application has been submitted.

Wind and Solar developments with an approved Environmental Authorisation or applications under consideration within 30 km of the proposed area

No	EIA Reference No	Classification	Status of	Distance from proposed
			application	area (km)
1	12/12/20/2250/1	Solar PV	Approved	0
2	12/12/20/2500/AM3	Solar PV	Approved	10.9
3	12/12/20/2025/2	Solar PV	Approved	9.5
4	12/12/20/2025/1	Solar CSP	Approved	9.5
5	12/12/20/2048/1	Solar PV	Approved	6.4
6	14/12/16/3/3/2/382/2	Solar PV	Approved	0
7	12/12/20/2025	Solar CSP	Approved	9.5
8	12/12/20/2250/5	Solar PV	Approved	4.2
9	12/12/20/1673	Solar PV	Approved	10.9
10	12/12/20/2048/2	Solar PV	Approved	6.4
11	12/12/20/2258/4	Solar PV	Approved	26.6
12	14/12/16/3/3/2/382/7	Solar PV	Approved	0
13	12/12/20/2250/3	Solar PV	Approved	0
14	12/12/20/2250/4	Solar PV	Approved	0
15	14/12/16/3/3/2/382/5/AM3	Solar PV	Approved	0
16	12/12/20/2250/2	Solar PV	Approved	0
17	14/12/16/3/3/2/382/1	Solar PV	Approved	0
18	14/12/16/3/3/2/403	Solar PV	Approved	23.1
19	12/12/20/2500	Solar PV	Approved	10.9
20	14/12/16/3/3/2/382/5	Solar PV	Approved	0
21	12/12/20/2177	Solar PV	Approved	0.4
22	12/12/20/2025/2/A	Solar PV	Approved	9.5
23	12/12/20/2250	Solar PV	Approved	0
24	12/12/20/2048/4	Solar PV	Approved	6.4
25	12/12/20/2048/3	Solar PV	Approved	6.4
26	14/12/16/3/3/2/403	Solar PV	Approved	23.1
27	14/12/16/3/3/2/382/6	Solar PV	Approved	0
28	14/12/16/3/3/2/382/3	Solar PV	Approved	0
29	12/12/20/2498/AM3	Solar PV	Approved	5.1
30	14/12/16/3/3/2/382/4	Solar PV	Approved	0

Environmental Management Frameworks relevant to the application

No intersections with EMF areas found.

Environmental screening results and assessment outcomes

The following sections contain a summary of any development incentives, restrictions, exclusions or prohibitions that apply to the proposed development site as well as the most environmental sensitive features on the site based on the site sensitivity screening results for the application classification that was selected. The application classification selected for this report is: Utilities Infrastructure | Electricity | Generation | Renewable | Solar | PV.

Relevant development incentives, restrictions, exclusions or prohibitions

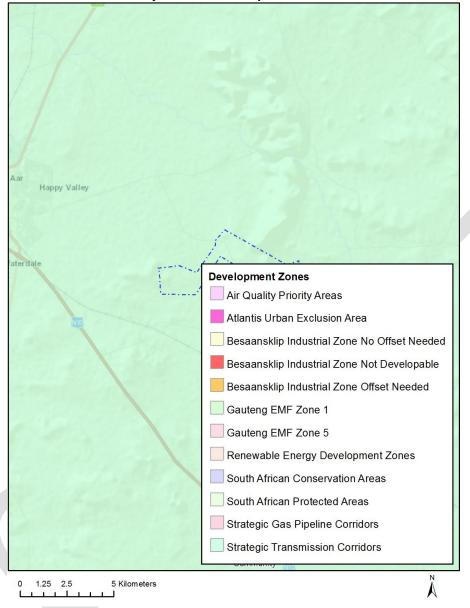
The following development incentives, restrictions, exclusions or prohibitions and their implications that apply to this site are indicated below.

Page 5 of 21

Disclaimer applies 06/09/2022

Incentive	Implication
, restrictio n or prohibiti	
on	
Strategic Transmissi on Corridor- Central	https://screening.environment.gov.za/ScreeningDownloads/DevelopmentZones/Co mbined_EGI.pdf
corridor	

Map indicating proposed development footprint within applicable development incentive, restriction, exclusion or prohibition zones



Project Location: Pixley Park Cluster

Proposed Development Area Environmental Sensitivity

The following summary of the development site environmental sensitivities is identified. Only the highest environmental sensitivity is indicated. The footprint environmental sensitivities for the proposed development footprint as identified, are indicative only and must be verified on site by a suitably qualified person before the specialist assessments identified below can be confirmed.

Theme	Very High sensitivity	High sensitivity	Medium sensitivity	Low sensitivity
Agriculture Theme			Х	
Animal Species Theme			Х	
Dage 7 of 31	·	•		Disclaimer applies

Aquatic Biodiversity Theme	Х		
Archaeological and Cultural			Х
Heritage Theme			
Avian Theme			Х
Civil Aviation (Solar PV)		Х	
Theme			
Defence Theme			Х
Landscape (Solar) Theme	Х		
Paleontology Theme	Х		
Plant Species Theme			Х
RFI Theme	Х		
Terrestrial Biodiversity Theme	Х		

Specialist assessments identified

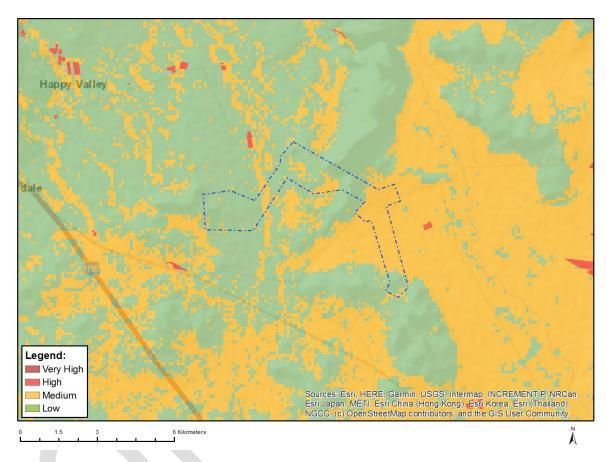
Based on the selected classification, and the environmental sensitivities of the proposed development footprint, the following list of specialist assessments have been identified for inclusion in the assessment report. It is the responsibility of the EAP to confirm this list and to motivate in the assessment report, the reason for not including any of the identified specialist study including the provision of photographic evidence of the site situation.

Ν	Special	Assessment Protocol
0	ist	
	assess	
	ment	
1	Agricult ural Impact Assessm ent	https://screening.environment.gov.za/ScreeningDownloads/AssessmentProtocols /Gazetted WindAndSolar Agriculture Assessment Protocols.pdf
2	Landsca pe/Visu al Impact Assessm ent	https://screening.environment.gov.za/ScreeningDownloads/AssessmentProtocols /Gazetted General Requirement Assessment Protocols.pdf
3	Archaeo logical and Cultural Heritage Impact Assessm ent	https://screening.environment.gov.za/ScreeningDownloads/AssessmentProtocols /Gazetted General Requirement Assessment Protocols.pdf
4	Palaeon tology Impact Assessm ent	https://screening.environment.gov.za/ScreeningDownloads/AssessmentProtocols /Gazetted_General_Requirement_Assessment_Protocols.pdf
5	Terrestri al Biodiver sity Impact Assessm ent	<u>https://screening.environment.gov.za/ScreeningDownloads/AssessmentProtocols</u> /Gazetted_Terrestrial_Biodiversity_Assessment_Protocols.pdf
6	Aquatic Biodiver sity	https://screening.environment.gov.za/ScreeningDownloads/AssessmentProtocols /Gazetted_Aquatic_Biodiversity_Assessment_Protocols.pdf

7	Impact Assessm ent Civil Aviation Assessm ent	https://screening.environment.gov.za/ScreeningDownloads/AssessmentProtocols /Gazetted_Civil_Aviation_Installations_Assessment_Protocols.pdf
8	Defense Assessm ent	https://screening.environment.gov.za/ScreeningDownloads/AssessmentProtocols /Gazetted_Defence_Installations_Assessment_Protocols.pdf
9	RFI Assessm ent	https://screening.environment.gov.za/ScreeningDownloads/AssessmentProtocols /Gazetted_General_Requirement_Assessment_Protocols.pdf
1 0	Geotech nical Assessm ent	https://screening.environment.gov.za/ScreeningDownloads/AssessmentProtocols /Gazetted_General_Requirement_Assessment_Protocols.pdf
1 1	Socio- Economi c Assessm ent	https://screening.environment.gov.za/ScreeningDownloads/AssessmentProtocols /Gazetted_General_Requirement_Assessment_Protocols.pdf
1 2	Plant Species Assessm ent	https://screening.environment.gov.za/ScreeningDownloads/AssessmentProtocols /Gazetted Plant Species Assessment Protocols.pdf
1 3	Animal Species Assessm ent	https://screening.environment.gov.za/ScreeningDownloads/AssessmentProtocols /Gazetted Animal Species Assessment Protocols.pdf

Results of the environmental sensitivity of the proposed area.

The following section represents the results of the screening for environmental sensitivity of the proposed site for relevant environmental themes associated with the project classification. It is the duty of the EAP to ensure that the environmental themes provided by the screening tool are comprehensive and complete for the project. Refer to the disclaimer.

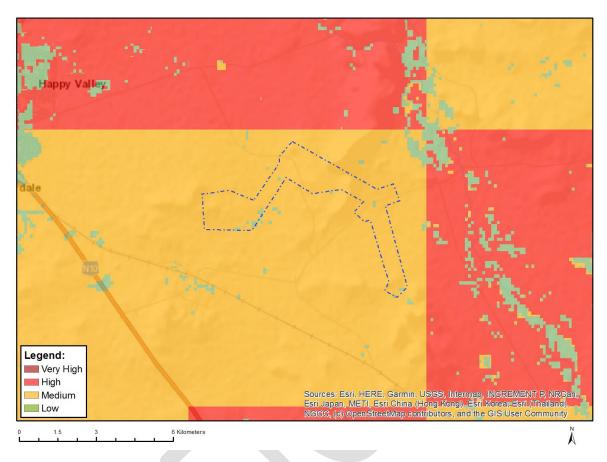


MAP OF RELATIVE AGRICULTURE THEME SENSITIVITY

Very High sensitivity	High sensitivity	Medium sensitivity	Low sensitivity
		х	

Sensitivity	Feature(s)
Low	Land capability;01. Very low/02. Very low/03. Low-Very low/04. Low-Very low/05. Low
Medium	Land capability;06. Low-Moderate/07. Low-Moderate/08. Moderate

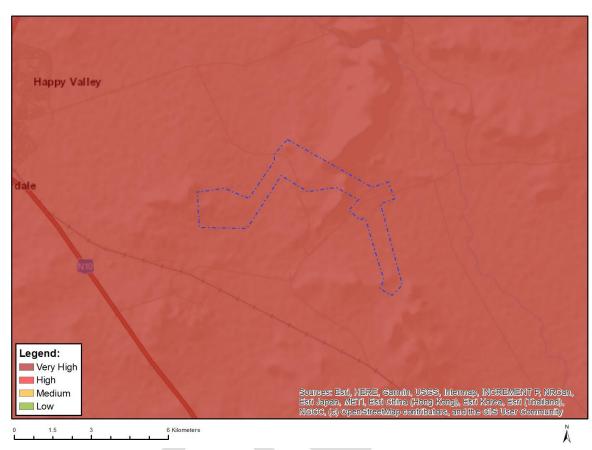
MAP OF RELATIVE ANIMAL SPECIES THEME SENSITIVITY



Where only a sensitive plant unique number or sensitive animal unique number is provided in the screening report and an assessment is required, the environmental assessment practitioner (EAP) or specialist is required to email SANBI at <u>eiadatarequests@sanbi.org.za</u> listing all sensitive species with their unique identifiers for which information is required. The name has been withheld as the species may be prone to illegal harvesting and must be protected. SANBI will release the actual species name after the details of the EAP or specialist have been documented.

Very High sensitivity	High sensitivity	Medium sensitivity	Low sensitivity
		Х	

Sensitivity	Feature(s)			
Low	Subject to confirmation			
Medium	Aves-Aquila rapax			
Medium	Aves-Aquila verreauxii			
Medium	Aves-Neotis ludwigii			

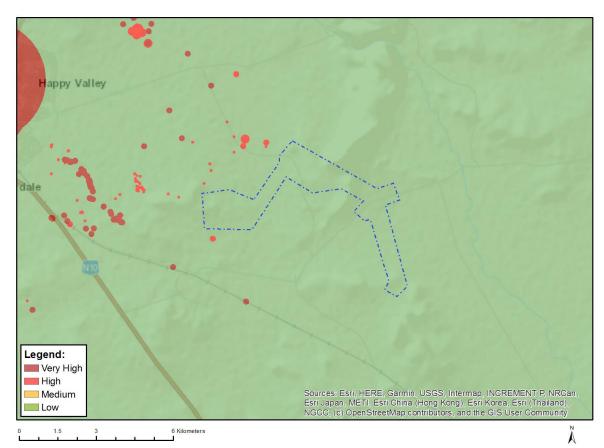


MAP OF RELATIVE AQUATIC BIODIVERSITY THEME SENSITIVITY

Very High sensitivity	High sensitivity	Medium sensitivity	Low sensitivity
Х			

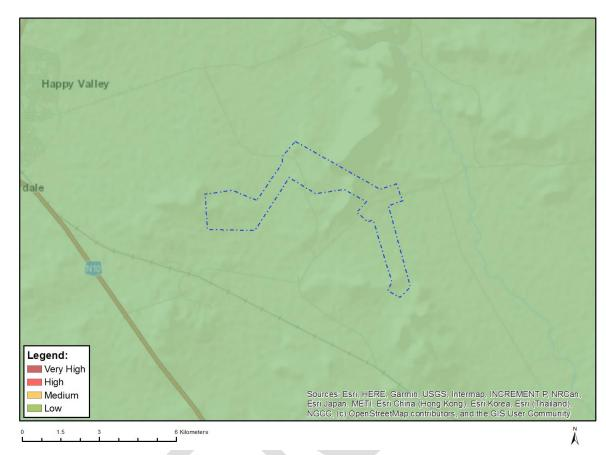
Sensitivity	Feature(s)
Very High	Strategic water source area
Very High	Wetlands and Estuaries

MAP OF RELATIVE ARCHAEOLOGICAL AND CULTURAL HERITAGE THEME SENSITIVITY



Very High sensitivity	High sensitivity	Medium sensitivity	Low sensitivity
			Х

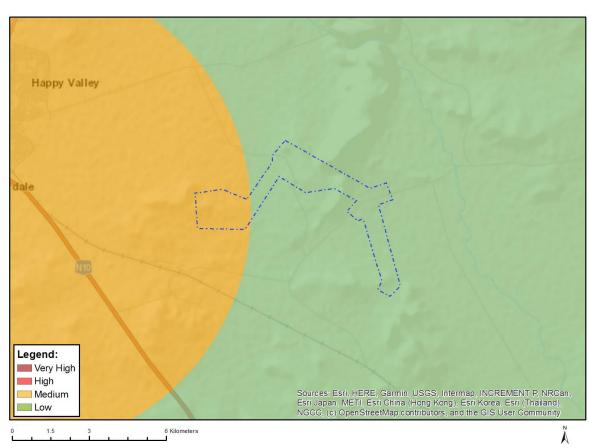
Sensitivity	Feature(s)
Low	Low sensitivity



MAP OF RELATIVE AVIAN THEME SENSITIVITY

Very High sensitivity	High sensitivity	Medium sensitivity	Low sensitivity
			Х

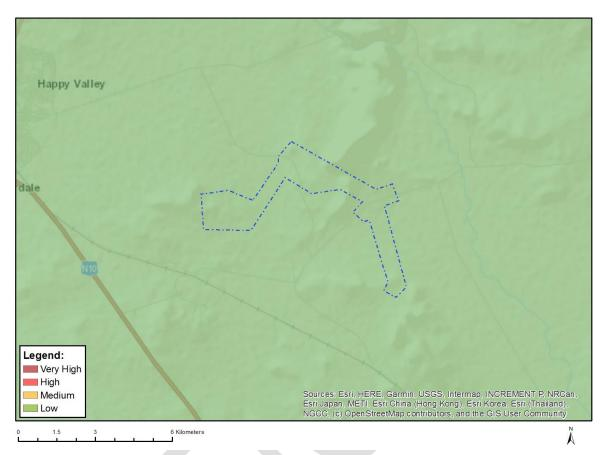
Sensitivity	Feature(s)
Low	Low Sensitivity



MAP OF RELATIVE CIVIL AVIATION (SOLAR PV) THEME SENSITIVITY

Very High sensitivity	High sensitivity	Medium sensitivity	Low sensitivity
		Х	

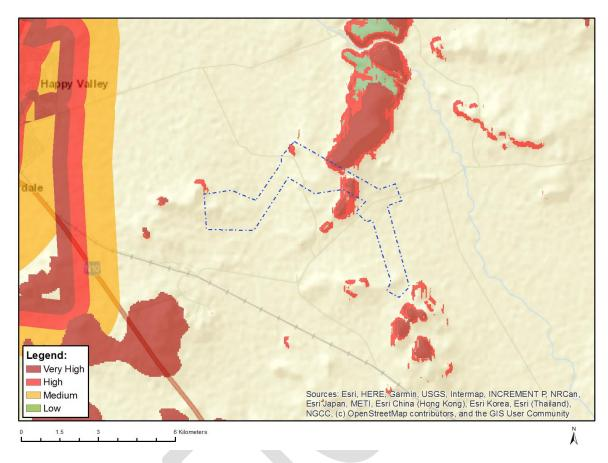
Sensitivity	Feature(s)
Low	No major or other types of civil aviation aerodromes
Medium	Within 8 km of an other civil aviation aerodrome



MAP OF RELATIVE DEFENCE THEME SENSITIVITY

Very High sensitivity	High sensitivity	Medium sensitivity	Low sensitivity
			Х

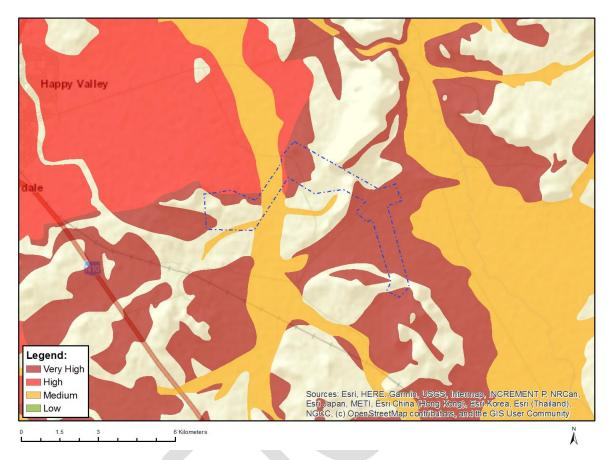
Sensitivity	Feature(s)
Low	Low sensitivity



MAP OF RELATIVE LANDSCAPE (SOLAR) THEME SENSITIVITY

Very High sensitivity	High sensitivity	Medium sensitivity	Low sensitivity
Х			

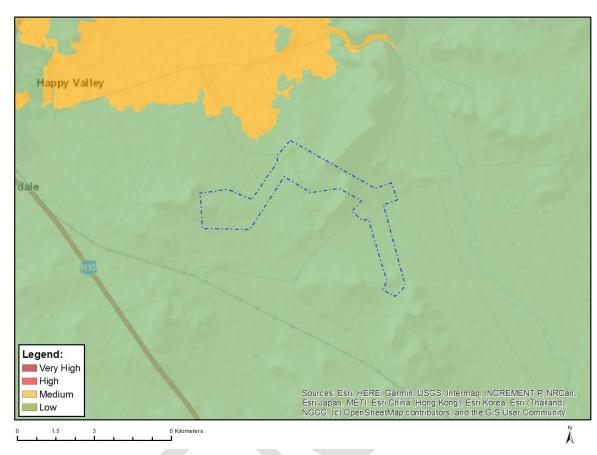
Sensitivity	Feature(s)	
High	Slope between 1:4 and 1:10	
Low	Slope less than 1:10	
Very High	Mountain tops and high ridges	
Very High	Slope more than 1:4	



MAP OF RELATIVE PALEONTOLOGY THEME SENSITIVITY

Very High sensitivity	High sensitivity	Medium sensitivity	Low sensitivity
X			

Sensitivity	Feature(s)
High	Features with a High paleontological sensitivity
Medium	Features with a Medium paleontological sensitivity
Very High	Features with a Very High paleontological sensitivity



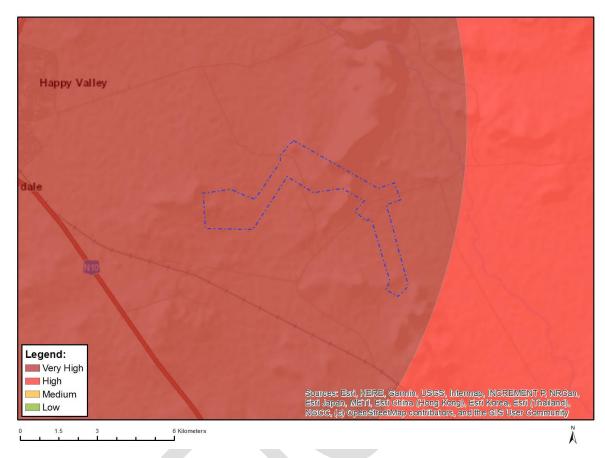
MAP OF RELATIVE PLANT SPECIES THEME SENSITIVITY

Where only a sensitive plant unique number or sensitive animal unique number is provided in the screening report and an assessment is required, the environmental assessment practitioner (EAP) or specialist is required to email SANBI at <u>eiadatarequests@sanbi.org.za</u> listing all sensitive species with their unique identifiers for which information is required. The name has been withheld as the species may be prone to illegal harvesting and must be protected. SANBI will release the actual species name after the details of the EAP or specialist have been documented.

Very High sensitivity	High sensitivity	Medium sensitivity	Low sensitivity
			Х

Sensitivity	Feature(s)
Low	Low Sensitivity

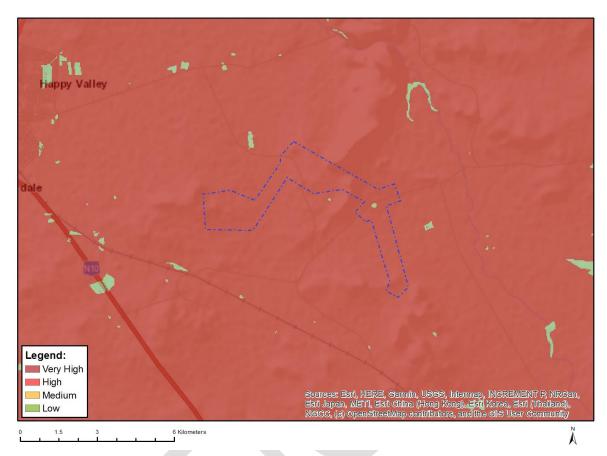
MAP OF RELATIVE RFI THEME SENSITIVITY



Very High sensitivity	High sensitivity	Medium sensitivity	Low sensitivity
Х			

Sensitivity	Feature(s)
Very High	Less than 18 km form a Weather Radar installation

MAP OF RELATIVE TERRESTRIAL BIODIVERSITY THEME SENSITIVITY



Very High sensitivity	High sensitivity	Medium sensitivity	Low sensitivity
X			

Sensitivity	Feature(s)
Low	Low Sensitivity
Very High	Ecological support area
	·