## SCREENING REPORT FOR AN ENVIRONMENTAL AUTHORIZATION AS REQUIRED BY THE 2014 EIA REGULATIONS – PROPOSED SITE ENVIRONMENTAL SENSITIVITY

......

### **EIA Reference number:**

**Project name:** Application for Environmental Authorisation

Project title: Kleinfontein Solar PV1

Date screening report generated: 31/08/2022 09:10:09

Applicant: Kleinfontein Solar PV1 (Pty) Ltd

Compiler: Landscape Dynamics Environmental Consultants- Megan Janse van Rensburg

**Compiler signature:** 

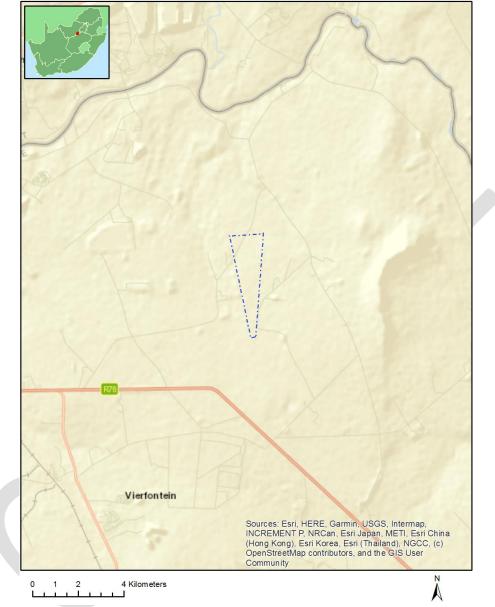
Application Category: Utilities Infrastructure | Electricity | Generation | Renewable | Solar | PV

# Table of Contents

Proposed Project Location	3
Orientation map 1: General location	3
Map of proposed site and relevant area(s)	4
Cadastral details of the proposed site	4
Wind and Solar developments with an approved Environmental Authorisation or applications under consideration within 30 km of the proposed area	4
Environmental Management Frameworks relevant to the application	5
Environmental screening results and assessment outcomes	5
Relevant development incentives, restrictions, exclusions or prohibitions	5
Map indicating proposed development footprint within applicable development incentive, restriction, exclusion or prohibition zones	
Proposed Development Area Environmental Sensitivity	7
Specialist assessments identified	8
Results of the environmental sensitivity of the proposed area.	. 10
MAP OF RELATIVE AGRICULTURE THEME SENSITIVITY	. 10
MAP OF RELATIVE ANIMAL SPECIES THEME SENSITIVITY	. 11
MAP OF RELATIVE AQUATIC BIODIVERSITY THEME SENSITIVITY	. 12
MAP OF RELATIVE ARCHAEOLOGICAL AND CULTURAL HERITAGE THEME SENSITIVITY	
MAP OF RELATIVE AVIAN THEME SENSITIVITY	.14
MAP OF RELATIVE CIVIL AVIATION (SOLAR PV) THEME SENSITIVITY	. 15
MAP OF RELATIVE DEFENCE THEME SENSITIVITY	.16
MAP OF RELATIVE LANDSCAPE (SOLAR) THEME SENSITIVITY	. 17
MAP OF RELATIVE PALEONTOLOGY THEME SENSITIVITY	.18
MAP OF RELATIVE PLANT SPECIES THEME SENSITIVITY	.19
MAP OF RELATIVE RFI THEME SENSITIVITY	.20
MAP OF RELATIVE TERRESTRIAL BIODIVERSITY THEME SENSITIVITY	.21

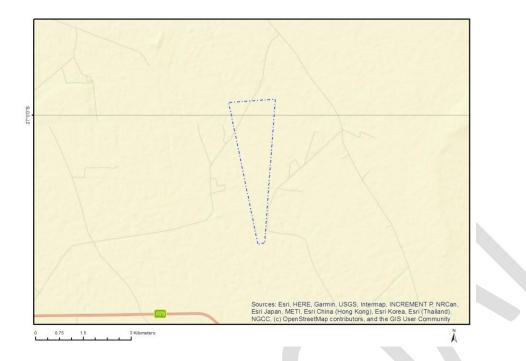
# **Proposed Project Location**

## Orientation map 1: General location



General Orientation: Application for Environmental Authorisation

# Map of proposed site and relevant area(s)



### Cadastral details of the proposed site

Property details:

No	Farm Name	Farm/ Erf No	Portion	Latitude	Longitude	Property Type
1	KLEINFONTEIN	369	0	26°59'58.46S	26°49'37.14E	Farm
2	KLEINFONTEIN	369	1	27°0'42.63S	26°49'42.85E	Farm Portion

Development footprint<sup>1</sup> vertices: No development footprint(s) specified.

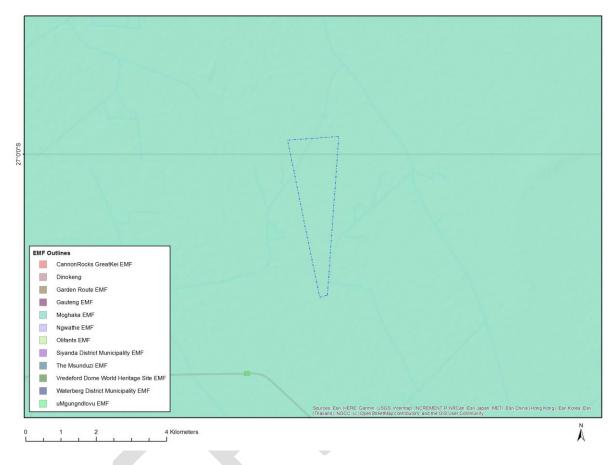
# Wind and Solar developments with an approved Environmental Authorisation or applications under consideration within 30 km of the proposed area

No	EIA Reference No	Classification	Status of application	Distance from proposed area (km)
1	12/12/20/2513/3	Solar PV	Approved	9.8
2	14/12/16/3/3/2/778	Solar PV	Approved	11.5
3	12/12/20/2513/1	Solar PV	Approved	9.8
4	12/12/20/2513/2	Solar PV	Approved	12.7
5	14/12/16/3/3/2/954	Solar PV	Approved	26.2
6	12/12/20/2513/1/AM3	Solar PV	Approved	9.8

<sup>1</sup> "development footprint", means the area within the site on which the development will take place and incudes all ancillary developments for example roads, power lines, boundary walls, paving etc. which require vegetation clearance or which will be disturbed and for which the application has been submitted.

7	14/12/16/3/3/2/777	Solar PV	Approved	10.8
8	12/12/20/2513/4	Solar PV	Approved	9.8

### Environmental Management Frameworks relevant to the application



Environment al Management Framework	LINK
Moghaka EMF	https://screening.environment.gov.za/ScreeningDownloads/EMF/Moqhaka_LM _EMF - Final_EMF_Report_Rev2013-06.pdf

# Environmental screening results and assessment outcomes

The following sections contain a summary of any development incentives, restrictions, exclusions or prohibitions that apply to the proposed development site as well as the most environmental sensitive features on the site based on the site sensitivity screening results for the application classification that was selected. The application classification selected for this report is: Utilities Infrastructure | Electricity | Generation | Renewable | Solar | PV.

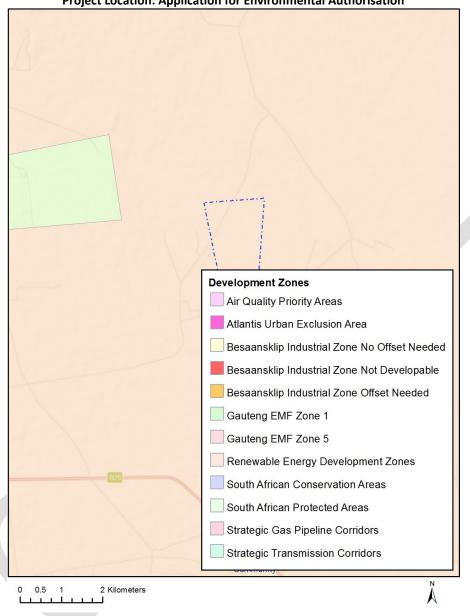
### Relevant development incentives, restrictions, exclusions or prohibitions

The following development incentives, restrictions, exclusions or prohibitions and their implications that apply to this site are indicated below.

Disclaimer applies 31/08/2022

Incentiv e, restrictio n or prohibiti on	Implication
Strategic Transmissi on Corridor- Central corridor	https://screening.environment.gov.za/ScreeningDownloads/DevelopmentZones/Co mbined_EGI.pdf
Renewable energy developme nt zones 10- Klerksdorp	https://screening.environment.gov.za/ScreeningDownloads/DevelopmentZones/Co mbined_REDZ.pdf

# Map indicating proposed development footprint within applicable development incentive, restriction, exclusion or prohibition zones



Project Location: Application for Environmental Authorisation

### Proposed Development Area Environmental Sensitivity

The following summary of the development site environmental sensitivities is identified. Only the highest environmental sensitivity is indicated. The footprint environmental sensitivities for the proposed development footprint as identified, are indicative only and must be verified on site by a suitably qualified person before the specialist assessments identified below can be confirmed.

Theme	Very High sensitivity	High sensitivity	Medium sensitivity	Low sensitivity
Agriculture Theme		Х		
Animal Species Theme				Х
Daga 7 of 21				Disclaimer applies

Aquatic Biodiversity Theme	Х		
Archaeological and Cultural			Х
Heritage Theme			
Avian Theme			Х
Civil Aviation (Solar PV)			Х
Theme			
Defence Theme			Х
Landscape (Solar) Theme	Х		
Paleontology Theme	Х		
Plant Species Theme			Х
RFI Theme			Х
Terrestrial Biodiversity Theme	Х		

### Specialist assessments identified

Based on the selected classification, and the environmental sensitivities of the proposed development footprint, the following list of specialist assessments have been identified for inclusion in the assessment report. It is the responsibility of the EAP to confirm this list and to motivate in the assessment report, the reason for not including any of the identified specialist study including the provision of photographic evidence of the site situation.

N O	Special ist	Assessment Protocol
0	ict	
	150	
	assess	
	ment	
1	Agricult ural Impact Assessm ent	https://screening.environment.gov.za/ScreeningDownloads/AssessmentProtocols /Gazetted WindAndSolar Agriculture Assessment Protocols.pdf
2	Landsca pe/Visu al Impact Assessm ent	https://screening.environment.gov.za/ScreeningDownloads/AssessmentProtocols /Gazetted General Requirement Assessment Protocols.pdf
3	Archaeo logical and Cultural Heritage Impact Assessm ent	https://screening.environment.gov.za/ScreeningDownloads/AssessmentProtocols /Gazetted_General_Requirement_Assessment_Protocols.pdf
4	Palaeon tology Impact Assessm ent	https://screening.environment.gov.za/ScreeningDownloads/AssessmentProtocols /Gazetted General Requirement Assessment Protocols.pdf
5	Terrestri al Biodiver sity Impact Assessm ent	https://screening.environment.gov.za/ScreeningDownloads/AssessmentProtocols /Gazetted_Terrestrial_Biodiversity_Assessment_Protocols.pdf
6	Aquatic Biodiver sity	https://screening.environment.gov.za/ScreeningDownloads/AssessmentProtocols /Gazetted_Aquatic_Biodiversity_Assessment_Protocols.pdf

7	Impact Assessm ent Civil Aviation Assessm ent	https://screening.environment.gov.za/ScreeningDownloads/AssessmentProtocols /Gazetted_Civil_Aviation_Installations_Assessment_Protocols.pdf
8	Defense Assessm ent	https://screening.environment.gov.za/ScreeningDownloads/AssessmentProtocols /Gazetted_Defence_Installations_Assessment_Protocols.pdf
9	RFI Assessm ent	https://screening.environment.gov.za/ScreeningDownloads/AssessmentProtocols /Gazetted_General_Requirement_Assessment_Protocols.pdf
1 0	Geotech nical Assessm ent	https://screening.environment.gov.za/ScreeningDownloads/AssessmentProtocols /Gazetted_General_Requirement_Assessment_Protocols.pdf
1 1	Socio- Economi c Assessm ent	https://screening.environment.gov.za/ScreeningDownloads/AssessmentProtocols /Gazetted_General_Requirement_Assessment_Protocols.pdf
1 2	Plant Species Assessm ent	https://screening.environment.gov.za/ScreeningDownloads/AssessmentProtocols /Gazetted Plant Species Assessment Protocols.pdf
1 3	Animal Species Assessm ent	https://screening.environment.gov.za/ScreeningDownloads/AssessmentProtocols /Gazetted Animal Species Assessment Protocols.pdf

# Results of the environmental sensitivity of the proposed area.

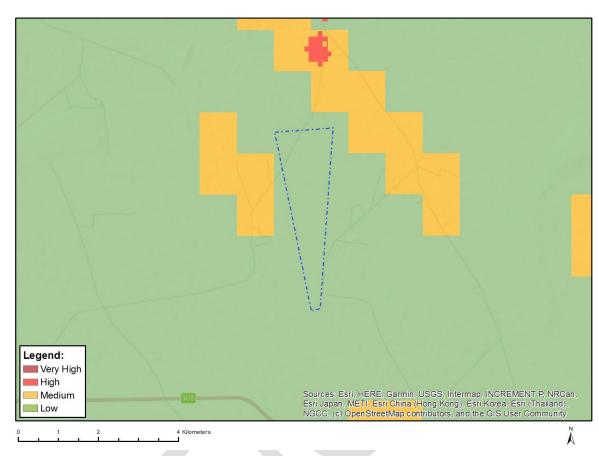
The following section represents the results of the screening for environmental sensitivity of the proposed site for relevant environmental themes associated with the project classification. It is the duty of the EAP to ensure that the environmental themes provided by the screening tool are comprehensive and complete for the project. Refer to the disclaimer.



### MAP OF RELATIVE AGRICULTURE THEME SENSITIVITY

Very High sensitivity	High sensitivity	Medium sensitivity	Low sensitivity
X			

Sensitivity	Feature(s)
High	Annual Crop Cultivation / Planted Pastures Rotation;Land capability;06. Low-Moderate/07. Low-
	Moderate/08. Moderate
Medium	Land capability;06. Low-Moderate/07. Low-Moderate/08. Moderate



### MAP OF RELATIVE ANIMAL SPECIES THEME SENSITIVITY

Where only a sensitive plant unique number or sensitive animal unique number is provided in the screening report and an assessment is required, the environmental assessment practitioner (EAP) or specialist is required to email SANBI at <u>eiadatarequests@sanbi.org.za</u> listing all sensitive species with their unique identifiers for which information is required. The name has been withheld as the species may be prone to illegal harvesting and must be protected. SANBI will release the actual species name after the details of the EAP or specialist have been documented.

Very High sensitivity	High sensitivity	Medium sensitivity	Low sensitivity
			Х

Sensitivity	Feature(s)
Low	Subject to confirmation

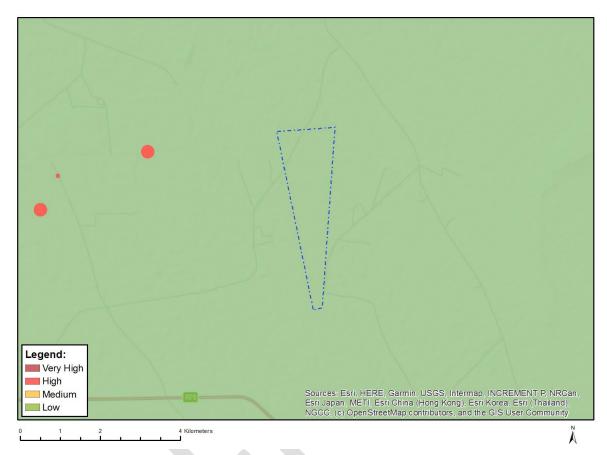
# Legend: Surces: Esi, HERE, Gamin, USGS, Internap, INCREMENT P, NRCan, Esi Uapan, METI, Esi China (Hong Kong), Esi Korea, Esi (Thaiand), NGCG, (c) OpenStreeMap contributors, and the GIS User Community. 0 0 0 0 0 0 0 0

### MAP OF RELATIVE AQUATIC BIODIVERSITY THEME SENSITIVITY

Very High sensitivity	High sensitivity	Medium sensitivity	Low sensitivity
X			

Sensitivity	Feature(s)
Low	Low sensitivity
Very High	Wetlands and Estuaries

# MAP OF RELATIVE ARCHAEOLOGICAL AND CULTURAL HERITAGE THEME SENSITIVITY



Very High sensitivity	High sensitivity	Medium sensitivity	Low sensitivity
			Х

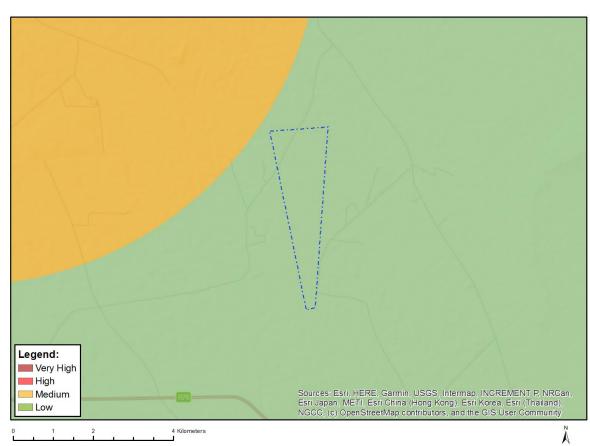
Sensitivity	Feature(s)
Low	Low sensitivity

### MAP OF RELATIVE AVIAN THEME SENSITIVITY



Very High sensitivity	High sensitivity	Medium sensitivity	Low sensitivity
			Х

Sensitivity	Feature(s)
Low	Low Sensitivity



### MAP OF RELATIVE CIVIL AVIATION (SOLAR PV) THEME SENSITIVITY

Very High sensitivity	High sensitivity	Medium sensitivity	Low sensitivity
			Х

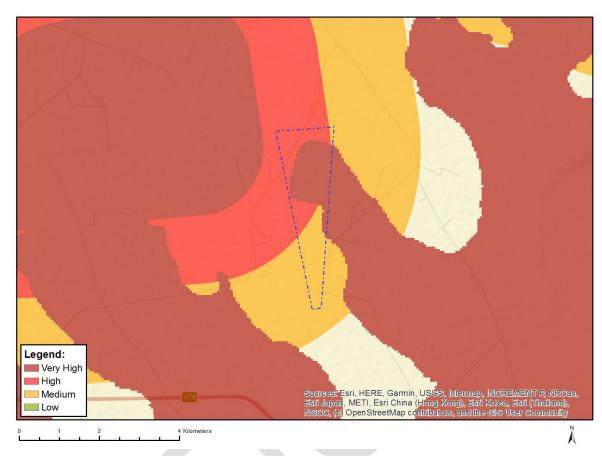
Sensitivity	Feature(s)
Low	No major or other types of civil aviation aerodromes

### MAP OF RELATIVE DEFENCE THEME SENSITIVITY



Very High sensitivity	High sensitivity	Medium sensitivity	Low sensitivity
			Х

Sensitivity	Feature(s)
Low	Low sensitivity



### MAP OF RELATIVE LANDSCAPE (SOLAR) THEME SENSITIVITY

Very High sensitivity	High sensitivity	Medium sensitivity	Low sensitivity
X			

Sensitivity Feature(s)	
High	Slope between 1:4 and 1:10
High	Between 1.5 and 3 km of a nature reserve
Medium	Between 3 and 5 km of a nature reserve
Very High	Mountain tops and high ridges

### MAP OF RELATIVE PALEONTOLOGY THEME SENSITIVITY

Legend: Very High			
Medium Low		Sources; Esri, HERE, Garmin, USGS, Intermap, INCREMENT P, NRC Esri Japan, METI, Esri China (Hong Kong), Esri Korea, Esri (Thailanc NGCC, (c) OpenStreetMap contributors, and the GIS User Communit	d),
	2 4 Kilometers		X

Very High sensitivity	High sensitivity	Medium sensitivity	Low sensitivity
X			

Sensitivity	Feature(s)
Medium	Features with a Medium paleontological sensitivity
Very High	Features with a Very High paleontological sensitivity

# Legend: Surces: Est. HERE; Gama, USGS, Interrup, INCREMENT P. NCRA. Est.uspan, METI, Est. China (Hong Kong), Est. Korea, Est. (Thatang), NGCEMENT P. NCRA. Surces: Status (Here); Surces

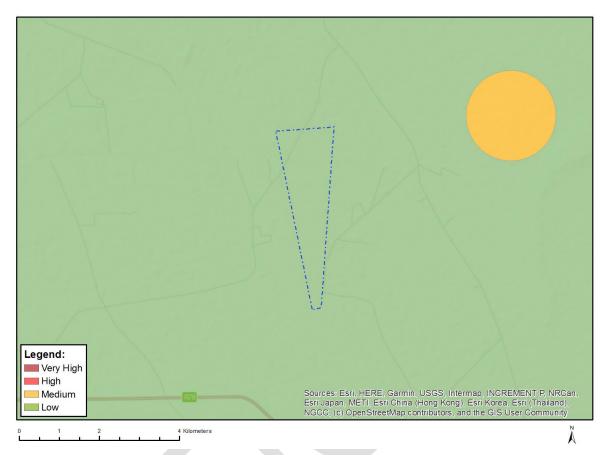
### MAP OF RELATIVE PLANT SPECIES THEME SENSITIVITY

Where only a sensitive plant unique number or sensitive animal unique number is provided in the screening report and an assessment is required, the environmental assessment practitioner (EAP) or specialist is required to email SANBI at <u>eiadatarequests@sanbi.org.za</u> listing all sensitive species with their unique identifiers for which information is required. The name has been withheld as the species may be prone to illegal harvesting and must be protected. SANBI will release the actual species name after the details of the EAP or specialist have been documented.

Very High sensitivity	High sensitivity	Medium sensitivity	Low sensitivity
			Х

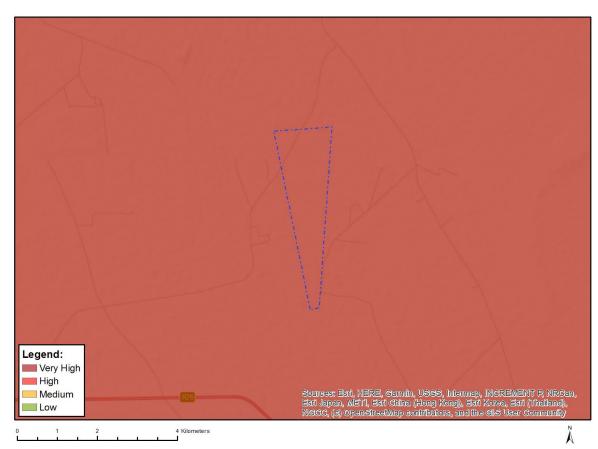
Sensitivity	Feature(s)
Low	Low Sensitivity

### MAP OF RELATIVE RFI THEME SENSITIVITY



Very High sensitivity	High sensitivity	Medium sensitivity	Low sensitivity
			Х

Sensitivity	Feature(s)
Low	Low sensitivity



### MAP OF RELATIVE TERRESTRIAL BIODIVERSITY THEME SENSITIVITY

Very High sensitivity	High sensitivity	Medium sensitivity	Low sensitivity
X			

Sensitivity	Feature(s)
Very High	Endangered ecosystem