

the **DEDECT**

Department:

Economic Development, Environment, Conservation and Tourism

North West Provincial Government **Republic of South Africa**

Agricentre Building Cnr. Dr. James Moroka & Stadium Road Private Bag X2039, Mmabatho, 2735

DIRECTORATE: ENVIRONMENTAL QUALITY & PROTECTION

Tel: (018) 389 5959/ 5156 Fax: (018) 389 5006 Smukhola@nwpg.gov.za

Basic Assessment Report for the Closure of the Pudimoe (Interim Operational) Waste License Application NWP/WM/DR2/2013/15 Greater Taung Local Municipality

	(For official use only)
File Reference Number:	
Application Number:	
Date Received:	

Basic assessment report in terms of the Environmental Impact Assessment Regulations, 2010, promulgated in terms of the National Environmental Management Act, 1998 (Act No. 107 of 1998), as amended.

Kindly note that:

- 1. This **basic assessment report** is a standard report that may be required by a competent authority in terms of the EIA Regulations, 2010 and is meant to streamline applications. Please make sure that it is the report used by the particular competent authority for the activity that is being applied for.
- 2. The report must be typed within the spaces provided in the form. The size of the spaces provided is not necessarily indicative of the amount of information to be provided. The report is in the form of a table that can extend itself as each space is filled with typing.
- 3. Where applicable **tick** the boxes that are applicable in the report.
- 4. An incomplete report may be returned to the applicant for revision.
- 5. The use of "not applicable" in the report must be done with circumspection because if it is used in respect of material information that is required by the competent authority for assessing the application, it may result in the rejection of the application as provided for in the regulations.
- 6. This report must be handed in at offices of the relevant competent authority as determined by each authority.
- 7. No faxed or e-mailed reports will be accepted.
- 8. The report must be compiled by an independent environmental assessment practitioner.
- Unless protected by law, all information in the report will become public information on receipt by the competent authority. Any interested and affected party should be provided with the information contained in this report on request, during any stage of the application process.
- 10. A competent authority may require that for specified types of activities in defined situations only parts of this report need to be completed.

SECTION A: ACTIVITY INFORMATION

Has a specialist been consulted to assist with the completion of this section?

YES NO X

If YES, please complete the form entitled "Details of specialist and declaration of interest"

for appointment of a specialist for each specialist thus appointed:

Any specialist reports must be contained in Appendix D.

1. ACTIVITY DESCRIPTION

Describe the activity, which is being applied for, in detail1:

Project Description

The application is for a waste management licence for the closure of the decommissioned and unlicensed Pudimoe (interim operations) landfill site located at Pudimoe in the Greater Taung Local Municipality.

NW-DEDECT Reference: NWP/WM/DR2/2013/15

The listed activity applied for

The listed NEM:WA activity is: Category A, Activity 14, The decommissioning of a facility for waste management activity listed in Category A or B of this schedule published in GN. 921 of 29 November 2013.

Scope of the application

Phase	Included in the scope of this application	Responsibility	Where/how to address		
Interim operation of the landfill site	No	Municipality	Detailed interim operations of the landfill site as derived from the pre-closure conditions and closure plan in the EMPr (Appendix F)		
Pre-closure conditions	Yes	СЕМ	Addressed as part of the EMPr (Appendix F)		
Closure plan/EMPr to inform closure design	Yes	CEM	Addressed as part of the EMPr (Appendix F)		
Closure design and approval	No	Municipality to appoint registered Consulting Engineer	Detailed closure plan, project plan, design plan and drawings		
Detailed design requirements (closure/remedial design, design of storm	No	Municipality to appoint registered Consulting Engineer	It is proposed that the Pudimoe landfill site (interim operations) should be closed in two stages. The waste on		

¹ Please note that this description should not be a verbatim repetition of the listed activity as contained in the relevant Government Notice, but should be a brief description of activities to be undertaken as per the project description.

water management, leachate management, settlement/surface pondage), plan drawings, and long and short term stability.			the site should be gathered in a cell or void, covered, capped and rehabilitated. However, a cell / void should be kept operational, but that should be operated in an environmentally responsible manner (as per EMPr conditions in Appendix F). It is not possible to do a detailed closure design and planning proposals for this site at this stage. The proponent needs to make provision for this in its IDP as well as the short to medium expenditure framework. The closure of this site is the responsibility of the Dr. Ruth Segomotsi Mompati District Municipality. The District Municipality is experiencing challenges to leverage MIG funds for waste related projects and no detailed provision is made in its IDP for this project. It is therefore not known how long it will take before the Dr. Ruth Segomotsi Mompati District Municipality is in a position to commence with work and how the conditions at the site will change in the interim. Hence the approach to do the final closure designs and planning when the project can be implemented. It is imperative that the DEDECT and the DWA sign off on these final designs. Refer to the EMPr in Appendix F.
Alternative waste disposal options – new licensed landfill site	Not applicable	Municipality	Waste to be disposed of at new licensed landfill site in Pudimoe once in operation.
Alternative waste disposal options – transfer station	Not applicable	Municipality	Waste to be disposed of at new landfill site in Pudimoe once in operation.
Post-closure care and maintenance	Yes	СЕМ	Addressed as part of the EMPr (Appendix F)
Post-closure hand-over documents	No	Municipality to appoint registered	Documents to be generated and handed over to the

		Consulting Engineer	municipality for implementation
Additional authorisations	Not applicable	Municipality to appoint independent EAP	No additional authorisation identified during EIA.
Rezoning application	Not applicable	Municipality	No rezoning application required.

Site Location

The Dr Ruth Segomotsi Mompati District Municipality has established and operate an interim operations landfill site approximately 800 m to the east of the abandoned landfill site. This temporary new site is established in a guarry on communal land that is zoned for agricultural use. The site is not licensed.

The property description is RE Farm Taung 894 HN.

The site is located on communally owned land managed by the Batlhaping ba ga Baphuduhucwana Traditional Council.

Note: The abandoned waste site at Pudimoe is located on the low ridge that runs north-south, almost southeast of the water reservoir. This site is located adjacent to the houses on the eastern edge of the Pudimoe village to the north of the R 504. This site will be rehabilitated and closed.

The District Municipality identified a new area for a regional landfill site. There has been a licenced issued to this new site i.t.o. NEM:WA, however it would only be commissioned when funds are available.

The area to the east of the current Pudimoe site is open veld and it zoned for agriculture.

The waste site is located within the Greater Taung local municipality and the Dr Ruth Segomotsi Mompati District Municipality.

The Dr Ruth Segomotsi Mompati District Municipality is responsible for closing the site.

Zonation of the land

The land is zoned for agricultural use and the desired post closure use of the land is intended to be for grazing purposes as well.

Land ownership

The land belongs to the state and is communally co-managed by the Greater Taung local municipality and the Batlhaping baga Baphuduhucwana Traditional Council.

Operating entity

The Dr Ruth Segomotsi Mompati District Municipality is responsible for managing the interim operations facility.

Waste site characteristics and interim operations

The current interim operations waste disposal site is not formally classified, but it is estimated to be GCBand is about 5140 m² in extent.

This site is a very small site in terms of the quantity of waste currently disposed of at the landfill, and this waste is not covered.

The domestic waste is disposed of on the surface. (See Fig PI05 in Attachment C).

The interim operations waste site is not fenced, with no access control.

Closure activities

The waste site needs to be lawfully closed in two phases and ultimately be rehabilitated. The site cannot be closed immediately due to challenges with waste disposal, as the future licensed Pudimoe landfill site is still under construction.

The waste is uncovered and there are no formal statistics on the quantity of waste disposed of. The current waste on the site will be disposed of in cell / void on the site. It will be covered and capped according to the DWA specifications². However, there should be a cell or trench for the interim operation while waiting for the new site to be commissioned.

Ultimate closure will be finalised by covering the remaining waste, levelling the site to the shape of the surrounding area, and seeding with indigenous grass for rehabilitation.

Waste recyclers

The waste reclaimers and recyclers will have to be accommodated at the new landfill site that is still under construction. The municipality will have to observe registration and safety conditions for the waste recyclers on the municipal landfill sites.

2. FEASIBLE AND REASONABLE ALTERNATIVES

"alternatives", in relation to a proposed activity, means different means of meeting the general purpose and requirements of the activity, which may include alternatives to—

- (a) the property on which or location where it is proposed to undertake the activity;
- (b) the type of activity to be undertaken:
- (c) the design or layout of the activity;
- (d) the technology to be used in the activity;
- (e) the operational aspects of the activity; and
- (f) the option of not implementing the activity.

Describe alternatives that are considered in this application. Alternatives should include a consideration of all possible means by which the purpose and need of the proposed activity could be accomplished in the specific instance taking account of the interest of the applicant in the activity. The no-go alternative must in all cases be included in the assessment phase as the baseline against which the impacts of the other alternatives are assessed. The determination of whether site or activity (including different processes etc.) or both is appropriate needs to be informed by the specific circumstances of the activity and its environment. After receipt of this report the competent authority may also request the applicant to assess additional alternatives that could possibly accomplish the purpose and need of the proposed activity if it is clear that realistic alternatives have not been considered to a reasonable extent.

Description of alternatives considered in this application:

It is proposed that the interim operations landfill site should be closed in two phases. The waste on the current site should be gathered in a cell or void, covered and capped. The site cannot be closed immediately due to challenges with waste disposal in the area while the future Pudimoe landfill site is still under construction. Therefore, a cell or void should be kept operational, but it

² Letter by K.Legge: DWA Civil Design; Ref 16/1/1/2/4, 31 January 2014.

should be operated in an environmentally responsible manner (as per EMPr conditions in Appendix F). Ultimate closure will be finalised with covering the remaining waste, levelling the site to the shape of the surrounding area, and seeding with indigenous grass for rehabilitation.

The no-go option is included as a compulsory alternative, but it is not the recommended option, since it would imply that the unlicensed status of the landfill site would be retained.

Paragraphs 3 – 13 below should be completed for each alternative.

3. ACTIVITY POSITION

Indicate the position of the activity using the latitude and longitude of the centre point of the site for each alternative site. The co-ordinates should be in degrees and decimal minutes. The minutes should have at least three decimals to ensure adequate accuracy. The projection that must be used in all cases is the WGS84 spheroid in a national or local projection.

Latitude (S):

List alternative sites, if applicable.

Latitude (S):	Longitude (E):
	Latitude (S):

Alternative S1³ (preferred or only site alternative)

Alternative S2 (if any) Not Applicable

Alternative S3 (if any) Not Applicable

27º	24'11.9"	24º	44'21.6"
0	1	0	•
0	1	0	(

Longitude (E):

In the case of linear activities:

Alternative: Not Applicable

Alternative S1 (preferred or only route

alternative)

Starting point of the activity

Middle/Additional point of the activity

End point of the activity

Alternative S2 (if any)

- Starting point of the activity
- Middle/Additional point of the activity
- End point of the activity

Alternative S3 (if any)

0	1	0	1
0	6	0	4
0	6	0	4

	0		0	(
	0	4	0	'
L				
	0	4	0	'
L				

³ "Alternative S.." refer to site alternatives.

					1		
Starting point of the activity	0	'	0	'			
Middle/Additional point of the activity	0		0	1			
End point of the activity	0		0	6			
For route alternatives that are longer than 500m, please provide an addendum with co-ordinates taken every 250 meters along the route for each alternative alignment. 4. PHYSICAL SIZE OF THE ACTIVITY							
4. PHYSICAL SIZE OF THE ACTIVITY							
Indicate the physical size of the pactivities/technologies (footprints):	oreferred	activity/tec	hnology	as well as	alternative		
The size of the landfill site that requires decommi	ssioning ar	nd closure is:	0.51 ha.				
					I		
Alternative: : Not Applicable			Size of the	e activity:			
Alternative A1 ⁴ (preferred activity alternative)			5140m ²				
Alternative A2 (if any)			m ²				
Alternative A3 (if any)			m ²				
or, for linear activities:					I		
Alternative: : Not Applicable		Len	gth of the a	ctivity:			
Alternative A1 (preferred activity alternative)		М					
Alternative A2 (if any)		M					
Alternative A3 (if any)		М					
Indicate the size of the alternative sites or s Not Applicable	servitudes	s (within whi	ich the abo	ve footprints	will occur): :		
			Size	of the			
Alternative:			site/servit	:ude:			
Alternative A1 (preferred activity alternative)			m ²				
Alternative A2 (if any)			m ²				

⁴ "Alternative A.." refer to activity, process, technology or other alternatives.

m ²		

5. SITE ACCESS

Does ready access to the site exist?

If NO, what is the distance over which a new access road will be built : **Not Applicable**

YES X	NO
m	

Describe the type of access road planned: : Not Applicable

Not Applicable

Include the position of the access road on the site plan and required map, as well as an indication of the road in relation to the site.

: Not Applicable

6. SITE OR ROUTE PLAN:

See Maps PI01, PI02, PI03 and PI04 in Appendix A.

A detailed site or route plan(s) must be prepared for each alternative site or alternative activity. It must be attached as Appendix A to this document.

The site or route plans must indicate the following:

- 6.1 the scale of the plan which must be at least a scale of 1:500;
- 6.2 the property boundaries and numbers of all the properties within 50 metres of the site; See Map Pl02 in Appendix A
- 6.3 the current land use as well as the land use zoning of each of the properties adjoining the site or sites; See Map PI03 and PI04 in Appendix A
- 6.4 the exact position of each element of the application as well as any other structures on the site See Map PI01 in Appendix A
- 6.5 the position of services, including electricity supply cables (indicate above or underground), water supply pipelines, boreholes, street lights, sewage pipelines, storm water infrastructure and telecommunication infrastructure; See Map PI01 in Appendix A
- 6.6 all trees and shrubs taller than 1.8 metres; See Map PI01 in Appendix A
- 6.7 walls and fencing including details of the height and construction material; See Map PI01 in Appendix A
- 6.8 servitudes indicating the purpose of the servitude;
- 6.9 sensitive environmental elements within 100 metres of the site or sites including (but not limited thereto):
 - rivers: See Map PI01 in Appendix A
 - the 1:100 year flood line (where available or where it is required by DWA); See Map PI01 in Appendix
 - ridges; See Map PI01 in Appendix A
 - cultural and historical features; See Map PI01 in Appendix A
 - areas with indigenous vegetation (even if it is degraded or invested with alien species);
 See Map PI01 in Appendix A

- 6.10 for gentle slopes the 1 metre contour intervals must be indicated on the plan and whenever the slope of the site exceeds 1:10, the 500mm contours must be indicated on the plan; and See Map PI01 in Appendix A
- 6.11 the positions from where photographs of the site were taken. See Map PI01 in Appendix A

7. SITE PHOTOGRAPHS

See Appendix B.

Colour photographs from the centre of the site must be taken in at least the eight major compass directions with a description of each photograph. Photographs must be attached under Appendix B to this form. It must be supplemented with additional photographs of relevant features on the site, if applicable.

8. FACILITY ILLUSTRATION

Two illustrations are provided:

- PIO5 indicates the current status of waste disposal (See Appendix C).
- PIO6 indicates the activity post closure (See Appendix C).

A detailed illustration of the activity must be provided at a scale of 1:200 as Appendix C for activities that include structures. The illustrations must be to scale and must represent a realistic image of the planned activity. The illustration must give a representative view of the activity.

9. ACTIVITY MOTIVATION

9(a) Socio-economic value of the activity

What is the expected capital value of the activity on completion?

What is the expected yearly income that will be generated by or as a result of the activity?

Will the activity contribute to service infrastructure?

Is the activity a public amenity?

How many new employment opportunities will be created in the development phase of the activity?

What is the expected value of the employment opportunities during the development phase?

What percentage of this will accrue to previously disadvantaged individuals?

How many permanent new employment opportunities will be created during the operational phase of the activity?

What is the expected current value of the employment opportunities during the first 10 years?

What percentage of this will accrue to previously disadvantaged individuals?

determined To be determined NO YES X NO YES X To be determined Not determined Not determined None Not determined Not determined

To be

9(b) Need and desirability of the activity

Motivate and explain the need and desirability of the activity (including demand for the activity):

The need for the project is vested in the following arguments:

- The landfill site has been operated unlawfully in terms of a NEM:WA, NWA and the land use zonation point of view as the area is zoned for agricultural use. Closure of the site and returning the land agriculture is therefore desirable.
- The Dr. Ruth Segomotsi Mompati District Municipality commissioned a study in 2012, the Solid Waste Planning for the Greater Taung Local Municipality, which excludes the new and licensed regional waste site that is under construction at Pudimoe. This report recommends the closure of the Pudimoe landfill site. This report does however not refer to the abandoned site to the west of the current unlawful waste disposal site. No evidence was found of any budget to close this site.
- The Dr. Ruth Segomotsi Mompati District Municipality IDP (with extracts form the IWMP) for the period 2012-2017 has an objective to close the Pudimoe landfill site once the new Pudimoe Regional landfill site is authorised and operational⁵. Again this report refers to the current, unlawful Pudimoe landfill site.
- A progress report on the progress and plans made with waste management in the Dr. Ruth Segomotsi Mompati District Municipality dated the 3rd of February, 2012 states that cleaning, shaping and capping of old landfill sites was scheduled for December 2014. The Dr. Ruth Segomotsi Mompati District Municipality currently experience challenges to access MIG funds for waste related projects. No evidence was found in any of the reports to authorise the closure of landfill sites.

The desirability of the project is vested in the need to:

 Manage waste more responsibly and lawfully within the Dr. Ruth Segomotsi Mompati District Municipality and the Greater Taung Local Municipality.

NEED:			
1.	Was the relevant provincial planning department involved in the	YES	NO
	application?	X	
2.	Does the proposed land use fall within the relevant provincial planning	YES	NO
	framework?	X 6	
3.	If the answer to questions 1 and / or 2 was NO, please provide further motivation	ation /	
	explanation:		
	Not Applicable		

DESIRA	DESIRABILITY:						
1.	Does the proposed land use / development fit the surrounding area?	YES	NO				
		X					
2.	Does the proposed land use / development conform to the relevant structure	YES	NO				
	plans, SDF and planning visions for the area?	X					
3.	Will the benefits of the proposed land use / development outweigh the	YES	NO				
	negative impacts of it?						
4.	4. If the answer to any of the questions 1-3 was NO, please provide further motivation /						
	explanation:						

⁵ The Pudimoe Regional landfill has not been completed due to financial constraints.

⁶ The SDF dated 2004 of the North West Province was consulted.

	Closure of the Pudimoe (interim operations) landfill operations will bring the land use in alignment with the zonation of the area. The post closure land use will be returned to agriculture for which it is zoned. Operating it as a landfill site will require rezoning.							
5.	Will the proposed land use / development impact on the sense of place?	YES X	NO					
6.	Will the proposed land use / development set a precedent?							
7.	Will any person's rights be affected by the proposed land use / development?	YES	NO X					
8.	Will the proposed land use / development compromise the "urban edge"?	YES	NO X					
9.	If the answer to any of the question 5-8 was YES, please provide further motivation / explanation.							
	The impact of the proposed activity on the sense of place of the area will be positive as the area will be restored to agricultural land use that fits in with the agri-rural character of the area.							
	It will also improve the sense of urban space directly to the west of the site operations waste site is a source of nuisance to the adjacent neighbours.	as the	interim					

BENEFIT	S:		
1.	Will the land use / development have any benefits for society in general?	YES X	NO
2.	Explain: The benefits accrue to the adjacent land owners as the risk of fire ar of cattle to wind-blown plastic will be eliminated.	nd expo	sure
3.	Will the land use / development have any benefits for the local communities where it will be located?	YES X	NO
4.	Explain: The benefits amount to cleaning up, covering the waste gathered in rehabilitating the site that is adjacent to the community living on the eas Pudimoe.		

10. APPLICABLE LEGISLATION, POLICIES AND/OR GUIDELINES

List all legislation, policies and/or guidelines of any sphere of government that are applicable to the application as contemplated in the EIA regulations, if applicable:

Title of legislation, policy or guideline: Administering authority: Date: South Africa's Constitution, 1996 (Act 108 of 1996), National Government 1996 including the Bill of Rights (Chapter 2, Section 24) National Environmental Management Act, 1998 (No. 107 of National Government, and National 1998 1998) (NEMA), including the NEMA Amendment Act, 2008 Department of Environmental Affairs (No. 62 of 2008) NEMA EIA Regulations, 2010 (Government Notice Nos. North West Department of Economic 2010 543, 544, 545 and 546) Development, Conservation and Tourism National Department of Environmental National Environmental Management: Waste Act, 2008 Affairs and Provincial Department of (Act No. 59 of 2008) (NEM:WA) 2008 Development, Environment. Economic 2008 Conservation and Tourism National Department of Environmental List of waste management activities that have, or are likely Affairs and Provincial Department of to have a detrimental effect on the environment (GN. 921), 2013 Economic Development, Environment. 2013 Conservation and Tourism National Department of Environmental Waste Classification and Waste Management Regulations 2013 Affairs and Provincial Department of (GN 634), 2013 Economic Development, Environment,

Title of legislation, policy or guideline:	Administering authority: Date:	
	Conservation and Tourism	
National Norms and Standards for Disposal of Waste to Landfill (GN 636), 2013	National Department of Environmental Affairs and Provincial Department of Economic Development, Environment, Conservation and Tourism	2013
National Norms and Standards for the Assessment of Waste for Landfill Disposal (GN 635), 2013	National Department of Environmental Affairs and Provincial Department of Economic Development, Environment, Conservation and Tourism	2013
National Norms and Standards for the Storage of Waste (GN 926), 2013	National Department of Environmental Affairs and Provincial Department of Economic Development, Environment, Conservation and Tourism	2013
Waste Information Regulations (GN 625), 2012	National Department of Environmental Affairs and Provincial Department of Economic Development, Environment, Conservation and Tourism	2012
National Waste Management Strategy, 2010	National Department of Environmental Affairs and Provincial Department of Economic Development, Environment, Conservation and Tourism	2010
Minimum requirements for waste disposal by landfill, 1998	Department of Water Affairs	1998
Minimum requirements for water monitoring at waste management facilities	Department of Water Affairs	1998
National Environment Management: Air Quality Act, 2004 (Act No. 39 of 2004) (NEM: AQA)	National Department of Environmental Affairs and Provincial Department of Economic Development, Environment, Conservation and Tourism	2004
National Ambient Air Quality Standards in Terms of Section 9(1)(a) and (b) of the National Environmental Management: Air Quality Act, 2004 (Act No. 39 of 2004) (Government Notice No. 1210, 24 December 2009)	National Department of Environmental Affairs and Provincial Department of Economic Development, Environment, Conservation and Tourism	2009
The National Heritage Resources Act, 1999 (Act No 25 of 1999) as amended, particularly Chapter II, Section 38	South African Heritage Resource Agency	1999
The National Water Act, 1998 (Act No. 36 of 1998)	Department of Water Affairs	1998
National Water Resource Strategy, 2013	Department of Water Affairs	2013
Water Services Act, 1997 (Act No. 108 of 1997)	At local authority level	1997
Occupational Health & Safety Act, 1993 (Act No. 85 of 1993)	Department of Labour	1993
Health Act, 1977 (Act 63 of 1977)	Department of Health	1977
Municipal Structures Act, 1998 (Act 117 of 1998)	Local Municipality	1998
Municipal Systems Act , 2000 (Act 32 of 2000)	Local Municipality	2000
North West Provincial Spatial Development Framework	NW Province	2008
Dr. Ruth Segomotsi Mompati District Municipality IWMP 2004	District Municipality	2004
Dr. Ruth Segomotsi Mompati District Municipality IDP 2012-2017	District Municipality	2012
Dr. Ruth Segomotsi Mompati District Municipality Waste Management Progress Report.	District Municipality	2012
Dr. Ruth Segomotsi Mompati District Municipality Solid Waste Planning for Greater Taung Municipality	District Municipality	2012
Greater Taung Local Municipality LUMS	Local Municipality	2005
Greater Taung Local Municipality SDF	Local Municipality	Undated

11. WASTE, EFFLUENT, EMISSION AND NOISE MANAGEMENT

11(a) Solid waste management					
Will the activity produce solid construction waste during the construction/initiation	YES	NO ⁷			
phase?		X			
If yes, what estimated quantity will be produced per month?	m^3				
How will the construction solid waste be disposed of (describe)?					
Where will the construction solid waste be disposed of (describe)? Not applicable					
Not applicable					
Will the activity produce solid waste during its operational phase?	YES	NO X			
If yes, what estimated quantity will be produced per month?	m^3				
How will the solid waste be disposed of (describe)?					
Not applicable					
Where will the solid waste be disposed if it does not feed into a municipal	waste	stream			
(describe)?					
Not applicable					
If the solid waste (construction or operational phases) will not be disposed of in a resite or be taken up in a municipal waste stream, then the applicant should competent authority to determine whether it is necessary to change to an applicat and EIA.	onsult w	rith the			
Can any part of the solid waste be classified as hazardous in terms of the relevant	YES	NO			
legislation?		X			
If yes, inform the competent authority and request a change to an application for sco	ping an	d EIA.			
Is the activity that is being applied for a solid waste handling or treatment facility? YES NO					
, , , , , , , , , , , , , , , , , , , ,		X			
If yes, then the applicant should consult with the competent authority to determine necessary to change to an application for scoping and EIA.	e wheth	er it is			
11(b) Liquid effluent		VEO	NO		
Will the activity produce effluent, other than normal sewage, that will be disposed municipal sewage system?	d of in a	YES	NO X		
If yes, what estimated quantity will be produced per month?		m ³			
Will the activity produce any effluent that will be treated and/or disposed of on site?)	Yes	NO		
			X		
If yes, the applicant should consult with the competent authority to determine whe necessary to change to an application for scoping and EIA.	ther it is				
Will the activity produce effluent that will be treated and/or disposed of at another fa	acility?	YES	NO		
			X		
If yes, provide the particulars of the facility:					
Facility name:					
Contact person:					
Postal address:					
Postal code:					
Telephone:			Cell:		
E-mail:			Fax:		

⁷ The activity itself (landfill site) will not produce solid waste, however, the application is for the closure of a landfill site which received solid waste during its operational phase. The preferred alternative is to relocate the waste to the new Pudimoe Regional Waste Landfill Facility.

Describe the measures that will be taken to ensure the optimal reuse or recycling of waste water, if any:

Not applicable

11(c) Emissions into the atmosphere

Will the activity release emissions into the atmosphere?

If yes, is it controlled by any legislation of any sphere of government?

YES X	NO
YES	NO X

If yes, the applicant should consult with the competent authority to determine whether it is necessary to change to an application for scoping and EIA. If no, describe the emissions in terms of type and concentration:

The following emissions are expected at the landfill site:

- Dust emissions from the movement, deposition and covering of waste on-site, as well as dust generated from the surface of the landfill due to wind and erosion;
- Vehicles exhaust emissions.

11(d) Generation of noise

Will the activity generate noise?

If yes, is it controlled by any legislation of any sphere of government?

YES X	NO
YES	NO X

If yes, the applicant should consult with the competent authority to determine whether it is necessary to change to an application for scoping and EIA.

If no, describe the noise in terms of type and level:

Noise may be generated by vehicles and earth-moving activities during the decommissioning and closure phase of the proposed activity.

Noise levels are not expected to be significant in relation to the existing activities on site and in its surroundings.

Noise will be limited to normal working hours.

12. WATER USE


Please indicate the source(s) of water that will be used for the activity by ticking the appropriate box (es)

municipal	water board	groundwater	river, stream, dam	other	the activity will not use
			or lake		water X

If water is to be extracted from groundwater, river, stream, dam, lake or any other natural feature, please indicate

the volume that will be extracted per month:

Does the activity require a water use permit from the Department of Water Affairs?



If yes, please submit the necessary application to the Department of Water Affairs and attach proof thereof to this application if it has been submitted.

13. ENERGY EFFICIENCY

Describe the design measures, if any, that have been taken to ensure that the activity is energy efficient:

No energy usage on-site except for the hydrocarbon use during site works and transportation of waste.

Describe how alternative energy sources have been taken into account or been built into the design of the activity, if any:

No energy usage on-site except for the hydrocarbon use during site works and transportation of waste.

SECTION B: SITE/AREA/PROPERTY DESCRIPTION

The interim operations waste site at Pudimoe is located in the open veld, almost east of the water reservoir. This site is located on the eastern edge of the Pudimoe village to the north of the R 504. See Fig Pl01, Pl07 and Pl08 in Annexure A.

The property description is RE Farm Taung 894 HN.


It is located on communally owned land managed by the Batlhaping ba ga Baphuduhucwana Traditional Council.

Important notes:

For linear activities (pipelines, etc) as well as activities that cover very large sites, it may be necessary to
complete this section for each part of the site that has a significantly different environment. In such cases
please complete copies of Section C and indicate the area, which is covered by each copy No. on the Site
Plan.

Section	С	Copy	No.	
(e.g. A):		- 7		
(0.9.7.9.				

- 2. Paragraphs 1 6 below must be completed for each alternative.
- 3. Has a specialist been consulted to assist with the completion of this section?



If YES, please complete the form entitled "Details of specialist and declaration of interest" for each specialist thus appointed:

All specialist reports must be contained in Appendix D.

Property description/physical address:

The interim operations waste site at Pudimoe is located on the quarried open valley veld, and it is east of the water reservoir. This site is located on the eastern edge of the Pudimoe village to the north of the R 504. See Fig Pl01, Pl07 and Pl08 in Annexure A.

The property description is RE Farm Taung 894 HN.

(Farm name, portion etc.) Where a large number of properties are involved (e.g. linear activities), please attach a full list to this application.

The property description is RE Farm Taung 894 HN

In instances where there is more than one town or district involved, please attach a list of towns or districts to this application.

Current land-use zoning:

Agricultural.

In instances where there is more than one current land-use zoning, please attach a list of current land use zonings that also indicate which portions each use pertains to, to this application.

Is a change of land-use or a consent use application required?

Must a building plan be submitted to the local authority?

YES	NO X
YES	NO
	X

Locality map:

An A3 locality map must be attached to the back of this document, as Appendix A. The scale of the locality map must be relevant to the size of the development (at least 1:50 000. For linear activities of more than 25 kilometres, a smaller scale e.g. 1:250 000 can be used. The scale must be indicated on the map.) The map must indicate the following:

- an indication of the project site position as well as the positions of the alternative sites, if any; (See Map PI07 and PI08 in Appendix A)
- road access from all major roads in the area; (See Map PI07 and PI08 in Appendix A)
- road names or numbers of all major roads as well as the roads that provide access to the site(s); (See Map PI07 and PI08 in Appendix A)
- all roads within a 1km radius of the site or alternative sites; and (See Map PI07 and PI08 in Appendix A)
- a north arrow; (See Map Pl07 and Pl08 in Appendix A)
- a legend; and (See Map PI07 and PI08 in Appendix A)
- locality GPS co-ordinates (Indicate the position of the activity using the latitude and longitude of the centre point of the site for each alternative site. The coordinates should be in degrees and decimal minutes. The minutes should have at least three decimals to ensure adequate accuracy. The projection that must be used in all cases is the WGS84 spheroid in a national or local projection) (See Map PI07 and PI08 in Appendix A).

1. GRADIENT OF THE SITE

Indicate the general gradient of the site.

Alternative S1:

Flat	1:50 –	1:20 – 1:15	1:15 – 1:10	1:10 – 1:7,5	1:7,5 – 1:5	Steeper	than
	1:20 X					1:5	

Alternative S2 (if any):

Flat	1:50 –	1:20 – 1:15	1:15 – 1:10	1:10 – 1:7,5	1:7,5 – 1:5	Steeper	than
	1:20					1:5	

Alternative S3 (if any):

Flat	1:50 –	1:20 – 1:15	1:15 – 1:10	1:10 – 1:7,5	1:7,5 – 1:5	Steeper	than
	1:20					1:5	

2. LOCATION IN LANDSCAPE

The site is located on the crest of a flow ridge.

The surrounding land is being used for communal grazing purposes, while the eastern extremity of the Pudimoe village is directly adjacent to the west of the site.

Clusters of Acacia karroo and grassland occur around the quarry and the landfill.

The site and the surrounding area is classified by SANBI as: CBA 2

This means:

- Near-natural landscapes.
- Ecosystems and species largely intact and undisturbed.
- Areas with intermediate irreplaceability or some flexibility in terms of area required to meet biodiversity targets. There are options for loss of some components of biodiversity in these landscapes without compromising our ability to achieve targets.
- These are landscapes that are approaching but have not passed their limits of acceptable change.

Indicate the landform(s) that best describes the site:

NB: Indicate by highlighting/ticking

2.1 Ridgeline

2.2 Plateau Flat X

- 2.3 Side slope of hill/mountain
- 2.4 Closed valley
- 2.5 Open valley
- 2.6 Plain
- 2.7 Undulating plain / low hills
- 2.8 Dune
- 2.9 Seafront

3. GROUNDWATER, SOIL AND GEOLOGICAL STABILITY OF THE SITE

The waste site is located on the limestone layer of the Tertiary to recent age forming a flat plateau that is underlain by the Ventersdorp lavas.

The soil on site is thin and rocky of the Mispah form.

The average ground water level is 13 metres below ground level. The preferential flow of ground water is from north to south-west. The proposed locations of monitoring boreholes are indicated on Map PI01 in Appendix A.

No ground water quality information is available for the Pudimoe landfill site and immediate surroundings.

Is the site(s) located on any of the following (tick the appropriate boxes)?

	Alternative S1:		Alternative S2 (if any):		Alternative S3 (if any):	
Shallow water table (less than 1.5m deep)	YES	NO X	YES	NO	YES	NO
Dolomite, sinkhole or doline areas	YES	NO X	YES	NO	YES	NO
Seasonally wet soils (often close to water bodies)	YES	NO X	YES	NO	YES	NO
Unstable rocky slopes or steep slopes with loose soil	YES	NO X	YES	NO	YES	NO
Dispersive soils (soils that dissolve in water)	YES	NO X	YES	NO	YES	NO
Soils with high clay content (clay fraction more than 40%)	YES	NO X	YES	NO	YES	NO
Any other unstable soil or geological feature	YES	NO X	YES	NO	YES	NO
An area sensitive to erosion	YES	NO X	YES	NO	YES	NO

If you are unsure about any of the above or if you are concerned that any of the above aspects may be an issue of concern in the application, an appropriate specialist should be appointed to assist in the completion of this section. (Information in respect of the above will often be available as part of the project information or at the planning sections of local authorities. Where it exists, the 1:50 000 scale Regional Geotechnical Maps prepared by the Council for Geo Science may also be consulted).

4. GROUNDCOVER

Indicate the types of groundcover present on the site:

The landfill site is located in the Vegetation Unit and Topographical Features number SVk 7 the Ghaap Plateau Vaalbosveld.

The SVk 7 veld type and especially Ghaap escarpment is known for seventeen red data and protected species are known to occur in habitats along the Ghaap escarpment in habitats similar to the Taung guarry.

The location of all identified rare or endangered species or other elements should be accurately indicated on the site plan(s). See Fig Pl01 in Appendix A.

The site and the surrounding area are classified by SANBI and the NWPSDF as: CBA 2.

This means:

- Near-natural landscapes:
- Ecosystems and species largely intact and undisturbed.
- Areas with intermediate irreplaceability or some flexibility in terms of area required to meet biodiversity targets. There are options for loss of some components of biodiversity in these landscapes without compromising our ability to achieve targets.

These are landscapes that are approaching but have not passed their limits of acceptable change.

Natural veld - good condition ^E	Natural veld with scattered aliens ^E	Natural veld with heavy alien infestation ^E	Veld dominated by alien species ^E	Gardens
Sport field	Cultivated land	Paved surface	Building or other structure	Bare soil X8

If any of the boxes marked with an "E "is ticked, please consult an appropriate specialist to assist in the completion of this section if the environmental assessment practitioner doesn't have the necessary expertise.

5. LAND USE CHARACTER OF SURROUNDING AREA

Indicate land uses and/or prominent features that does currently occur within a 500m radius of the site and give description of how this influences the application or may be impacted upon by the application:

The character of the area to the east is rural, agricultural and to the west and north is urban.

Closure of the site will impact positively on the sense of place of the urban landscape to the west as the general aesthetics will be improved. The impact on the agricultural practises and the natural will to most be is marginally positive.

NB: Indicate by highlighting/ticking

- 5.1 Natural area X
- 5.2 Low density residential
- 5.3 Medium density residential X
- 5.4 High density residential
- 5.5 Informal residential X
- 5.6 Retail commercial & warehousing
- 5.7 Light industrial
- 5.8 Medium industrial AN

⁸ The site itself is bare soil, while the veld to the east and south is of the Ghaap Plateau Vaalbosveld type with known endemics and rare species.

- 5.9 Heavy industrial AN
- 5.10 Power station
- 5.11 Office/consulting room
- 5.12 Military or police base/station/compound
- 5.13 Spoil heap or slimes dam^A
- 5.14 Quarry, sand or borrow pit
- 5.15 Dam or reservoir
- 5.16 Hospital/medical centre
- 5.17 School
- 5.18 Tertiary education facility
- 5.19 Church
- 5.20 Old age home
- 5.21 Sewage treatment plant^A
- 5.22 Train station or shunting yard N
- 5.23 Railway line N
- 5.24 Major road (4 lanes or more) N
- 5.25 Airport N
- 5.26 Harbour
- 5.27 Sport facilities
- 5.28 Golf course
- 5.29 Polo fields
- 5.30 Filling station #
- 5.31 Landfill or waste treatment site
- 5.32 Plantation
- 5.33 Agriculture X
- 5.34 River, stream or wetland
- 5.35 Nature conservation area
- 5.36 Mountain, koppie or ridge

- 5.37 Museum
- 5.38 Historical building
- 5.39 Protected Area
- 5.40 Graveyard
- 5.41 Archaeological site
- 5.42 Other land uses (specify)

If any of the features marked with an "N "are highlighted or ticked, how this impact will / be impacted upon by the proposed activity?

Not Applicable

If any of the features marked with an "An" are highlighted or ticked, how will this impact / be impacted upon by the proposed activity?

If YES, specify and explain:

If YES, specify:

Not Applicable

If any of the features marked with an "H" are highlighted or ticked, how will this impact / be impacted upon by the proposed activity.

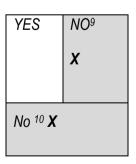
If YES, specify and explain: Not Applicable

If YES, specify: Not Applicable

6. CULTURAL/HISTORICAL FEATURES

Are there any signs of culturally or historically significant elements, as defined in section 2 of the National Heritage Resources Act, 1999, (Act No. 25 of 1999), including

Archaeological or palaeontological sites, on or close (within 20m) to the site?



⁹ According to the South African Heritage Resource Information System (SAHRIS) there are no declared archaeological or paleontological sites with 20 metres from the site.

According to the South African Heritage Resource Information System (SAHRIS) there are no declared archaeological or paleontological sites with 20 metres from the site

¹⁰ In terms of section 38 of the National Heritage Resources Act (25 of 1999), the activities related to the closure of the existing waste disposal site at Pudimoe (interim operations) does not exceed 5000m² in extent.

If	YES,	Not
explain:		1400

Not Applicable

If uncertain, conduct a specialist investigation by a recognised specialist in the field to establish whether there is such a feature(s) present on or close to the site.

Briefly explain the findings of the specialist:

Not Applicable

Will any building or structure older than 60 years be affected in any way?

Is it necessary to apply for a permit in terms of the National Heritage Resources Act, 1999 (Act 25 of 1999)?

YES	NO
	X
YES	NO
	X

If yes, please submit or, make sure that the applicant or a specialist submits the necessary application to SAHRA or the relevant provincial heritage agency and attach proof thereof to this application if such application has been made.

In terms of section 38 of the National Heritage Resources Act (25 of 1999), the activities related to the closure of the existing waste disposal site at Pudimoe (interim operations) does not exceed 5000m² in extent.

SECTION C: PUBLIC PARTICIPATION

The entire public participation process, outcomes and evidence are recorded in Appendix G1.

1. ADVERTISEMENT

The person conducting a public participation process must take into account any guidelines applicable to public participation as contemplated in section 24J of the Act and must give notice to all potential interested and affected parties of the application which is subjected to public participation by—

- (a) fixing a notice board (of a size at least 60cm by 42cm; and must display the required information in lettering and in a format as may be determined by the competent authority) at a place conspicuous to the public at the boundary or on the fence of—
 - (i) the site where the activity to which the application relates is or is to be undertaken; and
 - (ii) any alternative site mentioned in the application;
- (b) giving written notice to—
 - (i) the owner or person in control of that land if the applicant is not the owner or person in control of the land:

- (ii) the occupiers of the site where the activity is or is to be undertaken or to any alternative site where the activity is to be undertaken;
- (iii) owners and occupiers of land adjacent to the site where the activity is or is to be undertaken or to any alternative site where the activity is to be undertaken;
- (iv) the municipal councillor of the ward in which the site or alternative site is situated and any organisation of ratepayers that represent the community in the area;
- (v) the municipality which has jurisdiction in the area;
- (vi) any organ of state having jurisdiction in respect of any aspect of the activity; and
- (vii) any other party as required by the competent authority;
- (c) placing an advertisement in—
 - (i) one local newspaper; or
 - (ii) any official *Gazette* that is published specifically for the purpose of providing public notice of applications or other submissions made in terms of these Regulations;
- (d) placing an advertisement in at least one provincial newspaper or national newspaper, if the activity has or may have an impact that extends beyond the boundaries of the metropolitan or local municipality in which it is or will be undertaken: Provided that this paragraph need not be complied with if an advertisement has been placed in an official *Gazette* referred to in subregulation 54(c)(ii); and
- (e) using reasonable alternative methods, as agreed to by the competent authority, in those instances where a person is desiring of but unable to participate in the process due to—
 - (i) illiteracy;
 - (ii) disability; or
 - (iii) any other disadvantage.

2. CONTENT OF ADVERTISEMENTS AND NOTICES

A notice board, advertisement or notices must:

- (a) indicate the details of the application which is subjected to public participation; and
- (b) state—
 - (i) that the application has been submitted to the competent authority in terms of these Regulations, as the case may be;
 - (ii) whether basic assessment or scoping procedures are being applied to the application, in the case of an application for environmental authorisation;
 - (iii) the nature and location of the activity to which the application relates;
 - (iv) where further information on the application or activity can be obtained; and

(iv) the manner in which and the person to whom representations in respect of the application may be made

3. PLACEMENT OF ADVERTISEMENTS AND NOTICES

Where the proposed activity may have impacts that extend beyond the municipal area where it is located, a notice must be placed in at least one provincial newspaper or national newspaper, indicating that an application will be submitted to the competent authority in terms of these regulations, the nature and location of the activity, where further information on the proposed activity can be obtained and the manner in which representations in respect of the application can be made, unless a notice has been placed in any *Gazette* that is published specifically for the purpose of providing notice to the public of applications made in terms of the EIA regulations.

Advertisements and notices must make provision for all alternatives.

4. DETERMINATION OF APPROPRIATE MEASURES

The practitioner must ensure that the public participation is adequate and must determine whether a public meeting or any other additional measure is appropriate or not based on the particular nature of each case. Special attention should be given to the involvement of local community structures such as Ward Committees, ratepayers associations and traditional authorities where appropriate. Please note that public concerns that emerge at a later stage that should have been addressed may cause the competent authority to withdraw any authorisation it may have issued if it becomes apparent that the public participation process was inadequate.

COMMENTS AND RESPONSE REPORT

The practitioner must record all comments and respond to each comment of the public before the application is submitted. The comments and responses must be captured in a comments and response report as prescribed in the EIA regulations and be attached to this application. The comments and response report must be attached under Appendix E.

6. AUTHORITY PARTICIPATION

Please note that a complete list of all organs of state and or any other applicable authority with their contact details must be appended to the basic assessment report or scoping report, whichever is applicable.

Authorities are key interested and affected parties in each application and no decision on any application will be made before the relevant local authority is provided with the opportunity to give input.

List of authorities informed:

- North-West Department of Economic Development, Environment, Conservation and Tourism (DEDECT);
- NW Department of Local Government and Traditional Affairs
- Department of Water Affairs (National and Regional Offices);
- Department of Agriculture, Forestry and Fisheries (DAFF);
- The South African Heritage Resource Authority (SAHRA);
- Dr. Ruth Segomotsi Mompati District Municipality
- Greater Taung Local Municipality;

See the list of I&AP's attached to **Appendix G1**.

List of authorities from whom comments have been received:

- NW Department of Local Government and Traditional Affairs
- Department of Water Affairs (National and Regional Offices);
- Department of Agriculture, Forestry and Fisheries (DAFF); and
- Dr. Ruth Segomotsi Mompati District Municipality

7. CONSULTATION WITH OTHER STAKEHOLDERS

Note that, for linear activities, or where deviation from the public participation requirements may be appropriate, the person conducting the public participation process may deviate from the requirements of that sub-regulation to the extent and in the manner as may be agreed to by the competent authority.

Proof of any such agreement must be provided, where applicable.

Has any comment been received from stakeholders?



If "YES", briefly describe the feedback below (also attach copies of any correspondence to and from the stakeholders to this application):

Verbal comments were received from DAFF are:

- The DAFF wishes to be informed of the process and detail and that it will only comment on an application if land zoned for, or used as agricultural land is rezoned or used for any purpose other than agriculture.
- The DAFF also recommended that the site should not be rezoned from agricultural to municipal if the post closure land use reverts back to agriculture.

The NW Department of Local Government and Traditional Affairs

Members of the department requested to be registered for the project.

The Department of Water Affairs

• Members of the Head Office and the relevant regional office provided specifications for closing GCB waste sites.

SECTION D: IMPACT ASSESSMENT

The assessment of impacts must adhere to the minimum requirements in the EIA Regulations, 2010, and should take applicable official guidelines into account. The issues raised by interested and affected parties should also be addressed in the assessment of impacts.

1. ISSUES RAISED BY INTERESTED AND AFFECTED PARTIES

List the main issues raised by interested and affected parties.

See Appendix E

Response from the practitioner to the issues raised by the interested and affected parties (A full response must be given in the Comments and Response Report that must be attached to this report as Annexure E):

See Appendix E.

2. IMPACTS THAT MAY RESULT FROM THE PLANNING AND DESIGN, CONSTRUCTION, OPERATIONAL, DECOMMISSIONING AND CLOSURE PHASES AS WELL AS PROPOSED MANAGEMENT OF IDENTIFIED IMPACTS AND PROPOSED MITIGATION MEASURES

See Appendix G2(a) for Impact identification matrix and Appendix G2(b) for impact assessment matrix.

List the potential direct, indirect and cumulative property/activity/design/technology/operational alternative related impacts (as appropriate) that are likely to occur as a result of the planning and design phase, construction phase, operational phase, decommissioning and closure phase, including impacts relating to the choice of site/activity/technology alternatives as well as the mitigation measures that may eliminate or reduce the potential impacts listed.

Alternative (preferred alternative) - Closing in two phases

Direct impacts:

- The provision and operation of on-site staff facilities and activities may have negative impacts with a low significance on soil, water and air pollution, habitat transformation, social impacts and sense of place (due to safety aspects and nuisance), infrastructural impacts and use of resources. These impacts are, however, expected to be of a short duration (less than 30 days) and restricted to a small part of the site.
- The management of vehicles, machinery & equipment (especially due to the use of hydrocarbons) may have negative impacts of a medium significance on surface water and soil pollution, and community safety impacts (due to the operation of machinery and equipment during the closure phase.
- Negative impacts related to activities during earthworks and levelling of the site are expected to be low;
- Management of existing waste (historical disposal on landfill) i.e. moving scattered
 waste to dedicated areas of the landfill site, filling trenches etc. is expected to have
 positive impacts on the potential for future surface water pollution (since the waste will
 be concentrated). Short-term negative impacts (of a low significance) are expected as
 it relates to soil and air pollution.
- The capping and closing of cells, revegetation of the landfill site and removal of alien and invasive vegetation are expected to have positive impacts on the land-use potential and it is expected that the potential for surface water, groundwater and air pollution will be significantly reduced.
- A concern regarding the capping of cells is the use of clay/impervious material and topsoil, which may be a limited and expensive resource in the area.
- The establishment of infrastructure for the management of storm water and the installation of monitoring infrastructure is expected to have long-term positive impacts on the surrounding environment.
- Prevention of the disposal of waste on the closed landfill site will have net positive

impacts on the surrounding environment.

- There are no reclaimers on-site, therefore, the closure of the landfill site will not have any negative socio-economic impacts to reclaimers.
- Establishment and active management and maintenance of the end-land use will have a positive impact on the land-use potential of the site.
- A re-zoning application and authorisation from the Traditional Council will be required for the capping and closing option.

Indirect impacts:

• The authorisation of the landfill site will have the indirect positive impact, which will allow the municipality to apply for funding (from MISA or the DEA for example) to rehabilitate and actively manage the waste disposal site.

Cumulative impacts:

Not applicable.

Alternative (no-go alternative) – Maintaining the status quo at the unauthorised waste disposal facility

Direct impacts:

Direct impacts with a high significance

- Soil deterioration and contamination;
- No change/gain in land-use potential; and
- Non-compliance to legal requirements.

Direct impacts with a medium significance

- Surface water and groundwater pollution; and
- Air pollution due to dust and the potential for the burning of waste on site.

Direct impacts with a low significance

- Infrastructural impacts;
- Mobility (transportation and pedestrian) impacts; and
- Use of resources (soil as cover material, hydrocarbons, resources).

Indirect impacts:

• Habitat transformation (due to alien and invasive infestation if it is not controlled);

- Heritage impacts (conservation);
- Social impacts (health, safety, nuisance) and impacts on the sense of place; and
- Non-compliance risks due to the landfill site not being authorised.

Cumulative impacts:

Not applicable.

3. ENVIRONMENTAL IMPACT STATEMENT

Taking the assessment of potential impacts into account, please provide an environmental impact statement that summarises the impact that the proposed activity and its alternatives may have on the environment after the management and mitigation of impacts have been taken into account, with specific reference to types of impact, duration of impacts, likelihood of potential impacts actually occurring and the significance of impacts.

Alternative (preferred option – Closure in two phases)

Although activities related to the capping and closure of the landfill site may have a potentially adverse impacts of a low to medium significance on surface and ground water pollution, air quality and the quality of soil (erosion and degradation), these impacts are envisaged to be immediate to the site and of a short term. The positive impacts associated with the licencing and closure of the Pudimoe landfill site (interim operations), including the land-use potential, establishment of stormwater management- and monitoring measures, and positive social (health and safety, and sense of place) will have long-term, highly positive impacts on a local to regional scale. This option will require a rezoning application and authorisation from the Traditional Council in addition to this licence application.

The option will have a need for availability of cover and capping material and the long term after care implications for this relatively small site. Fencing the site to avoid grazing that might cause damage to this investment towards environmental responsibility will make this a viable option.

No-go alternative (compulsory)

The no-go alternative is not a viable proposition as the site is currently not licensed. The objective of the project is to authorise and close the site.

Maintaining the *status quo* involves the continuation of an unlawful waste management activity without any requirements or commitment to rehabilitate or manage the landfill site in accordance with an EMP or licence conditions.

In terms of the impact identification and assessment matrices (Appendix G2) the number of activities related to the no-go option seems less as compared to the preferred option (closure of the landfill site), however, in terms of the severity, duration and likelihood of impacts, the continued negative nature of the impacts related to the no-go option are much more significant and severe than the option to close the landfill site.

SECTION E. RECOMMENDATION OF PRACTITIONER

Is the information contained in this report and the documentation attached hereto sufficient to make a decision in respect of the activity applied for (in the view of the environmental assessment practitioner)?

	YES	NO
	X	
!		

If "NO", indicate the aspects that should be assessed further as part of a Scoping and EIA process before a decision can be made (list the aspects that require further assessment):

Not Applicable

If "YES", please list any recommended conditions, including mitigation measures that should be considered for inclusion in any authorisation that may be granted by the competent authority in respect of the application:

See Appendix F		
	YES	NO
Is an EMPr attached?	X	

The EMPr must be attached as Appendix F.

SECTION F: APPENDIXES

The following appendixes must be attached as appropriate:

Appendix A: Site plan(s)

Appendix B: Photographs

Appendix C: Facility illustration(s)

Appendix D: Specialist reports Not Applicable

Appendix E: Comments and responses report

Appendix F: Environmental Management Programme (EMPr)

Appendix G1: The public participation process

Appendix G2: Impact identification and impact evaluation matrices

Appendix G3: Waste management licence application form (as submitted to NW DEDECT)