# SCREENING REPORT FOR AN ENVIRONMENTAL AUTHORIZATION AS REQUIRED BY THE 2014 EIA REGULATIONS – PROPOSED SITE ENVIRONMENTAL SENSITIVITY

**EIA Reference number:** DFFE Reference: 14/12/16/3/3/1/2649, 14/12/16/3/3/1/2650,

14/12/16/3/3/1/2651 & 14/12/16/3/3/1/2652

**Project name:** CAROLUS, FOUNTAIN, RIET FOUNTAIN AND WAGT ELECTRICAL GRID INFRASTRUCTURE WITHIN THE EMTHANJENI LOCAL MUNICIPALITY IN THE NORTHERN CAPE

PROVINCE

**Project title:** CAROLUS, FOUNTAIN, RIET FOUNTAIN AND WAGT ELECTRICAL GRID INFRASTRUCTURE WITHIN THE EMTHANJENI LOCAL MUNICIPALITY IN THE NORTHERN CAPE

**PROVINCE** 

Date screening report generated: 02/12/2022 11:17:21

Applicant: Mulilo Renewable Energy

Compiler: Savannah Environmental (Pty) Ltd

Compiler signature:

**Application Category:** Utilities Infrastructure | Electricity | Distribution and Transmission | Powerline



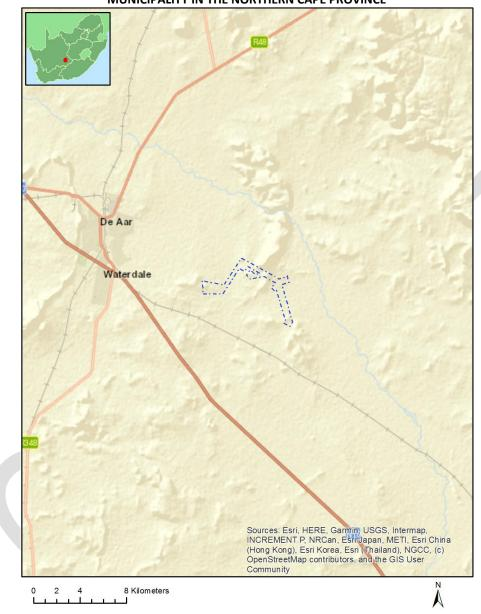
## **Table of Contents**

F	roposed Project Location	4
	Orientation map 1: General location	4
N	Nap of proposed site and relevant area(s)	5
	Cadastral details of the proposed site	5
	Wind and Solar developments with an approved Environmental Authorisation or applications under consideration within 30 km of the proposed area	6
	Environmental Management Frameworks relevant to the application	6
E	nvironmental screening results and assessment outcomes	6
	Relevant development incentives, restrictions, exclusions or prohibitions	6
	Nap indicating proposed development footprint within applicable development incentive, estriction, exclusion or prohibition zones	
	Proposed Development Area Environmental Sensitivity	
	Specialist assessments identified	
F	esults of the environmental sensitivity of the proposed area	
	MAP OF RELATIVE AGRICULTURE THEME SENSITIVITY	
	MAP OF RELATIVE ANIMAL SPECIES THEME SENSITIVITY	12
	MAP OF RELATIVE AQUATIC BIODIVERSITY THEME SENSITIVITY	13
	MAP OF RELATIVE ARCHAEOLOGICAL AND CULTURAL HERITAGE THEME SENSITIVITY	14
	MAP OF RELATIVE CIVIL AVIATION THEME SENSITIVITY	15
	MAP OF RELATIVE DEFENCE THEME SENSITIVITY	16
	MAP OF RELATIVE PALEONTOLOGY THEME SENSITIVITY	17
	MAP OF RELATIVE PLANT SPECIES THEME SENSITIVITY	18
	MAP OF RELATIVE TERRESTRIAL RIODIVERSITY THEME SENSITIVITY	19

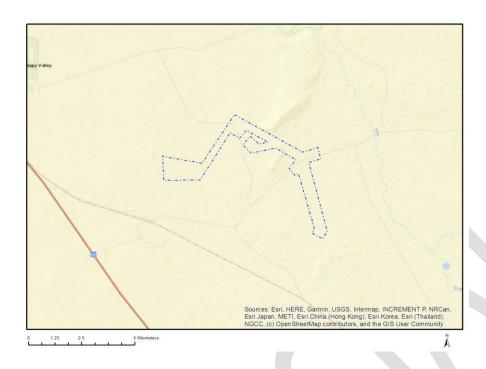
## **Proposed Project Location**

#### Orientation map 1: General location

General Orientation: CAROLUS, FOUNTAIN, RIET FOUNTAIN AND WAGT ELECTRICAL GRID INFRASTRUCTURE WITHIN THE EMTHANJENI LOCAL MUNICIPALITY IN THE NORTHERN CAPE PROVINCE



## Map of proposed site and relevant area(s)



#### Cadastral details of the proposed site

#### Property details:

No	Farm Name	Farm/ Erf No	Portion	Latitude	Longitude	Property Type
1	WAG EN BITTJE	5	0	30°42'53.16S	24°7'15.74E	Farm
2	VETLAAGTE	4	0	30°40'33.21S	24°5'44.13E	Farm
3	CAROLUS POORT	3	0	30°38'46.25S	24°9'29.39E	Farm
4	WAG `N BIETJIE	137	0	30°41'50.8S	24°5'51.96E	Farm
	ANNEX C					
5	RIET FOUNTAIN	6	0	30°44'21.77S	24°11'32.54E	Farm
6		3	3	30°40'23.42S	24°10'7.4E	Farm Portion
7	RIET FOUNTAIN	6	1	30°41'57.16S	24°9'56.18E	Farm Portion
8		3	0	30°39'18.54S	24°7'55.59E	Farm Portion
9	RIET FOUNTAIN	6	4	30°43'45.95S	24°10'40.31E	Farm Portion
10	WAG EN BITTJE	5	0	30°42'15.12S	24°7'39.09E	Farm Portion
11	VETLAAGTE	4	0	30°40'25.97S	24°5'43.86E	Farm Portion
12	WAG `N BIETJIE	137	0	30°41'29.79S	24°6'10.62E	Farm Portion
	ANNEX C					

Development footprint<sup>1</sup> vertices: No development footprint(s) specified.

<sup>&</sup>lt;sup>1</sup> "development footprint", means the area within the site on which the development will take place and incudes all ancillary developments for example roads, power lines, boundary walls, paving etc. which require vegetation clearance or which will be disturbed and for which the application has been submitted.

## Wind and Solar developments with an approved Environmental Authorisation or applications under consideration within 30 km of the proposed area

No	EIA Reference No	Classification	Status of	Distance from proposed area (km)
1	12/12/20/2250/1	Solar PV	application Approved	0 area (Km)
2	12/12/20/2230/1 12/12/20/2500/AM3	Solar PV	Approved	11.1
3	12/12/20/2000/AIVI3 12/12/20/2025/2	Solar PV	Approved	9.6
4	12/12/20/2025/2	Solar CSP	• • • • • • • • • • • • • • • • • • • •	9.6
5			Approved	
6	12/12/20/2048/1	Solar PV	Approved	6.5 0
	14/12/16/3/3/2/382/2	Solar PV	Approved	-
7	12/12/20/2025	Solar CSP	Approved	9.6
8	12/12/20/2250/5	Solar PV	Approved	4.2
9	12/12/20/1673	Solar PV	Approved	11.1
10	12/12/20/2048/2	Solar PV	Approved	6.5
11	12/12/20/2258/4	Solar PV	Approved	26.6
12	14/12/16/3/3/2/382/7	Solar PV	Approved	0
13	12/12/20/2250/3	Solar PV	Approved	0
14	12/12/20/2250/4	Solar PV	Approved	0
15	14/12/16/3/3/2/382/5/AM3	Solar PV	Approved	0
16	12/12/20/2250/2	Solar PV	Approved	0
17	14/12/16/3/3/2/382/1	Solar PV	Approved	0
18	14/12/16/3/3/2/403	Solar PV	Approved	23.2
19	12/12/20/2500	Solar PV	Approved	11.1
20	14/12/16/3/3/2/382/5	Solar PV	Approved	0
21	12/12/20/2177	Solar PV	Approved	0.5
22	12/12/20/2025/2/A	Solar PV	Approved	9.6
23	12/12/20/2250	Solar PV	Approved	0
24	12/12/20/2048/4	Solar PV	Approved	6.5
25	12/12/20/2048/3	Solar PV	Approved	6.5
26	14/12/16/3/3/2/403	Solar PV	Approved	23.2
27	14/12/16/3/3/2/382/6	Solar PV	Approved	0
28	14/12/16/3/3/2/382/3	Solar PV	Approved	0
29	12/12/20/2498/AM3	Solar PV	Approved	5.3
30	14/12/16/3/3/2/382/4	Solar PV	Approved	0

#### Environmental Management Frameworks relevant to the application

No intersections with EMF areas found.

### Environmental screening results and assessment outcomes

The following sections contain a summary of any development incentives, restrictions, exclusions or prohibitions that apply to the proposed development site as well as the most environmental sensitive features on the site based on the site sensitivity screening results for the application classification that was selected. The application classification selected for this report is: **Utilities Infrastructure | Electricity | Distribution and Transmission | Powerline**.

#### Relevant development incentives, restrictions, exclusions or prohibitions

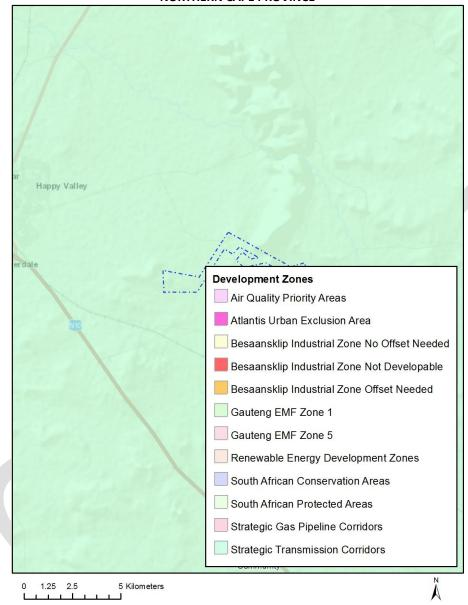
The following development incentives, restrictions, exclusions or prohibitions and their implications that apply to this site are indicated below.

Incentive	Implication
, restrictio	
n or	
prohibiti	
on	
Strategic	https://screening.environment.gov.za/ScreeningDownloads/DevelopmentZones/Co
Transmissi	mbined EGI.pdf
on	<u></u>
Corridor-	
Central	
corridor	



#### Map indicating proposed development footprint within applicable development incentive, restriction, exclusion or prohibition zones

# Project Location: CAROLUS, FOUNTAIN, RIET FOUNTAIN AND WAGT ELECTRICAL GRID INFRASTRUCTURE WITHIN THE EMTHANJENI LOCAL MUNICIPALITY IN THE NORTHERN CAPE PROVINCE



#### Proposed Development Area Environmental Sensitivity

The following summary of the development site environmental sensitivities is identified. Only the highest environmental sensitivity is indicated. The footprint environmental sensitivities for the proposed development footprint as identified, are indicative only and must be verified on site by a suitably qualified person before the specialist assessments identified below can be confirmed.

	sensitivity	sensitivity	sensitivity	sensitivity
Agriculture Theme			Х	
Animal Species Theme			Х	
Aquatic Biodiversity Theme	Х			
Archaeological and Cultural				Х
Heritage Theme				
Civil Aviation Theme		X		
Defence Theme				Х
Paleontology Theme	Х			
Plant Species Theme				Х
Terrestrial Biodiversity Theme	Χ			

#### Specialist assessments identified

Based on the selected classification, and the environmental sensitivities of the proposed development footprint, the following list of specialist assessments have been identified for inclusion in the assessment report. It is the responsibility of the EAP to confirm this list and to motivate in the assessment report, the reason for not including any of the identified specialist study including the provision of photographic evidence of the site situation.

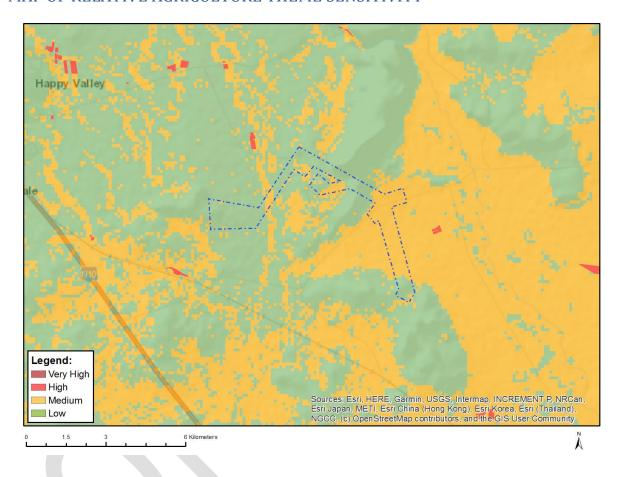
N	Special	Assessment Protocol
О	ist	
	assess	
	ment	
1	Agricult ural Impact Assessm ent	https://screening.environment.gov.za/ScreeningDownloads/AssessmentProtocols/Gazetted General Agriculture Assessment Protocols.pdf
2	Landsca pe/Visu al Impact Assessm ent	https://screening.environment.gov.za/ScreeningDownloads/AssessmentProtocols/Gazetted General Requirement Assessment Protocols.pdf
3	Archaeo logical and Cultural Heritage Impact Assessm ent	https://screening.environment.gov.za/ScreeningDownloads/AssessmentProtocols/Gazetted General Requirement Assessment Protocols.pdf
4	Palaeon tology Impact Assessm ent	https://screening.environment.gov.za/ScreeningDownloads/AssessmentProtocols/Gazetted General Requirement Assessment Protocols.pdf
5	Terrestri al Biodiver sity Impact Assessm ent	https://screening.environment.gov.za/ScreeningDownloads/AssessmentProtocols/Gazetted_Terrestrial_Biodiversity_Assessment_Protocols.pdf
6	Aquatic Biodiver sity	https://screening.environment.gov.za/ScreeningDownloads/AssessmentProtocols/ /Gazetted_Aquatic_Biodiversity_Assessment_Protocols.pdf

	Impact	
	Assessm	
	ent	
7	Avian	https://screening.environment.gov.za/ScreeningDownloads/AssessmentProtocols
	Impact	/Gazetted Avifauna Assessment Protocols.pdf
	Assessm	- Odletted Tithdaha Tissessificity Trottocolologia
	ent	
8	Civil	https://screening.environment.gov.za/ScreeningDownloads/AssessmentProtocols
	Aviation	/Gazetted Civil Aviation Installations Assessment Protocols.pdf
	Assessm	7 SUZURIO (1 1 1 1 1 1 1 1 1 1 1 1 1 1 1 1 1 1 1
	ent	
9	RFI	https://screening.environment.gov.za/ScreeningDownloads/AssessmentProtocols
	Assessm	/Gazetted General Requirement Assessment Protocols.pdf
	ent	7-0-0-0-0-0-0-0-0-0-0-0-0-0-0-0-0-0-0-0
1	Geotech	https://screening.environment.gov.za/ScreeningDownloads/AssessmentProtocols
0	nical	/Gazetted General Requirement Assessment Protocols.pdf
	Assessm	<u>,                                    </u>
	ent	
1	Plant	https://screening.environment.gov.za/ScreeningDownloads/AssessmentProtocols
1	Species	/Gazetted Plant Species Assessment Protocols.pdf
	Assessm	
	ent	
1	Animal	https://screening.environment.gov.za/ScreeningDownloads/AssessmentProtocols
2	Species	/Gazetted Animal Species Assessment Protocols.pdf
	Assessm	7 5555 7 7 7 7 7 7 7 7 7 7 7 7 7 7 7 7
	ent	

### Results of the environmental sensitivity of the proposed area.

The following section represents the results of the screening for environmental sensitivity of the proposed site for relevant environmental themes associated with the project classification. It is the duty of the EAP to ensure that the environmental themes provided by the screening tool are comprehensive and complete for the project. Refer to the disclaimer.

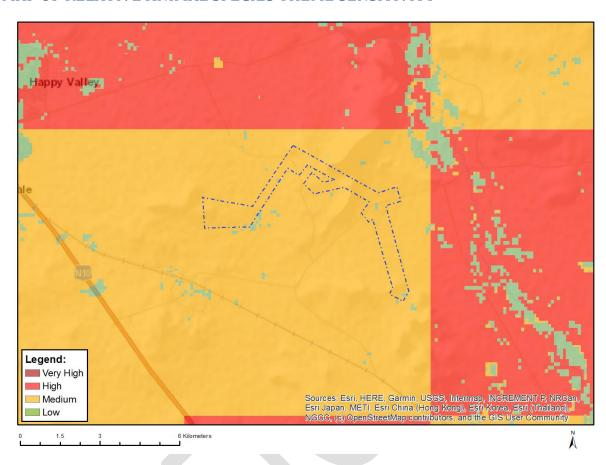
#### MAP OF RELATIVE AGRICULTURE THEME SENSITIVITY



Very High sensitivity	High sensitivity	Medium sensitivity	Low sensitivity
		Χ	

Sensitivity	Feature(s)		
Low	Land capability;01. Very low/02. Very low/03. Low-Very low/04. Low-Very low/05. Low		
Medium	Land capability;06. Low-Moderate/07. Low-Moderate/08. Moderate		

#### MAP OF RELATIVE ANIMAL SPECIES THEME SENSITIVITY

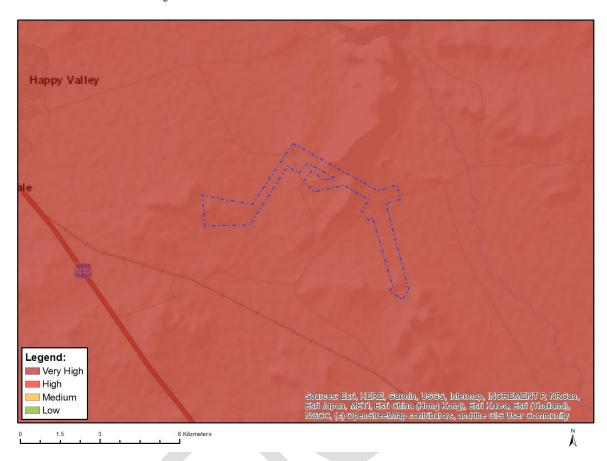


Where only a sensitive plant unique number or sensitive animal unique number is provided in the screening report and an assessment is required, the environmental assessment practitioner (EAP) or specialist is required to email SANBI at <a href="mailto:eiadatarequests@sanbi.org.za">eiadatarequests@sanbi.org.za</a> listing all sensitive species with their unique identifiers for which information is required. The name has been withheld as the species may be prone to illegal harvesting and must be protected. SANBI will release the actual species name after the details of the EAP or specialist have been documented.

Very High sensitivity	High sensitivity	Medium sensitivity	Low sensitivity
		X	

Sensitivity	Feature(s)
Low	Subject to confirmation
Medium	Aves-Aquila rapax
Medium	Aves-Aquila verreauxii
Medium	Aves-Neotis ludwigii

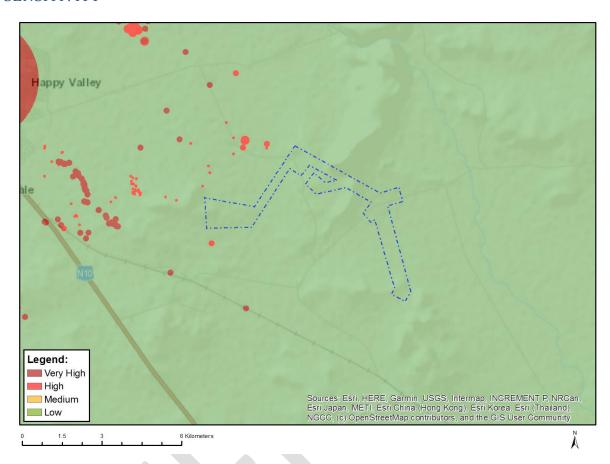
#### MAP OF RELATIVE AQUATIC BIODIVERSITY THEME SENSITIVITY



Very High sensitivity	High sensitivity	Medium sensitivity	Low sensitivity
X			

Sensitivity	Feature(s)
Very High	Strategic water source area
Very High	Wetlands and Estuaries

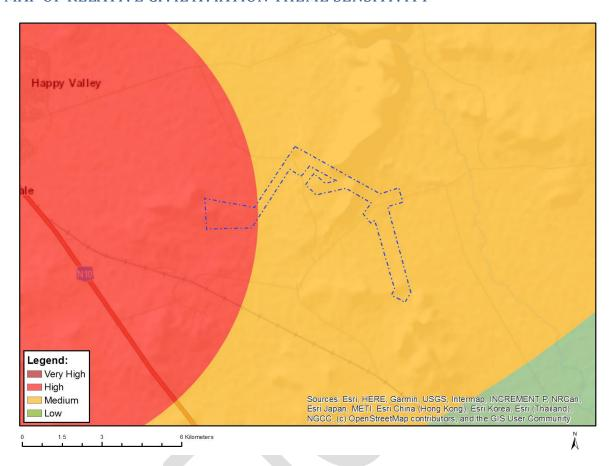
## MAP OF RELATIVE ARCHAEOLOGICAL AND CULTURAL HERITAGE THEME SENSITIVITY



Very High sensitivity	High sensitivity	Medium sensitivity	Low sensitivity
			Χ

Sensitivity	Feature(s)	
Low	Low sensitivity	

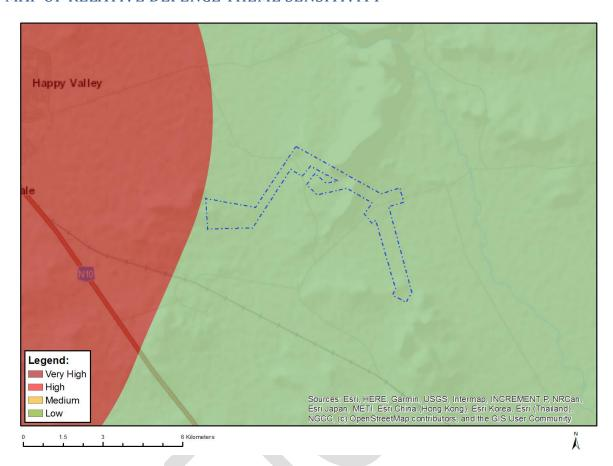
#### MAP OF RELATIVE CIVIL AVIATION THEME SENSITIVITY



Very High sensitivity	High sensitivity	Medium sensitivity	Low sensitivity
	X		

Sensitivity	Feature(s)
High	Within 8 km of other civil aviation aerodrome
Medium	Within 5 km of an air traffic control or navigation site
Medium	Between 15 and 35 km from a civil aviation radar
Medium	Between 8 and 15 km of other civil aviation aerodrome

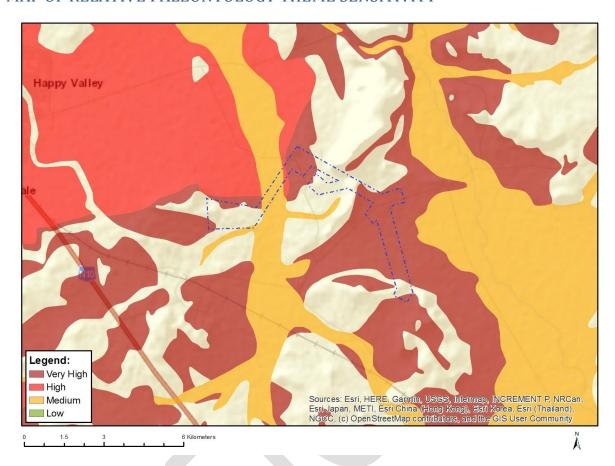
#### MAP OF RELATIVE DEFENCE THEME SENSITIVITY



Very High sensitivity	High sensitivity	Medium sensitivity	Low sensitivity
			Χ

Sensitivity	Feature(s)	
Low	Low Sensitivity	

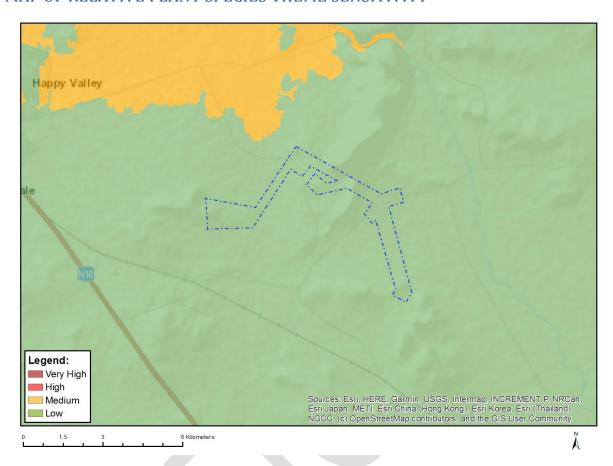
#### MAP OF RELATIVE PALEONTOLOGY THEME SENSITIVITY



Very High sensitivity	High sensitivity	Medium sensitivity	Low sensitivity
X			

Sensitivity	Feature(s)
High	Features with a High paleontological sensitivity
Medium	Features with a Medium paleontological sensitivity
Very High	Features with a Very High paleontological sensitivity

#### MAP OF RELATIVE PLANT SPECIES THEME SENSITIVITY



Where only a sensitive plant unique number or sensitive animal unique number is provided in the screening report and an assessment is required, the environmental assessment practitioner (EAP) or specialist is required to email SANBI at <a href="mailto:eiadatarequests@sanbi.org.za">eiadatarequests@sanbi.org.za</a> listing all sensitive species with their unique identifiers for which information is required. The name has been withheld as the species may be prone to illegal harvesting and must be protected. SANBI will release the actual species name after the details of the EAP or specialist have been documented.

Very High sensitivity	High sensitivity	Medium sensitivity	Low sensitivity
			X

Sensitivity	Feature(s)
Low	Low Sensitivity

#### MAP OF RELATIVE TERRESTRIAL BIODIVERSITY THEME SENSITIVITY



Very High sensitivity	High sensitivity	Medium sensitivity	Low sensitivity
X			

Sensitivity	Feature(s)	
Low	Low Sensitivity	
Very High	Ecological support area	