From: Carmen le Roux Krige [carmenleroux@polka.co.za] Sent: Wednesday, August 26, 2009 10:21 PM To: 'roelf' Subject: RE: RESPONSE SHEET Permit 800-1.doc Received,

1.

1

Thank you, Roelf.

Regards


Carmen le Boux Krige

communication • facilitation • PR • media liaison Cell: 082 603 5470 Tel: 021 979 1172 Fax: 086 610 7719

From: roelf [mailto:roelf@discoverymail.co.za] Sent: Tuesday, August 25, 2009 10:20 PM To: clear@polka.co.za Subject: RESPONSE SHEET Permit 800-1.doc

	RESPONSE SHEET	
APPLICATION FOR MINING P	ERMIT ON PORTION 1 OF FARM 800, GONUBIE, EAST LONDON	
Mine Owner:	Vaduba Investments CC	
Contact Person:	Ms. Blaire Rieger	
Contact Details:	Care of: Vaduba Investments CC, Main Road, Gonubie, 5256	
141	Tel: 082 8742306	
	blaire@riegers.co.za	

Return writter	n comments to	P.O. Tel: (Communications Box 2179, DURBANVILLE, 7551)21 9791172, Fax: 086 610 7719 / 021 979 1172 il: clear@polka.co.za	× h		
Name	GONUBIE R	GONUBIE RESIDENTS AND RATEPAYERS ASSOCIATION (ROELF BERG)				
Address	PO BOX 870, GONUBIE 5256				Meeting required: YES	
Postal Code	Postal Code 5256					No virus found in this incoming message. Checked by AVG - www.avg.com Version: 8.5.392 / Virus Database: 270.13.66/2325 - Release Date: 08/25/09
Contact Det	ails Te	:	0836 517 517			06:08:00
	Fa	x:]
	Ce	II:				1
	E-	nail:	roelf@discoverymail.co.za			1
Your comm	ent on the prop	osed m	ining activity:			1



1.	
1.	The mining areas are to close to the new High School and existing residential area - Regerton Park
	Continuous high noise levels of machines and heavy vehicles
2.	The length or period applied for the mining operation 30 years.
3.	The use and or destroying of the main roads to be used by heavy vehicles
4.	Traffic problems caused by destroyed road surfaces - road not built for this type of continuous use by
	Heavy laden vehicles – frequent use.
5.	This development of now value to Gonubie residents, except the few locals employed.
	6. A public meeting will be a good measure to test the other residents.
	Final thought is this application just a application for a mining licence or and will an application to mine follow the outcome his mining license
of t	


1

1

t

1

1



RE REQUEST TO REGISTER AS AN INTERESTED AND AFFECTED PARTY126.txt From: Carmen le Roux Krige [carmenleroux@polka.co.za] Sent: Friday, August 28, 2009 10:46 AM To: 'Jeanette le Roux' Subject: RE: REQUEST TO REGISTER AS AN INTERESTED AND AFFECTED PARTY

Importance: High

Thanks Jeanette,

It has come to my attention that a letter regarding the application has been distributed to your neighbours (in Kalinka Gardens). Could you kindly forward same to me so the information in it can be verified? I have been receiving telephone calls from people referring to the letter but can not respond to information I have no knowledge of or did not distribute.

Thanks and regards,

Carmen le Roux Krige Clear communication • facilitation • PR • media liaison Cell: 082 603 5470 Tel: 021 979 1172 Fax: 086 610 7719

----Original Message----From: Jeanette le Roux [mailto:jeanette@lukhozi.co.za] Sent: Friday, August 28, 2009 7:26 AM To: clear@polka.co.za Subject: REQUEST TO REGISTER AS AN INTERESTED AND AFFECTED PARTY

Dear Carmen


APPLICATION FOR MINING PERMIT ON PORTION 1 OF FARM 800, GONUBIE, EAST LONDON

Thank you for previous correspondence and kindly register both Mr Dirk le Roux and myself as an interested and affected party.

Attached please find two response sheets.

Kind Regards Jeanette le Roux (Jeanette@lukhozi.co.za - until jmleroux1@mweb.co.za is up and running again)

No virus found in this incoming message. Checked by AVG - www.avg.com Version: 8.5.392 / Virus Database: 270.13.70/2329 - Release Date: 08/27/09 08:11:00



From: Carmen le Roux Krige [carmenleroux@polka.co.za] Sent: Wednesday, August 26, 2009 8:59 PM To: 'Willie Van Heerden' Subject: RE: Request to register as a IAP

Attachments: BID VADUBA 1-800 PERMIT AUG 09.doc; MailMap1.doc; MailMap 2.doc; PRESS RELEASE.doc; RESPONSE SHEET Permit 800-1.doc

Dear Mr van Heerden,

Thank you for your e-mail.

It is regrettable that the Gonubie Bugle published a misleading and unfounded article and that Gonubie residents recently launched an e-mail chain letter campaign in protest against Vaduba Investment CC's mining permit application. Neither the Bugle article nor the chain letter were in fact researched by their writers and they are very poor sources of information. Both have led to residents being misinformed about a mining operation that has in fact been in existence, in Gonubie, for a number of years.

:///L

AIL

620

st%.

20rt

%21

0a%_____96.....

Please find attached:

- · correct background information regarding the application
- · press release as sent to the Gonubie Bugle for publication on Friday August 28
- · an official objection/response sheet

The correct procedure to follow, should you wish to register, comment or object to the mining permit application on Portion 1 of Farm 800 Gonubie, is to complete the attached response sheet. Objections should preferably be substantiated. Residents should note that Portion 3 of Farm 860, EAST LONDON, does not fall within the Gonubie area.

Kind regards,


Carmen le Roux Krige

Clear

communication • facilitation • PR • media liaison

Cell: 082 603 5470 Tel: 021 979 1172 Fax: 086 610 7719

From: Willie Van Heerden [mailto:Willie.vHeerden@eskom.co.za]



Sent: Tuesday, August 25, 2009 1:23 PM To: clear@polka.co.za Subject: Request to register as a IAP

NB: This email and its contents are subject to the Eskom Holdings Limited EMAIL LEGAL NOTICE which can be viewed at http://www.eskom.co.za/email legalnotice

///L

AIL

%20

st%.

20re

%21

0a%


P96.

I wish to register as an interested and affected party (IAP) regarding the quarrying /mining issue in Gonubie.

My contact details are as follows:

WJ van Heerden Tel: 082 856 8502

No virus found in this incoming message. Checked by AVG - www.avg.com Version: 8.5.392 / Virus Database: 270.13.65/2323 - Release Date: 08/25/09 06:08:00



From: Carmen le Roux Krige [carmenleroux@polka.co.za] Sent: Wednesday, August 26, 2009 8:43 PM To: 'scholtz installations' Subject: RE: REIGER

Attachments: BID VADUBA 1-800 PERMIT AUG 09.doc; MailMap1.doc; MailMap 2.doc; PRESS RELEASE.doc; RESPONSE SHEET Permit 800-1.doc Dear Celeste and Chris,

Thank you for your e-mail.

It is regrettable that the Gonubie Bugle published a misleading and unfounded article and that Gonubie residents recently launched an e-mail chain letter campaign in protest against Vaduba Investment CC's mining permit application. Neither the Bugle article nor the chain letter were in fact researched by their writers and they are very poor sources of information. Both have led to residents being misinformed about a mining operation that has in fact been in existence, in Gonubie, for a number of years.

Please find attached:

- · correct background information regarding the application
- press release as sent to the Gonubie Bugle for publication on Friday August 28
- · an official objection/response sheet

The correct procedure to follow, should you wish to register, comment or object to the mining permit application on Portion 1 of Farm 800 Gonubie, is to complete the attached response sheet. Objections should preferably be substantiated. Residents should note that Portion 3 of Farm 860, EAST LONDON, does not fall within the Gonubie area.

Kind regards,

Carmen le Reux Krige

Cicar communication • facilitation • PR • media llaison Cell: 082 603 5470 Tel: 021 979 1172 Fax: 086 610 7719

From: scholtz installations [mailto:scholtzinstallations@telkomsa.net] Sent: Tuesday, August 25, 2009 10:23 AM To: clear@polka.co.za Subject: REIGER Importance: High

Myself and my partner both object to this.

Celeste Els Chris Bezuidenhout


22 Sixth Street Gonubie



No virus found in this incoming message. Checked by AVG - www.avg.com Version: 8.5.392 / Virus Database: 270.13.65/2323 - Release Date: 08/24/09 12:55:00

10

1



20I/

)to%_____pos____

From: Carmen le Roux Krige [carmenleroux@polka.co.za] Sent: Wednesday, August 26, 2009 8:43 PM To: 'Sean Kelly' Subject: RE: Registration as IAP - Objection to Proposed Mining by Vaduba Investments

Attachments: BID VADUBA 1-800 PERMIT AUG 09.doc; MailMap1.doc; MailMap 2.doc; PRESS RELEASE.doc; RESPONSE SHEET Permit 800-1.doc Dear Sean,

Thank you for your e-mail.

It is regrettable that the Gonubie Bugle published a misleading and unfounded article and that Gonubie residents recently launched an e-mail chain letter campaign in protest against Vaduba Investment CC's mining permit application. Neither the Bugle article nor the chain letter were in fact researched by their writers and they are very poor sources of information. Both have led to residents being misinformed about a mining operation that has in fact been in existence, in Gonubie, for a number of years.

fil

Please find attached:

- correct background information regarding the application
- · press release as sent to the Gonubie Bugle for publication on Friday August 28
- · an official objection/response sheet


The correct procedure to follow, should you wish to register, comment or object to the mining permit application on Portion 1 of Farm 800 Gonubie, is to complete the attached response sheet. Objections should preferably be substantiated. Residents should note that Portion 3 of Farm 860, EAST LONDON, does not fall within the Gonubie area.

Kind regards,

Carmen ie Reux Krige Cell: 082 603 5478 Tel/Fax: 021 979 1172

From: Sean Kelly [mailto:seank@canonec.co.za] Sent: Tuesday, August 25, 2009 12:11 PM To: clear@polka.co.za Subject: Registration as IAP - Objection to Proposed Mining by Vaduba Investments Importance: High

SEAN KELLY 53 THIRD STREET GONUBIE EAST LONDON 043 740 1264 082 373 6479



No virus found in this incoming message. Checked by AVG - www.avg.com Version: 8.5.392 / Virus Database: 270.13.65/2323 - Release Date: 08/24/09 12:55:00

1

T

fil

/E-1

3/R1

legi.


n%2

201/)-%____ectie____Jto%____opos____

4

11

1



file:

%20

)an%

RE%

From: Carmen le Roux Krige [carmenleroux@polka.co.za] Sent: Wednesday, August 26, 2009 11:08 PM To: 'Ron Eardley' Subject: RE: Registration as an Interested and Affected Person - Gonubie Mining on Farms 800/1 and 860/3

Attachments: BID VADUBA 1-800 PERMIT AUG 09.doc; MailMap1.doc; MailMap 2.doc; PRESS RELEASE.doc; RESPONSE SHEET Permit 800-1.doc Dear Ron,

Thank you for your e-mail.

It is regrettable that the Gonubie Bugle published a misleading and unfounded article and that Gonubie residents recently launched an e-mail chain letter campaign in protest against Vaduba Investment CC's mining permit application. Neither the Bugle article nor the chain letter were in fact researched by their writers and they are very poor sources of information. Both have led to residents being misinformed about a mining operation that has in fact been in existence, in Gonubie, for a number of years.

Please find attached:

- · correct background information regarding the application
- · press release as sent to the Gonubie Bugle for publication on Friday August 28
- an official objection/response sheet

The correct procedure to follow, should you wish to register, comment or object to the mining permit application on Portion 1 of Farm 800 Gonubie, is to complete the attached response sheet. Objections should preferably be substantiated. Residents should note that Portion 3 of Farm 860, EAST LONDON, does not fall within the Gonubie area.

Kind regards,


Carmen le Reux Krige

Cicar communication • facilitation • PR • media liaison Celi: 082 603 5470 Tel: 021 979 1172 Fax: 086 610 7719

From: Ron Eardley [mailto:RonE@goba.co.za] Sent: Wednesday, August 26, 2009 3:51 PM To: clear@polka.co.za Subject: Registration as an Interested and Affected Person - Gonubie Mining on Farms 800/1 and 860/3

GOBA

Attention : Carmen Le Roux Krige



file: 3-M

RE⁹

CLEAR Communications


Hi Carmen,

Please register me as an interested and affected person in regard to the application for mining licenses and permits for Farms 800/1 and 860/3 Gonubie East London. My physical address is 17 First St Gonubie – a mere stone's throw away from the proposed mining site – even closer "as the dust flies".

Regards,

Ron Eardley PrCPM Project Manager 12 St Matthews Road Belgravia East London South Africa Telephone +27 43 743 8264 Facsimile +27 43 743 8269 Email rone@goba.co.za Website www.goba.co.za

No virus found in this incoming message. Checked by AVG - www.avg.com Version: 8.5.392 / Virus Database: 270.13.66/2325 - Release Date: 08/25/09 18:07:00



RE Registration as an IAP (Gonubie farm 8001 and 8003)38.txt From: Carmen le Roux Krige [carmenleroux@polka.co.za] Sent: Wednesday, August 26, 2009 10:42 PM To: 'Henry Jordaan' Cc: 'gonubie@bugle.co.za' Subject: RE: Registration as an IAP (Gonubie farm 800/1 and 800/3)

Attachments: BID VADUBA 1-800 PERMIT AUG 09.doc; MailMap1.doc; MailMap 2.doc; PRESS RELEASE.doc; RESPONSE SHEET Permit 800-1.doc

Dear Henry,

Thank you for your e-mail.

It is regrettable that the Gonubie Bugle published a misleading and unfounded article and that Gonubie residents recently launched an e-mail chain letter campaign in protest against Vaduba Investment CC's mining permit application. Neither the Bugle article nor the chain letter were in fact researched by their writers and they are very poor sources of information. Both have led to residents being misinformed about a mining operation that has in fact been in existence, in Gonubie, for a number of years.

The correct procedure to follow, should you wish to register, comment or object to the mining permit application on Portion 1 of Farm 800 Gonubie, is to complete the attached response sheet. Objections should preferably be substantiated. Residents should note that Portion 3 of Farm 860, EAST LONDON, does not fall within the Gonubie area.

Kind regards,

Carmen le Roux Krige Clear communication • facilitation • PR • media liaison Cell: 082 603 5470 Tel: 021 979 1172 Fax: 086 610 7719


----Original Message----From: Henry Jordaan [mailto:JordaaH@eskom.co.za] Sent: Wednesday, August 26, 2009 9:20 AM To: clear@polka.co.za Cc: gonubie@bugle.co.za Subject: Registration as an IAP (Gonubie farm 800/1 and 800/3)

Dear Carmen,

I would like to register as an IAP, regarding the quarrying / mining issue in Gonubie on the farm 800/1 and 800/3, as I'm NOT in favour of the application by Vaduba Investments CC (AKA Riegers).

Regards Henry

No virus found in this incoming message. Checked by AVG - www.avg.com Version: 8.5.392 / Virus Database: 270.13.66/2325 - Release Date: 08/25/09 06:08:00



MA

From: Carmen le Roux Krige [carmenleroux@polka.co.za] Sent: Thursday, August 27, 2009 1:41 PM To: 'Wayne Naude' Subject: RE: Registration as a Interested or Affected Party re: Objection to mining in Gonubie on farm 800/1 and 860/3 Thank you Wayne,

Your comments have been noted and your objections will be lodged.

Kind regards,

Carmen le Roux Krise Clear communication • facilitation • PR • media liaison Cell: 082 603 5470 Tel: 021 979 1172 Fax: 086 610 7719

From: Wayne Naude [mailto:WNaude@cse.maravedi.co.za] Sent: Thursday, August 27, 2009 10:48 AM To: 'Carmen le Roux Krige'; gonubie@bugle.co.za; blaire@riegers.co.za Cc: 'Kirsti Oosthuizen'; Inke; 'vivien meier'; 'Shaun Laity'; Bernice; Maintenance Subject: FW: Registration as a Interested or Affected Party re: Objection to mining in Gonubie on farm 800/1 and 860/3

Hi Carmen

Yes I gathered from the initial email that there were inaccuracies and mistruths and it was largely a lot of general ranting and raving on the part of the writer. It seems the Bugle may not have done their homework and the article, coupled together with some emails which are doing the rounds, is probably resulting in a lot of misinformed residences or distorted truths. However some of the points which have been made are still of concern and do carry some weight.

For all the inaccuracies in the Bugles article and the email I received, such a development is still a big concern for Gonubie residents.

Your press release mentions: Mining operations will take place 300 metres inwards from the perimeter of the farm. Surrounding properties and their value should therefore not be impacted. That's a rather big "should" don't you think? I would have to seriously disagree with this statement. How could such an operation not have any impact on the surrounding areas? Further considering East London and the surrounding areas are plagued with extremely windy days throughout the year and further considering it will be a Sabunga & Sand mining operation there is a significant likelihood of dust/sandstorms. So how can such a statement be made at this point in time with any conviction at all?

Are Vaduba now not also bending the truth of the matter so as to suit them and put them in a better light?

It stands to reason the Mining Industry must have developed some ways to prevent or minimize things like dust/sandstorms and erosion so there may be a plan of action in the pipelines to try curb this but it is worth noting that the Permit Application (or pre permit application) attachment, while briefly touching on this (which in my opinion is going to be 1 of the underlying factors for opposition to this mining proposal), it does not actually specify how they propose to tackle this potential issue of contention. Based on the site characteristics, dust and erosion will require special attention.

With respect, weather portion 3 of farm 860 falls within Gonubies boundaries or not is not of much significance to the Gonubie Community - Gonubie has gotten bigger - if a development is proposed for a area nearby Gonubie it doesn't matter if it falls within Gonubies' boundaries, Queneras' boundaries or East Londons' boundaries - it will still be very close to us - not? And if it is close to us it is of a concern to us.

Considering the proposed mining term of 2 years compared to the outlined "Impacts to be Considered" - is this really going to benefit the greater Gonubie Community as a whole? Or rather just Vaduba and a select few. Im inclined to believe the larger Gonubie Community is not going to benefit much at all. And once those 2 years have come and gone whats to stop Vaduba from doing something like this again for an adjacent or nearby site? And 1 of their motivating factors again will be "well we have actually been mining nearby all along so really it is not that big a ask". As far as I am concerned mining should never have

le:/n

been allowed to take place in or nearby Gonubie at all. It just opens the door for further undesirable developments.

IMPACTS TO BE CONSIDERED

Dust & Noise	Surface and ground water	
Waste (solid & toxic)	Archaeology and culture	
Socio-economic impacts	Topography	
Soil structure and land capability	Land-end use	
Traffic and access control	Fauna and flora	
Visual impact & sensitivity of the landscape		

In my opinion the potential damage and scaring of the land compared to the limited employment opportunities (which I feel is pretty much the only benefit for the Gonubie Community) is just not worth it. Gonubie will also have needs to expand in the future and this development will be right smack bang square in the middle of pretty much the only way Gonubie can expand. And who really wants a mining operation in the middle of Gonubie? Not to mention how feasible will future growth opportunities for Gonubie be if most of the land on which is can expand was dug up in the past and then filled with rubble and waste?

Gonuble has traditionally always been a local seaside village/town which attracts a fair amount of tourists each year. We have such a beautiful and pristine surrounding landscape. Gonuble has its own unique style and feel to it. It has its own "Vibe", its own "Spirit". Such a mining operation I feel will erode this "Spirit" of Gonuble. It will destroy its surrounding natural beauty and ultimately make way for similar undesirable projects/developments in future. And for these reasons I am apposed to it. I have completed the "Response Sheet" and it is attached – I trust this is sufficient means to lodge my objections?

Kind Regards

Wayne Naude Supervisor: Customer Services Tel: 043 7014453 fax: 0866195649 Email: wnaude@cse.maravedi.co.za

"If you always do what you've always done, you will always get what you always got"

From: Carmen le Roux Krige [mailto:carmenleroux@polka.co.za] Sent: 26 August 2009 22:53 To: 'Wayne Naude' Subject: RE: Registration as a Interested or Affected Party re: Objection to mining in Gonubie on farm 800/1 and 860/3


Dear Wayne,

Thank you for your e-mail.

It is regrettable that the Gonubie Bugle published a misleading and unfounded article and that Gonubie residents recently launched an e-mail chain letter campaign in protest against Vaduba Investment CC's mining permit application. Neither the Bugle article nor the chain letter were in fact researched by their writers and they are very poor sources of information. Both have led to residents being misinformed about a mining operation that has in fact been in existence, in Gonubie, for a number of years.

Please find attached:

correct background information regarding the application



E%.

istra

- press release as sent to the Gonubie Bugle for publication on Friday August 28
- an official objection/response sheet

The correct procedure to follow, should you wish to register, comment or object to the mining permit application on Portion 1 of Farm 800 Gonubie, is to complete the attached response sheet. Objections should preferably be substantiated. Residents should note that Portion 3 of Farm 860, EAST LONDON, does not fall within the Gonubie area.

Kind regards,

Carmen le Reux Krige CICaT communication • facilitation • PR • media Ilaison Cell: 082 603 5470 Tel: 021 979 1172 Fax: 086 610 7719

From: Wayne Naude [mailto:WNaude@cse.maravedi.co.za] Sent: Wednesday, August 26, 2009 10:22 AM To: clear@polka.co.za Subject: FW: Registration as a Interested or Affected Party re: Objection to mining in Gonubie on farm 800/1 and 860/3 Importance: High

Good Day Carmen

As per the below email I would like to be registered as an Interested and Affected Party please.

Is this a hoax or is it for real? It seems to be legit? But how could so many people be in the dark about something such as this?

Surely the Municipality would not let mining take place within Gonubie and surely not directly opposite a school? What on Earth are they intending to mine there?

The infrastructure in place is not adequate to meet the needs of a Mining or a big Industrial business and if this somehow came about I do not see or understand how everyone else could be made to foot the bill. Surely if this is ever approved it would come with heavy restrictions and conditions – including the upgrading and upkeep of the roads they plan to use as access & distribution routes as well as adequate removal of excess waste/sand/ground etc?


As concerning as this is I am also inclined to think the below email while trying to spread the word also contains inaccuracies with the intention to scare ignorant people into buying everything that has been said. I just do not think that a mine within Gonubie will ever become a reality, it sounds totally absurd. Gonubie is not a mining town, bur rather a seaside resort village/town which tourist flock to in their droves – if mining is allowed to take place within Gonubie it will ultimately have a negative domino effect on the rest of Gonubie and will impact on tourism, the environment as well as other things. What about the environment? Have any Environment Impact assessments been done?

At worst maybe a very small and low key operation would be allowed but not a full blown mine as such. And mining is not at all sustainable – what would happen when mining is no longer viable due to low or negative profit margins? I am sure this will also be considered by the powers that be when they make a decision on this.

Anyways whatever the truth of the matter may be, I am apposed to mining in Gonubie so if there is a petition doing the rounds by all means add my name.

Also if possible kindly forward any further info you may receive in this regard to me. I am keen to see what all is said and what progress is made with regards to the mining application as well as the opposition to it.

Many Thanks and Kind Regards



Wayne Naude Supervisor: Customer Services Tel: 043 7014453 fax: 0866195649 Email: wnaude@cse.maravedi.co.za

2

"If you always do what you've always done, you will always get what you always got"

"Rock, Paper, Scissors, Lizzard SPOCK !!! \\ //_"

From: Kirsti Oosthuizen [mailto:kirsti@creativeimpact.co.za] Sent: 26 August 2009 08:21

To: Mike Hendrikse; jo@creativepublishing.co.za; selwyn@dewingconstruction.co.za; Ula Oosthuizen; lotteringm@yahoo.com; east.london@seemore.co.za; Wayne Naude; Elizabeth Menzel; Shaun Laity; Cindy Delange; Martin Marais; magda horn; garnad@telkomsa.net; Rae Alexander Subject: Objection to mining in Gonubie on farm 800/1 and 860/3 Importance: High

le://

MA

E%.

.

Please send this mail to anyone you know in Gonubic.

Cut-off date for objections is 28 August 09!

Hi everyone


I don't know if you have seen the Bugle of Friday 21 August 09, but Vaduba Investments CC or otherwise known as Riegers have logged an application to mine a section of farmland opposite the new school and next to Mzamomhle. They intent to use Gullsway and Ocean drive as access and distribution roads according to the article.

This raises a serious concern to me as resident and homeowner in Gonubie as

- Our property value will decrease due to the location in future we will be close to an industrial or mining site we will be about 1 km from the mine anything within 20km is deemed as bordering an industrial site.
- Our rates will increase once again due to the increase in road surface damage caused by the increased heavy vehicle traffic. Ocean Drive, Gullsway and then Main Rd is already a patchwork and the municipality is not keeping up with the maintenance at the moment and we constantly have to swerve to avoid potholes I have had two blowouts already and had to have one Mag fixed at my own cost
- The wind blows at least 1 out of five days in Gonubie, the amount of increased dust and sand in the area will be unbearable and will make our lives utter hell.
- Service delivery will suffer seriously as there will be so much more for the municipality to do and that will impact on the rates again.
- This will have a serious impact on holiday makers spending their time in Gonubie as their holiday destination as it will no longer be a reasonable cost for a "clean" town, but higher costs as everyone's rates will increase, the roads will be poor and the area dusty and dirty from the mining –WHAT IS GOING TO HAPPEN TO OUR TOWN?
- What stops the next business owner/entrepreneur to open a steelwork factory/saw mill or something in that line from pitching his/her business on our doorsteps and decreasing our value of living and increasing our cost of living?

This will not only affect the home owners and residents in the Gullsway /Ocean Drive area, but the whole of Gonubie.

Are you willing to let someone else ruin your life?!



ile:/. -MA

e iE% gistra

520a

a%2 _____ester ____ Jr%_____eter. vev?arty

In the end we will gain NOTHING with Vaduba making money out of our pain and losses and increased cost of living. With a serious impact on our purses. Very few people can afford this at the moment. I also do not want to stay in a place I am ashamed of and disgusted with. If we allow this to go ahead, what will be the next step?

All Gonubie residents who wish to register as interested and affected parties (IAPs) regarding the quarrying /mining issue must send their details to: Carmen Le Roux Krige CLEAR Communications, Tel: 082 603 5470 or 021 – 979 1172 Fax: 021 – 979 1172 e-mail: clear@polka.co.za

Also write to the editor at the Gonubie Bugle to express your opinions at 39A Main Road, Gonubie or e-mail: gonubie@bugle.co.za

I urge you to mail & fax this to as many people as you can and also send in your abjection and register as an IAP with Carmen Le Roux

Regards, Annelise


Regards Kirsti Oosthuizen

kirsti@creativeimpact.co.za www.creativeimpact.co.za 17 on Main • Suite 1 • Abbotsford • East London • 5201 Tel: +27 (0) 43 721 1770 • Fax: +27 (0) 86 588 1861

Disclaimer: This e-mail and any files transmitted with it, are confidential and intended solely for the use of the person to whom it is addressed. If you are not this person you should not disseminate, distribute, copy or alter this e-mail. Please delete it immediately and kindly inform the sender of your actions. Although reasonable precautions have been taken to ensure that no viruses are present in this e-mail, Creative IMPACT cannot accept any responsibility for any loss or damage arising from the use of this e-mail or its attachments.

No virus found in this incoming message. Checked by AVG - www.avg.com Version: 8.5.392 / Virus Database: 270.13.66/2325 - Release Date: 08/25/09 18:07:00

No virus found in this incoming message. Checked by AVG - www.avg.com Version: 8.5.392 / Virus Database: 270.13.67/2326 - Release Date: 08/26/09 12:16:00



From: Carmen le Roux Krige [carmenleroux@polka.co.za] Sent: Wednesday, August 26, 2009 10:53 PM To: 'Wayne Naude' Subject: RE: Registration as a Interested or Affected Party re: Objection to mining in Gonubie on farm 800/1 and 860/3

Attachments: BID VADUBA 1-800 PERMIT AUG 09.doc; MailMap1.doc; MailMap 2.doc; PRESS RELEASE.doc; RESPONSE SHEET Permit 800-1.doc Dear Wayne,

Thank you for your e-mail.

It is regrettable that the Gonubie Bugle published a misleading and unfounded article and that Gonubie residents recently launched an e-mail chain letter campaign in protest against Vaduba Investment CC's mining permit application. Neither the Bugle article nor the chain letter were in fact researched by their writers and they are very poor sources of information. Both have led to residents being misinformed about a mining operation that has in fact been in existence, in Gonubie, for a number of years.

Please find attached:

- correct background information regarding the application
- · press release as sent to the Gonubie Bugle for publication on Friday August 28
- · an official objection/response sheet

The correct procedure to follow, should you wish to register, comment or object to the mining permit application on Portion 1 of Farm 800 Gonuble, is to complete the attached response sheet. Objections should preferably be substantiated. Residents should note that Portion 3 of Farm 860, EAST LONDON, does not fall within the Gonubie area.

Kind regards.

Carmon le Reux Krige

Clear communication • facilitation • PR • media liaison Cell: 082 603 5470 Tet: 021 979 1172 Fax: 086 610 7719


From: Wayne Naude [mailto:WNaude@cse.maravedi.co.za] Sent: Wednesday, August 26, 2009 10:22 AM To: clear@polka.co.za Subject: FW: Registration as a Interested or Affected Party re: Objection to mining in Gonubie on farm 800/1 and 860/3 Importance: High

Good Day Carmen

As per the below email I would like to be registered as an Interested and Affected Party please.

Is this a hoax or is it for real? It seems to be legit? But how could so many people be in the dark about something such as this?

Surely the Municipality would not let mining take place within Gonubie and surely not directly opposite a school? What on Earth are they intending to mine there?



le://.

MA

E%

istra

1.1

As concerning as this is I am also inclined to think the below email while trying to spread the word also contains inaccuracies with the intention to scare ignorant people into buying everything that has been said. I just do not think that a mine within Gonubie will ever become a reality, it sounds totally absurd. Gonubie is not a mining town, bur rather a seaside resort village/town which tourist flock to in their droves – if mining is allowed to take place within Gonubie it will ultimately have a negative domino effect on the rest of Gonubie and will impact on tourism, the environment as well as other things. What about the environment? Have any Environment Impact assessments been done?

At worst maybe a very small and low key operation would be allowed but not a full blown mine as such. And mining is not at all sustainable – what would happen when mining is no longer viable due to low or negative profit margins? I am sure this will also be considered by the powers that be when they make a decision on this.

Anyways whatever the truth of the matter may be, I am apposed to mining in Gonubie so if there is a petition doing the rounds by all means add my name.

Also if possible kindly forward any further info you may receive in this regard to me. I am keen to see what all is said and what progress is made with regards to the mining application as well as the opposition to it.

Many Thanks and Kind Regards

of excess waste/sand/ground etc?

Wayne Naude Supervisor: Customer Services Tel: 043 7014453 fax: 0866195649 Email: wnaude@cse.maravedi.co.za

"If you always do what you've always done, you will always get what you always got"

"Rock, Paper, Scissors, Lizzard SPOCK!!! \\ //_"


From: Kirsti Oosthuizen [mailto:kirsti@creativeimpact.co.za] Sent: 26 August 2009 08:21 To: Mike Hendrikse; jo@creativepublishing.co.za; selwyn@dewingconstruction.co.za; Ula Oosthuizen; lotteringm@yahoo.com; east.london@seemore.co.za; Wayne Naude; Elizabeth Menzel; Shaun Laity; Cindy Delange; Martin Marais; magda horn; garnad@telkomsa.net; Rae Alexander Subject: Objection to mining in Gonubie on farm 800/1 and 860/3 Importance: High

Please send this mail to anyone you know in Gonubie.

Cut-off date for objections is 28 August 09!

Hi everyone

I don't know if you have seen the Bugle of Friday 21 August 09, but Vaduba Investments CC or otherwise known as Riegers have logged an application to mine a section of farmland opposite the new school and next to Mzamomhle. They intent to use Gullsway and Ocean drive as access and distribution roads according to the article.



le://. ·MA

This raises a serious concern to me as resident and homeowner in Gonubie as

- Our property value will decrease due to the location in future we will be close to an industrial or mining site we will be about 1 km from the mine anything within 20km is deemed as bordering an industrial site.
- Our rates will increase once again due to the increase in road surface damage caused by the increased heavy vehicle traffic. Ocean Drive, Gullsway and then Main Rd is already a patchwork and the municipality is not keeping up with the maintenance at the moment and we constantly have to swerve to avoid potholes I have had two blowouts already and had to have one Mag fixed at my own cost
- The wind blows at least 1 out of five days in Gonubie, the amount of increased dust and sand in the area will be unbearable and will make our lives utter hell.
- Service delivery will suffer seriously as there will be so much more for the municipality to do and that will impact on the rates again.
- This will have a serious impact on holiday makers spending their time in Gonubie as their holiday destination as it will no longer be a reasonable cost for a "clean" town, but higher costs as everyone's rates will increase, the roads will be poor and the area dusty and dirty from the mining -WHAT IS GOING TO HAPPEN TO OUR TOWN?
- What stops the next business owner/entrepreneur to open a steelwork factory/saw mill or something in that line from pitching his/her business on our doorsteps and decreasing our value of living and increasing our cost of living?

This will not only affect the home owners and residents in the Gullsway /Ocean Drive area, but the whole of Gonubie.

Are you willing to let someone else ruin your life?!

In the end we will gain NOTHING with Vaduba making money out of our pain and losses and increased cost of living. With a serious impact on our purses. Very few people can afford this at the moment. I also do not want to stay in a place I am ashamed of and disgusted with. If we allow this to go ahead, what will be the next step?

All Gonubie residents who wish to register as interested and affected parties (IAPs) regarding the quarrying /mining issue must send their details to: Carmen Le Roux Krige CLEAR Communications, Tel: 082 603 5470 or 021 – 979 1172 Fax: 021 – 979 1172 e-mail: clear@polka.co.za

Also write to the editor at the Gonubie Bugle to express your opinions at 39A Main Road, Gonubie or e-mail: gonubie@bugle.co.za


I urge you to mail & fax this to as many people as you can and also send in your abjection and register as an IAP with Carmen Le Roux

Regards,

Annelise

Regards Kirsti Oosthuizen

kirsti@creativeimpact.co.za www.creativeimpact.co.za 17 on Main • Suite 1 • Abbotsford • East London • 5201 Tel: +27 (0) 43 721 1770 • Fax: +27 (0) 86 588 1861




·MA E%:

istra _____ 20al _____ 1%2 Jsted Jr%2 Cted .0201'arty

Disclaimer: This e-mail and any files transmitted with it, are confidential and intended solely for the use of the person to whom it is addressed. If you are not this person you should not disseminate, distribute, copy or alter this e-mail. Please delete it immediately and kindly inform the sender of your actions. Although reasonable precautions have been taken to ensure that no viruses are present in this e-mail. Creative IMPACT cannot accept any responsibility for any loss or damage arising

le://

No virus found in this incoming message. Checked by AVG - www.avg.com Version: 8.5.392 / Virus Database: 270.13.66/2325 - Release Date: 08/25/09 18:07:00



From: Carmen le Roux Krige [carmenleroux@polka.co.za] Sent: Wednesday, August 26, 2009 11:08 PM To: 'GPS Admin' Subject: RE: Registration against mining in Gonubie

Attachments: BID VADUBA 1-800 PERMIT AUG 09.doc; MailMap1.doc; MailMap 2.doc; PRESS RELEASE.doc; RESPONSE SHEET Permit 800-1.doc Dear Alison,

Thank you for your e-mail.

It is regrettable that the Gonubie Bugle published a misleading and unfounded article and that Gonubie residents recently launched an e-mail chain letter campaign in protest against Vaduba Investment CC's mining permit application. Neither the Bugle article nor the chain letter were in fact researched by their writers and they are very poor sources of information. Both have led to residents being misinformed about a mining operation that has in fact been in existence, in Gonubie, for a number of years.

Please find attached:

- · correct background information regarding the application
- · press release as sent to the Gonubie Bugle for publication on Friday August 28
- · an official objection/response sheet

The correct procedure to follow, should you wish to register, comment or object to the mining permit application on Portion 1 of Farm 800 Gonubie, is to complete the attached response sheet. Objections should preferably be substantiated. Residents should note that Portion 3 of Farm 860, EAST LONDON, does not fall within the Gonubie area.

Kind regards,

Carmen le Roux Krige


Cicar communication · facilitation · PR · media liaison Cell: 082 603 5470 Tel: 021 979 1172 Fax: 086 610 7719

From: GPS Admin [mailto:gpsadmin@telkomsa.net] Sent: Wednesday, August 26, 2009 12:21 PM To: clear@polka.co.za Subject: Registration against mining in Gonubie


I hereby wish to register as a Gonubie resident against the mining in Gonubie.

Alison Marshall 0437404005 0824559104 9 Tidewaters Drive Gonubie

No virus found in this incoming message. Checked by AVG - www.avg.com



Version: 8.5.392 / Virus Database: 270.13.66/2325 - Release Date: 08/25/09 18:07:00



From: Carmen le Roux Krige [carmenleroux@polka.co.za] Sent: Wednesday, August 26, 2009 8:59 PM To: 'Nadia Damons' Subject: RE: Registering as I&AP

Attachments: BID VADUBA 1-800 PERMIT AUG 09.doc; MailMap1.doc; MailMap 2.doc; PRESS RELEASE.doc; RESPONSE SHEET Permit 800-1.doc Dear Nadia,

Thank you for your e-mail.

It is regrettable that the Gonubie Bugle published a misleading and unfounded article and that Gonubie residents recently launched an e-mail chain letter campaign in protest against Vaduba Investment CC's mining permit application. Neither the Bugle article nor the chain letter were in fact researched by their writers and they are very poor sources of information. Both have led to residents being misinformed about a mining operation that has in fact been in existence, in Gonubie, for a number of years.

Please find attached:

- · correct background information regarding the application
- · press release as sent to the Gonubie Bugle for publication on Friday August 28
- · an official objection/response sheet

The correct procedure to follow, should you wish to register, comment or object to the mining permit application on Portion 1 of Farm 800 Gonubie, is to complete the attached response sheet. Objections should preferably be substantiated. Residents should note that Portion 3 of Farm 860, EAST LONDON, does not fall within the Gonubie area.

Kind regards,

Carmon le Roux Krige

Cicar communication • facilitation • PR • media liaison Celi: 082 603 5470 Tel: 021 979 1172 Fax: 086 610 7719


From: Nadia Damons [mailto:nadia.damons@gmail.com] Sent: Tuesday, August 25, 2009 1:32 PM To: clear@polka.co.za Subject: Registering as I&AP

Good day Carmen,


I would like to register as an interested and Affected party for the proposed mining activities to take place in Gullsway.

my contact number is 083 5161785

Regards Nadia Grobbelaar



No virus found in this incoming message. Checked by AVG - www.avg.com Version: 8.5.392 / Virus Database: 270.13.65/2323 - Release Date: 08/25/09 06:08:00



From: Carmen le Roux Krige [carmenleroux@polka.co.za] Sent: Thursday, August 27, 2009 7:55 AM To: 'Clarendon Secretary' Subject: RE: Quarrying / Mining in Gonubie Thanks Lee,

Carmen

Carmen le Reux Krige CICAT communication · facilitation · PR · media liaison Cell: 082 603 5470 Tel: 021 973 1172 Fax: 086 610 7719

From: Clarendon Secretary [mailto:cprimsec@iafrica.com] Sent: Thursday, August 27, 2009 7:16 AM To: Carmen le Roux Krige Subject: Re: Quarrying / Mining in Gonubie

Hello Carmen

Well I am feeling pretty stupid - when I had read through your letter yesterday I immediately emailed an article to the Gonubie Bugle - just shows - nevery believe anything you hear (or read I guess) and only half that you see.

Will email them today and tell them not to publish it. Thanks for letting me know. Lee Hartley

----- Original Message -----From: <u>Carmen le Roux Krige</u> To: <u>'Clarendon Secretary'</u> Sent: Wednesday, August 26, 2009 11:08 PM Subject: RE: Quarrying / Mining in Gonubie


Dear Mrs Hartley,

Thank you for your e-mail.

It is regrettable that the Gonubie Bugle published a misleading and unfounded article and that Gonubie residents recently launched an e-mail chain letter campaign in protest against Vaduba Investment CC's mining permit application. Neither the Bugle article nor the chain letter were in fact researched by their writers and they are very poor sources of information. Both have led to residents being misinformed about a mining operation that has in fact been in existence, in Gonubie, for a number of years.

Please find attached:

- · correct background information regarding the application
- press release as sent to the Gonubie Bugle for publication on Friday August 28
- · an official objection/response sheet



From: Carmen le Roux Krige [carmenleroux@polka.co.za] Sent: Friday, August 28, 2009 2:28 PM To: 'rob henderson' Subject: RE: Re Gonubie mining

Attachments: BID VADUBA 1-800 PERMIT AUG 09.doc; MailMap1.doc; MailMap 2.doc; PRESS RELEASE.doc; RESPONSE SHEET Permit 800-1.doc Dear Rob.

Thank you for your e-mail.

It is regrettable that the Gonubie Bugle published a misleading and unfounded article and that Gonubie residents recently launched an e-mail chain letter campaign in protest against Vaduba Investment CC's mining permit application. Neither the Bugle article nor the chain letter were in fact researched by their writers and they are very poor sources of information. Both have led to residents being misinformed about a mining operation that has in fact been in existence, in Gonubie, for a number of years.

Please find attached:

- · correct background information regarding the application
- press release as sent to the Gonubie Bugle for publication on Friday August 28
- · an official objection/response sheet

The correct procedure to follow, should you wish to register, comment or object to the mining permit application on Portion 1 of Farm 800 Gonuble, is to complete the attached response sheet. Objections should preferably be substantiated. Residents should note that Portion 3 of Farm 860, EAST LONDON, does not fall within the Gonubie area.


Kind regards,

Carmon le Roux Krige Clear communication • facilitation • PR • media liaison Cell: 082 603 5470 Tet 021 979 1172 Fax: 086 610 7719

From: rob henderson [mailto:bisglass@iafrica.com] Sent: Wednesday, August 26, 2009 3:20 PM To: clear@polka.co.za Subject: Re Gonubie mining

Just to let you know that we : Rob & Marion Henderson - 24 Bower Street - Gonubie are against the proposed guarrying / mining activity in Gonubie and would like to be registered as IAP 'S Contact no 0832442388

No virus found in this incoming message. Checked by AVG - www.avg.com Version: 8.5,392 / Virus Database: 270.13.67/2326 - Release Date: 08/27/09 08:11:00



From: Carmen le Roux Krige [carmenleroux@polka.co.za] Sent: Wednesday, August 26, 2009 10:21 PM To: 'Ivan Ninneman' Subject: RE: Quarrying/Mining issue in Gonubie.

Attachments: BID VADUBA 1-800 PERMIT AUG 09.doc; MailMap1.doc; MailMap 2.doc; PRESS RELEASE.doc; RESPONSE SHEET Permit 800-1.doc Dear Ivan,

Thank you for your e-mail.

It is regrettable that the Gonubie Bugle published a misleading and unfounded article and that Gonubie residents recently launched an e-mail chain letter campaign in protest against Vaduba Investment CC's mining permit application. Neither the Bugle article nor the chain letter were in fact researched by their writers and they are very poor sources of information. Both have led to residents being misinformed about a mining operation that has in fact been in existence, in Gonubie, for a number of years.

Please find attached:

- correct background information regarding the application
- · press release as sent to the Gonubie Bugle for publication on Friday August 28
- · an official objection/response sheet

The correct procedure to follow, should you wish to register, comment or object to the mining permit application on Portion 1 of Farm 800 Gonubie, is to complete the attached response sheet. Objections should preferably be substantiated. Residents should note that Portion 3 of Farm 860, EAST LONDON, does not fall within the Gonubie area.

Kind regards,

Carmen le Reux Krige Clear communication • facilitation • PR • media liaison


Cell: 082 603 5470 Tol: 021 979 1172 Fax: 086 610 7719

From: Ivan Ninneman [mailto:ninneman@telkomsa.net] Sent: Tuesday, August 25, 2009 8:28 PM To: clear@polka.co.za Subject: Quarrying/Mining issue in Gonubie.

To Carmen LeRoux Krige,

I Ivan Anthonny Ninneman, residing at Gullsway Caravan Park, Gonubie., object to the above/mentioned in Gonubie.

No virus found in this incoming message. Checked by AVG - www.avg.com Version: 8.5.392 / Virus Database: 270.13.66/2325 - Release Date: 08/25/09 06:08:00



From: Carmen le Roux Krige [carmenleroux@polka.co.za] Sent: Friday, August 28, 2009 2:13 PM To: 'Vicky Braun' Subject: RE: Register as IAP

Attachments: BID VADUBA 1-800 PERMIT AUG 09.doc; MailMap1.doc; MailMap 2.doc; PRESS RELEASE.doc; RESPONSE SHEET Permit 800-1.doc Dear Vicky,

Thank you for your e-mail.

It is regrettable that the Gonubie Bugle published a misleading and unfounded article and that Gonubie residents recently launched an e-mail chain letter campaign in protest against Vaduba Investment CC's mining permit application. Neither the Bugle article nor the chain letter were in fact researched by their writers and they are very poor sources of information. Both have led to residents being misinformed about a mining operation that has in fact been in existence, in Gonubie, for a number of years.

Please find attached:

- · correct background information regarding the application
- · press release as sent to the Gonubie Bugle for publication on Friday August 28
- an official objection/response sheet

The correct procedure to follow, should you wish to register, comment or object to the mining permit application on Portion 1 of Farm 800 Gonubie, is to complete the attached response sheet. Objections should preferably be substantiated. Residents should note that Portion 3 of Farm 860, EAST LONDON, does not fall within the Gonubie area.

Kind regards,

Carmon le Roux Krige


Clear communication · facilitation · PR · media liaison Cell: 082 603 5470 Tet: 021 979 1172 Fax: 086 610 7719

From: Vicky Braun [mailto:vicky@stuttcartage.co.za] Sent: Friday, August 28, 2009 11:25 AM To: clear@polka.co.za Subject: Register as IAP

Hello With reference to the Vaduba Investments cc applications for permits and rights on Farms 800/1 and 860/3: I would like to register as an IAP and receive updates as to availability of EMPs etc.

thank you


Vicky Braun Stut Quarries



RE%

<u>vicky@stuttcartage.co.za</u> Tel: 043-6831426 Fax: 043-6831756

No virus found in this incoming message. Checked by AVG - www.avg.com Version: 8.5.392 / Virus Database: 270.13.70/2329 - Release Date: 08/27/09 08:11:00



From: Carmen le Roux Krige [carmenleroux@polka.co.za]

Sent: Wednesday, August 26, 2009 10:11 PM

To: 'Louette Le Roux'; 'Bern'; 'Frenette Dalton'; 'gonubie2@retail.spar.co.za'; 'Kim Saayman'; 'LizelleKruger'; 'Louette.LeRoux@telkomsa.net'; 'Ruth Cook'; 'Wendy VW Group' Subject: RE: Re: Objection to mining in Gonubie on farm 800/1 and 860/3

Attachments: BID VADUBA 1-800 PERMIT AUG 09.doc; MailMap1.doc; MailMap 2.doc; PRESS RELEASE.doc; RESPONSE SHEET Permit 800-1.doc

Dear Louette,

Thank you for your e-mail.

It is regrettable that the Gonubie Bugle published a misleading and unfounded article and that Gonubie residents recently launched an e-mail chain letter campaign in protest against Vaduba Investment CC's mining permit application. Neither the Bugle article nor the chain letter were in fact researched by their writers and they are very poor sources of information. Both have led to residents being misinformed about a mining operation that has in fact been in existence, in Gonubie, for a number of years.

file

'E-N

/RE

e%2

ectio

to%

ing%

620

nie%

620

Please find attached:

- · correct background information regarding the application
- · press release as sent to the Gonubie Bugle for publication on Friday August 28
- · an official objection/response sheet

The correct procedure to follow, should you wish to register, comment or object to the mining permit application on Portion 1 of Farm 800 Gonubie, is to complete the attached response sheet. Objections should preferably be substantiated. Residents should note that Portion 3 of Farm 860, EAST LONDON, does not fall within the Gonubie area.

Kind regards,


Carmen le Reux Krige

Clear

communication • facilitation • PR • media liaison

Cell: 082 603 5470 Tel: 021 979 1172 Fax: 086 610 7719

From: Louette Le Roux [mailto:lRouxL@eskom.co.za] Sent: Tuesday, August 25, 2009 3:45 PM To: Bem; Frenette Dalton; gonubie2@retail.spar.co.za; Kim Saayman; LizelleKruger; Louette.LeRoux@telkomsa.net; Ruth Cook; Wendy VW Group Cc: dear@polka.co.za



9

Subject: Fwd: Re: Objection to mining in Gonubie on farm 800/1 and 860/3

Please folks - dont just ignore this ..

Countin Co	Baue
Louette Le Admin Supp	
Amanda de	
HRSM	

B

100	043 703 2738
1-1-	8710 2738
171	082 456 2022
[n]	086 539 9953
TE	Irouxl@eskom.co.za

On 09/08/25 at 03:35, Vanessa Monk wrote:

Please send this mail to anyone you know in Gonubie.

Cut-off date for objections is 28 August 09!


Hi everyone

I don't know if you have seen the Bugle of Friday 21 August 09, but Vaduba Investments CC or otherwise known as Riegers have logged an application to mine a section of farmland opposite the new school and next to Mzamomhle. They intent to use Gullsway and Ocean drive as access and distribution roads according to the article.

This raises a serious concern to me as resident and homeowner in Gonubie as

Our property value will decrease due to the location - in future we will be close to an industrial or mining site - we will be about 1 km from the mine - anything within 20km is deemed as bordering an industrial site.

Our rates will increase once again due to the increase in road surface damage caused by the increased heavy vehicle traffic. Ocean Drive, Gullsway and then Main Rd is already a patchwork and the municipality is not keeping up with the maintenance at the



moment and we constantly have to swerve to avoid potholes - I have had two blowouts already and had to have one Mag fixed at my own cost

file:

The wind blows at least 1 out of five days in Gonubie, the amount of increased dust and sand in the area will be unbearable and will make our lives utter hell.

• Service delivery will suffer seriously as there will be so much more for the municipality to do and that will impact on the rates again.

This will have a serious impact on holiday makers spending their time in Gonubie as their holiday destination as it will no longer be a reasonable cost for a "clean" town, but higher costs as everyone's rates will increase, the roads will be poor and the area dusty and dirty from the mining -WHAT IS GOING TO HAPPEN TO OUR TOWN?

What stops the next business owner/entrepreneur to open a steelwork factory/saw mill or something in that line from pitching his/her business on our doorsteps and decreasing our value of living and increasing our cost of living? This will not only affect the home owners and residents in the Gullsway /Ocean Drive area, but the whole of Gonubie.

Are you willing to let someone else ruin your life?!

In the end we will gain NOTHING with Vaduba making money out of our pain and losses and increased cost of living. With a serious impact on our purses. Very few people can afford this at the moment. I also do not want to stay in a place I am ashamed of and disgusted with.

If we allow this to go ahead , what will be the next step?

All Gonubie residents who wish to register as interested and affected parties (IAPs) regarding the quarrying /mining issue must send their details to: Carmen Le Roux Krige CLEAR Communications, Tel: 082 603 5470 or 021 - 979 1172 Fax: 021 - 979 1172

e-mail: clear@polka.co.za

Also write to the editor at the Gonubie Bugle to express your opinions at 39A Main Road, Gonubie or e-mail: gonubie@bugle.co.za

I urge you to mail & fax this to as many people as you can and also send in your abjection and register as an IAP with Carmen Le Roux


Regards, Annelise

Attention:

The legal status of this communication is governed by the terms and conditions published at the following link: http://wwwdistell.co.za/emailterms.pdf

Visit South Africa's premier producer of fine wines and spirits at <u>www.distell.co.za</u> (<u>http://www.distell.coza/</u>)

Information from ESET NOD32 Antivirus, version of virus signature database 4361 (20090823)



The message was checked by ESET NOD32 Antivirus.

http://www.eset.com (http://www.eset.com/)

_ Information from ESET NOD32 Antivirus, version of virus signature database 4361 (20090823)

The message was checked by ESET NOD32 Antivirus.

http://www.eset.com (http://www.eset.com/)

No virus found in this incoming message. Checked by AVG - www.avg.com Version: 8.5.392 / Virus Database: 270.13.65/2323 - Release Date: 08/25/09 06:08:00



From: Carmen le Roux Krige [carmenleroux@polka.co.za] Sent: Wednesday, August 26, 2009 8:28 PM To: 'Gawler,Hannetjie' Subject: RE: Register against mine in Gonubie

Attachments: RESPONSE SHEET Permit 800-1.doc; BID VADUBA 1-800 PERMIT AUG 09.doc; MailMap1.doc; MailMap 2.doc; PRESS RELEASE.doc Dear Hannetjie,

Thank you for your e-mail.

It is regrettable that the Gonubie Bugle published a misleading and unfounded article and that Gonubie residents recently launched an e-mail chain letter campaign in protest against Vaduba Investment CC's mining permit application. Neither the Bugle article nor the chain letter were in fact researched by their writers and they are very poor sources of information. Both have led to residents being misinformed about a mining operation that has in fact been in existence, in Gonubie, for a number of years.

Please find attached:

- · correct background information regarding the application
- · press release as sent to the Gonubie Bugle for publication on Friday August 28
- · an official objection/response sheet

The correct procedure to follow, should you wish to register, comment or object to the mining permit application on Portion 1 of Farm 800 Gonubie, is to complete the attached response sheet. Objections should preferably be substantiated. Residents should note that Portion 3 of Farm 860, EAST LONDON, does not fall within the Gonubie area.

Kind regards,

Carnison le Roux Krige CICAT communication • facilitation • PR • media llaison Coli: 082 603 5470 Tel: 021 979 1172 Fax: 886 610 7719


From: Gawler,Hannetjie [mailto:Hannetjie.Gawler@lifehealthcare.co.za] Sent: Tuesday, August 25, 2009 7:44 AM To: clear@polka.co.za Subject: Register against mine in Gonubie

I want to register against anything that can still make our lives terrible in Gonubie.

People just think about their bank balances and not about the environment.

Big promises are made beforehand and afterwards they forget about it.

Hi,



ster

Goni

//D: AILS 20R r%2 1st% 1e% 20G e34.....

I am completely against a mine going up in Gonubie.

As it is the infrastructure does not meet the needs for any further developments in Gonubie.

Hannetjie Gawler

40 13th Avenue


Gonubie

Life Healthcare Group (Pty) Ltd

Registration number: 2003/024367/07

This message and any attachments are confidential and intended solely for the addressee. The following link will display the full disclaimer: <u>http://www.lifehealthcare.co.za/disclaimer/</u> The following link displays the list of Directors: <u>http://www.lifehealthcare.co.za/directors/</u>

No virus found in this incoming message. Checked by AVG - www.avg.com Version: 8.5.392 / Virus Database: 270.13.65/2323 - Release Date: 08/24/09 06:05:00



E%2

ubie

From: Carmen le Roux Krige [carmenleroux@polka.co.za] Sent: Wednesday, August 26, 2009 10:53 PM To: 'Mike Hendrikse' Cc: 'Jay Bhana' Subject: RE: Register as a IAP for Gonubie mining operations

Attachments: BID VADUBA 1-800 PERMIT AUG 09.doc; MailMap1.doc; MailMap 2.doc; PRESS RELEASE.doc; RESPONSE SHEET Permit 800-1.doc Dear Mike,

Thank you for your e-mail.

It is regrettable that the Gonubie Bugle published a misleading and unfounded article and that Gonubie residents recently launched an e-mail chain letter campaign in protest against Vaduba Investment CC's mining permit application. Neither the Bugle article nor the chain letter were in fact researched by their writers and they are very poor sources of information. Both have led to residents being misinformed about a mining operation that has in fact been in existence, in Gonubie, for a number of years.

Please find attached:

- · correct background information regarding the application
- press release as sent to the Gonubie Bugle for publication on Friday August 28
- · an official objection/response sheet

The correct procedure to follow, should you wish to register, comment or object to the mining permit application on Portion 1 of Farm 800 Gonubie, is to complete the attached response sheet. Objections should preferably be substantiated. Residents should note that Portion 3 of Farm 860, EAST LONDON, does not fall within the Gonubie area.

Kind regards,

Carmen le Reux Krige CICAT communication • facilitation • PR • media llaison Cell: 682 683 5470


Tel: 021 979 1172 Fax: 086 610 7719

From: Mike Hendrikse [mailto:mike@creativepublishing.co.za] Sent: Wednesday, August 26, 2009 10:20 AM To: clear@polka.co.za Cc: Jay Bhana Subject: Register as a IAP for Gonubie mining operations

Carmen Le Roux Krige

Can you kindly register me as an interested and affected party for the proposed Riegers mining operation in Gonubie as I am a trustee of a property owning trust which owns a property down Gullsway at 2 Schackleton Place

Thanks



Mike

Mike Hendrikse mike@creativepublishing.co.za Tel: 043 726 1126 Fax: 0865881005 www.creativepublishing.co.za

17 On Main | Suite 1 | Abbotsford | East London | South Africa Post: Suite 1 postnet | Pvt Bag X3 | Beacon Bay | 5205

Disclaimer: This e-mail and any files transmitted with it, are confidential and intended solely for the use of the person to whom it is addressed. If you are not this person you should not disseminate, distribute, copy or alter this e-mail. Please delete it immediately and kindly inform the sender of your actions. Although reasonable precautions have been taken to ensure that no viruses are present in this e-mail, Creative Publishing cannot accept any responsibility for any loss or damage arising from the use of this e-mail or its attachments.

e:///

MA.

3%2

ster


%21

)IAF

or%

ubie

No virus found in this incoming message. Checked by AVG - www.avg.com Version: 8.5.392 / Virus Database: 270.13.66/2325 - Release Date: 08/25/09 18:07:00 ninin ... lope



From: Carmen le Roux Krige [carmenleroux@polka.co.za]
Sent: Wednesday, August 26, 2009 10:53 PM
To: 'Wayne Naude'
Subject: RE: Registration as a Interested or Affected Party re: Objection to mining in Gonubie on farm 800/1 and 860/3

Attachments: BID VADUBA 1-800 PERMIT AUG 09.doc; MailMap1.doc; MailMap 2.doc; PRESS RELEASE.doc; RESPONSE SHEET Permit 800-1.doc Dear Wayne,

Thank you for your e-mail.

It is regrettable that the Gonubie Bugle published a misleading and unfounded article and that Gonubie residents recently launched an e-mail chain letter campaign in protest against Vaduba Investment CC's mining permit application. Neither the Bugle article nor the chain letter were in fact researched by their writers and they are very poor sources of information. Both have led to residents being misinformed about a mining operation that has in fact been in existence, in Gonubie, for a number of years.

Please find attached:

- correct background information regarding the application
- press release as sent to the Gonubie Bugle for publication on Friday August 28
- an official objection/response sheet

The correct procedure to follow, should you wish to register, comment or object to the mining permit application on Portion 1 of Farm 800 Gonubie, is to complete the attached response sheet. Objections should preferably be substantiated. Residents should note that Portion 3 of Farm 860, EAST LONDON, does not fall within the Gonubie area.

Kind regards,

Carmen le Reux Krige

Clear

communication • facilitation • PR • media liaison Gell: 082 603 5470 Tel: 021 979 1172 Fax: 086 610 7719


From: Wayne Naude [mailto:WNaude@cse.maravedi.co.za]
Sent: Wednesday, August 26, 2009 10:22 AM
To: clear@polka.co.za
Subject: FW: Registration as a Interested or Affected Party re: Objection to mining in Gonubie on farm 800/1 and 860/3
Importance: High

Good Day Carmen

As per the below email I would like to be registered as an Interested and Affected Party please.

Is this a hoax or is it for real? It seems to be legit? But how could so many people be in the dark about something such as this?

Surely the Municipality would not let mining take place within Gonubie and surely not directly opposite a school?



What on Earth are they intending to mine there?

The infrastructure in place is not adequate to meet the needs of a Mining or a big Industrial business and if this somehow came about I do not see or understand how everyone else could be made to foot the bill.

Surely if this is ever approved it would come with heavy restrictions and conditions – including the upgrading and upkeep of the roads they plan to use as access & distribution routes as well as adequate removal of excess waste/sand/ground etc?

As concerning as this is I am also inclined to think the below email while trying to spread the word also contains inaccuracies with the intention to scare ignorant people into buying everything that has been said. I just do not think that a mine within Gonubie will ever become a reality, it sounds totally absurd. Gonubie is not a mining town, bur rather a seaside resort village/town which tourist flock to in their droves – if mining is allowed to take place within Gonubie it will ultimately have a negative domino effect on the rest of Gonubie and will impact on tourism, the environment as well as other things. What about the environment? Have any Environment Impact assessments been done?

At worst maybe a very small and low key operation would be allowed but not a full blown mine as such. And mining is not at all sustainable – what would happen when mining is no longer viable due to low or negative profit margins? I am sure this will also be considered by the powers that be when they make a decision on this.

Anyways whatever the truth of the matter may be, I am apposed to mining in Gonubie so if there is a petition doing the rounds by all means add my name.

Also if possible kindly forward any further info you may receive in this regard to me. I am keen to see what all is said and what progress is made with regards to the mining application as well as the opposition to it.

Many Thanks and Kind Regards

Wayne Naude Supervisor: Customer Services Tel: 043 7014453 fax: 0866195649 Email: wnaude@cse.maravedi.co.za

-

"If you always do what you've always done, you will always get what you always got"


"Rock, Paper, Scissors, Lizzard SPOCK!!! \\ //_"

From: Kirsti Oosthuizen [mailto:kirsti@creativeimpact.co.za] Sent: 26 August 2009 08:21

To: Mike Hendrikse; jo@creativepublishing.co.za; selwyn@dewingconstruction.co.za; Ula Oosthuizen; lotteringm@yahoo.com; east.london@seemore.co.za; Wayne Naude; Elizabeth Menzel; Shaun Laity; Cindy Delange; Martin Marais; magda horn; garnad@telkomsa.net; Rae Alexander

Subject: Objection to mining in Gonubie on farm 800/1 and 860/3 Importance: High

Please send this mail to anyone you know in Gonubie.



Cut-off date for objections is 28 August 09!

Hi everyone

I don't know if you have seen the Bugle of Friday 21 August 09, but Vaduba Investments CC or otherwise known as Riegers have logged an application to mine a section of farmland opposite the new school and next to Mzamomhle. They intent to use Gullsway and Ocean drive as access and distribution roads according to the article.

This raises a serious concern to me as resident and homeowner in Gonubie as


- Our property value will decrease due to the location in future we will be close to an industrial or mining site – we will be about 1 km from the mine – anything within 20km is deemed as bordering an industrial site.
- Our rates will increase once again due to the increase in road surface damage caused by the increased heavy vehicle traffic. Ocean Drive, Gullsway and then Main Rd is already a patchwork and the municipality is not keeping up with the maintenance at the moment and we constantly have to swerve to avoid potholes – I have had two blowouts already and had to have one Mag fixed at my own cost
- The wind blows at least 1 out of five days in Gonubie, the amount of increased dust and sand in the area will be unbearable and will make our lives utter hell.
- Service delivery will suffer seriously as there will be so much more for the municipality to do and that will impact on the rates again.
- This will have a serious impact on holiday makers spending their time in Gonubie as their holiday destination as it will no longer be a reasonable cost for a "clean" town, but higher costs as everyone's rates will increase, the roads will be poor and the area dusty and dirty from the mining -WHAT IS GOING TO HAPPEN TO OUR TOWN?
- What stops the next business owner/entrepreneur to open a steelwork factory/saw mill or something in that line from pitching his/her business on our doorsteps and decreasing our value of living and increasing our cost of living?

This will not only affect the home owners and residents in the Gullsway /Ocean Drive area, but the whole of Gonubie.

Are you willing to let someone else ruin your life?!

In the end we will gain NOTHING with Vaduba making money out of our pain and losses and increased cost of living. With a serious impact on our purses. Very few people can afford this at the moment. I also do not want to stay in a place I am ashamed of and disgusted with. If we allow this to go ahead, what will be the next step?

All Gonubie residents who wish to register as interested and affected parties (IAPs) regarding the quarrying /mining issue must send their details to: Carmen Le Roux Krige CLEAR Communications,



Tel: 082 603 5470 or 021 – 979 1172 Fax: 021 – 979 1172 e-mail: <u>clear@polka.co.za</u>

Also write to the editor at the Gonubie Bugle to express your opinions at 39A Main Road, Gonubie or e-mail: <u>gonubie@bugle.co.za</u>

I urge you to mail & fax this to as many people as you can and also send in your abjection and register as an IAP with Carmen Le Roux


Regards, Annelise

Regards Kirsti Oosthuizen

kirsti@creativeimpact.co.za www.creativeimpact.co.za 17 on Main • Suite 1 • Abbotsford • East London • 5201 Tel: +27 (0) 43 721 1770 • Fax: +27 (0) 86 588 1861

Disclaimer: This e-mail and any files transmitted with it, are confidential and intended solely for the use of the person to whom it is addressed. If you are not this person you should not disseminate, distribute, copy or alter this e-mail. Please delete it immediately and kindly inform the sender of your actions. Although reasonable precautions have been taken to ensure that no viruses are present in this e-mail, Creative IMPACT cannot accept any responsibility for any loss or damage arising from the use of this e-mail or its attachments.

No virus found in this incoming message. Checked by AVG - www.avg.com Version: 8.5.392 / Virus Database: 270.13.66/2325 - Release Date: 08/25/09 18:07:00



ANNEXURE F

RESPONSE FROM GOs and NGOs


3

15

2

1

.7




RESPONSE SHEET

Name	Name GONUBIE RESIDENTS AND RATEPAYERS ASSOCIATION (ROELF BERG)				
Address	PO BOX 870, GONUBIE 5256				
Postal Code 5256					
Contact Det	ails	Tel:	0836 517 517		
		Fax:			
		Cell:			
		E-mail:	roelf@discoverymail.co.za		
Your comment on the proposed mining activity:					
1. The mining areas are to close to the new High School and existing residential area -					
Regerton Park					
Continuous high noise levels of machines and heavy vehicles					
2. The	length	or period	applied for the mining operation 30	years.	
3. The u	ise and	d or destro	ying of the main roads to be used by	y heavy vehicles	
4. Traffic problems caused by destroyed road surfaces - road not built for this type of continuous					
use by					
Heavy laden vehicles – frequent use.					
······, ··········					
5. This development of now value to Gonubie residents, except the few locals employed.					
6. A	public	meeting v	vill be a good measure to test the oth	her residents.	
		9	5		
7. Final thought is this application just a application for a mining licence or and will an application					
to mine follow the outcome of this mining license					
*Kindly indicate whether you require a public meeting/information session by ticking the appropriate box					
above.					
			Da	ate:	
Signature:					

4

Meeting required: YES





Directorate: Planning And Economic Development PO Box 81 - East London - 5200 26 Oxford Street - East London - 5201 Tel: 043 705 2000 Fax: 043 743 5265

Buffalo City Municipality East London • Bisho • King William's Town Province of the Eastern Cape South Africa Wabelte: www.buffalocity.gov.za

 Our ref.:
 3326/TP
 Eng.:
 MR A. ENGELBRECHT
 Your ref.:

 Ifayile yethu:
 Imibuzo:
 043 • 705 2517
 Ifayile yakho:

CLEAR Communications P O Box 2179 DURBANVILLE 7551

2009 -08- 2 6

ATTENTION: C LE ROUX

MINING PERMITS ON FARM 800 PORTION 1, EAST LONDON AND FARM 860 PORTION 3, EAST LONDON

The notice placed in the Daily Dispatch on 14 August 2009 refers.

The content of the above-mentioned notice is noted. However, note that both Farm 800 Portion 1, East London and Farm 860 Portion 3, East London is zoned as Agriculture Zone in terms of the Buffalo City Zoning Scheme. This zoning does not make provision for mining activities to be conducted on the properties.

Permission for mining activities in terms of the Buffalo City Zoning Scheme shall be obtained by way of a departure application. Conditions of departures granted shall be in accordance with stipulations of the permit and / or license granted by the Department of Minerals and Energy Affairs.

Should you require any additional information in this regard please do not hesitate to contact Messre A. Engelbrecht at 043 705 2517 or A. Kotzee at 043 705 2268

Yours faithfully


MAJENG

PRECTOR OF PLANNING AND ECONOMIC DEVELOPMENT

AE/nm



CC A. ENGELBRECHT



2000-02-01 03:47

-

L

N	4
	Province of the
10 2 5	EASTERN CAPE
	DEPARTMENT OF AGRICULTURE

>>


4 Wodehouse Street King Williams Town.5600.REPUBLIC OF SOUTH AFRICA Tel:+27(0)40 6054200.Fax: +27(0)43 642 6824.thandi.manzi@agr.ecprov.gov.za


<u>.</u>	
то	
COMPANY CLEERE COMMUNICATIONS	
Fax No 086 6107719	
Bate Dy September 2004	
sender T. Manzi	

OUR FAX NUMBER: 043 642 6824


WE ARE TRANSMITTING A TOTAL NUMBER OF	PAGE(S) INCLUDING THIS ONE	
Message		
kindly receive attached the response	e for your information.	
	Ikamva eliqagambileyo "Susteinebie egriculturei growth for food	
	security	

P 1/4





P 2/4




 ACRECTULTURAL ASSESSMENT PARTOR TOF PARAM MENTIONED ABOVE L ENTRODECTION The Dispertican of Augmention has needend an application for a mimig permit on portion 1 of fram 800. The application, a per permul differs the dispertion and headershames of had use of the intervelop level differs to compare and indicated to an the property owner and the jegal compare. Bother wile bernander is refurned to a the property owner and the jegal compare. Bother wile bernander is refurned to a the property owner and the jegal compare. Bother and the indicated to the transmission of the indication of the first to underlabe agricultural officials have been sens to the indicated farm to underlabe agricultural potential assessment of the face mediane farm. LOCALITY Locana 100. The agricultural electronic association and an another and the jegal compare. Dispersion farm. Locana 100. The median is the East London when edge area to the indicate farm 100. The mediane farm. Locana 100. The median is the last to the last London when edge area to the indicate farm. Locana 100. The median is the last London when edge area to the indicate farm is 800. In control of an area to the indicate farm. Contrart The set as a transmission of the area is \$00 to 1000mm with a distribution of the task is a transment. Adama 100. The mean and the last London when edge area to the indicate and an antimer and the indicated farm. Contrart Contrart Contrart Parama Reference Referen	AGRICULTURAL ASSESS		ARM MENTIO	
 A Description of Agriculture has reactived an application for a mining permit on portion 1 of fram 600. The application, as per permulal affects the change of her use of Agricultured land henceftets would be condidered to memo of Agricultured to the project of Agriculture and henceftets and a set of a state of a s	AGRECULTURAL ASSESS		ARM MENTIOP	BACH V HAN
 Kryschouschnisten har neetved an application for a mining permit on portion 1 of firms 600. The applications as per permut affress the change of the use of the gradient of the firms 600. The applications as for provident of means of the use of the provident of the true of Applications is for the development of a mining industry as per proposal of the inset of the ins	1. INTRODUCTION	AENT REPORT OF N		
 KrrstoburCrTKON The Dispermentation of Agriculture hat meetived an application for a mining permit on product of fram 600. The optication has reactived an application for a mining permit are regivalent of Ara: 70 of 1 My (Stab-division and dispension) of the insert of the momentation of Ara: 70 of 1 My (Stab-division and dispension) and the program of the momentation of Ara: 70 of 1 My (Stab-division and dispension). This application is for the development of a mining particle of Ara: 70 of 1 My (Stab-division and dispension) and the program of the momentation of the momentation of Ara: 70 of 1 My (Stab-division and dispension). This application, is them of agricultural location and the program of the program of the flattere with heat to development of a mining particle of Ara: 70 of 1 My (Stab-division and dispension). This application, is the moment of the flattere with the flattere with the transment of the flattere with the My (Located a Combride agricultural potential assements of the flattere moment of the flattere mathematic and area. LOCALITY Interference of Ara: 70 of 1 My (Stab-division) agricultural potential assements of the flattere and the flattere mathematic and the flattere of the flattere mathematic and the mathematic and the flattere and the flattere and a sequence of the flattere and an the properties of Ara. LOCALITY Interference of Ara: 70 of 1 My (Stab-division) and (Stab-division). LOCALITY Interference of Ara: 70 of 1 My (Stab-division) and (Stab-division) and (Stab-division) and (Stab-division). Amathematic and Ara: 70 of 1 My (Stab-division) and (Stab-division) and (Stab-division). Amathematic and an everage meanal tengenetation on the stability of the mathematic and and stability of the area at a second division of the second division of the second division of the sequence of th	1. INTRODUCTION		•	
The biggeneration of Agriculture has reactived an application for a mining permit on portion 1 of firms 800. The application, as per perusual affects the change of has use of the gricultural land and benotherh versule to considered in terms of the normal and the application, as per perusual affects the change of has use of the gricultural land and benotherh versule to considered in terms of the normal and the application, as no of the mining methods of the host with the application, and the application and of agricultural land and the APO (SBA directorman of the angle legal coordination of the application, and the application is and of agricultural land are of the normal and the term visio heremoter is when the normal of the application, and the application is an of agricultural of the application of				
 portidat 1 of faun 800. The application, as per pertual affices the change of the use of the significantiant land and hencedneth would be considered to terms of the normal and indicates of the terms of the normal set indicates of the terms of the normal and indicates of the terms of the normal and indicates of the normal set indicates of the formation of the normal set indicates of the normal set indicates of the formation of the formation of the formation of the normal set indicates of the normal set indicates in the indicates indicates of the normal set indicates and the normal set indicates and the normal set indicates indicates and the normal network indicates and the normal network indicates and the network indicates and the network indicates of the network indicates and the network indicates and the network indicates of the network. Ann 1900: LOCALITY Parm 1900: LOCALITY P	The Department of Agricu	inure has received an aj	phication for a n	nining permit on
 significant land and bacoeferch would be considered in terms of the norms and insidences of Acr 70 of 1370 (538-division ant/obinge of land use of Agricultured industry as per proposal of head of the formation is for the divelopment of a mining industry as per proposal of the formation is for the divelopment of a mining industry as per proposal of the formation is for the divelopment of a mining industry as per proposal of the formation is for the divelopment of a mining industry as per proposal of the formation is for the divelopment of a mining industry as per proposal of the formation of the agricultural potential assements of the formation monotoned form. LOCALITY Farm 880.1; Locand at Combine in the Ease London when odge area to the formation of the intervery hand attrively maid without a discription of the formation of the set is a relatively hand attrively maid without a discription of the agricultural potential assements of the formation of the set is a relatively hand attrively maid with relatively maid without a discription of the area is a relatively hand attrively hand of the area is \$00 to 1000mm with a discription of the attrively in a discription of the area is \$00 to 1000mm with a discription of theorem. Remains and set is a relatively hand attrively maid without a discription of the attrively in a discription of the area is \$00 to 1000mm with a discription of theorem. Remains and set is a relatively hand attribution of the area is \$00 to 1000mm with a discription of theorem. Remains and set is a relatively hand attribution at the Ease London when a the properiod of the set is a relatively hand attribution of the area is \$00 to 1000mm with a discription of theorem and set is the attribution of the area is \$00 to 1000mm with a discription of the area is a relatively in the attribution of theorem and the set is the attribution of the area is \$00 to 1000mm with a discription of the area is a relatively at a transment of 13°C. 	portion 1 of fama 800. The	application, as per peru	al affects the cha	age of the use of
 diandersta of Ace 70 of 1970 [Stab-division and/oblauges of land use of Agricultured length. This application is fire the development of a mining industry as per proposal of the bilance who heremoder is externed to as the property owner and the legal occupies. Subjectment to the application, a team of agricultural potential assembant of the fave been seen to the proposal of the bilance who heremoder is entired to an any agricultural potential assembant of the fave been seen to the proposal of the bilance who heremoder is entired to an of agricultural potential assembant of the fave been seen to the property owner and the page increased farm. LOCALITY for all owners of the the teast foundon urban edge area CLIMAATIC CONDTRONS LOCALITY for a fave been address agricultural potential assembant of the fave been seen to the property owner and the last edge area CLIMAATIC CONDTRONS LOCALITY for a fave been address agricultural potential assembant, and were active the fave at a relatively humol actively humol actively humol actively humol actively humol and the teast is \$00 to 1000mm with a distribution of the area is a relatively in anomer and 46 % in winter. Rampentares Rampentares with mean anomer range of 0.1	the agricultural land and h	mostorth would be com	idered in terms	of the norms and
 and). This exploration is for the development of a mining industry as per proposal of the functor who heremater is refurred to as the property owner and the legal occupies. Subjectures to the splication, a team of agricultural officials have been sent to the investment to the functional farm to undertable agricultural potential assemment of the farm increased far. ACALITY I.OCALITY I.OCALITY<	standards of Act 70 of 19	70 [Sub-division and/ch	unge of land use	a of Agricultural
 the factore who haremeder is referred to a the property owner and the legal occupter. Subsequent to the application, a team of actionthreal officials have been sect to the fore mendanced farm to undertaile agricultural potential assessment of the flow mendanced farm. LOCALITY Non-eventioned farm to undertaile agricultural potential assessment of the flow mendanced farm. LOCALITY For a 06W1: Located at Combine in the East London urban edge area CLANATTIC CONDTRONS C. CANATTIC CONDTRONS LOCALITY For a 1 a relatively hands advoropted with relatively mild winten and were mendanced The set is a relatively hands advoropted with relatively mild winten and were mendance. C. Cananal The set is a relatively hands advoropted with relatively mild winten and were mendance. The set is a relatively hands advoropted with relatively mild winten and were mendance. The set is a relatively hands advoropted with relatively mild winten and were answer. The set is a relatively hands advoropted with relatively mild winten and were manages. The set is a relatively hand advoropted with relatively mild winten and To channel The set is a relatively hand advoropted with relatively mild winten and The set is a relatively hand advoropted with relatively mild winten The set is a relatively hand advoropted with relatively mild winten The set is a relatively hand advoropted with relatively mild winten The set is a relatively hand advoropted of The set is a relatively hand advoropted with relatively mild winten The set is a relatively hand advoropted of The se	land). This application is fo	e the development of a 1	nining industry a	s per proposal of
Subsequent to the application, a team of agricultural officials have been sent to the fore investmentioned farm to undertake agricultural potential asseamment of the fore menfocued farm. LOCALITY Term 80001; Locand at Contribute in the East London urban edge area CLAALITY Farm 80001; Locand at Contribute in the East London urban edge area CLAALITC Farm 80001; Locand at Contribute in the East London urban edge area CLAALITY The set is a relatively humid arbitrophical with relatively mild windom, and went memory. CLAALITY The set is a relatively humid arbitrophical the set is a relatively humid arbitrophical terms 34% in setting. The set is a relatively humid arbitrophical terms 34% in setting. The set is a relatively humid arbitrophical terms 34% in setting. The set is a relatively humid arbitrophical terms 34% in setting. The set is a relatively humid arbitrophical terms 34% in setting. The set is a relatively humid arbitrophical terms 34% in setting. The set is a relatively humid arbitrophical terms 34% in setting. The set is the relatively humid arbitrophical terms 34% in setting. The set is the relatively humid arbitrophical terms are arbitrophical arbitrophical terms are arbitrophical arbitrophical terms arbitrophical arbitrophical arbitrophical terms arbitrophical arbitrophical arbitrophical terms arbitrophical arbitrophical terms arbitrop	the fames who heremder i	s referred to as the prop	stry owner and th	ie legal occupier.
 chroeiseutioned farm to undertable agricultural potential assessment of the fast mergéoned farm. LOCALITY IOCALITY Farm 80%1: Located a Commission face Rest London urban edge area CLARATTIC CONDITIONS CLARATTIC CONDITIONS Classes Classes The sizes is a relatively buand acheopteal with relatively mild wintern and wear moment. Remains Remains Remains Remains Periode <	Subsequent to the applicati	on, a team of agricultur	al officials have	been sont to the
 Increased start. I.OCALITY Term 606014; Located as Combine in the East London urban edge area CLARA.TTC CONDTRONS CLARA.TTC CONDTRONS C. Cleaneral The series is a relatively huated arthotopleal with relatively muld wintern and wear channers. Reins as a relatively huated arthotopleal with relatively muld wintern and wear parameters. Reins as a relatively huated arthotopleal with relatively muld wintern and wear parameters. Reins as a relatively huated arthotopleal with relatively muld wintern and wear parameters. Reins as a relatively huated arthotopleal with relatively muld wintern and parameters. Reins as a relatively huated arthotopleal with relatively muld winter parameters. Reins as a relatively huated arthotopleal with relatively muld winter parameters. Reins as a relatively huated arthotopleal with relatively muld remease. Reins artige artiful of the area is 800 to 1000mm with a distribution of the arthotoperture and 46 % in winter. Reins artiful for the area arthotoperture of 13°C. Font. No front and active spinal, how and barg winds cooset, proceeding to oold from the winter and arty spinal, and with article on with only probation if no windbrekens we plantuk. 	fore-theationed farm to u	ndertake agricultural p	80 S C 68	ant of the for-
 LOCALITY Imma 800VI: Located at Complex in the East London when edge area CLIMATTIC CONDITIONS CLIMATTIC CONDITIONS CLIMATTIC CONDITIONS Classed The size is a relatively lumited arbitropteal with relatively mild winteen and warm sometry. Rahdraf Rahdraf Rahdraf The size last temperatures with mean summer range of 14.1 - 25.2 °C with maximum context. The size last temperatures with mean summer range of 14.1 - 25.2 °C with maximum context. The size last temperatures with mean summer range of 14.1 - 25.2 °C with maximum context. The size last temperatures of 15°C. The size last temperatures of 15°C. Prost. Note and above contremes. With infimum strange and and long winds coostry production if no windbreakers are planed. 	mentioned farm.		·	
 LOCALITY Iwrm 806/1; Located at Granthis in the Bast London when odge area CLIMATTIC CONDITIONS CLIMATTIC CONDITIONS Cleaned The size is a relatively humid authorpheal with relatively mild whaten, and wenn manner. Rahdall Panner and 46 % in winter. Rahdall Panner and 46 % in winter. Panner and 46 % in winter. Ranner and 46 % in winter and 46 % in winter and a strongen of a contract of a strongenerate and 46 % in winter. Ranner. Ranner and the strongenerate and 46 % in winter and a strongenerate of 14.1 – 25.2 °C with maximum terman. Panner and terman summer and 46 % in winter termperature of 15°C. Panner and termperature of 15°C. Panner and a non occurration. With finituring the strong and on the strongenerate of 15°C. Post. Note that a non occurration. With finituring the summer and a strongenerative of 15°C. Post. Note that a non occurration. With finituring the summer month. During the value and earty spring, hor and on occurration. With a strong and on the strongeneration of the strongeneration of the summer month. During the value and earty spring, hor and being winds cocur, proceeding to cold fromts. 				
 Farm 800/1: Located at Combine in the East London urban edge area CLINAATIC CONDITIONS - General The area is a relatively humid authorphonal with relatively mild winters, and wears manner. - Reinford - Reinford	LOCALITY			
 CLIMATTIC CONDITIONS General The area is a relatively humid adheopteal with relatively mild whaten, and were parameter. Rainfort Rainfort<	Farm 806/1: Located at Go	nubie in the East Londor	n urban edge area	
 General. The area is a relatively humid adhropheal with relatively mild winters, and were commentant. Rainfaell. Rainfaell. The mean around range rainfull of the area is 800 to 1000mm with a distribution of etomai 54% in summer and 46 % in winter. Teagrerature Teagrerature Teagrerature The stera has transportures with mean summer range of 14.1 – 25.2 °C with maximum reverage statul temperatures of 13°C. The stera has transportures 23°C. The mean winter transports is 9.9 – 23.3°C with millimum everage statual temperatures of 13°C. Total. No from and solve contraction. With millimum everage states of a barry or and solve of 13°C. With a stately scale barry or and barry symbolic occur during the summer month. During the winter and entry spring, hor and barry winds occur, proceeding to oold from a Winds with the repland. Winds are grannly strong and can be a problem with any production if no windsheeting are planted. 	CHIMATIC CONDTION			
The sines is a relatively humid arbitroploal with relatively mild winters, and wears earnows. Randomin The mean around range raticitial of the area is \$00 to 1000mm with a distribution of showing 54% in summer and 46% in winter. Tension Formula The size has transperatures with mean summer range of 14.1 – 25.2 °C with machinem scenage statemets with militarum everage summer range of 14.1 – 25.2 °C with machinem scenage statemet importature of 15°C. Front. Front. When Strong south easterly seamed lemperature of 15°C. Front. When Strong south easterly sea knewes generally occur during the summer month. During the winter and easterly sea knewes generally occur during the summer month. During the winter and easterly as a knewes generally occur during the summer month. During the winter and easterly as the active occur, proceeding to oold from a Winds: are generally atong and, can be a problem with error production if no windtheskeep are planed.	- General			9
 Random Antonia françar ratiribuil of the area is \$00 to 1000mm with a distribution of ecound 54% in summer and 46 % in winter. The area standal range ratiribuil of the area is \$00 to 1000mm with a distribution of ecound 54% in summer and 46 % in winter. The area to a transperiaterary in the neuro summer range of 14.1 - 25.2 °C with maximum transperiation is verage samel temperature of 13°C. The area to a transperiaterary summer range of 14.1 - 25.2 °C with maximum transperiaterary in the transperiaterary and the transperiaterary summer range of 13°C. With trainining working the maximum of 13°C. With trainining the summer range of 13°C. With training the summer range of 13°C. With the ard early setting the range occur, proceeding to oold from the winder and early setting and on the ord ord to a problem with crop production if no windowners are planted. 	the is	anid subtropical with r	elstively mild w	inters and whith
 Rainfall. The mean armual range ratribul of the area is \$00 to 1000mm with a distribution of around 54% in summar and 46% in winter. The area has temperatures with mean summer range of 14.1 - 25.2 °C with marinean symmer range is 9.9 - 23.3 °C. The area has temperatures of 13°C. The area area around temperatures of 13°C. With minimum everage answel temperature of 13°C. Frost. No thost and anow occurrence. Whid Strong south casterly sca breazes generally occur during the summer month. During the winter and early string, her and barg winds occur, proceeding to oold from the winderscence are problem with crop production if no winderscence are planted. 				
The mean aroual range ratifial of the area is 800 to 1000mm with a distribution of stormed 54% in summar and 46% in winter. • Temperatures The size has temperatures with mean summer range of 14.1 – 25.2 °C with maximum storage atomust temperature 23°C. The mean winter temperature range is 9.9 – 23.3 °C with minimum sverage summal temperature of 13°C. Front: No frost and suow occurrence. When Strong count exterly sca breazes generally occur during the summer month. During the winter and early strong and, can be a problem with crop production if no windbreaken are planted.	. Rainfall		ľ,	, ,
 around 54% in summer and 46 % in winter. The area has temperatures with mean summer range of 14.1 - 25.2 °C with maximum verage range is 9.9 - 23.3 °C. The area has temperature 22°C. The mean summer range of 14.1 - 25.2 °C with maximum verage anomal temperature of 15°C. The area has been associal temperature of 15°C. Front. No from and abov occurrence. Whed Strong oouth exactly see herease generally occur during the summer month. During the summer month. During the veloce and early spring, her and barry winds cocur, proceeding to cold froms. I windbreakers are plasted. 	The most annual range rat	rital of the area is \$00	to 1000mm with	a distribution of
aperentative as has transperatures with mean summer range of 14.1 – 25.2 °C with mean a has transperature 23°C. The mean winter temperature range is 9.9 – 2 itimum sverage anneal temperature of 13°C. A and show occurrance. A and show occurrance.	around 54% in summer and	46 % in winter.	.*	•
a has temperatures with mean summer range of 14.1 - 25.2 °C with man a simulal temperature 23°C. The mean winter temperature range is 9.9 - 2 inimum sverage annual temperature of 13°C. A and show occurrence. A and show occurrence. A end strow occurrence.	- Temperature	•	×.,	
adminum everage anomal temperature of 13°C. A and show occurrence. A and show occurrence. south casterly sea breezes generally occur during the summer month. I south casterly sea breezes generally occur during the summer month. I south casterly sea breezes generally occur during the summer month. I south casterly sea breezes generally occur during the summer month. I south casterly sea breezes generally occur during the summer month. I south casterly sea breezes generally occur during the summer month. I south casterly sea breezes generally occur during the summer month. I south casterly sea breezes generally occur during the summer month. I south casterly sea breezes generally occur during the summer month. I south casterly sea breezes generally occur during the summer month. I south casterly sea breezes generally occur during the summer month. I south casterly sea breezes generally occur during the summer month. I south casterly sea breezes generally occur during the summer month. I south casterly sea breezes generally occur during the summer month. I south casterly sea breezes generally occur during the summer month. I south casterly sea breezes generally occur during the summer month. I south casterly sea breezes generally occur during the summer month. I south casterly sea breezes generally occur during the summer month. I south casterly sea breezes generally occur during the summer month. I south casterly sea breezes generally occur during the summer month. I south casterly sea breezes generally occur during the summer month. I south casterly sea breezes generally occur during the summer month. I south casterly sea breezes generally be a problem with crop production element events are planted.	The sites has temperatures v	vith mean summer range	of 14.1 - 25.2 %	C with maximum.
inimum sverage annual temperature of 13°C. A and snow occurrence. south casterly sea breezes generally occur during the summer month. I the and early spring, hot and barg winds occur, proceeding to cold are generally strong and out be a problem with crop production enters are planted.	sverage sinuel temperature	23"C. The mean winter	temperature range	
k and show occurrence. south casterly sea breezes generally occar during the summer month. I nist and early spring, hos and berry winds occar, proceeding to cold are generally strong and out be a problem with drop production enters are planted.	with minimum average musi	nal temperature of 13°C.		• • G
No frost and snow occurrence. Whend Strong south easterly sea breezes generally occur during the summer month. During the winner and early spring, hos and barg winds occur, proceeding to cold firmts. Winds are generally strong and out he a problem with drop production if no windbreaken are planted.	Frost.			•
Whed Strong south easterly sea breezes generally occur during the summer month. During the winter and early spring, hor and barg winds occur, proceeding to cold fromts. Winds are generally strong and out he a problem with drop production if no windbreakers are planted.	No frost and show occurren	. 4		
Strong south castarly sca breazes generally occur during the summer month. During the winter and early spring, hor and barg winds occur, proceeding to cold finents. Withds are generally strong and out be a problem with drop production if no windthreakers are planted.	Wind	•	(*)	•
the winter and early spring, hot and burg winds occur, proceeding to cold fionts. Whiths are genterally strong and can be a problem with crop production if no windbreakers are planted.	Strong south easterly sea b	reezes generally occur d	uring the summe	r month. During
strong and out be a problem with crop production ad.	the winter and early spring	s, hos and barg winds	ocere, proceeding	g to cold fronts.
			with	roduction if no
	windbreekens are planted.		: .	
	•		4. 	
			44.5	
•				•
				•

1.1.1.1.1.1.

-

JE d



ሻ ር.	
	· · · · · · · · · · · · · · · · · · ·
	2
 AMTURAL RESOURCES ANTURAL RESOURCES A Vegenetica The velicitype of this area as described by Acods as the Coastal Forest are 'Pornet and 'Pornet's and for the strest is flat with the formal morphological unit of 31 to 4 to 6 to pography of the area is flat with the formal morphological unit of 31 to 4 to 6 aloot 3%. The soil types found dominating on the property are shallow and eroded soils of the Wettleigh form and the Namib as forms. These soil forms are not suitable for crop production and heaterbrich at is and state. These soil forms are not suitable for crop production and heaterbrich at is and forminating of fam use described by heater at the property is form any equivalent of the form are eroded soils as natural veld. CONCLUBION CONCLUBION CONCLUBION Connecting of the farma is the observed of the duringe of famt use does not form any equivalitient crop productions in the observed for the property be considered for the change of famt use does not form any equivalitient is therefore recommended that as the property be considered to the change of the farmer as the Department of Administry is therefore recommended that as the property be considered for the intended use as proposed by the farmer as the Department of the intended use. 	
saase the Co the Co and do from and from and fro	
 A. MATURAL RESOURCES A. NATURAL RESOURCES A. Vegenation A. Consettal For A. Topegraphy of the area is discribed by Acoods as the Consettal For The topography of the area is discribed by Acoods as the Consettal For The topography of the area is distributed by Acoods as the Consetting of the Vest leight form and the Numerican of a slope range of 0 to about 3%. The solid types form and the Numerican property are altallow and ecoded solid of the Vest leight form and the Numerican property are altallow and ecoded solid of the Vest leight form and the Numerican the form and the Vest leight form and the Numerican property are altallow and ecoded solid of the Vest leight form and the Numerican the Numerican the form and the Vest leight form and the domage of family vision and the domage of family vision are the Department of Articular use as proposed by the farmer as the Department of Articular to organized and solid the domage of the domage of the former and the bortion. It can thus be recommended that a the property be considered for the interded use as proposed by the farmer as the Department of the property is likely to create job opportunities for the Gauchie community be considered for the future formation 	
i by Ao the torra The soli fate We i for any is for any re change ourmend ourmend ourmend of farm	
PLAN described by described by if the vith the out 3%. The out of the	
IN: 22. AURTURIAL RESOURCES A Vegetation A TURAL RESOURCES A Vegetation A Vegetati	
AAL RESOURCES Vegetation Vegetation Vegetation Vegetation Vegetation Vegetation Vegetation Vegetation Vegetation Vegetation Vegetation Vegetation Vegetation Vegetation Vegetation Vegetation Vegetation Vegetation Vegetation Vibble unit. The soils as Vibble unit the reaction object uthermore, it is therefor uthermore, it is therefor	
 NATURAL RESOURCES NATURAL RESOURCES NATURAL RESOURCES NATURAL RESOURCES A Vegetation The void type of this area a The volography of the area a The upography of the area and so for the area and a slope range of 0 to a The upography of the area and a slope range of 0 to a The upography of the area and a slope range of 0 to a The upography of the area and a slope range of 0 to a The upography of the area and a slope range of 0 to a The upography of the area and a slope range of 0 to a The upography of the area and a slope range of 0 to a The upography of the area and a slope range of 0 to a The upography of the area and a slope range of 0 to a Avisable to feave such solia Avisable to feave such to be considered for the internet on objective does not have any objective internet. Furthermore, if is there interded use and indered for the future internet job of objective internet. 	3 .
 NATI The veldt The veldt The voldt The voldt The voldt The voldt And veldt Astronation Astronation Astronation the property is 	
2000-03-01 03-02	
00 00 00	

12

1

•

