

DRAFT BASIC ASSESSMENT REPORT AND ENVIRONMENTAL MANAGEMENT PROGRAMME

SUBMITTED FOR ENVIRONMENTAL AUTHORIZATION IN TERMS OF THE NATIONAL ENVIRONMENTAL MANAGEMENT ACT 1998 (NEMA), AND THE NATIONAL ENVIRONMENTAL MANAGEMENT WASTE ACT 2008 (NEMWA) IN RESPECT OF LISTED ACTIVITIES THAT HAVE BEEN TRIGGERED BY APPLICATIONS IN TERMS OF THE MINERAL AND PETROLEUM RESOURCE DEVELOPMENT ACT 2002 (MPRDA) AS AMENDED.

NAME OF APPLICANT : Onele Construction and Cleaning (Pty) Ltd

REFERENCE NUMBER : KZN 30/5/1/1/2/ 11448 PR

FARM NAME : Walgevonden 93 HT

MAGISTERIAL DISTRICT: Utrecht

COMMODITY : Coal, Pseudocoal, Silica Sand (general), Torbanite/ Oil Shale and Aluminium ore

DATE : September 2023

STANDARD DIRECTIVE

In terms of the Mineral and Petroleum Resource Development Act as amended, the Minister must grant Mining or Prospecting right if among others the mining will not result in unacceptable pollution, ecological degradation or damage to the environment".

Unless the Environmental Authorisation can be granted following the evaluation of Environmental Impact Assessment and an Environmental Management report in terms of the National Environmental Management Act (107 of 1998) (NEMA).it cannot be concluded that the said activities will not result in unacceptable pollution, ecological degradation

In terms of section 16(3)(b) of the EIA Regulations, 2014, any report submitted as part of an application must be prepared in a format that may be determined by the Competent Authority and in terms of section 17 (1) (c) the competent Authority must check whether the application has taken into account any minimum requirements applicable or instructions or guidance provided by the competent authority to the submission of applications. It is therefore an instruction that the prescribed reports required in respect of applications for an environmental authorisation for listed activities triggered by an application for a right or a permit are submitted in the exact format of, and provide all the information required in terms of, this template. Furthermore please be advised that failure to submit the information required in the requirements of the Regulation and will lead to the Environmental Authorisation being refused.

It is furthermore an instruction that the Environmental Assessment Practitioner must process and interpret his/her research and analysis and use the findings thereof to compile the information required herein. (Unprocessed supporting information may be attached as appendices). The EAP must ensure that the information required is placed correctly in the relevant sections of the Report, in the order, and under the provided headings as set out below, and ensure that the report is not cluttered with un-interpreted information and that it unambiguously represents the interpretation of the applicant.

2

TABLE OF CONTENTS

TABLE OF CONTENTS	3
SOURCES	8
LIST OF FIGURES	8
LIST OF TABLES	8
1. IDENTIFICATION OF THE APPLICATION IN RESPECT OF WHICH THE ENVIRONMENTAL MANAGEMENT PLAN IS SUBMITTED.	9
2. LOCATION OF THE OVERALL ACTIVITY	10
3. INTRODUCTION	10
3.1 PROJECT LOCALITY	11
4. LOCALITY MAP OF THE PROPOSED FARM WALGEVONDEN 93 UTRECHT RD	12
4.1 DESCRIPTION OF THE SCOPE OF THE PROPOSED OVERALL ACTIVITY	12
4.1.1 Listed and specified activities	
4.2 DECRIPTION OF THE ACTIVITIES TO BE UNDERTAKEN	
4.2.1 Minerals to be prospected	
4.2.2 Methods to be used for prospecting	
4.2.3 Environmental Attributes	
4.2.4 Identification of impacts and risks	
4.2.5 Consideration of alternatives	
4.2.6 Process to assess and rank impacts	
4.2.7 Contribution of specialists reports	
4.2.8 Determination of impact management objectives and outcomes	
5. POLICY AND LEGISLATIVE CONTEXT	15
5.1 NEED AND DESIRABILITY OF THE PROPOSED ACTIVITIES	17
5.1.1 Socio economic	17
5.1.2 Location suitability	18
5.2 MOTIVATION FOR THE OVERALL PREFERRED SITE, ACTIVITIES AND TECHNOLOGY ALTERNAT	IVES18
5.2.1 Preferred site	18
5.2.2 Technology alternatives	
5.2.3 Summary of exploration programme to be undertaken. Desktop study	19
5.2.4 Geological Mapping	19
5.2.5 Structural Mapping	19
5.2.6 Location of Suitable boreholes	
5.2.7 Types of equipments that is going to be used during the operation	20
6. DESCRIPTION OF THE PROCESS FOLLOWED TO REACH PROPOSED PREFERRE ALTERNATIVES WITHIN THE SITE	
6.1.1 Details of the development footprint alternatives considered	



6.1.2	Property alternative
6.1.3	Technology alternative
6.1.4	No-go alternative
-	.
	S OF THE PUBLIC PARTICIPATION PROCESS FOLLOWED22
	FIRMATION OF CONSULTATION
7.2 REC	ORD OF THE PUBLIC PARTICIPATION AND THE RESULTS THEREOF
7.2.1	Identification of interested and affected parties22
-	DETAILS OF THE ENGAGEMENT PROCESS
7.3.1	Description of the information provided to the community, landowners, and
	ed and affected parties
7.3.2	List of which parties identified in above that were in fact consulted and
	ere not consulted
7.3.3	List of views raised by consulted parties regarding the existing cultural, socio-
	ic or biophysical environment25
7.3.4	List of views raised by consulted parties on how their existing cultural, socio- ic or biophysical environment potentially will be impacted on by the proposed
	ting or mining operation
7.3.5	Other concerns raised by the aforesaid parties
7.3.6	Confirmation that minutes and records of the consultations are appended. 25
7.3.7	Information regarding objections received
	MANNER IN WHICH THE ISSUES RAISED WERE ADDRESSED
8. SUMMA	RY OF ISSUES RAISED BY I&APS27
	NMENTAL ATTRIBUTES ASSOCIATED WITH THE ALTERNATIVES
9. ENVIRO	NMENTAL ATTRIBUTES ASSOCIATED WITH THE ALTERNATIVES
	ELINE ENVIRONMENT
9.1.1	Type of environmental affected by the proposed activity
9.1.2	Description of the current land uses
9.1.3	Description of specific environmental features and infrastructure on the site
9.1.4	Environmental and Current land use Maps35
10. IMPAG	CTS AND RISKS IDENTIFIED INCLUDING THE NATURE, SIGNIFICANCE,
CONSEQUEN	ICES, EXTENT, DURATION AND PROBABILITY OF THE IMPACTS, INCLUDING
THE DEGREE	E TO WHICH THESE
10.1 PO	TENTIAL IMPACTS OF THE PROPOSED PROSPECTING OR MINING
	N ON THE ENVIRONMENT, SOCIO-ECONOMIC CONDITIONS AND CULTURAL
10.1.1	The main prospecting activities (e.g. access roads, topsoil storage sites
and any	other basic prospecting design features)
10.1.2	Plan of the main activities with dimensions
10.1.3	Description of construction, operational, and decommissioning phases37
10.2 LIST	ED ACTIVITIES (IN TERMS OF THE NEMA EIA REGULATIONS)
10.2.1	Identification of potential impacts40
10.2.2	Potential cumulative impacts40
10.2.3	Potential impact on heritage resources41
Potential	impacts on communities, individuals or competing land uses in close proximity41
10.2.4	
-	Confirmation that the list of potential impacts has been compiled with the
	Confirmation that the list of potential impacts has been compiled with the tion of the landowner and interested and affected parties,41



1	0.2.5	Confirmation of specialist report appended.	41
	FICANC	ODOLOGY USED IN DETERMINING AND RANKING THE NATURE, E, CONSEQUENCES, EXTENT, DURATION AND PROBABILITY OF NTAL IMPACTS AND RISKS	42
		Potential impact of each main activity in each phase, and corresponding nce assessment	42
	RNATIV	OSITIVE AND NEGATIVE IMPACTS THAT THE PROPOSED ACTIVITY AND ES WILL HAVE ON THE ENVIRONMENT AND THE COMMUNITY THAT MAY	
12. ⁻		ITIVE IMPACTS	
		Economic development	
	2.1.2	Job Creation	
12.2	2 NEG	ATIVE IMPACTS	
13.	MITIG	ATION MEASURES THAT COULD BE APPLIED AND THE LEVEL OF RISK	49
14.	ΜΟΤΙΥ	ATION WHERE NO ALTERNATIVE SITES WERE CONSIDERED	50
15. THE (EMENT MOTIVATING THE ALTERNATIVE DEVELOPMENT LOCATION WITH	
THE	JVERAL		50
16. IMPA		RIPTION OF THE PROCESS UNDERTAKEN TO IDENTIFY, ASSESS, RANK T D RISKS THE ACTIVITY WILL IMPOSE ON THE PREFERRED SITE	
17.	ASSES	SSMENT OF EACH IDENTIFIED SIGNIFICANT IMPACT AND RISKS	52
17. 18.		SSMENT OF EACH IDENTIFIED SIGNIFICANT IMPACT AND RISKS	-
	SUMM		53
18. 19. 19.	SUMM ENVIR 1 SUM	ARY OF SPECIALISTS REPORTS ONMENTAL IMPACT STATEMENT MARY OF THE KEY FINDING OF THE ENVIRONMENTAL IMPACT ASSESSMENT	53 55
18. 19. 19. 19. 19.	SUMM ENVIR 1 SUM 2 FINA 3 SUM	ARY OF SPECIALISTS REPORTS	53 55 58 AND
18. 19. 19.3 19.3 19.3 19.3 19.1 20.	SUMM ENVIR 1 SUM 2 FINA 3 SUM NTIFIED A PROPO	ARY OF SPECIALISTS REPORTS CONMENTAL IMPACT STATEMENT MARY OF THE KEY FINDING OF THE ENVIRONMENTAL IMPACT ASSESSMENT L SITE MAP MARY OF THE POSITIVE AND NEGATIVE IMPACTS AND RISKS OF THE PROPOSED ACTIVITY LTERNATIVES	53 55 58 AND 58
18. 19. 19.3 19.3 19.3 19.3 19.1 20.	SUMM ENVIR 1 SUM 2 FINA 3 SUM NTIFIED A PROPO	ARY OF SPECIALISTS REPORTS ONMENTAL IMPACT STATEMENT MARY OF THE KEY FINDING OF THE ENVIRONMENTAL IMPACT ASSESSMENT L SITE MAP MARY OF THE POSITIVE AND NEGATIVE IMPACTS AND RISKS OF THE PROPOSED ACTIVITY LTERNATIVES	53 55 58 AND 58
18. 19. 19.3 19.3 19.3 19.3 19.1 20.	SUMM ENVIR 1 SUM 2 FINA 3 SUM NTIFIED A PROPO	ARY OF SPECIALISTS REPORTS	53 55 58 AND 58 58
18. 19. 19.2 19.2 19.2 19.2 IDEF 20. OUTC	SUMM ENVIR 1 SUM 2 FINA 3 SUM NTIFIED A PROPO COMES ASPEC	ARY OF SPECIALISTS REPORTS	53 55 58 AND 58 58 59 66
18. 19. 19.3 19.3 19.3 19.3 19.3 20. OUTC 21. 22. 23.	SUMM ENVIR 1 SUM 2 FINA 3 SUM NTIFIED A PROPO COMES ASPEC 66 OPINIC	ARY OF SPECIALISTS REPORTS	53 55 58 AND 58 59 66 DGE T BE
18. 19. 19.3 19.3 19.3 19.3 19.3 20. OUTC 21. 22. 23.	SUMM ENVIR 1 SUM 2 FINA 3 SUM NTIFIED A PROPO COMES. ASPEC DESCE 66 OPINIC	ARY OF SPECIALISTS REPORTS	53 55 58 AND 58 AND 58 59 66
 18. 19. 19.3 19.3 19.4 19.5 10.6 20. OUTC 21. 22. 23. AUTH 	SUMM ENVIR 1 SUM 2 FINA 3 SUM NTIFIED A PROPO COMES. ASPEC 66 DESCE 66 OPINIC	ARY OF SPECIALISTS REPORTS	53 55 58 AND 58 AND 58 59 66 DGE T BE 66

25.	UNDE	RTAKING	66
26.	FINAN	ICIAL PROVISION	67
26.	1 Exp	LAIN HOW THE AFORESAID AMOUNT WAS DERIVED	67
26.2	2 QUA	NTUM CALCULATIONS	
2	26.2.1	Commodity type and saleable mineral by-product	67
2	26.2.2	Risk ranking	
	26.2.3	Environmental sensitivity of the prospecting area	
	26.2.4	Level of information	
	26.2.5	Identify closure components	
	26.2.6 26.2.7	Unit rates for closure components	
	26.2.8	Determine weighting factors Calculation of closure costs	
26.3		IFIRM THAT THIS AMOUNT CAN BE PROVIDED FOR FROM THE OPERATING EXPENDIT	
20 27.		IFIC INFORMATION REQUIRED BY THE COMPETENT AUTHORITY	
21.			
27. OF		IPLIANCE WITH THE PROVISION OF SECTION 24(4)A AND B READ WITH SECTION 24(ONAL ENVIRONMENTAL MANAGEMENT ACT(107 OF 1998).THE EIA REPORT MUST	· ·
2 F	27.1.1 27.1.2 Heritage 27.1.3	Impact on the socio-economic conditions of any directly affected per- Impact on any national estate referred to in section 3(2) of the Nation Resource Act Other matters required in terms of section 24(4) a and b of the Act	n al 72
28.	DETA	ILS OF EAP	75
29.	DESC	RIPTION OF THE ASPECT OF THE ACTIVITY	75
30.	СОМР	OSITE MAP	75
31. MAN/		RIPTION OF THE IMPACT MANAGEMENT OBJECTIVES INCLUDING NT STATEMENT	75
31.	1 Dет	ERMINATION OF CLOSURE OBJECTIVES	75
31.		UME AND RATE OF WATER USE REQUIRED	
31.3	3 Has	A WATER USE LICENCE BEEN APPLIED FOR ?	77
32.	IMPAC	CT TO BE MITIGATED IN THEIR RESPECTIVE PHASE	78
32. ACT		SURES TO REHABILITATE THE ENVIRONMENT AFFECTED BY THE UNDERTAKING OF	
33.	IMPAC	CT MANAGEMENT OUTCOMES AND ACTIONS	90
24			00
34.			
34.		ERMINATION OF THE AMOUNT OF FINANCIAL PROVISION	
		-	
3	84.1.3	Provide a rehabilitation plan that describes and shows the aerial extension plan that describes and shows the aerial extension activities	ent of the
3 3 1 3	1 DET 34.1.1 34.1.2 nave bee 34.1.3	Alignment of rehabilitation with the closure objectives Confirm specifically that the environmental objectives in relation to c en consulted with the landowners Provide a rehabilitation plan that describes and shows the aerial exte	90 90 91 91 92 92 92 93 93 93 93 93 94 94 94 94 94 94 94 94 94 94 94 94 94

34	1.1.4 Explain why the rehabilitation is compatible with the closure objectives	98
34	4.1.5 Calculate and state the quantum of the financial provision required to mana	age
ar	nd rehabilitate the environment in accordance with the applicable guidelines	99
34	1.1.6 Confirm that the financial provision will be provided as determined	100
34	1.1.7 Monitoring of Impact Management Actions	100
35.	INDICATE THE FREQUENCY OF THE SUBMISSION OF THE PERFORMANCE	
ASSES	SSMENT/ENVIRONMENTAL AUDIT REPORT	106
36.	ENVIRONMENTAL AWARENESS PLAN	106
36.1	EMPLOYEE COMMUNICATION PROCESS	106
36.2	DESCRIPTION OF SOLUTIONS TO RISKS	108
37.	SPECIFIC INFORMATION REQUIRED BY THE COMPETENT AUTHORITY	109
38.	UNDERTAKING	110
38.1	THE FOLLOWING APPENDIXES ARE ATTACHED	111

- 1. Council for Geoscience (C J Vorster),2007
- 2. Statistics South Africa(census), 2011
- 3. http://www.samsamwater.com/climate,2016

LIST OF FIGURES

Figure 9.1: A picture depicting the existing activities on site		
Figure 9.2: Aerial Map		4

LIST OF TABLES

TABLE 1-1: DETAILS OF THE APPLICANT	9
TABLE 1-2: DETAILS OF THE EAP	9
TABLE 10-1: POTENTIAL IMPACTS	40
TABLE 11-1: OCCURRENCE AND SEVERITY	42
TABLE 11-2: METHODOLOGY FOR IMPACT ASSESSMENT	42
TABLE 11-3: IMPACT 1 – LOSS OF TOP SOIL	43
TABLE 11-4: IMPACT 2 – IMPACT ON VEGETATION	43
TABLE 11-5: IMPACT 3 – DUST FROM ROAD	43
TABLE 11-6: IMPACT 4 – WASTE DISPOSAL	43
TABLE 11-7: IMPACT 5 – NOISE	
TABLE 11-8: IMPACT 6 – WATER USES	44
TABLE 11-9: IMPACT 1 – DUST FROM ROAD AND LAND	44
TABLE 11-10: IMPACT 2 – NOISE FROM DRILLING PROGRAMME	44
TABLE 11-11: LIST OF ACTIONS, ACTIVITIES, OR PROCESSES THAT HAVE SUFFICIENTLY	
SIGNIFICANT IMPACTS TO REQUIRE MITIGATION	45



1. IDENTIFICATION OF THE APPLICATION IN RESPECT OF WHICH THE ENVIRONMENTAL MANAGEMENT PLAN IS SUBMITTED.

Table 1-1: Details of the applicant

COMPANY CONTACT DETAILS	
Onele Construction and Cleaning (Pty) Ltd	
Mr Ndzuzo Phuthuma	
086 599 3318	
Putuma.ndzuzo@gmail.com	
Stand no 6, Silinge Street, Pallenshope 1095	

Table 1-2: Details of the EAP

ITEM	CONSULTANT CONTACT DETAILS	
Name	TPR Mining Resources (Pty) Ltd	
Tel no	012 345 6321	
Fax no:	086 599 3318	
Cellular no	079 244 2470	
E-mail address	info@tprmining-resources.co.za	
Physical address	27 Geringer Street	
	Witbank	
	Mpumalanga Province	
	1035	

Project team

EAP Ms Pheladi Mphahlele

Qualification: Bachelor of Earth Sciences in Mining and Environmental Geology

PROJECT MANAGER: Mr Thato Ramoraswi

Qualification: BEnvSc (Environmental Science), Cert Waste Management



2. Location of the overall activity

Farm name	Walgevonden 93 HT
Application area(Ha)	1325,333072 Ha
Magisterial district	Utrecht
Distance and	Approximately 10,2 km south east of Groenvlei
direction from	town.
nearest town	
21 digit Surveyor	N0HT0000000009300002
general code for each	N0HT0000000009300006
farm portion	N0HT0000000009300011

3. INTRODUCTION

Onele Construction and Cleaning (Pty) Ltd have applied for an Environmental authorisation for prospecting right on portion 6, 11 and part of portion 2 of farm Walgevonden 93 HT. The proposed prospecting area will be explored in three phases namely; literature review, Site observation, field mapping and drilling. The type of drilling to be used has minimal impact on the environment.

Literature review is the first stage of prospecting wherein scientists need to conduct a research about the location, geology and the suitable prospecting method by means of books, journals, internet, article etc. This is done in order to gain an overview of the study area and gathering as much information for reference.

Site observation takes place when scientist personally goes to site and discovers the functioning of the site. Scientist can gain first-hand knowledge of the geology, vegetation, Land-use activities and operations that occurs around the study area.

Field mapping include the description of the geologic features and structural geometry of a deformed field area, simultaneously conducting geophysical survey.

Drilling phase will involve drilling of the positioned boreholes using a diamond core drilling technique. A sump will be constructed at each drilling site for the storage of water used to cool the drill rig. The sump will be constructed to be one square meter in size and have a maximum depth of one metre. Soils removed from the sump (1 cubic meters) will be placed adjacent the drilling site and used for rehabilitation of the site after drilling.

Boreholes will be drilled at pre-planned sites. The boreholes will be drilled to intersect all the expected Coal, Pseudocoal, Silica Sand (general), Torbanite/ Oil Shale and Aluminium ore seams and will be logged by the geologist. The samples will be sent to the laboratory for quality analyses. This data will form the basis for the geological modelling and financial evaluation.

This activity is contemplated under NEMA ACT (107 of 1998), as amended and section 16 of the Mineral Petroleum Resource Development Act 2002 (Act 28 of 2002) as amended.

3.1 **Project locality**

The area where prospecting will take place is located approximately 10.2 km south west of Groenvlei town along the along the un-named route to Utrecht.

Site Co-ordinates of the application area

No:	X	Y
1	-27.537294	30.183939
2	-27.530338	30.186756
3	-27.520790	30.202122
4	-27.523920	30.208111
5	-27.524648	30.211249
6	-27.549780	30.208753
7	-27.549970	30.199876
8	-27.555722	30.199698
9	-27.570292	30.196898
10	-27.570292	30.198592



11	-27.579489	30.197059
12	-27.575791	30.195277
13	-27.571841	30.189537
14	-27.564509	30.184179
15	-27.560558	30.182620
16	-27.552941	30.188574

4. Locality Map of the proposed farm Farm Walgevonden 93 HT

See attached Locality Appendix A

4.1 Description of the Scope of the proposed overall activity

Listed and specified activities 4.1.1

Table 4.1: listed activities

Name of activity E g. for prospecting drill site, site camp	Aerial extent of the activity Ha or m ²	Listed activity mark with an X where applicable or affected.	Applicable listing notice (GNR 326)
Overall Drill site points	10Ha	Х	GNR 983 (Activity
(indicated by circular dots)	2		20)
Ablution facility(mobile hired	0.04M ²		
toilets closer to each drill site)			
Accommodation (camping	Not applicable		
site for drilling contractor			
outside prospecting site)			
Equipment storage (outside	Not applicable		



prospecting site)		
Sample storage (outside prospecting site)	not applicable	
Site office (No site office to be established)	not applicable	
Access route(Pre-existing access routes will be used)	200m	

4.2 DECRIPTION OF THE ACTIVITIES TO BE UNDERTAKEN

4.2.1 Minerals to be prospected

Onele Construction and Cleaning (Pty) Ltd (Pty) Ltd intends to prospect for Coal, Pseudocoal, Silica Sand (general), Torbanite/ Oil Shale and Aluminium ore utilizing geophysical survey, Diamond core drilling and ore sampling. Drilling will be conducted on specified drilling points logged by the geologist.

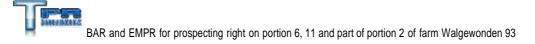
4.2.2 Methods to be used for prospecting

Invasive methods

Invasive methods will include diamond core drilling which is preferred when prospecting for Coal, Pseudocoal, Silica Sand (general), Torbanite/ Oil Shale and Aluminium oreand associated minerals. Core drilling is done in order to ascertain the stratigraphy and reef horizon of the ore body.

Non-invasive methods

Non-invasive methods includes ground magnetic survey and produces minimal impact on the environment. The ground magnetic survey will assist in identification of plotted sites within the boundary of the farm where drilling will take place, this type of survey is used to determine the required data for mapping of the ore body. Geophysical survey and field reconnaissance will also be undertaken in order to obtain detailed data of the ore to be prospected. Both the invasive and non-invasive method will be undertaken during the prospecting activities.



4.2.3 Environmental Attributes

The environmental attributes will be determined through the baseline assessment. A baseline assessment will be undertaken to describe the environment that is likely to be affected during prospecting. The baseline assessment will include the local setting and infrastructure, climate, topography, soil and land capability, land use, biodiversity (including threatened and endangered species, plants of medicinal value and conservation areas), surface water, groundwater, geology, noise, air quality, places of cultural interest and sensitive landscapes (including wetlands, heritage sites and land claims), the socio-economic setting and waste.

4.2.4 Identification of impacts and risks

The environmental risk analysis will be performed to identify potential environmental impacts associated with the prospecting project.

4.2.5 Consideration of alternatives

No possible alternative has been envisage at the current moment, if things change in future such information will be made available, However should the prospecting right be granted that will assist the applicant to consider applying for either a mining permit or a mining right depending on the outcome of the drilling results.

4.2.6 Process to assess and rank impacts

Various ranking include probability, duration, scale and magnitude.

Once these factors have been ranked for each impact, the significance of the two aspects, occurrence and severity, will be assessed using the following formula:

SP (Significance points) = (Magnitude + Duration + Scale) x Probability

The maximum value is 100 significance points (SP). Risks are identified as potentially significant (High, >60 SP), Moderate (30 - 60 SP) or insignificant (Low, <30 SP).

In some instances risks can be rated as uncertain or unknown. Risk management strategies will be identified for the potentially significant risks, while the uncertain risks will be re-evaluated after a data collection and analysis programme.

4.2.7 Contribution of specialists reports

Vegetation sensitivity specialists can assist in determining any protected species within the prospecting area including protected terrestrial areas. Such information will assist in remediation phases and rehabilitation. Geohydrological studies can aid in developing monitoring and mitigation measures to reduce contamination of underground water during drilling phase, archaeological investigation of ancient habitation or graves.

4.2.8 Determination of impact management objectives and outcomes

- Fire management plan: To ensure that the prospecting area is prepared in the event of a fire breaking out.
- > Spill procedure: Ensure adequate ventilation, if the spill occurred in-doors.
- Boreholes drilling management: All drilling rigs will be fitted with appropriate dust and noise suppression equipment like water sprays and mufflers.

5. Policy and Legislative Context

Table 5.1: listed activities

Applicable legislation and guidelines used to compile these report(Reference where applicable	How does this development comply with and respond to the legislation and policy
National Environmental Management Act 107 of 1998,GNR 983 Listing Notice 1, Activity 20	Government gazette No: 10328,04 December 2014 No 38282, Department of Environmental Affairs	An application for Environmental authorisation has been lodged in terms of the NEMA ACT (107 of 1998)
National Environmental Management: Biodiversity Act (No 10 of 2004), Sections 57, 65-69, 71, 73 and 75	Department of Environmental Affairs	An application for a permit for removal of indigenous plant has not been lodged, if by any means there is existing indigenous plants within the proposed prospecting area, an application will be lodged with the



		department of environmental Affairs prior to removal of impacts on the biodiversity have been identified and mitigation has been provided.
National Heritage Resources Act (No 25 of 1999), Section 34– 36(NHA)	South African Heritage Resource Agency	An application for a permit to demolish old structures that are more than 60 years old or presence of graves has not been lodged, if there is presence of archaeological remains within the proposed prospecting area, such will be done in accordance with prescribed legislation.
Mineral Petroleum Resource Development Act 28 of 2002(MPRDA)	Department of Mineral Resources	An application for a prospecting right has been lodged with the Department of Mineral Resources in terms MPRDA (28 of 2002)section 16
National Water Act(Act 36 of 1996)NWA	Department of Water Affairs	Application for a Water- use licence will be applicable should any water resources is disturbed within the prospecting area.
Conservation of Agricultural Resource Act(Act 43 of 1993)CARA	Department of Agriculture and Fisheries	Protection of agricultural resources from any prospecting activities will be practised.



5.1 Need and Desirability of the proposed activities

The proposed prospecting will also contribute to the diversification of activities on the property, extending it from agriculture to include small scale mining. The need is to find the Aggregate, Coal, Iron ore, Manganese ore, Pseudocoal and Torbanite/Oil Shale's quality and quantity of the commodities to develop a business model. The post –prospecting land use will return back to grazing for agricultural purposes if the commodities are found uneconomical but if found viable then a mining permit/ right will be applied.

According to the geological characteristics of the proposed prospecting area. The farm Walgevonden 93 HT is situated 10.2 km south west of Groenvlei town along the un-named route to Utrecht. The type of prospecting to be conducted has minimal impact on the environment as it will only involve drilling and sampling of ore to determine the quantity and grading of the ore.

5.1.1 Socio economic

Mining contributes to the local GDP of the Groenvlei town, Utrecht town and local areas, with the existing mining operations of Aggregate, Coal, Iron ore, Manganese ore, Pseudocoal and Torbanite/Oil Shale. The distribution of Coal, Pseudocoal, Silica Sand (general), Torbanite/ Oil Shale and Aluminium orereserves is in abundancearound the areas of Groenvlei town and Utrecht. This will attract foreign investment to the local town and nearby communities through transportation, beneficiation.

Introduction of mining operations will attract businesses to invest within the surrounding area, there is already mining developments taking place due to the Coal, Pseudocoal, Silica Sand (general), Torbanite/ Oil Shale and Aluminium ore reserves existing around the farm area. The town of Utrecht consist of marginal residential site and few streets with retail facilities. Introduction of mining operations will attract businesses to invest within the surrounding area, as a result bring development of parks, shopping Malls recreation facilities. This will improve social cohesion for the local communities.

The EMadlangeni Local Municipality comprises of a total population of 34 442 whereby the working age are about 59.1% while the non-working are 31.9%. It is estimated that youth unemployment in the municipal area is 46.4% (Statistics South Africa, 2011). So with the approval of the prospecting project, the youth unemployment rate still has a chance to be reduced.

Mining operation will boots local SMMEs and business, which will in turn reduce unemployment rate around the area. Mining operations will also attract retail facilities around the proposed mining area. Geological patterns indicate presence of Coal, Pseudocoal, Silica Sand (general), Torbanite/ Oil Shale and Aluminium ore reserves around the farm Walgevonden.

5.1.2 Location suitability

The farm area is characterised by mining and farming activities from the south west stretching to the western side. There is low–residential concentration within and around the proposed farm area as it is on the mountainous area, which provides suitable establishment of mining operations. The commodity which is proposed to be prospected is geologically distributed within and around the farm

5.2 Motivation for the overall preferred site, activities and technology alternatives

5.2.1 Preferred site

Due to the remote location of the proposed prospecting area, the potential impacts on the surrounding environment associated with prospecting is deemed of low significance. It is proposed that all prospecting related temporary infrastructure will be contained within the boundary of the prospecting area. As no permanent buildings will be established on site the layout / position of the temporary infrastructure will be determined by the prospecting progress and available space within the applied hectares of prospecting area.

Onele Construction and Cleaning (Pty) Ltd (Pty) Ltd will make use of temporary infrastructure during the prospecting operations. Prospecting only to be done in vacant and close to gravel roads, where no flora will need to be removed or disturbed. Workers will be transported to and from the site daily.

5.2.2 Technology alternatives

The proposed exploration programme will be carried out in two phases. The first phase involves a desktop study in order to identify target sites for exploration drilling. This will include a review of available information, creation of geological and financial model and the identification of target sites for sampling.

The second phase of exploration will require the drilling of a first borehole to a certain depth in (m). Assuming the targeted seams are encountered during drilling, Cores will be raised and sections inserted into sampling canisters. The samples will then be taken to a laboratory for testing and analysis.

5.2.3 Summary of exploration programme to be undertaken. Desktop study:

This programme aims to assess historical data and surrounding properties. Properties and previous work done on the property will comprise of the following key activities:

- Historical data
- Previous prospecting activities
- Prospecting activity
- Challenges relating to exploration and mining
- Depth
- Thickness of the ore body
- Size of the ore body

5.2.4 Geological Mapping

After conducting a desktop study of the property the next subsequent activity will entail a field mapping the area to determine various rocks and minerals that have an economic potential a detailed mapping programme needs to be undertaken so as to identify the rock and mineral where there is ore mineralization present.

This might include the following mapping techniques such as:

- Identifying various rock and mineral lithologies.
- Mapping geological structures that might be of economic importance.
- Mapping alteration processes that might be of economic importance such as weathering, leaching, dissolution and enrichment processes
- •

5.2.5 Structural Mapping

The programme will determine the dip of the ore body and the strike of the ore body. Furthermore, structure such as faulting and folding will be mapped out from the mapping exercise all areas that need to be drilled will be properly sited on site.

5.2.6 Location of Suitable boreholes

Drilling

As we are targeting shallow and open-castable, drilling will be limited to a depth of 200 metres. Approximately 10 boreholes will be drilled but the exact number of

boreholes will be determined after geophysical surveys have been conducted, with consideration of the existing infrastructure, water bodies found within the affected farm area which will be avoided. The orientation and dip of the drill holes will depend mainly on the strike and dip of the rocks. They will be planned in a manner to ensure that the ore body is intersected.

Size of the boreholes

Due to the geological setting of the affected farm, which is characterised by the Karoo Sequence found mostly in the eastern half of the Utrecht district and consists of Four economic seams are present in the Vryheid Formation of the Ecca Group, namely the Coking, Dundas, Gus and Alfred Seams. These are underlain by the dolerite-invaded lower portions of the Karoo sequence. Other seams such as Targas, Rider, Fritz and Eland are too thin to be mined based on current mining equipment capabilities. The proposed drilling diameter that would be suitable to the affected prospecting area is explained on the below table.

- Diameter (0,036mm)
- > Depth (200 m)

Table 5-2: calculations of the size (area) of a borehole

Α	Π	r ²	m				
Area	pie	radius	metres				

5.2.7 Types of equipments that is going to be used during the operation

Drilling of holes- Standard Diesel powered drilling rig will be used for the holes. Site visit - Standard 4x4 Bakkie.

6. Description of the process followed to reach proposed preferred alternatives within the site

6.1.1 Details of the development footprint alternatives considered

ANALYSIS OF ALTERNATIVES

In terms of the NEMA EIA Regulations one of the criteria to be taken into account by the competent authority when considering an application is "any feasible and reasonable alternatives to the activity which is the subject of the application and any feasible and reasonable modifications or changes to the activity that may minimise harm to the environment". Alternatives are defined in the Regulations as "different means of meeting the general purpose and requirements of the activity". It is therefore necessary to provide a description of the need and desirability of the proposed activity and any identified alternatives to the proposed activity that are feasible and reasonable, including the advantages and disadvantages that the proposed activity or alternatives will have on the environment and on the community that may be affected by the activity.

6.1.2 Property alternative

The prospecting sites will be determined by the location of the ore body using dataset collected during geophysical surveys, which will aid in identifying sensitive environments which will be avoided.

6.1.3 Technology alternative

There are available drilling types that are used for prospecting activities namely

Percussion drilling

It is a manual drilling technique in which a heavy cutting or hammering bit is attached to a rope or cable is lowered in the open hole or inside a temporary casing.

> Rotary core drilling

It is a drilling technique that uses sharp and rotational drill bits to create holes in the earth's crust.

> Multi-combination rigs

It is a drilling technique that uses both the percussion and rotary drilling techniques.

Trenching can also be an alternative prospecting method but at the same time produces significant environmental impact on the site where prospecting will be conducted. It involves excavation of a deep narrow hole as opposed to a drill rig which will utilize about a 100m² in size.

6.1.4 No-go alternative

The no-go alternative will hinder development within and around the area and will not provide sufficient evidence of possible mine development within the farm properties as it was investigated from previous studies done.

7. Details of the Public Participation process followed

7.1 Confirmation of consultation

(Confirm specifically that the environmental objectives in relation to closure have been consulted with landowner and interested and affected parties).

The interested and affected parties have been confirmed to this matter. Site notices were placed on and around the site. A newspaper advertisement was published on the **22 September 2023** on the **NewCastle Advertiser** newspaper to inform interested and affected parties of the prospecting application lodged and to invite Interested and Affected Parties to register in order to be notified of any development related to the application. (See attached **Appendix D**).

Discussions will be held with the relevant landowner and lawful occupiers to inform them of the proposed prospecting during the consultation site visits. Any possible concerns in terms of possible impacts were communicated directly to the proponent. As directed on the acceptance letter from the competent authority, the applicant has informed and requested comments from landowners. See **Appendix D**

7.2 Record of the public participation and the results thereof

7.2.1 Identification of interested and affected parties

Landowner and their contact details were identified through a Title Deed search and through the public participation for the properties falling within the proposed prospecting area. Newspaper advert were booked and placed in a local newspaper to allow members of the surrounding community to comment on the proposed prospecting application. **See Appendix D**

7.3 The details of the engagement process

7.3.1 Description of the information provided to the community, landowners, and interested and affected parties

The following information was provided to the landowner, interested and affected parties through emails, meeting and telephones:

Onele Construction and Cleaning (Pty) Ltd is planning as part of the prospecting workto conduct drilling operations on the availability of the vacant site provided by the landowner, which will be rehabilitated. The aim of the prospecting is to determine whether there is any viable Coal, Pseudocoal, Silica Sand (general), Torbanite/ Oil Shale and Aluminium ore to be extracted in the long term. Should the prospecting study provide enough information in terms of a feasible long term mining project, anapplication will be made to the Department of Mineral Resources and Energy for an either a Mining permit or right. Should this be the case, the option of purchasing some of the properties can be investigated and negotiated with the various owners.

The landowners will be informed that should a Mining Right be applied for, it will be for an opencast mine, and no underground section will be required due to the shallow depth of the Coal, Pseudocoal, Silica Sand (general), Torbanite/ Oil Shale and Aluminium orewithin the area. Onele Construction and Cleaning (Pty) Ltd requested the landowners for their co-operation during the prospecting process of which the interested and Affected Parties has been informed of the proposed prospecting activities applied for. **See Appendix D**

7.3.2 List of which parties identified in above that were in fact consulted and which were not consulted

Name of Interested /affected parties	Contact Details	How did the Consulta tions	What were His /her concerns about The operation?
Ptn 2- Naude James Greyling		Emails	No response yet
Ptn 6 and 11- Naude Graystock Rudulph (Landowners)			

Table 7.1: Landowners and I&APs of the proposed area have been consulted.

BAR and EMPR for prospecting right on portion 6, 11 and part of portion 2 of farm Walgewonden 93

Amajuba District Municipality	B9356 Building, Mada	Amajuba deni	Email	We are waiting for responses
	Groenvlei town,2940 myezac@amaji za			

eMadlangeni Local Municipality	34 Voor Street Utrecht 2980	Emails were sent	We are waiting for responses
	034 331 3041 mtshalis@emadlangeni. gov.za		
Department of Agriculture and Rural Development	1 Cedara Pietermaritzburg 3200 033 355 9100	Email were sent	We are waiting for responses
Department of Water and Sanitation	Southern Life Building 9 th floor 88 Joe Slovo Street Durban 4000 031 336 2700	Emails were sent	We are still waiting for response
Department of Forestry, Fisheries and Environment	S Ndundane 021 402 3019 SiphokaziN@daff.gov.z a	Emails were sent	We are still waiting for response
Department of Economic Development, Tourism and Environmental Affairs	Mr. S.B Ndwandwe Assistant Director 082 719 9883	Emails were sent	We are still waiting for response
Department of Transport	Inkosi Mhlabunzima Maphumulo House 172 Burger Street Pietermaritzburg 3200 033 355 8092	Emails were sent	We are still waiting for response
Amafa Heritage AkwaZulu Natali	195 Langalibalele Street Pietermaritzburg 3201 033 394 6543	Emails were sent	We are still waiting for response
Ezemvelo KZN Wildlife	P O Box 13053 Cascades 3202 033 845 1999	Emails were sent	We are still waiting for response



7.3.3 List of views raised by consulted parties regarding the existing cultural, socio-economic or biophysical environment.

The drilling plan will avoid areas such as graves, buildings and indigenous or endangered species flora and fauna.

The department of Rural Development have been notified of the application with regard to any land claims that might be pending, we are still awaiting a response from the Land Restitution section of the department, but if a claimant arises during the application phase the competent authority will be informed in due course.

Local people and businesses with appropriate skills will be identified and included in the project tender process by Onele Construction and Cleaning (Pty) Ltd. It is committed to employ local people and businesses during the project, where possible.

Due to the nature of prospecting, employment opportunities will be minimal. The prospecting crew is small (5 people) with specialized skills. Where possible, local people will however be employed during the project. Compensation for damages will be negotiated with the lawful occupiers (in accordance with the Arbitration Act of 1965(Act No.42 of 1965) the before any drilling can be initiated on the farm. This will be based on the merits of each case.

7.3.4 List of views raised by consulted parties on how their existing cultural, socio-economic or biophysical environment potentially will be impacted on by the proposed prospecting or mining operation

No views were raised thus far.

7.3.5 Other concerns raised by the aforesaid parties.

7.3.6 Confirmation that minutes and records of the consultations are appended.

See attached Appendix D.

7.3.7 Information regarding objections received.

No objection was registered thus far.

7.4 The manner in which the issues raised were addressed

The interested and affected parties were given an opportunity to raise their concerns and consultation were done through advertisement, site notices, meetings, email and telephonic conversation and information were provided over site visit within the prescribed timeframes to allow the landowner and IAP sufficient time to respond and raise issues. See attached **Appendix D**

BAR and EMPR for prospecting right on portion 6, 11 and part of portion 2 of farm Walgewonden 93

8. Summary of issues raised by I&APs

Interested and Affected particles the names of persons consulted in this column Mark with an X where who be consulted were in fact consulted	s o must	Date comments received	Issued raised	Eap 's response to issues as mandated by the applicant	Section and paragraph reference in this report where the issues or responses were incorporated
Landowner/s	X				
Landowners			Still waiting for response		Appendix D
Ptn 2- Naude James Greyling					
Ptn 6 and 11- Naude Graystock Rudulph					

Lawful occupier/s of the				
land				
	Х	N/A		
Landowners or lawful				
occupiers of adjacent				
properties				
N/A				
Municipal Councillor				
Municipal Councilion				
N/A				
19/7 (
Municipality				
manopanty				
eMadlangeni Local			Still waiting for response	Appendix D
Municipality				
wunicipality	Х			
Organ of				
state(Responsible for				

infrastructure that may be affected Roads department, Eskom, Telkom, DWA			
Department of Water and Sanitation		Still waiting for response	Appendix D
Department of Transport			
Communities			
N/A			
Department of Land Affairs			
Department of Rural Development and Land Reform	x	Still waiting for response	Appendix D
Traditional Leaders			
N/A	Х		
Department of Environmental Affairs			
Department of Economic	Х	Still waiting for response	Appendix D

Development, Tourism			
and Environmental Affairs			
Other Competent	N/A		
authorities affected			
	X		
Other affected parties			
Amafa Heritage	Х	Still waiting for response	Appendix D
AkwaZulu Natali			
DFFE		Still waiting for response	Appendix D
Interested parties	N/A		

9. Environmental Attributes associated with the alternatives

9.1 Baseline environment

9.1.1 Type of environmental affected by the proposed activity

Climate

The proposed site is located approximately 10.2km south west of Groenvlei town and receives approximately 615 mm of rain per year according to the SA Explorer 1 website .The lowest rainfall of 3mm is recorded in July and the highest rainfall of 114mm during the month of January. The monthly distribution of the average daily maximum temperatures indicates an average midday temperature that ranges from 18.7°C in June to 26.1°C in January. The region is the coldest during July when the mercury drops to 2.9°C on average during the night. The region is mountainous with open grassland and sparse vegetation. A large proportion of land is used for subsistence and commercial farming. The proposed area has some trees, marshlands, erosion areas and portions of cultivated land.

Topography

The topography of the study area can be defined in terms of the Drakensberg escarpment along the western margin which attains the highest elevation of 2173m above mean sea level (amsl). Elevations vary from around 300 m amsl in the east and rise westward to 1711m amsl north of Vryheid. This classifies the topography as rolling with some mountainous areas. The river valleys are erosional rather than depositional zones. This is supported by the frequent occurrence of rock outcrops and a general lack of alluvium, along river courses. In the high lying areas and where Karoo rocks predominate, extensive dolerite sills are common.

Hydrology

The study area is drained by the Tugela River system and the area falls under the uThukela Water WMA. Perennial streams such as Wasbank, Buffels and Ngangane streams drain the study area and eventually join the Tugela River downstream of the study area making it the head waters of the Tugela River Basin. These streams and their tributaries draining the study area make up first and second order streams of the headwaters of the Tugela River. They flow in a south-easterly direction, where they join the main Tugela River near the town of Tugela Ferrry in central KZN. The Tugela River is the largest river in KZN province and has its source in the study area. Most of the larger town and settlements in the study area rely on surface water resources for their supply.



Geology

The KwaZulu-Natal coalfields are the major producers Nongoma of high quality anthracite in the country. The Welgedacht Colliery produces only bituminous coal with some collieries in the Vryheid Coalfield producing coking coal. The total saleable anthracite production for 2001 amounted to 2.56 Mt; around 80% of it came from the KwaZulu-Natal coalfields while 4% came from Nkomati Anthracite in the Kangwane Coalfield and 8% from small ad-hoc exporters (SACSMM18). Before the opening of Grootegeluk (GCM) and Tshikondeni Coal Mines, the KwaZulu-Natal coalfields were the only source of high-grade coking coal for Iscor. The coalfields are still set to remain the country's major source of anthracite, bituminous and high quality metallurgical coal for local industry (Barker7). Other major coal users in the area are the pulp, paper and textile industry. Gus Seam mined in all major collieries within the Vryheid Coalfield. The Alfred Seam has not been extensively mined but has been worked in opencast operation (Bell and Spurr11)

Utrecht Coalfield

Utrecht has an area of 5,000km2 lying in areas which are capped by dolerite. The quality of the coal varies from high rank, low volatile anthracite to coking coal. Four economic seams are present in the Vryheid Formation of the Ecca Group, namely the Coking, Dundas, Gus and Alfred Seams. These are underlain by the dolerite-invaded lower portions of the Karoo sequence. Other seams such as Targas, Rider, Fritz and Eland are too thin to be mined based on current mining equipment capabilities.

The relative position of the seams is dependant on the elevation and thickness of sills. The Coking Seam above the Targas Seam is generally less than 1m thick, with a maximum thickness of 1.5m. It is comprised of bright, thinly-banded coal and includes sandy or silty lenses where it thickens. The overall quality is good, yielding moderately good coking coal which requires little beneficiation. The roof and floor rocks are competent, medium-coarse or medium-fine grained sandstone. The Dundas Seam, lying 15m above the Coking Seam, has a maximum thickness of 2.6m. It yields bituminous coal and export-quality anthracite. It consists of dull and bright coal in the upper portion, bright coal in the central region and a mixed coal and shale zone at the bottom. In the west the seam thickness is highly variable. The roof consists of competent medium-grained sandstone while the floor is mostly unstable shale.



The Gus Seam lies 17m above the Dundas Seam and is the most economically important seam. It has a maximum thickness of 3.3m of bright coal. In the north it splits into an upper, better developed seam and a lower seam from which it is separated by sandstone. The Gus Seam is divided into three distinct quality zones separated by consistent shale parting. The three quality zones include an upper mainly dull zone; \cdot central bright zone; and \cdot bottom poor quality zone. In the east the seam is thin, yet the absence of the bottom and poorer top portions improves its quality. Both the roof and floor are of variable competence. The Alfred Seam lies 14m above the Gus Seam. With average and maximum thicknesses of 1.9m and 3.8m respectively, this seam consists of dull to dull-lustrous coal interbedded with bright coal. The poorer quality predominates but high quality coal can be found in the area 25km east of Utrecht.

The seam is best developed in; a down-faulted block to the south of Utrecht. Roof conditions are moderately competent except in areas adjacent to dykes, while the floor is comprised of medium to coarse-grained sandstone.

Vegetation

There are three vegetation types of the grassland biome, namely, Wakkerstroom Montane Grassland (Gm14), Paulpietersburg Moist Grassland (Gm 15) and Income Sandy grassland (Gs 7). An additional three vegetation types with the WEF include: Northern Afromontane Forest (FOz 2), Eastern Temperate Freshwater Wetlands (AZf 3) and Kwazulu-Natal Highland Thornveld (Gs 6).

The site is located within Wakkerstroom Montane Grassland (Gm14), which is located along the top of the plateau in the project area. This vegetation unit is associated with the Escarpment that links the southern and northern Drakensburg escarpments. The vegetation comprises of short montane grasslands on the relatively flat plateaus, with short forest and Leucosidea thickets occurring along steep, east-facing slopes and drainage areas. L. sericea is the dominant woody pioneer species that invades areas as a result of grazing mismanagement. Wakkerstroom Mon tane Grassland (Gm14) is classified as least threatened by Mucina and Rutherford (2006).

Protected areas

The northeast portion of the proposed farm incorporates the Emlwane Game Park, which is owned and managed privately. Further to the northwest is Balele Nature Reserve (managed by the Emadlangeni Local Municipality). The Emlwane Game Park Private Nature Reserve was proclaimed a protected area by the Minister of Agricultural and Environmental Affairs in 2002 (Provincial Gazette of KwaZulu-Natal, No. 395, 2002). In terms of the National Environmental Management: Protected Areas Act 57 of 2003, Section 50(5), no development, construction or farming may be permitted in a national park, nature reserve or world heritage site without the prior written approval of the management authority.

9.1.2 Description of the current land uses

The project area is situated to the south-west of Groenvlei Town on open grassland and vacant undeveloped land. The Balele Mountain Lodge and Groenvlei dam are situated outside the boundary on the north eastern side while there is a stream on the north flowing to the western side of the prospecting boundary which will not be encroached upon. The site is characterised by a undulating slope from north to western side.

9.1.3 Description of specific environmental features and infrastructure on the site

Flora and Fauna

Three distinct vegetation types delineated within the project area with variations, were observed during the site survey, namely: • Plateau grassland • Thornveld/bushveld • Rocky succulent grassveld • Forest The vegetation types and the localised variations thereof are described below. 1. Plateau grassland Three variations within grasslands were noted, namely: • Variation 1: Shallow soil or exposed rock grasslands • Variation 2: Rocky outcrops • Variation 3: Wetlands

The project area is largely natural grassland, which could support natural populations of various faunal groups. Faunal movement is not restricted, except where farm owners have erected game fences. It is likely that hunting is practiced by local communities, which may have depleted population numbers.

Mammals although historically present, large mammals (e.g. elephants) are now locally extinct. Small antelope still occur naturally, while some farms have been restocked with game e.g. Waterloo Farm and Paardepoort. Antelope that are currently present in the area include: Eland, Blesbuck, Springbok, Wildebeest, Common Duiker and Grey Rhebok. Mammals likely to naturally occur within the project area.

Archaeological and cultural interest

During the field investigation, no archaeological and cultural interesting sites have been observed. SAHRA was consulted and we are still awaiting for their response. The prospecting operations will not impact on any national estate referred to in section 3(2) of the National Heritage Resources Act, 1999 nor on any building or structure older than 60 years in any way. In addition, There are no graves on record for the study area but graves and informal cemeteries can be expected anywhere on the landscape

Visual exposure

The prospecting area was identified to constitute the lowest possible visual impact on the surrounding environment. Please note that prospecting will be done, so the sites of interest will be small and will be viewable from different areas. Due to the current prospecting disturbance nearby the area the site has a low aesthetic value. The proposed prospecting area will be visible from the surrounding farms and will therefore have a visual impact on the immediate surrounding area.

The applicant should ensure that housekeeping is managed to standard, as this will mitigate the visual impacts during the operational phase of the stockpile area. Upon closure of the prospecting area and decommissioning of the site, the area should be fully rehabilitated and all exposed areas should be seeded to enhance vegetation recovery should natural vegetation not establish within six months of completion of rehabilitation.

9.1.4 Environmental and Current land use Maps



Figure: 9.1: Aerial map

See attached Appendix A

10. Impacts and risks identified including the nature, significance, consequences, extent, duration and probability of the impacts, including the degree to which these

10.1 POTENTIAL IMPACTS OF THE PROPOSED PROSPECTING OR MINING OPERATION ON THE ENVIRONMENT, SOCIO-ECONOMIC CONDITIONS AND CULTURAL HERITAGE.

10.1.1 The main prospecting activities (e.g. access roads, topsoil storage sites and any other basic prospecting design features)

Topsoil

Topsoil shall be removed from all areas where physical disturbance of the surface will occur. Topsoil is to be replaced by direct return where feasible (i.e. replaced immediately on the area where construction is completed, rather than stockpiling it for extended periods. Topsoil shall be adequately protected from being blown away or being eroded.



Land Capabilitity

Land capability will be negatively impacted on an area where soil is disturbed. The significance is low, the disturbance of grazing land will be restricted (kept to a minimum) to the planned prospecting site only and useful infrastructure needs to be identified.

Management action is required to ensure the rehabilitation plan is expanded to include mitigation measures. Develop closure documentation to record the rehabilitation plan and post-closure features. Will identify and negotiate with the post-closure land user, which useful post-closure structures must remain. All unsafe area to be safe as designs and approved rehabilitation closure plan.

Surface Water

Surface water is likely to be impacted on during this phases, despite stringent precautions. This would also be the case during the prospecting activities in most cases however; the nature of pollutants/ spillage would not lead to toxicity just soils (Suspended solids) and vegetative waste.

Ground Water

It is not expected that the prospecting activity will impact on the groundwater quality. The drilling machine that we will use is a reverse circulation rig that does not contaminate ground water.

Air Quality

It is not expected that amount of dust will be generated during the drilling phase. The impact will be insignificant and will be controlled with water carts where needed. The majority of the processing is undertaken in a wet state with little possibility of dust or air quality impacts.

10.1.2 Plan of the main activities with dimensions

Please refer to the Prospecting Work Programme for a plan depicting all possible activities that will take place as part of the prospecting.

10.1.3 Description of construction, operational, and decommissioning phases.

Construction Phase



Detailed site survey and investigation will involve demarcating sensitive and protected areas by geophysical survey of the proposed area by a suitably qualified person. A Handheld proton magnetometer will be used to perform the magnetic survey over the proposed prospecting.

All exploration boreholes sites will be staked by the suitably qualified person. The sites will thereafter be plotted on a plan drawn to an appropriate scale.

> Operation Phase

Prospecting phases are designed to be completed in annual periods allowing for compilation of results in statutory reporting. Each part of each phase is dependent on the success of the previous set of work (Please refer to the Prospecting Works Programme for details on these various phases). Programmes are by their nature not rigid and may be varied in response to results, which would result in an adjustment of expenditure as set out in the proposed budget.

The diamond drilling will be utilised to drill boreholes on a predetermined grid, during drilling of the each borehole, a sump of approximately 1.0×1.0 m will be excavated for storing water from the drilling operation. The top and sub-soil removed from the sump and drilling boreholes will be stockpiled in close proximity to the sump. The sump will be backfilled manually by a spade, once the drilling and sampling of boreholes is completed. The samples on the core taken from the desired horizons will be sent to the laboratory for analysis hence; concurrent rehabilitation of the disturbed areas will be undertaken as drilling takes place.

Decommissioning Phase

Decommissioning of an area commences after the cessation of prospecting in the area and terminates with closure. In the intervening period between the commencement of decommissioning and closure of aftercare and or maintenance may be imposed. A closure certificate will be applied for, once the primary decommissioning activities of demolition, rehabilitation and re-vegetation have been completed. The re-vegetation area must be self- sustaining. The drill sites are rehabilitated. Drilling material, liquid spills and refuse are cleared and transported to the relevant municipal dump site.

During final rehabilitation, Except for farm roads, no trucks and infrastructures related to the prospecting operation will remain in place after the decommissioning phase. Where tracks have resulted in more damage, such tracks will be ripped at 900 to the inherent slope, and seeded with the recommended seed mix. The sumps will be rehabilitated in such a manner to return the area to as close as possible to its pre-drilling environment.

Post closure, the prospecting area will consist of the re-vegetated areas with vegetation cover comparable to the surrounding areas. No prospecting related infrastructure will remain on the prospecting site. The area will conform to the pre-prospecting topography. The areas affected by the prospecting will be stable and erosion free.

Feasibility study will involve compiling the final geological report, reserve determination, pre-feasibility studies, mining feasibility study, market research, sales agreement etc.

After closure phase, the rehabilitated area will be monitored on a quarterly basis to ensure that the site returns to an acceptable state, in the event that is not happening naturally, the area will be seeded. After the decommissioning of the site and if it can be determined that the site is stable, an environmental authorisation for the decommissioning of the site and a closure certificate will be applied for in terms of the relevant laws. **10.2** Listed activities (in terms of the NEMA EIA regulations)

The proposed prospecting of Coal, Pseudocoal, Silica Sand (general), Torbanite/ Oil Shale and Aluminium ore

Activity 20" Any activity including the operation of the activity which requires a prospecting right in terms of section 16 of the Mineral and Petroleum Resources Development Act, as well as any other applicable activity as contained in this Listing Notice or in Listing Notice 3 of 2014, required to exercise the prospecting right.

10.2.1 Identification of potential impacts

(Refer to the guideline)

Table 3-1 below shows potential impacts per activity and listed activities.

Activity	Impact
Drilling programmes	 Loss of Topsoil Impact on vegetation Dust from roads and land Waste Disposal Noise Water use

Site of ecological, social and environmental importance will be avoided. Sensitive grassland, clusters of indigenous trees and shrubs or similar climbing that may contain a large biodiversity of threatened and endangered species will be avoided. Farmlands actively used for crop farming preferably will be avoided especially where the drilling would be located in land. Access road to and around the farm regarded as preferential drilling sites where the drilling position must be structured in manner that will still allow traffic to continue normally. Heritage resources, including archaeological or paleontological site may not be disturbed without a permit from the heritage specialist.

10.2.2 Potential cumulative impacts

Impact on water resources around the proposed site has only been identified through online research and site inspection. The research has indicated that the prospecting area does not consist of water resources hence suitable area to conduct drilling activities.

Vegetation will only be affected on the drilling site only and will be rehabiliated immediately.

Any sensitive areas within the application area and any wildlife value will be avoided at all cost.

10.2.3 Potential impact on heritage resources

Potential heritage sites will be identified during the planning phase to ensure that such areas are avoided. Each prospecting site will be visited prior to any work starting to identify possible heritage sites. Local knowledge will be used to identify and confirm heritage sites. Where boreholes are sited in proximity to heritage sites and depending on the proximity to the drilling site, appropriate measures such as flagging, pegging or installation of temporary fencing will be undertaken to ensure that the site is not impacted on during prospecting. The prospecting programme will be designed to avoid disturbance of heritage sites.

Potential impacts on communities, individuals or competing land uses in close proximity

There are no impacts on communities, individuals or competing land uses in close proximity to the prospecting areas, due to the limited impact of the drilling machines at any specific point in time.

We will ensure that during the prospecting activities we do not disturb the heritage site, trees, vegetation and other sensitive area in the property applied for. The interested and affected parties have identified that access roads should be the site were the drilling of hole will take place. Were the land is used for farming should be avoided. Animals should be kept protected at all times.

(If no such impacts are identified this must be specifically stated together with a clear explanation why this is not the case)

10.2.4 Confirmation that the list of potential impacts has been compiled with the participation of the landowner and interested and affected parties,

List of potential impacts has been compiled in the Basic Assessment Report and has been sent to the interested and affected Parties for consent and to date we have not received response. See attached **Appendix D**.

10.2.5 Confirmation of specialist report appended.

(Refer to guideline)



There are no individual specialist reports that were conducted as part of the Prospecting period of the project but if they will be any, confirmation will be sent as soon as it is available

11. Methodology used in determining and ranking the nature, significance, consequences, extent, duration and probability of environmental impacts and risks

11.1.1 Potential impact of each main activity in each phase, and corresponding significance assessment

The undertaking of a screening level environmental risk assessment consist of the identification of all possible environmental risks, including those which appear to be insignificant based on the input from existing data, and the qualitative ranking of the impacts identified.

The significance of the identified impacts on the various environmental components as part of the closure phase will be determined using the approach outlined below. This incorporates two aspects for assessing the potential significance of impacts (terminology from the Department of Environmental Affairs Guideline document on EIA Regulations, April 1998), namely occurrence and severity, which are further sub-divided as on table 3.2 below:

Occurrence		Severity			
Probability	ofDuration	ofMagnitude	Scale /	extent	of
occurrence	occurrence	(severity) of impac	t impact		

Table 11-1: Occurrence and Severity

In order to assess each of these factors for each impact, the following four ranking scales will be used:

Pr	obability	Duration	
5	Definite/don't know	5	Permanent
4	Highly probable	4	Long-term
3	Medium probability	3	Medium-term
2 1	Low probability	2 Short-term	
Sc	ale	Magnitude	

Table 11-2: Methodology for Impact Assessment



5	International National Regional	10	Very high/don't know
4	Local	8	High Moderate Low
3	Site only	6	Minor
2		4	
1		2	

Once these factors have been ranked for each impact, the significance of the two aspects, occurrence and severity, will be assessed using the following formula:

SP (Significance points) = (Magnitude + Duration + Scale) x Probability

The maximum value is 100 significance points (SP). Risks are identified as potentially significant (High, >60 SP), Moderate (30 - 60 SP) or insignificant (Low, <30 SP).

In some instances risks can be rated as uncertain or unknown. Risk management strategies will be identified for the potentially significant risks, while the uncertain risks will be re-evaluated after a data collection and analysis programme.

Table 11-5. Impact 1 – Loss of top soli							
Activity			Impact				
Drilling Programmes			Loss of Topsoil				
Magnitude	Duration	Scale		Probability	Significance		
2	1	1		5	Low (30)		

Table 11-3: Impact 1 – Loss of top soil

Table 11-4: Impact 2 – Impact on vegetation

Activity			Impact		
Drilling Programmes		Impact on vegetation			
Magnitude	Duration	Scale		Probability	Significance
2	1	1		2	Low(8)

Table 11-5: Impact 3 – Dust from Road

Activity			Impact		
Drilling Programmes		Dust from Road and Land		.and	
Magnitude	Duration	Scale		Probability	Significance
2	2	2		3	Low (18)

Table 11-6: Impact 4 – Waste Disposal

Activity			Impact	
Drilling Programmes		Waste Disposal		
Magnitude	Duration	Scale	Probability	Significance



2 2 2 4	Low (24)

Table 11-7: Impact 5 – Noise

Activity			Impact		
Drilling Programmes		Noise			
Magnitude	Duration	Scale	1	Probability	Significance
2	2	2		4	Low (24)

Table 11-8: Impact 6 – Water uses

Activity			Impact		
Drilling Programmes		Water Uses			
Magnitude	Duration	Scale		Probability	Significance
2	2	2		4	Low (24)

Assessment of potential cumulative impacts

Table 11-9: Impact 1 – Dust from road and land

Activity		Impact	
Drilling Programmes		Dust from Road and Land	
Magnitude	agnitude Duration		Probability
2 2		2 3	
Significance			
Low (18)			

Table 11-10: Impact 2 – Noise from drilling programme

Activity		Impact		
Drilling Programmes		Noise from Drilling Programme		
Magnitude	Magnitude Duration		Probability	
2 2		2	3	
Significance				
Low (18)				

Review or assessment of cumulative impact analysis will be done early in the process. Information that will be presented will be commensurate with the impact of the project. Greater detail will be provided for potentially serious impact, in all phases.

Proposed mitigation measures to minimise adverse impacts.

Significant cumulative impacts will be identified that may affect resources of concern and suggest measures that will avoid and minimize adverse effect to the environment.

List of actions, activities, or processes that have sufficiently significant impacts to require mitigation

Table 3-12 overleaf shows the List of actions, activities, or processes that have sufficiently significant impacts to require mitigation.

Table 11-11: List of actions, activities, or processes that have sufficiently significant impacts to require mitigation

Significant Impact	measures	Negative impacts on the environment be mitigated or managed
Dust	Low	Vehicle will be instructed to drive at low speeds Access roads will be swept regularly Prospect activities will mainly occur during season of low wind gust
Noise pollution	Low	All rigs are fitted with silencers to minimize noise Rigs will not be allowed to operate at night close to communities
Minor Exhaust Smoke	Medium	The machine will be serviced regularly to avoid minor smoke
Topsoil disturbance	Low	Topsoil is normally not disturbed in the process. Where topsoil is removed it is stored for later replacement i.e. for digging of drill sumps.
Oil spills	Low	Any spillage onto the ground will be dug and disposed of in designated landfill operation

Associated list of appropriate technical or management options

The best technical option is rehabilitation and the best management option to rehabilitation is adherences to a couple of important aspects by management to ensure concurrent rehabilitation to take place and the plan is continuously to reflect the latest development.

The following management options will be taking place on site, irrespective of the significance of the ratings above:

Topsoil

Topsoil shall be removed from all areas where physical disturbance of the surface will occur. The topsoil removed, shall be stored in a bund wall. The topsoil stored in the bund wall shall be adequately protected from being blown away or being eroded.

Dust control on the access roads

The liberation of dust into the surrounding environment shall be effectively controlled by the use of, inter alia, water spraying and/or other dust-allaying agents The speed of trucks and other vehicles must be strictly controlled to avoid dangerous conditions, excessive dust or excessive deterioration of the road being used.

Noise

Work will only be performed during daylight hours. Proper design and maintenance of equipment, including silencers and mufflers. Regular checks on the noise emissions of equipment in operation should be performed. All equipment to be used during the construction and operational phases is to be kept in good working condition. This is of particular importance for the exhaust systems of the diesel earthmoving equipment. Should complaints about the noise be received from the community, the mine needs to assess the situation and make appropriate recommendations to reduce the noise impacts on nearby residents and, where necessary, a noise specialist.

Establishing the drilling site

Drilling sites shall be sited on a practical basis after consultation with the landowner. The area required for long-term drilling sites shall also be determined after consultation with the landowner and kept to a minimum. Activities shall be restricted to the agreed area. In order to contain non-biodegradable oil and fuel spills, drip pans or PVC lining shall be provided for mobile drills and drip pans or a

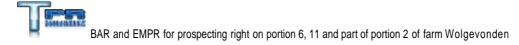


thin concrete slab and/or with a PVC lining shall be installed before stationary drill rigs (long term) are erected. In the case of a need for a water supply pipeline to be laid to a site, it shall be done in consultation with the landowner and in such a manner that the surface and natural vegetation are not unduly disturbed.

Proper and frequent maintenance shall be done to minimize unnecessary spillage. In the case of long-term drilling operations, each drill hole shall have adequate measures to prevent pollution of groundwater, drainage systems or topsoil by effluent during the drilling operation. Separate pits shall be excavated and constructed for waste water and grease and oil polluted fluid. When excavating these pits, the topsoil and the subsoil shall be stored separately. These pits shall be lined with an impermeable layer of concrete or PVC to prevent pollution. The pit shall be surrounded by an earth wall of at least 50mm in height and be constructed to withstand the impact of heavy rainfall.

The contents of pits and drip pans must be disposed of at a recognized facility. Any spill should be cleaned up immediately by removing the spill together with the polluted soil and disposing of it at a recognized dumping facility. On completion of prospecting, the drilling site shall be rehabilitated. Pits shall be pumped dry and the contents disposed of as described above. Linings must be removed and disposed of in the same manner. After all foreign matter has been removed from the pits, the excavations shall be backfilled with subsoil, compacted and levelled with previously stored topsoil. No foreign matter such as cement or other rubble shall be introduced into such backfilling.

All boreholes shall be covered and made safe by means of a concrete cap, unless otherwise determined. On cultivated land, where practicable, a concrete cap shall be installed at least 1 metre below the surface. Boreholes shall be backfilled and compacted with appropriate inert material and soil. No foreign matter such as rubble or waste material shall be introduced into the hole. Where drilling sites (longterm operation) have been denuded of vegetation/grass or where soils have been compacted or crusts formed, the surface shall be ripped or ploughed and if necessary appropriately fertilized to allow vegetation to grow rapidly. If a reasonable assessment indicates that the re-establishment of vegetation is unacceptably slow, it may be required that the soil be analysed and any deleterious effects on the soil arising from the prospecting operation, be corrected and the area be seeded with a seed mix to a certain specification.



Waste disposal

Designated areas will be planned and established for the disposal and temporary storage of all wastes on site. The necessary bins will be provided for the collection of waste. Domestic waste will be removed form site weekly by an independent waste disposal contractor to a registered or licensed disposal facility. Any hazardous waste will be stored separately in approved waste containers and removed from the site by an independent waste disposal contractor to a registered or licensed disposal facility. Waste from the drilling operation will be place within the dumping area as indicated on the Plan and removed by subcontractors for further utilisation. Responsible waste management practices will be implemented

Surface Water

No drilling will be conducted near surface water resources. The surface water resource will only be crossed at designated established crossing areas. No run-off water from the drilling programme will be allowed to run into the surface water resource.

Review the significance of the identified impacts

(After bringing the proposed mitigation measures into consideration)

All the significance impact identified has a low rating.

12. The positive and negative impacts that the proposed activity and alternatives will have on the environment and the community that may be affected

12.1 Positive impacts

12.1.1 Economic development

- The Project will create an income stream for the business that operates within the proposed area and the surrounding areas and the beneficiaries of the project especially the Utrecht residents as well as those of the municipalities around.
- Contribution of the business to the coffers of Tax of the Government of the Republic of SA.

• Acceleration of infrastructural developments in the area and the other rural under developed areas.

12.1.2 Job Creation

- If the prospecting is granted, the applicant will lodge an application for a mining right or permit which will stimulate the following
- Communities will benefit from the selection, appointment of casual employment that will take place as a result of construction of the project.
- This employment will be executed in line with the necessary skills required during construction, from the beginning to the completion of construction. Labour-force requirements include (artisans, engineers, builders, plumbers, construction engineers, electricians, various trades men, etc.).

Permanent jobs shall be available at the completion of the Project, when the township is operational such as domestic work within households

12.2 Negative impacts

There are minimal negative impacts that will be envisaged at this phase, due to the nature of the activity to be conducted.

For drilling phase

- Loss of Topsoil
- Impact on vegetation
- Dust from roads and land
- Waste Disposal
- Noise
- > Water use
- Reduction of arable land for agricultural activities

13. Mitigation measures that could be applied and the level of risk

Significant potential impacts that were identified for the prospecting phase includes the following

- Loss of vegetation
- Soil erosion
- Spillage of drill fluid
- > Disturbance of daily farming activities affecting production yield of the farm.

Mitigation measures that could be applied

Dust suppression

- Revegetation to prevent soil erosion
- Avoiding watercourse and wetlands using buffer zones
- > Conduct drilling on duration provided by the landowner.

14. Motivation where no alternative sites were considered

There has been an increase in mining activities in eMadlangeni Local Municipality. This has been brought about by investor confidence in mining and positive commodity prices. Coal, Pseudocoal, Silica Sand (general), Torbanite/ Oil Shale and Aluminium ore mining is also an enormous economic contributor to the area, and promotes economic growth and employment creation in the town of Groenvlei town. The majority of towns within the municipality used to be an activity node rendering a service mainly based on the catering for the surrounding farming community and Coal, Pseudocoal, Silica Sand (general), Torbanite/ Oil Shale and Aluminium oremining industry. The prospecting methods to be used will minimize potential impacts to the preferred site. Although the applicant has applied for a size approximately **1325.333072 Ha** area, it is only the specified drilling points that will be disturbed that will cover **10Ha**. Some of the prospecting methods will provide that drip pans be used in order to contain non-biodegradable oil and fuel spills for mobile drills to reduce spillages.

15. Statement motivating the alternative development location within the overall site

It is the most suitable site to prospect for Coal, Pseudocoal, Silica Sand (general), Torbanite/ Oil Shale and Aluminium ore on the proposed site. Geological setting of the area indicates that there is abundance of the applied commodities around the area. Residences are located far from the proposed prospecting area, as a result impact on human beings will be minimal.

The prospecting area to be utilised is minimal and only specified site for drilling will be used or disturbed. Sensitive areas such as watercourses and vegetations will be avoided with buffers. As indicated above prospecting phase will not require any permanent infrastructure to be constructed on site, as a result small portion of the site will be disturbed and dose areas impacted will be rehabilitated.

16.Description of the process undertaken to identify, assess, rank the impacts and risks the activity will impose on the preferred site.

The prospecting methods that will be applied for drilling are invasive and noninvasive methods as such, there is minimal expectations of impacts for the proposed activity on the preferred site. Prospecting phase due its nature of operation provides impacts on a small scale and dose impacts identified will be adhered to and monitored during and after the project phase.

17. Assessment of each identified significant impact and risks

Table 17.1

Name of Activity	Potential impact	Aspects affected	Phase	Significance	Mitigation type	Significance (if mitigated)
	Dust generation	Air quality	Establishment phase	Minimal negative impact	Dust suppression	Negligible negative
Site Clearance	Loss of topsoil	Soils	Establishment phase	Minimal negative impact	Soil stripping	Negligible negative
	Loss of fauna & flora	Fauna & flora	Establishment phase	Minimal negative impact	Limited infrastructure footprint	Negligible negative
	Sedimentation of wetlands	Wetlands	Establishment phase Operational phase	Minimal negative impact	Buffer zones	Negligible negative
	Sedimentation & contamination of surface watercourses	Surface water	Operational phase	Minimal negative impact	Limited infrastructure footprint	Negligible negative
	Groundwater contamination	Groundwater	Operational phase	Minimal negative impact	Avoidance and spillage attention	Negligible negative
	Noise generation	Noise	Decommission phase	Minimal negative impact	Adhering to operating hours	Negligible negative

	Soil compaction and erosion	soils	Decommission phase	Minimal negative impact	Vegetation, restrict access	Negligible negative
Drilling of prospecting	Sedimentation of wetlands	wetlands	Decommission phase	Minimal negative impact	Buffer zones	Negligible negative
boreholes ⁻	Contamination of groundwater	Groundwater	Decommission phase	Minimal negative impact	Consent from landowners from water usage	Negligible negative
Rehabilitation	Sedimentation of surface watercourses	Surface water	Decommission phase	Minimal negative impact	Rehabilitation of sumps	Negligible negative
	Soil compaction & erosion	Soils	Decommission	Minimal negative		Negligible negative
	Dust generation	Air quality	Decommission phase	Minimal negative	Dust management plan, vegetation	Negligible negative

18. Summary of specialists reports

Table 18.1

List of studies not undertaken	Recommendations of specialists reports	Specialists recommendations that have been included in the EIA report	Reference to applicable sections where specialists recommendation shave been included in the EIA report
Soil Impact Assessment	Significance of impacts & Mitigation measures	х	Individual specialist reports were not conducted due to the minimal impacts of the proposed activities
Fauna & flora	Significance of impacts & Mitigation measures	Х	Individual specialist reports were not conducted due to the minimal impacts of the proposed activities
Wetlands Impact Assessment			

	Significance of impacts & Mitigation measures	X	Individual specialist reports were not conducted due to the minimal impacts of the proposed activities
Surface water impact assessment	Significance of impacts & Mitigation measures	X	Individual specialist reports were not conducted due to the minimal impacts of the proposed activities
Groundwater impact assessment	Significance of impacts & Mitigation measures	X	Individual specialist reports were not conducted due to the minimal impacts of the proposed activities
Heritage impact assessment	Significance of impacts & Mitigation measures	X	Individual specialist reports were not conducted due to the minimal impacts of the proposed activities
Screening tool report and site sensitivity verification report	Recommanded that aquatic, terrestrial, animal and archaeological and cutltural heritage as there consist of high and very high sensitivity.	x	Individual specialist reports were not conducted due to the minimal impacts of the proposed activities as drilling will take place in vacant areas

19. Environmental impact statement

19.1 Summary of the key finding of the environmental impact assessment

Table 19.1

Project phase	Receiving environment	Impact description	Pre- mitigation significance	Post- significance
Establishment phase	social	Nuisance impacts due to heavy vehicles	Insignificant negative	Insignificant negative
	Soil, land capability	Loss of topsoil resources and capability	Minor negative	
	Fauna & flora	Loss of fauna & flora	Minor negative	
	Surface water	Sedimentation& contamination of surface water	Minor negative	
	Groundwater	Groundwater contamination	Negligible negative	
Operational phase	social	Nuisance impact due to drilling, earthworks, heavy vehicles	Minor negative	
	Soil ,land- use& capability	Soil compaction	Minor negative	
	wetland	Contamination of wetlands	Minor negative	
	Surface water	Contamination of surface watercourses	Minor negative	
Decommission	Air quality	Elusive dust generation	Minor negative	
phase	Soil ,land-use &land capability	Soil contamination, restoration of land capability		
	Fauna & flora	Destruction of suitable habitat		
	Surface water	Contamination & sedimentation of surface watercourse		

Environmental impact statement

Summary of the key findings of the environmental impact assessment; The key findings of the environmental impact assessment entail the following:

Project Proposal:

Onele Construction and Cleaning (Pty) Ltd (Pty) Ltd intends to apply for a prospecting right on the portion 6, 11 and part of portion 2 of farm Walgevonden 93 HT, situated within the jurisdiction of eMadlangeni Local Municipality, Amajuba District in Kwa- Zulu Natal Province.

The prospecting methods will entail exploration drilling of the proposed footprint area. A chemical ablution facility will be present on the site. Potable water will daily be transported to site. The solid waste produced during the operational phase of the project will be transported from site to the registered landfill site. Approximately 6 workers will be employed at the Prospecting site. Prospecting will be done in daylight hours. Site vehicles will use the existing gravel farm roads on the proposed farms where the prospect drilling will also be conducted. To access the site, an unnamed route from Groenvlei town to Utrecht will be utilized.

LAND USE

Onele Construction and Cleaning (Pty) Ltd will not have to compete with other land uses at the site. Upon closure of the prospecting area, the land will revert back to grazing and agricultural land. Due to the remote location of the proposed project very little to no negative impacts on the community could be identified that were deemed to be of significant importance. The dust and noise impacts that may emanate from the prospecting area during the operational phase could have a negative impact on the surrounding community if the mitigation measures proposed in this document is not implemented and managed on-site.

FLORA AND SENSITIVE LANDSCAPES

Three distinct vegetation types delineated within the project area with variations, were observed during the site survey, namely: Plateau grassland, Thornveld/bushveld, Rocky succulent grassveld, Forest The vegetation types and the localised variations thereof are described below. 1. Plateau grassland Three variations within grasslands were noted, namely: Variation 1: Shallow soil or exposed rock grasslands, Variation 2: Rocky outcrops and Variation 3: Wetlands

During	vegetation	disturbance	(i.e.	drilling	and	sampling).
--------	------------	-------------	-------	----------	-----	------------





The applicant should note that no protected tree may be damaged or disturbed without a valid protected plants permit. Onele Construction and Cleaning (Pty) Ltd would remove as little vegetation as possible by drilling in the current access roads. This will lessen the area to be managed for erosion and weed invasion purposes. Topsoil management must be implemented to ensure that topsoil is available upon rehabilitation of the area.

The results of the impact assessment indicate that although the impacts prior to mitigation may potentially be Low to Medium, strict and effective implementation of mitigation measures will reduce the impact significance to medium-low, levels. In view of the fact that large portions of the study area and the catchment of the watercourse have already been impacted due to human activities such as construction of roads, farmsteads, grazing pressures, etc. It is the opinion of the EAP that should the mitigation measures, be adhered to, the proposed prospecting activities may have a lower risk to the water resources or natural vegetation within the project site than without the mitigation measures.

FAUNA

The fauna at the site will not be impacted by the proposed prospecting activity as they will be able to move away or through the site, without being harmed. Workers must be informed and managed to ensure that no fauna at the site is harmed. Upon commencement of the proposed prospecting activities, the fence surrounding the Property must be maintained to prevent large animals entering the site.

AIR QUALITY

The background air quality of the surrounding area is relatively good due to low industrial activity. Factors contributing to air pollution are the burning of veld, and agriculture in the area. Given the surrounding extent of mostly covered areas, no extreme dust generation under windy conditions is experienced. Dust will be generated by the proposed operation through the movement of machinery and vehicles. Dust suppression measures must be implemented to prevent excessive dust on site. Due to the remote setting of the proposed prospecting area the potential impact of dust nuisance on the surrounding environment is deemed to be of low significance.

NOISE

The surrounding areas are characterised by an agricultural setting in which vehicles and farm equipment operate. The traffic on the public roads surrounding the property contributes to the ambient noise of the area. The noise to be generated at the proposed prospecting operation is expected to temporarily increase the noise levels of the area. Loading and transportation of the material will generate noise daily. The significance of noise on the surrounding environment is therefore deemed to be of low significance. Mitigation measures must be implemented to ensure employees conduct them in an acceptable manner while on site in order to lessen the noise impact of the proposed activity on the surrounding environment.

ARCHAEOLOGICAL AND CULTURAL CHARACTER

Onele Construction and Cleaning (Pty) Ltd will make use of temporaryinfrastructure during the prospecting operations. Workers will be transported to and from the site daily. If during the any stage of the project, any archaeological finds are made (e.g. graves, stone tools, and skeletal material), the operations must be stopped, and the archaeologist must be contacted for an assessment of the finds. Due to the subsurface nature of archaeological material and graves the possibility of the occurrence of unmarked or informal graves and subsurface finds cannot be excluded.

EXISTING INFRASTRUCTURE

It is expected that the proposed prospecting activity will have a very low impact on the surrounding environment as activities will be contained within the boundaries of the site. The proposed footprint area will not require the building of any permanent structures. The proposed production of the commodities on the property will also reduce the amount of trucks delivering commodities, from outside sources. This will have a direct positive impact on the traffic volumes of the surrounding roads and price of the commodity.

VISUAL EXPOSURE

The prospecting area was identified to constitute the lowest possible visual impact on the surrounding environment. The surrounding area has previously been disturbed by agricultural activities. The applicant must however ensure that housekeeping is managed to standard, as this will mitigate the visual impacts during the operational phase of the mine. Upon closure the site will be rehabilitated and sloped to ensure that the visual impact on the aesthetic value of the area is kept to a minimum. The site will have a neat appearance and be kept in good condition at all times.

19.2 Final site Map

See attached final site Map Appendix A

19.3 Summary of the positive and negative impacts and risks of the proposed activity and identified alternatives

Associated Positive Impacts – Temporary Infrastructure:



Low intensity site establishment; Easy movement of infrastructure as prospecting progress; and complete removal of infrastructure at closure of the mine.

The negative impacts associated with the project that was deemed to have a Low-Medium or Medium

Significance includes:

- > Clearance of site through removal of vegetation and topsoil Low to Med
- > Exposed area become prone to soil erosion Low to Med
- Wetland deterioration Low to Med
- > Disturbance of the geological strata Med-High
- > Dust nuisance stemming from proposed project Low-Med
- > Loss of and disturbance of surface archaeological sites Low-Med
- > Contamination of area with hydrocarbons or hazardous waste materials Low-Med
- > Potential for loss of soil and damage to soil characteristics Low -Med
- Potential for erosion, loss of soil characteristics, Compaction of soil & degradation through stockpiling Low-Med
- Loss of biodiversity Low-Med
- Alteration of topography Low-Med
- Visual intrusion due to the proposed project Low Med
- > Emissions from vehicles and drilling equipment on site Low-Med
- > Potential disruption to graves (if found) Med
- Potential hydrocarbon contamination from leaks or spills leaching into the water table Low-Med
- > Loss of food, nest sites and refugia for fauna Low-Med
- Potential hydrocarbon contamination which may reach downstream surface water bodies Low-Med
- > Potential damage to or destruction of sensitive faunal habitats Low-Med
- Pans & watering points Low-Med

20. Proposed impact management objectives and impact management outcomes



Compilation of the Final EMPr assist in determining the manner in which impact realised and suggest mitigation, monitoring and management strategies in turn developing greater outcomes of the proposed project

Management Objectives	Role	Management outcomes
Visual Aspect	Site Manager to ensure compliance with the guidelines as stipulated in the EMPr.	Ensure that the site have a neat appearance and is kept in good condition at all times.
	Compliance to be monitored by the Environmental Control Officer	Remove all infrastructure upon rehabilitation of the processing area and return the area to its prior status
Dust Handling	Site Manager to ensure compliance with the guidelines as stipulated in the EMPR. Compliance to be monitored by the Environmental Control Officer. Dust monitoring consultant to check dust results and provide guidelines.	Control the liberation of dust into the surrounding environment by the use of; inter alia, water spraying and/or other dust-allaying agents. Limit speed on the access roads to 40km/h to prevent the generation of excess dust. Spray roads with water or an environmentally friendly dust-allaying agent that contains no PCB's (e.g. DAS products) if dust is generated above acceptable limits. Assess effectiveness of dust suppression equipment. Re- vegetate all disturbed or exposed areas as soon as possible to prevent any dust source from being created. Thoroughly soak all stockpiles to ensure dust suppress
Noise Handling	Site Manager to ensure compliance with the guidelines as stipulated in the EMPR. Compliance to be monitored by the Environmental Control Officer. Compliance to be monitored by the Noise Monitoring Specialist	Ensure that employees and staff conduct themselves in an acceptable manner while on site. No loud music may be permitted at the prospecting area. Ensure that all prospecting vehicles are equipped with silencers and maintained in a road worthy condition in terms of the Road Transport Act. Compliance with the appropriate legislation with respect to noise will be mandatory. Implement formal noise monitoring on a quarterly basis.
Management of weed/invader	Site Manager to ensure compliance with the guidelines as stipulated in the EMPR. Compliance to be monitored by the	Implement a weed and invader plant control management plan. Control declared invader or exotic species on the rehabilitated areas. Keep the

plants	Environmental Control Officer	temporary topsoil stockpiles free of weeds
Topsoil management	Site Manager to ensure compliance with the guidelines as stipulated in the EMPR. Compliance to be monitored by the Environmental Control Officer	Strip and stockpile the upper 500 mm of the soil and protect as topsoil. Remove topsoil at right angles to the slope to slow down surface runoff and prevent erosion. Conduct topsoil stripping, stockpiling and re-spreading in a systematic way. Ensure topsoil is stockpiled for the minimum possible time. Protect topsoil stockpiles against losses by water and wind erosion through the establishment of plants on the stockpiles. Place topsoil stockpiles along the northern and western boundaries of the site. Topsoil heaps may not exceed 1.5m in order to preserve microorganism within the topsoil.
Protection of natural vegetation	Site Manager to ensure compliance with the guidelines as stipulated in the EMPR. Compliance to be monitored by the Environmental Control Officer.	Contain all activities within the boundaries of the approved prospecting area. Demarcate, signpost and manage the 20m buffer area as no-go area around areas with natural vegetation.
Fauna Management	Site Manager to ensure compliance with the guidelines as stipulated in the EMPR. Compliance to be monitored by the Environmental Control Officer.	Ensure no fauna is caught, killed, harmed, sold or played with. Instruct workers to report any animals that may be trapped in the working area. Ensure no snares are set or nests raided for eggs or young
Management of health and safety risks	Site Manager to ensure compliance with the guidelines as stipulated in the EMPR. Compliance to be monitored by the Environmental Control Officer.	Ensure that workers have access to the correct PPE as required by law. Ensure all operations comply with the Occupational Health and Safety Act
Handling of Hazardous Materials and Substance	Site Manager to ensure compliance with the guidelines as stipulated in the EMPR. Compliance to be monitored by the Environmental Control Officer	Store all hazardous materials or substances in a closed storage facility with an impermeable floor. Storage area to meet the following conditions: Construct storage area on a level area. Floor of the storage area should be impermeable. Storage area should be outside the 1:100-year flood line or further than 100m from the edge of a watercourse, whichever is greatest. Access to the materials/substances may only take place with the prior

	[
		notification of the site manager. Fuel storage tanks should have an
		impermeable bund wall and base within which the tanks sits, raised above
		the floor, on plinths. The bund capacity should be sufficient to contain 110%
		of the tank's maximum capacity. Consider the distance and height of the
		bund wall relative to that of the tank to ensure that oil does not spout
		beyond the confines of the bund. Establish a formal inspection routine to
		check all equipment in the bund area, as well as the bund area itself for
		malfunctions or leakages. Inspection should be at least weekly and any
		accumulated rainwater should be removed. All valves and outlets should be
		checked to ensure that they are intact and closed securely. Slope the bund
		base towards a rainwater sump of sufficient size. Contain contaminated
		water until it can be collected by a registered hazardous waste handling
		contractor or be disposed of at a registered hazardous waste handling
		facility. Ensure availability of drip trays underneath all stationary equipment
		or vehicles
Waste management	Site Manager to ensure compliance with the guidelines as	Ensure no waste storage area is established outside the boundaries of the
	stipulated in the EMPR. Compliance to be monitored by the	prospecting area. Ensure vehicle maintenance only take place within the
	Environmental Control Officer.	service bay area of the off-site workshop. If emergency repairs are needed
		on site, ensure drip trays is present. Ensure all waste products are disposed
		of in a 200 litre closed container/bin inside the emergency service area.
		Ensure diesel bowser is equipped with a drip tray at all times. Use drip trays
		during each and every refuelling event. Ensure the nozzle of the bowser
		rests in a sleeve to prevent dripping after refuelling. Keep drip trays clean.
		No dirty drip trays may be used on site. Collect any effluents containing oil,
		grease or other industrial substances in a suitable receptacle and removed
		from the site, either for resale or for appropriate disposal at a recognised

		facility. Clean spills immediately to the satisfaction of the Regional Manager by removing the spillage together with the polluted soil and by disposing of them at a recognised facility. File proof on site. Ensure the availability of suitable covered receptacles at all times and conveniently placed for the disposal of waste. Place all used oils, grease or hydraulic fluids therein and remove these receptacles from the site on a regular basis for disposal at a registered or licensed hazardous disposal facility. Store non-biodegradable refuse such as glass bottles, plastic bags etc., in a container with a closable lid at a collecting point. Collection should take place on a regular basis and disposed of at the recognised landfill site. Prevent refuse from being dumped on or in the vicinity of the prospecting area. Biodegradable refuse to be handled as indicated above.
Management of access roads	Site Manager to ensure compliance with the guidelines as stipulated in the EMP. Compliance to be monitored by the Environmental Control Officer.	Maintain newly constructed access roads so as to minimise dust, erosion or undue surface damage. Divert storm water around the access roads to prevent erosion. Erosion of access road: Restrict vehicular movement to existing access routes to prevent crisscrossing of tracks through undisturbed areas. Repair rutting and erosion of the access roads caused by the proposed activities
Protection of Cultural or Heritage Artefacts	Site Manager to ensure compliance with the guidelines as stipulated in the EMP. Compliance to be monitored by the Environmental Control Officer.	Maintain newly constructed access roads so as to minimise dust, erosion or undue surface damage. Divert storm water around the access roads to prevent erosion. Erosion of access road: Restrict vehicular movement to existing access routes to prevent crisscrossing of tracks through undisturbed areas. Repair rutting and erosion of the access roads caused by the proposed activities. Protection of Cultural or Heritage Artefacts Immediately stop work should any evidence of human burials or other heritage artefact be discovered during the execution of the activities. Notify Heritage and the

		ECO immediately.	
After care on rehabilitated areas	Site Manager to ensure compliance with the guidelines as	Control run-off water via temporary banks to ensure that accumulation of	
	stipulated in the EMP. Compliance to be monitored by the	run-off does not cause down-slope erosion. Only do topsoil spreading at a	
	Environmental Control Officer.	time of year when vegetation cover can be established as quickly as possible	
		afterwards, so that erosion of returned topsoil by both rain and wind is	
		minimized. The best time of year is at the end of the rainy season, when	
		there is moisture in the soil for vegetation establishment and the risk of	
		heavy rainfall events is minimal. Plant a cover crop immediately after	
		spreading of topsoil, to stabilize the soil and protect it from erosion. Fertilize	
		the cover crop for optimum production. Ensure rehabilitation be taken up to	
		the point of cover crop stabilization. Rehabilitation must not be considered	
		complete until the first cover crop is well established. Monitor all	
		rehabilitated areas for erosion, and appropriately stabilized if any erosion	
		occurs.	

21. Aspect for inclusion as conditions of authorisation

The proposed strategies ranging from mitigation measures, monitoring and management systems should be part of the conditions of the authorisation.

22. Description of any assumption, uncertainties and gaps in knowledge

The prospecting phase which largely involves a minimal impact approach to the environment, having said that the information provided in this report will assist the competent authority to arrive with an appropriate conclusion to the proposed activity in question.

23.Opinion as to whether the proposed activity should or should not be authorised

23.1 Reasons why the activity should be authorized or not

The proposed activity should be authorised considering the need and desirability of the activity relevant to the location of the area where the proposed activity is to be conducted on. The end result of the proposed activity is to determine type, amount and value of the commodity applied for due to the demand of that commodity to the global market and the economic benefits notwithstanding the recommendations and measures to be put in place to monitor impact response and minimisation.

23.2 Conditions that must include in the authorisation

As discussed above the recommendations, mitigation measures proposed in the EMPr will suffice as conditions.

24. Period for which the environmental authorisation is required

The prospecting right will expire in five years' time, similarly the authorisation should be active until the application expires, as contents of the authorisation will no longer serve value when prospecting phase has ended that is after including rehabilitation has been concluded.

25. Undertaking

Project team confirms that the undertaking that is applicable to the basic assessment report and EMPr is made available at the last section of the report.



26. Financial provision

In accordance with the requirements of regulation 54(i) of the Mineral and Petroleum Resource Development Act, 2002 (Act 28 of 2002) Onele Construction and Cleaning (Pty) Ltd has calculated the environmental closure liability for the proposed project according to the financial provision.

26.1 Explain how the aforesaid amount was derived

26.2 Quantum calculations

(Provide a calculation of the quantum of the financial provision required to manage and rehabilitate the environment, in accordance with the guideline prescribed in terms of regulation54 (1) in respect of each of the phases referred to)

The Guidelines as prescribed by the Department indicates that a rate per hectare is required in terms of the class of mine (C class) as well as the environmental sensitivity of the mine.

26.2.1 Commodity type and saleable mineral by-product

According to Tables B.12, B.13 and B.14

Commodity type	Aggregate,	Coal,	Iron	ore,
	Manganese	ore, P	seudocoal	and
	Torbanite/Oi	l Shale, A	Aluminium C	Dre
Saleable mineral by-product	Same as abo	Same as above		

26.2.2 Risk ranking

According to Tables B.12, B.13 and B.14

Primary risk ranking (either Table	C (Low risk)
B.12 or B.13	
Revised risk ranking (B.14)	N/A

26.2.3 Environmental sensitivity of the prospecting area

According to Table B.4

Environmental	sensitivity	of	the	Low
prospecting area				



BAR and EMPR for prospecting right on portion 6, 11 and part of portion 2 of farm Wolgevonden

26.2.4 Level of information

According to Step 4.2:

Level of information available	Limited
--------------------------------	---------

26.2.5 Identify closure components

According to Table B.5 and site-specific conditions

Component No.	ponent Main description		ity of
		components (Circle Yes or No)	
1	Dismantling of processing plant and related structures (including overland conveyors and power lines)		No
2(A)	Demolition of steel buildings and structures		No
2(B)	Demolition of reinforced concrete buildings and structures		No
3	Rehabilitation of access roads	Yes	
4(A)	Demolition and rehabilitation of electrified railway		No
4(B)	Demolition and rehabilitation of non- electrified railway lines		No
5	Demolition of housing and facilities		No
6	Open rehabilitation including final voids and ramps	Yes	
7	Sealing of shafts, adits and inclines		No
8(A)	Rehabilitation of overburden and spoils	Yes	
8(B)	Rehabilitation of processing waste deposits and evaporation ponds (basic, salt-producing)		No
8©	Rehabilitation of processing waste deposits and evaporation ponds (acidic, metal-rich)		No
9	Rehabilitation of subsided areas		No
10	General surface rehabilitation, including grassing of all denuded areas	Yes	
11	River diversions		No
12	Fencing		No
13	Water management (Separating clean		No



	and dirty water, managing polluted water and managing the impact on groundwater)	
14	2 to 3 years of maintenance and aftercare	No

26.2.6 Unit rates for closure components

According to Table B.6 master and multiplication factors for applicable closure components.

closure con	•			
Component	Main description	Applicability of closure		
No.		components (Circle Yes or No)		
1	Dismantling of processing plant and related			
	structures (including overland conveyors and			
	power lines)			
2(A)	Demolition of steel buildings and structures			
2(B)	Demolition of reinforced concrete buildings			
	and structures			
3	Rehabilitation of access roads	49	1	
4(A)	Demolition and rehabilitation of electrified			
	railway			
4(B)	Demolition and rehabilitation of non-			
	electrified railway lines			
5	Demolition of housing and facilities			
6	Open rehabilitation including final voids and	284292	1	
	ramps			
7	Sealing of shafts, adits and inclines			
8(A)	Rehabilitation of overburden and spoils	189528	1	
8(B)	Rehabilitation of processing waste deposits			
	and evaporation ponds (basic, salt-			
	producing)			
8©	Rehabilitation of processing waste deposits			
	and evaporation ponds (acidic, metal-rich)			
9	Rehabilitation of subsided areas			
10	General surface rehabilitation, including	150138	1	
	grassing of all denuded areas			
11	River diversions			
12	Fencing			
13	Water management (Separating clean and			
	dirty water, managing polluted water and			
	managing the impact on groundwater)			
14	2 to 3 years of maintenance and aftercare			
-		l	I	



26.2.7 Determine weighting factors

According to Tables B.7 and B.8

Weighting factor 1: Nature of	1.1
terrain/accessibility	
Weighting factor 2: Proximity of urban	1.05
area where goods and service are to	
be supplied	

26.2.8 Calculation of closure costs

Table B.10 Template for level 2: "Rules-based" assessment of thequantum for financial provision (see attached calculation)

The amount that will be necessary for the rehabilitation of damages causedby the operation, both sudden closures during the normal operation of the project and at final, planned closure gives a sum total of **R 63 270.47 (see Appendix E)**



26.3 Confirm that this amount can be provided for from the operating expenditure

The amount of financial provision will be paid by Onele Construction and Cleaning (Pty) Ltd immediately after the Environmental Management Plan has been approved.

27. Specific information required by the competent authority

27.1 Compliance with the provision of section 24(4)a and b read with section 24(3) and 7 of the National Environmental Management Act(107 of 1998). The EIA report must include

27.1.1 Impact on the socio-economic conditions of any directly affected persons

There will be minimal impact on the socio-economic status of the persons directly affected as the prospecting phase consist of fairly marginal labour to complete the project. Potential negative impacts will be addressed in consultation with the I&APs to avoid violation of any person rights.

Visual exposure:

The prospecting area was identified to constitute the lowest possible visual impact on the surrounding environment. The surrounding areas have previously been disturbed by prospecting activities and surrounding mines in the area. The applicant should however ensure that housekeeping is managed to standard, as this will mitigate the visual impacts during the operational phase of the mine. Upon closure the site will be rehabilitated and sloped to insure that the visual impact on the aesthetic value of the area is kept to a minimum. The site will have a neat appearance and be kept in good condition at all times.

Air Quality:

The background air quality of the surrounding area is relatively good due to low industrial activity. Factors contributing to air pollution are the burning of veld and agriculture in the area. Given the surrounding extent of mostly covered areas, no extreme dust generation under windy conditions is experienced. Dust will be generated by the movement of machinery and vehicles. Dust suppression measures should be implemented to prevent excessive dust on site. Due to the remote setting



of the proposed prospecting area the potential impact of dust nuisance on the surrounding environment is deemed to be of low significance.

Noise:

The surrounding areas are characterised by an agricultural setting in which vehicles and farm equipment operate. The traffic on the roads surrounding the property contributes to the ambient noise of the area. The noise to be generated at the proposed site operation is expected to temporarily increase the noise levels of the area. Drilling, Loading and transportation of the material will generate noise daily. The significance of noise on the surrounding environment is therefore deemed to be of low significance. Mitigation measures should be implemented to ensure employees conduct them in an acceptable manner while on site in order to lessen the noise impact of the proposed activity on the surrounding environment.

Existing Infrastructure:

It is expected that the proposed processing activity will have a very low impact on the surrounding environment as activities will be contained within the boundaries of the site. The proposed footprint area will not require the building of any permanent structures. The proposed prospecting on the property will also reduce the amount of trucks delivering materials, from outside sources. This will have a direct positive impact on the traffic volumes of the surrounding roads and price of the commodity.

27.1.2 Impact on any national estate referred to in section 3(2) of the National Heritage Resource Act

Heritage sites within the proposed prospecting area are identified in consultation with the landowners and appropriate measures have been proposed to protect such sites from the impact arising from the project

27.1.3 Other matters required in terms of section 24(4) a and b of the Act

The report compiled together with the information includes proof of consultations, site visits pictures and minutes etc.

No alternatives sites where considered during the site visit. If drill sites are to be found unfeasible due to the natural environment, these drill sites will be relocated to a position possible with minimal impacts associated. However, the applicant considered two activity alternatives during the planning phase of this project:

1. Temporary Infrastructure (Preferred Alternative) vs Permanent Temporary Infrastructure:



a. The use of temporary Infrastructure will entail the use of machinery that is either track-based or can be removed without difficulty. Temporary Infrastructure to be used in the prospecting mining method will entail some temporary offices, storage facility and chemical toilet, with servicing of vehicles and equipment being done off-site at the existing workshop on the applicant's farm.

Positive Aspects: The positive aspects associated with the use of temporary infrastructure firstly enable the applicant to move the temporary infrastructure within the boundaries of the prospecting mining area as prospecting of the mineral progresses. Secondly the decommissioning phase is facilitated as the removal of temporary infrastructure from the prospecting mining area during the rehabilitation of the site is easy and highly effective. The use of permanent infrastructure will entail the construction of an office building with ablution facilities, and installation of a permanent vehicle service area.

i. The use of permanent Infrastructure will increase the impact of the proposed project on the environment as it will entail the establishment of more structures, lengthen the period required for rehabilitation as well as increase the rehabilitation amount as the permanent Infrastructure will either have to be decommissioned or be maintained after the closure of the site.

The construction of permanent Infrastructure at the site will also increase the visual impact of the proposed project on the surrounding environment and additional mitigation measures will have to be implemented to address the impact.

In the light of the above the use of temporary Infrastructure is deemed to be the most viable preferred alternative.

No-go Alternative:

The 'No Go' option for development was considered. However, this was adjudged to not be the best land-use option for the following reasons: The grazing value of the land is at present considered to be extremely low due to the high level of disturbance, resulting in the area being characterized by non-palatable grasses and low biomass. The no-go alternative entails no change to the status quo and is therefore a real alternative that must be considered. In the event that the no-go alternative is implemented it will prevent the prospecting of the study area.



Environmental Management Programme Report



BAR and EMPR for prospecting right on portion 6, 11 and part of portion 2 of farm Wolgevonden

28. Details of EAP

Details of the Environmental Assessment Practitioner has been included in **Part A** (section 1)

29. Description of the aspect of the activity

Description of the aspect of the activity has been included in Part A (section 1)

30. Composite Map

A Map containing all the required information regarding the proposed prospecting site. **See Appendix A**

31. Description of the impact management objectives including management statement

31.1 Determination of closure objectives

The closure objectives for the proposed prospecting activity include the following:

- Rehabilitation of the prospecting sites
- > Reduction of the visual impact of the prospecting sites
- > Information provision to the competent authority
- Submit monitoring results to the relevant competent authority

Prospecting activities are to be undertaken in a manner which facilitates site rehabilitation and the restoration of existing land capabilities. The primary objectives for rehabilitation includes:

a) The facilitation of the re-establishment of the land use and capability to as close as reasonably to the original conditions;

b) Removal of all infrastructure and material introduced to site

c) Removal of all wastes and their and their related disposal; and

d) And promotion of the rapid re-establishment of natural vegetation and the restoration of site ecology.

The disturbed areas shall be rehabilitated to ensure that:

The biodiversity habitat is encouraged by the new land use after the prospecting;



Future public health and safety are not compromised; The site is reversed to almost its original state; Environmental and resources are not subject to physical and chemical deterioration; The after-use of the site is beneficial and sustainable in the long term; Any adverse socio-economic impacts are minimized; and All socioeconomic benefits are maximized.

This will be done by complying with the conditions in the environmental management program below, and relevant statuary requirements. The contractor and employee will be made aware of their environmental responsibilities and will be empowered to executed the work program in compliance with the requirements of this EMPR.

The following closure objectives are proposed with regard to rehabilitation of the prospecting area:

On completion of operations, all structures or objects shall be dealt with in accordance with section 44 of the Mineral and Petroleum Resources Development Act, 2002 (Act 28 of 2002):

- Where sites have been rendered devoid of vegetation/grass or where soils have been compacted owing to traffic, the surface shall be scarified or ripped.
- The topsoil will be placed back as a growth medium and the sides of the excavation will be sloped with acceptable contours to prevent soil erosion.
- > No trees to be removed over areas where prospecting is required.
- > Rehabilitation will be conducted after the prospect drilling is complete.
- Rehabilitation will be ongoing and conform to 1.5 m2 being stripped of topsoil and 1.5 m2 being rehabilitated after the oversized and processed soil is worked back into the excavation. Thus there will only be 1.5 m2 of land open for rehabilitation in operational times.
- Fill and topsoil could be placed over the slopes to provide a suitable medium for the establishment of vegetation.
- > No waste will be permitted to be deposited in the excavations.
- If a reasonable assessment indicates that the re-establishment of vegetation is unacceptably slow, the Regional Manager may require that the soil be analysed and any deleterious effects on the soil arising from the prospecting mining operation be corrected and the area be seeded with a vegetation seed mix to his or her specification.



Photographs of the camp and office sites, before and during the prospecting mining operation and after rehabilitation, shall be taken at selected fixed points and kept on record for the information of the Regional Manager.

Prior to replacing the topsoil, the material that was removed from these areas will be replaced in the same order as it originally occurred.

All Temporary Infrastructures, equipment, plant, temporary housing and other items used during the prospecting mining period will be removed from the site.

Waste material of any description, including receptacles, scrap, rubble and tyres, will be removed entirely from the prospecting mining area and disposed of at a recognized landfill facility, proof of this removal will be kept on file at the applicant's office. It will not be permitted to be buried or burned on the site.

Weed / Alien clearing will be done in a sporadic manner during the life of the prospecting activities.

Species regarded as the National Environmental Biodiversity Act [NEMBA] (Act No. 10 of 2004) Alien and Invasive Species Regulation GNR 598 and 599 of 2014 Species regarded as need to be eradicated from the site on final closure. Final rehabilitation shall be completed within a period specified by the Regional Manager.

Final rehabilitation shall be completed within a period specified by the Regional Manager

31.2 Volume and rate of water use required

Water usage will be limited to the following activities

- > For drill bits to control overheating
- > Dust suppression for heavy vehicles

Rate will be determined during the operation depending on the source of water available.

31.3 Has a water use licence been applied for ?

Water use licence has not been applied for due to the fact that site specific drill points are still to be determined. Water will be brought to site every day for use on site. In addition, Diamond drilling does not require water, as the RC drilling works with air pressure. Potable water would be bought locally and supplied to site.



32. Impact to be mitigated in their respective phase

32.1 Measures to rehabilitate the environment affected by the undertaking of any listed activity

Table 32.1

Activities	Phase	Size and scale	Time period for implementatio n	Compliance with standards	Mitigation measures
DEMARCATION OF SITE	Operational	1325 Ha	Life of the activity	Degradation of the gravel access road: • NRTA, 1996 The gravel access road needs to be monitored for signs of degradation. Should any signs become apparent immediate rectification actions must be implemented.	maintain the serviceability of the road verge where the trucks approach or depart from the main road. Ensure directional floodlights are utilized that focus light on the necessary areas and

Establishment of the temporal infrastructure within the mining site	Operational	10Ha	Construction / Site Establishment phase Throughout operational and decommissioning phases		Portable toilets are to be emptied and cleaned regularly. Ensure reputable contractors are utilize for management of facilities. Portable toilets will be managed by a reputable contractor and inspected daily for any potential leaks. Water should not be released into the surrounding environment unless relevant permission obtained from DWS
				Land use zoning: • Kwa-Zulu Natal LUPA • Local Municipality: Land Use Planning Bylaws • The property is zoned for agriculture as primary use.	Visual Mitigation: • The site must have a neat appearance and be kept in good condition at all times. • The height of the stockpiles must be controlled to manage the visual impact on the surrounding environment. • Upon rehabilitation of the processing area all infrastructure must be removed and the area must be returned to its prior status. Screens will be considered if I&AP complaints are received. Directional lighting and soft lighting will be utilized to ensure that only areas required to be lit are lit. Waste generated on site should be recycled as far as possible and sold/given to interested contractors. Recyclable waste should not be stored on site for excessive periods to reduced risk of environmental contamination. Refuse bins will be placed around site to collect all non-recyclable waste for disposal at the municipality.
				Dust Handling: • NEM:AQA, 24 Regulation 6(1)	Dust Handling: • The liberation of dust into the surrounding environment must be effectively controlled by the use of, inter alia, water spraying and/or other dust-allaying agents. • During periods of high wind spells, the stockpiles must be dampened to control dust emission. • The site manager must ensure continuous assessment of all dust suppression equipment to confirm its effectiveness in addressing dust suppression. • Speed on the access roads must be limited to 40km/h to prevent the generation of excess dust. All contractors will enforce speed limits. • Gravel roads must be sprayed with water or an environmentally friendly dust-allaying agent that contains no PCB's (e.g. DAS products) if dust is generated above acceptable limits. Roads will be sprayed with water regularly, especially during times of high dust generation. Emission Handling: All vehicles will be regularly services to ensure

Noise Handling: NEM: AQA, 2004 Regulation 6(1) All project related vehicles must be in a road worthy condition in terms of the Road Transport Act, 1987 Management of weed- or invader plants: • NEMBA (Act No. 10 of 2004). • Alien and Invasive Species Regulation GNR 598 and 599 of 2014. Negative impact on biodiversity of the area (Site Alternative 1): • NEM:BA, 2004	staff conduct themselves in an acceptable manner while on site. No loud music may be permitted at the prospecting area. All project-associated vehicles must be equipped with silencers and maintained in a road worthy condition in terms of the Road Transport Act. Trucks, machinery and equipment will be regularly serviced to ensure acceptable noise levels are not exceeded. Point sources will be enclosed where possible. Silencers will be utilized where possible. Screens will be considered if I&AP complaints are received. Ensure permits are obtained to remove protected species. Relocate all protected species with aid of specialists. Only remove species in areas designated for activity and do not disturb surrounding areas. Plan activities carefully so that only vegetation that needs to be impacted is impacted. Incorporate herbaceous vegetation into soil stockpiles to maintain a seed bank. Limit activity to area of disturbance and revegetated impacted areas as soon as possible. Eradicate and control all alien invasive species on site. Rehabilitate and revegetated all areas where alien invasive species were removed. Management of weed- or invader plants: • A weed and invader plant management plan must be implemented at the site to ensure eradication of all listed invader plants in terms of the National Environmental Biodiversity Act [NEMBA] (Act No. 10 of 2004) Alien and Invasive Species on the habilitated areas. The following control methods can be used: o "The plants can be uprooted, felled or cut off and can be destroyed completely." o "The plants can be treated with an herbicide that is registered for use in connection therewith
Contamination of surface or groundwater due to	 an herbicide that is registered for use in connection therewith and in accordance with the directions for the use of such an herbicide." • The temporary topsoil stockpiles needs to be kept free of weeds Contamination of surface or groundwater due to hazardous spills not cleaned: • Regular vehicle maintenance may only take place

hazardous spills not cleaned: • NWA, 1998 • NEM: WA, 2008 • Every precaution must be taken to prevent contamination. The precautionary principal must apply.	present. All waste products must be disposed of in a 200 litter closed container/bin to be removed from the emergency service area to the formal workshop in order to ensure proper disposal. • Any effluents containing oil, grease or other industrial substances must be collected in a suitable receptacle and removed from the
Loss of Artefacts and Graves: National Heritage Resources Act No. 25 of 1999	activity should cease immediately, the area marked off and a
Negative impact on fauna that may enter the area: • NEM:BA, 2004 • Site management has to strive to eliminate the impact on fauna in the surrounding environment for the duration of the processing activities.	area. Consider the use of bird flappers and balls on the power lines to reduce risk of birds colliding with power lines. Relocate larger animals with the aid of specialists. Ensure relevant permits are in place. Utilize directional lighting and use yellow and orange lighting where possible to reduce impacts on insects. Waste generated on site should be recycled as far as possible and sold/ given to interested contractors. Recycled waste should not be stored on site for excessive periods to reduced risk of

				Not applicable as these are mobile and will be removed during rehabilitation and closure of the site	specifically advertise for Jobs nationally if skills are not available.
Stripping and Stockpiling of topsoil	Operational	10Ha	Throughout operational and decommissioning phases	Land use zoning: • Kwa-Zulu Natal LUPA • Local Municipality: Land Use Planning Bylaws • The property is zoned for agriculture as	surrounding environment. • Upon rehabilitation of the processing area all infrastructure must be removed and the area must be returned to its prior status. Screens will be considered if I&AP complaints are received. Directional lighting and soft

primary use.	are lit. screens will be considered if I&AP complains are received. Waste generated on site should be recycled as far as possible and sold/given to interested contractors. Recyclable waste should not be stored on site for excessive periods to reduced risk of environmental contamination. Refuse bins will be placed around site to collect all non-recyclable waste for disposal at the municipality.
Dust Handling: • NEM:AQA, 1 Regulation 6(1)	 Dust Handling: • The liberation of dust into the surrounding environment must be effectively controlled by the use of, inter alia, water spraying and/or other dust-allaying agents. • During periods of high wind spells, the stockpiles must be dampened to control dust emission. • The site manager must ensure continuous assessment of all dust suppression equipment to confirm its effectiveness in addressing dust suppression. • Speed on the access roads must be limited to 40km/h to prevent the generation of excess dust. All contractors will enforce speed limits. • Gravel roads must be sprayed with water or an environmentally friendly dust-allaying agent that contains no PCB's (e.g. DAS products) if dust is generated above acceptable limits. Roads will be sprayed with water regularly, especially during times of high dust generation. Emission Handling: All vehicles will be regularly services to
	ensure they are in proper working condition and to reduce risk of excessive emissions.
Noise Handling: NEM: AQA, 2004 Regulation 6(1) All project related vehicles must be in a road worthy condition in terms of the Road Transport Act, 1987	staff conduct themselves in an acceptable manner while on site. No loud music may be permitted at the processing area. All project-associated vehicles must be equipped with silencers and maintained in a road worthy condition in terms of the Road Transport Act. Trucks, machinery and equipment will be regularly serviced to ensure acceptable noise levels are not exceeded.
Management of weed- or invader plants: • NEMBA (Act	Relocate all protected species with aid of specialists. Only remove

No. 10 of 2004). • Alien and Invasive Species Regulation GNR 598 and 599 of 2014. Negative impact on biodiversity of the area (Site Alternative 1): • NEM:BA, 2004	vegetation into soil stockpiles to maintain a seed bank. Limit activity to area of disturbance and revegetated impacted areas as soon as possible. Eradicate and control all alien invasive species on site. Rehabilitate and revegetated all areas where alien
Loss of Artefacts and Graves: National Heritage Resources Act No. 25 of 1999	
Contamination of surface or groundwater due to hazardous spills not cleaned:	Truck, machinery and equipment will be regularly serviced to reduce risk of leaks. Any leakages should be reported and treated immediately in a reputable manner. For large spills Hazmat will called in. All leaks will be cleaned up immediately using an absorbent material. Rigs will be regularly serviced to reduce risk of leaks. Pans will be placed under potential leak sites. Any leakages should be reported and treated as per the emergency response plan. Utilize water on site responsibly. Ensure all pipelines and water containment facilities are adequately sealed to prevent leaks. Waste generated on site should be recycled as far as possible and sold/given to interested contractors. Recyclable waste should not be stored on site for excessive

			periods to reduced risk of environmental contamination. Refuse bins will be placed around site to collect all non-recyclable waste for disposal at the municipality. All hydrocarbons will be stored in mobile bunded containers fitted with taps. Bunded area will have adequate capacity to capacity to contain leaks. Large leaks will be cleared by reputable oil recycling company.
Drilling of prospecting boreholes		Land use zoning: • Kwa-Zulu Natal LUPA • Local Municipality: Land Use Planning Bylaws • The property is zoned for agriculture as primary use.	must be controlled to manage the visual impact on the surrounding environment. • Upon rehabilitation of the processing area all infrastructure must be removed and the area must be returned to its prior status. Screens will be considered if
		Dust Handling: • NEM:AQA, 24 Regulation 6(1)	Dust Handling: • The liberation of dust into the surrounding environment must be effectively controlled by the use of, inter alia, water spraying and/or other dust-allaying agents. • During periods of high wind spells, the stockpiles must be dampened to control dust emission. • The site manager must ensure continuous assessment of all dust suppression equipment to confirm its effectiveness in addressing dust suppression. • Speed on the access roads must be limited to 40km/h to prevent the

	generation of excess dust. All contractors will enforce speed limits. • Gravel roads must be sprayed with water or an environmentally friendly dust-allaying agent that contains no PCB's (e.g. DAS products) if dust is generated above acceptable limits. Roads will be sprayed with water regularly, especially during times of high dust generation.
Noise Handling: NEM: AQA, 2004 Regulation 6(1) All project related vehicles must be in a road worthy condition in terms of the Road Transport Act, 1987	drilling alternatives will be considered to reduce noise and associated vibrations
Contamination of surface or groundwater due to hazardous spills not cleaned:	immediately in a reputable manner. For large spills Hazmat will
The Occupational Health and safety act in conjunction with the Mine Health and	may be impacted for photographic evidence prior to any drilling Ensure procedures in place to compensate for damage. Ensure

Safety act as mitigation measure. • MHSA, 1996 • OHSA, 1993	relevant signs and warnings and fenced off.
Negative impact on fauna that may enter the area: • NEM: BA, 2004 • Site management has to strive to eliminate the impact on fauna in the surrounding environment for the duration of the processing activities.	area. Consider the use of bird flappers and balls on the power lines to reduce risk of birds colliding with power lines. Relocate larger animals with the aid of specialists. Ensure relevant permits are in place. Utilize directional lighting and use yellow and orange lighting where possible to reduce impacts on insects. Waste generated on site should be recycled as far as possible and sold/ given to interested contractors. Recycled waste should not be stored on site for excessive periods to reduced risk of
Management of weed- or invader plants: • NEMBA (Act No. 10 of 2004). • Alien and Invasive Species Regulation GNR 598 and 599 of 2014. Negative impact on biodiversity of the area (Site Alternative 1): • NEM:BA, 2004	Relocate all protected species with aid of specialists. Only remove species in areas designated for activity and do not disturb surrounding areas. Plan activities carefully so that only vegetation that needs to be impacted is impacted. Incorporate herbaceous vegetation into soil stockpiles to maintain a seed bank. Limit activity to area of disturbance and revegetated impacted areas as soon as possible. Eradicate and control all alien invasive species on site. Rehabilitate and revegetated all areas where alien

					can be used: o "The plants can be uprooted, felled or cut off and can be destroyed completely." o "The plants can be treated with an herbicide that is registered for use in connection therewith and in accordance with the directions for the use of such an herbicide." • The temporary topsoil stockpiles needs to be kept free of weeds.
Rehabilitation	Decommission ing phase	10Ha	Throughout decommissioning phase	Management of weed- or invader plants: • NEMBA (Act No. 10 of 2004). • Alien and Invasive Species Regulation GNR 598 and 599 of 2014. Negative impact on biodiversity of the area (Site Alternative 1):	
				• NEM:BA, 2004 NWA, 1998	Monitor area for erosion and pooling and rehabilitate if necessary. Continue with Surface water monitoring. Ensure water management facilities are operating adequately. Clean out silt build up over dry season.
				The Occupational Health and safety act in conjunction with the Mine Health and Safety act as mitigation measure. • MHSA, 1996 • OHSA, 1993	Ensure that all stuff are made aware of all working conditions on site Inform staff, contractors and visitors to not harm fauna in the area.
				Negative impact on fauna that may enter	Conduct annual surveys to monitor faunal biodiversity.

the area: • NEM:BA, 2004 • Site management has to strive to eliminate the impact on fauna in the surrounding environment for the duration of the processing activities.
Keep mining in footprint. Excavation areas will be sloped during rehabilitation to even out depressions. Monitor, especially after first heavy rain falls to ensure adequate surface water drainage
Land use zoning: • Kwa-Zulu Natal LUPA • Local Municipality: Land Use Planning Bylaws • The property is zoned for agriculture as primary use. The site must have a neat appearance and be kept in good condition at all times. • The height of the stockpiles must be controlled to manage the visual impact on the surrounding environment. • Upon rehabilitation of the processing area all infrastructure must be removed and the area must be returned to its prior status. Screens will be considered if I&AP complaints are received. Directional lighting and soft lighting will be utilized to ensure that only areas required to be lit are lit. screens will be considered if I&AP complains are received. Waste generated on site should be recycled as far as possible and sold/given to interested contractors. Recyclable waste should not be stored on site for excessive periods to reduced risk of environmental contamination. Refuse bins will be placed around site to collect all non-recyclable waste for disposal at the municipality.
• Every precaution must be taken to prevent contamination. The precautionary principal must apply

33. Impact management outcomes and actions

Table 33.1

Activity	Potential Impact	Aspects Affected	Phase	Mitigation type	Compliance
Column 1	Column 2	Column 3	Column 4		
Site Visit done by EAP	Emissions	Air Quality	Establishment phase	Emissions	Dust Handling: • NEM:AQA, 2004 Regulation 6(1)
	Fugitive dust generation	Air Quality	Establishment Phase	Dust suppression	Dust Handling: • NEM:AQA, 2004 Regulation 6(1)
	Potential disruption to grave sites	Archaeological and Cultural Resources	Establishment Phase	Survey area before site clearance	Loss of Artefacts and Graves: National Heritage Resources Act No. 25 of 1999
	Loss of fauna and flora species	Fauna and Flora	Establishment Phase	Implementation of fauna protection measures	Negative impact on fauna that may enter the area: • NEM:BA, 2004 • Site management has to strive to eliminate the impact on fauna in the surrounding environment for the duration of the processing activities.
	Sedimentation of	Wetlands	Establishment Phase		

wetlands				
Potential compaction of soils in neighbouring areas. Potential contamination through littering. Potential for loss of soil & damage to soil characteristics. Initial increased potential for loss of soils and soil erosion. Potential hydrocarbon contamination	Soil	Establishment phase	Storm water management Site Management Soil Management	Loss of topsoil due to incorrect storm water management: • NEMA, 1998 • NWA, 1998 • NEMBA, 2004 • GNR 598 and 599 of 2014 • The replacement of the topsoil is of utmost importance to ensure the effective future use of the area for agricultural purposes. Loss of soil due to un- vegetated areas: • NEMBA (Act No. 10 of 2004). • NEMA, 1998 Bare areas need to be re- vegetation to prevent soil erosion.
If the infrastructure is established within the boundaries of the approved mining area, no impact could be identified.	N/A	Establishment phase	N/A	Not applicable as these are mobile and will be removed during rehabilitation and closure of the site.

Stripping and Stockpile of Topsoil	Deterioration in visual aesthetics of the area	The visual impact may affect the aesthetics of the landscape.	Operational	Implementation of proper housekeeping	 Kwa-Zulu Natal LUPA • Local Municipality: Land Use Planning Bylaws The property is zoned for agriculture as primary use
	Dust nuisance caused by the disturbance of soil, Emissions caused by vehicles and equipment	Emissions will be contained within the property boundaries and will therefore affect only the landowner		Dust suppression and Emission	Dust Handling: • NEM:AQA, 2004 Regulation 6(1)
	Sedimentation and contamination of surface water resources	Surface water	Establishment Phase , Operational Phase	Surface water Management Implement storm water control measures. Measures will be implemented as subscribed by DWS.	NWA, 1998
	Groundwater	Groundwater	Establishment Phase	Proper site management.	Contamination of surface or

contamination				groundwater due to hazardous spills not cleaned:
Noise generation	The noise impact should be contained within the boundaries of the property, and will represent the current noise levels of the farm.	Establishment Phase, Decommissioning Phase	Noise control measures	Noise Handling: NEM: AQA, 2004 Regulation 6(1) All project related vehicles must be in a road worthy condition in terms of the Road Transport Act, 1987
Loss of biodiversity. Potential damage to vegetation in neighbouring areas. Alien invasive encroachment	Flora	Operational phase	Implementation of weed control and weed/invader plant management plan Management of buffer areas and demarcation of work areas. Modify: Consider use of a less sensitive area	Management of weed- or invader plants: • NEMBA (Act No. 10 of 2004). • Alien and Invasive Species Regulation GNR 598 and 599 of 2014. Negative impact on biodiversity of the area (Site Alternative 1): • NEM:BA, 2004
Soil contamination and degradation	Soil	Operational Phase, Decommissioning Phase	Site Management Soil Management	• The replacement of the topsoil is of utmost importance to ensure the effective future use of the area for agricultural purposes. Loss of soil due to un- vegetated areas: • NEMBA (Act No. 10 of 2004). • NEMA, 1998 Bare areas need to be re-vegetation to prevent soil

	Veldt fire might	Land use	Operational	Fire	• Every precaution must be taken to
	seriously impact on				prevent contamination. The
	surrounding land-				precautionary principal must apply.
	use				
	(livestock/irrigation				
	of neighbouring				
	farmers).				
	Degrading of				
	grazing potential				
	for livestock				
	farming				
Drilling of	Alternation of	Topography and Visual	Operational Phase	Implementation of proper	Land use zoning: • Kwa-Zulu Natal LUPA
Prospecting	visual environment	Environment		housekeeping	Local Municipality: Land Use Planning
Boreholes					Bylaws • The property is zoned for agriculture as primary use
	Health and Safety	The Unsafe working	Operational	Implementation of safety	The Occupational Health and safety act
	Risk by Drilling	conditions should only		control measures	in conjunction with the Mine Health and
	Activities. Potential	impact the applicant.			Safety act as mitigation measure. •
	danger to	Safety measures will be			MHSA, 1996 • OHSA, 1993
	surrounding	implemented			
	communities				
	Noise nuisance	The noise impact	Operational	Noise Control Measures	Noise Handling: NEM: AQA, 2004
	generated by	should be contained			Regulation 6(1) All project related
	drilling equipment	within the boundaries			vehicles must be in a road worthy
		of the property, and			condition in terms of the Road

	will represent the current noise levels of the farm.			Transport Act, 1987
Soil compact	cion Soils	Operational Phase	Site Management Soil Management	• The replacement of the topsoil is of utmost importance to ensure the effective future use of the area for agricultural purposes. Loss of soil due to un- vegetated areas: • NEMBA (Act No. 10 of 2004). • NEMA, 1998 Bare areas need to be re-vegetation to prevent soil erosion.
Sedimentation surface wate resources		Operational Phase	Surface water Management Implement storm water control measures. Measures will be implemented as subscribed by DWS	NWA, 1998
Elusive dust generation fr drilling and excavation	Air Quality rom	Decommissioning Phase	Dust suppression	Dust Handling: • NEM:AQA, 2004 Regulation 6(1)

34.1 Determination of the amount of financial provision

34.1.1 Alignment of rehabilitation with the closure objectives

(Describe and ensure that the rehabilitation plan is compatible with the closure objectives determined in accordance with the baseline study as prescribed).

The following closure objectives will be applicable for rehabilitation:

- Remove all temporary infrastructure and waste from the site as per the requirements of this EMPR and of the Provincial Department of Mineral Regulation;
- Demolish / rehabilitate all roads with no post -prospecting use potential;
- Clear all carbonaceous material from site;
- Clear boulders form site;
- Remove all waste from site;
- Any wetlands in the area should not be compromised or destructed;
- Future public health and safety are not compromised;
- Ensure that no threat to surface and underground water quality remains;
- Ensure that all permanent changes in topography are sustainable and do not cause erosion or the damming up of runoff;
- Shape and contour all disturbed areas in compliance with the EMPR;
- The stockpiled topsoil will be spread over the disturbed area to a depth of at least 500 mm;
- Make safe any dangerous excavations or subsidence on the surface;
- Rehabilitate all disturbed areas in compliance with the EMPR and of the Provincial Department of Mineral Regulation;
- Ensure that all rehabilitated areas are safe, stable and self-sustaining in terms of vegetation;
- Control of weeds and alien invasive plant species is an important aspect after topsoil replacement and seeding has been done in an area;
- The applicant will comply with the minimum closure objectives as prescribed by DMR;
- Any adverse socio-economic impacts are minimised; and
- All socio-economic benefits are maximised.
- Land disturbed will be rehabilitated to a stable and permanent form suitable for subsequent land use. The final land use will be agriculture, forestry or



subsistence farming, depending on where the prospecting site is located within the project area.

- There will be no adverse environmental effect outside the disturbed area and the affected area will be shaped to ensure effective drainage.
- The disturbed area will not require greater maintenance than that in or on surrounding land after closure.
- It is required that all exploration holes be re- habilitated, which is conducted on an ongoing basis.
- Boreholes sunk in agricultural lands will have the casings removed, or cut to a minimum depth of 2m below surface, then a plug inserted at a minimum of 5m below surface and filled with concrete to 2m below surface.
- The remainder of the hole will be filled with top soil.
- Boreholes outside agricultural lands will be rehabilitated similarly and marked with a concrete beacon.

34.1.2 Confirm specifically that the environmental objectives in relation to closure have been consulted with the landowners

The landowners together with the I&APs have been consulted with regard to the closure objectives as they initially requested the closure objectives before allowing access to the proposed site, which will be provided to them on request.

34.1.3 Provide a rehabilitation plan that describes and shows the aerial extent of the main mining activities

The prospecting sites will be rehabilitated immediately following the commencement of the drilling activities. Upon closure of the prospecting activity all infrastructure will be removed. The compacted areas will be ripped and levelled upon which the topsoil will be replaced. No permanent structures will remain upon closure of the site. The rehabilitation plan shall entail removal of all generated waste, infrastructures and materials, re-vegetation of disturbed and cleared areas, rehabilitation of access roads, ensuring the growth of the existing grasses and plants species and cleaning of spillages etc. The rehabilitation process is summarised as follows:

- > The drill rig and core will be removed from site
- The sumps will be pumped empty and the oil and sludge disposed of at a registered disposal facility
- The waste water will be removed from site and treated at a registered water treatment facility;

- > All waste will be removed from site and disposed of accordingly;
- The sump liner will be removed and reused at another site, following the inspecting of the liner, or disposed of at a registered disposal facility;
- > The sumps will be backfilled and levels;
- > The site will be levelled and ripped to ensure there is no compaction.
- \succ The topsoil will be spread over the site and the site vegetated with indigenous

vegetation; and;

> The site will be monitored for the success of the rehabilitation;

34.1.4 Explain why the rehabilitation is compatible with the closure objectives

The rehabilitation plan has been compiled in support of the primary closure objective which is to rehabilitate the prospecting sites to their natural or predetermined state, or to land use that conforms to the generally accepted principles of sustainable development through restoration, remediation, rehabilitation and stabilisation remediation of the impact land to a post-mining land use capable of supporting grazing activities.

Rehabilitation will be ongoing and conform to 1.5 m2 being stripped of topsoil and 1.5 m2 being rehabilitated after the oversized and processed soil is worked back into the excavation. Thus there will only be 1.5 m2 of land open for rehabilitation in operational times. One excavator will be used to excavate the alluvial soil. Fill and topsoil could be placed over the slopes to provide a suitable medium for the establishment of vegetation. No waste will be permitted to be deposited in the excavations. On completion of operations, all structures or objects shall be dealt with in accordance with section 44 of the Mineral and Petroleum Resources Development Act, 2002 (Act 28 of 2002):

- Where sites have been rendered devoid of vegetation/grass or where soils have been compacted owing to traffic, the surface shall be scarified or ripped.
- The topsoil will be placed back as a growth medium and the sides of the excavation will be sloped with acceptable contours to prevent soil erosion.
- The site shall be seeded with a vegetation seed mix adapted to reflect the local indigenous flora.
- Photographs of the camp and office sites, before and during the prospecting mining operation and after rehabilitation, shall be taken at selected fixed points and kept on record for the information of the Regional Manager.



• Prior to replacing the topsoil, the material that was removed from these areas will be replaced in the same order as it originally occurred.

Final rehabilitation:

- Rehabilitation of the surface area shall entail landscaping, levelling, top dressing, land preparation, seeding and maintenance, and weed / alien clearing.
- All Temporary Infrastructures, equipment, plant, temporary housing and other items used during the prospecting mining period will be removed from the site.
- Waste material of any description, including receptacles, scrap, rubble and tyres, will be removed entirely from the prospecting mining area and disposed of at a recognized landfill facility, proof of this removal will be kept on file at the applicant's office. It will not be permitted to be buried or burned on the site.
- Weed / Alien clearing will be done in a sporadic manner during the life of the prospecting activities.
- Species regarded as the National Environmental Biodiversity Act [NEMBA] (Act No. 10 of 2004) Alien and Invasive Species Regulation GNR 598 and 599 of 2014 Species regarded as need to be eradicated from the site on final closure.
- Final rehabilitation shall be completed within a period specified by the Regional Manager.

34.1.5 Calculate and state the quantum of the financial provision required to manage and rehabilitate the environment in accordance with the applicable guidelines

Quantum calculations

CLASS OF VALUE

(Provide a calculation of the quantum of the financial provision required to manage and rehabilitate the environment, in accordance with the guideline prescribed in terms of regulation54 (1) in respect of each of the phases referred to)

The Guidelines as prescribed by the Department indicates that a rate per hectare is required in terms of the class of mine (C class) as well as the environmental sensitivity of the mine.

In terms of the area where the prospecting will be taking place, the land can be classified as:

- Biophysical: Low Medium
- Social: Medium
- Economic: Medium

In accordance with the above, the rate per hectare is therefore prescribed as indicated.

Table 35.1: Environmenta	al sensitivity of mine area
--------------------------	-----------------------------

	Low	Medium	High
Rate per hectare to determine the quantum (rands)	200 0	500 0	800 0
Minimum amount	10 000.00		

Provision to be made

The calculation of financial as stated above is based on the exploration to be conducted as part of the exploration work programme. The exploration will be conducted with a phased approach. After the desktop study and geological analysis of phase 1 of the exploration work programme, one borehole will be drilled. Upon notice of successful results from the drilling of the first borehole, we will make the decision to commence with the rest of the exploration work programme. The EMP as well as the financial provision for the rehabilitation of the Project area will be adjusted accordingly.

Exploration work programme will commence with Phase 1 which does not involve drilling or any other invasive exploration activities. There will be significantly less requirements for rehabilitation in the first year of the exploration programme, and financial provision that should be made is there less. It is recommended that the financial provision to cover the first year of exploration be set out at R10 000.

34.1.6 Confirm that the financial provision will be provided as determined

The amount of financial provision will be paid by Onele Construction and Cleaning (Pty) Ltd immediately after the BAR and Environmental Management Plan has been approved.

Mechanisms for monitoring compliance with and performance assessment against the environmental management programme and reporting 34.1.7 Monitoring of Impact Management Actions

List of Identified Impacts Requiring Monitoring Programmes

BAR and EMPR for prospecting right on portion 6, 11 and part of portion 2 of farm Wolgewonden 93

The identified impacts that require monitoring programmes includes the following:

- > Site clearing and establishment:
- Removal of vegetation; and
- ➢ Soil erosion.
- > Drilling:
- Soil erosion;
- Dust and noise;
- ➢ Water generated; and
- Groundwater levels and quality.
- Heritage landscape;
- Hydrocarbon spillages;
- Domestic waste; and Fires.
- > Wetlands, pans and dams will be avoided during the prospecting activities

Mechanisms for monitoring compliance with and performance assessment against the environmental management programme and reporting thereon, including

- Monitoring of Impact Management Actions
- Monitoring and reporting frequency
- Responsible persons
- Time period for implementing impact management actions
- Mechanisms for monitoring compliance

Activity	Impacts requiring monitoring programme	Functional requirements for monitoring	Roles and Responsibilities	Monitoring and Reporting frequency and time periods for implementing impact management impact
Prospecting: Closure and Rehabilitation Phase	Successful rehabilitation of impacted area	Follow-up site inspection of rehabilitated prospecting areas to be conducted until the applicable areas have been successfully revegetated or cultivated by the landowner (whichever comes first)	Prospect manager to keep 6 monthly photographic record of rehabilitated sites until closure certificate have been obtained. Independent environmental consultant or specialist to conduct follow-up site inspection during closure and decommissioning and provide additional rehabilitation recommendations if required.	Management and maintenance is expected to continue until the landowner cultivates the areas impacted by prospecting or after the closure certificate is issued (whichever comes first). Maintenance will be focused on erosion prevention and removal of weed and alien vegetation species on the prospecting area. In terms of monitoring the EMP requirements states that six monthly photographic records of all rehabilitated sites must be kept by the Prospect Manager ("PM") until the Closure Certificate have been obtained. Currently all sites have been rehabilitated by means of infilling excavated materials, replacing excavated topsoil and shaping the impacted area according to surrounding contours. No signs of erosion or depressions are currently visible at the rehabilitated sites, but not all sites have been replanted/ revegetated with pastures as yet and therefore erosion might still occur after heavy rains. It is therefore recommended that the rehabilitated sites be revisited for a follow-up inspection by an external environmental consultant or specialist and if signs of erosion or alien/weed encroachment are visible at the sites suitable recommendations for alien/weed

		eradication, soil stabilising and preventative measures must be provided and implemented. Additional follow-up inspections may also be required/ recommended. Reports should be made available to the Competent Authority if
		required in the form of a follow-up rehabilitation performance report.





35.Indicate the frequency of the submission of the performance assessment/environmental audit report

A performance assessment report for the Project will be submitted on an annual basis to the DMR during proposed prospecting phase and on a two yearly basis during operation.

36. Environmental Awareness Plan

36.1 Employee communication process

(Describe how the applicant intends to inform his or her employees of any environmental risk which may result from their work).

The purpose of this section is to outline the methodology that will be used to educate the mine's employees and contractors of any environmental risks associated with their work and the manner in which these risks must be dealt with so as to avoid pollution and minimize the degradation of the environment. Once prospecting of the proposed area starts, a copy of the Basic Assessment Report and Environmental Management Programme report will be handed to the site manager during the site establishment meeting. Issues such as topsoil handling, site clearance, fire principals and hazardous waste handling will be discussed. An induction meeting will be held with all the site workers to inform them of the Basic Rules of Conduct with regard to the environment. The operations manager must ensure that he/she understands the EMPR document and its requirement and commitments. An Environmental Control Officer needs to check compliance of the prospecting activities to the management programmes described in the EMPR.

Training Needs

A training needs analysis will be performed through all levels of the organization including those within the administration, plant and prospecting worker sectors. Each of the categories / levels of the organization have different responsibilities and roles, accordingly different knowledge requirements are applicable. After the training needs have been identified, it is the responsibility of the SHE Office to ensure that personnel attend the relevant identified training. Training will also address the specific measures and actions as listed in the EMPR. This Environmental Awareness Plan (EAP) is intended to supplement the Safety, Health and Environmental (SHE) training and awareness requirements. Issues such as topsoil handling, site clearance, fire principals and waste handling will be discussed with the manager to ensure that he understands the goals as set out in the EMPR. An



induction meeting will also be held with all the site workers to inform them of the basic steps towards environmental awareness with regard to the environment.

Specialized Skills

The Training Department in conjunction with the SHE Officer are responsible for ensuring job specific training for personnel performing tasks, which can cause significant environmental and social impacts (e.g. receipt of bulk hazardous chemicals/fuel, hazardous materials handling, responding to emergency situations etc.). The Prospecting Right Manager with the assistance of the SHE Officer must identify relevant personnel and training courses. On the job training is an essential tool in environmental awareness. Employees must be given details of the expected environmental issues and concerns specifically related to their occupation. Employees must be trained on how to respond if an environmental problem or source of environmental pollution arises.

The training will be on-going, and all new employees will be provided with the same standard of training as existing employees. Review of Training Material Effectiveness of the environmental management training will be done by the management through task observations and during internal and external audits. All training material for presentation to personnel and contractors will be reviewed annually to ensure consistency with organizational requirements and best practice guidelines. In addition to this, annual monitoring reports, audit results and all incident reports will be reviewed, any short comings and non-compliancy will be highlighted and management measures incorporated or improved upon within the training material. Records from the implementation of this EAP will be kept and controlled in accordance with the SHE Management System Control of Records Procedure, which is required to be implemented so as to provide evidence of conformity and effective operation of the relevant requirements of the SHE management system.

(2) Manner in which risk will be dealt with in order to avoid pollution or the degradation of the environment. The operations manager must ensure that he/she understands the EMPR document and its requirement and commitments before any prospecting takes place. An Environmental Control Officer needs to check compliance of the prospecting activity to the management programmes described in the EMPR.

EMERGENCY RESPONSE PLAN AND PROCEDURES

As part of its management tools, a mine must have an Emergency Response Plan. These plans will be disseminated to all employees and contractors in the event of an



emergency. In the case of a medical accident or problem, the mine has first aid kits available at various points and an emergency room. A First Aid officer will be on duty at all times. In the event of an emergency the checklist of emergency response units must be consulted and the relevant units notified. Communication is vital in an emergency and thus communication devices, such as mobile phones, two-way radios, pagers or telephones, must be placed around the mine. Should the emergency have the potential to affect the surrounding communities, they will be alerted via alarm signals or contacted in person.

Emergency services will be sourced from the nearest main town, wherever possible. Contact details for the emergency services and local authorities will be displayed on site and made available to all employees and contractors.

36.2 **Description of solutions to risks**

(Describe the manner in which the risk must be dealt with in order to avoid pollution or degradation of the environment)

Risk	Cause	Controls / Mitigation
Veld fires	Smoking and discarding matches in the field	Maintain visual awareness of surroundings; smoking only in designated areas; keep a fire extinguisher on Site
Property damage	Reckless driving; driving over bushes and shrubs; driving over	Follow existing roads and / or tracks; maintain visual
Damage to field equipment and tools	Vehicles getting stuck in loose sands	Follow existing roads and / or tracks; maintain visual
Stock / agricultural produce theft / hunting by employees	Trespassing of employees onto agricultural land	Staff will not live on site, will be supervised at all times

The table 8-1 overleaf shows general prospecting activity risk table

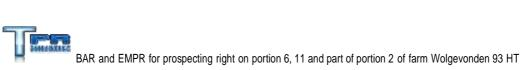


Table 37.1: General prospecting activity risks table

Erosion of site	Trampling by employees and vehicles	Personnel will be restricted to 25 metre radius of each borehole, away from gullies, wetlands and river banks
Damage to vegetation	Off-road driving to borehole sites	Where off-road driving is necessary, attempts to follow fence lines and animal tracks will be made at every possible opportunity
Erosion of existing roads	More frequent use of roads	Speed limits of 40km/h will be maintained at all times by vehicles, dust suppression monthly
Noise disturbance to residents and indigenous fauna	Drilling operations and vehicle traffic	Drilling times will be minimised and kept to working hours when residents are at work / school (away from sites)

37. Specific information required by the competent authority

The financial provision for the environmental rehabilitation and closure requirements of Mining operations is governed by National Environmental Management Act, 1998, Act 107 of 1998), as amended, (NEMA) which provides in Section 24P that the holder of a mining right must make financial provision for rehabilitation of negative environmental impacts. The financial provision will be reviewed annually.

38. Undertaking

The EAP herewith confirms

- > The correctness of the information provided in the reports
- > The inclusion of comments and inputs from stakeholders and I&APs ;
- The inclusion of inputs and recommendations from the specialist reports where
- relevant; and
- The acceptability of the Project in relation to the finding of the assessment and level of mitigation proposed.



Signature of the Environmental Assessment Practitioner:

Ms. Pheladi Mphahlele (EAPASA member)

Name of Company: TPR Mining Resources (Pty) Ltd

29 September 2023

Date: _____

38.1 The following Appendixes are attached

- > Appendix A- Site Map
- > Appendix B- Photographs
- > Appendix C-Facility illustrations
- > Appendix D- Consultation Report
- > Appendix E- Quantum Calculation
- > Appendix F- Screening Tool Report
- > Appendix H- Other information