AVIFAUNAL IMPACT ASSESSMENT AND AVIFAUNAL COMPLIANCE STATEMENT

Mercury PV Cluster (Northern PV farms) near Viljoenskroon, Free State



April 2022

AFRIMAGE Photography (Pty) Ltd t/a:

Chris van Rooyen Consulting

VAT#: 4580238113

email: vanrooyen.chris@gmail.com Tel: +27 (0)82 4549570 cell

EXECUTIVE SUMMARY

Landscape Dynamics was appointed by Mulilo Renewable Power (Pty) Ltd to manage the Environmental Impact Assessment (EIA) process for the proposed Mercury Photovoltaic (PV) Solar Energy Cluster and associated grid connections. The assessment area for the proposed PV Solar farms and grid connections is situated north and south of the R76 close to the town of Viljoenskroon in the Free State Province. It falls within the jurisdiction of the Moqhaka Local Municipality in the Fezile Dabi District Municipality. The cluster will consist of the following facilities:

Project	Project Area	Authorisation	
	ha	MW	
Hormah Solar PV1	227	Up to 120	
Kleinfontein Solar PV1	354	Up to 120	
Vlakfontein Solar PV1	211	Up to 100	
Zaaiplaats Solar PV1	356	Up to 120	
Ratpan Solar PV1	291	Up to 80	

This report serves as the Compliance Statement for the Northern PV Farms:

- Zaaiplaats Solar PV1
- Kleinfontein Solar PV1
- Vlakfontein Solar PV1

AVIFAUNA

A total of 246 species could potentially occur within the broader area where the total assessment area is located (see Appendix B). Of these, 91 are classified as priority species. Of the 91 priority species, 51have a medium to high probability of occurring in the total assessment area. Of the 51 priority species with a medium to high probability of occurrence, 22 were recorded during site surveys. **No species of conservation concern (SCC) were recorded during site surveys**.

POTENTIAL IMPACTS

The following impacts have been identified relative to avifauna:

Construction Phase

 Displacement due to disturbance and habitat transformation associated with the construction of the solar PV facility and associated infrastructure.

Operational Phase

- Collisions with the solar panels.
- Entrapment in perimeter fences.

Decommissioning Phase

 Displacement due to disturbance associated with the decommissioning of the solar PV facility and associated infrastructure.

ENVIRONMENTAL SENSITIVITIES

The study area and immediate environment is classified as **Low to Medium** sensitivity for terrestrial animals according to the Terrestrial Animal Species Theme from the DFFE Screening Tool (see Figure 6). The medium sensitivity classification is not linked to avifauna. The total assessment area contains no confirmed habitat for species of conservation concern (SCC) as defined in the Protocol for the specialist assessment and minimum report content requirements for environmental impacts on terrestrial animal species (Government Gazette No 43855, 30 October 2020, namely listed on the IUCN Red List of Threatened Species or South Africa's National Red List website as Critically Endangered, Endangered or Vulnerable. The absence of SCC was confirmed during the site surveys. Based on these criteria, the study area is correctly classified as **Low** sensitivity for avifauna.

The following avifaunal sensitivities were identified at the total assessment area:

Wetlands and pans: The total assessment area contains two drainage lines with associated wetlands, and a pan. Wetlands are important refuges for a number of priority species, including the Marsh Owl that often breeds in the tall rank grassland around wetlands. The wetlands and the pan must be buffered with a 50m solar panel exclusion zone to prevent the disturbance of wetland birds during the construction period, and to allow free access to the wetland for birds commuting to and from the wetland.

IMPACT RATINGS

Vlakfontein PV1			
Environmental	Issues	Significance rating prior	Significance rating post
parameter		to mitigation	mitigation
	Displacement of priority species	Moderate	Low
	due to disturbance and habitat		
	destruction associated with		
	construction of the PV facility		
	and associated infrastructure.		
	Mortality of priority species due	Low	Low
	to collisions with solar panels		
	Entrapment of birds in the	Moderate	Low
Avifauna	perimeter fence	Madazeta	1
Aviiaulia	Displacement of priority species due to disturbance associated	Moderate	Low
	with decommissioning of the PV		
	plant and associated		
	infrastructure.		
	n ac.i. ac.a. c.		
Zaaiplaats PV1			
Environmental	Issues	Significance rating prior	Significance rating post
parameter		to mitigation	mitigation
	Displacement of priority species	High	Moderate
	due to disturbance and habitat		
	destruction associated with		
	construction of the PV facility		
	and associated infrastructure.		
	Mortality of priority species due	Low	Low
	to collisions with solar panels		
	Entrapment of birds in the	Moderate	Low
	perimeter fence		

Avifauna	Displacement of priority species	Moderate	Low
	due to disturbance associated		
	with decommissioning of the PV		
	plant and associated		
	infrastructure.		

Kleinfontein PV	1		
Environmental	Issues	Significance rating prior	Significance rating post
parameter		to mitigation	mitigation
	Displacement of priority species	Moderate	Low
	due to disturbance and habitat		
	destruction associated with		
	construction of the PV facility		
	and associated infrastructure.		
	Mortality of priority species due	Low	Low
	to collisions with solar panels		
	Entrapment of birds in the	Moderate	Low
	perimeter fence		
Avifauna	Displacement of priority species	Moderate	Low
	due to disturbance associated		
	with decommissioning of the PV		
	plant and associated		
	infrastructure.		

MANAGEMENT ACTIONS

The following management actions have been proposed in this assessment for the Northern PV Farms:

Construction phase

- Activity should as far as possible be restricted to the footprint of the infrastructure.
- Measures to control noise and dust should be applied according to current best practice in the industry.
- Maximum use should be made of existing access roads and the construction of new roads should be kept to a minimum as far as practical.
- Access to the rest of the property must be restricted.
- The recommendations of the ecological and botanical specialist studies must be strictly implemented, especially as far as limitation of the construction footprint is concerned.
- Vlakfontein PV 1: A 50m buffer zone must be maintained around the wetland at -27.005380° 26.851561°.
- Zaaiplaats PV 1: A 50m buffer zone must be maintained around the drainage line running through the centre of the PV site.

Operational phase

- Perimeter fence: Increasing the spacing between at least the top two wires (to a minimum of 30cm) and ensuring they are correctly tensioned will reduce the snaring risk.
- If possible, a single fence should be used.

De-commissioning phase

- Decommissioning activity should be restricted to the immediate footprint of the infrastructure.
- Access to the remainder of the site should be strictly controlled to prevent unnecessary disturbance of priority species.
- Measures to control noise and dust should be applied according to current best practice in the industry.

REASONED OPINION

The total assessment area and immediate environment is classified as **Low to Medium** sensitivity for terrestrial animals according to the Terrestrial Animal Species Theme. **The medium sensitivity classification is not linked to avifauna.** The total assessment area contains no confirmed habitat for species of conservation concern (SCC) as defined in the Protocol for the specialist assessment and minimum report content requirements for environmental impacts on terrestrial animal species (Government Gazette No 43855, 30 October 2020, namely listed on the IUCN Red List of Threatened Species or South

Africa's National Red List website as Critically Endangered, Endangered or Vulnerable. The absence of SCC was confirmed during the site surveys. Based on these criteria, the study area is correctly classified as **Low** sensitivity for avifauna. No fatal flaws were discovered during the investigations at any of the proposed PV sites.

IMPACT STATEMENT

It is recommended that the Vlakfontein PV 1, Kleinfontein PV 1 and Zaaiplaats PV 1 solar facilities are authorised, on condition that the proposed mitigation measures as detailed in the Impact Tables (Appendix D of the report) and the EMPr (Appendix C) are strictly implemented.

DECLARATION OF INDEPENDENCE

I, Chris van Rooyen as duly authorised representative of Chris van Rooyen Consulting, and working under the supervision of and in association with Albert Froneman (SACNASP Zoological Science Registration number 400177/09) as stipulated by the Natural Scientific Professions Act 27 of 2003, hereby confirm my independence (as well as that of Chris van Rooyen Consulting) as a specialist and declare that neither I nor Chris van Rooyen Consulting have any interest, be it business, financial, personal or other, in any proposed activity, application or appeal in respect of which we were appointed as specialist consultants in terms of the National Environmental Management Act, 1998 (Act No. 107 of 1998), other than fair remuneration for work performed, specifically in connection with the Environmental Impact Assessment for the Mercury PV Suite.

Airi ian Laufe

Full Name: Chris van Rooyen

Title / Position: Director

	Protocol for the specialist assessment and environmental impacts on terrestrial animal tober 2020)
Contact details and relevant experience as well as the SACNASP Registration number of the specialist preparing the assessment including a curriculum vitae;	Appendix A
A signed statement of independence by the specialist;	Page 6
A statement on the duration, date and season of the site inspection and the relevance of the season to the outcome of the assessment;	Section 2
A description of the methodology used to undertake the site sensitivity verification, impact assessment and site inspection, including equipment and modelling used where relevant;	Section 2
A description of the mean density of observations/number of sample sites per unit area and the site inspection observations;	Section 5
A description of the assumptions made and any uncertainties or gaps in knowledge or data;	Section 2
The location of areas not suitable for development and to be avoided during construction where relevant;	Section 5
Impact management actions and impact management outcomes proposed by the specialist for inclusion in the Environmental Management Programme (EMPr);	Section 9 and Appendix C
A reasoned opinion, based on the findings of the specialist assessment, regarding the acceptability or not of the development and if the development should receive approval or not, related to the specific theme being considered, and any conditions to which the opinion is subjected if relevant; and	Section 11
A motivation must be provided if there were any development footprints identified as per paragraph 2.2.12 above that were identified as having "low" or "medium" terrestrial animal species sensitivity and were not considered. appropriate.	Section 5

Contents

EXI	ECU	ITIVE SUMMARY	2	
P	OTE	ENTIAL IMPACTS		2
Ν	ΛAN	IAGEMENT ACTIONS		5
R	EAS	SONED OPINION		5
1.	Int	roduction	. 12	
1	.1	Scope, Purpose and Objectives of this Compliance Statement		13
1	.2	Terms of Reference		13
2.	Ар	pproach and Methodology	. 15	
2	.1	Information Sources		16
2	.2	Assumptions, Knowledge Gaps and Limitations		18
3.	Le	gislative and Permit Requirements	. 19	
3	.1	Legislative Framework		19
4.	Ва	aseline Environmental Description	. 21	
4	.1	General Description		21
5	.2.	Identification of Environmental Sensitivities		29
6	lss	sues, Risks and Impacts	. 32	
6	5.1	Identification of Potential Impacts/Risks		32
7	lm	pact Assessment	. 32	
7	.1	Introduction		32
7	.2	Impacts associated with PV plants and associated infrastructure		33
7	.3	No-go option		37
8	lm	pact rating methodology	. 37	
9	lm	pact Assessments	. 38	
10	En	nvironmental Management Programme Inputs	. 39	
11	Fir	nal Specialist Statement and Authorisation Recommendation	. 39	
1	1.1	Statement and Reasoned Opinion		39
12	Re	eferences	. 39	
App	end	lices	. 42	
		IDIX A - SPECIALIST EXPERTISE		
		IDIX B: SPECIES LISTS		
		IDIX C: ENVIRONMENTAL MANAGEMENT PROGRAMMES		
API	PEN	IDIX D: IMPACT RATINGS TABLES	. 70	

List of Figures

Figure 1: Map of the proposed Mercury PV Cluster. The Northern PV farms are Zaaiplaats PV1, Kleinfonteir PV1 and Vlakfontein PV1	
Figure 2: Area covered by the SABAP2 pentads (broader area = green squares)	6
Figure 3: The location of the drive transects and focal points relative to the Mercury PV total assessment area (white polygon)	6
Figure 4: The abundance of priority species recorded during transect counts	28
Figure 5: Priority species recorded during surveys	<u>2</u> 9
Figure 6: The National Web-Based Environmental Screening Tool map of the Mercury PV site, indicating sensitivities for the Terrestrial Animal Species theme. The medium sensitivity classification is not linked to avifauna.	30
Figure 7: Avifaunal no-go buffer zones at Vlakfontein PV1 site	31
Figure 8: Avifaunal no-go buffer zones at Zaaiplaats PV1 site	32
List of Tables	
Table 1: International agreements and conventions which South Africa is party to and which is relevant to th conservation of avifauna	
Table 2: Habitat present at the respective PV sites2	22
Table 3: Priority species occurring in the broader area, with a medium to high likelihood of occurrence at the total assessment area. Potential impacts are also indicated	
Table 4: Priority species which were recorded as incidental records	28
Table 5: Comparison of impacts on environmental parameters pre- and post-mitigation for each PV site 3	38

List of Abbreviations

BA Basic Assessment

BGIS Biodiversity Geographic Information System

BLSA BirdLife South Africa

DFFE Department of Environment, Forestry and Fisheries

EIA Environmental Impact Assessment
EMPr Environmental Management Programme

IBA Important Bird Area

IKA Index of Kilometric Abundance

IUCN International Union for Conservation of Nature

NEMA National Environmental Management Act (Act 107 of 1998, as amended)

OHL Overhead Line PV Photovoltaic

REDZs Renewable Energy Development Zones

SABAP 1 South African Bird Atlas 1 SABAP 2 South African Bird Atlas 2

SACNASP South African Council for Natural and Scientific Professions

SANBI South African Biodiversity Institute
SAPAD South Africa Protected Areas Database

Glossary

Definitions			
Total assessment	The total assessment area is the area covering all the PV sites in the cluster as		
area	shown in Figure 1.		
Broader area	A consolidated data set for the four pentads where the total assessment area is		
	located.		
PV site	An individual PV site where a development will be located		
Priority species	South African Red Data species.		
	South African endemics and near-endemics.		
Raptors			
	Waterbirds		

1. Introduction

Landscape Dynamics was appointed by Mulilo Renewable Power (Pty) Ltd to manage the Environmental Impact Assessment (EIA) process for the proposed Mercury Photovoltaic (PV) Solar Energy Cluster and associated grid connections. The assessment area for the proposed PV Solar farms and grid connections is situated north and south of the R76 close to the town of Viljoenskroon in the Free State Province. It falls within the jurisdiction of the Moqhaka Local Municipality in the Fezile Dabi District Municipality. The cluster will consist of the following facilities:

Project	Project Area	Authorisation	
	ha	MW	
Hormah Solar PV1	227	Up to 120	
Kleinfontein Solar PV1	354	Up to 120	
Vlakfontein Solar PV1	211	Up to 100	
Zaaiplaats Solar PV1	356	Up to 120	
Ratpan Solar PV1	291	Up to 80	

The total assessment area is located within the **Klerksdorp Renewable Development Zone 10 (REDZ 10)**, and the **Central Strategic Transmission Corridor** – a node for the development and expansion of large-scale electricity / grid connection infrastructure, i.e. power lines and substations, etc. Existing grid connection infrastructure within the vicinity of the project site include the following:

- Mercury Perseus 1 765 kV Power Line;
- Hermes-Mercury 400kV Power Line;
- Mercury Mookodi 1 400 kV Power Line
- Mercury Zeus 765kV Power Line
- Mercury -Midas 1 400kV

All of the above-mentioned power lines connect to the Mercury Main Transmission Substation (MTS), located on northern border of the total assessment area. The grid connection infrastructure associated with the proposed project will be a direct connection into Mercury MTS. A separate Basic Assessment (BA) process is being undertaken for this proposed grid connection infrastructure.

See Figure 1 for a map of the proposed PV Cluster.

Chris van Rooyen Consulting was appointed by Landscape Dynamics to conduct an Avifaunal Impact Assessment and to compile a Compliance Statement for each PV project as part of the EIA process.

This report serves as the Compliance Statement for the Northern PV Farms:

- Zaaiplaats Solar PV1
- Kleinfontein Solar PV1
- Vlakfontein Solar PV1

Each PV facility will consist of the following components:

- Solar PV Farm
- IPP on site subatation
- Battery Energy Storage Systems (BESS)
- Diesel storage facility of less than 500m3
- 132kV Grid Connections with switching station/substations for each PV facility (separate BA process)
- Laydown area for the construction period
- Operational & Maintenance Buildings

 Additional infrastructure (Access Roads - new and/or upgrade; stormwater; perimeter fencing; water pipelines, etc.)

See Figure 1 for a map of the Mercury PV Solar Energy Cluster.

1.1 Scope, Purpose and Objectives of this Compliance Statement

The purpose of the statement is to assess the potential impacts of the Mercury PV Solar Facility, and specifically the Northern PV Farms as well as all associated infrastructure, on avifauna, and to recommend measures, if any, for the mitigation of identified impacts.

1.2 Terms of Reference

The terms of reference for the Compliance Statement for each PV facility are as follows:

- Describe the affected environment from an avifaunal perspective.
- Discuss gaps in baseline data and other limitations.
- Describe the methodology that was used for the field surveys.
- Compare the site sensitivity recorded in the field with the sensitivity classification in the DFFE National Screening Tool and adjust if necessary.
- Provide an overview of all applicable legislation.
- Provide an overview of assessment methodology.
- Identify and assess the potential impacts of the proposed development on avifauna.
- Provide sufficient mitigation measures to include in the Environmental Management Programme (EMPr).
- Conclude with an impact statement.

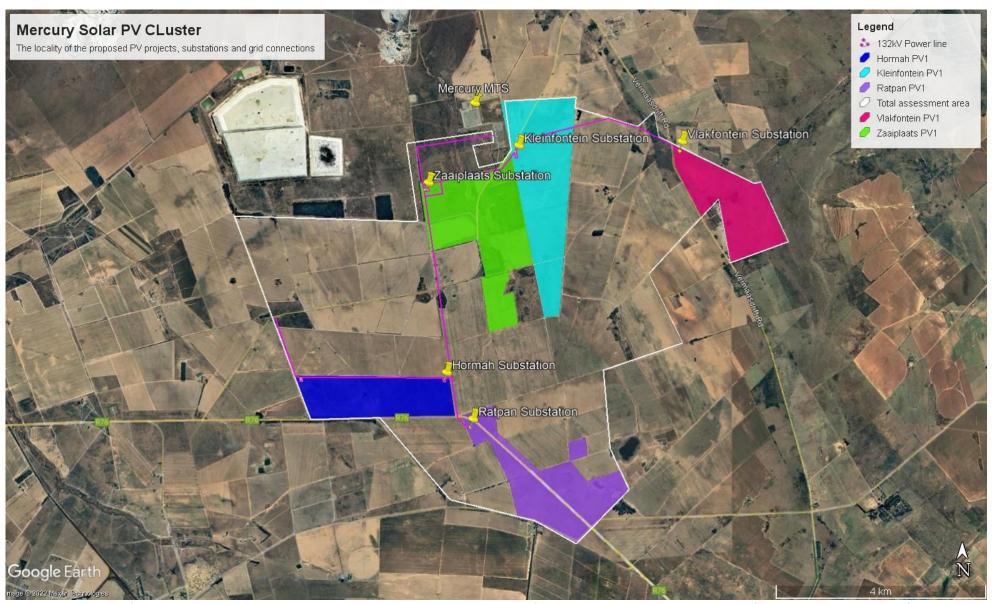


Figure 1: Map of the proposed Mercury PV Cluster. The Northern PV farms are Zaaiplaats PV1, Kleinfontein PV1 and Vlakfontein PV1.

2. Approach and Methodology

The below approach was followed to conduct this study:

- Bird distribution data from the Southern African Bird Atlas Project 2 (SABAP 2) was obtained (http://sabap2.adu.org.za/), in order to ascertain which species occur in the pentad where the proposed development area is located. A pentad grid cell covers 5 minutes of latitude by 5 minutes of longitude (5'x 5'). Each pentad is approximately 8 x 7.6 km. The SABAP2 data covers the period 2007 to 2020. The relevant pentad is 2645_2735 (henceforth referred to as the "broader area"). A total of 119 SABAP2 full protocol lists had been completed for the four pentads (broader area) where the proposed project is located (i.e. bird listing surveys lasting a minimum of two hours each). In addition, 28 ad hoc protocol lists (i.e. bird listing surveys lasting less than two hours but still giving useful data) were also recorded. The SABAP2 data was therefore regarded as an adequate indicator of the avifauna which could occur at the study area, and it was further supplemented by data collected during the on-site surveys.
- A classification of the vegetation types in the development area was obtained from the Atlas of Southern African Birds 1 (SABAP1) and the National Vegetation Map (2018) accessed via the South African National Biodiversity Institute (SANBI) Biodiversity Geographic Information System (BGIS) map viewer (SANBI 2020).
- The national threatened status of all priority species was determined with the use of the most recent edition of the Red Data Book of Birds of South Africa, Lesotho and Swaziland (Taylor *et al.* 2015).
- The global threatened status of all priority species was determined by consulting the latest (2021.3) International Union for Conservation of Nature (IUCN) Red List of Threatened Species.
- The Important Bird and Biodiversity Areas of South Africa (Marnewick *et al.* 2015) was consulted for information on potentially relevant Important Bird Areas (IBAs).
- The DFFE National Screening Tool was used to determine the assigned avian sensitivity of the study area.
- Satellite imagery was used to view the broader area on a landscape level and to help identify bird habitat on the ground.
- On-site surveys were conducted from 08 10 January 2022 based on the best practice guidelines for avifaunal impact studies for solar developments, compiled by BirdLife South Africa (BLSA) in 2017 (Jenkins et al. 2017). Monitoring was conducted in the following manner:
 - Three drive transects of 5.38 km, 2.77 km and 6.34 km respectively were identified in the study area and counted four times over a period of 3 days. One observer driving slowly recorded all birds on both sides of the transect. The observer stopped at regular intervals and moved a distance away from the vehicle to listen to bird calls and to scan the environment with binoculars.
 - The following variables were recorded:
 - Species;
 - Number of birds:
 - Date:
 - Start time and end time;
 - Estimated distance from transect (m);
 - Wind direction;
 - Wind strength (estimated Beaufort scale 1 7);
 - Weather (sunny; cloudy; partly cloudy; rain; mist);
 - Temperature (cold; mild; warm; hot);
 - Behaviour (flushed; flying-display; perched; perched-calling; perched-hunting; flying- foraging; flying-commute; foraging on the ground.
 - o All incidental sightings of priority species were recorded.

See Figure 2 below for the extent of the broader area.



Figure 2: Area covered by the SABAP2 pentads (broader area = green squares).

See Figure 3 for the location of drive transects.

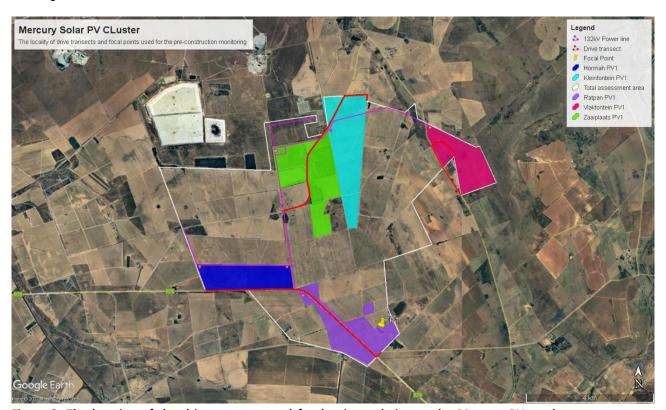


Figure 3: The location of the drive transects and focal points relative to the Mercury PV total assessment area (white polygon).

2.1 Information Sources

The following data sources were used to compile this report:

Data / Information	Source	Date	Туре	Description
South African Protected Areas Database (SAPAD)	Department of Forestry, Fisheries, and the Environment (DFFE)	2021, Q3	Spatial	Spatial delineation of protected areas in South Africa. Updated quarterly
Atlas of Southern African Birds 1 (SABAP1)	University of Cape Town	1987-1991	Spatial, reference	SABAP1, which took place from 1987-1991.
South African Bird Atlas Project 2 (SABAP2)	University of Cape Town	April 2022	Spatial, database	SABAP2 is the follow-up project to the SABAP1. The second bird atlas project started on 1 July 2007 and is still growing. The project aims to map the distribution and relative abundance of birds in southern Africa.
National Vegetation Map	South African National Biodiversity Institute (SANBI) (BGIS)	2018	Spatial	The National Vegetation Map Project (VEGMAP) is a large collaborative project established to classify, map and sample the vegetation of South Africa, Lesotho and Swaziland.
Red Data Book of Birds of South Africa, Lesotho and Swaziland	BirdLife South Africa	2015	Reference	The 2015 Eskom Red Data Book of Birds of South Africa, Lesotho and Swaziland is an updated and peer-reviewed conservation status assessment of the 854 bird species occurring in South Africa undertaken in collaboration between BirdLife South Africa, the Animal Demography Unit of the University of Cape Town, and the SANBI.
IUCN Red List of Threatened Species (2020.2)	IUCN	2021. 3	Online reference source	Established in 1964, the International Union for Conservation of Nature's Red List of Threatened Species is the world's most comprehensive information source on the global extinction risk status of animal, fungus and plant species.
Important Bird and Biodiversity Areas of South Africa	BirdLife South Africa	2015	Reference work	Important Bird and Biodiversity Areas (IBAs), as defined by BirdLife International, constitute a global network of over 13 500 sites, of which 112 sites are found in South Africa. IBAs are sites of global significance for bird conservation, identified nationally through multi-stakeholder processes using globally standardised, quantitative and scientifically agreed criteria.
Strategic Environmental Assessment	Department of Environmental Affairs, 2015. Strategic Environmental Assessment for wind and solar	2015	SEA	The SEA identifies areas where large scale wind and solar PV energy facilities can

Data / Information	Source	Date	Туре	Description
for wind and solar photovoltaic energy in South Africa	photovoltaic energy in South Africa. CSIR Report Number: CSIR/CAS/EMS/ER/2015/0001/B. Stellenbosch.			be developed in terms of Strategic Infrastructure Project (SIP) 8 and in a manner that limits significant negative impacts on the natural environment, while yielding the highest possible socio- economic benefits to the country. These areas are referred to as Renewable Energy Development Zones (REDZs).
Phase 2 Strategic Environmental Assessment for wind and solar photovoltaic energy in South Africa	Department of Environment, Forestry and Fisheries, 2019. Phase 2 Strategic Environmental Assessment for wind and solar PV energy in South Africa. CSIR Report Number: CSIR/SPLA/SECO/ER/2019/0085 Stellenbosch, Western Cape.	2019	SEA	The SEA identifies additional areas where large scale wind and solar PV energy facilities can be developed in terms of Strategic Infrastructure Project (SIP) 8 and in a manner that limits significant negative impacts on the natural environment, while yielding the highest possible socioeconomic benefits to the country. These areas are referred to as Renewable Energy Development Zones (REDZs). These are referred to as FA9 eMalahleni (solar PV), FA10 Klerksdorp and. (solar PV) and FA11 Beaufort West (wind). The numbers are a continuation from the already gazetted eight REDZs from the Phase 1 wind and solar PV SEA.
The National Screening Tool	Department of Environment, Forestry and Fisheries	April 2022	Spatial	The National Web based Environmental Screening Tool is a geographically based web-enabled application which allows a proponent intending to submit an application for environmental authorisation in terms of the Environmental Impact Assessment (EIA) Regulations 2014, as amended to screen their proposed site for any environmental sensitivity.

2.2 Assumptions, Knowledge Gaps and Limitations

This study assumed that the sources of information used in this report are reliable. In this respect, the following must be noted:

- A total of 119 SABAP2 full protocol lists had been completed for the broader area where the proposed project is located (i.e. bird listing surveys lasting a minimum of two hours each). In addition, 28 ad hoc protocol lists (i.e. bird listing surveys lasting less than two hours but still giving useful data) were also recorded. The SABAP2 data was therefore regarded as an adequate indicator of the avifauna which could occur at the study area, and it was further supplemented by data collected during the on-site surveys.
- The focus of the study was primarily on the potential impacts of the proposed solar PV facility on priority species.
- Priority species were defined as follows:
 - South African Red Data species.

- South African endemics and near-endemics.
- o Raptors
- Waterbirds
- Only one published scientific study on the impact of PV facilities on avifauna in South Africa (Visser et al. 2019) currently exists. Some reliance was therefore placed on expert opinion and data from existing monitoring programmes at solar facilities in the USA where monitoring has been ongoing since 2013. The pre-cautionary principle was applied throughout as the full extent of impacts on avifauna at solar facilities is not presently known.
- The assessment of impacts is based on the baseline environment as it currently exists at the total assessment area.
- Conclusions drawn in this study are based on experience of the specialist on the species found on site and similar species in different parts of South Africa. Bird behaviour can never be entirely reduced to formulas that will be valid under all circumstances.
- The broader area is defined as the area encompassed by the pentads where the projects are located (see Figure 2 above). The total assessment area is defined as the area covering all the PV sites in the cluster as shown in Figure 1. The PV site refers to an individual PV site where a development will be located.

3. Legislative and Permit Requirements

3.1 Legislative Framework

There is no legislation pertaining specifically to the impact of solar facilities and associated electrical grid infrastructure on avifauna. There are best practice guidelines available which were compiled under the auspices of BLSA i.e. Jenkins, A.R., Ralston-Patton, Smit- Robinson, A.H. 2017. *Guidelines for assessing and monitoring the impact of solar power generating facilities on birds in southern Africa*. This guideline has been considered in this assessment.

3.1.1 Agreements and conventions

International agreements and conventions are described in this section.

Table 1: International agreements and conventions which South Africa is party to and which is relevant to the conservation of avifauna.

Convention name	Description	Geographic scope
African-Eurasian Waterbird Agreement (AEWA)	The Agreement on the Conservation of AEWA is an intergovernmental treaty dedicated to the conservation of migratory waterbirds and their habitats across Africa, Europe, the Middle East, Central Asia, Greenland and the Canadian Archipelago. Developed under the framework of the Convention on Migratory Species (CMS) and administered by the United Nations Environment Programme (UNEP), AEWA brings together countries and the wider international conservation community in an effort to establish coordinated conservation and management of migratory waterbirds throughout their entire migratory range.	Regional
Convention on Biological Diversity (CBD), Nairobi, 1992	The Convention on Biological Diversity (CBD) entered into force on 29 December 1993. It has three main objectives: The conservation of biological diversity; The sustainable use of the components of biological diversity; and The fair and equitable sharing of the benefits arising out of the utilization of genetic resources.	Global
Convention on the	As an environmental treaty under the aegis of the UNEP, CMS provides	Global

Convention name	Description	Geographic scope
Conservation of Migratory Species of Wild Animals, (CMS), Bonn, 1979	a global platform for the conservation and sustainable use of migratory animals and their habitats. CMS brings together the States through which migratory animals pass, the Range States, and lays the legal foundation for internationally coordinated conservation measures throughout a migratory range.	
Convention on the International Trade in Endangered Species of Wild Flora and Fauna, (CITES), Washington DC, 1973	CITES is an international agreement between governments. Its aim is to ensure that international trade in specimens of wild animals and plants does not threaten their survival.	Global
Ramsar Convention on Wetlands of International Importance, Ramsar, 1971	The Convention on Wetlands, called the Ramsar Convention, is an intergovernmental treaty that provides the framework for national action and international cooperation for the conservation and wise use of wetlands and their resources.	Global
Memorandum of Understanding on the Conservation of Migratory Birds of Prey in Africa and Eurasia	The Signatories will aim to take co-ordinated measures to achieve and maintain the favourable conservation status of birds of prey throughout their range and to reverse their decline when and where appropriate.	Regional

3.1.2 National legislation

3.1.2.1 Constitution of the Republic of South Africa, 1996

The Constitution of the Republic of South Africa provides in the Bill of Rights that: Everyone has the right –

- (a) to an environment that is not harmful to their health or well-being; and
- (b) to have the environment protected, for the benefit of present and future generations, through reasonable legislative and other measures that
 - (i) prevent pollution and ecological degradation;
 - (ii) promote conservation; and
 - (iii) secure ecologically sustainable development and use of natural resources while promoting justifiable economic and social development.

3.1.2.2 The National Environmental Management Act NEMA (Act 107 of 1998, as amended)

The NEMA creates the legislative framework for environmental protection in South Africa and is aimed at giving effect to the environmental right in the Constitution. It sets out a number of guiding principles that apply to the actions of all organs of state that may significantly affect the environment. Sustainable development (socially, environmentally and economically) is one of the key principles, and internationally accepted principles of environmental management, such as the precautionary principle and the polluter pays principle, are also incorporated.

NEMA also provides that a wide variety of listed developmental activities (via the promulgation of the EIA Regulations (2014, as amended), which may significantly affect the environment, may be performed only after an EIA or BA has been undertaken and environmental authorisation has been obtained from the relevant competent authority. Many of these listed activities can potentially have negative impacts on bird populations in a variety of ways. The clearance of natural vegetation, for instance, can lead to a loss of habitat and may depress prey populations, while erecting structures needed for generating and distributing energy, communication, and so forth can cause mortalities by collision or electrocution.

NEMA makes provision for the prescription of procedures for the assessment and minimum criteria for reporting on identified environmental themes (Sections 24(5)(a) and (h) and 44) when applying for environmental authorisation. The Protocol for the specialist assessment and minimum report content requirements for environmental impacts on terrestrial animal species (Government Gazette No 43855, 30 October 2020 is applicable in the case of solar PV developments.

3.1.2.3 The National Environmental Management: Biodiversity Act 10 of 2004 and the Threatened or Protected Species Regulations, February 2007

The most prominent statute containing provisions directly aimed at the conservation of birds is the National Environmental Management: Biodiversity Act (Act 10 of 2004, as amended) read with the Threatened or Protected Species Regulations, February 2007 (TOPS Regulations). Chapter 1 sets out the objectives of the Act, and they are aligned with the objectives of the Convention on Biological Diversity, which are the conservation of biodiversity, the sustainable use of its components, and the fair and equitable sharing of the benefits of the use of genetic resources. The Act also gives effect to CITES, the Ramsar Convention, and the Bonn Convention on Migratory Species of Wild Animals (as noted in Table 5 above). The State is endowed with the trusteeship of biodiversity and has the responsibility to manage, conserve and sustain the biodiversity of South Africa.

3.1.3 Provincial legislation

3.1.3.1 Free State Nature Conservation ordinance 8 of 1969

This statute provides for the conservation of fauna and flora and the hunting of animals causing damage and for matters incidental thereto.

4. Baseline Environmental Description

4.1 General Description

5.1.1 Important Bird Areas (IBAs)

The Suikerbosrand Nature Reserve IBA SA022 is the closest IBA and is located approximately 123km northeast of the site. The proposed development is not expected to have any impact on the avifauna in this IBA due to the distance from the development.

5.1.2 Protected Areas

The site does not form part of a formally protected area. The closest officially protected area is the Mispah Game Farm which is located approximately 1.1km away from the closest PV facility. No information could be sourced on the Mispah Game Farm, but from Google Earth imagery it is obvious that the property is highly transformed with a large slime dam present on the property. The proposed development is not expected to have any impact on the avifauna in this nature reserve due to the highly degraded nature of the habitat.

5.1.3 The Strategic Environmental Assessment for Wind and Solar Photovoltaic Energy in South Africa

The site falls within the Klerksdorp 10 Renewable Energy Zone (REDZ).

5.1.4 Bird Habitat

The total assessment area falls within the Grassland Biome, within the Dry Highveld Grassland Bioregion (Mucina & Rutherford). The dominant vegetation type at the total assessment area is Vaal Vet Sandy Grassland (Mucina & Rutherford 2006). However, vegetation structure, rather than the actual plant species, is more significant for bird species distribution and abundance (Harrison *et al.* 1997). Man-made modifications to the environment can also constitute a distinct avifaunal habitat class e.g. man-made dams,

agriculture and powerlines. The habitat in the total assessment area is highly transformed and very little natural grassland remains. The following bird habitats were recorded at, or in the immediate vicinity of the total assessment area:

- Disturbed grassland
- Wetlands, drainage lines and pans
- High voltage lines
- Agriculture (crops and cultivated grazing)
- Alien trees

Table 2 shows the habitat types present on each PV site.

Table 2: Habitat present at the respective PV sites

PV site	Disturbed grassland	Wetlands, drainage lines and pans	High voltage lines	Agriculture	Alien trees
100MW Vlakfontein PV 1	X			Х	х
100MW Kleinfontein PV 1			Х	Х	
100MW Zaaiplaats PV 1	X	Х		Х	х

5.1.4.1 Grassland

The following priority species with a medium to high likelihood of occurrence could potentially use the grassland in the total assessment area:

Species name	Taxonomic name	Full protocol	Ad hoc protocol	Recorded during monitoring	Likelihood of regular occurrence
Amur Falcon	Falco amurensis	10.08	0.00		M
Black-headed Heron	Ardea melanocephala	33.61	10.71	х	Н
Blacksmith Lapwing	Vanellus armatus	89.92	21.43	Х	Н
Black-winged Kite	Elanus caeruleus	49.58	14.29	X	Н
Cloud Cisticola	Cisticola textrix	10.92	0.00	х	М
Common Buzzard	Buteo buteo	12.61	0.00	X	M
Egyptian Goose	Alopochen aegyptiaca	68.91	14.29	X	Н
Greater Kestrel	Falco rupicoloides	6.72	3.57	X	M
Marsh Owl	Asio capensis	2.52	7.14		М
Pied Starling	Lamprotornis bicolor	17.65	7.14		Н
South African Cliff Swallow	Petrochelidon spilodera	40.34	7.14	Х	Н
Spotted Eagle-Owl	Bubo africanus	2.52	7.14		М
Spur-winged Goose	Plectropterus gambensis	35.29	14.29	Х	Н

5.1.4.2 High voltage lines

The following priority species with a medium to high likelihood of occurrence could potentially use the high voltage lines in the total assessment area:

Species name	Taxonomic name	Full protocol	Ad hoc protocol	Recorded during monitoring	Likelihood of regular occurrence
Amur Falcon	Falco amurensis	10.08	0.00		М
Black-headed Heron	ack-headed Heron Ardea melanocephala 33.6				Н
Black-winged Kite	Elanus caeruleus	49.58	14.29	X	Н
Common Buzzard	Buteo buteo	12.61	0.00	X	М
Egyptian Goose	Alopochen aegyptiaca	68.91	14.29	Х	Н
Greater Kestrel	Falco rupicoloides	6.72	3.57	Х	М
Spotted Eagle-Owl	Bubo africanus	2.52	7.14		М
Spur-winged Goose	Plectropterus gambensis	35.29	14.29	Х	Н

5.1.4.3 Agriculture

The following priority species with a medium to high likelihood of occurrence could potentially use the agricultural fields in the total assessment area:

Species name	Taxonomic name	Full protocol	Ad hoc protocol	Recorded during monitoring	Likelihood of regular occurrence
African Sacred Ibis	Threskiornis aethiopicus	30.25	3.57		Н
Amur Falcon	Falco amurensis	10.08	0.00		М
Black-headed Heron	Ardea melanocephala	33.61	10.71	Х	Н
Black-winged Kite	Elanus caeruleus	49.58	14.29	х	Н
Common Buzzard	Buteo buteo	12.61	0.00	х	M
Egyptian Goose	Alopochen aegyptiaca	68.91	14.29	х	Н
Greater Kestrel	Falco rupicoloides	6.72	3.57	х	M
Pied Starling	Lamprotornis bicolor	17.65	7.14		Н
South African Cliff Swallow	Petrochelidon spilodera	40.34	7.14	Х	Н
Spur-winged Goose	Plectropterus gambensis	35.29	14.29	Х	Н

5.1.4.4 Alien trees

The following priority species with a medium to high likelihood of occurrence could potentially use the alien trees in the total assessment area:

Species name	Taxonomic name	Full protocol	Ad hoc protocol	Recorded during monitoring	Likelihood of regular occurrence
African Sacred Ibis	Threskiornis aethiopicus	30.25	3.57		Н
Amur Falcon	Falco amurensis	10.08	0.00		М
Black-headed Heron	Ardea melanocephala	33.61	10.71	х	Н
Black-winged Kite	Elanus caeruleus	49.58	14.29	Х	Н
Cape White-eye	Zosterops virens	13.45	0.00	х	М
Common Buzzard	Buteo buteo	12.61	0.00	Х	М
Egyptian Goose	Alopochen aegyptiaca	68.91	14.29	Х	Н
Fiscal Flycatcher	Melaenornis silens	67.23	3.57	Х	Н
Giant Kingfisher	Megaceryle maxima	12.61	3.57		М
Greater Kestrel	Falco rupicoloides	6.72	3.57	Х	М
Grey Heron	Ardea cinerea	37.82	17.86	х	I
Hamerkop	Scopus umbretta	3.36	0.00		М
Karoo Thrush	Turdus smithi	31.93	3.57		М
Pied Starling	Lamprotornis bicolor	17.65	7.14		Н
Spotted Eagle-Owl	Bubo africanus	2.52	7.14		М
Spur-winged Goose	Plectropterus gambensis	35.29	14.29	Х	Н
Western Cattle Egret	Bubulcus ibis	58.82	14.29		Н

5.1.4.5 Drainage lines, wetlands and pans

Species name	Taxonomic name	Full protocol	Ad hoc protocol	Recorded during monitoring	Likelihood of regular occurrence
African Black Duck	Anas sparsa	19.33	7.14		Н
African Darter	Anhinga rufa	62.18	10.71	х	Н
African Pied Wagtail	Motacilla aguimp	33.61	0.00		Н
African Sacred Ibis	Threskiornis aethiopicus	30.25	3.57		Н
African Snipe	Gallinago nigripennis	5.04	0.00		М
African Spoonbill	Platalea alba	5.88	0.00		М
African Swamphen	Porphyrio madagascariensis	10.08	0.00		М
Black Crake	Zapornia flavirostra	27.73	0.00		Н
Black-headed Heron	Ardea melanocephala	33.61	10.71	х	Н
Blacksmith Lapwing	Vanellus armatus	89.92	21.43	х	Н
Black-winged Stilt	Himantopus himantopus	10.08	0.00		М
Cape Shoveler	Spatula smithii	8.40	10.71	х	М
Common Moorhen	Gallinula chloropus	58.82	0.00	х	Н
Common Sandpiper	Actitis hypoleucos	5.88	0.00		М
Egyptian Goose	Alopochen aegyptiaca	68.91	14.29	Х	Н
Giant Kingfisher	Megaceryle maxima	12.61	3.57		L
Glossy Ibis	Plegadis falcinellus	9.24	10.71	х	М
Grey Heron	Ardea cinerea	37.82	17.86	Х	Н

Grey-headed Gull	Chroicocephalus cirrocephalus	5.88	0.00		М
Hamerkop	Scopus umbretta	3.36	0.00		М
Little Egret	Egretta garzetta	17.65	0.00		М
Little Grebe	Tachybaptus ruficollis	52.10	3.57	Х	Н
Little Stint	Calidris minuta	6.72	0.00		М
Marsh Owl	Asio capensis	2.52	7.14		М
Purple Heron	Ardea purpurea	9.24	0.00		М
Red-billed Teal	Anas erythrorhyncha	21.85	3.57	Х	Н
Red-knobbed Coot	Fulica cristata	59.66	14.29	Х	Н
Reed Cormorant	Microcarbo africanus	71.43	21.43		Н
Ruff	Calidris pugnax	4.20	0.00		М
South African Shelduck	Tadorna cana	36.13	21.43	Х	Н
Spotted Eagle-Owl	Bubo africanus	2.52	7.14		М
Spur-winged Goose	Plectropterus gambensis	35.29	14.29	Х	Н
Squacco Heron	Ardeola ralloides	10.08	0.00		М
Three-banded Plover	Charadrius tricollaris	26.05	0.00		Н
Western Cattle Egret	Bubulcus ibis	58.82	14.29		Н
Whiskered Tern	Chlidonias hybrida	8.40	0.00		М
White-breasted Cormorant	Phalacrocorax lucidus	42.86	3.57		Н
White-faced Whistling Duck	Dendrocygna viduata	15.13	7.14	Х	М
Wood Sandpiper	Tringa glareola	8.40	0.00		М
Yellow-billed Duck	Anas undulata	83.19	10.71	Х	Н

5.1.5 Avifauna

Southern African Bird Atlas 2

A total of 246 species could potentially occur within the broader area where the total assessment area is located (see Appendix B). Of these, 91 are classified as priority species. Of the 91 priority species, 51 have a medium to high probability of occurring in the total assessment area. Of the 51 priority species with a medium to high probability of occurrence, 22 were recorded during site surveys. **No species of conservation concern (SCC) were recorded during site surveys**.

The probability of a priority species occurring regularly in the study area is indicated in Table 3.

Table 3 below lists all the priority species and the possible impact on the respective species by the proposed PV facility and associated infrastructure.

■ VU = Vulnerable, L= Low, M = Medium, H = High

Table 3: Priority species occurring in the broader area, with a medium to high likelihood of occurrence at the total assessment area. Potential impacts are also indicated.

			AP2 rting te	Sta	tus			Status		Status Potential			impact	s		
Species name	Taxonomic name	Full protocol	Ad hoc protocol	Global status	SA status	Recorded during monitoring	Likelihood of regular occurrence	Grassland	Agriculture	Pans and wetlands	Alien trees	HV lines	Solar - Collisions with solar panels	Solar - Displacement: Disturbance	Solar - Displacement: Habitat transformation	Solar - Entanglement in fences
African Black Duck	Anas sparsa	19.33	7.14	-	-		Н			х			х			
African Darter	Anhinga rufa	62.18	10.71	-	-	х	Н			х			х			
African Pied Wagtail	Motacilla aguimp	33.61	0.00	-	-		Н			х			х			
African Sacred Ibis	Threskiornis aethiopicus	30.25	3.57	-	-		Н		х	х	х		х		Х	
African Snipe	Gallinago nigripennis	5.04	0.00	-	-		М			х			Х		Х	
African Spoonbill	Platalea alba	5.88	0.00	-	-		М			х			х			
African Swamphen	Porphyrio madagascariensis	10.08	0.00	-	-		М			х			Х			
Black Crake	Zapornia flavirostra	27.73	0.00	-	-		Н			х			Х			
Black-headed Heron	Ardea melanocephala	33.61	10.71	-	-	х	Н	х	х	х	х	х	х	Х	х	х
Blacksmith Lapwing	Vanellus armatus	89.92	21.43	-	-	Х	Н	Х		х			Х		Х	
Black-winged Stilt	Himantopus himantopus	10.08	0.00	-	-		М			х			х			
Cape Shoveler	Spatula smithii	8.40	10.71	-	-	Х	М			х			Х			
Common Moorhen	Gallinula chloropus	58.82	0.00	-	-	х	Н			х			х			
Common Sandpiper	Actitis hypoleucos	5.88	0.00	-	-		М			х			х			
Egyptian Goose	Alopochen aegyptiaca	68.91	14.29	-	-	х	Н	Х	х	х	х	х	х	Х	Х	
Glossy Ibis	Plegadis falcinellus	9.24	10.71	-	-	х	М			х			х			
Grey Heron	Ardea cinerea	37.82	17.86	-	-	х	Н			х	х		х			
Grey-headed Gull	Chroicocephalus cirrocephalus	5.88	0.00	-	-		М			х			х			

		repo	AP2 rting te	Sta	tus			Status			P	otential		S		
Species name	Taxonomic name	Full protocol	Ad hoc protocol	Global status	SA status	Recorded during monitoring	Likelihood of regular occurrence	Grassland	Agriculture	Pans and wetlands	Alien trees	HV lines	Solar - Collisions with solar panels	Solar - Displacement: Disturbance	Solar - Displacement: Habitat transformation	Solar - Entanglement in fences
Hamerkop	Scopus umbretta	3.36	0.00	-	-		М			х	х		х			
Little Egret	Egretta garzetta	17.65	0.00	-	-		М			х			х			
Little Grebe	Tachybaptus ruficollis	52.10	3.57	-	-	х	Н			х			Х			
Little Stint	Calidris minuta	6.72	0.00	-	-		М			х			Х			
Malachite Kingfisher	Corythornis cristatus	15.97	0.00	-	-		М			х			Х			
Marsh Owl	Asio capensis	2.52	7.14	-	-		М	Х		х			х	Х	Х	х
Purple Heron	Ardea purpurea	9.24	0.00	-	-		М			Х			Х			
Red-billed Teal	Anas erythrorhyncha	21.85	3.57	-	-	Х	Н			Х			Х			
Red-knobbed Coot	Fulica cristata	59.66	14.29	-	-	х	Н			Х			Х			
Reed Cormorant	Microcarbo africanus	71.43	21.43	-	-		Н			Х			Х			
Ruff	Calidris pugnax	4.20	0.00	-	-		М			Х			х			
South African Shelduck	Tadorna cana	36.13	21.43	-	-	Х	Н			Х			х			
Spotted Eagle-Owl	Bubo africanus	2.52	7.14	-	-		М	Х		Х	Х	Х	х	Х	Χ	х
Spur-winged Goose	Plectropterus gambensis	35.29	14.29	-	-	х	Н	х	х	х	х	х	Х		Х	
Squacco Heron	Ardeola ralloides	10.08	0.00	-	-		M			Х			Х			
Three-banded Plover	Charadrius tricollaris	26.05	0.00	-	-		Н			х			Х			
Western Cattle Egret	Bubulcus ibis	58.82	14.29	-	-		Н			х	х		Х		Х	
Whiskered Tern	Chlidonias hybrida	8.40	0.00	-	-		М			х			Х			
White-breasted Cormorant	Phalacrocorax lucidus	42.86	3.57	-	-		Н			х			Х			
White-faced Whistling Duck	Dendrocygna viduata	15.13	7.14	-	-	х	М			х			Х			
Wood Sandpiper	Tringa glareola	8.40	0.00	-	-		М			х			х			
Yellow-billed Duck	Anas undulata	83.19	10.71	-	-	Х	Н			Х			Х			

Pre-construction surveys

As noted above, on-site surveys were conducted at the total assessment area from 08 – 10 January 2022 during the high (wet) season. Surveys were conducted according to a Regime 1 site (low sensitivity) as defined in the best practice guidelines for avifaunal impact studies at solar developments, compiled by BLSA in 2017 (Jenkins *et al.* 2017). A total of 84 species were recorded, of which 13 (15%) were priority species. A total of 2 445 birds were recorded.

The abundance of priority species (Index of Kilometric Abundance i.e. birds/km = IKA) recorded during the drive and walk transects is displayed in Figure 4 below.

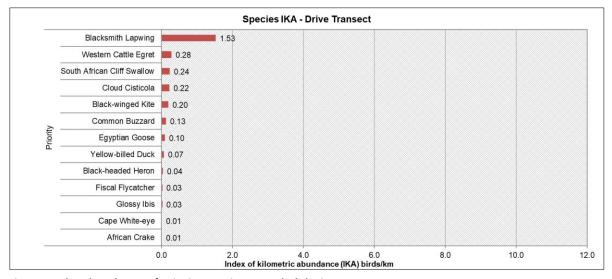


Figure 4: The abundance of priority species recorded during transect counts.

Table 4 lists the priority species which were recorded as incidental records.

Table 4: Priority species which were recorded as incidental records.

Species names	Sci name	Survey 1	Grand total
Black-winged Kite	Elanus caeruleus	15	15
Greater Kestrel	Falco rupicoloides	7	7
Yellow-billed Duck	Anas undulata	2	2
Red-knobbed Coot	Fulica cristata	2	2
Fiscal Flycatcher	Melaenornis silens	2	2
South African Shelduck	Tadorna cana	2	2
Amur Falcon	Falco amurensis	1	1
White-faced Whistling Duck	Dendrocygna viduata	1	1
Blacksmith Lapwing	Vanellus armatus	1	1
Cape Shoveler	Spatula smithii	1	1
Egyptian Goose	Alopochen aegyptiaca	1	1
African Darter	Anhinga rufa	1	1
Spur-winged Goose	Plectropterus gambensis	1	1
Red-billed Teal	Anas erythrorhyncha	1	1
Black-headed Heron	Ardea melanocephala	1	1

¹ It should be noted that the sensitivity criteria in the best practice guidelines for avifaunal impact studies for solar developments, compiled by BirdLife South Africa (BLSA) in 2017 (Jenkins *et al.* 2017) differs from the sensitivity criteria in Protocol for the Specialist Assessment and Minimum Report Content Requirements for Environmental Impacts on Terrestrial Animal Species which was published in October 2020.

_

Grey Heron	Ardea cinerea	1	1
Common Buzzard	Buteo buteo	1	1

The overall abundance of priority species at the total assessment area and immediate environment was moderate, with an average of 2.9 birds/km recorded during drive transect counts. However, no species of conservation concern (SCC) were recorded during site surveys.

See Figure 5 for the location of priority species recorded during the surveys.



Figure 5: Priority species recorded during surveys.

5.2. Identification of Environmental Sensitivities

5.2.1 Sensitivities identified by the National Web-Based Environmental Screening Tool

The study area and immediate environment is classified as **Low to Medium** sensitivity for terrestrial animals according to the Terrestrial Animal Species Theme² (see Figure 6). The medium sensitivity classification is not linked to avifauna. The total assessment area contains only marginal habitat for species of conservation concern (SCC) as defined in the Protocol for the specialist assessment and minimum report content requirements for environmental impacts on terrestrial animal species (Government Gazette No 43855, 30 October 2020, namely listed on the IUCN Red List of Threatened Species or South Africa's National Red List website as Critically Endangered, Endangered or Vulnerable. The absence of SCC was confirmed during the site surveys. Based on these criteria, the study area is correctly classified as **Low** sensitivity for avifauna.

-

² Note that the Avian theme for PV in the Screening Tool is incorrect, as it displays the sensitivities for bats, and not birds.

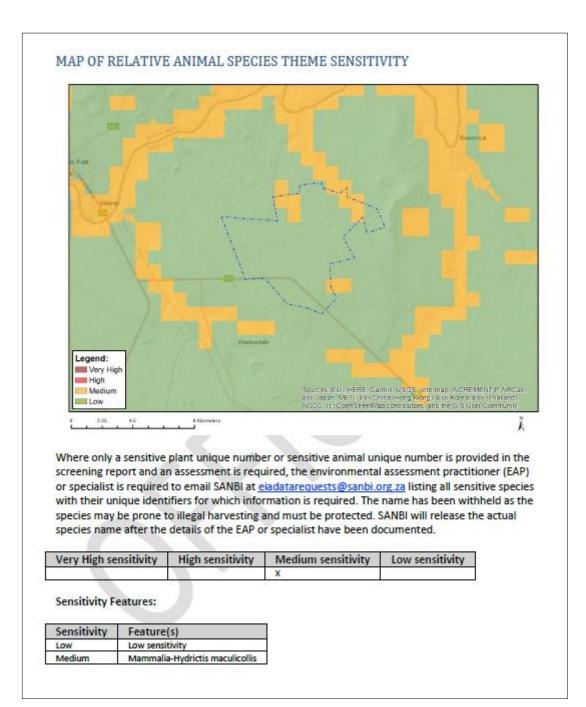


Figure 6: The National Web-Based Environmental Screening Tool map of the Mercury PV site, indicating sensitivities for the Terrestrial Animal Species theme. The medium sensitivity classification is not linked to avifauna.

5.2.2 Specialist Sensitivity Analysis and Verification

The following avifaunal sensitivities were identified at the total assessment area:

Wetlands and pans: The total assessment area contains two drainage lines with associated wetlands, and a pan. Wetlands are important refuges for a number of priority species, including the Marsh Owl that often breeds in the tall rank grassland around wetlands. The wetlands and the pan must be buffered with a 50m solar panel exclusion zone to prevent the disturbance of wetland birds during the construction period, and to allow free access to the wetland for birds commuting to and from the wetland.

See Figure Table 5 and Figures 7-8 for a description of the sensitivity zones in each PV site.

PV site	Pans	Wetlands, drainage lines and pans
Vlakfontein PV 1	•	A large wetland present on the north-western border of the PV site. 50m buffer encroaches slightly into the PV footprint.
Kleinfontein PV 1	1	-
Zaaiplaats PV 1		A drainage line bisects the PV site from the north and terminates in a large wetland on the southern border of the PV site.

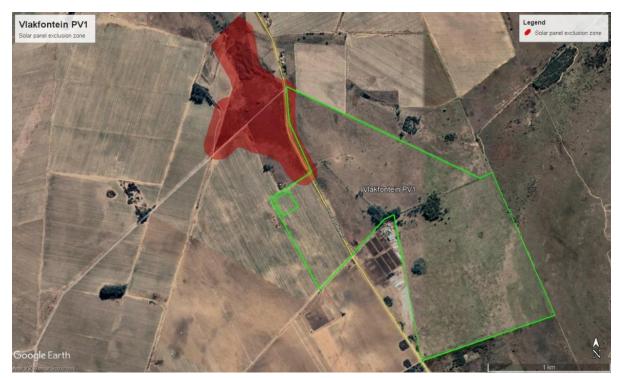


Figure 7: Avifaunal no-go buffer zones at Vlakfontein PV1 site



Figure 8: Avifaunal no-go buffer zones at Zaaiplaats PV1 site

6 Issues, Risks and Impacts

6.1 Identification of Potential Impacts/Risks

The potential impacts identified in the course of the study are:

6.1.1 Construction Phase

- Displacement due to disturbance associated with the construction of the solar PV facility and associated infrastructure.
- Displacement due to habitat transformation associated with the construction of the solar PV facility and associated infrastructure.

6.1.2 Operational Phase

- Collisions with the solar panels
- Entrapment in perimeter fences

6.1.3 Decommissioning Phase

 Displacement due to disturbance associated with the decommissioning of the solar PV plant and associated infrastructure.

7 Impact Assessment

7.1 Introduction

Increasingly, human-induced climate change is recognized as a fundamental driver of biological processes and patterns. Historic climate change is known to have caused shifts in the geographic ranges of many plants and animals, and future climate change is expected to result in even greater

redistributions of species (National Audubon Society 2015). In 2006, the World Wide Fund for Nature (WWF) Australia produced a report on the envisaged impact of climate change on birds worldwide (Wormworth & Mallon, 2006). The report found that:

- Climate change now affects bird species' behaviour, ranges and population dynamics;
- Some bird species are already experiencing strong negative impacts from climate change; and
- In future, subject to greenhouse gas emissions levels and climatic response, climate change will put large numbers of bird species at risk of extinction, with estimates of extinction rates varying from 2 to 72%, depending on the region, climate scenario and potential for birds to shift to new habitat.

Using statistical models based on the North American Breeding Bird Survey and Audubon Christmas Bird Count datasets, the National Audubon Society assessed geographic range shifts through the end of the century for 588 North American bird species during both the summer and winter seasons under a range of future climate change scenarios (National Audubon Society 2015). Their analysis showed the following:

- 314 of 588 species modelled (53%) lose more than half of their current geographic range in all three modelled scenarios.
- For 126 species, loss occurs without accompanying range expansion.
- For 188 species, loss is coupled with the potential to colonize new areas.

Climate sensitivity is an important piece of information to incorporate into conservation planning and adaptive management strategies. The persistence of many birds will depend on their ability to colonize climatically suitable areas outside of current ranges and management actions that target climate change adaptation.

South Africa is among the world's top 10 developing countries required to significantly reduce their carbon emissions (Seymore *et al.* 2014), and the introduction of low-carbon technologies into the country's compliment of power generation will greatly assist with achieving this important objective (Walwyn & Brent 2015). Given that South Africa receives among the highest levels of solar radiation on earth (Fluri 2009; Munzhedi & Sebitosi. 2009), it is clear that solar power generation should feature prominently in future efforts to convert to a more sustainable energy mix in order to combat climate change, also from an avifaunal impact perspective. However, while the expansion of solar power generation is undoubtedly a positive development for avifauna in the longer term in that it will help reduce the effect of climate change and thus habitat transformation, it must also be acknowledged that renewable energy facilities, including solar PV facilities, in themselves have some potential for negative impacts on avifauna.

A literature review reveals a scarcity of published, scientifically examined information regarding large-scale PV plants and birds. The reason for this is mainly that large-scale PV plants are a relatively recent phenomenon. The main source of information for these types of impacts are from compliance reports and a few government-sponsored studies relating to recently constructed solar plants in the south-west United States. In South Africa, only one published scientific study has been completed on the impacts of PV plants in a South African context (Visser *et al.* 2019).

7.2 Impacts associated with PV plants and associated infrastructure

7.2.1 Impact trauma (collisions)

This impact refers to collision-related fatality i.e. fatality resulting from the direct contact of the bird with a project structure(s). This type of fatality has been occasionally documented at solar projects of all technology types (McCrary *et al.* 1986; Hernandez *et al.* 2014; Kagan *et al.* 2014). In some

instances, the bird is not killed outright by the collision impact, but succumbs to predation later, as it cannot avoid predators due to its injured state.

Sheet glass used in commercial and residential buildings has been well established as a hazard for birds. When the sky is reflected in the sheet glass, birds fail to see the building as an obstacle and attempt to fly through the glass, mistaking it for empty space (Loss *et al.* 2014). Although very few cases have been reported it is possible that the reflective surfaces of solar panels could constitute a similar risk to avifauna.

An extremely rare but potentially related problem is the so-called "lake effect" i.e. it seems possible that reflections from solar facilities' infrastructure, particularly large sheets of dark blue photovoltaic panels, may attract birds in flight across the open desert, who mistake the broad reflective surfaces for water (Kagan et al. 2014)3. The unusually high percentage of waterbird mortalities at the Desert Sunlight PV facility in California (44%) may support the "lake effect" hypothesis (West 2014). Although in the case of Desert Sunlight, the proximity of evaporation ponds may act as an additional risk increasing factor, in that birds are both attracted to the water feature and habituated to the presence of an accessible aquatic environment in the area. This may translate into the misinterpretation of diffusely reflected sky or horizontal polarised light source as a body of water. However, due to limited data it would be premature to make any general conclusions about the influence of the lake effect or other factors that contribute to fatality of water-dependent birds. The activity and abundance of waterdependent species near solar facilities may depend on other site-specific or regional factors, such as the surrounding landscape (Walston et al. 2015). Kosciuch et al. (2020) analysed the results from fatality monitoring studies at 10 photovoltaic solar facilities across 13 site years in the Sonoran and Mojave Deserts Bird Conservation Region in California and Nevada in the USA. They found no evidence of mass mortality related to the lake effect despite the occurrence of water water-obligate birds, which rely on water for take-off and landing, occurring at 90% (9/10) of site-years in the Sonoran and Mojave Deserts Bird Conservation Region. However, until such time that enough scientific evidence has been collected to discount the "lake effect" hypothesis completely, it must be considered as a potential source of impacts.

Weekly mortality searches at 20% coverage were conducted at the 250MW, 1300ha California Valley Solar Ranch PV site (Harvey & Associates 2014a and 2014b). According to the information that could be sourced from the internet (two quarterly reports), 152 avian mortalities were reported for the period 16 November 2013 – 15 February 2014, and 54 for the period 16 February 2014 – 15 May 2014, of which approximately 90% were based on feather spots which precluded a finding on the cause of death. These figures give an estimated unadjusted 1 030 mortalities per year, which is obviously an underestimate as it does not include adjustments for carcasses removed by scavengers and missed by searchers. The authors stated clearly that these quarterly reports do not include the results of searcher efficiency trials, carcass removal trials, or data analyses, nor does it include detailed discussions.

In a report by the National Fish and Wildlife Forensic Laboratory (Kagan *et al.* 2014), the cause of avian mortalities was estimated based on opportunistic avian carcass collections at several solar facilities, including the 550MW, 1 600ha Desert Sunlight PV plant. Impact trauma emerged as the highest identifiable cause of avian mortality, but most mortality could not be traced to an identifiable cause.

Walston *et al.* (2015) conducted a comprehensive review of avian fatality data from large scale solar facilities (all technology types) in the USA. Collision as cause of death (19 birds) ranked second at Desert Sunlight PV plant and California Valley Solar Ranch (CVSR) PV plant, after unknown causes.

_

This sould siths

³ This could either result in birds colliding directly with the solar panels or getting stranded and unable to take off again because many aquatic bird species find it very difficult and sometimes impossible to take off from dry land e.g. grebes and cormorants. This exposes them to predation, even if they do not get injured through direct collisions with the panels.

Cause of death could not be determined for over 50% of the fatality observations and many carcasses included in these analyses consisted only of feather spots (feathers concentrated together in a small area) or partial carcasses, thus making determination of cause of death difficult. It is anticipated that some unknown fatalities were caused by predation or some other factor unrelated to the solar project. However, they found that the lack of systematic data collection and standardization was a major impediment in establishing the actual extent and causes of fatalities across all projects.

The only scientific investigation of potential avifaunal impacts that has been performed at a South African PV facility was completed in 2016 at the 96MW Jasper PV solar facility (28°17'53"S, 23°21′56″E) which is located on the Humansrus Farm, approximately 4 km south-east of Groenwater and 30km east of Postmasburg in the Northern Cape Province (Visser et al. 2019). The Jasper PV facility contains 325 360 solar panels over a footprint of 180 hectares with the capacity to deliver 180 000 MWh of renewable electricity annually. The solar panels face north at a fixed 20° angle, reaching a height of approximately 1.86 m relative to ground level with a distance of 3.11 m between successive rows of panels. Mortality surveys were conducted from the 14th of September 2015 until the 6th of December 2015, with a total of seven mortalities recorded among the solar panels which gives an average rate of 0.003 birds per hectare surveyed per month. All fatalities were inferred from feather spots. Extrapolated bird mortality within the solar field at the Jasper PV facility was 435 birds/yr (95% CI 133 - 805). The broad confidence intervals result from the small number of birds detected. The mortality estimate is likely conservative because detection probabilities were based on intact birds, and probably decrease for older carcasses and feather spots. The study concluded inter alia that the short study period, and lack of comparable results from other sources made it difficult to provide a meaningful assessment of avian mortality at PV facilities. It further stated that despite these limitations, the few bird fatalities that were recorded might suggest that there is no significant collisionrelated mortality at the study site. The conclusion was that to fully understand the risk of solar energy development on birds, further collation and analysis of data from solar energy facilities across spatial and temporal scales, based on scientifically rigorous research designs, is required (Visser et al. 2019).

The results of the available literature lack compelling evidence of collisions as a cause of large-scale mortality among birds at PV facilities. However, it is clear from this limited literature survey that the lack of systematic and standardised data collection is a major problem in the assessment of the causes and extent of avian mortality at all types of solar facilities, regardless of the technology employed (Kosciuch *et al.* 2020). Until statistically tested results emerge from existing compliance programmes and more dedicated scientific research, conclusions will inevitably be largely based on professional opinion.

Based on the lack of evidence to the contrary, it is not foreseen that collisions with the solar panels at the PV facility will be a significant impact. The priority species which would most likely be potentially affected by this impact are mostly small, ground-dwelling birds which forage between the solar panels, and a variety of waterbirds which may be potentially at risk due to the "lake effect".

See Table 2 for list of priority species which could potentially be affected by this impact.

7.2.2 Entrapment in perimeter fences

Visser *et al.* 2019 recorded a fence-line fatality (Orange River Francolin *Scleroptila gutturalis*) resulting from the bird being trapped between the inner and outer perimeter fence of the facility. This was further supported by observations of large-bodied birds unable to escape from between the two fences (e.g. Red-crested Korhaan *Lophotis ruficrista*) (Visser *et al.* 2019). Considering that one would expect the birds to be able to take off in the lengthwise direction (parallel to the fences), it seems possible that the birds panicked when they were approached by observers and thus flew into the fence. Another potential problem is birds, particularly owls, that get stuck between the strands of barbed wire fences.

It is not foreseen that entrapment in perimeter fences will be a significant impact for priority species at the PV facility.

See Table 2 for list of priority species which could potentially be affected by this impact.

7.2.3 Displacement due to disturbance and habitat transformation associated with the construction and operation of the solar PV facilities.

Ground-disturbing activities affect a variety of processes in arid areas, including soil density, water infiltration rate, vulnerability to erosion, secondary plant succession, invasion by exotic plant species, and stability of cryptobiotic soil crusts. These processes have the ability – individually and together – to alter habitat quality, often to the detriment of wildlife, including avifauna. Any disturbance and alteration to the semi-desert landscape, including the construction and decommissioning of utility-scale solar energy facilities, has the potential to increase soil erosion. Erosion can physically and physiologically affect plant species and can thus adversely influence primary production and food availability for wildlife (Lovich & Ennen 2011).

Solar energy facilities require substantial site preparation (including the removal of vegetation) that alters topography and, thus, drainage patterns to divert the surface flow associated with rainfall away from facility infrastructure. Channelling runoff away from plant communities can have dramatic negative effects on water availability and habitat quality in arid areas. Areas deprived of runoff from sheet flow support less biomass of perennial and annual plants relative to adjacent areas with uninterrupted water-flow patterns (Lovich & Ennen 2011).

The activities listed below are *typically* associated with the construction and operation of solar facilities and could have direct impacts on avifauna (County of Merced 2014):

- Preparation of solar panel areas for installation, including vegetation clearing, grading, cut and fill;
- Excavation/trenching for water pipelines, cables, fibre-optic lines, and the septic system;
- Construction of piers and building foundations;
- Construction of new dirt or gravel roads and improvement of existing roads;
- Temporary stockpiling and side-casting of soil, construction materials, or other construction wastes:
- Soil compaction, dust, and water runoff from construction sites;
- Increased vehicle traffic;
- Short-term construction-related noise (from equipment) and visual disturbance;
- Degradation of water quality in drainages and other water bodies resulting from project runoff;
- Maintenance of fire breaks and roads; and
- Weed removal, brush clearing, and similar land management activities related to the ongoing operation of the project.

These activities could have an impact on birds breeding, foraging and roosting in or in close proximity through disturbance and transformation of habitat, which could result in temporary or permanent displacement.

In a study comparing the avifaunal habitat use in PV arrays with adjoining managed grassland at airports in the USA, DeVault *et al.* (2014) found that species diversity in PV arrays was reduced compared to the grasslands (37 vs 46), supporting the view that solar development is generally detrimental to wildlife on a local scale.

In order to identify functional and structural changes in bird communities in and around the development footprint, Visser *et al.* (2019) gathered bird transect data at the 180 hectares, 96MW Jasper PV solar facility in the Northern Cape, representing the solar development, boundary, and

untransformed landscape. The study found both bird density and diversity per unit area was higher in the boundary and untransformed landscape, however, the extent therefore was not considered to be statistically significant. This indicates that the PV facility matrix is permeable to most species. However, key environmental features, including available habitat and vegetation quality are most likely the overriding factors influencing species' occurrence and their relative density within the development footprint. The most significant finding of Visser *et al.* (2019) was that the distribution of birds in the landscape changed, from a shrubland to open country and grassland bird community, in response to changes in the distribution and abundance of habitat resources such as food, water and nesting sites. These changes in resource availability patterns were detrimental to some bird species and beneficial to others. Shrubland specialists appeared to be negatively affected by the presence of the PV facility. In contrast, open country/grassland and generalist species, were favoured by its development (Visser *et al.* 2019).

As far as <u>disturbance</u> is concerned, it is likely that all the avifauna, including all the priority species, will be temporarily displaced in the footprint area of the proposed project, either completely or more likely partially (reduced densities) during the construction phase, due to the disturbance associated with the construction activities. This is likely to affect breeding residents most.

As far as displacement, either completely or partially (reduced densities) due to <u>habitat loss and transformation</u> is concerned, it is highly likely that the same pattern of reduced avifaunal densities, perhaps more so for shrubland species than grassland species, as explained above, will manifest itself at the proposed project. In addition, raptors and terrestrial species could also be impacted.

See Table 2 for list of priority species which could potentially be affected by this impact.

7.3 No-go option

The no-go option will result in no additional impacts on avifauna and will result in the ecological status quo being maintained, which will be to the advantage of the avifauna. However, no fatal flaws were identified during the investigations and the total assessment area is already highly transformed, which makes it of limited value for avifauna.

8 Impact rating methodology

Impacts for each PV site are evaluated and assessed in terms of the following criteria:

Extent of	Explanation of extent
impact	
Site	Impacts limited to construction site and direct surrounding area
Local	Impacts affecting environmental elements within the local area / district
Regional	Impacts affecting environmental elements within the province
National	Impacts affecting environmental elements on a national level
Duration of	Explanation of duration
impact	
Short term	0 - 5 years. The impact is reversible in less than 5 years.
Medium term	5 - 15 years. The impact is reversible in less than 15 years.
Long term	>15 years, but where the impacts will cease if the project is decommissioned
Permanent	The impact will continue indefinitely and is irreversible.
Probability of	Explanation of Probability
impact	Explanation of Flobability
Unlikely	The chance of the impact occurring is extremely low
Possible	The impact may occur
Probable	The impact will very likely occur
Definite	Impact will certainly occur
Reversibility of	Explanation of Reversibility Ratings

impact	
Low	The affected environment will not be able to recover from the impact - permanently modified
Medium	The affected environment will only recover from the impact with significant intervention
High	The affected environmental will be able to recover from the impact
Significance of	Explanation of Significance
impact	Explanation of Significance
None	There is no impact at all
Low	Impact is negligible or is of a low order and is likely to have little real effect
Moderate	Impact is real but not substantial
High	Impact is substantial
Very high	Impact is very high and can therefore influence the viability of the project

9 Impact Assessments

See Appendix D for tables summarising the potential impacts on avifauna of the individual PV sites.

A comparison between pre-and post-mitigation phases for each PV site is shown in Table 5 below.

Table 5: Comparison of impacts on environmental parameters pre- and post-mitigation for each PV site

Vlakfontein PV1			
Environmental	Issues	Significance rating prior	Significance rating post
parameter		to mitigation	mitigation
	Displacement of priority species	Moderate	Low
	due to disturbance and habitat		
	destruction associated with		
	construction of the PV facility		
	and associated infrastructure.		
	Mortality of priority species due	Low	Low
	to collisions with solar panels		
	Entrapment of birds in the	Moderate	Low
	perimeter fence		
Avifauna	Displacement of priority species	Moderate	Low
	due to disturbance associated		
	with decommissioning of the PV		
	plant and associated		
	infrastructure.		
	Mortality of priority species due	Low	Low
	to collisions with solar panels		
	Entrapment of birds in the	Moderate	Low
	perimeter fence		
	Displacement of priority species	Moderate	Low
	due to disturbance associated		
	with decommissioning of the PV		
	plant and associated		
	infrastructure.		
Zaaiplaats PV1			
Environmental	Issues	Significance rating prior	Significance rating post
parameter		to mitigation	mitigation
	Displacement of priority species	High	Moderate
	due to disturbance and habitat		
	destruction associated with		
	construction of the PV facility		
	and associated infrastructure.		
	Mortality of priority species due	Low	Low
	to collisions with solar panels		

	Entrapment of birds in the	Moderate	Low
Avifound	perimeter fence	Madayata	Law
Avifauna	Displacement of priority species	Moderate	Low
	due to disturbance associated		
	with decommissioning of the PV		
	plant and associated		
	infrastructure.		
Kleinfontein PV1			
Environmental	Issues	Significance rating prior	Significance rating post
parameter		to mitigation	mitigation
	Displacement of priority species	Moderate	Low
	due to disturbance and habitat		
	destruction associated with		
	construction of the PV facility		
	and associated infrastructure.		
	Mortality of priority species due	Low	Low
	to collisions with solar panels		
	Entrapment of birds in the	Moderate	Low
	perimeter fence		
Avifauna	Displacement of priority species	Moderate	Low
	due to disturbance associated		
	with decommissioning of the PV		
	plant and associated		
	infrastructure.		

10 Environmental Management Programme Inputs

Refer to Appendix C for a description of the key mitigation and monitoring recommendations for each PV site identified for all phases of the project.

11 Final Specialist Statement and Authorisation Recommendation

11.1 Statement and Reasoned Opinion

The total assessment area and immediate environment is classified as Low to Medium sensitivity for terrestrial animals according to the Terrestrial Animal Species Theme. The medium sensitivity classification is not linked to avifauna. The total assessment area contains no confirmed habitat for species of conservation concern (SCC) as defined in the Protocol for the specialist assessment and minimum report content requirements for environmental impacts on terrestrial animal species (Government Gazette No 43855, 30 October 2020, namely listed on the IUCN Red List of Threatened Species or South Africa's National Red List website as Critically Endangered, Endangered or Vulnerable. The absence of SCC was confirmed during the site surveys. Based on these criteria, the study area is correctly classified as Low sensitivity for avifauna. No fatal flaws were discovered during the investigations.

It is recommended that the Vlakfontein PV 1, Kleinfontein PV 1 and Zaaiplaats PV 1 solar facilities are authorised, on condition that the proposed mitigation measures as detailed in the Impact Tables (Appendix D of the report) and the EMPr (Appendix C) are strictly implemented.

12 References

 ANIMAL DEMOGRAPHY UNIT. 2022. The southern African Bird Atlas Project 2. University of Cape Town. http://sabap2.adu.org.za.

- BARRIENTOS R, PONCE C, PALACIN C, MARTÍN CA, MARTÍN B, ET AL. 2012. Wire marking results in a small but significant reduction in avian mortality at power lines: A BACI Designed Study. PLoS ONE 7(3): e32569. doi:10.1371/journal.pone.0032569.
- BIRDLIFE INTERNATIONAL (2022) Country profile: South Africa. Available from http://www.birdlife.org/datazone/country/south-africa.
- COUNTY OF MERCED. 2014. Draft Environmental Impact Report for the Wright Solar Park Conditional Use Permit Application CUP12-017. Public Draft. July. (ICF 00552.13.) Merced, CA. Prepared by ICF International, Sacramento, CA.
- DEVAULT, T. L., SEAMANS, T. W., SCHMIDT, J A., BELANT, J. L., BLACKWELL, B F., MOOERS, N., TYSON, L. A., & VANPELT, L. 2014. "Bird Use of Solar Photovoltaic Installations at US Airports: Implications for Aviation Safety". USDA National Wildlife Research Center Staff Publications. 1418.https://digitalcommons.unl.edu/icwdm_usdanwrc/1418.
- FLURI, T.P. 2009. The potential of concentrating solar power in South Africa. Energy Policy 37: 5075-5080.
- H. T. HARVEY & ASSOCIATES. 2014a. California Valley Solar Ranch Project Avian and Bat Protection Plan Sixth Quarterly Post construction Fatality Report 16 November 2013 - 15 February 2014.
- H. T. HARVEY & ASSOCIATES. 2014b. California Valley Solar Ranch Project Avian and Bat Protection Plan Sixth Quarterly Post construction Fatality Report 16 February 2014 - 15 May 2014.
- HARRISON, J.A., ALLAN, D.G., UNDERHILL, L.G., HERREMANS, M., TREE, A.J., PARKER, V & BROWN, C.J. (eds). 1997. The atlas of southern African birds. Vol 1 & 2. BirdLife South Africa, Johannesburg.
- HERNANDEZ, R.R., *et al.*, 2014, "Environmental Impacts of Utility-Scale Solar Energy," Renewable and Sustainable Energy Reviews 29: 766–779.
- HOCKEY P.A.R., DEAN W.R.J., AND RYAN P.G. 2005. Robert's Birds of Southern Africa, seventh edition. Trustees of the John Voelcker Bird Book Fund, Cape Town.
- JEAL. C. 2017. The impact of a 'trough' Concentrated Solar Power facility on birds and other animals
 in the Northern Cape, South Africa. Minor Dissertation presented in partial fulfilment of the
 requirements for the degree of Master of Science in Conservation Biology. University of Cape Town.
- JENKINS, A.R., RALSTON-PATTON, SMIT- ROBINSON, A.H. 2017. Guidelines for assessing and monitoring the impact of solar power generating facilities on birds in southern Africa. BirdLife South Africa
- KAGAN, R. A., T. C. VINER, P. W. TRAIL, AND E. O. ESPINOZA. 2014. Avian Mortality at Solar Energy Facilities in Southern California: A Preliminary Analysis. National Fish and Wildlife Forensics Laboratory.
- KOSCIUCH K, RISER-ESPINOZA D, GERRINGER M, ERICKSON W. (2020) A summary of bird mortality at photovoltaic utility scale solar facilities in the Southwestern U.S.. PLoS ONE 15(4): e0232034. https://doi.org/10.1371/journal.pone.0232034
- LOSS, S.R., WILL, T., LOSS, S.S., & MARRA, P.P. 2014. Bird-building collisions in the United States: Estimates of annual mortality and species vulnerability. The Condor 116(1):8-23. 2014.
- LOVICH, J.E. and ENNEN, J.R. 2011, Wildlife Conservation and Solar Energy Development in the Desert Southwest, United States, BioScience 61:982–992.
- MARNEWICK, M.D., RETIEF E.F., THERON N.T., WRIGHT D.R., ANDERSON T.A. 2015. Important Bird and Biodiversity Areas of South Africa. Johannesburg: Birdlife South Africa.
- MCCRARY, M. D., R. L. MCKERNAN, R. W. SCHREIBER, W. D. WAGNER, AND T. C. SCIARROTTA. 1986. Avian mortality at a solar energy plant. J. Field Ornithology 57:135-141.
- MUCINA. L. & RUTHERFORD, M.C. (Eds) 2006. The vegetation of South Africa, Lesotho and Swaziland. Strelitzia 19. South African National Biodiversity Institute, Pretoria.
- MUNZHEDI, R. & SEBITOSI, A.B. 2009. Re-drawing the solar map of South Africa for photovoltaic applications. Renewable Energy 34: 165-169.
- NATIONAL AUDUBON SOCIETY. 2015. Audubon's Birds and Climate Change Report: A Primer for Practitioners. National Audubon Society, New York. Contributors: Gary Langham, Justin Schuetz, Candan Soykan, Chad Wilsey, Tom Auer, Geoff LeBaron, Connie Sanchez, Trish Distler. Version 1.3.

- SEYMORE, R., INGLESI-LOTZ, R. & BLIGNAUT, J. 2014. A greenhouse gas emissions inventory for South Africa: a comparative analysis. Renewable & Sustainable Energy Reviews 34: 371-379.
- TAYLOR, M.R., PEACOCK F, & WANLESS R.W (EDS.) 2015. The Eskom Red Data Book of Birds of South Africa, Lesotho and Swaziland. BirdLife South Africa, Johannesburg, South Africa.
- VISSER, E., PEROLD, V., RALSTON-PATON, S., CARDENAL, A.C., RYAN, P.G. 2019. Assessing
 the impacts of a utility-scale photovoltaic solar energy facility on birds in the Northern Cape, South
 Africa. https://doi.org/10.1016/j.renene.2018.08.106 Renewable Energy 133 (2019) 1285 1294.
- WALSTON, L.J. ROLLINS, K.E. SMITH, K.P. LAGORY, K.E. SINCLAIR, K. TURCHI, C. WENDELIN, T. & SOUDER, H. A. 2015. Review of Avian Monitoring and Mitigation Information at Existing Utility-Scale Solar Facilities. U.S. Department of Energy, SunShot Initiative and Office of Energy Efficiency & Renewable Energy. April 2015.
- WALWYN, D.R., BRENT A.C. 2015. Renewable energy gathers steam in South Africa. Renewable and Sustainable Energy 41: 390-401.
- WEST (Western EcoSystems Technology, Inc.), 2014, Sources of Avian Mortality and Risk Factors Based on Empirical Data from Three Photovoltaic Solar Facilities, prepared by Western EcoSystems Technology, Inc., June 17.
- WORMWORTH, J. & MALLON, K. 2006. Bird Species and Climate Change. WWF Australia.
 Sydney, NSW, Australia.

Appendices

Appendix A: Specialist Expertise

Appendix B: Species List

Appendix C: Environmental Management Plans

Appendix D: Impact Ratings

APPENDIX A - SPECIALIST EXPERTISE

Curriculum vitae: Chris van Rooyen

Profession/Specialisation : Avifaunal Specialist

Highest Qualification : BA LLB
Nationality : South African
Years of experience : 25 years

Key Experience

Chris van Rooyen has twenty-two years' experience in the assessment of avifaunal interactions with industrial infrastructure. He was employed by the Endangered Wildlife Trust as head of the Eskom-EWT Strategic Partnership from 1996 to 2007, which has received international acclaim as a model of co-operative management between industry and natural resource conservation. He is an acknowledged global expert in this field and has consulted in South Africa, Namibia, Botswana, Lesotho, New Zealand, Texas, New Mexico and Florida. He also has extensive project management experience and he has received several management awards from Eskom for his work in the Eskom-EWT Strategic Partnership. He is the author and/or co-author of 17 conference papers, co-author of two book chapters, several research reports and the current best practice guidelines for avifaunal monitoring at wind farm sites. He has completed around 130 power line assessments; and has to date been employed as specialist avifaunal consultant on more than 50 renewable energy generation projects. He has also conducted numerous risk assessments on existing power lines infrastructure. He also works outside the electricity industry and he has done a wide range of bird impact assessment studies associated with various residential and industrial developments. He serves on the Birds and Wind Energy Specialist Group which was formed in 2011 to serve as a liaison body between the ornithological community and the wind industry.

Key Project Experience

Bird Impact Assessment Studies and avifaunal monitoring for wind-powered generation facilities:

- 1. Eskom Klipheuwel Experimental Wind Power Facility, Western Cape
- 2. Mainstream Wind Facility Jeffreys Bay, Eastern Cape (EIA and monitoring)
- 3. Biotherm, Swellendam, (Excelsior), Western Cape (EIA and monitoring)
- 4. Biotherm, Napier, (Matjieskloof), Western Cape (pre-feasibility)
- 5. Windcurrent SA, Jeffreys Bay, Eastern Cape (2 sites) (EIA and monitoring)
- 6. Caledon Wind, Caledon, Western Cape (EIA)
- 7. Innowind (4 sites), Western Cape (EIA)
- 8. Renewable Energy Systems (RES) Oyster Bay, Eastern Cape (EIA and monitoring)
- 9. Oelsner Group (Kerriefontein), Western Cape (EIA)
- 10. Oelsner Group (Langefontein), Western Cape (EIA)
- 11. InCa Energy, Vredendal Wind Energy Facility Western Cape (EIA)
- 12. Mainstream Loeriesfontein Wind Energy Facility (EIA and monitoring)
- 13. Mainstream Noupoort Wind Energy Facility (EIA and monitoring)
- 14. Biotherm Port Nolloth Wind Energy Facility (Monitoring)
- 15. Biotherm Laingsburg Wind Energy Facility (EIA and monitoring)
- 16. Langhoogte Wind Energy Facility (EIA)
- 17. Vleesbaai Wind Energy Facility (EIA and monitoring)
- 18. St. Helena Bay Wind Energy Facility (EIA and monitoring)
- 19. Electrawind, St Helena Bay Wind Energy Facility (EIA and monitoring)
- 20. Electrawind, Vredendal Wind Energy Facility (EIA)
- 21. SAGIT, Langhoogte and Wolseley Wind Energy facilities
- 22. Renosterberg Wind Energy Project 12-month preconstruction avifaunal monitoring project
- 23. De Aar North (Mulilo) Wind Energy Project 12-month preconstruction avifaunal monitoring project
- 24. De Aar South (Mulilo) Wind Energy Project 12-month bird monitoring
- 25. Namies Aggenys Wind Energy Project 12-month bird monitoring
- 26. Pofadder Wind Energy Project 12-month bird monitoring
- 27. Dwarsrug Loeriesfontein Wind Energy Project 12-month bird monitoring
- 28. Waaihoek Utrecht Wind Energy Project 12-month bird monitoring
- 29. Amathole Butterworth Utrecht Wind Energy Project 12-month bird monitoring & EIA specialist
- 30. Phezukomoya and San Kraal Wind Energy Projects 12-month bird monitoring & EIA specialist study

- (Innowind)
- 31. Beaufort West Wind Energy Facility 12-month bird monitoring & EIA specialist study (Mainstream)
- 32. Leeuwdraai Wind Energy Facility 12-month bird monitoring & EIA specialist study (Mainstream)
- 33. Sutherland Wind Energy Facility 12-month bird monitoring (Mainstream)
- 34. Maralla Wind Energy Facility 12-month bird monitoring & EIA specialist study (Biotherm)
- 35. Esizayo Wind Energy Facility 12-month bird monitoring & EIA specialist study (Biotherm)
- 36. Humansdorp Wind Energy Facility 12-month bird monitoring & EIA specialist study (Cennergi)
- 37. Aletta Wind Energy Facility 12-month bird monitoring & EIA specialist study (Biotherm)
- 38. Eureka Wind Energy Facility 12-month bird monitoring & EIA specialist study (Biotherm)
- 39. Makambako Wind Energy Facility (Tanzania) 12-month bird monitoring & EIA specialist study (Windlab)
- 40. R355 Wind Energy Facility 12-month bird monitoring (Mainstream)
- 41. Groenekloof Wind Energy Facility 12-month bird monitoring & EIA specialist study (Mulilo)
- 42. Tsitsikamma Wind Energy Facility 24-months post-construction monitoring (Cennergi)
- 43. Noupoort Wind Energy Facility 24-months post-construction monitoring (Mainstream)
- 44. Kokerboom Wind Energy Facility 12-month bird monitoring & EIA specialist study (Business Venture Investments)
- 45. Kuruman Wind Energy Facility 12-month bird monitoring & EIA specialist study (Mulilo)
- 46. Dassieklip Wind Energy Facility 3 years post-construction monitoring (Biotherm)
- 47. Loeriesfontein 2 Wind Energy Facility 2 years post-construction monitoring (Mainstream)
- 48. Khobab Wind Energy Facility 2 years post-construction monitoring (Mainstream)
- 49. Excelsior Wind Energy Facility 18 months construction phase monitoring (Biotherm)
- 50. Boesmansberg Wind Energy Facility 12-months pre-construction bird monitoring (juwi)
- 51. Mañhica Wind Energy Facility, Mozambique, 12-months pre-construction monitoring (Windlab)
- 52. Kwagga Wind Energy Facility, Beaufort West, 12-months pre-construction monitoring (ABO)
- 53. Pienaarspoort Wind Energy Facility, Touws River, Western Cape, 12-months pre-construction monitoring (ABO).
- 54. Koup 1 and 2 Wind Energy Facilities, Beaufort West, Western Cape, 12 months pre-construction monitoring (Genesis Eco-energy)
- 55. Duiker Wind Energy Facility, Vredendal, Western Cape 12 months pre-construction monitoring (ABO)
- 56. Perdekraal East Wind Energy Facility, Touws River, Western Cape, 18 months construction phase monitoring (Mainstream).
- 57. Swellendam Wind Energy Facility, Western Cape, 12-month pre-construction monitoring (Veld Renewables)
- 58. Lombardskraal Wind Energy Facility, Western Cape, 12-month pre-construction monitoring (Enertrag SA)
- 59. Mainstream Mercury & Heuweltjies Wind Energy Facilities, Western Cape, 12-month pre-construction monitoring (Mainstream)
- 60. Great Karoo Wind Energy Facility, Northern Cape, 12-month pre-construction monitoring (African Green Ventures).
- 61. Mpumalanga & Gauteng Wind and Hybrid Energy Facilities (6x), pre-construction monitoring (Enertrag SA)
- 62. Dordrecht Wind Energy Facilities, Eastern Cape, Screening Report (Enertrag SA)
- 63. Dordrecht Wind Energy Facilities, Eastern Cape, Screening Report (ACED)
- 64. Nanibees North & South Wind Energy Facilities, Northern Cape, Screening Report (juwi)
- 65. Sutherland Wind Energy Facilities, Northern Cape, Screening Report (WKN Windcurrent)
- 66. Pofadder Wind Energy Facility, Northern Cape, Screening Report (Atlantic Energy)
- 67. Haga Wind Energy Facility, Eastern Cape, Amendment Report (WKN Windcurrent)
- 68. Banken Wind Energy Facility, Northern Cape, Screening Report (Atlantic Energy)
- 69. Hartebeest Wind Energy Facility, Western Cape, 12-month pre-construction monitoring (juwi).

Bird Impact Assessment Studies for Solar Energy Plants:

- 1. Concentrated Solar Power Plant, Upington, Northern Cape.
- 2. Globeleq De Aar and Droogfontein Solar PV Pre- and Post-construction avifaunal monitoring
- 3. JUWI Kronos PV project, Copperton, Northern Cape
- 4. Sand Draai CSP project, Groblershoop, Northern Cape
- 5. Biotherm Helena PV Project, Copperton, Northern Cape
- 6. Biotherm Letsiao CSP Project, Aggeneys, Northern Cape
- 7. Biotherm Enamandla PV Project, Aggeneys, Northern Cape

- 8. Biotherm Sendawo PV Project, Vryburg, North-West
- 9. Biotherm Tlisitseng PV Project, Lichtenburg, North-West
- 10. JUWI Hotazel Solar Park Project, Hotazel, Northern Cape
- 11. Namakwa Solar Project, Aggeneys, Northern Cape
- 12. Brypaal Solar Power Project, Kakamas, Northern Cape
- 13. ABO Vryburg 1,2,3 Solar PV Project, Vryburg, North-West
- 14. Scatec Solar Kenhardt PV 4, PV 5 and PV6 Projects, Kenhardt, Northern Cape
- 15. NamPower CSP Facility near Arandis, Namibia
- 16. Dayson Klip PV Facility near Upington, Northern Cape
- 17. Geelkop PV Facility near Upington, Northern Cape
- 18. Oya PV Facility, Ceres, Western Cape
- 19. Vrede and Rondawel PV Facilities, Free State
- 20. Veroniva Ceres PV Facilities, Western Cape
- 21. Leeudoringstad PV Facility, North-West

Bird Impact Assessment Studies for the following overhead line projects:

- 1. Chobe 33kV Distribution line
- 2. Athene Umfolozi 400kV
- 3. Beta-Delphi 400kV
- 4. Cape Strengthening Scheme 765kV
- 5. Flurian-Louis-Trichardt 132kV
- 6. Ghanzi 132kV (Botswana)
- 7. Ikaros 400kV
- 8. Matimba-Witkop 400kV
- 9. Naboomspruit 132kV
- 10. Tabor-Flurian 132kV
- 11. Windhoek Walvisbaai 220 kV (Namibia)
- 12. Witkop-Overyssel 132kV
- 13. Breyten 88kV
- 14. Adis-Phoebus 400kV
- 15. Dhuva-Janus 400kV
- 16. Perseus-Mercury 400kV
- 17. Gravelotte 132kV
- 18. Ikaros 400 kV
- 19. Khanye 132kV (Botswana)
- 20. Moropule Thamaga 220 kV (Botswana)
- 21. Parys 132kV
- 22. Simplon Everest 132kV
- 23. Tutuka-Alpha 400kV
- 24. Simplon-Der Brochen 132kV
- 25. Big Tree 132kV
- 26. Mercury-Ferrum-Garona 400kV
- 27. Zeus-Perseus 765kV
- 28. Matimba B Integration Project
- 29. Caprivi 350kV DC (Namibia)
- 30. Gerus-Mururani Gate 350kV DC (Namibia)
- 31. Mmamabula 220kV (Botswana)
- 32. Steenberg-Der Brochen 132kV
- 33. Venetia-Paradise T 132kV
- 34. Burgersfort 132kV
- 35. Majuba-Umfolozi 765kV
- 36. Delta 765kV Substation
- 37. Braamhoek 22kV
- 38. Steelpoort Merensky 400kV
- 39. Mmamabula Delta 400kV
- 40. Delta Epsilon 765kV
- 41. Gerus-Zambezi 350kV DC Interconnector: Review of proposed avian mitigation measures for the Okavango and Kwando River crossings

- 42. Giyani 22kV Distribution line
- 43. Liqhobong-Kao 132/11kV distribution power line, Lesotho
- 44. 132kV Leslie Wildebeest distribution line
- 45. A proposed new 50 kV Spoornet feeder line between Sishen and Saldanha
- 46. Cairns 132kv substation extension and associated power lines
- 47. Pimlico 132kv substation extension and associated power lines
- 48. Gyani 22kV
- 49. Matafin 132kV
- 50. Nkomazi_Fig Tree 132kV
- 51. Pebble Rock 132kV
- 52. Reddersburg 132kV
- 53. Thaba Combine 132kV
- 54. Nkomati 132kV
- 55. Louis Trichardt Musina 132kV
- 56. Endicot 44kV
- 57. Apollo Lepini 400kV
- 58. Tarlton-Spring Farms 132kV
- 59. Kuschke 132kV substation
- 60. Bendstore 66kV Substation and associated lines
- 61. Kuiseb 400kV (Namibia)
- 62. Gyani-Malamulele 132kV
- 63. Watershed 132kV
- 64. Bakone 132kV substation
- 65. Eerstegoud 132kV LILO lines
- 66. Kumba Iron Ore: SWEP Relocation of Infrastructure
- 67. Kudu Gas Power Station: Associated power lines
- 68. Steenberg Booysendal 132kV
- 69. Toulon Pumps 33kV
- 70. Thabatshipi 132kV
- 71. Witkop-Silica 132kV
- 72. Bakubung 132kV
- 73. Nelsriver 132kV
- 74. Rethabiseng 132kV
- 75. Tilburg 132kV
- 76. GaKgapane 66kV
- 77. Knobel Gilead 132kV
- 78. Bochum Knobel 132kV
- 79. Madibeng 132kV
- 80. Witbank Railway Line and associated infrastructure
- 81. Spencer NDP phase 2 (5 lines)
- 82. Akanani 132kV
- 83. Hermes-Dominion Reefs 132kV
- 84. Cape Pensinsula Strengthening Project 400kV
- 85. Magalakwena 132kV
- 86. Benficosa 132kV
- 87. Dithabaneng 132kV
- 88. Taunus Diepkloof 132kV
- 89. Taunus Doornkop 132kV
- 90. Tweedracht 132kV
- 91. Jane Furse 132kV
- 92. Majeje Sub 132kV
- 93. Tabor Louis Trichardt 132kV
- 94. Riversong 88kV
- 95. Mamatsekele 132kV
- 96. Kabokweni 132kV
- 97. MDPP 400kV Botswana
- 98. Marble Hall NDP 132kV
- 99. Bokmakiere 132kV Substation and LILO lines
- 100. Styldrift 132kV
- 101. Taunus Diepkloof 132kV

- 102. Bighorn NDP 132kV
- 103. Waterkloof 88kV
- 104. Camden Theta 765kV
- 105. Dhuva Minerva 400kV Diversion
- 106. Lesedi Grootpan 132kV
- 107. Waterberg NDP
- 108. Bulgerivier Dorset 132kV
- 109. Bulgerivier Toulon 132kV
- 110. Nokeng-Fluorspar 132kV
- 111. Mantsole 132kV
- 112. Tshilamba 132kV
- 113. Thabamoopo Tshebela Nhlovuko 132kV
- 114. Arthurseat 132kV
- 115. Borutho 132kV MTS
- 116. Volspruit Potgietersrus 132kV
- 117. Neotel Optic Fibre Cable Installation Project: Western Cape
- 118. Matla-Glockner 400kV
- 119. Delmas North 44kV
- 120. Houwhoek 11kV Refurbishment
- 121. Clau-Clau 132kV
- 122. Ngwedi-Silwerkrans 134kV
- 123. Nieuwehoop 400kV walk-through
- 124. Booysendal 132kV Switching Station
- 125. Tarlton 132kV
- 126. Medupi Witkop 400kV walk-through
- 127. Germiston Industries Substation
- 128. Sekgame 132kV
- 129. Botswana South Africa 400kV Transfrontier Interconnector
- 130. Syferkuil Rampheri 132kV
- 131. Queens Substation and associated 132kV powerlines
- 132. Oranjemond 400kV Transmission line
- 133. Aries Helios Juno walk-down
- 134. Kuruman Phase 1 and 2 Wind Energy facilities 132kV Grid connection
- 135. Transnet Thaba 132kV

Bird Impact Assessment Studies for the following residential and industrial developments:

- 1. Lizard Point Golf Estate
- 2. Lever Creek Estates
- 3. Leloko Lifestyle Estates
- 4. Vaaloewers Residential Development
- 5. Clearwater Estates Grass Owl Impact Study
- 6. Somerset Ext. Grass Owl Study
- 7. Proposed Three Diamonds Trading Mining Project (Portion 9 and 15 of the Farm Blesbokfontein)
- 8. N17 Section: Springs to Leandra "Borrow Pit 12 And Access Road On (Section 9, 6 And 28 Of the Farm Winterhoek 314 Ir)
- 9. South African Police Services Gauteng Radio Communication System: Portion 136 Of the Farm 528 Jq, Lindley.
- Report for the proposed upgrade and extension of the Zeekoegat Wastewater Treatment Works, Gauteng.
- 11. Bird Impact Assessment for Portion 265 (a portion of Portion 163) of the farm Rietfontein 189-JR, Gauteng.
- 12. Bird Impact Assessment Study for Portions 54 and 55 of the Farm Zwartkop 525 JQ, Gauteng.
- 13. Bird Impact Assessment Study Portions 8 and 36 of the Farm Nooitgedacht 534 JQ, Gauteng.
- 14. Shumba's Rest Bird Impact Assessment Study
- Randfontein Golf Estate Bird Impact Assessment Study
- 16. Zilkaatsnek Wildlife Estate
- 17. Regenstein Communications Tower (Namibia)
- 18. Avifaunal Input into Richards Bay Comparative Risk Assessment Study

- 19. Maquasa West Open Cast Coal Mine
- 20. Glen Erasmia Residential Development, Kempton Park, Gauteng
- 21. Bird Impact Assessment Study, Weltevreden Mine, Mpumalanga
- 22. Bird Impact Assessment Study, Olifantsvlei Cemetery, Johannesburg
- 23. Camden Ash Disposal Facility, Mpumalanga
- 24. Lindley Estate, Lanseria, Gauteng
- 25. Proposed open cast iron ore mine on the farm Lylyveld 545, Northern Cape
- 26. Avifaunal monitoring for the Sishen Mine in the Northern Cape as part of the EMPr requirements
- 27. Steelpoort CNC Bird Impact Assessment Study

Professional affiliations

I work under the supervision of and in association with Albert Froneman (MSc Conservation Biology) (SACNASP Zoological Science Registration number 400177/09) as stipulated by the Natural Scientific Professions Act 27 of 2003.

Curriculum vitae: Albert Froneman

Profession/Specialisation : Avifaunal Specialist

Highest Qualification : MSc (Conservation Biology)

Nationality : South African Years of experience : 20 years

Key Qualifications

Albert Froneman (Pr.Sci.Nat) has more than 18 years' experience in the management of avifaunal interactions with industrial infrastructure. He holds a M.Sc. degree in Conservation Biology from the University of Cape Town. He managed the Airports Company South Africa (ACSA) – Endangered Wildlife Trust Strategic Partnership from 1999 to 2008 which has been internationally recognized for its achievements in addressing airport wildlife hazards in an environmentally sensitive manner at ACSA's airports across South Africa. Albert is recognized worldwide as an expert in the field of bird hazard management on airports and has worked in South Africa, Swaziland, Botswana, Namibia, Kenya, Israel, and the USA. He has served as the vice chairman of the International Bird Strike Committee and has presented various papers at international conferences and workshops. At present he is consulting to ACSA with wildlife hazard management on all their airports. He also an accomplished specialist ornithological consultant outside the aviation industry and has completed a wide range of bird impact assessment studies. He has co-authored many avifaunal specialist studies and pre-construction monitoring reports for proposed renewable energy developments across South Africa. He also has vast experience in using Geographic Information Systems to analyse and interpret avifaunal data spatially and derive meaningful conclusions. Since 2009 Albert has been a registered Professional Natural Scientist (reg. nr 400177/09) with The South African Council for Natural Scientific Professions, specialising in Zoological Science.

Key Project Experience

Renewable Energy Facilities -avifaunal monitoring projects in association with Chris van Rooyen Consulting

- 1. Jeffrey's Bay Wind Farm 12-months preconstruction avifaunal monitoring project
- 2. Oysterbay Wind Energy Project 12-months preconstruction avifaunal monitoring project
- 3. Ubuntu Wind Energy Project near Jeffrey's Bay 12-months preconstruction avifaunal monitoring project
- 4. Bana-ba-Pifu Wind Energy Project near Humansdorp 12-months preconstruction avifaunal monitoring project
- 5. Excelsior Wind Energy Project near Caledon 12-months preconstruction avifaunal monitoring project
- 6. Laingsburg Spitskopvlakte Wind Energy Project 12-months preconstruction avifaunal monitoring project
- 7. Loeriesfontein Wind Energy Project Phase 1, 2 & 3 12-months preconstruction avifaunal monitoring project
- 8. Noupoort Wind Energy Project 12-months preconstruction avifaunal monitoring project
- 9. Vleesbaai Wind Energy Project 12-months preconstruction avifaunal monitoring project
- 10. Port Nolloth Wind Energy Project 12-months preconstruction avifaunal monitoring project
- 11. Langhoogte Caledon Wind Energy Project 12-months preconstruction avifaunal monitoring project
- 12. Lunsklip Stilbaai Wind Energy Project 12-months preconstruction avifaunal monitoring project
- 13. Indwe Wind Energy Project 12-months preconstruction avifaunal monitoring project
- 14. Zeeland St Helena bay Wind Energy Project 12-months preconstruction avifaunal monitoring project
- 15. Wolseley Wind Energy Project 12-months preconstruction avifaunal monitoring project
- 16. Renosterberg Wind Energy Project 12-months preconstruction avifaunal monitoring project
- 17. De Aar North (Mulilo) Wind Energy Project 12-months preconstruction avifaunal monitoring project (2014)
- 18. De Aar South (Mulilo) Wind Energy Project 12-months bird monitoring
- 19. Namies Aggenys Wind Energy Project 12-months bird monitoring
- 20. Pofadder Wind Energy Project 12-months bird monitoring
- 21. Dwarsrug Loeriesfontein Wind Energy Project 12-months bird monitoring
- 22. Waaihoek Utrecht Wind Energy Project 12-months bird monitoring
- 23. Amathole Butterworth Utrecht Wind Energy Project 12-months bird monitoring & EIA specialist study
- 24. De Aar and Droogfontein Solar PV Pre- and Post-construction avifaunal monitoring
- 25. Makambako Wind Energy Facility (Tanzania) 12-month bird monitoring & EIA specialist study (Windlab)
- 26. R355 Wind Energy Facility 12-month bird monitoring (Mainstream)
- 27. Groenekloof Wind Energy Facility 12-month bird monitoring & EIA specialist study (Mulilo)
- 28. Tsitsikamma Wind Energy Facility 24-months post-construction monitoring (Cennergi)

- 29. Noupoort Wind Energy Facility 24-months post-construction monitoring (Mainstream)
- Kokerboom Wind Energy Facility 12-month bird monitoring & EIA specialist study (Business Venture Investments)
- 31. Kuruman Wind Energy Facility 12-month bird monitoring & EIA specialist study (Mulilo)
- 32. Mañhica Wind Energy Facility 12-month bird monitoring & EIA specialist study (Windlab)
- 33. Kwagga Wind Energy Facility, Beaufort West, 12-months pre-construction monitoring (ABO)
- 34. Pienaarspoort Wind Energy Facility, Touws River, Western Cape, 12-months pre-construction monitoring (ABO). Koup 1 and 2 Wind Energy Facilities, Beaufort West, Western Cape, 12 months pre-construction monitoring (Genesis Eco-energy)
- 35. Duiker Wind Energy Facility, Vredendal, Western Cape 12 months pre-construction monitoring (ABO)
- 36. Perdekraal East Wind Energy Facility, Touws River, Western Cape, 18 months construction phase monitoring (Mainstream).
- 37. Swellendam Wind Energy Facility, Western Cape, 12-month pre-construction monitoring (Veld Renewables)
- 38. Lombardskraal Wind Energy Facility, Western Cape, 12-month pre-construction monitoring (Enertrag SA)
- 39. Mainstream Mercury & Heuweltjies Wind Energy Facilities, Western Cape, 12-month pre-construction monitoring (Mainstream)
- 40. Great Karoo Wind Energy Facility, Northern Cape, 12-month pre-construction monitoring (African Green Ventures).
- 41. Mpumalanga & Gauteng Wind and Hybrid Energy Facilities (6x), pre-construction monitoring (Enertrag SA)
- 42. Dordrecht Wind Energy Facilities, Eastern Cape, Screening Report (Enertrag SA)
- 43. Dordrecht Wind Energy Facilities, Eastern Cape, Screening Report (ACED)
- 44. Nanibees North & South Wind Energy Facilities, Northern Cape, Screening Report (juwi)
- 45. Sutherland Wind Energy Facilities, Northern Cape, Screening Report (WKN Windcurrent)
- 46. Pofadder Wind Energy Facility, Northern Cape, Screening Report (Atlantic Energy)
- 47. Haga Haga Wind Energy Facility, Eastern Cape, Amendment Report (WKN Windcurrent)
- 48. Banken Wind Energy Facility, Northern Cape, Screening Report (Atlantic Energy)
- 49. Hartebeest Wind Energy Facility, Western Cape, 12-month pre-construction monitoring (juwi).

Bird Impact Assessment studies and / or GIS analysis:

- 1. Aviation Bird Hazard Assessment Study for the proposed Madiba Bay Leisure Park adjacent to Port Elizabeth Airport.
- Extension of Runway and Provision of Parallel Taxiway at Sir Seretse Khama Airport, Botswana Bird / Wildlife Hazard Management Specialist Study
- 3. Maun Airport Improvements Bird / Wildlife Hazard Management Specialist Study
- 4. Bird Impact Assessment Study Bird Helicopter Interaction The Bitou River, Western Cape Province South Africa
- 5. Proposed La Mercy Airport Bird Aircraft interaction specialists study using bird detection radar to assess swallow flocking behaviour
- 6. KwaZulu Natal Power Line Vulture Mitigation Project GIS analysis
- 7. Perseus-Zeus Powerline EIA GIS Analysis
- 8. Southern Region Pro-active GIS Blue Crane Collision Project.
- 9. Specialist advisor ~ Implementation of a bird detection radar system and development of an airport wildlife hazard management and operational environmental management plan for the King Shaka International Airport
- 10. Matsapha International Airport bird hazard assessment study with management recommendations
- 11. Evaluation of aviation bird strike risk at candidate solid waste disposal sites in the Ekurhuleni Metropolitan Municipality
- 12. Gateway Airport Authority Limited Gateway International Airport, Polokwane: Bird hazard assessment; Compile a bird hazard management plan for the airport
- 13. Bird Specialist Study Evaluation of aviation bird strike risk at the Mwakirunge Landfill site near Mombasa Kenya
- 14. Bird Impact Assessment Study Proposed Weltevreden Open Cast Coal Mine Belfast, Mpumalanga
- 15. Avian biodiversity assessment for the Mafube Colliery Coal mine near Middelburg Mpumalanga
- 16. Avifaunal Specialist Study SRVM Volspruit Mining project Mokopane Limpopo Province
- 17. Avifaunal Impact Assessment Study (with specific reference to African Grass Owls and other Red List species) Stone Rivers Arch

- 18. Airport bird and wildlife hazard management plan and training to Swaziland Civil Aviation Authority (SWACAA) for Matsapha and Sikhupe International Airports
- 19. Avifaunal Impact Scoping & EIA Study Renosterberg Wind Farm and Solar PV site
- Bird Impact Assessment Study Proposed 60 year Ash Disposal Facility near to the Kusile Power Station
- 21. Avifaunal pre-feasibility assessment for the proposed Montrose dam, Mpumalanga
- 22. Bird Impact Assessment Study Proposed ESKOM Phantom Substation near Knysna, Western Cape
- 23. Habitat sensitivity map for Denham's Bustard, Blue Crane and White-bellied Korhaan in the Kouga Municipal area of the Eastern Cape Province
- 24. Swaziland Civil Aviation Authority Sikhuphe International Airport Bird hazard management assessment
- 25. Avifaunal monitoring extension of Specialist Study SRVM Volspruit Mining project Mokopane Limpopo Province
- 26. Avifaunal Specialist Study Rooikat Hydro Electric Dam Hope Town, Northern Cape
- 27. The Stewards Pan Reclamation Project Bird Impact Assessment study
- 28. Airports Company South Africa Avifaunal Specialist Consultant Airport Bird and Wildlife Hazard Mitigation

Geographic Information System analysis & maps

- 1. ESKOM Power line Makgalakwena EIA GIS specialist & map production
- 2. ESKOM Power line Benficosa EIA GIS specialist & map production
- 3. ESKOM Power line Riversong EIA GIS specialist & map production
- 4. ESKOM Power line Waterberg NDP EIA GIS specialist & map production
- 5. ESKOM Power line Bulge Toulon EIA GIS specialist & map production
- 6. ESKOM Power line Bulge DORSET EIA GIS specialist & map production
- 7. ESKOM Power lines Marblehall EIA GIS specialist & map production
- 8. ESKOM Power line Grootpan Lesedi EIA GIS specialist & map production
- 9. ESKOM Power line Tanga EIA GIS specialist & map production
- 10. ESKOM Power line Bokmakierie EIA GIS specialist & map production
- 11. ESKOM Power line Rietfontein EIA GIS specialist & map production
- 12. Power line Anglo Coal EIA GIS specialist & map production
- 13. ESKOM Power line Camcoll Jericho EIA GIS specialist & map production
- 14. Hartbeespoort Residential Development GIS specialist & map production
- 15. ESKOM Power line Mantsole EIA GIS specialist & map production
- 16. ESKOM Power line Nokeng Flourspar EIA GIS specialist & map production
- 17. ESKOM Power line Greenview EIA GIS specialist & map production
- 18. Derdepoort Residential Development GIS specialist & map production
- 19. ESKOM Power line Boynton EIA GIS specialist & map production
- 20. ESKOM Power line United EIA GIS specialist & map production
- 21. ESKOM Power line Gutshwa & Malelane EIA GIS specialist & map production
- 22. ESKOM Power line Origstad EIA GIS specialist & map production
- 23. Zilkaatsnek Development Public Participation –map production
- 24. Belfast Paarde Power line GIS specialist & map production
- 25. Solar Park Solar Park Integration Project Bird Impact Assessment Study avifaunal GIS analysis.
- 26. Kappa-Omega-Aurora 765kV Bird Impact Assessment Report Avifaunal GIS analysis.
- 27. Gamma Kappa 2nd 765kV Bird Impact Assessment Report Avifaunal GIS analysis.
- 28. ESKOM Power line Kudu-Dorstfontein Amendment EIA GIS specialist & map production.
- 29. Proposed Heilbron filling station EIA GIS specialist & map production
- 30. ESKOM Lebatlhane EIA GIS specialist & map production
- 31. ESKOM Pienaars River CNC EIA GIS specialist & map production
- 32. ESKOM Lemara Phiring Ohrigstad EIA GIS specialist & map production
- 33. ESKOM Pelly-Warmbad EIA GIS specialist & map production
- 34. ESKOM Rosco-Bracken EIA GIS specialist & map production
- 35. ESKOM Ermelo-Uitkoms EIA GIS specialist & map production
- 36. ESKOM Wisani bridge EIA GIS specialist & map production
- 37. City of Tswane New bulkfeeder pipeline projects x3 Map production
- 38. ESKOM Lebohang Substation and 132kV Distribution Power Line Project Amendment GIS specialist & map production
- 39. ESKOM Geluk Rural Powerline GIS & Mapping
- 40. Eskom Kimberley Strengthening Phase 4 Project GIS & Mapping

- 41. ESKOM Kwaggafontein Amandla Amendment Project GIS & Mapping
- 42. ESKOM Lephalale CNC GIS Specialist & Mapping
- 43. ESKOM Marken CNC GIS Specialist & Mapping
- 44. ESKOM Lethabong substation and powerlines GIS Specialist & Mapping
- 45. ESKOM Magopela- Pitsong 132kV line and new substation GIS Specialist & Mapping

Professional affiliations

South African Council for Natural Scientific Professions (SACNASP) registered Professional Natural Scientist (reg. nr 400177/09) – specialist field: Zoological Science. Registered since 2009.

APPENDIX B: SPECIES LISTS

SABAP2 BROADER AREA Species name	Taxonomic name	Full protocol	Ad hoc protocol	Global status	SA status
Acacia Pied Barbet	Tricholaema leucomelas	61.345	0	-	-
African Black Duck	Anas sparsa	19.33	7.14	_	_
African Black Swift	Apus barbatus	1.6807	0	_	_
African Crake	Crecopsis egregia	1.68	0.00	_	_
African Darter	Anhinga rufa	62.18	10.71	_	-
African Firefinch	Lagonosticta rubricata	3.3613	0	-	_
African Fish Eagle	Haliaeetus vocifer	26.05	3.57	_	_
African Hoopoe	Upupa africana	26.891	3.5714	-	-
African Jacana	Actophilornis africanus	4.20	0.00	_	_
African Palm Swift	Cypsiurus parvus	36.135	3.5714	_	-
		5.042		-	-
African Paradise Flycatcher African Pied Wagtail	Terpsiphone viridis Motacilla aguimp	33.61	0.00	-	-
African Pipit	Anthus cinnamomeus	31.092	7.1429	-	
African Rail	Rallus caerulescens	0.84	0.00	-	-
				-	-
African Red-eyed Bulbul	Pycnonotus nigricans	94.118	7 4 4 2 0	-	-
African Reed Warbler	Acrocephalus baeticatus	36.135	7.1429	-	-
African Sacred Ibis	Threskiornis aethiopicus	30.25	3.57	-	-
African Snipe	Gallinago nigripennis	5.04	0.00	-	-
African Spoonbill	Platalea alba	5.88	0.00	-	-
African Stonechat	Saxicola torquatus	84.034	17.8571	-	-
African Swamphen	Porphyrio madagascariensis	10.08	0.00	-	-
African Wattled Lapwing	Vanellus senegallus	20.168	0	-	-
Amethyst Sunbird	Chalcomitra amethystina	1.6807	0	-	-
Amur Falcon	Falco amurensis	10.08	0.00	-	-
Ant-eating Chat	Myrmecocichla formicivora	50.42	7.1429	-	-
Ashy Tit	Melaniparus cinerascens	4.2017	0	-	-
Banded Martin	Riparia cincta Hirundo rustica	7.563	0	-	-
Barn Swallow		36.135	14.2857	-	-
Barred Wren-Warbler	Calamonastes fasciolatus	0.8403	0	-	-
Bar-throated Apalis	Apalis thoracica	10.084	3.5714	-	-
Black Crake	Zapornia flavirostra	27.73	0.00	-	-
Black Heron	Egretta ardesiaca	4.20	0.00	-	-
Black-chested Prinia	Prinia flavicans	95.798	10.7143	-	-
Black-collared Barbet	Lybius torquatus	42.857	0	-	-
Black-crowned Night Heron	Nycticorax nycticorax	2.52	0.00	-	-
Black-faced Waxbill	Brunhilda erythronotos	3.3613	0	-	-
Black-headed Heron	Ardea melanocephala	33.61	10.71	-	-
Black-necked Grebe	Podiceps nigricollis	0.84	0.00	-	-
Blacksmith Lapwing	Vanellus armatus	89.92	21.43	-	-
Black-throated Canary	Crithagra atrogularis	68.067	3.5714	-	-
Black-winged Kite	Elanus caeruleus	49.58	14.29	-	-
Black-winged Stilt	Himantopus himantopus	10.08	0.00	-	-
Blue Waxbill	Uraeginthus angolensis	56.303	0	-	-
Blue-billed Teal	Spatula hottentota	3.36	0.00	-	-
Bokmakierie	Telophorus zeylonus	7.563	3.5714	-	-
Bronze Mannikin	Spermestes cucullata	0.8403	0	-	-
Brown-backed Honeybird	Prodotiscus regulus	6.7227	0	-	-
Brown-crowned Tchagra	Tchagra australis	35.294	0	-	-
Brown-hooded Kingfisher	Halcyon albiventris	29.412	3.5714	-	-

Species name	Taxonomic name	Full protocol	Ad hoc protocol	Global status	SA status
Brown-throated Martin	Riparia paludicola	65.546	7.1429	-	-
Brubru	Nilaus afer	5.042	0	-	_
Buffy Pipit	Anthus vaalensis	5.042	0	_	_
Burchell's Coucal	Centropus burchellii	17.647	0	-	-
Cape Longclaw	Macronyx capensis	36.975	3.5714	-	-
Cape Robin-Chat	Cossypha caffra	71.429	7.1429	-	-
Cape Shoveler	Spatula smithii	8.40	10.71	-	-
Cape Sparrow	Passer melanurus	73.109	10.7143	-	-
Cape Starling	Lamprotornis nitens	56.303	3.5714	-	-
Cape Turtle Dove	Streptopelia capicola	90.756	10.7143	-	-
Cape Wagtail	Motacilla capensis	62.185	10.7143	-	-
Cape White-eye	Zosterops virens	13.45	0.00	-	-
Capped Wheatear	Oenanthe pileata	6.7227	0	-	-
Cardinal Woodpecker	Dendropicos fuscescens	12.605	0	-	-
Caspian Tern	Hydroprogne caspia	13.45	3.57	-	VU
Chestnut-backed Sparrow-Lark	Eremopterix leucotis	1.6807	0	-	-
Chestnut-vented Warbler	Curruca subcoerulea	83.193	3.5714	-	-
Chinspot Batis	Batis molitor	10.924	0	-	-
Cinnamon-breasted Bunting	Emberiza tahapisi	17.647	0	-	-
Cloud Cisticola	Cisticola textrix	10.92	0.00	-	-
Common Buzzard	Buteo buteo	12.61	0.00	-	-
Common Greenshank	Tringa nebularia	0.84	0.00	-	-
Common Moorhen	Gallinula chloropus	58.82	0.00	-	-
Common Myna Common Ostrich	Acridotheres tristis	67.227	7.1429 10.7143	-	-
Common Quail	Struthio camelus Coturnix coturnix	29.412 0.8403	10.7143	-	-
Common Sandpiper	Actitis hypoleucos	5.88	0.00	-	-
Common Scimitarbill	Rhinopomastus cyanomelas	8.4034	0.00	_	-
Common Waxbill	Estrilda astrild	15.126	3.5714	_	-
Common Whitethroat	Curruca communis	5.8824	0.0711	_	-
Crested Barbet	Trachyphonus vaillantii	76.471	0	-	-
Crimson-breasted Shrike	Laniarius atrococcineus	6.7227	0	-	-
Crowned Lapwing	Vanellus coronatus	71.429	3.5714	-	-
Curlew Sandpiper	Calidris ferruginea	0.84	0.00	NT	LC
Desert Cisticola	Cisticola aridulus	31.092	7.1429	-	-
Diederik Cuckoo	Chrysococcyx caprius	42.017	3.5714	-	-
Domestic Goose	Anser anser domesticus	19.328	0	-	-
Dusky Indigobird	Vidua funerea	2.521	0	-	-
Eastern Clapper Lark	Mirafra fasciolata	11.765	0	-	-
Eastern Long-billed Lark	Certhilauda semitorquata	0.84	0.00	-	-
Egyptian Goose	Alopochen aegyptiaca	68.91	14.29	-	-
European Bee-eater	Merops apiaster	22.689	10.7143	-	-
European Roller	Coracias garrulus	1.68	0.00	-	NT
Familiar Chat	Oenanthe familiaris	4.2017	0	-	-
Fiscal Flycatcher	Melaenornis silens	67.23	3.57	-	-
Fulvous Whistling Duck	Dendrocygna bicolor	2.52	0.00	-	-
Gabar Goshawk	Micronisus gabar	4.20	0.00	-	-
Garden Warbler	Sylvia borin	1.6807	0	-	-
Giant Kingfisher Glossy Ibis	Megaceryle maxima Plegadis falcinellus	12.61 9.24	3.57 10.71	-	-

Species name	Taxonomic name	Full protocol	Ad hoc protocol	Global status	SA status
Goliath Heron	Ardea goliath	8.40	0.00	-	-
Hadada Ibis	Bostrychia hagedash	80.672	17.8571	-	-
Great Crested Grebe	Podiceps cristatus	1.68	0.00	-	-
Great Reed Warbler	Acrocephalus arundinaceus	8.4034	0	-	-
Greater Honeyguide	Indicator indicator	0.8403	0	-	-
Great Egret	Ardea alba	5.04	0.00	-	-
Greater Striped Swallow	Cecropis cucullata	25.21	0	-	-
Green Wood Hoopoe	Phoeniculus purpureus	10.084	0	-	-
Green-winged Pytilia	Pytilia melba	14.286	3.5714	-	-
Greater Kestrel	Falco rupicoloides	6.72	3.57	-	-
Grey Heron	Ardea cinerea	37.82	17.86	-	-
Helmeted Guineafowl	Numida meleagris	79.832	3.5714	-	-
Grey-headed Gull	Chroicocephalus cirrocephalus	5.88	0.00	-	-
Hamerkop	Scopus umbretta	3.36	0.00	-	-
Horus Swift	Apus horus	1.6807	0	-	-
House Sparrow	Passer domesticus	21.849	0	-	-
Icterine Warbler	Hippolais icterina	3.3613	0	_	-
Intermediate Egret	Ardea intermedia	1.68	3.57	_	_
Jameson's Firefinch	Lagonosticta rhodopareia	16.807	0.07	_	_
Kalahari Scrub Robin	Cercotrichas paena	44.538	3.5714	_	_
Karoo Thrush	Turdus smithi	31.93	3.57	_	-
Kittlitz's Plover	Charadrius pecuarius	1.68	0.00	-	_
Lanner Falcon	Falco biarmicus	3.36	0.00	_	VU
Laughing Dove	Spilopelia senegalensis	93.277	17.8571	_	-
Lesser Grey Shrike	Lanius minor	10.924	0	_	_
Lesser Honeyguide	Indicator minor	4.2017	0	_	_
Lesser Kestrel	Falco naumanni	2.52	0.00	_	_
Lesser Swamp Warbler	Acrocephalus gracilirostris	68.067	7.1429	_	_
Levaillant's Cisticola	Cisticola tinniens	78.992	14.2857	_	_
Little Bee-eater	Merops pusillus	9.2437	0	_	_
Little Bittern	Ixobrychus minutus	1.68	0.00	_	_
Little Egret	Egretta garzetta	17.65	0.00	_	_
Little Grebe	Tachybaptus ruficollis	52.10	3.57	_	_
Little Rush Warbler	Bradypterus baboecala	15.126	0	_	_
Little Sparrowhawk	Accipiter minullus	0.84	0.00	_	-
Little Stint	Calidris minuta	6.72	0.00	_	-
Little Swift	Apus affinis	41.177	3.5714	_	_
Long-billed Crombec	Sylvietta rufescens	5.8824	0	_	_
Long-crested Eagle	Lophaetus occipitalis	0.84	0.00	_	_
Long-tailed Paradise Whydah	Vidua paradisaea	10.084	0.00	_	-
Long-tailed Widowbird	Euplectes progne	32.773	3.5714	-	_
Maccoa Duck	Oxyura maccoa	1.68	0.00	VU	NT
Malachite Kingfisher	Corythornis cristatus	15.97	0.00	-	-
Malachite Sunbird	Nectarinia famosa	0.8403	0.00	_	_
Marsh Owl	Asio capensis	2.52	7.14	_	-
Marsh Sandpiper	Tringa stagnatilis	4.20	0.00	-	-
Marsh Warbler	Acrocephalus palustris	6.7227	3.5714	-	-
Martial Eagle	Polemaetus bellicosus	0.7227	0.00	EN	EN
Mountain Wheatear	Myrmecocichla monticola	2.521	0.00	-	
Namaqua Dove	Oena capensis	23.529	0	-	
	- OUTIA CANCITOIS	L _U.U_U			-

Species name	Taxonomic name	Full protocol	Ad hoc protocol	Global status	SA status
		GE EAG	•		
Neddicky Northern Black Korhaan	Cisticola fulvicapilla Afrotis afraoides	65.546	7 4 4 2 0	-	-
		52.101	7.1429		-
Orange River White ave	Scleroptila gutturalis	4.2017	0	-	-
Orange River White-eye	Zosterops pallidus	66.387	0	-	-
Orange-breasted Waxbill	Amandava subflava	2.521	3.5714	-	-
Pearl-breasted Swallow	Hirundo dimidiata	0.8403	0	-	-
Peregrine Falcon	Falco peregrinus	0.84	0.00	-	-
Pied Avocet	Recurvirostra avosetta	0.84	0.00	-	-
Pied Crow	Corvus albus	63.866	17.8571	-	-
Pied Kingfisher	Ceryle rudis	15.97	0.00	-	-
Pied Starling	Lamprotornis bicolor	17.65	7.14	-	-
Pink-billed Lark	Spizocorys conirostris	1.6807	0	-	-
Pin-tailed Whydah	Vidua macroura	30.252	3.5714	-	-
Pririt Batis	Batis pririt	24.37	0	-	-
Purple Heron	Ardea purpurea	9.24	0.00	-	-
Purple Indigobird	Vidua purpurascens	3.3613	3.5714	-	-
Quailfinch	Ortygospiza atricollis	22.689	3.5714	-	-
Rattling Cisticola	Cisticola chiniana	52.101	7.1429	-	-
Red-backed Shrike	Lanius collurio	27.731	14.2857	-	-
Red-billed Firefinch	Lagonosticta senegala	21.849	7.1429	-	-
Red-billed Quelea	Quelea quelea	65.546	10.7143	-	-
Red-billed Teal	Anas erythrorhyncha	21.85	3.57	-	-
Red-capped Lark	Calandrella cinerea	10.924	7.1429	-	-
Red-chested Cuckoo	Cuculus solitarius	12.605	0	-	-
Red-chested Flufftail	Sarothrura rufa	1.68	0.00	-	-
Red-collared Widowbird	Euplectes ardens	14.286	0	-	-
Red-eyed Dove	Streptopelia semitorquata	94.118	17.8571	-	-
Red-faced Mousebird	Urocolius indicus	63.025	3.5714	-	-
Red-headed Finch	Amadina erythrocephala	2.521	0	-	-
Red-knobbed Coot	Fulica cristata	59.66	14.29	-	-
Red-throated Wryneck	Jynx ruficollis	1.6807	0	-	-
Reed Cormorant	Microcarbo africanus	71.43	21.43	-	-
Rock Dove	Columba livia	9.2437	0	-	-
Rock Kestrel	Falco rupicolus	2.52	0.00	-	-
Rock Martin	Ptyonoprogne fuligula	2.521	0	-	-
Ruff	Calidris pugnax	4.20	0.00	-	-
Rufous-naped Lark	Mirafra africana	46.219	3.5714	_	_
Sabota Lark	Calendulauda sabota	5.042	0	_	_
Scaly-feathered Weaver	Sporopipes squamifrons	57.143	3.5714	_	_
Sedge Warbler	Acrocephalus schoenobaenus	0.8403	0.0711	_	_
Shaft-tailed Whydah	Vidua regia	4.2017	0	_	_
South African Cliff Swallow	Petrochelidon spilodera	40.34	7.14	-	-
South African Shelduck	Tadorna cana	36.13	21.43		-
Southern Fiscal	Lanius collaris	69.748	14.2857	-	_
Southern Grey-headed	Lanius Collans	03.740	14.2007	<u> </u>	
Sparrow	Passer diffusus	66.387	3.5714	_	_
Southern Masked Weaver	Ploceus velatus	97.479	17.8571	-	-
Southern Pochard	Netta erythrophthalma	3.36	0.00	-	-
Southern Red Bishop	Euplectes orix	76.471	25	_	_
Southern Yellow-billed Hornbill	Tockus leucomelas	0.8403	0	-	-
Speckled Mousebird	Colius striatus	26.891	0	-	-

Species name	Taxonomic name	Full protocol	Ad hoc protocol	Global status	SA status
Speckled Pigeon	Columba guinea	73.109	10.7143	-	-
Spike-heeled Lark	Chersomanes albofasciata	1.6807	0	-	-
Spotted Eagle-Owl	Bubo africanus	2.52	7.14	-	-
Spotted Flycatcher	Muscicapa striata	11.765	0	-	-
Spotted Thick-knee	Burhinus capensis	2.521	0	-	-
Spur-winged Goose	Plectropterus gambensis	35.29	14.29	-	-
Squacco Heron	Ardeola ralloides	10.08	0.00	-	-
Striated Heron	Butorides striata	4.20	0.00	-	-
Swainson's Spurfowl	Pternistis swainsonii	63.025	7.1429	-	-
Swallow-tailed Bee-eater	Merops hirundineus	1.6807	0	-	-
Tawny-flanked Prinia	Prinia subflava	21.008	0	-	-
Temminck's Courser	Cursorius temminckii	0	3.5714	-	-
Thick-billed Weaver	Amblyospiza albifrons	15.966	0	-	-
Three-banded Plover	Charadrius tricollaris	26.05	0.00	-	-
Village Indigobird	Vidua chalybeata	15.126	3.5714	_	-
Village Weaver	Ploceus cucullatus	0	3.5714	-	_
Violet-eared Waxbill	Granatina granatina	3.3613	0	_	_
Wattled Starling	Creatophora cinerea	32.773	0	_	_
Western Barn Owl	Tyto alba	0.84	0.00	-	_
Western Cattle Egret	Bubulcus ibis	58.82	14.29	-	_
Whiskered Tern	Chlidonias hybrida	8.40	0.00	_	_
White Stork	Ciconia ciconia	0.84	0.00	-	_
White-backed Duck	Thalassornis leuconotus	1.68	0.00	_	_
White-backed Mousebird	Colius colius	42.017	0.00	_	_
White-bellied Sunbird	Cinnyris talatala	7.563	0	_	_
White-breasted Cormorant	Phalacrocorax lucidus	42.86	3.57	_	_
White-browed Scrub Robin	Cercotrichas leucophrys	0.8403	0.07	-	_
White-browed Sparrow-Weaver	Plocepasser mahali	81.513	17.8571	_	_
White-faced Whistling Duck	Dendrocygna viduata	15.13	7.14	_	_
White-fronted Bee-eater	Merops bullockoides	28.571	10.7143	_	-
White-rumped Swift	Apus caffer	18.487	3.5714	_	_
White-throated Robin-Chat	Cossypha humeralis	1.6807	0	_	_
White-throated Swallow	Hirundo albigularis	38.656	3.5714	-	-
White-winged Tern	Chlidonias leucopterus	2.52	0.00	_	_
White-winged Widowbird	Euplectes albonotatus	24.37	3.5714	_	_
Willow Warbler	Phylloscopus trochilus	12.605	3.5714	-	_
Wing-snapping Cisticola	Cisticola ayresii	2.521	0.0711	_	_
Wood Sandpiper	Tringa glareola	8.40	0.00	_	_
Yellow Canary	Crithagra flaviventris	37.815	0.00	_	-
Yellow-billed Duck	Anas undulata	83.19	10.71	_	_
Yellow-billed Stork	Mycteria ibis	0.84	0.00	_	EN
Yellow-crowned Bishop	Euplectes afer	15.966	0.00	_	
Yellow-fronted Canary	Crithagra mozambica	2.521	0	_	t
Yellow-throated Bush Sparrow	Gymnoris superciliaris	3.3613	0	_	-
Zitting Cisticola	Cisticola juncidis	12.605	7.1429	<u> </u>	-

Pre-construction surveys		sects	ental	Point
Priority species	Taxonomic name	Transects	Incidenta	Focal Point
African Crake	Crex egregia	*		
African Darter	Anhinga rufa		*	
Amur Falcon	Falco amurensis		*	
Black-headed Heron	Ardea melanocephala	*	*	
Blacksmith Lapwing	Vanellus armatus	*	*	
Black-winged Kite	Elanus caeruleus	*	*	
Cape Shoveler	Spatula smithii		*	
Cape White-eye	Zosterops virens	*		
Cloud Cisticola	Cisticola textrix	*		
Common Buzzard	Buteo buteo	*	*	
Common Moorhen	Gallinula chloropus			*
Egyptian Goose	Alopochen aegyptiaca	*	*	
Fiscal Flycatcher	Melaenornis silens	*	*	
Glossy Ibis	Plegadis falcinellus	*		
Greater Kestrel	Falco rupicoloides		*	
Grey Heron	Ardea cinerea		*	
Little Grebe	Tachybaptus ruficollis			*
Red-billed Teal	Anas erythrorhyncha		*	
Red-knobbed Coot	Fulica cristata		*	*
South African Cliff Swallow	Petrochelidon spilodera	*		
South African Shelduck	Tadorna cana		*	
Spur-winged Goose	Plectropterus gambensis		*	
Western Cattle Egret	Bubulcus ibis	*		*
White-faced Whistling Duck	Dendrocygna viduata		*	
Yellow-billed Duck	Anas undulata	*	*	
25		13	17	4
Non-Priority Species		Transects	Incidental	Focal point
African quail-finch	Ortygospiza atricollis	*		
African Red-eyed Bulbul	Pycnonotus nigricans	*		
African Stonechat	Saxicola torquatus	*		
Ant-eating Chat	Myrmecocichla formicivora	*		
Banded Martin	Riparia cincta	*		
Barn Swallow	Hirundo rustica	*		
Black-chested Prinia	Prinia flavicans	*		*
Black-throated Canary	Crithagra atrogularis	*		
Blue Waxbill	Uraeginthus angolensis	*		
Bokmakierie	Telophorus zeylonus	*		
Brown-throated Martin	Riparia paludicola	*		

Non-Priority Species cont.		Transects	Incidental	Focal point
Cape glossy starling	Lamprotornis nitens	*		
Cape Longclaw	Macronyx capensis	*		*
Cape Robin-Chat	Cossypha caffra	*		
Cape Sparrow	Passer melanurus	*		*
Cape turtle dove		*		
	Streptopelia capicola	*		
Cape Wagtail	Motacilla capensis	*		
Chestnut-vented tit-babbler	Sylvia subcoerulea	*		
Common House Martin	Delichon urbicum	*		
Common Waxbill	Estrilda astrild	*		
Crested Barbet	Trachyphonus vaillantii			
Crowned Lapwing	Vanellus coronatus	*		
Desert Cisticola	Cisticola aridulus	*		
Diederik Cuckoo	Chrysococcyx caprius	*		
Eastern Clapper Lark	Mirafra fasciolata	*		*
European Bee-eater	Merops apiaster	*		
Great Reed Warbler	Acrocephalus arundinaceus	*		
Greater Striped Swallow	Cecropis cucullata	*		
Green Wood Hoopoe	Phoeniculus purpureus	*		
Hadeda Ibis	Bostrychia hagedash	*		
Helmeted Guineafowl	Numida meleagris	*		
House Sparrow	Passer domesticus	*		
Jameson's Firefinch	Lagonosticta rhodopareia	*		
Laughing Dove	Spilopelia senegalensis	*		*
Levaillant's Cisticola	Cisticola tinniens	*		*
Little Bee-eater	Merops pusillus	*		
Little Swift	Apus affinis	*		
Long-tailed Widowbird	Euplectes progne	*		
Namaqua Dove	Oena capensis	*		
Neddicky	Cisticola fulvicapilla	*		
Northern Black Korhaan	Afrotis afraoides		*	
Orange River White-eye	Zosterops pallidus	*		
Orange-breasted Waxbill	Amandava subflava	*		
Pied Crow	Corvus albus	*		
Pin-tailed Whydah	Vidua macroura	*		
Purple Indigobird	Vidua purpurascens	*		
Rattling Cisticola	Cisticola chiniana	*		
Red-backed Shrike	Lanius collurio	*		
Red-billed Firefinch	Lagonosticta senegala	*		
Red-billed Quelea	Quelea quelea	*		
Red-capped Lark	Calandrella cinerea	*		
Red-eyed Dove	Streptopelia semitorquata	*		
Rock Dove	Columba livia	*		

Non-Priority Species cont.		Transects	Incidental	Focal point
Rufous-naped Lark	Mirafra africana	*		
Scaly-feathered finch	Sporopipes squamifrons	*		
Shaft-tailed Whydah	Vidua regia	*		
Southern Fiscal	Lanius collaris	*		
Southern Grey-headed Sparrow	Passer diffusus	*		
Southern Masked Weaver	Ploceus velatus	*		
Southern Red Bishop	Euplectes orix	*		*
Speckled Mousebird	Colius striatus	*		
Speckled Pigeon	Columba guinea	*		*
Spotted Flycatcher	Muscicapa striata	*		
Swainson's Spurfowl	Pternistis swainsonii	*		*
Village Indigobird	Vidua chalybeata	*		
White-backed Mousebird	Colius colius	*		
White-browed Sparrow- Weaver	Plocepasser mahali	*		
White-rumped Swift	Apus caffer	*		
White-winged Widowbird	Euplectes albonotatus	*		
Yellow Canary	Crithagra flaviventris	*		
Yellow-crowned Bishop	Euplectes afer	*		*
Zitting Cisticola	Cisticola juncidis	*		*
72	Subtotal	71	1	11
	Grand total	84	18	15

VLAKFONTEIN PV 1

Management Plan for the Planning and Design Phase

Impact	Mitigation/Management Objectives and	Mitigation/Management	Monitoring		
•	Outcomes	Actions	Methodology	Frequency	Responsibility
Avifauna: Entrap	ment				
Entrapment of birds in the perimeter fences, leading to mortality.	Prevent mortality of avifauna	Increase the spacing between at least the top two wires (to a minimum of 30cm) and ensure they are correctly tensioned. Use a single perimeter fence if possible.	Design the facility with a single bird- friendly perimeter fence.	Once-off during the planning phase.	Project Developer
Avifauna: Displa Total or partial displacement of avifauna due to habitat transformation associated with the vegetation clearance and the presence of the solar PV facility and associated infrastructure.	cement due to habitat trans Prevent unnecessary displacement of avifauna by ensuring that sensitive habitat is protected.	Maintain 50m solar panel exclusion buffer zone around wetland at - 27.005380° 26.851561°.	Design the facility with a 50m solar panel exclusion buffer zone around wetlands.	Once-off during the planning phase.	Project Developer

Management Plan for the Construction Phase

luunaat	Mitigation/Management	Mitigation/Management	Monitoring			
Impact	Objectives and Outcomes	Actions	Methodology	Frequency	Responsibility	
Avifauna: Distu	irbance					
The noise and movement associated with the construction activities at the development footprint will be a source of disturbance which would lead to the displacement of avifauna from the area	Prevent unnecessary displacement of avifauna by ensuring that contractors are aware of the requirements of the Construction Environmental Management Programme (CEMPr.)	A site-specific CEMPr must be implemented, which gives appropriate and detailed description of how construction activities must be conducted. All contractors are to adhere to the CEMPr and should apply good environmental practice during construction. The CEMPr must specifically include the following: 1. No off-road driving; 2. Maximum use of existing roads, where possible; 3. Measures to control noise and dust according to latest best practice:	1. Implementation of the CEMPr. Oversee activities to ensure that the CEMPr is implemented and enforced via site audits and inspections. Report and record any noncompliance. Ensure that construction personnel are made aware of the impacts relating to off-road driving. 2. Construction access roads must be demarcated clearly. Undertake site inspections to verify. 3. Monitor the	1. On a daily basis 2. Weekly 3. Weekly 4. Weekly	Contractor and ECO Contractor and ECO Contractor and ECO Contractor and ECO Contractor and ECO	

Impact	Mitigation/Management Objectives and	Mitigation/Management	Monitoring		
impact	Outcomes	Actions	Methodology	Frequency	Responsibility
		Restricted access to the rest of the property;	implementation of noise control mechanisms via site inspections and record and report non-compliance. 4. Ensure that the construction area is demarcated clearly and that construction personnel are made aware of these demarcations. Monitor via site inspections and report non-compliance.		
Avifauna: Disp	acement due to habitat trai	nsformation			
Total or partial displacement of avifauna due to habitat transformation associated with the vegetation clearance and the presence of the solar PV plants and associated infrastructure.	Prevent unnecessary displacement of avifauna by ensuring that the rehabilitation of transformed areas is implemented by an appropriately qualified rehabilitation specialist, according to the recommendations of the botanical specialist study.	1. Monitor rehabilitation via site audits and site inspections to ensure compliance. Record and report any non- compliance.	Appointment of rehabilitation specialist to develop habitat rehabilitation plan. Site inspections to monitor progress of rehabilitation. Adaptive management to ensure HRP goals are met.	1. Once-off 2. Once a year 3. As and when required	Project Developer Facility Environmental Manager Project Developer and Facility Operational Manager

Management Plan for the Operational Phase

Impact	Mitigation/Management Objectives and	Mitigation/Management			
mpaor	Outcomes	Actions	Methodology	Frequency	Responsibility
	cement due to habitat transfo		A Annal Managaria		A Portat Davidage
Total or partial displacement of avifauna due to habitat transformation associated with the vegetation clearance and the presence of the solar PV plants and associated infrastructure.	Prevent unnecessary displacement of avifauna by ensuring that the rehabilitation of transformed areas is implemented by an appropriately qualified rehabilitation specialist, according to the recommendations of the botanical specialist study.	Monitor rehabilitation via site audits and site inspections to ensure compliance. Record and report any non-compliance.	Appointment of rehabilitation specialist to develop habitat rehabilitation plan. Site inspections to monitor progress of rehabilitation. Adaptive management to ensure HRP goals are met.	1. Once-off 2. Once a year 3. As and when required	 Project Developer Facility Environmental Manager Project Developer and Facility Operational Manager

Management Plan for the Decommissioning Phase

Mitigation/Management Impact Objectives and Mitigation/Management Actions			Monitoring					
puot	Outcomes		Methodology Frequency Responsibility					
Avifauna: Dis	placement due to disturband	ce						
The noise and movement associated with the activities at the PV footprints will be a source of disturbance which would lead to the displacement of avifauna from the area	Prevent unnecessary displacement of avifauna by ensuring that contractors are aware of the requirements of the Decommissioning EMPr.	A site-specific Decommissioning EMPr (DEMPr) must be implemented, which gives appropriate and detailed description of how construction activities must be conducted. All contractors are to adhere to the DEMPr and should apply good environmental practice during decommissioning. The DEMPr must specifically include the following: 1. No off-road driving; 2. Maximum use of existing roads during the decommissioning phase and the construction of new roads should be kept to a minimum as far as practical; 3. Measures to control noise and dust according to latest best practice; 4. Restricted access to the rest of the property;	1. Implementation of the DEMPr. Oversee activities to ensure that the DEMPr is implemented and enforced via site audits and inspections. Report and record any non-compliance. Ensure that decommissioning personnel are made aware of the impacts relating to off-road driving. 2. Access roads must be demarcated clearly. Undertake site inspections to verify. 3. Monitor the implementation of noise control mechanisms via site inspections and record and report non-compliance. 4. Ensure that the decommissioning area is demarcated clearly and that personnel are made aware of these demarcations. Monitor via site inspections and report non-compliance.					

KLEINFONTEIN PV 1

Management Plan for the Planning and Design Phase

Impact	Mitigation/Management Objectives and	Mitigation/Management	Monitoring		
mpaot	Outcomes	Actions	Methodology	Frequency	Responsibility
Avifauna: Entrap	ment				
Entrapment of birds in the perimeter fences, leading to mortality.	Prevent mortality of avifauna	3. Increase the spacing between at least the top two wires (to a minimum of 30cm) and ensure they are correctly tensioned. 4. Use a single perimeter fence if possible.	Design the facility with a single bird-friendly perimeter fence.	Once-off during the planning phase.	Project Developer

Management Plan for the Construction Phase

	Mitigation/Management	Mitigation/Management		Monitoring	
Impact	Objectives and Outcomes	Actions	Methodology	Frequency	Responsibility
Avifauna: Distu	urbance				
The noise and movement associated with the construction activities at the development footprint will be a source of disturbance which would lead to the displacement of avifauna from the area	Prevent unnecessary displacement of avifauna by ensuring that contractors are aware of the requirements of the Construction Environmental Management Programme (CEMPr.)	A site-specific CEMPr must be implemented, which gives appropriate and detailed description of how construction activities must be conducted. All contractors are to adhere to the CEMPr and should apply good environmental practice during construction. The CEMPr must specifically include the following: 5. No off-road driving; 6. Maximum use of existing roads, where possible; 7. Measures to control noise and dust according to latest best practice; 8. Restricted access to the rest of the property;	1. Implementation of the CEMPr. Oversee activities to ensure that the CEMPr is implemented and enforced via site audits and inspections. Report and record any noncompliance. Ensure that construction personnel are made aware of the impacts relating to off-road driving. 2. Construction access roads must be demarcated clearly. Undertake site inspections to verify. 3. Monitor the implementation of noise control mechanisms via site inspections and record and report non-compliance. 4. Ensure that the construction area is demarcated clearly and that construction personnel are made aware of these demarcations. Monitor via site inspections and report non-compliance.	1. On a daily basis 2. Weekly 3. Weekly 4. Weekly	1. Contractor and ECO 2. Contractor and ECO 3. Contractor and ECO 4. Contractor and ECO ECO ECO ECO ECO ECO ECO ECO

lmmast	Mitigation/Management	Mitigation/Management	Monitoring					
Impact	Objectives and Outcomes	Actions	Methodology			Frequency		Responsibility
Avifauna: Displ Total or partial displacement of avifauna due to habitat transformation associated with the vegetation clearance and the presence	acement due to habitat trant Prevent unnecessary displacement of avifauna by ensuring that the rehabilitation of transformed areas is implemented by an appropriately qualified rehabilitation specialist, according to the recommendations of the	1. Monitor rehabilitation via site audits and site inspections to ensure compliance. Record and report any noncompliance.	1. A re sp do re pl 2. S	appointment of ehabilitation pecialist to levelop habitat ehabilitation lan. Site inspections to monitor progress of rehabilitation.	1. 2. 3.	Once-off Once a year As and when required	1. 2. 3.	Project Developer Facility Environmental Manager Project Developer and Facility Operational Manager
of the solar PV plants and associated infrastructure.	botanical specialist study.		r	Adaptive management to ensure HRP goals are met.				

Management Plan for the Operational Phase

Impact	Mitigation/Management Objectives and	Mitigation/Management	Monitoring			
IIIIpact	Outcomes	Actions	Methodology	hodology Frequency Respons		
Avifauna: Displa	cement due to habitat transfo	ormation				
Total or partial displacement of avifauna due to habitat transformation associated with the vegetation clearance and the presence of the solar PV plants and associated infrastructure.	Prevent unnecessary displacement of avifauna by ensuring that the rehabilitation of transformed areas is implemented by an appropriately qualified rehabilitation specialist, according to the recommendations of the botanical specialist study.	Monitor rehabilitation via site audits and site inspections to ensure compliance. Record and report any non-compliance.	4. Appointment of rehabilitation specialist to develop habitat rehabilitation plan. 5. Site inspections to monitor progress of rehabilitation. 6. Adaptive management to ensure HRP goals are met.	4. Once-off 5. Once a year 6. As and when required	4. Project Developer 5. Facility Environmental Manager 6. Project Developer and Facility Operational Manager	

Management Plan for the Decommissioning Phase

Impact	Mitigation/Management Objectives and	Mitigation/Management Actions			Mor	nitoring		
IIIIpuot	Outcomes	minganon/management Actions		Methodology Frequency			Responsibility	
Avifauna: Displa	acement due to disturband	ce						
and movement associated with the	Prevent unnecessary displacement of avifauna by ensuring that contractors are aware of the requirements of the Decommissioning EMPr.	A site-specific Decommissioning EMPr (DEMPr) must be implemented, which gives appropriate and detailed description of how construction activities must be conducted. All contractors are to adhere to the DEMPr and should apply good environmental practice during decommissioning. The	1.	Implementation of the DEMPr. Oversee activities to ensure that the DEMPr is implemented and enforced via site audits and inspections. Report and record any noncompliance.	1. 2. 3. 4.	On a daily basis Weekly Weekly Weekly	1. 2. 3. 4.	Contractor and ECO Contractor and ECO Contractor and ECO Contractor and ECO

Impact	Mitigation/Management Objectives and	Mitigation/Management Actions	ı	Monitoring			
Outcomes lead to the		miligation/management Actions	Methodology	Frequency	Responsibility		
lead to the displacement of avifauna from the area		 5. No off-road driving; 6. Maximum use of existing roads during the decommissioning phase and the construction of new roads should be kept to a minimum as far as practical; 7. Measures to control noise and dust according to latest best practice; 8. Restricted access to the rest of the property; 	personnel are made aware of the impacts relating to off-road driving. 2. Access roads must be demarcated clearly. Undertake site inspections to verify. 3. Monitor the implementation of noise control mechanisms via site inspections and record and report non-compliance. 4. Ensure that the decommissioning area is demarcated clearly and that personnel are made aware of these demarcations. Monitor via site inspections and report non-compliance.				

ZAAIPLAATS PV 1

Management Plan for the Planning and Design Phase

Impact	Mitigation/Management Objectives and	Mitigation/Management	Monitoring		
impact	Outcomes	Actions	Methodology	Frequency	Responsibility
Avifauna: Entrap	ment				
Entrapment of birds in the perimeter fences, leading to mortality.	Prevent mortality of avifauna	Increase the spacing between at least the top two wires (to a minimum of 30cm) and ensure they are correctly tensioned. Use a single perimeter fence if possible.	Design the facility with a single bird- friendly perimeter fence.	Once-off during the planning phase.	Project Developer
Avifauna: Displa Total or partial displacement of avifauna due to habitat transformation associated with the vegetation clearance and the presence of the solar PV facility and associated	Prevent unnecessary displacement of avifauna by ensuring that sensitive habitat is protected.	Maintain 50m solar panel exclusion buffer zone around wetland and drainage line running through the site.	Design the facility with a 50m solar panel exclusion buffer zone around wetlands.	Once-off during the planning phase.	Project Developer

Management Plan for the Construction Phase

luu u a at	Mitigation/Management	Mitigation/Management			Мс	Monitoring		
Impact	Objectives and Outcomes	Actions		Methodology	Fr	equency		Responsibility
Avifauna: Distu	irbance							
The noise and movement associated with the construction activities at the development footprint will be a source of disturbance which would lead to the displacement of avifauna from the area	Prevent unnecessary displacement of avifauna by ensuring that contractors are aware of the requirements of the Construction Environmental Management Programme (CEMPr.)	A site-specific CEMPr must be implemented, which gives appropriate and detailed description of how construction activities must be conducted. All contractors are to adhere to the CEMPr and should apply good environmental practice during construction. The CEMPr must specifically include the following: 1. No off-road driving; 2. Maximum use of existing roads, where possible; 3. Measures to control noise and dust according to latest best practice; 4. Restricted access to the rest of the property;	2.	Implementation of the CEMPr. Oversee activities to ensure that the CEMPr is implemented and enforced via site audits and inspections. Report and record any noncompliance. Ensure that construction personnel are made aware of the impacts relating to off-road driving. Construction access roads must be demarcated clearly. Undertake site inspections to verify. Monitor the implementation of noise control mechanisms via	1. 2. 3. 4.	On a daily basis Weekly Weekly Weekly	1. 2. 3. 4.	Contractor and ECO Contractor and ECO Contractor and ECO Contractor and ECO Contractor and

Impact	Mitigation/Management Objectives and	Mitigation/Management	Monitoring				
impact	Outcomes	Actions	Methodology	Frequency	Responsibility		
			site inspections and record and report non-compliance. 4. Ensure that the construction area is demarcated clearly and that construction personnel are made aware of these demarcations. Monitor via site inspections and report non-compliance.				
Avifauna: Displ	acement due to habitat trai	nsformation					
Total or partial displacement of avifauna due to habitat transformation associated with the vegetation clearance and the presence of the solar PV plants and associated infrastructure.	Prevent unnecessary displacement of avifauna by ensuring that the rehabilitation of transformed areas is implemented by an appropriately qualified rehabilitation specialist, according to the recommendations of the botanical specialist study.	Monitor rehabilitation via site audits and site inspections to ensure compliance. Record and report any non-compliance.	Appointment of rehabilitation specialist to develop habitat rehabilitation plan. Site inspections to monitor progress of rehabilitation. Adaptive management to ensure HRP goals are met.	Once-off Once a year As and when required	Project Developer Facility Environmental Manager Project Developer and Facility Operational Manager		

Management Plan for the Operational Phase

Impact	Mitigation/Management Objectives and	Mitigation/Management						
impact	Outcomes	Actions	Methodology	Frequency	Responsibility			
Avifauna: Displacement due to habitat transformation								
Total or partial displacement of avifauna due to habitat transformation associated with the vegetation clearance and the presence of the solar PV plants and associated infrastructure.	Prevent unnecessary displacement of avifauna by ensuring that the rehabilitation of transformed areas is implemented by an appropriately qualified rehabilitation specialist, according to the recommendations of the botanical specialist study.	Monitor rehabilitation via site audits and site inspections to ensure compliance. Record and report any non-compliance.	Appointment of rehabilitation specialist to develop habitat rehabilitation plan. Site inspections to monitor progress of rehabilitation. Adaptive management to ensure HRP goals are met.	Once-off Once a year As and when required	 Project Developer Facility Environmental Manager Project Developer and Facility Operational Manager 			

Management Plan for the Decommissioning Phase

Impact	Mitigation/Management Objectives and	Mitigation/Management Actions		Monitoring	
iiipact	Outcomes	miligation/management Actions	Methodology	Frequency	Responsibility
Avifauna: Dis	placement due to disturban	ce			
The noise and movement associated with the activities at the PV footprints will be a source of disturbance which would lead to the displacement of avifauna from the area	Prevent unnecessary displacement of avifauna by ensuring that contractors are aware of the requirements of the Decommissioning EMPr.	A site-specific Decommissioning EMPr (DEMPr) must be implemented, which gives appropriate and detailed description of how construction activities must be conducted. All contractors are to adhere to the DEMPr and should apply good environmental practice during decommissioning. The DEMPr must specifically include the following: 9. No off-road driving; 10. Maximum use of existing roads during the decommissioning phase and the construction of new roads should be kept to a minimum as far as practical; 11. Measures to control noise and dust according to latest best practice; 12. Restricted access to the rest of the property;	1. Implementation of the DEMPr. Oversee activities to ensure that the DEMPr is implemented and enforced via site audits and inspections. Report and record any noncompliance. Ensure that decommissioning personnel are made aware of the impacts relating to off-road driving. 2. Access roads must be demarcated clearly. Undertake site inspections to verify. 3. Monitor the implementation of noise control mechanisms via site inspections and record and report non-compliance. 4. Ensure that the decommissioning area is demarcated clearly and that personnel are made aware of these demarcations. Monitor via site inspections and report non-compliance.	1. On a daily basis 2. Weekly 3. Weekly 4. Weekly	Contractor and ECO Contractor and ECO Contractor and ECO Contractor and ECO Contractor and ECO

APPENDIX D: IMPACT RATINGS TABLES

VLAKFONTEIN PV 1

1 DESIGN AND PRE-CONSTRUCTION PHASE

No impacts are expected

2 CONSTRUCTION PHASE

Impact Description

Displacement of priority species due to disturbance associated with construction of the PV plant and associated infrastructure.

Cumulative impact description

There are currently three approved renewable energy projects within a 30km radius around the proposed Mercury Solar Cluster, namely the 75MW Buffels Solar PV 1 Solar Energy Project, the 100MW Orkney PV Solar Energy Project and 132kV powerline, and the Kabi Vaalkop Photovoltaic Facility, Substation and Powerlines. Displacement due to disturbance associated with the construction of the PV facilities is a possibility at all the planned renewable energy facilities. However, the cumulative impact on species of conservation concern is expected to be low, given the highly transformed habitat and location of all the projects.

Mitigation

- Construction activity should be restricted to the immediate footprint of the infrastructure.
- Access to the remainder of the site should be strictly controlled to prevent unnecessary disturbance of priority species.
- Measures to control noise and dust should be applied according to current best practice in the industry.
- Maximum use should be made of existing access roads and the construction of new roads should be kept to a minimum
- The mitigation measures proposed by the vegetation specialist must be strictly enforced.
- A 50m buffer zone must be maintained around wetland at -27.005380° 26.851561°.

Impact Assessment

Name of Impact	Extent	Duration	Probability	Reversibility of impact	Significance without mitigation	Significance after mitigation
Displacement of priority species due to disturbance	Site	Short term	Probable	Moderate	High	Low

Impact on Irreplaceable Resources (after mitigation)	
If yes, please explain	NO. The resources are not irreplaceable. There are no species of conservation concern at the PV site.

Cumulative impact rating (after mitigation)	Low. The PV site is highly transformed, which		
	makes it generally unsuitable for species of		

If high, please explain	conservation concern.	

Impact Description

Displacement of priority species due to habitat transformation (vegetation clearance and the presence of the solar panels) associated with construction of the PV plant and associated infrastructure.

Cumulative impact description

There are currently three approved renewable energy projects within a 30km radius around the proposed Mercury Solar Cluster, namely the 75MW Buffels Solar PV 1 Solar Energy Project, the 100MW Orkney PV Solar Energy Project and 132kV powerline, and the Kabi Vaalkop Photovoltaic Facility, Substation and Powerlines. Displacement due to habitat transformation associated with the construction of the grid connection and substations is a possibility at all the planned renewable energy facilities. However, the cumulative impact on species of conservation concern is expected to be low, given the highly transformed habitat and location of all the projects.

Mitigation

- Construction activity should be restricted to the immediate footprint of the infrastructure.
- Access to the remainder of the site should be strictly controlled to prevent unnecessary disturbance of priority species.
- Measures to control noise and dust should be applied according to current best practice in the industry.
- Maximum use should be made of existing access roads and the construction of new roads should be kept to a minimum.
- The mitigation measures proposed by the vegetation specialist must be strictly enforced.
- A 50m buffer zone must be maintained around the wetland at -27.005380° 26.851561°.
- Rehabilitation of vegetation must take place under the guidance of a vegetation specialist after the conclusion of the construction phase.

Impact Assessment

If high, please explain

Name of Impact	Extent	Duration	Probability	Reversibility of impact	Significance without mitigation	Significance after mitigation
Displacement of priority species due to habitat transformation	Site	Short term	Probable	High	Moderate	Low

Impact on Irreplaceable Resources (after mitigation) If yes, please explain	NO. The resources are not irreplaceable. There are no species of conservation concern at the PV site.
Cumulative impact rating (after mitigation)	Low. The PV site is highly transformed, which

makes it generally unsuitable for species of

conservation concern.

3 OPERATIONAL PHASE

Impact Description

Mortality of priority species due to collisions with the solar panels.

Impact on Irreplaceable Resources (after mitigation)

Cumulative impact description

There are currently three approved renewable energy projects within a 30km radius around the proposed Mercury Solar Cluster, namely the 75MW Buffels Solar PV 1 Solar Energy Project, the 100MW Orkney PV Solar Energy Project and 132kV powerline, and the Kabi Vaalkop Photovoltaic Facility, Substation and Powerlines. Mortality due to collisions with the solar panels is a possibility at all the planned renewable energy facilities. However, the cumulative impact on species of conservation concern is expected to be low, given the highly transformed habitat and location of all the projects.

Mitigation

No mitigation is required.

Impact Assessment

Name of Impact	Extent	Duration	Probability	Reversibility of impact	Significance without mitigation	Significance after mitigation
Mortality of priority species due to collisions with the solar panels.	Site	Long term	Possible	High	Low	n/a

If yes, please explain	NO. The resources are not irreplaceable. There are no species of conservation concern at the PV site.
Cumulative impact rating (after mitigation) If high, please explain	Low. The PV site is highly transformed, which makes it generally unsuitable for species of conservation concern The impact is likely to be insignificant to start with.
	•

Entrapment of birds in the perimeter fence

Cumulative impact description

There are currently three approved renewable energy projects within a 30km radius around the proposed Mercury Solar Cluster, namely the 75MW Buffels Solar PV 1 Solar Energy Project, the 100MW Orkney PV Solar Energy Project and 132kV powerline, and the Kabi Vaalkop Photovoltaic Facility, Substation and Powerlines. Mortality due to entrapment in perimeter fences is a possibility at all the planned renewable energy facilities. However, the cumulative impact on species of conservation concern is expected to be low, given the highly transformed habitat and location of all the projects.

Mitigation

- Increasing the spacing between at least the top two wires (to a minimum of 30cm) and ensuring they are correctly tensioned will reduce the snaring risk.
- Use a single perimeter fence if possible, to prevent birds from getting trapped between fences.

Name of Impact	Extent	Duration	Probability	Reversibility of impact	Significance without mitigation	Significance after mitigation
Mortality of priority species due to entrapment in the perimeter fences	Site	Long term	Possible	High	Moderate	Low

at the PV site.	Impact on Irreplaceable Resources (after mitigation) If yes, please explain	NO. The resources are not irreplaceable. There are no species of conservation concern at the PV site.
-----------------	--	--

Cumulative impact rating (after mitigation)	Low. The PV site is highly transformed, which makes it
If high, please explain	generally unsuitable for species of conservation
	concern.

4 DECOMMISSIONING PHASE

Impact Description

Displacement of priority species due to disturbance associated with decommissioning of the PV facility and associated infrastructure.

Cumulative impact description

There are currently three approved renewable energy projects within a 30km radius around the proposed Mercury Solar Cluster, namely the 75MW Buffels Solar PV 1 Solar Energy Project, the 100MW Orkney PV Solar Energy Project and 132kV powerline, and the Kabi Vaalkop Photovoltaic Facility, Substation and Powerlines. Displacement due to disturbance associated with the dismantling of the PV facility and associated infrastructure is a possibility at all the planned renewable energy facilities. However, the cumulative impact on species of conservation concern is expected to be low, given the highly transformed habitat and location of all the projects.

Mitigation

- Decommissioning activity should be restricted to the immediate footprint of the infrastructure.
- Access to the remainder of the site should be strictly controlled to prevent unnecessary disturbance of priority species.
- Measures to control noise and dust should be applied according to current best practice in the industry.

Impact Assessment

Impact on Irreplaceable Resources (after mitigation)

Name of Impact	Extent	Duration	Probability	Reversibility of impact	Significance without mitigation	Significance after mitigation
Displacement of priority species due to disturbance associated with decommissioning of the PV facility and associated infrastructure.	Site	Short term	Probable	High	Moderate	Low

If yes, please explain	NO. The resources are not irreplaceable. There are no species of conservation concern at the PV site.			
Cumulative impact rating (after mitigation) If high, please explain	Low. The PV site is highly transformed, which makes it generally unsuitable for species of conservation concern.			

KLEINFONTEIN PV 1

1 DESIGN AND PRE-CONSTRUCTION PHASE

No impacts are expected

2 CONSTRUCTION PHASE

Impact Description

Displacement of priority species due to disturbance associated with construction of the PV plant and associated infrastructure.

Cumulative impact description

There are currently three approved renewable energy projects within a 30km radius around the proposed Mercury Solar Cluster, namely the 75MW Buffels Solar PV 1 Solar Energy Project, the 100MW Orkney PV Solar Energy Project and 132kV powerline, and the Kabi Vaalkop Photovoltaic Facility, Substation and Powerlines. Displacement due to disturbance associated with the construction of the PV facilities is a possibility at all the planned renewable energy facilities. However, the cumulative impact on species of conservation concern is expected to be low, given the highly transformed habitat and location of all the projects.

Mitigation

- Construction activity should be restricted to the immediate footprint of the infrastructure.
- Access to the remainder of the site should be strictly controlled to prevent unnecessary disturbance of priority species.
- Measures to control noise and dust should be applied according to current best practice in the industry.
- Maximum use should be made of existing access roads and the construction of new roads should be kept to a minimum.
- The mitigation measures proposed by the vegetation specialist must be strictly enforced.

Name of Impact	Extent	Duration	Probability	Reversibility of impact	Significance without mitigation	Significance after mitigation
Displacement of priority species due to disturbance	Site	Short term	Probable	High	Moderate	Low

Impact on Irreplaceable Resources (after mitigation)	
If yes, please explain	NO. The resources are not irreplaceable. There are no species of conservation concern at the PV site.

Law The DV site is highly transformed which
Low. The PV site is highly transformed, which
makes it generally unsuitable for species of
conservation concern.

Displacement of priority species due to habitat transformation (vegetation clearance and the presence of the solar panels) associated with construction of the PV plant and associated infrastructure.

Cumulative impact description

There are currently three approved renewable energy projects within a 30km radius around the proposed Mercury Solar Cluster, namely the 75MW Buffels Solar PV 1 Solar Energy Project, the 100MW Orkney PV Solar Energy Project and 132kV powerline, and the Kabi Vaalkop Photovoltaic Facility, Substation and Powerlines. Displacement due to habitat transformation associated with the construction of the grid connection and substations is a possibility at all the planned renewable energy facilities. However, the cumulative impact on species of conservation concern is expected to be low, given the highly transformed habitat and location of all the projects

Mitigation

- Construction activity should be restricted to the immediate footprint of the infrastructure.
- Access to the remainder of the site should be strictly controlled to prevent unnecessary disturbance of priority species.
- Measures to control noise and dust should be applied according to current best practice in the industry.
- Maximum use should be made of existing access roads and the construction of new roads should be kept to a minimum.
- The mitigation measures proposed by the vegetation specialist must be strictly enforced.
- Rehabilitation of vegetation must take place under the guidance of a vegetation specialist after the conclusion of the construction phase.

Name of Impact	Extent	Duration	Probability	Reversibility of impact	Significance without mitigation	Significance after mitigation
Displacement of priority species due to habitat transformation	Site	Short term	Probable	High	Moderate	Low

Impact on Irreplaceable Resources (after mitigation)	NO T
If yes, please explain	NO. The resources are not irreplaceable. There are no species of conservation concern at the PV site.

Cumulative impact rating (after mitigation) If high, please explain	Low. The PV site is highly transformed, which makes it generally unsuitable for species of conservation concern.

3 OPERATIONAL PHASE

Impact Description

Mortality of priority species due to collisions with the solar panels.

Cumulative impact description

There are currently three approved renewable energy projects within a 30km radius around the proposed Mercury Solar Cluster, namely the 75MW Buffels Solar PV 1 Solar Energy Project, the 100MW Orkney PV Solar Energy Project and 132kV powerline, and the Kabi Vaalkop Photovoltaic Facility, Substation and Powerlines. Mortality due to collisions with the solar panels is a possibility at all the planned renewable energy facilities. However, the cumulative impact on species of conservation concern is expected to be low, given the highly transformed habitat and location of all the projects

Mitigation

No mitigation is required.

Name of Impact	Extent	Duration	Probability	Reversibility of impact	Significance without mitigation	Significance after mitigation
Mortality of priority species due to collisions with the solar panels.	Site	Long term	Possible	High	Low	n/a

Impact on Irreplaceable Resources (after mitigation)	
If yes, please explain	NO. The resources are not irreplaceable. There are no species of conservation concern at the PV site.

Cumulative impact rating (after mitigation) If high, please explain	Low. The PV site is highly transformed, which makes it generally unsuitable for species of conservation concern. The impact is likely to be insignificant to start with.

Entrapment of birds in the perimeter fence

Cumulative impact description

There are currently three approved renewable energy projects within a 30km radius around the proposed Mercury Solar Cluster, namely the 75MW Buffels Solar PV 1 Solar Energy Project, the 100MW Orkney PV Solar Energy Project and 132kV powerline, and the Kabi Vaalkop Photovoltaic Facility, Substation and Powerlines. Mortality due to entrapment in perimeter fences is a possibility at all the planned renewable energy facilities. However, the cumulative impact on species of conservation concern is expected to be low, given the highly transformed habitat and location of all the projects. **Mitigation**

- Increasing the spacing between at least the top two wires (to a minimum of 30cm) and ensuring they are correctly tensioned will reduce the snaring risk.
- Use a single perimeter fence if possible, to prevent birds from getting trapped between fences.

Name of Impact	Extent	Duration	Probability	Reversibility of impact	Significance without mitigation	Significance after mitigation
Mortality of priority species due to entrapment in the perimeter fences	Site	Long term	Possible	High	Moderate	Low

Impact on Irreplaceable Resources (after mitigation) If yes, please explain	NO. The resources are not irreplaceable. There are no species of conservation concern at the PV site.
--	---

Cumulative impact rating (after mitigation) If high, please explain	Low. The PV site is highly transformed, which makes it generally unsuitable for species of conservation concern.

4 DECOMMISSIONING PHASE

Impact Description

Displacement of priority species due to disturbance associated with decommissioning of the PV facility and associated infrastructure.

Cumulative impact description

There are currently three approved renewable energy projects within a 30km radius around the proposed Mercury Solar Cluster, namely the 75MW Buffels Solar PV 1 Solar Energy Project, the 100MW Orkney PV Solar Energy Project and 132kV powerline, and the Kabi Vaalkop Photovoltaic Facility, Substation and Powerlines. Displacement due to disturbance associated with the dismantling of the PV facility and associated infrastructure is a possibility at all the planned renewable energy facilities. However, the cumulative impact on species of conservation concern is expected to be low, given the highly transformed habitat and location of all the projects.

Mitigation

- Decommissioning activity should be restricted to the immediate footprint of the infrastructure.
- Access to the remainder of the site should be strictly controlled to prevent unnecessary disturbance of priority species.
- Measures to control noise and dust should be applied according to current best practice in the industry.

Name of Impact	Extent	Duration	Probability	Reversibility of impact	Significance without mitigation	Significance after mitigation
Displacement of priority species due to disturbance associated with decommissioning of the PV facility and associated infrastructure.	Site	Short term	Probable	High	Moderate	Low

Impact on Irreplaceable Resources (after mitigation)	
If yes, please explain	NO. The resources are not irreplaceable. There are no species of conservation concern at the PV site.

Low. The PV site is highly transformed, which makes it
generally unsuitable for species of conservation concern.

ZAAIPLAATS PV 1

1 DESIGN AND PRE-CONSTRUCTION PHASE

No impacts are expected

2 CONSTRUCTION PHASE

Impact Description

Displacement of priority species due to disturbance associated with construction of the PV plant and associated infrastructure.

Cumulative impact description

There are currently three approved renewable energy projects within a 30km radius around the proposed Mercury Solar Cluster, namely the 75MW Buffels Solar PV 1 Solar Energy Project, the 100MW Orkney PV Solar Energy Project and 132kV powerline, and the Kabi Vaalkop Photovoltaic Facility, Substation and Powerlines. Displacement due to disturbance associated with the construction of the PV dacilities is a possibility at all the planned renewable energy facilities. However, the cumulative impact on species of conservation concern is expected to be low, given the highly transformed habitat and location of all the projects.

Mitigation

- Construction activity should be restricted to the immediate footprint of the infrastructure.
- Access to the remainder of the site should be strictly controlled to prevent unnecessary disturbance of priority species.
- Measures to control noise and dust should be applied according to current best practice in the industry.
- Maximum use should be made of existing access roads and the construction of new roads should be kept to a minimum.
- The mitigation measures proposed by the vegetation specialist must be strictly enforced.
- A 50m buffer zone must be maintained around the drainage line running through the centre of the PV site.

Name of Impact	Extent	Duration	Probability	Reversibility of impact	Significance without mitigation	Significance after mitigation
Displacement of priority species due to disturbance	Site	Short term	Probable	High	High	Moderate

Impact on Irreplaceable Resources (after mitigation) If yes, please explain	NO. The resources are not irreplaceable. There are no species of conservation concern at the PV site.
Cumulative impact rating (after mitigation)	Low. The PV site is highly transformed, which
	makes it generally unsuitable for species of

Displacement of priority species due to habitat transformation (vegetation clearance and the presence of the solar panels) associated with construction of the PV plant and associated infrastructure.

Cumulative impact description

There are currently three approved renewable energy projects within a 30km radius around the proposed Mercury Solar Cluster, namely the 75MW Buffels Solar PV 1 Solar Energy Project, the 100MW Orkney PV Solar Energy Project and 132kV powerline, and the Kabi Vaalkop Photovoltaic Facility, Substation and Powerlines. Displacement due to habitat transformation associated with the construction of the grid connection and substations is a possibility at all the planned renewable energy facilities. However, the cumulative impact on species of conservation concern is expected to be low, given the highly transformed habitat and location of all the projects.

Mitigation

- Construction activity should be restricted to the immediate footprint of the infrastructure.
- Access to the remainder of the site should be strictly controlled to prevent unnecessary disturbance of priority species.
- Measures to control noise and dust should be applied according to current best practice in the industry.
- Maximum use should be made of existing access roads and the construction of new roads should be kept to a minimum.
- The mitigation measures proposed by the vegetation specialist must be strictly enforced.
- A 50m buffer zone must be maintained around the drainage line running through the centre of the PV site.
- Rehabilitation of vegetation must take place under the guidance of a vegetation specialist after the conclusion of the construction phase.

Name of Impact	Extent	Duration	Probability	Reversibility of impact	Significance without mitigation	Significance after mitigation
Displacement of priority species due to habitat transformation	Site	Short term	Probable	High	High	Moderate

Impact on Irreplaceable Resources (after mitigation) If yes, please explain	NO. The resources are not irreplaceable. There are no species of conservation concern at the PV site.

Cumulative impact rating (after mitigation)	
	Low. The PV site is highly transformed, which
If high, please explain	makes it generally unsuitable for species of
	conservation concern.

3 OPERATIONAL PHASE

Impact Description

Mortality of priority species due to collisions with the solar panels.

Cumulative impact description

There are currently three approved renewable energy projects within a 30km radius around the proposed Mercury Solar Cluster, namely the 75MW Buffels Solar PV 1 Solar Energy Project, the 100MW Orkney PV Solar Energy Project and 132kV powerline, and the Kabi Vaalkop Photovoltaic Facility, Substation and Powerlines. Mortality due to collisions with the solar panels is a possibility at all the planned renewable energy facilities. However, the cumulative impact on species of conservation concern is expected to be low, given the highly transformed habitat and location of all the projects.

Mitigation

No mitigation is required.

Name of Impact	Extent	Duration	Probability	Reversibility of impact	Significance without mitigation	Significance after mitigation
Mortality of priority species due to collisions with the solar panels.	Site	Long term	Possible	High	Low	n/a

Impact on Irreplaceable Resources (after mitigation)	
If yes, please explain	NO. The resources are not irreplaceable. There are no species of conservation concern at the PV site.

Cumulative impact rating (after mitigation) If high, please explain	Low. The PV site is highly transformed, which makes it generally unsuitable for species of conservation concern. The impact is likely to be insignificant to start with.

Entrapment of birds in the perimeter fence

Cumulative impact description

There are currently three approved renewable energy projects within a 30km radius around the proposed Mercury Solar Cluster, namely the 75MW Buffels Solar PV 1 Solar Energy Project, the 100MW Orkney PV Solar Energy Project and 132kV powerline, and the Kabi Vaalkop Photovoltaic Facility, Substation and Powerlines. Mortality due to entrapment in perimeter fences is a possibility at all the planned renewable energy facilities. However, the cumulative impact on species of conservation concern is expected to be low, given the highly transformed habitat and location of all the projects.

Mitigation

- Increasing the spacing between at least the top two wires (to a minimum of 30cm) and ensuring they are correctly tensioned will reduce the snaring risk.
- Use a single perimeter fence if possible, to prevent birds from getting trapped between fences.

Impact Assessment

Name of Impact	Extent	Duration	Probability	Reversibility of impact	Significance without mitigation	Significance after mitigation
Mortality of priority species due to entrapment in the perimeter fences	Site	Long term	Possible	High	Moderate	Low

Impact on Irreplaceable Resources (after mitigation)	
	NO. The resources are not irreplaceable.
If yes, please explain	There are no species of conservation concern
	at the PV site.

Cumulative impact rating (after mitigation)	
	Low. The PV site is highly transformed, which makes it
If high, please explain	generally unsuitable for species of conservation
	concern.

4 DECOMMISSIONING PHASE

Impact Description

Displacement of priority species due to disturbance associated with decommissioning of the PV facility and

associated infrastructure.

Cumulative impact description

There are currently three approved renewable energy projects within a 30km radius around the proposed Mercury Solar Cluster, namely the 75MW Buffels Solar PV 1 Solar Energy Project, the 100MW Orkney PV Solar Energy Project and 132kV powerline, and the Kabi Vaalkop Photovoltaic Facility, Substation and Powerlines. Displacement due to disturbance associated with the dismantling of the PV facility and associated infrastructure is a possibility at all the planned renewable energy facilities. However, the cumulative impact on species of conservation concern is expected to be low, given the highly transformed habitat and location of all the projects. **Mitigation**

- Decommissioning activity should be restricted to the immediate footprint of the infrastructure.
- Access to the remainder of the site should be strictly controlled to prevent unnecessary disturbance of priority species.
- Measures to control noise and dust should be applied according to current best practice in the industry.

Name of Impact	Extent	Duration	Probability	Reversibility of impact	Significance without mitigation	Significance after mitigation
Displacement of priority species due to disturbance associated with decommissioning of the PV facility and associated infrastructure.	Site	Short term	Probable	High	Moderate	Low

Impact on Irreplaceable Resources (after mitigation) If yes, please explain	NO. The resources are not irreplaceable. There are no species of conservation concern at the PV site.
Cumulative impact rating (after mitigation) If high, please explain	Low. The PV site is highly transformed, which makes it generally unsuitable for species of conservation concern.