# HERITAGE IMPACT ASSESSMENT: PROPOSED CONSTRUCTION OF THE MARALLA WEST WIND ENERGY FACILITY NEAR SUTHERLAND IN THE NORTHERN CAPE

(Assessment conducted under Section 38 (8) of the National Heritage Resources Act No 25 of 1999)

CaseID: 10183

Prepared for: Ashlea Strong WSP/Parsons Brinckerhoff

On behalf of: BioTherm Energy (Pty) Ltd

January 2017



Prepared by:

Lita Webley & David Halkett ACO Associates cc 8 Jacobs Ladder St James

Email: lita.webley@aco-associates.com Tel: 0217064104 Fax: 0866037195

## **EXECUTIVE SUMMARY**

#### Site Name:

The Maralla West Wind Energy Facility to the east of the R354, between Laingsburg and Sutherland in the Northern Cape Province.

## Location



Figure: The location of Maralla West WEF below the escarpment and to the east of the R354 between Laingsburg and Sutherland. It is in the Northern Cape Province.

#### South African Heritage Resources Agency

The Maralla West WEF falls inside the boundaries of the Northern Cape. The heritage authority responsible for providing comments (in terms of Section 38(8) of the NHRA) on the proposed development is the South African Heritage Resources Agency (SAHRA).

#### SAHRA Interim Comment

SAHRA (CaseID:10183) have asked for an HIA including archaeological and historical heritage resources, burial grounds and graves, the palaeontological assessment conducted by Dr J

Almond, an visual impact assessment and any comments provided by the public regarding heritage resources.

#### Limitations

- The limitations of this study are primarily related to the rough terrain, with many of the areas identified for turbines and powerline situated on the high ridges which were completely inaccessible;
- The size of the study area, and the time available for a survey, meant that a comprehensive field assessment of all heritage resources was not possible. Inferences must be drawn based on assessments conducted on adjoining farms.

#### Heritage Resources Identified: Maralla West (Northern Cape)

## Palaeontology

To be inserted by Dr John Almond

## Archaeology

There is at least two concentrations of archaeological (with later, superimposed historical) sites on Maralla West, one along a stream ("River Settlement"), and the second along the public gravel road which bisects Drie Roode Heuvels (Die Kom) named "Road Settlement":

- River Settlement: There are several well-defined LSA sites with relatively abundant artefactual material (including Khoekhoen pottery) associated with water sources such as small streams and spring. These "pastoralist" sites are found on sandy river banks, often in proximity to later colonial sites. There are numerous stone kraals and abandoned stockpost dwellings in the same area;
- Road Settlement: There are remains of a large, late 19<sup>th</sup> century settlement, on Drie Roode Heuvels, on both sides of the public gravel road. It comprises a series of kraal complexes to the west of the road, as well as a threshing floor (*trapvloer*) and a wide distribution of 19<sup>th</sup>century ceramics and glass. This site has been bisected by the gravel road, as the graveyard, containing at least 12-15 Christian style graves, is located to the east of the road. There is also extensive stone walling, on both sides of the road.

There are no significant heritage resources on the high lying ridges which will accommodate the wind turbines.

## **Built Environment**

• There is a vernacular, late 19<sup>th</sup> century cottage, next to the gravel farm road on the farm Wolven Hoek. It is 2 m from the farm road. If the access road is widened, there will be direct impacts to the building. There may also be indirect impacts if the cottage is used by contractors during the construction of the wind energy facility.

#### Visual Impacts on the Cultural Landscape

The cultural landscape is isolated and desolate with some areas, particularly the ridge tops where the proposed activities will take place, completely devoid of tracks and access. The sense of isolation and nature impart a distinct sense of place. Overall a Grade IIIB is recommended (medium low significance) but there are enclaves of very high aesthetic value and the view from the higher ridges are spectacular and worthy of Grade IIIA.

To be inserted by Belinda Gebhardt.

## Anticipated Impacts on Heritage Resources: Maralla West

- The widening of the public gravel road through the farm Drie Roode Heuvels (Die Kom) will result in the destruction of the settlement and graveyard next to the road;
- Widening of the access road on Maralla West will impact negatively on a vernacular cottage on the farm Wolven Hoek which is located next to the road.
- Most archaeological sites are located along river beds. The construction of access roads and underground cabling across river beds may result in the destruction of archaeological sites on the river banks;
- Informal cemeteries and graves are located close to farm houses (such as Die Kom) and due care must be undertaken when infrastructure, such as roads and underground cabling are constructed to avoid destroying them.

## **Cumulative Impacts**

Several renewable energy facilities have received environmental authorisation in the area around Eskom Komsberg substation, and cumulatively they may impact on the heritage resources in the area. This report consulted the following HIA reports:

- The Suurplaat Wind Energy facility (Hart et al. 2010)
- The Roggeveld Wind Energy facility (Hart & Webley 2011, 2013)
- The Sutherland WEF facility (Halkett & Webley 2011 & 2016)
- The Kareebosch Wind Energy facility (Roggeveld Phase 2) (Hart & Kendrick 2015)
- The Hidden Valley Wind Energy facility (Phases 1, 2 & 3) (Booth 2012)
- The Komsberg Wind Energy Facility (Hart 2016).

The cumulative impacts of several renewable energy facilities within a 70km radius on the heritage of the Maralla West WEF are acceptable if the required mitigation measures are implemented. If the heritage resources are not directly impacted, then they will still be available for the public, tourists and academics to enjoy.

However, it is the indirect, cumulative visual impact of the renewable energy facilities on the Cultural Landscape of the area which is more difficult to quantify. Due to the size of the turbines, and landscape scarring that will result from road construction, the impact of the proposed activity will be of high significance.

#### **Comments from Interested and Affected Parties**

STAKEHOLDER DETAILS	COMMENT	SPECIALIST RESPONSE
SAHRA	The pending HIA must take into consideration the following aspects: archaeological and historical heritage, burial grounds and graves, detailed Palaeontological Impact Assessment, Visual Impact of the proposed development, and any comments by the public regarding heritage resources	These are addressed in the HIA
DEA&DP (Western Cape) have responded to the Scoping HIA requesting:	"The final WEF layout must be subjected to an intensive heritage and archaeological survey and impact assessment, as per the specialist recommendations. All resulting micro- sitting mitigation measures identified must be reported on the in Draft EIA Report".	It is not possible to do an intensive survey at the EIA phase, as the final layout of the facility has not been finalised. The walk-down of the most sensitive area must take place during the EMPr.
Mr B Kleinbooi has commented:	"There is also a graveyard that we want protected"	The exact location of the graveyard which Mr Kleinbooi is referring to is

|--|

DEA&DP as well as some of the local landowners have raised the matter of the accumulative impacts of the authorized renewable energy facilities on the landscape. DEA&DP endorses the recommendations of the visual expert with respect avoiding placing turbines on prominent ridgelines on the landscape. In addition, that steep slopes, which are visually sensitive, should be excluded from the development footprint. Farmers have noted that the cumulative impacts of the wind energy facilities are that they will "industrialize the Karoo" and "destroy a massive part of the Karoo".

## No-Go Areas

The following <u>highly sensitive</u> areas have been identified and they must be declared *no-go* areas during the construction:

- The vernacular cottage on the farm Wolven Hoek;
- LSA sites with pottery along a river bed;
- Remains of a late 19<sup>th</sup> century settlement (including graveyard) on both sides of the public gravel road on Drie Roode Heuvels (Die Kom) on Maralla West.

#### The following heritage recommendations are proposed

The following <u>highly sensitive areas</u> have been identified and they must be declared no-go areas during construction:

- The vernacular cottage on the farm Wolven Hoek;
- River Settlement LSA sites with pottery along a river bed;
- Road Settlement Remains of a late 19<sup>th</sup> century settlement (including graveyard) on both sides of the public gravel road on Drie Roode Heuvels (Die Kom) on Maralla West.

The following recommendations are proposed:

- No-Go areas should be avoided;
- If there are any significant changes to the layout of the wind turbines, then a walk down of the proposed facility is recommended as part of the EMPr;
- It is recommended that there is a walk down of all river crossings during the EMP phase of the project, once the final location of the access roads and cable crossings has been finalised, to ensure that no heritage resources are destroyed;
- If any archaeological remains, including human remains, are uncovered during construction, then work must stop in that area and the responsible heritage authorities (SAHRA or Heritage Western Cape) must be notified;
- The potential visual impacts of the proposed facility on the heritage resources of the area (i.e. the results of the VIA), must be integrated with the heritage study. It is assumed that a buffer will be required along the R354, as the road between Matjiesfontein and Sutherland is considered a scenic tourism route.

#### Author/s and Dates

Lita Webley John Almond Belinda Gebhardt ACO Associates cc Natura Viva cc Archaeology Palaeontology Visual Impact Assessment

#### GLOSSARY

**Archaeology:** Remains resulting from human activity which is in a state of disuse and are in or on land and which are older than 100 years, including artefacts, human and hominid remains and artificial features and structures.

Early Stone Age: The archaeology of the Stone Age between 700 000 and 2500 000 years ago.

**Fossil:** Mineralised bones of animals, shellfish, plants and marine animals. A trace fossil is the track or footprint of a fossil animal that is preserved in stone or consolidated sediment.

**Heritage:** That which is inherited and forms part of the National Estate (Historical places, objects, fossils as defined by the National Heritage Resources Act 25 of 1999.

Holocene: The most recent geological time period which commenced 10 000 years ago.

Late Stone Age: The archaeology of the last 20 000 years associated with fully modern people.

**Middle Stone Age:** The archaeology of the Stone Age between 20-300 000 years ago associated with early modern humans.

National Estate: The collective heritage assets of the Nation

**Palaeontology**: Any fossilised remains or fossil trace of animals or plants which lived in the geological past, other than fossil fuels or fossiliferous rock intended for industrial use, and any site which contains such fossilised remains or trace.

**Pleistocene:** A geological time period (of 3 million – 20 000 years ago).

**SAHRA:** South African Heritage Resources Agency – the compliance authority which protects national heritage in the Northern Cape.

**Structure (historic:)** Any building, works, device or other facility made by people and which is fixed to land, and includes any fixtures, fittings and equipment associated therewith. Protected structures are those which are over 60 years old.

#### Acronyms

DEA	Department of Environmental Affairs
ESA	Early Stone Age
GPS	Global Positioning System
HIA	Heritage Impact Assessment
HWC	Heritage Western Cape
LSA	Late Stone Age
MSA	Middle Stone Age
NHRA	National Heritage Resources Act
SAHRA	South African Heritage Resources Agency
WEF	Wind Energy Facility

1 INTRODUCTION	9
1.1 Scope of Work	9
1.2 Objectives of the Report	. 10
1.3 Legislative Framework	. 10
1.3.1 Structures (Section 34(1))	. 10
1.3.2 Archaeology & Palaeontology (Section 35(4))	. 10
1.3.3 Burial Grounds and Graves (Section 36(3))	
1.3.4 Grading	. 11
1.3.5 Heritage Authority	. 11
1.4 Study Approach and Methodology	. 11
1.5 Assumptions	. 12
1.6 Limitations to this study	. 12
1.7 Declaration of Independence	
2 DESCRIPTION OF THE PROJECT	
3 DESCRIPTION OF THE AFFECTED ENVIRONMENT	
4 FINDINGS FOR THE MARALLA WEST WEF	. 15
4.1 Palaeontology	. 15
4.2 Archaeology	
4.3 Historical Background	. 16
4.3.1 The following farms are on the Maralla West WEF	. 17
4.4 Cemeteries and Graves/Cairns	. 18
4.5 Landscape and Scenic Routes	. 18
4.6 Anticipated Impacts to the heritage of the area	. 19
4.6.1 Construction Phase	
4.6.2 Operational Phase	. 22
4.6.3 Decommissioning Phase	
5 ASSESSMENT OF IMPACTS	22
6 MITIGATION AND MANAGEMENT MEASURES	23
7 STAKEHOLDER CONSULTATION	24
7.1 Stakeholder Consultation Process	
8 CUMULATIVE IMPACTS	25
9 CONCLUSIONS	26
10 REFERENCES	27

#### CONTENTS

#### **List of Figures**

**Figure 1:** The boundaries of the Maralla West WEF in yellow. The onsite substations are shown in blue and red, and the powerline connection to the substation in blue. Most turbines are placed in the higher ground. The terrain is very mountainous and cabling and roads need to cross valleys and river beds.

**Figure 2:** The distribution of heritage sites is shown as red dots, our field survey tracks are not shown in this map for reasons of clarity. The yellow lines (within the yellow boundary lines) are the access roads and underground cabling connecting the turbines. The heritage sites concentrate in the valley floors, near sources of water.

**Figure 3:** The location of the Wolvenhoek and Die Kom farmhouses within the Maralla West WEF. Both include buildings older than 60 years which are protected in terms of the NHRA.

**Figure 4:** A landscape assessment by Winter & Oberholzer (2013) identifies the R354 (purple line) as a route of high scenic and rural value and an important tourist route to Sutherland (Route III). The abbreviation Knl.6 represents the Klein Roggeveldberge which is described as lying on an important scenic tourist route between Matjiesfontein on the N1 and Sutherland on the plateau (Grade III).

**Figure 5:** The proposed on-site powerline to the red substation crosses over a small stream with several LSA sites which may be impacted.

**Figure 6:** Note the concentration of sites on both side of the gravel road which runs through Drie Rode Heuvels. Although not directly impacted, any widening of the road will result in damage to the graveyard next to the road.

**Figure 7:** The access road and underground cabling will run within a few metres of the Wolvenhoek farmhouse (Plate 3). Any widening of the access road will result in destruction of the house (to the north of the road) or the stone kraal (to the south of the road).

#### **List of Tables**

 Table 1: Grading of heritage sites

 Table 2: Archaeological Sites (and Built Environment) recorded during the field survey for Maralla West

 WEF.

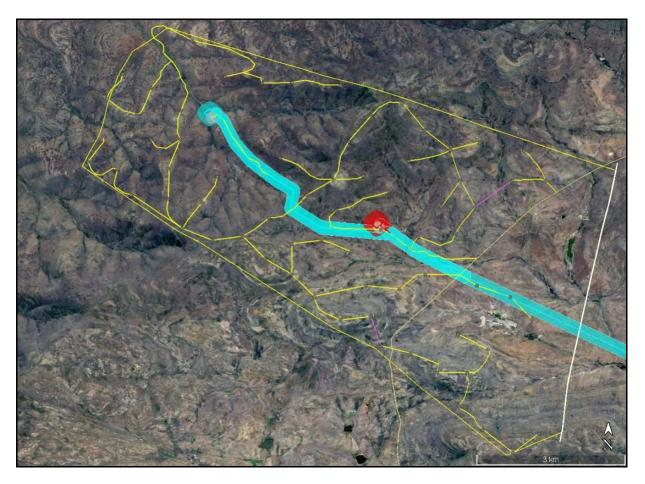
**Table 3**: No-Go areas to be mitigated.

**Table 4:** Cumulative Impacts – Wind Heritage

Table 5: Cumulative impacts of the proposed WEF.

## **1 INTRODUCTION**

ACO Associates cc was appointed by WSP/Parsons Brinckerhoff on behalf of BioTherm Energy (Pty) Ltd to undertake a Heritage Impact Assessment for the construction of the Maralla West Wind Energy Facility between Laingsburg and Sutherland in the Northern Cape Province (**Figure 1**).



**Figure 1:** The boundaries of the Maralla West WEF in yellow. They fall within the boundaries of the Northern Cape. The onsite substations are shown in blue and red, and the powerline connection to the substation in blue. Most turbines are placed in the higher ground. The terrain is very mountainous and cabling and roads need to cross valleys and river beds.

## 1.1 Scope of Work

This Heritage Impact Assessment considers the potential impacts of the proposed construction of a wind energy facility on the Remaining extent of Drie Roodeheuvels 180; Portion1 of Wolven Hoek 182; Portion 2 of Wolven Hoek 182 (**Figure 1**). The HIA specifically considers:

- The potential impacts on the palaeontological resources of the area (Dr John Almond);
- The potential impacts of the WEF on the archaeology and history of the site;
- o Impacts on graves and cemeteries;
- Visual impacts of the proposed facility on the heritage of the area (Ms Belinda Gebhardt); and
- $\circ$  Addresses any comments of the public with regard impacts to heritage resources.

This impact assessment is based on the knowledge which has been accumulated from heritage impact assessment undertaken in surrounding areas as well as a site visit in March 2016.

## 1.2 Objectives of the Report

The objectives of the report are to:

- Identify any potential impacts which may result from the proposed construction of the wind energy facility and associated infrastructure;
- Determine the significance of the heritage resources;
- Provide recommendations for mitigation of impacts.

## 1.3 Legislative Framework

While the National Department of Environmental Affairs is the decision making authority acting in terms of the National Environmental Management Act (Act 107 of 1998) (NEMA) and Regulations (2014), they must ensure that the evaluation of the statutorily defined broad range of heritage resources fulfils the requirements of the relevant heritage resources authority in terms of Section 38 (3) of the National Heritage Resources Act (Act 25 of 1999) (NHRA) and that any comments and recommendations of the relevant heritage resources authority with regard to proposed development have been taken into account prior to the granting of the consent.

This report is conducted in terms of Section 38 (8) of the National Heritage Resources Act, No 25 of 1999.

The NHRA provides protection for the following categories of heritage resources:

- Landscapes, cultural or natural (Section 3 (3))
- Buildings or structures older than 60 years (Section 34);
- Archaeological Sites, palaeontological material and meteorites (Section 35);
- Burial grounds and graves (Section 36);
- Public monuments and memorials (Section 37);
- Living heritage (defined in the Act as including cultural tradition, oral history, performance, ritual, popular memory, skills and techniques, indigenous knowledge systems and the holistic approach to nature, society and social relationships) (Section 2 (d) (xxi)).

#### 1.3.1 Structures (Section 34(1))

No person may alter or demolish any structure part of a structure which is older than 60 years without a permit issued by SAHRA or HWC, i.e. the responsible provincial heritage resources authority.

#### 1.3.2 Archaeology & Palaeontology (Section 35(4))

No person may, without a permit issued by SAHRA, destroy, damage, excavate, alter, deface or otherwise disturb any archaeological or palaeontological site or any meteorite.

Archaeological is defined as: "material remains resulting from human activity which is in a state of disuse and is in or on land and which is older than 100 years, including artefacts, human and hominid remains and artificial features and structures".

Palaeontological is defined as: "any fossilised remains or fossilised remains or fossil trace of animals or plants which lived in the geological past, other than fossil fuels or fossilierous rock intended for industrial use, and any site which contains such fossilised remains or trace".

### 1.3.3 Burial Grounds and Graves (Section 36(3))

No person may, without a permit issued by the South African Heritage Resources Authority (SAHRA), destroy, damage, alter, exhume or remove from its original position or otherwise disturb any grave or burial ground older than 60 years, which is situated outside a formal cemetery administered by a local authority.

## 1.3.4 Grading

The significance of heritage resources is assessed according to the grading criteria established by the National Heritage Resources Act, No 25 of 1999.

Table	1: (	Grading	of	Heritage	Resources
-------	------	---------	----	----------	-----------

Grade	Level of significance	Description
1	National	Of high intrinsic, associational and contextual heritage value within a national context, i.e. formally declared or potential Grade 1 heritage resources.
11	Provincial	Of high intrinsic, associational and contextual heritage value within a provincial context, i.e. formally declared or potential Grade 2 heritage resources.
IIIA	Local	Of high intrinsic, associational and contextual heritage value within a local context, i.e. formally declared or potential Grade 3a heritage resources.
IIIB	Local	Of moderate to high intrinsic, associational and contextual value within a local context, i.e. potential Grade 3b heritage resources.
IIIC	Local	Of medium to low intrinsic, associational or contextual heritage value within a national, provincial and local context, i.e. potential Grade 3c heritage resources.

The subdivision of Grade III sites has been introduced in the Western Cape to facilitate significance grading at the local level.

## 1.3.5 Heritage Authority

The Maralla West WEF falls inside the boundaries of the Northern Cape Province. The heritage authority responsible for providing comments (in terms of Section 38(8) of the NHRA) on the proposed development is SAHRA.

SAHRA is required to provide comment on the proposed project to facilitate final decision making by the Department of Environmental Affairs (DEA).

SAHRA has issued an interim comment requesting the pending HIA must take into consideration the following aspects: archaeological and historical heritage, burial grounds and graves, detailed Palaeontological Impact Assessment, Visual Impact of the proposed development, and any comments by the public regarding heritage resources.

## 1.4 Study Approach and Methodology

This study has been commissioned as Heritage Impact Assessment.

It includes a review of the published material as well as unpublished reports on the SAHRIS database. The 1:50 000 maps of the area as well as Google Earth aerial images were consulted. Numerous impact assessments have been conducted in proximity to the proposed facility as

reflected on the SAHRIS database. Little was known of the archaeology of the study area until recently, when the area was identified as suitable for wind farm development. The following CRM reports provide valuable information on the heritage resources of the area and were consulted:

- The Suurplaat Wind Energy facility (Hart et al. 2010)
- The Roggeveld Wind Energy facility (Hart & Webley 2011, 2013)
- The Sutherland WEF facility (Halkett & Webley 2011 & 2016)
- The Kareebosch Wind Energy facility (Roggeveld Phase 2) (Hart & Kendrick 2015)
- The Hidden Valley Wind Energy facility (Phases 1, 2 & 3) (Booth 2012)
- The Komsberg Wind Energy facility (Hart 2016).

## 1.5 Assumptions

This impact assessment is based on the knowledge which has been accumulated from heritage impact assessment undertaken in surrounding areas as well as a site visit in March 2016. It assumes that the heritage resources on Maralla West are like the surrounding areas.

## **1.6 Limitations to this study**

- Due to the mountainous nature of the terrain, only a small percentage of the proposed locations for the wind turbines could be assessed;
- Due to time constraints, an exhaustive field survey was not possible and various sensitive locations were sampled during this study. Many archaeological sites are probably undetected. Graves are difficult to identify, if they are not within a formal graveyard. Numerous cairns were recorded during the survey, but many more may occur. It is possible that they represent graves, but we can only be certain of this once construction uncovers them;
- The resolution on aerial photography (Google Earth) is not sufficiently high to identify all stone structures (including kraals), archaeological sites or graves. We are limited to our field assessment of the study area.

## 1.7 Declaration of Independence

Lita Webley is an archaeologist (PhD from the University of Cape Town 1992) with ACO Associates cc and has been conducting Heritage Impact Assessment and archaeological specialist studies in the Western Cape, Northern Cape and Eastern Cape Provinces since 1996. She is a member of the Archaeology, Palaeontology and Meteorites Committee and the Impact Assessment Committee of Heritage Western Cape (HWC), the Provincial Heritage Resources Authority. She is accredited as a Principal Investigator by the Association of Southern African Professional Archaeologists (ASAPA) CRM section as follows:

- > Principal Investigator: Stone Age, Shell Middens and Colonial Period; and
- Field Director: Grave Relocations.

ACO Associates cc has no financial or other interest in the proposed development and will derive no benefits other than fair remuneration for consulting services provided.

David Halkett (BA, BA Hons, MA (UCT)) is an Archaeologist and Member of the Association of Professional Archaeologists of Southern Africa (ASAPA) and accredited with Principal Investigator status. He has been working in heritage management for 23 years and has considerable experience in impact assessments with respect to a broad range of archaeological and heritage sites in the Northern Cape.

## SPECIALIST DECLARATION

I, Lita Webley, declare that -

- I act as the independent specialist in this application;
- I will perform the work relating to the application in an objective manner, even if this results in views and findings that are not favourable to the applicant;
- I declare that there are no circumstances that may compromise my objectivity in performing such work;
- I have expertise in conducting the specialist report relevant to this application, including knowledge of the Act, regulations and any guidelines that have relevance to the proposed activity;
- I will comply with the Act, regulations and all other applicable legislation;
- I have no, and will not engage in, conflicting interests in undertaking of the activity;
- I undertake to disclose to the applicant and the competent authority all material information in my possession that reasonably has or may have potential of influencing – any decision to be taken with respect to the application by the competent authority; and – the objectivity of any report, plan or document to be prepared by myself for submission to the competent authority;
- All the particulars furnished by me in this form are true and correct; and
- I realise that a false declaration is an offense in terms of regulation 71 and is punishable in terms of section 24F of the Act.

Signature of specialist

h.E. Webley

Specialist Field: Archaeology and Heritage Name of Company: ACO Associates

# **2 DESCRIPTION OF THE PROJECT**

The two proposed Maralla wind energy facilities (Maralla East and Maralla West), each of 250MW, are located 33km south of the town of Sutherland. The site access to Maralla West is via a gravel road off the R354. It comprises the following farms:

- Remaining extent of Drie Roodeheuvels 180;
- Portion1 of Wolven Hoek 182;
- Portion 2 of Wolven Hoek 182.

The boundary dividing Maralla West WEF from Maralla East runs through the centre of the farm Drie Roodeheuvels 180 (**Figure 1**).

Each Wind Farm will comprise:

- "Up to 125 wind turbines generators with a generating capacity of between 2 and 4MW each. The turbines will have a hub height of up to 120m and rotor diameter of up to 150m.
- Concrete foundation to support the turbines
- Onsite 132kV Substation, with the transformers for voltage step up from medium voltage to high voltage. Substation will occupy an area of 150mx 150m

- The medium voltage collector system will comprise of cables (1kV up to and including 33kV) that will be run underground, expect where a technical assessment suggest that overhead lines are applicable, in the facility connecting the turbines to the onsite substation
- A laydown area for the temporary storage of materials during the construction activities.
- The laydown area will be a maximum of 4ha in size
- Permanent laydown for turbine crane platforms
- Haul roads between 4 6m wide. Double width roads required in strategic places for passing
- Temporary site compound for contractors

Operations and maintenance compound area including O&M building, car park and storage area"

The Maralla West WEF will have a 33/132kV powerline connection from the Onsite IPP substation to the Common Eskom substation, with a 250m wide corridor. The Common Eskom substation and Powerline will be assessed though a separate Basic Assessment Process.

## **3 DESCRIPTION OF THE AFFECTED ENVIRONMENT**

The Study Area is located some 35km south-east of Sutherland, beneath the plateaux. The old road to Sutherland including the Komsberg pass runs through the Maralla West WEF and provides access to the plateaux. The western section of the WEF is particularly rugged and inaccessible (Plate 1).

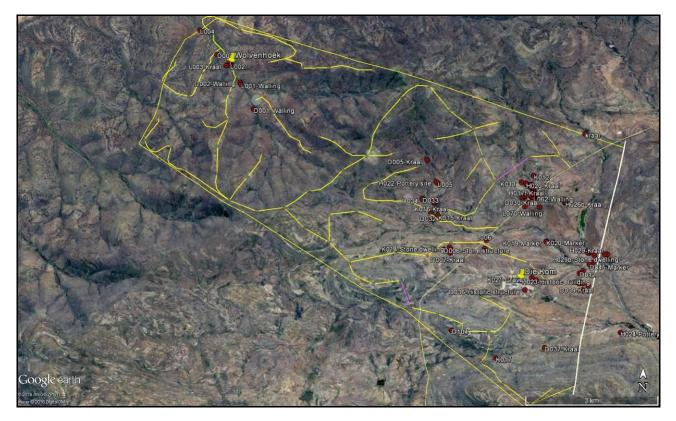
There are several small, unnamed streams which run through the Maralla West WEF, but the main drainage channels occur on the Maralla East WEF (e.g. the Venters, Komsberg and Riet Rivers). Old settlements tend to focus on the water resources and along river valleys. These areas contain numerous kraals, located near water and built against the rocky ridgelines along the valley sides.



Plate 1: View towards the farm Wolven Hoek, on the western edge of the Maralla West WEF

#### **4 FINDINGS FOR THE MARALLA WEST WEF**

The study area was surveyed twice, once for the Sutherland WEF (Halkett & Webley 2011) in 2011 and for a second time in 206 with the fieldwork for Maralla West WEF (**Figure 2**). In addition, surveys by academics from the Archeology Department at the University of Cape Town have increased our knowledge of the distribution of heritage resources in the area. The surveys have confirmed the fact that the heritage resources are concentrated in the valleys and that there has been re-occupation of the area over many hundreds of years, with colonial (late 19<sup>th</sup> century ruins overlaying archaeological sites).



**Figure 2:** The distribution of heritage sites is shown as red dots, our field survey tracks are not shown in this map for reasons of clarity. The yellow lines (within the yellow boundary lines) are the access roads and underground cabling connecting the turbines. The heritage sites concentrate in the valley floors, near sources of water.

#### 4.1 Palaeontology

A palaeontological impact assessment (PIA) of the site was commissioned as part of a comprehensive HIA for BioTherm Energy (Pty) Ltd. The detailed PIA is attached separately.

#### 4.2 Archaeology

Recent surveys by heritage practitioners as well as academics from the University of Cape Town have increased our knowledge of the archaeology of the area. The field survey identified the following heritage resources:

The archaeological resources are described in detail in the AIA document which is attached. Briefly they include:

There is at least two concentrations of archaeological (with later, superimposed historical) sites on Maralla West, one along a stream ("River Settlement"), and the second along the public gravel road which bisects Drie Roode Heuvels (Die Kom) named "Road Settlement":

- River Settlement There are several well-defined LSA sites with relatively abundant artefactual material (including Khoekhoen pottery) associated with water sources such as small streams and spring. These "pastoralist" sites are found on sandy river banks, often in proximity to later colonial sites. There are numerous stone kraals and abandoned stockpost dwellings in the same area;
- Road Settlement There are remains of a large, late 19<sup>th</sup> century settlement, on Drie Roode Heuvels, on both sides of the public gravel road. It comprises a series of kraal complexes to the west of the road, as well as a threshing floor (*trapvloer*) and a wide distribution of 19<sup>th</sup>century ceramics and glass. This site has been bisected by the gravel road, as the graveyard, containing at least 12-15 Christian style graves, is located to the east of the road. There is also extensive stone walling, on both sides of the road.

There are no significant archaeological resources on the high lying ridges which will accommodate the wind turbines.

#### Donge gange Croge gange Conge gange Conge

## 4.3 Historical Background

**Figure 3:** The location of the Wolvenhoek and Die Kom farmhouses within the Maralla West WEF. Both include buildings older than 60 years which are protected in terms of the NHRA.

The Roggeveld and Sutherland area were settled from as early as 1750 (Schoeman 1986; Penn 2005). The early farmers found the escarpment, which enjoys the highest rainfall, particularly suitable for small stock farming during the summer months but they moved down into the valleys and plains of the Karoo to escape the extreme winters. Drought, poor grazing and attacks by the San caused many farms to be abandoned. Per Penn (2005), in the 18th century there were numerous independent Khoekhoen kraals located amongst the *Trekboer* farms in the Roggeveld. While the violent conflict between the various groups has been well documented, very little is known of the peaceful interaction and assimilation which took place over the last 200 years.

The Built Environment of the area is characterised by farmhouses (some containing an inner core dating to the 19<sup>th</sup> century), barns, stone kraals, shepherds stockposts, etc. The generic house comprised a "small oblong low hut" built of slabs of *leiklip* piled on top of each other, un-plastered, with a reed roof. However, very few of these structures have been preserved. A fine example, although much altered, of a 19<sup>th</sup> century vernacular farmhouse can be found on Wolven Hoek (Maralla West WEF). Some of the stone structures described above under pre-colonial settlements, may in fact represent colonial-era stockposts. They are generally identified by associated historic ceramics and glass. These colonial settlements are invariably found in river valleys, close to a permanent source of water.

## 4.3.1 The following farms are on the Maralla West WEF

• Drie Roode Heuwels 180: An earlier circular loan farm granted to SJ Botma (who also owned Schalkwykskraal) in 1838. It then passed into the hands of a Maritz, Moller and de Vos. It was subdivided in the 1930's. The historic farmhouse of Die Kom (Plate 2) has been renovated by the new owners.



**Plate 2:** The farmhouse of Die Kom on the farm Drie Roode Heuwels (2011). Since this photograph, the house has been substantially renovated and restored.

- Annex Drie Roode Heuwels 181: Granted to Abraham le Roux (who also owned Schalkwykskraal, Wolvenhoek and Schietfontein) in 1893. This portion of land was originally part of Wolvenhoek and subsequently incorporated into Drie Roode Heuwels;
- **Wolvenhoek 182:** Surveyed in 1893 and originally granted to Abraham le Roux. Thereafter the property was owned by a number of different families including Theron, Brink and van Wyk. It was subdivided in 1939. There is a late 19<sup>th</sup> century vernacular cottage on the property, right next to the access road (Plate 3). The house has been partially renovated, with a bathroom added to the back. It retains, however, many of its original features.



**Plate 3:** The abandoned farmhouse at Wolven Hoek, which probably dates to the late 19<sup>th</sup> century, has been partly restored. It is older than 60 years and protected in terms of the NHRA. It is located within 2m of the farm access road.

## 4.4 Cemeteries and Graves/Cairns

Farm cemeteries and graves have been recorded in the Maralla West WEF study areas. The cemeteries are generally closely associated with farm settlements such as at Die Kom (Drie Roode Heuvels). In some cases, the cemetery is situated in proximity to a ruined settlement and is no longer easily identified, as is the case on Drie Roode Heuvels, where the current gravel road to the escarpment bisects and old settlement and graveyard.



**Plates 4 & 5:** There are approximately 15 overgrown graves marked by stone cairns and head and footstones next the road. Any widening of the road will result in destruction of the graveyard.

There are also several isolated graves in the veld, many of them covered with flat slabs and without headstones. These are very difficult to identify and the list provided in Tables 2 may not be comprehensive.

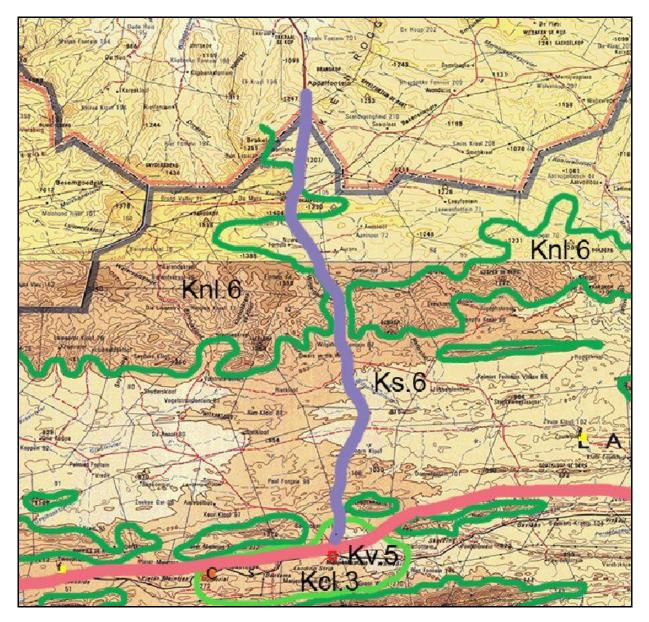
#### 4.5 Landscape and Scenic Routes

Hart (2016) describes the Cultural Landscape of the region thus: "The ridge tops where the proposed activities will take are windswept and bleak; some areas are completely devoid of farm tracks making access to the higher mountain areas a tortuous task. The sense of isolation, nature and desertification do impart a certain beauty and distinct sense of place. Overall a Grade IIIB is

recommended (medium local significance), however there are enclaves of high aesthetic value and views from the higher ridges are spectacular and worthy of Grade IIIA".

Per Winter & Oberholzer (2013), the R354 between Matjiesfontein and Sutherland, which crosses the Klein Roggeveld Mountains, is an area of high scenic and rural value. It is an important tourism route to the Sutherland Observatory and is considered of Route III significance.

Webley & Halkett (2016) have given this landscape a preliminary field grading of IIIB to IIIA as the study area is remarkably intact and deeply layered.



**Figure 4:** A landscape assessment by Winter & Oberholzer (2013) identifies the R354 (purple line) as a route of high scenic and rural value and an important tourist route to Sutherland (Route III). The abbreviation Knl.6 represents the Klein Roggeveldberge which is described as lying on an important scenic tourist route between Matjiesfontein on the N1 and Sutherland on the plateau (Grade III).

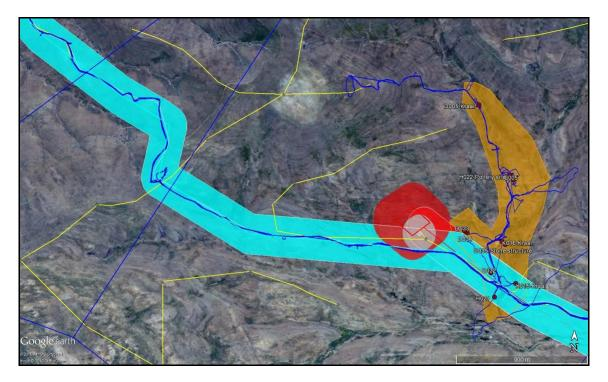
The VIA report by Belinda Gebhardt is attached separately.

## 4.6 Anticipated Impacts to the heritage of the area

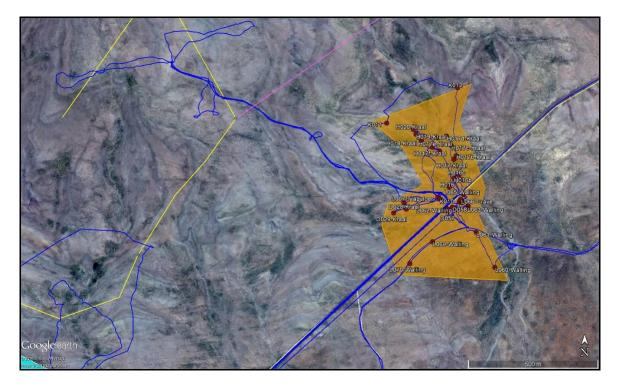
## 4.6.1 Construction Phase

It is expected that most of the damage to the heritage resources on Maralla West will occur during construction. Heritage sites are concentrated along river valleys, while the turbines are generally located along the tops of the mountain ridges. Therefore, the following activities may result in direct impacts to the landscape and any heritage that lies on it:

- Bulldozing of roads, or excavation of linear trenches for cables, through river valleys to the turbine sites. This may result in the destruction of archaeological sites or graves on the banks of rivers;
- Upgrading of existing roads particularly where they cut through river valleys or are in close proximity to ruined settlements and graves or existing settlements (i.e. farmhouse of Wolven Hoek);
- Construction of electrical infrastructure in the form of substations.



**Figure 5:** The proposed on-site powerline to the red substation crosses over a small stream with several LSA sites (River Settlement) which may be impacted. The orange polygon indicates a sensitive area.



**Figure 6:** Note the concentration of sites on both side of the gravel road which runs through Drie Rode Heuvels. Although not directly impacted by any of the Wind Farm infrastructure, any widening of the road will result in damage to the graveyard next to the road. The orange polygon indicates a sensitive area.



**Figure 7:** The access road and underground cabling will run within a few metres of the Wolvenhoek farmhouse (Plate 3). Any widening of the access road will result in destruction of the house (to the north of the road) or the stone kraal (to the south of the road).

### 4.6.2 Operational Phase

During the operational phase of the wind facility the only risks are potential vandalism of heritage sites by staff of the wind facility(s). This includes stripping of fittings from abandoned farm buildings, careless damage to kraal walls, graffiti on rock art sites, etc. No further impacts to heritage would occur during operation of the currently proposed facility, although any expansion to the facility (effectively a new construction phase), would introduce new impacts.

• The potential adaptive re-use of the Wolven Hoek or Die Kom farmhouses (Plates 2 & 3) may result in vandalism and damage.

#### 4.6.3 Decommissioning Phase

The decommissioning phase of the wind farm facilities may include the dumping of electrical infrastructure on heritage sites. At this stage, indirect impacts to heritage resources that were felt during construction and operation can be reduced or removed with the successful rehabilitation of the site. Direct impacts to heritage resources would, however, remain the same. These impacts are all considered to be negative.

## **5 ASSESSMENT OF IMPACTS**

This study notes that the proposed wind turbines are located on high lying ridges and hills and that these areas are generally devoid of heritage resources.

The most significant heritage sites, both colonial settlements and archaeological sites, are located in river valleys and kloofs, and they will not be impacted by the construction of the turbines. However, impacts may occur when access roads, underground cabling or powerlines cross these river valleys/kloofs. This is where careful placement of the access roads through river valleys will be required.

In general, heritage resources are non-renewable, and once they are destroyed they cannot be recovered or re-introduced. This applies to palaeontological and archaeological resources, buildings that are older than 60 years as well as cemeteries and graves. It is therefore important that heritage resources are identified and their significance assessed prior to development.

It is preferable that archeological sites are conserved. Mitigation, in the form of archaeological excavations, means that while the material may have been retained and while conserved in a museum, the context of the archaeological site has been lost forever.

**Table 3**: No-Go areas to be avoided

			N	Aaralla We	st - No-Go					
Potential Impact	Mitigation	Extent (E)	Duration (D)	Magnitude (M)	Probability (P)		ignificance (E+D+M)*P)	Status (+ve or -ve)	Confidence	
	Nature of impact:		Negative - destruction of a graveyard							
	Without Mitigation	2	5	8	4	60	Medium	-	High	
To ruined settlement	degree to which impact can be reversed:		Heritage res	sources are no	on-renewable	and impacts	cannot be reverse	d	High	
graveyard on public access road through De Kom	degree of impact on irreplaceable resources:			Hij	gh impacts on (	graveyard			High	
	Mitigation Measures		Avoid wi	dening the pu	ublic access ro	ad at this se	ction of the road		High	
	With Mitigation	1	5	2	2	16	Low	-	High	
	Nature of impact:			Negative - c	lestruction of L	SA archaeolo	ogical sites of sigr	ificance		
	Without Mitigation	2	5	6	3	39	Medium	-	Medium	
Impacts to LSA sites	degree to which impact can be reversed:	Heritage resources are non-renewable and impacts cannot be reversed								
along river bed (River	degree of impact on irreplaceable resources:	High impacts on archaeological sites of significance							Medium	
	Mitigation Measures	Micro-siting of access roads, underground cabling through river beds							High	
	With Mitigation	1	5	4	2	20	Low	-	Medium	
	Nature of impact:		Negative - indirect impacts to house or direct impacts to river beds							
	Without Mitigation	2	5	6	4	52	Medium	-7	High	
Impacts to the farm house of Wolven Hoek	degree to which impact can be reversed:	Heritage resources are non-renewable and impacts cannot be reversed							High	
	degree of impact on irreplaceable resources:		High							
	Mitigation Measures		Re-route the	access road	to avoid impac	ting on the h	nouse or stone kra	al	High	
	With Mitigation	1	5	4	2	20	Low	-	High	

With respect to cemeteries and graves, any impacts which result in a disturbance to a grave are considered high. They are best avoided by development. An extensive consultation process with interested and affected parties is required if exhumation is considered. Apart from the family graveyard on Die Kom, which is fenced and not under any direct threat, there is the informal graveyard next to the gravel access road (Figure 6; Plates 4 & 5) which will be damaged or destroyed if the road is widened. *All graveyard and graves should be declared "No-Go" areas.* 

Historic structures, such as abandoned farmhouses (such as Wolven Hoek) are sensitive to physical damage such as demolition as well as neglect. They are also context sensitive, in that changes to the surrounding landscape will affect their significance.

In the case of the proposed wind energy on Maralla West, it is expected that impacts to heritage will be moderate to high, if the most sensitive areas are not avoided.

With respect the proposed wind energy facility, the probability of encountering heritage sites is "probable" and the severity impact is likely to range between "low" on the tops of the ridges and "moderately severe" in the river valleys.

#### 6 MITIGATION AND MANAGEMENT MEASURES

- $\circ$  Construction
- The access road and underground cabling which run within a few metres of the Wolven Hoek farmhouse must be relocated. This will require careful placement, since there is a stone kraal on the opposite side of the road;
- Since heritage resources (in particular LSA sites with pottery) are concentrated in the river valleys, it is important that access roads and underground cabling is carefully placed to

avoid negative impacts to heritage sites along rivers. This will require a final walk down during the EMP phase, of all river crossings;

- The gravel farm road which bisects Drie Rode Heuvels, has cut through an historic ruined settlement, separating the ruins from the graveyard. Any widening of the gravel road will result in the destruction of the graves;
- If any human remains are uncovered during the excavations for the Wind Farm, work must stop in that area and SAHRA must be alerted immediately.

Activity	Mitigation and management measure	Responsible Person	Applicable Development Phase	Include as Condition of Authorisation	Monitoring requirements
Construction	Change route of access road to avoid passing within 10m of the Wolven Hoek farmhouse, kraal and outbuildings		EIA	Yes	No
	Avoid widening access road through settlement on Drie Roode Heuvels		EIA	Yes	Site inspection
	Walk down of river crossings to avoid archaeological sites and graves	Archaeologist	EMPr	Yes	No
	Report graves/human remains	ECO	Construction	Yes	No

- o Operational Phase
- Any abandoned farm buildings (such as Wolven Hoek) should be protected from vandalism during the operational phase of the wind farm. If there are any proposals for adaptive reuse of the building during the operational phase of the wind farm, then the provisions of the NHRA must be complied with regarding any restoration or renovation of the building.

Activity	Mitigation and management measure	Responsible Person	Applicable Development Phase	Include as Condition of Authorisation	Monitoring requirements
Operational	Ensure abandoned farm buildings (like Wolven Hoek) are not vandalised	ECO	Operational	Yes	Yes

- De-commissioning Phase no further requirements
- Cumulative Impacts see Section 8

## 7 STAKEHOLDER CONSULTATION

#### 7.1 Stakeholder Consultation Process

Public consultation has been completed for the Scoping Phase of the proposed development. The only comments received to the Scoping Report were from SAHRA.

STAKEHOLDER DETAILS	COMMENT	SPECIALIST RESPONSE
SAHRA	The pending HIA must take into consideration the following aspects: archaeological and historical heritage, burial grounds and graves, detailed Palaeontological Impact Assessment, Visual Impact of the proposed development, and any comments by the public regarding heritage resources	This report addresses these issues
DEA&DP (Western Cape) have responded to the Scoping HIA requesting:	"The final WEF layout must be subjected to an intensive heritage and archaeological survey and impact assessment, as per the specialist recommendations. All resulting micro- sitting mitigation measures identified must be reported on the in Draft EIA Report".	It is not possible to do an intensive survey at the EIA phase, as the final layout of the facility has not been finalised. The walk-down of the most sensitive area must take place during the EMPr.
Mr B Kleinbooi has commented:	"There is also a graveyard that we want protected"	The exact location of the graveyard which Mr Kleinbooi is referring to is unknown. Several graveyards were recorded during the survey. They have been identified. More unmarked graveyards may exist.

DEA&DP as well as some of the local landowners have raised the matter of the accumulative impacts of the authorized renewable energy facilities on the landscape. DEA&DP endorses the recommendations of the visual expert with respect avoiding placing turbines on prominent ridgelines on the landscape. In addition, that steep slopes, which are visually sensitive, should be excluded from the development footprint. Farmers have noted that the cumulative impacts of the wind energy facilities are that they will "industrialize the Karoo" and "destroy a massive part of the Karoo".

## **8 CUMULATIVE IMPACTS**

Several renewable energy facilities have received environmental authorisation (Table 5). They include:

- The Suurplaat Wind Energy facility (Hart et al. 2010)
- The Roggeveld Wind Energy facility (Hart & Webley 2011, 2013)
- The Sutherland WEF facility (Halkett & Webley 2011)
- The Kareebosch Wind Energy facility (Roggeveld Phase 2) (Hart & Kendrick 2015)
- The Hidden Valley Wind Energy facility (Phases 1, 2 & 3) (Booth 2012)

	al L		BioThe	rm Energy	- Maralla V	Vest		-fu	
			Sig	nificance R	ating Table				
				Cumulative	Impacts				
				Maralla	West				
Potential Impact		Extent (E)	Duration (D)	Magnitude (M)	Probability (P)	Significance Status (S=(E+D+M)*P) (+ve or -ve)			Confidence
	Nature of impact:		Negative impacts - loss of heritage resources in this region						
	Without Mitigation	2	5	6	4	52	Medium	-	High
estruction of heritage sites of signficance,	degree to which impact can be reversed:		Heritage resources are non-renewable and cannot be replaced						
leading to a loss of heritage resources	degree of impact on irreplaceable resources:		High impacts of heritage resources in the region, leading to a loss of heritage						
	Mitigation Measures	Avo	id sensitive ar	eas which have	e <mark>been i</mark> dentifie	d during the	field work and walk	down	High
	With Mitigation	1	5	2	3	24	Low	-	Medium

The cumulative impacts of several Wind Energy facilities in this area – increases the probability of negative impacts to heritage resources, of medium to high significance, such as cemeteries and the potential South African War military outpost. This is despite the mitigation measures proposed in each individual HIA report. This is because:

- Heritage resources are non-renewable. The loss of heritage resources during the construction of a wind farm is inevitable, despite implementing robust mitigation measures. Incrementally, this results in the loss of heritage which cannot be renewed;
- Surveys can never achieve a 100% cover of the area which may potentially be impacted. They sample a portion of the proposed area, and make deductions from this. There may be significant sites (such as rock art sites or graves) which were not identified during the survey and which may be destroyed or damaged;
- Many archaeological sites (including graves) are located under the soil surface, and are only exposed once the construction work commences. For this reason, it is necessary to have a robust management plan in place to ensure that significant sites are not destroyed.

## 9 CONCLUSIONS

The following <u>highly sensitive</u> areas have been identified and they must be declared *no-go* areas during the construction:

- The vernacular cottage on the farm Wolven Hoek;
- River Settlement LSA sites with pottery along a river bed;
- Road Settlement Remains of a late 19<sup>th</sup> century settlement (including graveyard) on both sides of the public gravel road on Drie Roode Heuvels (Die Kom) on Maralla West.

## The following heritage recommendations are proposed

The following highly sensitive areas must be declared no-go areas during construction:

- The vernacular cottage on the farm Wolven Hoek;
- River Settlement LSA sites with pottery along a river bed which will be crossed by the onsite powerline;

• Road Settlement - Remains of a late 19<sup>th</sup> century settlement (including graveyard) on both sides of the public gravel road on Drie Roode Heuvels (Die Kom) on Maralla West.

The following recommendations are proposed:

- No-Go areas must be avoided;
- If there are any significant changes to the layout of the wind turbines, then a walk down of the proposed facility is recommended as part of the EMPr;
- It is recommended that there is a walk down of all river crossings during the EMP phase of the project, once the final location of the access roads and cable crossings has been finalised of the EMPr, to ensure that no heritage resources are destroyed;
- If any archaeological remains, including human remains, are uncovered during construction, then work must stop in that area and the responsible heritage authorities (SAHRA or Heritage Western Cape) must be notified;
- The potential visual impacts of the proposed facility on the heritage resources of the area (i.e. the results of the VIA), must be integrated with the heritage study. It is assumed that a buffer will be required along the R354, as the road between Matjiesfontein and Sutherland is considered a scenic tourism route.

# **10 REFERENCES**

Almond, J.E. 2005. Palaeontological scoping report: Proposed golf estate, Sutherland, Northern Cape, 10 pp. Natura Viva cc, Cape Town.

Almond, J.E. 2010a. Eskom Gamma-Omega 765kV transmission line: Phase 2 palaeontological impact assessment. Sector 1, Tanqua Karoo to Omega Substation (Western and Northern Cape Provinces), 95 pp + Appendix. Natura Viva cc, Cape Town.

Almond, J.E. 2010b. Palaeontological impact assessment: desktop study – Proposed Suurplaat wind energy facility near Sutherland, Western Cape, 33 pp. Natura Viva cc, Cape Town.

Almond, J.E. 2010c. Proposed Mainstream wind farm to the southeast of Sutherland, Northern Cape and Western Cape Provinces. Palaeontological impact assessment: pre-scoping desktop study, 19 pp. Natura Viva cc, Cape Town.

Almond, J.E. 2011. Proposed photovoltaic solar energy facility on the farm Jakhals Valley (RE/99) near Sutherland, Karoo Hoogland Municipality, Northern Cape Province. Palaeontological specialist study: combined desktop and field assessment, 34 pp. Natura Viva cc, Cape Town.

Almond, J.E. 2014. Proposed Karreebosch Wind Farm (Roggeveld Phase 2) near Sutherland, Northern Cape Province. Palaeontological heritage assessment: combined desktop & field-based study, 63 pp. Natura Viva cc, Cape Town.

Almond, J.E. 2015a. Proposed expansion of the existing Komsberg Main Transmission Substation on Farm Standvastigheid 210 near Sutherland, Northern Cape Province. Paleontological heritage assessment: combined desktop & field-based study (basic assessment), 39 pp. Natura Viva cc, Cape Town.

Almond, J.E. 2015b. Proposed Karusa Wind Farm near Sutherland, Namaqua District Municipality, Northern Cape Province. Palaeontological heritage assessment: combined desktop & field-based study, 57 pp. Natura Viva cc.

Almond, J.E. 2015c. Proposed Soetwater Wind Farm near Sutherland, Namaqua District Municipality, Northern Cape Province. Palaeontological heritage assessment: combined desktop & field-based study, 57 pp. Natura Viva cc.

Almond, J.E. & Pether, J. 2008. Palaeontological heritage of the Western Cape. Interim SAHRA technical report, 20 pp. Natura Viva cc., Cape Town.

Almond, J. 2016. Recommended Exemption from further Palaeontological studies: Proposed construction of the Eskom Karusa switching station complex, 132kV double circuit overhead power line, Karusa facility substation complex and ancillary developments near Sutherland, Northern Cape.

Almond, J. 2016. Recommended Exemption from further Palaeontological studies: Proposed construction of the Eskom Soetwater switching station complex, 132kV double circuit overhead power line, Soetwater facility substation complex and ancillary developments near Sutherland, Northern Cape.

Baumann, N. & Winter, S. 2005. Guideline for involving heritage specialists in EIA process. Edition 1. CSIR report No ENV-S-C 2005 053E. Provincial Government of the Western Cape: Department of Environmental Affairs and Developmental Planning.

Booth, C. 2012. A Phase 1 Archaeological Impact Assessment for the proposed Hidden Valley Wind Energy facility, near Sutherland, Northern Cape Province. Unpublished report for Savannah Environmental (Pty) Ltd.

Booth, C. 2015. A Phase 1 Archaeological Impact Assessment for the proposed Karusa facility substation and ancillaries, near Sutherland, Karoo Hoogland Local Municipality, Namakwa District Municipality, Northern Cape Province. Unpublished report for Savannah Environmental (Pty) Ltd.

Booth, C. 2015. A Phase 1 Archaeological Impact Assessment for the proposed Soetwater facility substation and ancillaries, near Sutherland, Karoo Hoogland Local Municipality, Namakwa District Municipality, Northern Cape Province. Unpublished report for Savannah Environmental (Pty) Ltd.

Halkett, D & Webley, L. 2011. Heritage Impact Assessment: Proposed renewable energy facility at the Sutherland Site, Western and Northern Cape Provinces. Unpublished report for ERM SA.

Hart, T. 2005. Heritage Impact Assessment of a proposed Sutherland Golf Estate, Sutherland, Northern Cape Province. Prepared for DJ Environmental Consultants. Archaeology Contracts Office, UCT

Hart, T., Halkett, D., Webley, L and Bluff, K. 2010. Heritage impact assessment: proposed Suurplaat wind energy facility near Sutherland, Western Cape and northern Cape. Prepared for Savannah Environmental (Pty) Ltd. ACO Associates cc.

Hart, T. & Webley, L. 2013. Heritage Impact Assessment: Revised report on a proposed wind energy facility situated in the Roggeveld. Unpublished report for Savannah Environmental (Pty) Ltd

Hart, T. & Kendrick, N. 2014. Heritage Impact Assessment: Kareebosch Wind Farm (Phase 2 of the Roggeveld Wind Farm). Unpublished report for Savannah Environmental (Pty) Ltd.

Hopkins, H.C. & Marais, G.V. 2005. Kudde onder the Suidersterre: Ned Gereformeerde Kerk Sutherland se geskiedenis die afgelope 150 jaar.

Lloyd Evans, T. Thackeray, A.I. & Thackeray, J. F. 1985. Later stone age rescue archaeology in the Sutherland district. South African Archaeological Bulletin 40: 106-108.

Miller, D. 2011. Roggeveld Wind Farm: palaeontology study, 7 pp. Appendix to Archaeological, Heritage and Paleontological Specialist Report prepared by ACO Associates, St James.

Millsteed, B. 2013. Desktop Palaeontological Heritage Impact Assessment report on the site of the proposed Gunstfontein Wind Energy Generation Facility to be located on various farms near Sutherland, Northern Cape Province. Unpublished report for Savannah Environmental (Pty) Ltd.

Orton, J. & Halkett, D. 2011. Heritage Impact Assessment for the proposed photovoltaic solar energy facility on the remainder of farm Jakhalsvalley 99, Sutherland Magisterial District, Western Cape Province. Unpublished report for Environmental Evaluation Unit.

Patrick, M. 2009. Final scoping heritage impact assessment: Gamma-Omega 765Kv transmission line. V1&2. Prepared for PD Naidoo and Associates on behalf of Eskom Holdings. Cape Archaeological Survey cc.

Penn, N. 2005. The forgotten frontier: colonist and Khoisan on the Cape's northern frontier in the 18th century. Double Story Books, Cape Town.

Schoeman, K. 1986. Die wêreld van die digter: 'n boek oor Sutherland en die Roggeveld ter ere van NP van Wyk Louw. Human & Rosseau.

Van der Walt, J. 2013 (revised 2015). Archaeological Scoping Report for the proposed Gunstfontein Renewable Energy Project: Wind and Solar Energy facilities and the associated grid connection infrastructure, Northern Cape. Unpublished report for Savannah Environmental (Pty) Ltd.

Winter, S. & Oberholzer, B. 2013. Heritage and Scenic Resources: Inventory and Policy Framework. A study prepared for the Western Cape Provincial Development Framework.

**Table 2:** Archaeological Sites (and Built Environment) recorded during the field survey for Maralla West WEF (NCW = No research potential or other cultural significance). Farm Drie Roodeheuvels 180 = DRH; Annex Drie Roodeheuvels 181 = ADRH; Wolven Hoek 182 = WH; Schalkwykskraal 204 = SWK; Welgemoed 268 = WG.

Farm	Site	Lat S	Lon E	Туре	Description	Significance
WH	L001	-32.70305403	20.67209803	Stone walling	Packed semi-circular stone walling at road, 2 stones high, no historic material	NCW
WH	L002	-32.69911202	20.66944096	House	So-called "hartebeest huis" only 2m from farm road. Corrugated iron roof, solder room, originally one room of stone, 2 <sup>nd</sup> room of red brick. Recent bathroom at the back. Windows replaced with iron frames. Inside wall cupboards. Inside kitchen hearth in 1 <sup>st</sup> room. Ceiling of new pine. Outside kookskerm	IIIC
WH	L003	-32.69917002	20.66849699	Kraal	Large rectangular stone kraal (20mx50m), with lamb kraal, some 60m from the farm road.	IIIC
NH	L004	-32.69193602	20.66209900	Midden	20th century remains on banks of small stream	NCW
	L005	-32.72307102	20.71882303		?	
DRH	L006	-32.73434300	20.73048603	Midden	Isolated tin can, green bottle glass on position of proposed substation	NCW
DRH	L007	-32.72539800	20.74075202	Trapvloer	Recorded previously. 20m in diameter, with flat and smooth (clay?) base, and very large boulders supporting outer stones. Floor has historic material, including horse shoe blue glass and spongeware ceramics	IIIC
DRH	L008	-32.74348003	20.75481903	Stone walling/stone marker?	Short section of rough walling on side of rocky knoll, on position of substation	NCW
DRH	12H			Kraal	Stone kraal (50mx30m) against the side of the hill, about 1m high.	IIIC
DRH	L060	-32.72782004	20.74310498	Stone walling	An extensive stone wall, this is not the beginning or end. Very rough walling, reaches 1m in height, in some places.	
DRH	L061	-32.72660499	20.74233603	Stone walling	Continuation of above. Much reduced in height. Bits of metal and blue glass, old cans, ceramics, etc. Stone wall starts to curve here, following route of the road.	
DRH	L062	-32.72580201	20.74153597	Stone walling	Section of stone walling, which forms a triangle with L063, L064 and L065 enclosing a possible graveyard.	IIIC
DRH	L063	-32.72577996	20.74197200	Stone walling	Ditto	IIIC
DRH	L064	-32.72569799	20.74200603	Stone walling	Ditto	IIIC
DRH	L065	-32.72530102	20.74182901	Stone walling	Ditto	IIIC
DRH	L066	-32.72547402	20.74170504	Grave	Forms part of the cemetery (D031) recorded by Halkett in 2011	IIIB
DRH	L067	-32.72551602	20.74173798	Grave	Ditto	IIIB
DRH	L068	-32.72557897	20.74175701	Grave	Ditto	IIIB
DRH	L069	-32.72693197	20.74053702	Stone walling	Continuation of walling L060, L061	IIIC
DRH	L070	-32.72768601	20.73960504	Stone walling	Ditto. Here the wall swings away from the road.	IIIC
		-32.75277799	20.80569299	possible kraal?	not visited – identified on Google Earth in 2016	
		-32.70160798	20.82283800	ruin	One of a number of buildings at the farm on the upper part of the Venters River – some buildings recorded in 2011.	
		-32.72585004	20.82946700	146 rock art	Recorded in 2011	
NН	D001	-32.70805199	20.67512004	Stone walling	Possible stone "walling" on silt terrace. Some sections appear man-made while others less clear. Lots of cobbles thrown here by river.	
NΗ	D002	-32.70260601	20.67190700	Stone walling?	Possible stone arrangement – largish boulders (walling??)	
NH	D003	-32.69867197	20.66922203	Grave?	Small rectangular stone arrangement – possible grave though not conventional vernacular pattern for the area. Approx 50m to the north of the small cottage L002	
NH	D004	-32.69691696	20.66629800	Stone artefact	Isolated large flake – possibly ESA	
ORH	D005	-32.71847396	20.71630200	Stone kraal	Stone kraal and hut/lammerkraal close to the edge of a stream. 1x frag clear bottle glass	
DRH	D006	-32.73613103	20.72026396	Stone dwelling	Small 2 room stone dwelling with attached semi-circular stone arrangement (kookskerm?). Few artefacts except 1x small ceramic sherd (ref earthenware – no	

					decoration), and 1x iron strip.	
DRH	D007	-32.73689303	20.72187002	Old kraal?	Denuded area in veld. Believe this is the remains of an old kraal.	
DRH	D008	-32.73606196	20.73013399	Grave?	Concentration of slabby stone in veld. Unlikely to be a grave!	
DRH	D009	-32.74301098	20.75259799	Kraal	Possible old pre-colonial kraal against a low bedrock platform, almost not visible (no photos as a result). Few rocks to suggest some human intervention.	
DRH	D010	-32.74429902	20.75342998	Stone artefact	Isolated chalcedony flake in veld.	
DRH	D011	-32.74304903	20.75350701	Stone artefact	Isolated weathered quartz side-scraper	
DRH	D012	-32.74096001	20.75267896	Stone artefact	Isolated chert flake (unweathered)	
DRH	D056 D057 D058	-32.72580000 -32.72590402 -32.72573596	20.74115099 20.74124596 20.74134797	Historic ash heap	Very large ash heap/dump (approx. 50m diam). Bone ash, refined earthenware (many patterns), porcelain (oriental), brass/copper buttons (1 x military), glass (many types and colours), stoneware, iron work, tin cans (incl Anglo-Boer types), clay pipe stems, oes, 1x Mrtini Henri cartridge case (foil type). This is associated with a settlement and graveyard recorded in 2011.	
?	D059 D060	-32.73483502 -32.73478196	20.74657601 20.74654601	?	Concentration of large rocks – likely to have been dragged from ploughed fields alongside - no heritage significance	

# Table 4: Cumulative Impacts – Wind Heritage

AENT														Імрас	TS							PROPOSED MITIGATION MEASURES
Development		TUS			хт≺		Constr	uction	:	:	3	Opera	tion				Decc	ommissi	oning			
PROPOSED DEV NAME	DEA REFERENCE	CURRENT EA STATUS	PROPONENT	EXTENT	PROPOSED CAPACITY	Farms	Overall	Archaeology	Built Environment	Graves	Cultural Landscape	Overall	Archaeology	Built Environment	Graves	Cultural Landscape	Overall	Archaeology	Built Environment	Graves	Cultural Landscape	
Proposed 280 MW Gunstfont ein Wind Energy Project	14/12/1 6/3/3/2/ 395	S&EIR	Networx Eolos Renewa bles (Pty) Ltd	12 000	280 MW			Μ	L	М	Μ											<ul> <li>For archaeology, open air sites mitigated either in the f conservation of the sites wi development or by a Phase where the sites will be recor sampled before the client can ar destruction permit for these site development.</li> <li>All grave sites should be identit to the development and avoided</li> <li>It is not envisaged that the build be directly impacted on development. Should any buildin than 60 years need to be der the site should be assesse conservation architect.</li> <li>Formal and informal cemeteries as pre-colonial graves occu across the region. These r preserved within a developme can also be relocated if conser not possible, but this must be the last resort and is not advisab</li> </ul>
Proposed developm ent of renewable energy facility at the Sutherlan d site, Western and	12/12/2 0/1782/ AM1	S&EIR	Mainstr eam Power Sutherl and	28 600	811 MW			L	Μ	L	Μ											<ul> <li>For archaeology, micro siting turbine positions during the El be done. If micro siting is not a some physical mitigation r required (excavation or colled permit may be required from order to undertake such mitigatio</li> <li>For the built environment, micro turbine positions and as infrastructure must be done during</li> </ul>

Ч <sup>R</sup> P O S S	∩ш∢נ	UR UR	<del>с</del> ко	шХ	<b>6</b> 2 2 0	Ч Ч Ч			IMPACTS	PR	OPOSED MITIGATION MEASURES
Northern Cape.											EMP to avoid placing turb infrastructure directly ove environment features and buil bisecting coherent se complexes.
										•	For graves, once the exact por infrastructure is known, a more assessment of the acces construction roads, laydown substation positions and cable needs to be undertaken to id marked graves within the affecte In the case of unmarked grave will need to be a protocol in order to deal with them on a case basis if and when discover course of construction. HWC will be notified immediately if a human remains are uncovere construction. Work in the spec must stop pending inspect mitigation as required.
										•	For cultural landscape, any facilities on site must be placed that avoids visual clutter.
Proposed Hidden Valley Wind Energy Facility, Northern Cape	12/12/2 0/2370/ 2	S&EIR	Valley Wind- African Clean Energy Develop ments	9 530	150 MW		L			•	A 10m perimeter boundary fer be established around the heritage structures (dry packe walling dwelling on Portion of t Orange Fontein 201 (HV adjacent to the farm gravel roa and during all constructio development activities.
			(Pty) Ltd							•	If concentrations of archa materials are exposed construction, then all work must an archaeologist to investigate human remains (or any concentrations of archa heritage material) are expose construction, all work must cea must be reported immediately nearest museum or archaeolog the SAHRA, so that a system professional investigation of undertaken. Sufficient time st

<b>6</b> % 0 0	Ош∢	C C R R	<b>6</b> 2 2 6	шХ	<u>,</u> – – – –	Ч Ч Р Ч Ч Р						Імрас	CTS				Prc	POSED MITIGATION MEASURES
																		allowed to investigate and to recollect such material.
Proposed Hidden Valley wind energy facility , Northern cape	12/12/2 0/2370/ 3	S&EIR	Hidden Valley Wind- African Clean Energy Develop ments (Pty) Ltd	9 180	150 MW		L											Refer to 12/12/20/2370/2 above.
Proposed Hidden Valley wind energy facility, Northern cape	12/12/2 0/2370/ 1	S&EIR	Hidden Valley Wind- African Clean Energy Develop ments (Pty) Ltd	13 620	150M W		L											Refer to 12/12/20/2370/2 above
Proposed Hidden Valley wind energy facility, Northern cape	12/12/2 0/2370	S&EIR	Hidden Valley Wind- African Clean Energy Develop ments (Pty) Ltd		650 MW		L											Refer to 12/12/20/2370/2 above.
Proposed Constructi on Of The 140Mw Roggeveld Wind Farm Within The Karoo Hoogland Local Municipalit y Of The	12/12/2 0/1988/ 1/AM1	Amend ment	G7 Renera ble Energie s (Pty) Ltd	26 529	140 MW		L	L	L	Μ				Μ				For colonial archaeology, a fi down of the proposed route of alignments and transmission lin be done. Heritage resources identified, flagged and avoide construction. No substations built in prominent positions of sight of historic farms. These should be avoided for power line For the built environment, micro turbine positions and as

ч <sup>к</sup> 90 00 S	Ош∢і	C R R	<b>с</b> к о	шХ	۲ ۳ ۵	д ч й А						IMPACTS		Prc	PPOSED MITIGATION MEASURES
Northern Cape Province And Within The Laingsbur g Local Municipalit y Of The Western Cape Province															infrastructure must be done du EMP to avoid placing turb infrastructure directly ove environment features and buil bisecting coherent se complexes. The sensitive r vacant buildings is encouraged as advice is sort on sensitivities) as this will help them. No practical mitigation meas impacts on the cultural landscap
Proposed Photovolta ic (PV) Solar Energy Facility On A Site South Of Sutherlan d, Within The Karoo Hoogland Municipalit y Of The Namakwa District Municipalit y, Northern Cape Province	12/12/2 0/2235	BAR	Inca Komsbe rg Wind (Pty) Ltd	2	10 MW		L	N/A	L	Η				•	Use Option 1 as it has the prestone-walled structures abour north of it compared to Option they are <50 m to the east of it. Consider option 1 as it does n Anglo-Boer War sites. Option 1 is preferable visually partially screened by a low roo that lies between it and R354 the central and eastern parts of would be visible.
Proposed establishm ent of the Suurplaat wind energy facility and associated infrastruct ure on a site near Sutherlan d, Western Cape and	12/12/2 0/1583	S&EIR	Moyeng Energy (Pty) Ltd	28 600	120 MW		L	L		Η			H	•	Existing farm tracks must be re upgraded to minimise the an change to un-transformed lands In general terms, construction of and roads in valley bottoms s kept to a minimum. Archaeolog close to the access ro Hartebeestfontein and in the bottoms close to the roads Klipfontein and Modderfontein active protective intervention a archaeological sampling. Any pre-colonial kraal comple

ч к с о S	U N H H	<b>u</b> ĸ o	шΥ	면 <sup>많</sup> 더	A R M			Імра	стѕ			Pi	ROPOSED MITIGATION MEASURES
Northern Cape.													will be affected by the propose should be mapped, and measur to protect the sites.
													During the detailed planning drawings of proposed road alig infrastructure and near-final positions should be submitted archaeologist for review an proofing. Micro-adjustment of ali and turbine positions is likel sufficient to achieve adequate m
												•	A "walkdown" of final cable rou all power lines, substation si access roads will be required.
												•	If farm buildings at Louw so Modderfontein are to be re-u middens should be protected.
												•	It is illegal at all times to de change and archaeological site permit.
												•	Conserve old buildings, kraal and wall alignments – do not der damage.
												•	Do not demolish wind pumps. these are protected structures are greater than 60 years of age
												•	Follow a policy of non-intervent farm buildings such as the Modderfontein should be conse rehabilitated.
												•	Theft of fittings from buildings be monitored and offenders fi charged under NHRA.
												•	Seek guidance from a consultant if any buildings ar restored.
												•	Keep infrastructure at least 500 from all farm complexes as mos elements that are of heritage val
												•	Apply to the relevant provincial authorities to demolish or a historic structures (buildings,

Ч <sup>к</sup> ЧО SO	Ош∢(	r O R B	<u>е</u> ко	шΥ	Ч к С а	Ч Ч Ц Ц Ц Ц Ц Ц Ц Ц Ц Ц Ц			MPACTS			Pro	DPOSED MITIGATION MEASURES
												•	passes, walls kraals etc). Turbines must be positioned ir way that they are at least 500 from farm complexes. Turbines must be positioned ir way that shadow flicker does r any farm complexes. Road alignments must be pla such a way that the minimum o fill operations are required.
Proposed establishm ent of the Witberg Bay wind energy facility, Laingsbur g Local Municipalit y, Central Karoo District, Western cape	12/12/2 0/1966/ A2	Amend ment	Witberg Wind Power (Pty) Ltd		Unkno wn								
Proposed renewable energy facility at Konstabel	0/1787	S&EIR	South Africa Mainstr eam Renewa ble Power Develop ment		170 MW								
Proposed developm ent of a renewable Energy facility at Perdekraa I, Western Cape - Split 1	12/12/2 0/1783/ 2/AM1	Amend ment	South Africa Mainstr eam Renewa ble Power Develop ment		Unkno wn								

Ч ч с о о N с с с с с с с с с с с с с с с с с с с		C R R	<u>с</u> к о			A A A					IMF	ACTS					PROPOSED MITIGATION MEASURES
	12/12/2 0/1956		Unknow n	215	36 MW		L	L	L	L	L		L	L	L	Μ	<ul> <li>For cultural landscape, the old embankments would prov considerable amount of screeni proposed activity from the N1.</li> </ul>
																	<ul> <li>No mitigation measures are with respect to pre- archaeological heritage as no s finds were identified within th area. Depending on the ty location of grid connection sel final walk down of the transmission line would be ne that tower positions can be adjusted to avoid any sensitive a</li> </ul>
																	<ul> <li>The old 1876 rail alignment protected as an archaeological as an element of the built envi The 1930 railway line alignment station foundations, 1946 tunn are protected as elements of environment over 60 years of recommended that a policy of intervention is implemented whe structures are left as is.</li> </ul>
																	<ul> <li>Any necessary changes, destriphysical alteration of these would necessitate applying for to modify a protected structure HWC.</li> </ul>
																	<ul> <li>It is recommended that in the interests of resource conserva- sustainability, re-use of ballas from the 1930 railway align permitted provided that the remains a legible feature landscape. This means not d the embankments, culverts, cu other railway related features.</li> </ul>
		Total Ha		1	Total N	IW				:	;		. :	;		i	
		128 276			2667 M	W											
	Signific ance										Total H	ectares	s per impa	ct			

Ч ч о so So v v	∩ш∢נ	C R R C C	⊻штх	Ч Ч С Ц Ч С Ч	2 2			Ім	PACTS					F	ROPOS	SED MIT	IGATION	MEASU	RES
per impact	Rating																		
<b>P</b>	High Signific ance								28602				28600						
	Medium Signific ance					12000	28600	12000	67129				26529					215	
	Low Signific ance					116276	67344	55131	215	215	215	0	215		215	215			
	Positive Impacts																		