Proposed erection of a 582m 11kV power line on the Farm Goedehoop, Portion 12 of Farm 331, North West Province

PALAEONTOLOGICAL DESKTOP STUDY

Compiled by: Dr JF Durand (Sci.Nat.)

For:

Vhubvo Archaeo-Heritage Consultants 546 16th Road, Constantia Park, Building 2 Upstairs, Midrand, 1685 082 535 6855 | 011 312 2878 |

Email: munyadziwa@vhubvo.co.za

Table of Contents:

1.	Executive Summary3			
2.	Introduction4			
3.	Terms of reference for the report5			
4.	Details of study area and the type of assessment8			
5.	Geological setting9			
6.	Palaeontological assessment of the region11			
7.	Conclusion and Recommendations13			
8.	Declaration of Independence			
List of Figures:				
Figure 1: Google Earth photo indicating study site (red, blue and white lines)8				
Figure 2: Geological map of the study area and surroundings (adapted from the 2824 Kimberley (lower part) and the 2724 Christiana (upper part) 1:250 000 geology maps (Council for Geoscience; 1993, 1994)9				
fro	Figure 3: Detail of geological map of the study site and surroundings (adapted from the 2824 Kimberley (lower part) and the 2724 Christiana (upper part) 1:250 000 geology maps (Council for Geoscience; 1993, 1994)10			
Fiç	Figure 4: Palaeontological sensitivity of the region (SAHRA, 2019)11			

1. Executive Summary

The study site is situated in an area that is considered to be of High Palaeontological Sensitivity.

The purpose of this document is to detail the probability of finding fossils in the study area and how, if indeed there are fossils, the development at the study site will impact on the fossils and fossil sites.

Southern Africa is world renowned for its rich and scientifically important fossil heritage. The Heritage Act of South Africa stipulates that fossils and fossil sites may not be altered or destroyed.

An overview of the literature on the palaeontology and associated geology of the area is given. Although no publications exist of palaeontological studies that were done in the study area, several palaeontological studies were done elsewhere in the same sediments that occur at this study site. The results of these studies enable us to predict what fossils to expect at the study site.

There is a low probability of finding fossils at the study site due to its scarcity in this particular sedimentary layer. These fossils are important scientifically and culturally despite its scarcity however. Recommendations on the minimising of the impact on palaeontological sites and the treatment of palaeontological objects impacted upon during construction are given on page 13. It is imperative that a palaeontologist has to be consulted if fossils are exposed during the development process. The ECO should take responsibility for supervising the development and should follow the Chance Find Procedure (p. 13) if a significant fossil discovery is made.

2. Introduction

This is a Palaeontological Impact Assessment that was prepared in line with Regulation 28 of the National Environmental Management Act (No. 107 of 1998) Regulations on Environmental Impact Assessment. This involved an overview of the literature on the palaeontology and associated geology of the area and a site visit.

The Heritage Act of South Africa stipulates that fossils and fossil sites may not be altered or destroyed. The purpose of this document is to detail the probability of finding fossils in the study area that may be impacted by the proposed development.

The palaeontological heritage of South Africa is unsurpassed and can only be described in superlatives. The South African palaeontological record gives us insight in inter alia the origin of dinosaurs, mammals and humans. Fossils are also used to identify rock strata and determine the geological context of the subregion with other continents and played a crucial role in the discovery of Gondwanaland and the formulation of the theory of plate tectonics. Fossils are also used to study evolutionary relationships, sedimentary processes and palaeoenvironments.

South Africa has the longest record of palaeontological endeavour in Africa. South Africa was even one of the first countries in the world in which museums displayed fossils and palaeontologists studied earth history. South African palaeontological institutions and their vast fossil collections are world-renowned and befittingly the South African Heritage Act is one of the most sophisticated and best considered in the world.

Fossils and palaeontological sites are protected by law in South Africa. Construction in fossiliferous areas may be mitigated in exceptional cases but there is a protocol to be followed.

3. Terms of reference for the report

According to the South African Heritage Resources Act (Act 25 of 1999) (Republic of South Africa, 1999), certain clauses are relevant to palaeontological aspects for a terrain suitability assessment.

- Subsection 35(4) No person may, without a permit issued by the responsible heritage resources authority-
- (a) destroy, damage, excavate, alter, deface or otherwise disturb any archaeological or palaeontological site or any meteorite;
- (b) destroy, damage, excavate, remove from its original position, collect or own any archaeological or palaeontological material or object or any meteorite;
- (c) trade in, sell for private gain, export or attempt to export from the republic any category of archaeological or palaeontological material or object, or any meteorite; or
- (d) bring onto or use at an archaeological or palaeontological site any
 excavation equipment or any equipment which assist with the detection or
 recovery of metals or archaeological material or objects, or use such
 equipment for the recovery of meteorites.
- Subsection 35(5) When the responsible heritage resources authority has
 reasonable cause to believe that any activity or development which will
 destroy, damage or alter any archaeological or palaeontological site is
 under way, and where no application for a permit has been submitted and
 no heritage resources management procedures in terms of section 38 has
 been followed, it may-
- (a) serve on the owner or occupier of the site or on the person undertaking such development an order for the development to cease immediately for such period as is specified in the order;
- (b) carry out an investigation for the purpose of obtaining information on whether or not an archaeological or palaeontological site exists and whether mitigation is necessary;
- (c) if mitigation is deemed by the heritage resources authority to be necessary, assist the person on whom the order has been served under paragraph (a) to apply for a permit as required in subsection (4); and
- (d) recover the costs of such investigation form the owner or occupier of the land on which it is believed an archaeological or palaeontological site is located or from the person proposing to undertake the development if no application for a permit is received within two weeks of the order being served.

South Africa's unique and non-renewable palaeontological heritage is protected in terms of the NHRA. According to this act, heritage resources may not be excavated, damaged, destroyed or otherwise impacted by any development without prior assessment and without a permit from the relevant heritage resources authority.

As areas are developed and landscapes are modified, heritage resources, including palaeontological resources, are threatened. As such, both the

environmental and heritage legislation require that development activities must be preceded by an assessment of the impact undertaken by qualified professionals. Palaeontological Impact Assessments (PIAs) are specialist reports that form part of the wider heritage component of:

- Heritage Impact Assessments (HIAs) called for in terms of Section 38 of the National Heritage Resources Act, Act No. 25, 1999 by a heritage resources authority.
- Environmental Impact Assessment process as required in terms of other legislation listed in s. 38(8) of NHRA;
- Environmental Management Plans (EMPs) required by the Department of Mineral Resources.

HIAs are intended to ensure that all heritage resources are protected, and where it is not possible to preserve them in situ, appropriate mitigation measures are applied. An HIA is a comprehensive study that comprises a palaeontological, archaeological, built environment, living heritage, etc specialist studies. Palaeontologists must acknowledge this and ensure that they collaborate with other heritage practitioners. Where palaeontologists are engaged for the entire HIA, they must refer heritage components for which they do not have expertise on to appropriate specialists. Where they are engaged specifically for the palaeontology, they must draw the attention of environmental consultants and developers to the need for assessment of other aspects of heritage. In this sense, Palaeontological Impact Assessments that are part of Heritage Impact Assessments are similar to specialist reports that form part of the EIA reports. The standards and procedures discussed here are therefore meant to guide the conduct of PIAs and specialists undertaking such studies must adhere to them. The process of assessment for the palaeontological (PIA) specialist components of heritage impact assessments, involves:

Scoping stage in line with regulation 28 of the National Environmental Management Act (No. 107 of 1998) Regulations on Environmental Impact Assessment. This involves an **initial assessment** where the specialist evaluates the scope of the project (based, for example, on NID/BIDs) and advises on the form and extent of the assessment process. At this stage the palaeontologist may also decide to compile a **Letter of Recommendation for Exemption from further Palaeontological Studies**. This letter will state that there is little or no likelihood that any significant fossil resources will be impacted by the development. This letter should present a reasoned case for exemption, supported by consultation of the relevant geological maps and key literature.

A **Palaeontological Desktop Study** – the palaeontologist will investigate available resources (geological maps, scientific literature, previous impact assessment reports, institutional fossil collections, satellite images or aerial photos, etc) to inform an assessment of fossil heritage and/or exposure of potentially fossiliferous rocks within the study area. A Desktop studies will conclude whether a further field assessment is warranted or not. Where further

studies are required, the desktop study would normally be an integral part of a field assessment of relevant palaeontological resources.

A **Phase 1 Palaeontological Impact Assessment** is generally warranted where rock units of high palaeontological sensitivity are concerned, levels of bedrock exposure within the study area are adequate; large-scale projects with high potential heritage impact are planned; and where the distribution and nature of fossil remains in the proposed project area is unknown. In the recommendations of Phase 1, the specialist will inform whether further monitoring and mitigation are necessary. The Phase 1 should identify the rock units and significant fossil heritage resources present, or by inference likely to be present, within the study area, assess the palaeontological significance of these rock units, fossil sites or other fossil heritage, comment on the impact of the development on palaeontological heritage resources and make recommendations for their mitigation or conservation, or for any further specialist studies that are required in order to adequately assess the nature, distribution and conservation value of palaeontological resources within the study area.

A **Phase 2 Palaeontological Mitigation** involves planning the protection of significant fossil sites, rock units or other palaeontological resources and/or the recording and sampling of fossil heritage that might be lost during development, together with pertinent geological data. The mitigation may take place before and / or during the construction phase of development. The specialist will require a Phase 2 mitigation permit from the relevant Heritage Resources Authority before Phase 2 may be implemented.

A 'Phase 3' Palaeontological Site Conservation and Management Plan may be required in cases where the site is so important that development will not be allowed, or where development is to co-exist with the resource. Developers may be required to enhance the value of the sites retained on their properties with appropriate interpretive material or displays as a way of promoting access of such resources to the public.

The assessment reports will be assessed by the relevant heritage resources authority, and depending on which piece of legislation triggered the study, a response will be given in the form of a Review Comment or Record of Decision (ROD). In the case of PIAs that are part of EIAs or EMPs, the heritage resources authority will issue a comment or a record of decision that may be forwarded to the consultant or developer, relevant government department or heritage practitioner and where feasible to all three.

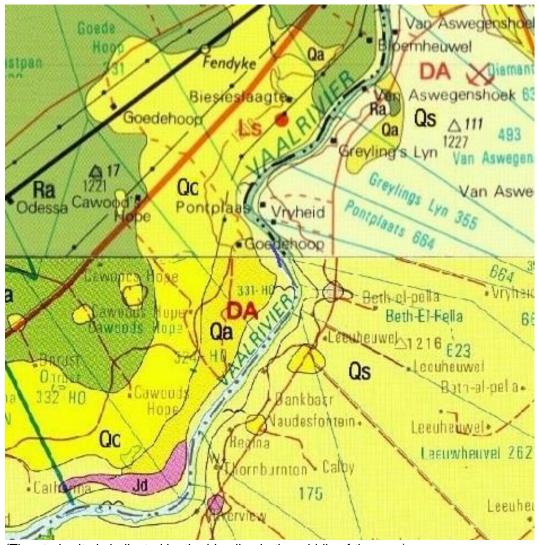
4. Details of study area and type of assessment:



Figure 1: Google Earth photo indicating study site (red, blue and white lines)

The relevant literature and geological maps have been studied for a Palaeontological Desktop Study. The area in which the development is planned is flat with a gentle slope towards the Vaal River that forms the north-eastern border of the farm. The farm is used for agriculture (Fig. 1).

5. Geological setting



(The study site is indicated by the blue line in the middle of the map)

Figure 2: Geological map of the study area and surroundings (adapted from the 2824 Kimberley (lower part) and the 2724 Christiana (upper part) 1:250 000 geology maps (Council for Geoscience; 1993, 1994)

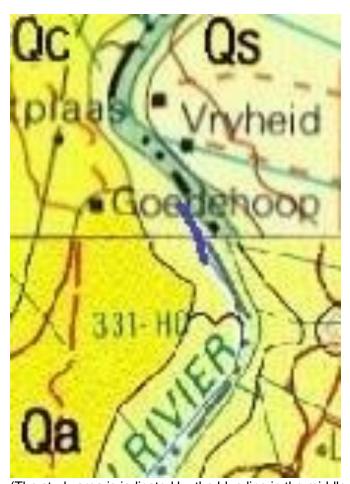
GEOLOGICAL MAP LEGEND

u	SLOLOGICAL WAF LEGEND					
		Lithology	Stratigraphy	Age		
	Qs	Red and grey aeolian dune sand	Gordonia Formation of the Kalahari Group			
	} } }	Alluvium and scree		Quaternary to Recent		
TAXABLE STATE OF STAT	Qa	Alluvial diamondiferous gravel				
	Qc	Calcrete, calcified pandune and surface limestone		Tertiary to Quaternary		
	Jd	Dolerite		Jurassic		
ANASAMATATATATATA	Ra	Andesite, in places amygdaloidal and/or porphyritic	Allanridge Formation of the Platberg Group of the Ventersdorp Supergroup	Randian		

Large parts of the area to the east of the study site are covered by aeolian sand. The study site is largely situated on alluvium and scree of Quaternary to Recent age that was set down on older alluvial diamondiferous gravel that in turn was set down over the Late Tertiary to Quaternary-aged calcrete, pandune and surface limestone that are characteristic of the north-western part of the country (Partridge *et al.*, 2009) (Figs. 2 & 3).

The calcrete of the study area form part of a much larger layer of calcrete that was set down on the Ghaap Plato. This calcrete layer formed when lime-rich groundwater moved up through fractured and crumbling rocks and set down as calcium carbonate during the Tertiary (Schutte, 1994).

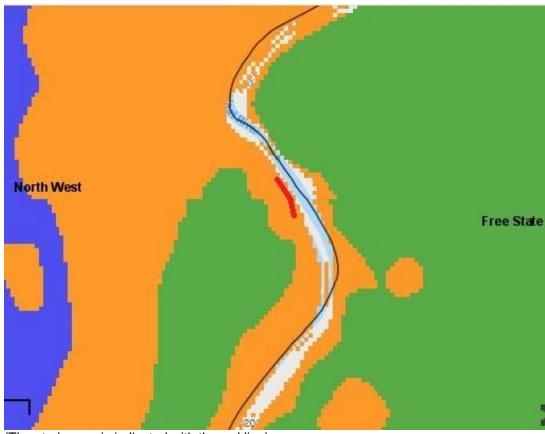
The Cenozoic (Tertiary + Quaternary) sediments were set down on the much older Randian-aged rocks (3 – 2.5 Ga) of the Allanridge Formation of the Platberg Group of the Ventersdorp Supergroup (Van der Westhuizen *et al*, 2009).



(The study area is indicated by the blue line in the middle of the map)

Figure 3: Detail of geological map of the study site and surroundings (adapted from the 2824 Kimberley (lower part) and the 2724 Christiana (upper part) 1: 250 000 geology maps (Council for Geoscience; 1993, 1994)

6. Palaeontological assessment of the study site



(The study area is indicated with the red line)

Colour	Palaeontological Significance	Action
ORANGE	HIGH	Desktop study is required and based on the outcome of the desktop study, a field assessment is likely.
GREEN	MODERATE	Desktop study is required.
BLUE	LOW	No palaeontological studies are required however a protocol for finds is required.

Figure 4: Palaeontological sensitivity of the region (SAHRA, 2019)

The study site is located in an area that is considered to be of High Palaeontological Sensitivity (Fig. 4). The fossil record of the Tertiary to Recent sediments of the study area is sparse, occurs sporadically and is low in diversity.

The fossils that have been discovered in the Tertiary to Recent calcretes in the area and the overlying aeolian sands and sandy soils of the Gordonia Formation include root casts, burrows, termitaria, ostrich egg shells, mollusc shells and isolated bones (Almond & Pether 2008).

References:

Almond, J.E. & Pether, J. (2008) Palaeontological heritage of the Northern Cape. Interim SAHRA technical report, 124 pp. Natura Viva cc., Cape Town.

Geological Survey (1993) 2824 Kimberley 1:250 000 Geology Map, Council for Geoscience, Pretoria.

Geological Survey (1994) 2724 Christiana 1:250 000 Geology Map, Council for Geoscience, Pretoria.

Partridge, T.C., Botha, G.A. & Haddon, I.G. (2009). Cenozoic deposits of the interior. In: Johnson, M. R., Anhaeusser, C. R. and Thomas, R. J. (eds.), *The geology of South Africa*, pp. 585-604. Geological Society of South Africa, Johannesburg.

Schutte, I.C. (1994) Die geologie van die gebied Christiana. Council for Geoscience.

Van der Westhuizen, W.A.; De Bruyn, H. & Meintjies, P.G. (2009) The Ventersdorp Supergroup. In: Johnson, M.R., Anhaeusser, C.R. & Thomas, R.J. (eds.) *The geology of South Africa*, pp. 187-208. Geological Society of South Africa, Johannesburg.

7. Conclusion and recommendations:

There is a low probability of finding fossils during construction.

In the event that if a significant fossil discovery is made in the sand and soil cover of the study site during construction, the ECO should take the following steps:

PROCEDURE FOR CHANCE PALAEONTOLOGICAL FINDS

Extracted and adapted from the National Heritage Resources Act, 1999 Regulations Reg No. 6820, GN: 548.

The following procedure must be considered in the event that previously unknown fossils or fossil sites are exposed or found during the life of the project:

- 1. Surface excavations should continuously be monitored by the ECO and any fossil material be unearthed the excavation must be halted.
- 2. If fossiliferous material has been disturbed during the excavation process it should be put aside to prevent it from being destroyed.
- 3. The ECO then has to take a GPS reading of the site and take digital pictures of the fossil material and the site from which it came.
- 4. The ECO then should contact a palaeontologist and supply the palaeontologist with the information (locality and pictures) so that the palaeontologist can assess the importance of the find and make recommendations.
- 5. If the palaeontologist is convinced that this is a major find an inspection of the site must be scheduled as soon as possible in order to minimise delays to the development.

From the photographs and/or the site visit the palaeontologist will make one of the following recommendations:

- a. The material is of no value so development can proceed, or:
- b. Fossil material is of some interest and a representative sample should be collected and put aside for further study and to be incorporated into a recognised fossil repository after a permit was obtained from SAHRA for the removal of the fossils, after which the development may proceed, or:
- c. The fossils are scientifically important and the palaeontologist must obtain a SAHRA permit to excavate the fossils and take them to a recognised fossil repository, after which the development may proceed.
- 7. If any fossils are found then a schedule of monitoring will be set up between the developer and palaeontologist in case of further discoveries.

8. Declaration of Independence:

I. Jacobus Francois Durand declare that I am an independent consultant and have no business, financial, personal or other interest in the proposed development, application or appeal in respect of which I was appointed other than fair remuneration for work performed in connection with the activity, application or appeal. There are no circumstances that compromise the objectivity of my performing such work.

Palaeontological specialist:

Dr JF Durand (Sci. Nat.)

BSc Botany & Zoology (RAU), BSc Zoology (WITS), Museology Dipl. (UP), Higher Education Diploma (RAU), PhD Palaeontology (WITS)