











Proposed Access Roads and Watercourse Crossings within the authorised Iziduli Emoyeni WEF, Eastern Cape Province

Formal Sensitive Areas (according to the Addo Biodiversity Plan)

Legend

-  Watercourse Crossings
-  Existing Power Line
-  Regional road
-  Main road
-  New Access Roads
-  Existing Roads (to be upgraded)
-  Perennial river
-  Non-periennial river
-  Authorised Iziduli Emoyeni project site

Environmental Sensitivities:

-  CBA
-  ESA
-  NNR
-  ONA

savannah
environmental

Scale: 1:10 639 593
Projection: LO27_WGS 1984
Map Ref.: Iziduli - Locality map_27.09.17

