

REPORT

for SiVEST SA (Pty) Ltd

by

SOIL CLIMATE AND WATER

AGRICULTURAL RESEARCH COUNCIL

SOIL INFORMATION FOR THE PROPOSED DEVELOPMENT OF THE 9.9 MW LEEUWBOSCH 1 SOLAR PV PLANT, 9.9 MW LEEUWBOSCH 2 SOLAR PV PLANT AND ASSOCIATED INFRASTRUCTURE NEAR LEEUDORINGSTAD IN THE NORTH WEST PROVINCE

Ву

D.G. Paterson

Report No. GW/A/2020/22

September 2020

ARC-Soil, Climate and Water, Private Bag X79, Pretoria 0001, South Africa

Tel: (012) 310 2500 Fax: (012) 323 1157

DECLARATION

This report was overseen by me, DG Paterson of ARC-Soil Climate and Water. I have a PhD degree in Soil Science from University of Pretoria and have considerable experience in soil studies and agricultural assessments since 1981. I have compiled more than 200 such surveys for a variety of purposes.

This specialist report was compiled on behalf of SiVEST (Pty) Ltd for their use in undertaking a Scoping and Environmental Impact Assessment process for the proposed Leeudoringstad Solar Power Project in the North West Province.

I hereby declare that I am qualified to compile this report as a registered Natural Scientist (Reg. No. 400463/04) and that I am independent of any of the parties involved and that I have compiled an impartial report, based solely on all the information available.

D G Paterson April 2021

EXECUTIVE SUMMARY

Soil information was obtained for the two (2) solar photovoltaic (PV) plants and associated infrastructure proposed on Portion 37 of the Farm Leeuwbosch No. 44 near the town of Leeudoringstad in the North West Province. The data source was existing 1:250 000 scale land type information and indicates that the soils are mostly shallow, with much rock.

It should be noted that a combined report has been compiled for both the proposed Leeuwbosch 1 Solar PV Plant and Leeuwbosch 2 Solar PV Plant. This is due to the fact that the proposed solar PV plants are located on the same property (Portion 37 of the Farm Leeuwbosch No. 44), are identical in nature and have the same associated impacts and recommended mitigation measures. Where certain findings and/or mitigation measures are project specific, this has been indicated in the relevant section of this report.

The potential impact on the loss of agricultural land will be low, and there is not expected to be any significant soil erosion hazard, if standard mitigation measures are followed.

Cumulative soil-related impacts are also expected to be low.

NATIONAL ENVIRONMENTAL MANAGEMENT ACT, 1998 (ACT NO. 107 OF 1998) AND ENVIRONMENTAL IMPACT REGULATIONS, 2014 (AS AMENDED) REQUIREMENTS FOR SPECIALIST REPORTS (APPENDIX 6)

Section in Regulations		Clause	Section in Report
(as amended			
Appendix 6	(1)	A specialist report prepared in terms of these	
		Regulations must contain —	
	(a)	details of –	
		(i) the specialist who prepared the report; and	P2
		(ii) the expertise of that specialist to compile a specialist report including a curriculum vitae.	P2
	(b)	A declaration that the person is independent in a form as may be specified by the competent authority;	P2
	(c)	An indication of the scope of, and the purpose for which, the report was prepared;	2
	(cA)	An indication of the quality and age of base data used for the specialist report;	2.5
	(cB)	A description of existing impacts on the site, cumulative impacts of the proposed development and levels of acceptable change;	5.2
	(d)	The duration, date and season of the site investigation and the relevance of the season to the outcome of the assessment;	n/a
	(e)	A description of the methodology adopted in preparing the report or carrying out the specialised process; inclusive of equipment and modelling used;	2.5
	(f)	Details of an assessment of the specific identified sensitivity of the site related to the proposed activity or activities and its associated structures and infrastructure, inclusive of a site plan identifying site alternatives;	5.2
	(g)	An indication of any areas to be avoided, including buffers;	5.5
	(h)	A map superimposing the activity including the associated structures and infrastructure on the environmental sensitivities of the site including areas to be avoided, including buffers;	n/a
	(i)	A description of any assumptions made and any uncertainties or gaps in knowledge;	n/a
	(j)	A description of the findings and potential implications of such findings on the impact of the proposed activity, including identified alternatives on the environment or activities;	5.2
	(k)	Any mitigation measures for inclusion in the EMPr;	Table 4
	(l)	Any conditions for inclusion in the environmental authorization;	n/a
	(m)	Any monitoring requirements for inclusion in the EMPr or environmental authorization;	n/a
	(n)	A reasoned opinion –	
		(i) as to whether the proposed activity, activities or portions thereof should be authorized;	6
	_	(iA) regarding the acceptability of the proposed activity or	6

	activities; and	
	(ii) if the opinion is that the proposed activity, activities or portions thereof should be authorized, any avoidance, management and mitigation measures that should be included in the EMPr, and where applicable, the closure plan;	Table 4
(o)	A description of any consultation process that was undertaken during the course of preparing the specialist report;	n/a
(b)	A summary and copies of any comments received during any consultation process and where applicable all responses thereto; and	n/a
(q)	Any other information requested by the authority.	n/a
(2)	Where a government notice gazetted by the Minister provides for any protocol or minimum information requirement to be applied to a specialist report, the requirements as indicated in such notice will apply.	n/a

CONTENTS			<u>Page</u>
1	INTR	ODUCTION	7
	1.1	Project Description	7
	1.2	BA Alternatives	10
2	SPE	CIALIST TERMS OF REFERENCE	11
	2.1	Legislative and Policy Framework	12
3	RECI	EIVING ENVIRONMENT	13
	3.1	Location	15
	3.2	Site details	15
	3.3	Climate	14
	3.4	Geology	16
	3.5	Soils	17
4	POTI	ENTIAL IMPACTS	21
5	IMPA	ACT METHODOLOGY	23
	5.1	Determination of Significance of Impacts	23
	5.2	Impact Rating System	23
	5.3	Cumulative Impact Assessment	29
	5.4	"No Go" Alternative	32
	5.5	Sensitive areas	32
5	CON	CLUSION	32
REFERE	NCES		33

APPENDIX Specialist Terms of Reference

1 INTRODUCTION

1.1. PROJECT DESCRIPTION

Project history

The original BA process for the proposed Leeuwbosch PV Generation (Pty) Ltd (hereafter referred to as "Leeuwbosch PV Generation") solar photovoltaic (PV) plant was initiated in August 2016. All specialist studies were undertaken and subsequently all site sensitivities were identified. The specialist studies and draft basic assessment reports (DBARs) were completed and released for 30-day public review. The BA was however put out on hold prior to submitting the final basic assessment reports (FBARs) to the Department of Environmental Affairs (DEA). In February 2017, the proposed capacity and layout of the solar PV plant was amended, and a new connection point and associated power line corridors (part of separate respective BA processes) were assessed. However, the project was put on hold prior to submitting the application forms to the DEA or commencing with the legislated public participation process. In August of 2020, Leeuwbosch PV Generation proposed an additional 9.9 megawatt (MW) PV plant on Portion 37 of the Farm Leeuwbosch No. 44 (now referred to as the Leeuwbosch 1 Solar PV Plant and Leeuwbosch 2 Solar PV Plant) outside of all site sensitivities that were identified in 2016, and as such specialist studies have been commissioned to assess and verify the now two (2) solar PV plants under the new Gazetted specialist protocols¹.

It should be noted that a combined report has been compiled for both the proposed Leeuwbosch 1 Solar PV Plant and Leeuwbosch 2 Solar PV Plant. This is due to the fact that the proposed solar PV plants are located on the same property (Portion 37 of the Farm Leeuwbosch No. 44), are identical in nature and have the same associated impacts and

¹ GOVERNMENT GAZETTE No. 43110, PROCEDURES FOR THE ASSESSMENT AND MINIMUM CRITERIA FOR REPORTING ON IDENTIFIED ENVIRONMENTAL THEMES IN TERMS OF SECTIONS 24(5)(a) AND (h) AND 44 OF THE NATIONAL ENVIRONMENTAL MANAGEMENT ACT, 1998, WHEN APPLYING FOR ENVIRONMENTAL AUTHORISATION, 20 MARCH 2020.

In terms of sections 24(5)(a), (h) and 44 of the National Environmental Management Act, 1998, prescribe general requirements for undertaking site sensitivity verification and for protocols for the assessment and minimum report content requirements of environmental impacts for environmental themes for activities requiring environmental authorisation, as contained in the Schedule hereto. When the requirements of a protocol apply, the requirements of Appendix 6 of the Environmental Impact Assessment Regulations, as amended, (EIA Regulations), promulgated under sections 24(5) and 44 of the National Environmental Management Act, 1998 (Act No. 107 of 1998), are replaced by these requirements. Each protocol applies exclusively to the environmental theme identified within its scope. Multiple themes may apply to a single application for environmental authorisation, and assessments for these themes must be undertaken in accordance with the relevant protocol, or where no specific protocol has been prescribed, in accordance with the requirements of the EIA Regulations.

recommended mitigation measures. Where certain findings and/or mitigation measures are project specific, this has been indicated in the relevant section of this report.

Project location

Leeuwbosch PV Generation is proposing to construct two (2) solar photovoltaic (PV) plants and associated infrastructure approximately 6 km north-east of the town of Leeudoringstad in the Maquassi Hills Local Municipality, which falls within the Dr Kenneth Kaunda District Municipality in the North West Province of South Africa (hereafter referred to as the 'proposed developments').

The proposed solar PV plants will be located on the following property:

Portion 37 of the Farm Leeuwbosch No. 44

The above-mentioned property is approximately 124.691 ha in extent. The proposed Leeuwbosch 1 and 2 solar PV plants and associated infrastructure are however expected to cover area less than 30ha respectively.

The proposed developments are located directly west of the Harvard Substation, from where the current supply of electricity for the local areas and businesses is extracted.

Leeuwbosch 1 and Leeuwbosch 2 Solar PV Plant - Solar PV Plant Components

As mentioned, Leeuwbosch PV Generation is proposing to construct two (2) solar PV plants and associated infrastructure approximately 6km north-east of the town of Leeudoringstad in the Maquassi Hills Local Municipality, which falls within the Dr Kenneth Kaunda District Municipality in the North West Province of South Africa. The proposed solar PV plants will each have a total maximum generation capacity of up to approximately 9.9 MW and will be referred to as the Leeuwbosch 1 Solar PV Plant and Leeuwbosch 2 Solar PV Plant respectively. The overall objective of the solar PV plants is to generate electricity (by capturing solar energy) to feed into the national electricity grid and "wheel" the power to customers based on a power purchase agreement. Additionally, an agreement is in place to sell the energy to PowerX, who hold a National Energy Regulator of South Africa (NERSA)-issued electricity trading license which allows them to purchase energy generated from clean and renewable resources and sell it to its customers.

A summary of the key components to be constructed for each proposed solar PV plant is provided below.

The following key components are to be constructed for each proposed solar PV plant:

- Solar PV field (arrays) comprising multiple PV modules
- PV panel mountings. PV panels will be single axis tracking mounting, and the modules will be either crystalline silicon or thin film technology.
- Each PV module will be approximately 2.5m long and 1.2m wide and mounted on supporting structures above ground. The final design details will become available during the detailed design phase of the proposed development, prior to the start of construction.
- The foundations will most likely be either concrete or rammed piles. The final foundation design will be determined at the detailed design phase of the proposed developments.

In addition, related infrastruture required are:

- Underground cabling (≈0.8m × 0.6 wide)
- Guard House (≈876m²)
- Temporary building zone (≈2994m²)
- Switching Substation (≈2000m²)
- Internal gravel roads (≈3.5m width)
- Upgrade to existing roads; and
- Site fencing (≈2.1m high)

As mentioned, once fully developed, the intention is to generate electricity (by capturing solar energy) to feed into the national electricity grid and "wheel" the power to customers based on a power purchase agreement. Additionally, an agreement is in place to sell the energy to PowerX, who hold a NERSA-issued electricity trading license which allows them to purchase energy generated from clean and renewable resources and sell it to its customers.

The construction phase will be between 12 and 24 months and the operational lifespans will be approximately 20 years, depending on the length of the power purchase agreement with the relevant off taker.

1.2. BA ALTERNATIVES

1.2.1. Location alternatives

No site alternatives for these proposed developments are being considered as the placement of solar PV installations is dependent on several factors, all of which are favourable at the proposed site location. This included land availability and topography, environmental sensitivities, distance to the national grid, solar resource site accessibility and current land use.

1.2.2. Technology alternatives

No other activity / technology alternatives are being considered. Renewable energy development in South Africa is highly desirable from a social, environmental and development point of view. Based on the flat terrain, the climatic conditions and current land use being agricultural, it was determined that the proposed site would be best-suited for solar PV plants, instead of any other type of renewable energy technology. It is generally preferred to install wind energy facilities (WEFs) on elevated ground. In addition, concentrated solar power (CSP) installations are not feasible because they have a high water requirement and the project site is located in a relatively arid area. There is also not enough rainfall in the area to justify a hydroelectric plant. Therefore, the only feasible technology alternative on this site is solar PV and as such this is the only technology alternative being considered.

1.2.3. Layout alternatives

Design and layout alternatives were considered and assessed as part of a previous BA process that was never completed, and as such the PV development areas, Switching Substations, Guard houses and Temporary Building Zones (and all other associated infrastructure) have been placed to avoid site sensitivities identified as part of a previous BA process as well as the current BA processes. Specialist studies were originally undertaken in 2016 and all current layouts and/or positions being proposed were selected based on the environmental sensitivities identified as part of these studies in 2016. All specialist studies which were undertaken in 2016 were however updated in 2020 (including ground-truthing, where required) to focus on the impacts of the layouts being proposed as part of the current projects. The results of the updated specialist assessments have informed the layouts being proposed as part of the current BA processes. The proposed layouts have therefore been informed by the identified environmental sensitive and/or "no-qo" areas.

Since there are no alternatives associated with each solar PV plant, a comparative assessment of alternatives from an agriculture and soils perspective is not required.

1.2.4. The operational aspects of the activity

No operational alternatives were assessed in the BA, as none are available for solar PV installations.

1.2.5. 'No-go' alternative

The 'no-go' alternative is the option of not fulfilling the proposed projects. This alternative would result in no environmental impacts from the proposed projects on the site or surrounding local area. It provides the baseline against which other alternatives are compared and will be considered throughout the report. Implementing the 'no-go' option would entail no development.

The 'no-go' option is a feasible option; however, this would prevent the Leeuwbosch 1 Solar PV Plant and Leeuwbosch 2 Solar PV Plant from contributing to the environmental, social and economic benefits associated with the development of the renewables sector.

2. SPECIALIST TERMS OF REFERENCE

ARC-Soil, Climate and Water (ARC-ISCW) was requested by SiVest (Pty) Ltd to provide baseline soil information, as well as impacts on agricultural potential, as part of a Scoping Level Assessment for two proposed photovoltaic plants at Leeuwbosch, near Leeudoringstad in North West Province. The overall objective of the solar PV plants is to generate electricity (by capturing solar energy) to feed into the national electricity grid and "wheel" the power to customers based on a power purchase agreement. Additionally, an agreement is in place to sell the energy to PowerX, who hold a NERSA-issued electricity trading license which allows them to purchase energy generated from clean and renewable resources and sell it to its customers.

It should be noted that a combined report has been compiled for both the proposed Leeuwbosch 1 Solar PV Plant and Leeuwbosch 2 Solar PV Plant. This is due to the fact that

the proposed solar PV plants are located on the same property (Portion 37 of the Farm Leeuwbosch No. 44), are identical in nature and have the same associated impacts and recommended mitigation measures. Where certain findings and/or mitigation measures are project specific, this has been indicated in the relevant section of this report.

2.1 Legislative and Policy Framework

In terms of the Subdivision of Agricultural Land Act (Act 70 of 1970), any application for change of land use must be approved by the Minister of Agriculture, while under the Conservation of Agricultural Resources Act (Act 43 of 1983) no degradation of natural land is permitted.

The following section summarises South African Environmental Legislation with regard to handling of topsoil to be considered for similar projects:

- The law on Conservation of Agricultural Resources (Act 43 of 1983) states that the degradation of the agricultural potential of soil is illegal.
- The Bill of Rights states that environmental rights exist primarily to ensure good health and well-being, and secondarily to protect the environment through reasonable legislation, ensuring the prevention of the degradation of resources.
- The Environmental right is furthered in the National Environmental Management Act (No. 107 of 1998), which prescribes three principals, namely the precautionary principle, the "polluter pays" principle and the preventive principle.
- It is stated in the above-mentioned act that the individual/group responsible for the degradation/pollution of natural resources is required to rehabilitate the polluted source.
- Soils and land capability are protected under the National Environmental Management Act 107 of 1998, the Environmental Conservation Act 73 of 1989, the Mineral and Petroleum Resources Development Act 28 of 2002 and the Conservation of Agricultural Resources Act 43 of 1983.

- The National Veld and Forest Fire Bill of 10 July 1998 and the Fertiliser, Farm Feeds, Agricultural Remedies and Stock Remedies Act 36 of 1947 can also be applicable in some cases.
- The National Environmental Management Act 107 of 1998 requires that pollution and degradation of the environment be avoided, or, where they cannot be avoided, minimized and remedied.
- The Conservation of Agriculture Resources Act (Act 43 of 1983) requires the protection of land against soil erosion and the prevention of water logging and salinization of soils by means of suitable soil conservation works to be constructed and maintained. The utilisation of marshes, water sponges and watercourses are also addressed.

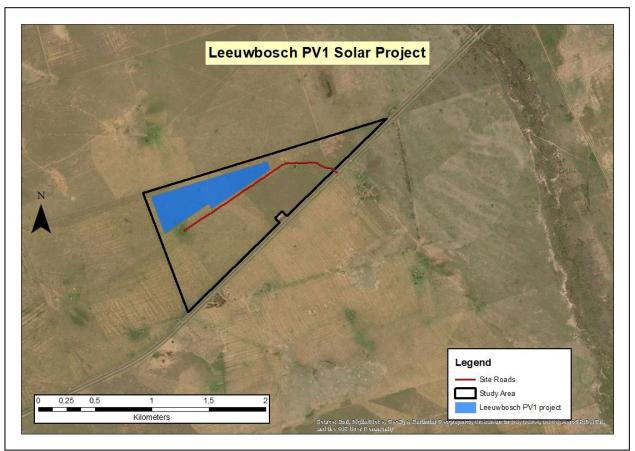
3 RECEIVING ENVIRONMENT²

3.1 Location

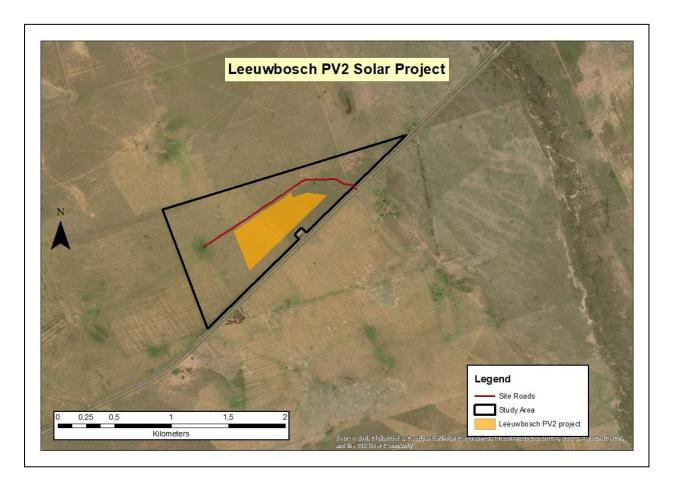
The study area is located on Portion 37 of the Farm Leeuwbosch No. 44, approximately 6 km north-east of the town of Leeudoringstad in the North West Province. The area lies between latitudes 27° 11' and 27° 13' S and between longitudes 26° 17' and 26° 20' E (see Maps 1 and 2).

Within the broad project study area (shown by the black line), two (2) solar PV projects are proposed, namely the Leeuwbosch 1 Solar PV Plant (shown in blue on Map 1) and the Leeuwbosch 2 Solar PV Plant (shown in orange on Map 2).

² Proposed solar PV plants are located on the same property (namely Portion 37 of the Farm Leeuwbosch No. 44) and are identical in nature. Receiving environment for both proposed solar PV plants will therefore be identical. Where certain information is project specific, this has been indicated in the relevant sub-section.



Map 1: Location of Leeuwbosch 1 Solar PV Plant project within study area



Map 2: Location of Leeuwbosch 2 Solar PV Plant project within study area

3.2 Site Details

As mentioned, the entire site which forms part of the application site for the Leeuwbosch solar PV plants (namely Portion 37 of the Farm Leeuwbosch No. 44) is approximately 124.691 ha in extent, and lies between 1 310 and 1 320 metres above sea level. The terrain of the area comprises virtually flat slopes of < 2%.

3.3 Climate

Climate data was obtained from the Agroclimatology database at ARC-ISCW (ARC-ISCW, 2011). The area has warm to hot, moist summers with cool to cold, dry winters. The climatic data is given in Table 1 below.

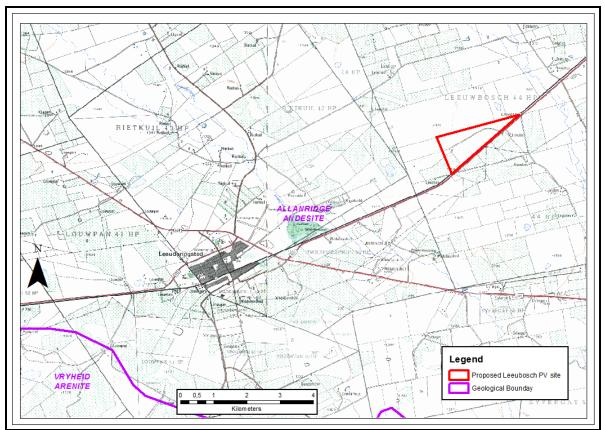
Table 1: Climate Data

Month	Average Rainfall (mm)	Average Min. Temp (°C)	Average Max. Temp (°C)	Average frost dates			
Jan	96.4	15.8	29.8	Start date: 19/05			
Feb	82.8	15.2	28.7	End date: 07/09			
Mar	83.2	13.3	26.8	Days with frost: <u>+</u> 40			
Apr	39.6	8.9	24.4				
May	17.8	3.6	21.6				
Jun	6.5	-0.1	18.8				
Jul	6.9	-0.3	18.7	Heat units (hrs > 10°C)			
Aug	7.0	2.8	22.0	Summer			
Sep	15.4	7.2	25.4	(Oct-Mar): 2070			
Oct	45.7	11.7	28.2				
Nov	76.7	13.3	28.5	Winter			
Dec	82.6	15.0	29.6	(Apr-Sept): 533			
Year	560.6 mm	17.0°C (Average)	7			

The long-term average annual rainfall is 560.6 mm, of which 505.6 mm, or 83.5%, falls from October to March. Extreme temperatures recorded range from 39.2°C to -12.2°C.

3.4 Geology

The geology of the study area (see Map 3) consists predominantly of andesite of the Allanridge Formation (Geological Survey, 1981).



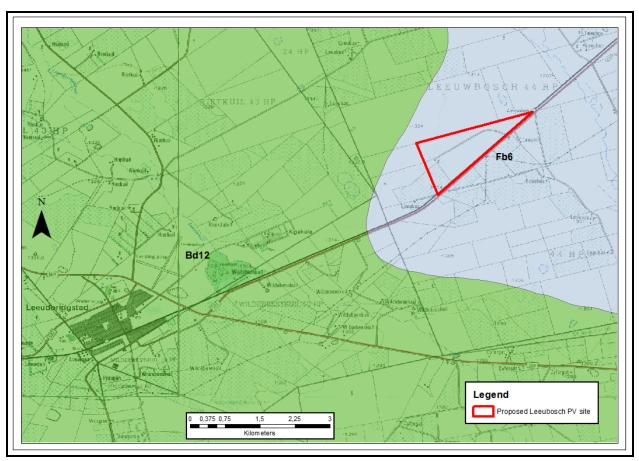
Map 3: Geological map – Leeuwbosch 1 and Leeuwbosch 2 Solar PV Plant

3.5 Soils

Existing soil information was obtained from the map sheet 2726 Kroonstad (Bruce & Schoeman, 1974) from the national Land Type Survey, published at a 1:250 000 scale. A land type is defined as an area with a uniform terrain type, macroclimate and broad soil pattern. The soils are classified according to MacVicar *et al.* (1977).

Based on the land type survey information, the area under investigation is covered by only one (1) land type (as shown on Map 4), namely:

• **Fb6** (miscellaneous soils, usually shallow, sometimes calcareous)



Map 4: Land types – Leeuwbosch 1 and Leeuwbosch 2 Solar PV Plant

A summary of the dominant soil characteristics of the land types occurring is given in Table 2 below. The colours used correspond to those used on Map 4.

The distribution of soils with high, medium and low agricultural potential within the land types is also given, with the dominant class shown in **highlighted bold** type (Table 2).

The soils are predominantly shallow, with much exposed rock. The prevailing dominant agricultural potential of the area is thus low to very low, defined mainly by the restricted rooting depth (Table 2). Where subsurface restrictions, such as rock or hard plinthite, are present at shallow depth (generally less than 450 mm from the surface), then the arable agricultural potential will be significantly restricted. More than 80% of the area has low potential arable soils and rock (Table 2).

These soils would be most suited to grazing of livestock, and the prevailing grazing potential of the area is moderate, at 10-12 ha/LSU (Schoeman & van der Walt, 2004).

It should be clearly noted that, since the information contained in the land type survey is of a reconnaissance nature, only the general dominance of the soils in the landscape can be given, and not the actual areas of occurrence within a specific land type. Also, other soils that were not identified due to the scale the land type survey may also occur.

Table 2: Land types occurring (with soils in order of dominance) - Leeuwbosch 1 and Leeuwbosch 2 Solar PV Plant

Land		Depth (mm)	Percent of land type	Characteristics	Agric. Potential (%)
	Glenrosa 16/17, Mispah 10/11	150-300	47.3%	Grey-brown, weakly structured, sandy loam to sandy clay loam topsoil on hard to weathering rock or ferricrete	High: 2.4
Fb6	Rock	-	30.0%	Exposed surface rock outcrops	Mod: 13.2 Low: 84.4
	Arcadia 20	450-750	24.8%	Dark brown to black, swelling clay soils, usually calcareous	

It should be noted that the Agricultural Potential referred to in column 6 refers to soil potential only, and does not take prevailing climatic conditions into account.


4 POTENTIAL IMPACTS

It should be noted that due to the fact that the proposed solar PV plants are located on the same property (namely Portion 37 of the Farm Leeuwbosch No. 44) and are identical in nature, the same impacts have been identified for both proposed developments. In addition, the recommended mitigation measures are applicable for both proposed solar PV plants. Where impacts and/or mitigation measures are project specific, this has been indicated.

The major potential impacts that would occur as a result of the construction of the solar PV plants and associated infrastructure (including related activities) would be:

- The loss of potentially productive agricultural land, along with a reduction in land capability, and
- Increased incidence of soil erosion, mainly by wind.

However, with a greater percentage of the soils having at best a low potential for agricultural production, the impact on the loss of land would be low (see Table 3). In addition, the Google Earth map shows that the existing land use in the proposed development areas shows no evidence of cultivation or other agricultural activities (see Map 5).



Map 5: Land use patterns - Leeuwbosch 1 and Leeuwbosch 2 Solar PV Plant

Where buildings and associated infrastructure are established, this impact is virtually permanent. The area that will be covered by the panels will remain unused and disturbed to some degree with regard to the frames holding the panels. Underground cabling is foreseen to add to the disturbance of the soil's natural state and thus deemed impactful on these soils. There may also be an increased hazard of soil erosion, due to disturbance. However, due to the medium texture of the soils, as well as the virtually flat topography, this is not seen as significant if proper mitigation measures are taken.

Such mitigation would involve keeping the removal of surface vegetation to an absolute minimum, putting in soil conservation measures (ridges, culverts etc.) where necessary, and periodic monitoring of the immediate vicinity to ensure that no excessive erosion has commenced.

5 IMPACT METHODOLOGY

The Environmental Impact Assessment (EIA) Methodology assists in evaluating the overall effect of a proposed activity on the environment. Determining of the significance of an environmental impact on an environmental parameter is determined through a systematic analysis.

5.1 Determination of Significance of Impacts

Significance is determined through a synthesis of impact characteristics which include context and intensity of an impact. Context refers to the geographical scale (i.e. site, local, national or global), whereas intensity is defined by the severity of the impact e.g. the magnitude of deviation from background conditions, the size of the area affected, the duration of the impact and the overall probability of occurrence. Significance is calculated as shown in Table 3.

Significance is an indication of the importance of the impact in terms of both physical extent and time scale, and therefore indicates the level of mitigation required. The total number of points scored for each impact indicates the level of significance of the impact.

5.2 Impact Rating System

The impact assessment must take account of the nature, scale and duration of effects on the environment and whether such effects are positive (beneficial) or negative (detrimental). Each issue / impact is also assessed according to the various project stages, as follows:

- Planning;
- Construction;
- Operation; and
- Decommissioning.

Where necessary, the proposal for mitigation or optimisation of an impact is detailed.

Rating System Used to Classify Impacts

The rating system is applied to the potential impact on the receiving environment and includes an objective evaluation of the possible mitigation of the impact. Impacts have been consolidated into one (1) rating. In assessing the significance of each issue the following criteria (including an allocated point system) is used:

Table 3: Rating of impacts criteria

	ENVIRONMENTAL PARAMETER									
A brief description of the environmental aspect likely to be affected by the proposed activity (e.g. Surface Water).										
	ISSUE / IMPACT / ENVIRONMENTAL EFFECT / NATURE									
Inc	Include a brief description of the impact of environmental parameter being assessed in the context of the project.									
	This criterion includes a brief written statement of the environmental aspect being impacted upon by a particular									
act	action or activity (e.g. oil spill in surface water).									
	EXTENT (E)									
Th	This is defined as the area over which the impact will be expressed. Typically, the severity and significance of an									
		bracketing ranges are often required. This is often useful during the								
	ailed assessment of a project in terms o	f further defining the determined.								
1	Site	The impact will only affect the site								
2	Local/district	Will affect the local area or district								
3	Province/region	Will affect the entire province or region								
4	4 International and National Will affect the entire country									
	PROBABILITY (P)									
Th	s describes the chance of occurrence of	an impact								
1	Unlikely	The chance of the impact occurring is extremely low (Less than a 25% chance of occurrence).								
2	Possible	The impact may occur (Between a 25% to 50% chance of occurrence).								
3	Probable	The impact will likely occur (Between a 50% to 75% chance of occurrence).								
4	Definite	Impact will certainly occur (Greater than a 75% chance of occurrence).								
		REVERSIBILITY (R)								
	is describes the degree to which an imon completion of the proposed activity.	npact on an environmental parameter can be successfully reversed								
	· · ·	The impact is reversible with implementation of minor mitigation								
1	Completely reversible	measures								
		The impact is partly reversible but more intense mitigation								
2	Partly reversible	measures are required.								
		The impact is unlikely to be reversed even with intense mitigation								
3	Barely reversible	measures.								

4	Irreversible	The impact is irreversible and no mitigation measures exist.							
		CEABLE LOSS OF RESOURCES (L)							
Thi	is describes the degree to which resource	es will be irreplaceably lost as a result of a proposed activity.							
1	No loss of resource.	The impact will not result in the loss of any resources.							
2	Marginal loss of resource	The impact will result in marginal loss of resources.							
3	Significant loss of resources	The impact will result in significant loss of resources.							
4	Complete loss of resources	The impact is result in a complete loss of all resources.							
	DURATION (D)								
Thi	s describes the duration of the impacts	on the environmental parameter. Duration indicates the lifetime of the							
	pact as a result of the proposed activity.	of the division of the parameter. Buration indicates the meaning of the							
F.		The impact and its effects will either disappear with mitigation or will							
		be mitigated through natural process in a span shorter than the							
		construction phase $(0 - 1 \text{ years})$, or the impact and its effects will							
		last for the period of a relatively short construction period and a							
		limited recovery time after construction, thereafter it will be entirely							
1	Short term	negated (0 – 2 years).							
		The impact and its effects will continue or last for some time after							
		the construction phase but will be mitigated by direct human action							
2	Medium term	or by natural processes thereafter (2 – 10 years).							
		The impact and its effects will continue or last for the entire							
		operational life of the development, but will be mitigated by direct							
3	Long term	human action or by natural processes thereafter (10 – 50 years).							
		The only class of impact that will be non-transitory. Mitigation either							
		by man or natural process will not occur in such a way or such a							
4	Permanent	time span that the impact can be considered transient (Indefinite).							
	INT	ENSITY / MAGNITUDE (I / M)							
De	scribes the severity of an impact (i.e. wh	ether the impact has the ability to alter the functionality or quality of a							
sys	stem permanently or temporarily).								
		Impact affects the quality, use and integrity of the							
1	Low	system/component in a way that is barely perceptible.							
		Impact alters the quality, use and integrity of the system/component							
		but system/ component still continues to function in a moderately							
_	Mandiana	modified way and maintains general integrity (some impact on							
2	Medium	integrity).							
		Impact affects the continued viability of the system/component and							
		the quality, use, integrity and functionality of the system or component is severely impaired and may temporarily cease. High							
3	High	component is severely impaired and may temporarily cease. Fight costs of rehabilitation and remediation.							
		Impact affects the continued viability of the system/component and							
		the quality, use, integrity and functionality of the system or							
		component permanently ceases and is irreversibly impaired							
4	Verv high	•							
4	Very high	(system collapse). Rehabilitation and remediation often impossible. If possible rehabilitation and remediation often unfeasible due to extremely high costs of rehabilitation and remediation.							

SIGNIFICANCE (S)

Significance is determined through a synthesis of impact characteristics. Significance is an indication of the importance of the impact in terms of both physical extent and time scale, and therefore indicates the level of mitigation required. This describes the significance of the impact on the environmental parameter. The calculation of the significance of an impact uses the following formula:

Significance = (Extent + probability + reversibility + irreplaceability + duration) x magnitude/intensity.

The summation of the different criteria will produce a non-weighted value. By multiplying this value with the magnitude/intensity, the resultant value acquires a weighted characteristic which can be measured and assigned a significance rating.

Points	Impact Significance Rating	Description
5 to 23	Negative Low impact	The anticipated impact will have negligible negative effects and will require little to no mitigation.
5 to 23	Positive Low impact	The anticipated impact will have minor positive effects.
24 to 42	Negative Medium impact	The anticipated impact will have moderate negative effects and will require moderate mitigation measures.
24 to 42	Positive Medium impact	The anticipated impact will have moderate positive effects.
43 to 61	Negative High impact	The anticipated impact will have significant effects and will require significant mitigation measures to achieve an acceptable level of impact.
43 to 61	Positive High impact	The anticipated impact will have significant positive effects.
62 to 80	Negative Very high impact	The anticipated impact will have highly significant effects and are unlikely to be able to be mitigated adequately. These impacts could be considered "fatal flaws".
62 to 80	Positive Very high impact	The anticipated impact will have highly significant positive effects.

The table below quantifies the impacts.

<u>IMPORTANT</u> – The information in the table below applies equally to the Leeuwbosch 1 Solar PV Plant and Leeuwbosch 2 Solar PV Plant. There are no meaningful differences between the two (2) sites regarding soils and/or agricultural potential, at the scale of this investigation.

Table 4: Impact rating table for Leeuwbosch 1 Solar PV Plant and Leeuwbosch 2 Solar PV Plant (including associated infrastructure) – All phases

				El					SIGN IGAT	IFICA ION	NCE		ENVIRONMENTAL SIGNIFICANCE AFTER MITIGATION				NCE				
ENVIRONMENTAL PARAMETER		ISSUE / IMPACT / ENVIRONMENTAL EFFECT/ NATURE	E	Р	R	L	D	I/ M	TOTAL	STATUS (+ OR -)	S	RECOMMENDED MITIGATION MEASURES	E	Р	R	L	D	I/ M	TOTAL	STATUS (+ OR -)	S
								Co	nstr	ucti	on Phas										
Soil	and	Loss of agricultural land	1	3	2	2	3	2	26	-	Medium	Avoid any cultivated and especially irrigated areas, if possible.	1	3	2	2	3	1	24	1	Medium
Agricultural Potential		Soil erosion (wind or water) caused by surface disturbance	2	3	3	3	3	3	42	-	Medium	Avoid extensive vegetation removal; re-vegetate as soon as possible and maintain cover (irrigate if necessary)	1	2	1	2	1	2	14		Low
								0	per	atio	n Phase										
Soil	and	Loss of agricultural land	1	3	2	2	3	2	26	-	Medium	Avoid any cultivated and especially irrigated areas, if possible.	1	3	2	2	3	1	24	-	Medium
Agricultural Potential		Soil erosion (wind or water) caused by surface disturbance	2	3	3	3	3	4	56	-	High	Avoid extensive vegetation removal; re-vegetate as soon as possible and maintain cover (irrigate if necessary)	1	2	1	2	1	2	14	-	Low
							De	CO	mmi	ssic	oning Ph	ase									
Soil Agricultural Potential	and	Loss of agricultural land	1	3	2	2	3	2	26	-	Medium	Avoid any cultivated and especially irrigated areas, if possible.	1	3	2	2	3	1	24	-	Medium

	Soil erosion (wind or water) caused by surface disturbance	2	3	3	3	3	3	42 C 11	-	Medium lative	Avoid extensive vegetation removal; re-vegetate as soon as possible and maintain cover (irrigate if necessary)	1	2	1	2	1	2	14	-	Low
Soil ecology and functioning	Proposed project can contribute to overall loss of soil health and productivity	2	3	3	3	3	4	56		Medium	Minimise soil disturbance, revegetate all disturbed areas and monitor periodically (6-monthly or seasonally)	1	3	2	2	2	2	20	-	Low

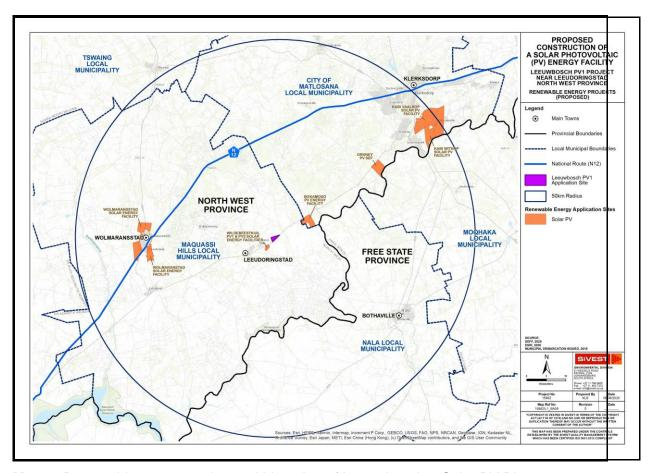
5.3 Cumulative Impact Assessment

Cumulative impact assessments must be undertaken for the proposed solar PV plants in order to determine the cumulative impact that will materialise should other Renewable Energy Facilities (REFs) and large-scale industrial developments be constructed within 50 km of the proposed developments (Maps 6 and 7).

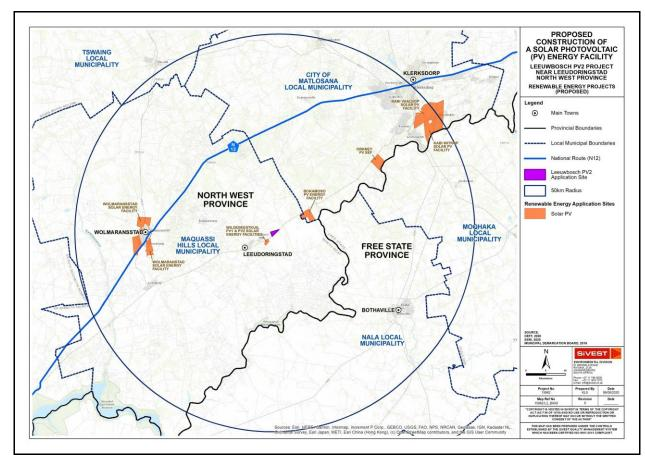
The area has seen a notable interest from developers of various renewable energy projects, which could be associated with the solar energy resource potential found in the region, proximity to the existing substation and its evacuation capacity, as well as other factors. Such developments, whether already approved or only proposed, need to be considered as they have the potential to create numerous cumulative impacts, whether positive or negative, if implemented. Table 5 below lists the projects that will need to be considered when examining the cumulative impacts.

Table 5: Proposed Renewable Energy Projects in the Area

Proposed Development	Reference Number	Current Status of BA / EIA	Proponent	Proposed Capacity	Farm Details
Leeuwbosch 1 Solar PV Plant Project	ТВА	BA ongoing	Leeuwbosch PV Generation (Pty) Ltd	9.9MW	Farm Leeuwbosch 44
Leeuwbosch 2 Solar PV Plant Project	ТВА	BA ongoing	Leeuwbosch PV Generation (Pty) Ltd	9.9MW	Farm Leeuwbosch 44
Wildebeestkuil 1 Solar PV Plant Project	ТВА	BA ongoing	Wildebeestkuil PV Generation (Pty) Ltd	9.9MW	Farm Wildebeestkuil 59
Wildebeestkuil 2 Solar PV Plant Project	ТВА	BA ongoing	Wildebeestkuil PV Generation (Pty) Ltd	9.9MW	Farm Wildebeestkuil 59
Bokamoso Solar Energy Facility	14/12/16/3/3/2/559	Project has received environmental authorisation	SunEdison	75MW	A portion of the farm Matjesspruit 145



Map 8: Renewable energy projects within 50km of Leeuwbosch 1 Solar PV Plant



Map 9: Renewable energy projects within 50km of Leeuwbosch 2 Solar PV Plant

Regarding the soil resource and agricultural potential, there will be little or no impacts on any specific site due to other developments in the vicinity. Virtually all impacts would be confined to site. The only impact that could occur from another site might be soil removal by wind, due to large-scale vegetation clearance that could produce a bare soil surface. However, this area (Leeudoringstad) is not identified as being susceptible to wind erosion.

The significance of the cumulative impacts associated with the proposed developments have been rated in Table 4 above according to the SiVEST Impact Rating Methodology. The impact assessment has revealed that cumulative impacts are expected to be low after the implementation of the recommended mitigation measures.

5.4 'No Go' Alternative

Consideration must be given to the 'no-go' option in the BA process. The 'no-go' option assumes that the site remains in its current state, i.e. there is no construction of solar PV plants and associated infrastructure in the proposed project area and the *status quo* would proceed.

5.5 Sensitive areas

There are no especially sensitive areas regarding soils that can be identified at this stage. This is true for both the Leeuwbosch 1 Solar PV Plant and Leeuwbosch 2 Solar PV Plant.

6 CONCLUSION

As mentioned, a combined report has been compiled for both the proposed Leeuwbosch 1 Solar PV Plant and Leeuwbosch 2 Solar PV Plant. This is due to the fact that the proposed solar PV plants are located on the same property (Portion 37 of the Farm Leeuwbosch No. 44), are identical in nature and have the same associated impacts and recommended mitigation measures.

The construction of the two (2) solar PV plants and associated infrastructure at the chosen site will have minimal impact on the loss of agricultural land, due to the small percentage of high potential agricultural land indicated by the Land Type survey information.

As far as the soils are concerned, **as long as the proposed mitigation measures are adhered to**, there should not be any significant cumulative impacts occurring, as any impact on agricultural potential will be contained to the specific site itself.

REFERENCES

- **ARC-ISCW**, 2011. Agroclimatology database. ARC-Institute for Soil, Climate and Water, Pretoria.
- **Bruce, R.W. & Schoeman, J.L.,** 1974. 1:250 000 scale land type map 2726 Kroonstad. Department of Agriculture and Water Supply, Pretoria.
- **Geological Survey,** 1984. 1:1 million scale geological map of South Africa. Department of Mineral and Energy Affairs, Pretoria.
- MacVicar, C.N., de Villiers, J.M., Loxton, R.F, Verster, E., Lambrechts, J.J.N., Merryweather, F.R., le Roux, J., van Rooyen, T.H. & Harmse, H.J. von M., 1977. Soil classification. A binomial system for South Africa. ARC-Institute for Soil, Climate & Water, Pretoria.
- **Schoeman, J.L. & van der Walt, M.**, 2004. Overview of the status of the agricultural natural resources of South Africa. Report No. GW/A/2004/13. ARC-Institute for Soil, Climate & Water, Pretoria.

APPENDIX

Specialist Terms of Reference



PROPOSED DEVELOPMENT OF THE 9.9MW LEEUWBOSCH 1 SOLAR PHOTOVOLTAIC (PV) PLANT AND ASSOCIATED INFRASTRUCTURE NEAR LEEUDORINGSTAD IN THE NORTH WEST PROVINCE, MAQUASSI HILLS LOCAL MUNICIPALITY IN THE DR KENNETH KAUNDA DISTRICT MUNICIPALITY

TERMS OF REFERENCE (ToR) FOR SPECIALIST STUDIES

2 INTRODUCTION

The purpose of the Terms of Reference (ToR) is to provide the specialist team with a consistent approach to the specialist studies that are required as part of the Basic Assessment (BA) process being conducted in respect of the proposed solar photovoltaic (PV) plant development. This will enable comparison of environmental impacts, efficient review, and collation of the specialist studies into the BA report, in accordance with the latest requirements of the EIA Regulations, 2014 (as amended).

3 PROCESS

In terms of the Environmental Impact Assessment (EIA) Regulations, which were published on 04 December 2014 and amended on 07 April 2017 [promulgated in Government Gazette 40772 and Government Notice (GN) R326, R327, R325 and R324 on 7 April 2017], various aspects of the proposed development are considered listed activities under GNR 327 and GNR 324 (this project is considered a BA process due to energy capacity thresholds of under 20MW and vegetation clearance thresholds of under 20ha), which may have an impact on the environment and therefore require authorisation from the provincial competent authority, namely the North West Department of Economic Development, Environment, Conservation and Tourism (NW DEDECT), prior to the commencement of such activities.

4 PROJECT DESCRIPTION

4.1 Project history

The original BA process for the proposed Leeuwbosch PV Generation (Pty) Ltd (hereafter referred to as "Leeuwbosch PV Generation") solar photovoltaic (PV) plant was initiated in August 2016. All specialist studies were undertaken and subsequently all site sensitivities were identified. The specialist studies and draft basic assessment reports (DBARs) were completed and released for 30-day public review. The BA was however put out on hold prior to submitting the final basic assessment reports (FBARs) to the Department of Environmental Affairs (DEA). In February 2017, the proposed capacity and layout of the solar PV plant was amended, and a new connection point and associated power line corridors (part of separate respective BA processes) were assessed. However, the project was put on hold prior to submitting the application forms to the DEA or commencing with the legislated public participation process. In August of 2020, Leeuwbosch PV Generation proposed an additional 9.9MW PV plant on the Leeuwbosch site (now referred to as the Leeuwbosch 1 Solar PV Plant and Leeuwbosch 2 Solar PV Plant) outside of all site sensitivities that were identified in 2016, and as such specialist studies have been commissioned to assess and verify the now two (2) solar PV plants under the new Gazetted specialist protocols³.

4.2 Project location

Leeuwbosch PV Generation is proposing to construct a solar PV plant and associated infrastructure approximately 6km north-east of the town of Leeudoringstad in the Maquassi Hills Local Municipality, which falls within the Dr Kenneth Kaunda District Municipality in the North West Province of South Africa (hereafter referred to as the "proposed development") (Department Ref No.: To be Allocated). The proposed development will have a total maximum generation capacity of up to approximately 9.9 megawatt (MW) and will be referred to as the Leeuwbosch 1 Solar PV Plant. SiVEST Environmental Division (hereafter referred to as "SiVEST") has subsequently been appointed as the independent Environmental Assessment Practitioner (EAP) to undertake the Basic Assessment (BA) process for the proposed construction of the 9.9MW Leeuwbosch 1 Solar PV Plant and associated infrastructure. The overall objective of the solar PV plants is to generate electricity (by capturing solar energy) to feed into the national electricity grid and "wheel" the power to customers based on a power purchase agreement. Additionally, an agreement is in place to sell the energy to PowerX, who hold a National Energy Regulator

³ GOVERNMENT GAZETTE No. 43110, PROCEDURES FOR THE ASSESSMENT AND MINIMUM CRITERIA FOR REPORTING ON IDENTIFIED ENVIRONMENTAL THEMES IN TERMS OF SECTIONS 24(5)(a) AND (h) AND 44 OF THE NATIONAL ENVIRONMENTAL MANAGEMENT ACT, 1998, WHEN APPLYING FOR ENVIRONMENTAL AUTHORISATION, 20 MARCH 2020.

In terms of sections 24(5)(a), (h) and 44 of the National Environmental Management Act, 1998, prescribe general requirements for undertaking site sensitivity verification and for protocols for the assessment and minimum report content requirements of environmental impacts for environmental themes for activities requiring environmental authorisation, as contained in the Schedule hereto. When the requirements of a protocol apply, the requirements of Appendix 6 of the Environmental Impact Assessment Regulations, as amended, (EIA Regulations), promulgated under sections 24(5) and 44 of the National Environmental Management Act, 1998 (Act No. 107 of 1998), are replaced by these requirements. Each protocol applies exclusively to the environmental theme identified within its scope. Multiple themes may apply to a single application for environmental authorisation, and assessments for these themes must be undertaken in accordance with the relevant protocol, or where no specific protocol has been prescribed, in accordance with the requirements of the EIA Regulations.

of South Africa (NERSA)-issued electricity trading license which allows them to purchase energy generated from clean and renewable resources and sell it to its customers.

The proposed solar PV plant will be located on the following property:

Portion 37 of the Farm Leeuwbosch No. 44.

The above-mentioned property is approximately 124.691 hectares (ha) in extent. The proposed solar PV plant and associated infrastructure assessed as part of this BA will however only cover a portion of the application site.

The proposed development is located directly west of the Harvard Substation, where the current supply of electricity for the local areas and businesses is extracted from.

4.3 Solar PV Energy Facility Components

The key components to be constructed are listed below:

- Solar PV field (arrays) comprising multiple PV modules
- PV panel mountings. PV panels will be single axis tracking mounting, and the modules will be either crystalline silicon or thin film technology.
- Each PV module will be approximately 2.5m long and 1.2m wide and mounted on supporting structures above ground. The final design details will become available during the detailed design phase of the proposed development, prior to the start of construction.
- The foundations will most likely be either concrete or rammed piles. The final foundation design will be determined at the detailed design phase of the proposed development.

In addition, related infrastruture required are:

- Underground cabling (≈0.8m × 0.6 wide)
- Permanent Guard House (≈876m²)
- Temporary building zone (≈2994m²)
- Switching Substation (≈2000m²)
- Internal gravel roads (≈3.5m width)
- Upgrade to existing roads; and
- Site fencing (≈2.1m high)

Once fully developed, the intention is to generate electricity (by capturing solar energy) to feed into the national electricity grid and "wheel" the power to customers based on a power purchase agreement. Additionally, an agreement is in place to sell the energy to PowerX, who hold a NERSA-issued electricity trading license which allows them to purchase energy generated from clean and renewable resources and sell it to its customers.

The construction phase will be between 12 and 24 months and the operational lifespan will be approximately 20 years, depending on the length of the power purchase agreement with the relevant off taker.

5 BA ALTERNATIVES

5.1 Location alternatives

No site alternatives for this proposed development are being considered as the placement of solar PV installations is dependent on several factors, all of which are favourable at the proposed site location. This included land availability and topography, environmental sensitivities, distance to the national grid, solar resource site accessibility and current land use.

5.2 Technology alternatives

No other activity / technology alternatives are being considered. Renewable energy development in South Africa is highly desirable from a social, environmental and development point of view. Based on the flat terrain, the climatic conditions and current land use being agricultural, it was determined that the proposed site would be best-suited for a solar PV plant, instead of any other type of renewable energy technology. It is generally preferred to install wind energy facilities (WEFs) on elevated ground. In addition, concentrated solar power (CSP) installations are not feasible because they have a high water requirement, and the project site is located in a relatively arid area. There is also not enough rainfall in the area to justify a hydro-electric plant. Therefore, the only feasible technology alternative on this site is solar PV and as such this is the only technology alternative being considered.

5.3 Layout alternatives

Design and layout alternatives were considered and assessed as part of a previous BA process that was never completed, and as such the PV development area, Switching Substation, Guard house and Temporary Building Zone (and all other associated infrastructure) have been placed to avoid site sensitivities identified as part of a previous BA process as well as the current BA process. Specialist studies were originally undertaken in 2016 and all current layouts and/or positions being proposed were selected based on the environmental sensitivities identified as part of these studies in 2016. All specialist studies which were undertaken in 2016 were however updated in 2020 (including ground-truthing, where required) to focus on the impacts of the layout being proposed as part of the current project. The results of the updated specialist assessments have informed the layout being proposed as part of the current BA process. The proposed layout has therefore been informed by the identified environmental sensitive and/or "no-go" areas.

As such, no layout alternatives are being considered and assessed as part of the current BA process.

5.4 The operational aspects of the activity

No operational alternatives were assessed in the BA, as none are available for solar PV installations.

5.5 "No-go" alternative

The "no-go" alternative is the option of not fulfilling the proposed project. This alternative would result in no environmental impacts from the proposed project on the site or surrounding local area. It provides the baseline against which other alternatives are compared and will be considered throughout the report. Implementing the "no-go" option would entail no development.

The "no-go" option is a feasible option; however, this would prevent the Leeuwbosch 1 Solar PV Plant Plant from contributing to the environmental, social and economic benefits associated with the development of the renewables sector.

6 SPECIALIST REPORT REQUIREMENTS

The specialist assessments should include the following sections:

6.1 Project Description

The specialist report must include the project description as provided above.

6.2 Terms of Reference (ToR)

The specialist report must include an explanation of the Terms of Reference (ToR) applicable to the specialist study. In addition, a table must be provided at the beginning of the specialist report listing the requirements for specialist reports in accordance with Appendix 6 of the EIA Regulations, 2014 (as amended) and cross referencing these requirements with the relevant sections in the report. An MS Word version of this table will be provided by SiVEST.

6.3 Legal Requirements and Guidelines

The specialist report must include a thorough overview of all applicable best practice guidelines, relevant legislation and authority requirements.

6.4 Methodology

The report must include a description of the methodology applied in carrying out the specialist assessment.

6.5 Specialist Findings / Identification of Impacts

The report must present the findings of the specialist studies and explain the implications of these findings for the proposed development (e.g. permits, licenses etc.). This section of the report should also identify any sensitive and/or 'no-go' areas on the development site which should be avoided.

The reports should be accompanied with spatial datasets (shapefiles, KML) and accompanying text documents if required.

6.6 Impact Rating Methodology

The impacts of the proposed solar PV plant (during the Construction, Operation and Decommissioning phases) are to be assessed and rated according to the methodology developed by SiVEST. Specialists will be required to make use of the impact rating matrix provided (in Excel format) for this purpose. Please note that the significance of Cumulative Impacts should also be rated in this section. Both the methodology and the rating matrix will be provided by SiVEST.

Please be advised that this section must include mitigation measures aimed at minimising the impact of the proposed development.

6.7 Input to The Environmental Management Program (EMPr)

The report must include a description of the key monitoring recommendations for each applicable mitigation measure identified for each phase of the proposed development for inclusion in the Environmental Management Program (EMPr) or Environmental Authorisation (EA).

Please make use the Impact Rating Table (in Excel format) provided for each of the phases (i.e. Design, Construction, Operation and Decommissioning).

6.8 Cumulative Impact Assessment

Cumulative impact assessments must be undertaken for the proposed solar PV plant in order to determine the cumulative impact that will materialise should other Renewable Energy Facilities (REFs) and large-scale industrial developments be constructed within 50km of the proposed development.

The cumulative impact assessment must contain the following:

- A cumulative environmental impact statement noting whether the overall impact is acceptable; and
- A review of the specialist reports undertaken for other REFs and an indication of how the recommendations, mitigation measures and conclusion of the studies have been considered.

In order to assist the specialists in this regard, SiVEST will provide the following documentation / data:

- A summary table listing all REFs identified within 50km of the proposed solar PV plant;
- A map showing the location of the identified REFs;
- KML files: and
- Relevant EIA / BA reports that could be obtained.

The list of renewable energy facilities that must be assessed as part of the cumulative impact will be provided.

6.9 "No Go" Alternative

Consideration must be given to the "no-go" option in the BA process. The "no-go" option assumes that the site remains in its current state, i.e. there is no construction of a Solar PV Plant and associated infrastructure in the proposed project area and the status quo would proceed.

6.10 Comparative Assessment of Alternatives

As mentioned, layout alternatives, which subsequently informed the area for the potential erection of PV panels for the proposed solar PV plant, were identified and comparatively assessed as part of the BA process undertaken in 2016. Specialist studies were originally undertaken in 2016 and all current layouts and/or positions being proposed were selected based on the environmental sensitivities identified as part of these studies in 2016. All specialist studies which were undertaken in 2016 were updated in 2020 (including ground-truthing, where required) to focus on the impacts of the layout being proposed as part of the current project. The results of the updated specialist assessments have informed the layout being proposed as part of the current BA process.

As the positions of the proposed PV development area, Switching Substation, Guard house and Temporary Building Zone (as well as all other associated infrastructure) have already been determined taking the identified environmental sensitive and/or "no-go" areas into consideration, no layout alternatives need to be considered and assessed as part of the current BA process.

6.11 Conclusion / Impact Statement

The conclusion section of the specialist reports <u>must include</u> an **Impact Statement**, indicating whether any fatal flaws have been identified and ultimately whether the proposed development can be authorised or not (i.e. whether EA should be granted / issued or not).

6.12 Executive Summary

Specialists must provide an Executive Summary which summarises the findings of their report to allow for easy inclusion in the BA reports.

7 DELIVERABLES

All specialists will need to submit the following deliverables:

- 1 x Draft Specialist Report for inclusion in DBAR no later than 07 September 2020 and updated version based on EAP and applicant review no later than 11 September 2020;
- 1 x Final Specialist Report for inclusion in FBAR (should updates and/or revisions be required);

- A copy of the Specialist Declaration of Interest (DoI) form, containing original signatures. This
 form will be provided to the specialists. Please note that the undertaking / affirmation under
 oath section of the report must be signed by a Commissioner of Oaths; and
- All data relating to the studies, such as shape files, photos and maps (see Section 7 below).

8 GENERAL SUBMISSION REQUIREMENTS

Please ensure that your specialist report includes the following:

- A detailed description of the study's methodology; indication of the locations and descriptions of the development footprint, and all other associated infrastructures that they have assessed and are recommending for authorisations;
- Provide a detailed description of all limitations to the studies. All specialist studies must be conducted in the correct season and providing that as a limitation will not be allowed;
- All specialist studies must be final, and provide detailed / practical mitigation measures for the
 preferred alternative and recommendations, and must not recommend further studies to be
 completed post EA;
- Should a specialist recommend specific mitigation measures, these must be clearly indicated;
- Regarding cumulative impacts:
 - Clearly defined cumulative impacts and where possible the size of the identified impact must be quantified and indicated, i.e. hectares of cumulatively transformed land.
 - A detailed process flow to indicate how the specialist's recommendations, mitigation measures and conclusions from the various similar developments in the area were taken into consideration in the assessment of cumulative impacts and when the conclusion and mitigation measures were drafted for this project.
 - Identified cumulative impacts associated with the proposed development must be rated with the significance rating methodology used in the process.
 - The significance rating must also inform the need and desirability of the proposed development.
 - A cumulative impact environmental statement on whether the proposed development must proceed.
- The report must be in line with the DEA Screening Tool Specialist Theme Protocols (As gazetted 20 March 2020) if they apply. If no specific assessment protocol has been prescribed, the required level of assessment must be based on the findings of the Initial Site Sensitivity Verification and must comply with Appendix 6 of the Environmental Impact Assessment Regulations promulgated under sections 24(5) and 44 of the National Environmental Management Act, 1998 (Act No. 107 of 1998) (The Act), where a specialist assessment is required.
- A table at the beginning of your report cross referencing how the requirements for specialist according to Appendix 6 of the EIA Regulations, 2014 (as amended) has been adhered to. An MS Word version will be provided;
- A thorough overview of all applicable legislation, policies, guidelines. etc.;

- Identification of sensitive and/or "no-go" areas to be avoided;
- Please note that the Department considers a "no-go" area, as an area where no development of any infrastructure is allowed; therefore, no development of associated infrastructure is allowed in the "no-go" areas;
- Should the specialist definition of "no-go" area differ from the Departments definition; this must be clearly indicated. The specialist must also indicate the "no-go" area's buffer if applicable;
- Recommend mitigation measures in order to minimise the impact of the proposed development;
- Provide implications of specialist findings for the proposed development (e.g. permits, licenses etc.):
- Specify if any further assessment will be required;
- Include an Impact Statement, concluding whether any fatal flaws have been identified and ultimately whether the proposed development can be authorised or not (i.e. whether EA should be granted / issued or not); and
- A copy of the Specialist Declaration of Interest (DoI) form, containing original signatures, must be
 appended to all Draft and Final Reports. This form will be provided to the specialists. Please note
 that the undertaking / affirmation under oath section of the report must be signed by a
 Commissioner of Oaths.

9 DEADLINES AND REPORT SUBMISSION

- Draft Specialist Report for inclusion in DBAR no later than 07 September 2020 and updated version based on EAP and applicant review no later than 11 September 2020.
- Any changes arising based on stakeholder engagement no later than 16 October 2020

10 REPORT / DATA FORMATS

- All specialist reports must be provided in MS Word format;
- Where maps have been inserted into the report, SiVEST will require a separate map set in PDF format for inclusion in our submission;
- Where figures and/or photos have been inserted into the report, SiVEST will require the original graphic in .jpg format for inclusion in our submission; and
- Delineated areas of sensitivity must be provided in either ESRI shape file format or Google Earth KML format. Sensitivity classes must be included in the attribute tables with a clear indication of which areas are "No-Go" areas.

11 SPECIALIST SPECIFIC ISSUES

Soils and Agricultural Potential

Describe the existing environment in terms of soils, geology, land-use and agricultural potential.
 Significant soils and agricultural features or disturbances should be identified, as well as sensitive features and receptors within the project area. The description must include surrounding agricultural land uses and activities, to convey the local agricultural context;

- Describe and map soil types (soil forms), soil characteristics (soil depth, soil colour, limiting factors, and clay content of the top and sub soil layers), and degradation and erodibility;
- of soils etc. to the extent necessary to inform this assessment;
- Varying sensitivities of the soils and agricultural potential must be mapped and highlighted;
- The assessment is to be based on existing information, and professional experience and field work conducted by the specialist, as considered necessary and in accordance with relevant legislated requirements;
- Identify and assess the potential impacts of the proposed development on loss of agricultural land, soils and agriculture, including impacts of associated infrastructure, such as the buildings, fencing etc. and provide relevant mitigation measures to include in the environmental management plan;
- Identify any protocols, legal and permit requirements relating to soil and agricultural potential impacts that are relevant to this project and the implications thereof;
- Map sensitivity of the site and clearly show no-go areas i.e. existing irrigated fields/ cultivated lands; and
- The report needs to fulfil the terms of reference for an agricultural study as set out in the National
 Department of Agriculture's document, Regulations for the evaluation and review of applications
 pertaining to renewable energy on agricultural land, dated September 2011, with an appropriate
 level of detail for the agricultural suitability and soil variation on site (which may therefore be less
 than the standardised level of detail stipulated in the above regulations).



PROPOSED DEVELOPMENT OF THE 9.9MW LEEUWBOSCH 2 SOLAR PHOTOVOLTAIC (PV) PLANT AND ASSOCIATED INFRASTRUCTURE NEAR LEEUDORINGSTAD IN THE NORTH WEST PROVINCE, MAQUASSI HILLS LOCAL MUNICIPALITY IN THE DR KENNETH KAUNDA DISTRICT MUNICIPALITY

TERMS OF REFERENCE (ToR) FOR SPECIALIST STUDIES

12 INTRODUCTION

The purpose of the Terms of Reference (ToR) is to provide the specialist team with a consistent approach to the specialist studies that are required as part of the Basic Assessment (BA) process being conducted in respect of the proposed solar photovoltaic (PV) plant development. This will enable comparison of environmental impacts, efficient review, and collation of the specialist studies into the BA report, in accordance with the latest requirements of the EIA Regulations, 2014 (as amended).

13 PROCESS

In terms of the Environmental Impact Assessment (EIA) Regulations, which were published on 04 December 2014 and amended on 07 April 2017 [promulgated in Government Gazette 40772 and Government Notice (GN) R326, R327, R325 and R324 on 7 April 2017], various aspects of the proposed development are considered listed activities under GNR 327 and GNR 324 (this project is considered a BA process due to energy capacity thresholds of under 20MW and vegetation clearance thresholds of under 20ha), which may have an impact on the environment and therefore require authorisation from the provincial competent authority, namely the North West Department of Economic Development, Environment, Conservation and Tourism (NW DEDECT), prior to the commencement of such activities.

14 PROJECT DESCRIPTION

14.1 Project history

The original BA process for the proposed Leeuwbosch PV Generation (Pty) Ltd (hereafter referred to as "Leeuwbosch PV Generation") solar photovoltaic (PV) plant was initiated in August 2016. All specialist studies were undertaken and subsequently all site sensitivities were identified. The specialist studies and draft basic assessment reports (DBARs) were completed and released for 30-day public review. The BA was however put out on hold prior to submitting the final basic assessment reports (FBARs) to the Department of Environmental Affairs (DEA). In February 2017, the proposed capacity and layout of the solar PV plant was amended, and a new connection point and associated power line corridors (part of separate respective BA processes) were assessed. However, the project was put on hold prior to submitting the application forms to the DEA or commencing with the legislated public participation process. In August of 2020, Leeuwbosch PV Generation proposed an additional 9.9MW PV plant on the Leeuwbosch site (now referred to as the Leeuwbosch 1 Solar PV Plant and Leeuwbosch 2 Solar PV Plant) outside of all site sensitivities that were identified in 2016, and as such specialist studies have been commissioned to assess and verify the now two (2) solar PV plants under the new Gazetted specialist protocols⁴.

14.2 Project location

Leeuwbosch PV Generation is proposing to construct a solar PV plant and associated infrastructure approximately 6km north-east of the town of Leeudoringstad in the Maquassi Hills Local Municipality, which falls within the Dr Kenneth Kaunda District Municipality in the North West Province of South Africa (hereafter referred to as the "proposed development") (Department Ref No.: To be Allocated). The proposed development will have a total maximum generation capacity of up to approximately 9.9 megawatt (MW) and will be referred to as the Leeuwbosch 2 Solar PV Plant. SiVEST Environmental Division (hereafter referred to as "SiVEST") has subsequently been appointed as the independent Environmental Assessment Practitioner (EAP) to undertake the Basic Assessment (BA) process for the proposed construction of the 9.9MW Leeuwbosch 2 Solar PV Plant and associated infrastructure. The overall objective of the solar PV plants is to generate electricity (by capturing solar energy) to feed into the national electricity grid and "wheel" the power to customers based on a power purchase agreement.

⁴ GOVERNMENT GAZETTE No. 43110, PROCEDURES FOR THE ASSESSMENT AND MINIMUM CRITERIA FOR REPORTING ON IDENTIFIED ENVIRONMENTAL THEMES IN TERMS OF SECTIONS 24(5)(a) AND (h) AND 44 OF THE NATIONAL ENVIRONMENTAL MANAGEMENT ACT, 1998, WHEN APPLYING FOR ENVIRONMENTAL AUTHORISATION, 20 MARCH 2020.

In terms of sections 24(5)(a), (h) and 44 of the National Environmental Management Act, 1998, prescribe general requirements for undertaking site sensitivity verification and for protocols for the assessment and minimum report content requirements of environmental impacts for environmental themes for activities requiring environmental authorisation, as contained in the Schedule hereto. When the requirements of a protocol apply, the requirements of Appendix 6 of the Environmental Impact Assessment Regulations, as amended, (EIA Regulations), promulgated under sections 24(5) and 44 of the National Environmental Management Act, 1998 (Act No. 107 of 1998), are replaced by these requirements. Each protocol applies exclusively to the environmental theme identified within its scope. Multiple themes may apply to a single application for environmental authorisation, and assessments for these

Additionally, an agreement is in place to sell the energy to PowerX, who hold a National Energy Regulator of South Africa (NERSA)-issued electricity trading license which allows them to purchase energy generated from clean and renewable resources and sell it to its customers.

The proposed solar PV plant will be located on the following property:

Portion 37 of the Farm Leeuwbosch No. 44.

The above-mentioned property is approximately 124.691 hectares (ha) in extent. The proposed solar PV plant and associated infrastructure assessed as part of this BA will however only cover a portion of the application site.

The proposed development is located directly west of the Harvard Substation, where the current supply of electricity for the local areas and businesses is extracted from.

14.3 Solar PV Energy Facility Components

The key components to be constructed are listed below:

- Solar PV field (arrays) comprising multiple PV modules.
- PV panel mountings. PV panels will be single axis tracking mounting, and the modules will be either crystalline silicon or thin film technology.
- Each PV module will be approximately 2.5m long and 1.2m wide and mounted on supporting structures above ground. The final design details will become available during the detailed design phase of the proposed development, prior to the start of construction.
- The foundations will most likely be either concrete or rammed piles. The final foundation design will be determined at the detailed design phase of the proposed development.

In addition, related infrastruture required are:

- Underground cabling (≈0.8m × 0.6 wide);
- Permanent Guard House (≈876m²);
- Temporary building zone (≈2994m²);
- Switching Substation (≈2000m²);
- Internal gravel roads (≈3.5m width);
- Upgrade to existing roads; and
- Site fencing (≈2.1m high).

Once fully developed, the intention is to generate electricity (by capturing solar energy) to feed into the national electricity grid and "wheel" the power to customers based on a power purchase agreement. Additionally, an agreement is in place to sell the energy to PowerX, who hold a NERSA-issued electricity trading license which allows them to purchase energy generated from clean and renewable resources and sell it to its customers.

themes must be undertaken in accordance with the relevant protocol, or where no specific protocol has been prescribed, in accordance with the requirements of the EIA Regulations.

The construction phase will be between 12 and 24 months and the operational lifespan will be approximately 20 years, depending on the length of the power purchase agreement with the relevant off taker.

15 BA ALTERNATIVES

15.1 Location alternatives

No site alternatives for this proposed development are being considered as the placement of solar PV installations is dependent on several factors, all of which are favourable at the proposed site location. This included land availability and topography, environmental sensitivities, distance to the national grid, solar resource site accessibility and current land use.

15.2 Technology alternatives

No other activity / technology alternatives are being considered. Renewable energy development in South Africa is highly desirable from a social, environmental and development point of view. Based on the flat terrain, the climatic conditions and current land use being agricultural, it was determined that the proposed site would be best-suited for a solar PV plant, instead of any other type of renewable energy technology. It is generally preferred to install wind energy facilities (WEFs) on elevated ground. In addition, concentrated solar power (CSP) installations are not feasible because they have a high water requirement, and the project site is located in a relatively arid area. There is also not enough rainfall in the area to justify a hydro-electric plant. Therefore, the only feasible technology alternative on this site is solar PV and as such this is the only technology alternative being considered.

15.3 Layout alternatives

Design and layout alternatives were considered and assessed as part of a previous BA process that was never completed, and as such the PV development area, Switching Substation, Guard house and Temporary Building Zone (and all other associated infrastructure) have been placed to avoid site sensitivities identified as part of a previous BA process as well as the current BA process. Specialist studies were originally undertaken in 2016 and all current layouts and/or positions being proposed were selected based on the environmental sensitivities identified as part of these studies in 2016. All specialist studies which were undertaken in 2016 were however updated in 2020 (including ground-truthing, where required) to focus on the impacts of the layout being proposed as part of the current project. The results of the updated specialist assessments have informed the layout being proposed as part of the current BA process. The proposed layout has therefore been informed by the identified environmental sensitive and/or "no-go" areas.

As such, no layout alternatives are being considered and assessed as part of the current BA process.

15.4 The operational aspects of the activity

No operational alternatives were assessed in the BA, as none are available for solar PV installations.

15.5 "No-go" alternative

The "no-go" alternative is the option of not fulfilling the proposed project. This alternative would result in no environmental impacts from the proposed project on the site or surrounding local area. It provides the baseline against which other alternatives are compared and will be considered throughout the report. Implementing the "no-go" option would entail no development.

The "no-go" option is a feasible option; however, this would prevent the Leeuwbosch 2 Solar PV Plant Plant from contributing to the environmental, social and economic benefits associated with the development of the renewables sector.

16 SPECIALIST REPORT REQUIREMENTS

The specialist assessments should include the following sections:

16.1 Project Description

The specialist report must include the project description as provided above.

16.2 Terms of Reference (ToR)

The specialist report must include an explanation of the Terms of Reference (ToR) applicable to the specialist study. In addition, a table must be provided at the beginning of the specialist report listing the requirements for specialist reports in accordance with Appendix 6 of the EIA Regulations, 2014 (as amended) and cross referencing these requirements with the relevant sections in the report. An MS Word version of this table will be provided by SiVEST.

16.3 Legal Requirements and Guidelines

The specialist report must include a thorough overview of all applicable best practice guidelines, relevant legislation and authority requirements.

16.4 Methodology

The report must include a description of the methodology applied in carrying out the specialist assessment.

16.5 Specialist Findings / Identification of Impacts

The report must present the findings of the specialist studies and explain the implications of these findings for the proposed development (e.g. permits, licenses etc.). This section of the report should also identify any sensitive and/or 'no-go' areas on the development site which should be avoided.

The reports should be accompanied with spatial datasets (shapefiles, KML) and accompanying text documents if required.

16.6 Impact Rating Methodology

The impacts of the proposed solar PV plant (during the Construction, Operation and Decommissioning phases) are to be assessed and rated according to the methodology developed by SiVEST. Specialists will be required to make use of the impact rating matrix provided (in Excel format) for this purpose. Please note that the significance of Cumulative Impacts should also be rated in this section. Both the methodology and the rating matrix will be provided by SiVEST.

Please be advised that this section must include mitigation measures aimed at minimising the impact of the proposed development.

16.7 Input to The Environmental Management Program (EMPr)

The report must include a description of the key monitoring recommendations for each applicable mitigation measure identified for each phase of the proposed development for inclusion in the Environmental Management Program (EMPr) or Environmental Authorisation (EA).

Please make use the Impact Rating Table (in Excel format) provided for each of the phases (i.e. Design, Construction, Operation and Decommissioning).

16.8 Cumulative Impact Assessment

Cumulative impact assessments must be undertaken for the proposed solar PV plant in order to determine the cumulative impact that will materialise should other Renewable Energy Facilities (REFs) and large-scale industrial developments be constructed within 50km of the proposed development.

The cumulative impact assessment must contain the following:

- A cumulative environmental impact statement noting whether the overall impact is acceptable; and
- A review of the specialist reports undertaken for other REFs and an indication of how the recommendations, mitigation measures and conclusion of the studies have been considered.

In order to assist the specialists in this regard, SiVEST will provide the following documentation / data:

- A summary table listing all REFs identified within 50km of the proposed solar PV plant;
- A map showing the location of the identified REFs;
- KML files; and

Relevant EIA / BA reports that could be obtained.

The list of renewable energy facilities that must be assessed as part of the cumulative impact will be provided.

16.9 "No Go" Alternative

Consideration must be given to the "no-go" option in the BA process. The "no-go" option assumes that the site remains in its current state, i.e. there is no construction of a Solar PV Plant and associated infrastructure in the proposed project area and the status quo would proceed.

16.10 Comparative Assessment of Alternatives

As mentioned, layout alternatives, which subsequently informed the area for the potential erection of PV panels for the proposed solar PV plant, were identified and comparatively assessed as part of the BA process undertaken in 2016. Specialist studies were originally undertaken in 2016 and all current layouts and/or positions being proposed were selected based on the environmental sensitivities identified as part of these studies in 2016. All specialist studies which were undertaken in 2016 were updated in 2020 (including ground-truthing, where required) to focus on the impacts of the layout being proposed as part of the current project. The results of the updated specialist assessments have informed the layout being proposed as part of the current BA process.

As the positions of the proposed PV development area, Switching Substation, Guard house and Temporary Building Zone (as well as all other associated infrastructure) have already been determined taking the identified environmental sensitive and/or "no-go" areas into consideration, no layout alternatives need to be considered and assessed as part of the current BA process.

16.11 Conclusion / Impact Statement

The conclusion section of the specialist reports <u>must include</u> an **Impact Statement**, indicating whether any fatal flaws have been identified and ultimately whether the proposed development can be authorised or not (i.e. whether EA should be granted / issued or not).

16.12 Executive Summary

Specialists must provide an Executive Summary which summarises the findings of their report to allow for easy inclusion in the BA reports.

17 DELIVERABLES

All specialists will need to submit the following deliverables:

- 1 x Draft Specialist Report for inclusion in DBAR no later than 07 September 2020 and updated version based on EAP and applicant review no later than 11 September 2020;
- 1 x Final Specialist Report for inclusion in FBAR (should updates and/or revisions be required);
- A copy of the Specialist Declaration of Interest (DoI) form, containing original signatures. This
 form will be provided to the specialists. Please note that the undertaking / affirmation under
 oath section of the report must be signed by a Commissioner of Oaths; and
- All data relating to the studies, such as shape files, photos and maps (see Section 7 below).

18 GENERAL SUBMISSION REQUIREMENTS

Please ensure that your specialist report includes the following:

- A detailed description of the study's methodology; indication of the locations and descriptions of the development footprint, and all other associated infrastructures that they have assessed and are recommending for authorisations;
- Provide a detailed description of all limitations to the studies. All specialist studies must be conducted in the correct season and providing that as a limitation will not be allowed;
- All specialist studies must be final, and provide detailed / practical mitigation measures for the preferred alternative and recommendations, and must not recommend further studies to be completed post EA;
- Should a specialist recommend specific mitigation measures, these must be clearly indicated;
- Regarding cumulative impacts:
 - Clearly defined cumulative impacts and where possible the size of the identified impact must be quantified and indicated, i.e. hectares of cumulatively transformed land.
 - A detailed process flow to indicate how the specialist's recommendations, mitigation measures and conclusions from the various similar developments in the area were taken into consideration in the assessment of cumulative impacts and when the conclusion and mitigation measures were drafted for this project.
 - Identified cumulative impacts associated with the proposed development must be rated with the significance rating methodology used in the process.
 - The significance rating must also inform the need and desirability of the proposed development.
 - A cumulative impact environmental statement on whether the proposed development must proceed.
- The report must be in line with the DEA Screening Tool Specialist Theme Protocols (As gazetted 20 March 2020) if they apply. If no specific assessment protocol has been prescribed, the required level of assessment must be based on the findings of the Initial Site Sensitivity Verification and must comply with Appendix 6 of the Environmental Impact Assessment Regulations promulgated under sections 24(5) and 44 of the National Environmental Management Act, 1998 (Act No. 107 of 1998) (The Act), where a specialist assessment is required.

- A table at the beginning of your report cross referencing how the requirements for specialist according to Appendix 6 of the EIA Regulations, 2014 (as amended) has been adhered to. An MS Word version will be provided;
- A thorough overview of all applicable legislation, policies, guidelines. etc.;
- Identification of sensitive and/or "no-go" areas to be avoided;
- Please note that the Department considers a "no-go" area, as an area where no development of any infrastructure is allowed; therefore, no development of associated infrastructure is allowed in the "no-go" areas;
- Should the specialist definition of "no-go" area differ from the Departments definition; this must be clearly indicated. The specialist must also indicate the "no-go" area's buffer if applicable;
- Recommend mitigation measures in order to minimise the impact of the proposed development;
- Provide implications of specialist findings for the proposed development (e.g. permits, licenses etc.);
- Specify if any further assessment will be required;
- Include an Impact Statement, concluding whether any fatal flaws have been identified and ultimately whether the proposed development can be authorised or not (i.e. whether EA should be granted / issued or not); and
- A copy of the Specialist Declaration of Interest (DoI) form, containing original signatures, must be
 appended to all Draft and Final Reports. This form will be provided to the specialists. Please note
 that the undertaking / affirmation under oath section of the report must be signed by a
 Commissioner of Oaths.

19 DEADLINES AND REPORT SUBMISSION

- Draft Specialist Report for inclusion in DBAR no later than 07 September 2020 and updated version based on EAP and applicant review no later than 11 September 2020.
- Any changes arising based on stakeholder engagement no later than 16 October 2020

20 REPORT / DATA FORMATS

- All specialist reports must be provided in MS Word format;
- Where maps have been inserted into the report, SiVEST will require a separate map set in PDF format for inclusion in our submission;
- Where figures and/or photos have been inserted into the report, SiVEST will require the original graphic in .jpg format for inclusion in our submission; and
- Delineated areas of sensitivity must be provided in either ESRI shape file format or Google Earth KML format. Sensitivity classes must be included in the attribute tables with a clear indication of which areas are "No-Go" areas.

21 SPECIALIST SPECIFIC ISSUES

Soils and Agricultural Potential

- Describe the existing environment in terms of soils, geology, land-use and agricultural potential.
 Significant soils and agricultural features or disturbances should be identified, as well as sensitive features and receptors within the project area. The description must include surrounding agricultural land uses and activities, to convey the local agricultural context;
- Describe and map soil types (soil forms), soil characteristics (soil depth, soil colour, limiting factors, and clay content of the top and sub soil layers), and degradation and erodibility;
- of soils etc. to the extent necessary to inform this assessment;
- Varying sensitivities of the soils and agricultural potential must be mapped and highlighted;
- The assessment is to be based on existing information, and professional experience and field work conducted by the specialist, as considered necessary and in accordance with relevant legislated requirements;
- Identify and assess the potential impacts of the proposed development on loss of agricultural land, soils and agriculture, including impacts of associated infrastructure, such as the buildings, fencing etc. and provide relevant mitigation measures to include in the environmental management plan;
- Identify any protocols, legal and permit requirements relating to soil and agricultural potential impacts that are relevant to this project and the implications thereof;
- Map sensitivity of the site and clearly show no-go areas i.e. existing irrigated fields/ cultivated lands; and
- The report needs to fulfil the terms of reference for an agricultural study as set out in the National Department of Agriculture's document, Regulations for the evaluation and review of applications pertaining to renewable energy on agricultural land, dated September 2011, with an appropriate level of detail for the agricultural suitability and soil variation on site (which may therefore be less than the standardised level of detail stipulated in the above regulations).