Proposed Rehabilitation of a Section of the Existing Road D684, and the Proposed Construction of a New Access Road to Link the R104 and the D684, Near the Sikhululiwe Village, situated 28 km east of Middelburg in the Mpumalanga Province

Steve Tshwete Local Municipality, Nkangala District Municipality, Mpumalanga Province.

Farm: Road Reserve and Portion 7 Springboklaagte 416-JS

Fourie, H. Dr heidicindy@yahoo.com

012 322 7632/079 940 6048

## Palaeontological Impact Assessment: Phase 1 Field Study

Facilitated by: JG Afrika (Pty) Ltd

P.O. Box 1109, Sunninghill, 2157

Tel: 011 231 2200

2021/07/09

Ref: Pending

Plant fossil - Irrigasie Formation



### B. Executive summary

<u>Outline of the development project</u>: JG Afrika (Pty) Ltd has facilitated the appointment of Dr H. Fourie, a palaeontologist, to undertake a Palaeontological Impact Assessment (PIA), Phase 1: Field Study of the suitability of the Proposed Rehabilitation of a Section of the Existing Road D684, and the Proposed Construction of a New Access Road to Link the R104 and the D684, Near the Sikhululiwe Village, situated 28 km east of Middelburg in the Mpumalanga Province in the Steve Tshwete Local Municipality, Nkangala District Municipality on the existing Road Reserve and on Farm Portion 7 Springboklaagte 416-JS.

Mafube Coal on behalf of the Mpumalanga Department: Public Works, Roads and Transport proposes to rehabilitate a section of the D684 road and construct a new access road to link the D684 road to the R104 Road.

The Project includes one locality Option (see Figure 2):

Option 1: A rectangular area outlined in red situated approximately 31.6 km west of Middelburg and approximately 38.2 km south-west of Belfast. The new access road will cross the Transnet Railway line. The approximate length of the road is approximately 3,431.17 km (8,69 ha) in total.

### Legal requirements:-

The National Heritage Resources Act (Act No. 25 of 1999) (NHRA) requires that all heritage resources, that is, all places or objects of aesthetic, architectural, historical, scientific, social, spiritual, linguistic or technological value or significance are protected. The Republic of South Africa (RSA) has a remarkably rich fossil record that stretches back in time for some 3.5 billion years and must be protected for its scientific value. Fossil heritage of national and international significance is found within all provinces of the RSA. South Africa's unique and non-renewable palaeontological heritage is protected in terms of the National Heritage Resources Act. According to this act, palaeontological resources may not be excavated, damaged, destroyed or otherwise impacted by any development without prior assessment and without a permit from the relevant heritage resources authority.

The main aim of the assessment process is to document resources in the development area and identify both the negative and positive impacts that the development brings to the receiving environment. The PIA therefore identifies palaeontological resources in the area to be developed and makes recommendations for protection or mitigation of these resources.

"palaeontological" means any fossilised remains or fossil trace of animals or plants which lived in the geological past, other than fossil fuels or fossiliferous rock intended for industrial use, and any site which contains such fossilised remains or traces.

For this study, resources such as geological maps, scientific literature, institutional fossil collections, satellite images, aerial maps and topographical maps were used. It provides an assessment of the observed or inferred palaeontological heritage within the study area, with recommendations (if any) for further specialist palaeontological input where this is considered necessary.

A Palaeontological Impact Assessment is generally warranted where rock units of LOW to VERY HIGH palaeontological sensitivity are concerned, levels of bedrock exposure within the study area are adequate; large scale projects with high potential heritage impact are planned; and where the distribution and nature of fossil remains in the proposed area is unknown. The specialist will inform whether further monitoring and mitigation are necessary.

Types and ranges of heritage resources as outlined in Section 3 of the National Heritage Resources Act (Act No.25 of 1999):

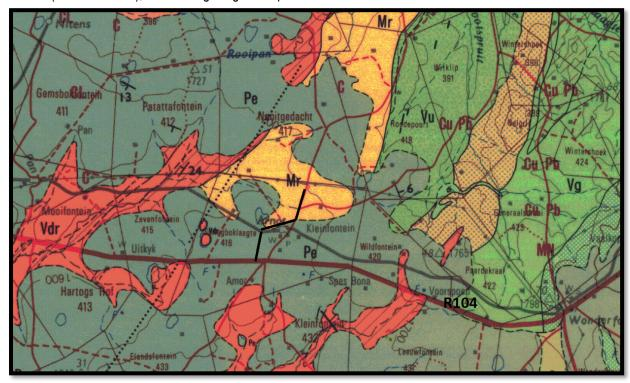
(i) (i) objects recovered from the soil or waters of South Africa, including archaeological and palaeontological objects and material, meteorites and rare geological specimens.

This report adheres to the guidelines of Section 38 (1) of the National Heritage Resources Act (Act No. 25 of 1999). Subject to the provisions of subsections (7), (8) and (9), any person who intends to undertake a development categorised as (a) the construction of a road, wall, power line, pipeline, canal or other similar form of linear development or barrier exceeding 300 m in length; (b) the construction of a bridge or similar structure exceeding 50 m in length; (c) any development or other activity which will change the character of a site (see Section 38); (d) the re-zoning of a site exceeding 10 000 m² (1 ha) in extent; (e) or any other category of development provided for in regulations by SAHRA or a PHRA authority.

This report (1c) aims to provide comment and recommendations on the potential impacts that the proposed development could have on the fossil heritage of the area and to state if any mitigation or conservation measures are necessary.

### Outline of the geology and the palaeontology:

The geology was obtained from map 1:100 000, Geology of the Republic of South Africa (Visser 1984) and 2528 Pretoria (Walraven 1978), 1:250 000 geological maps.



**Figure:** The geology of the development area (See Section F).

Legend to Figure and short explanation.

Pe – Sandstone, shale and grit with coal and oil-shale beds (grey). Vryheid Formation, Ecca Group, Karoo Supergroup. Permian.

Mr – Granophyre, pseudogranophyre (orange). Rashoop Granophyre Suite, Bushveld Complex. Mokolian.

- ..... (black) Lineament (Possible dyke).
- --f— Fault.
- $\pm 10^{\circ}$  Strike and dip.
- – Approximate position of application.

The <u>Vryheid Formation</u> is named after the type area of Vryheid-Volksrust. In the north-eastern part of the basin the Vryheid Formation thins and eventually wedges out towards the south, southwest and west with increasing distance from its source area to the east and northeast (Johnson 2009). The Vryheid Formation consists essentially of sandstone, shale, and subordinate coal beds, and has a maximum total thickness of 500 m. It forms part of the Middle Ecca (Kent 1980). This formation has the largest coal reserves in South Africa. The pro-delta sediments are characterised by trace and plants fossils (Snyman 1996).

The <u>Rashoop Granophyre Suite</u> is characterised by sills that occurs throughout the Bushveld Complex. Three formal units are part of the Rashoop Granophyre Suite, namely Stavoren granophyre, Rooikop granophyreporphyri and Zwartbank pseudogranophyre (Kent 1980, Visser 1989). The Stavoren granophyre occurs in the central, western, southern, and eastern part of the basin and is by far the largest and hence the oldest. Sills of the Rooikop granophyreporhyri occurs as intrusion in the Loskop Formation and Rooiberg Group. The Zwartbank pseudogranophyre is present north-east of Rustenburg and north-west of Mokopani. An age for this Suite is estimated at 2,090 ± 40 ma. (Visser 1989). There is a presence of mining past and present.

Palaeontology – Fossils in South Africa mainly occur in rocks of sedimentary nature and not in rocks from igneous or metamorphic nature. Therefore, if there is the presence of Karoo Supergroup strata the palaeontological sensitivity can generally be **LOW** to **VERY HIGH**, and here locally **VERY HIGH** for the Vryheid Formation and **VERY LOW** for the Bushveld rocks (SG 2.2 SAHRA APMHOB, 2012).

The Ecca Group, <u>Vryheid Formation</u> (Pe) may contain fossils of diverse non-marine trace, *Glossopteris* flora, mesosaurid reptiles, palaeoniscid fish, marine invertebrates, insects, and crustaceans (Johnson 2009). *Glossopteris* trees rapidly colonised the large deltas along the northern margin of the Karoo Sea. Dead vegetation accumulated faster than it could decay, and thick accumulations of peat formed, which were ultimately converted to coal. It is only in the northern part of the Karoo Basin that the glossopterids and cordaitales, ferns, clubmosses and horsetails thrived (McCarthy and Rubidge 2005).

The Bushveld rocks do not contain fossils.

<u>Summary of findings (1d):</u> The Phase 1: Field Study was undertaken in June and July 2021 in the winter in dry and mild conditions during the official Covid-19 Level 3 and 4 lockdowns, and the following is reported:

*Field Observation:* This project is not large and the entire property is accessible, the Vryheid Formation and Bushveld Complex are present. A maize field is present where the new access road will be, the existing road is a gravel road. There are several areas with good sandstone and granophyre outcrops. No fossils were found as they are usually not present in the sandstone or granophyre. A cemetery is present.

The Project includes one locality Option (Figure 2) partly present on the Vryheid Formation in the south: Option 1: A rectangular area outlined in red situated approximately 31.6 km west of Middelburg and approximately 38.2 km south-west of Belfast. The new access road will cross the Transnet Railway line. The approximate length of the road is approximately 3,431.17 km (8,69 ha) in total.

Only one option was presented and accepted.

#### Recommendation:

The potential impact of the development on fossil heritage is **VERY HIGH** and therefore a field survey was necessary for this development (according to SAHRA protocol). A Phase 1 Palaeontological Impact Assessment: Field Study

was done. A Phase 2: Mitigation will be recommended if the Phase 1: Field Study finds fossils or if fossils are found during the development.

### Concerns/threats (1k,l,m) to be added to EMPr:

- 1. Threats are earth moving equipment/machinery (for example haul trucks, front end loaders, excavators, graders, dozers) during construction, the sealing-in, disturbance, damage or destruction of the fossils by development, vehicle traffic, and human disturbance.
- 2. Special care must be taken during the digging, drilling, blasting and excavating of foundations, trenches, channels and footings and removal of overburden not to intrude fossiliferous layers.

### The recommendations are (1g):

- 1. Mitigation will be needed if fossils are found during the construction.
- 2. No consultation with parties was necessary. The Environmental Control Officer must familiarise him- or herself with the formations present and its fossils.
- 3. The development may go ahead with caution.
- 4. The ECO must survey for fossils before and or after clearing, blasting, drilling or excavating.
- 5. The EMPr already covers the conservation of heritage and palaeontological material that may be exposed during construction activities. For a chance fossil find, the protocol is to immediately cease all construction activities, construct a 30 m no-go barrier, and contact SAHRA for further investigation.

<u>Stakeholders</u>: Developer – Mpumalanga Department: Public Works, Roads and Transport. .

Environmental – JG Afrika, P.O. Box 1109, Sunninghil, 2157. Tel. 011 231 2200.

Landowner – Mafube Coal Mining (Pty) Ltd.

### C. Table of Contents

A. Title page	1
B. Executive Summary	2
C. Table of Contents	5
D. Background Information on the project	5
E. Description of the Property or Affected Environment	8
F. Description of the Geological Setting	9
G. Background to Palaeontology of the area	16
H. Description of the Methodology	17
Description of significant fossil occurrences	19
J. Recommendation	19
K. Conclusions	20
L. Bibliography	20
Declaration	21
Appendix 1: Examples of Vryheid Formation fossils	23
Appendix 2: Protocol for finds and Management plan	23
Appendix 3: Table	26
Appendix 4: Impact Statement	27

# D. Background information on the project

## Report

This report is part of the environmental impact assessment process under the National Environmental Management Act, as amended (Act No. 107 of 1998) (NEMA) and includes Appendix 6 (GN R326 of 7 April 2017) of the

Environmental Impact Assessment Regulations (see Appendix 2). It also is in compliance with The Minimum Standards for Palaeontological Components of Heritage Impact Assessment Reports, SAHRA, APMHOB, Guidelines 2012, Pg 1-15 (2).

### Outline of development

This report discusses and aims to provide the developer with information regarding the location of palaeontological material that will be impacted by the development. In the pre-construction phase it is necessary for the developer to apply for the relevant permit from the South African Heritage Resources Agency (SAHRA / PHRA).

Mafube Coal on behalf of the Mpumalanga Department: Public Works, Roads and Transport proposes to rehabilitate a section of the D684 road and construct a new access road to link the D684 road to the R104 Road.

It is the intention of Mafube Coal on behalf of the Mpumalanga Department: Public Works, Roads and Transport to upgrade a section of the existing Provincial Road D684, and to construct a new access road to link the existing Provincial R104 and the D684, near the Sikhululiwe Village, situated approximately 31.6km east of Middelburg in the Mpumalanga Province.

The project is located in the Nkangala District Municipality, and the Steve Tshwete Local Municipality within Wards 7 and 9 and is situated approximately 31.6km west of Middelburg, and approximately 38.2km south-west of Belfast. The existing Provincial Road D684 runs to the east of the Mafube Mine and the Sikhululiwe Village, in a north-south direction. The D684 is a gravel road with a varying width (approximately 6m minimum), and a road reserve width of 25m. The D684 is linked to R104 via a gravel road approximately 1.8km long which runs adjacent to the railway line after the railway crossing before joining the R104.The R104 runs to the south of the Mafube Mine, in an east-west direction, and joins the N11 in Middelburg with the N4, to the south-west of Belfast.

The existing D684 provides access to the Sikhululiwe Village, which is situated to the south of the existing Mafube Mine operations. The proposed access road to link the D684 to the R104 is situated to the south west of the Village.

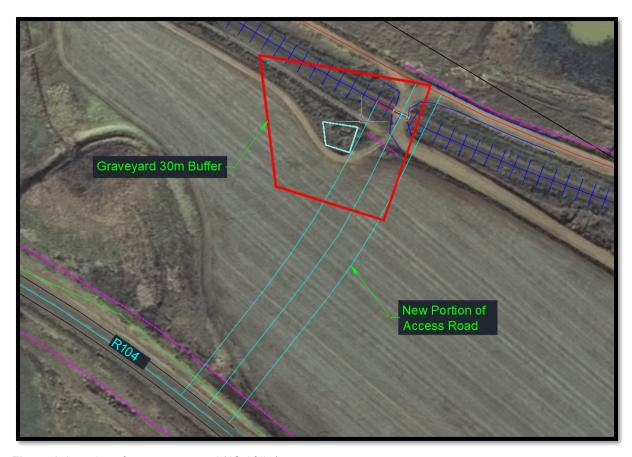


Figure 1: Location of new access road (JG Afrika).

### Rehabilitation of a Section of the existing D684

This project involves the rehabilitation of a 3.19 km section of the existing D684 gravel Road. The upgrade will involve the resurfacing of this section of the road. The road will consist of two 3.5m surfaced lanes with 1.5 m unsurfaced shoulders. A road reserve width of 30m will be applicable where space allows. The current road and road reserve width, as well as the alignment of the D684 will remain unchanged.

New minor culverts may be required along this section to be upgraded. No bridges will be constructed along this section.

#### **New Access Road**

The new proposed access road will be 0.21 km long and will link the R104 with the existing D684. The proposed new access road cross section will have 3.5 m wide surfaced lanes with 1.5 m unsurfaced gravel shoulders. The road reserve will be 30 m wide. This road will be a single carriageway with one lane in either direction.

### Related Infrastructure:

- Existing reserve of varying widths along existing property boundaries
- Will remain a single carriageway with one lane in either direction
- Culverts

The existing Provincial Road D684 is a gravel road, which is in a poor condition, especially in wet weather. Access to the Sikhululiwe Village is currently obtained via the D684, however, there is currently no direct access between the D684 and the R104. The existing D684 takes an indirect route to the Village. By upgrading the D684, a

surfaced road will be provided which will help with the accessibility to the Village during rainy weather. A more direct route is also proposed to decrease travel time to the village, with the establishment of a link between the existing R104 and the D684.

The Project includes one locality Option (see Figure 2):

Option 1: A rectangular area outlined in red situated approximately 31.6 km west of Middelburg and approximately 38.2 km south-west of Belfast. The new access road will cross the Transnet Railway line. The approximate length of the road is approximately 3,431.17 km (8,69 ha) in total.

Rezoning/ and or subdivision of land: Road reserve and Agriculture.

Name of Developer and Consultant: Mpumalanga Department: Public Works, Roads and Transport and JG Afrika (Pty) Ltd.

<u>Terms of reference:</u> Dr H. Fourie is a palaeontologist commissioned to do a palaeontological impact assessment: field study to ascertain if any palaeontological sensitive material is present in the development area. This study will advise on the impact on fossil heritage mitigation or conservation necessary, if any.

Short Curriculum vitae (1ai,aii): Dr Fourie obtained a Ph.D from the Bernard Price Institute for Palaeontological Research (now ESI), University of the Witwatersrand. Her undergraduate degree is in Geology and Zoology. She specialises in vertebrate morphology and function concentrating on the Therapsid Therocephalia. At present she is curator of a large fossil invertebrate collection, Therapsids, dinosaurs, amphibia, fish, reptiles, and plants at Ditsong: National Museum of Natural History. For the past 15 years she carried out field work in the North West, Western Cape, Northern Cape, Eastern Cape, Limpopo, Mpumalanga, Gauteng and Free State Provinces. Dr Fourie has been employed at the Ditsong: National Museum of Natural History in Pretoria (formerly Transvaal Museum) for 27 years.

<u>Legislative requirements:</u> South African Heritage Resources Agency (SAHRA) for issue of permits if necessary. National Heritage Resources Act (Act No. 25 of 1999). An electronic copy of this report must be supplied to SAHRA.

### E. Description of property or affected environment

### Location and depth:

The Proposed Rehabilitation of a Section of the Existing Road D684, and the Proposed Construction of a New Access Road to Link the R104 and the D684, Near the Sikhululiwe Village, situated 28 km east of Middelburg in the Mpumalanga Province in the Steve Tshwete Local Municipality, Nkangala District Municipality will be on the existing Road Reserve and Portion 7 Springboklaagte 416-JS.

The servitude width of the road is 30 m for the new access road and 25 m for the D684 road.

Depth is determined by the related infrastructure to be developed and the thickness of the formation in the development area as well as depth of the foundations, footings and channels to be developed. Details of the location and distribution of all significant fossil sites or key fossiliferous rock units are often difficult to determine due to thick topsoil, subsoil, overburden and alluvium. Depth of the overburden may vary a lot. Geological maps do not provide depth or superficial cover, it only provides mappable surface outcrops. The depth can be verified with test pit results or drill cores.



Figure 2: Google Earth image showing location (JG Afrika).

The site is underlain by the Karoo Supergroup Formation and the Bushveld Complex.

# F. Description of the Geological Setting

## Description of the rock units:

Large areas of the southern African continent are covered by the Karoo Supergroup (Figure 3). It covers older geological formations with an almost horizontal blanket. Several basins are present with the main basin in the central part of south Africa and several smaller basins towards Lebombo, Springbok Flats and Soutpansberg. An estimated age is 150 – 180 Ma. And a maximum thickness of 7000 m is reached in the south. Three formations overlie the Beaufort Group, they are the Molteno, Elliot and Clarens Formations. The Elliot Formation is also known as the Red Beds and the old Cave Sandstone is known as the Clarens Formation. At the top is the Drakensberg Basalt Formation with its pillow lavas, pyroclasts, etc. (Kent 1980, Snyman 1996). The Beaufort Group is underlain by the Ecca Group which lies on the Dwyka Group.

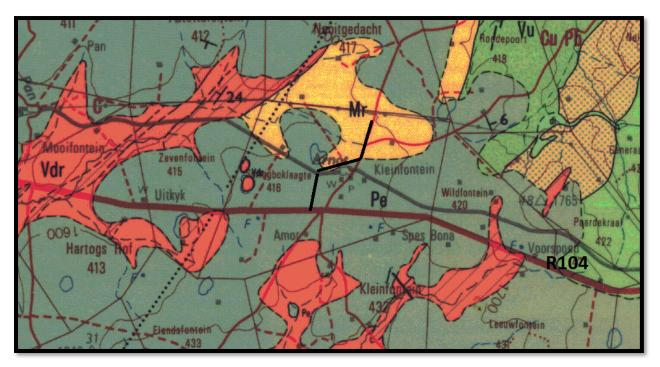


Figure 3: Geology of the development area (1h).

Legend to Figure and short explanation.

Pe – Sandstone, shale and grit with coal and oil-shale beds (grey). Vryheid Formation, Ecca Group, Karoo Supergroup. Permian.

Mr – Granophyre, pseudogranophyre (orange). Rashoop Granophyre Suite, Bushveld Complex. Mokolian.

- ..... (black) Lineament (Possible dyke).
- --f— Fault.
- + Horizontal bed.
- <sup>⊥</sup>10° Strike and dip.
- – Approximate position of development.

### Mining Activities on Figure:

C- Coal in the general area Cu – Copper Pb - Lead. Mining past and present has no influence on the project.

also being present in the north-east (Kent 1980, Johnson 2009).

The Ecca Group is early to mid-Permian (545-250 Ma) in age. Sediments of the Ecca group are lacustrine and marine to fluvio-deltaic (Snyman 1996). The Ecca group is known for its coal (mainly the Vryheid Formation) (five coal seams) and uranium. Coalfields formed due to the accumulation of plant material in shallow and large swampy deltas (see Appendix 1). The Ecca Group conformably overlies the Dwyka Group (Figure 4) and is conformably overlain by the Beaufort Group, Karoo Supergroup. It consists essentially of mudrock (shale), but sandstone-rich units occur towards the margins of the present main Karoo basin in the south, west and north-east, with coal seams

The <u>Vryheid Formation</u> (Figure 3) is named after the type area of Vryheid-Volksrust. In the north-eastern part of the basin the Vryheid Formation thins and eventually wedges out towards the south, southwest and west with increasing distance from its source area to the east and northeast (Johnson 2009). The Vryheid Formation consists essentially of sandstone, shale, and subordinate coal beds, and has a maximum total thickness of 500 m. It forms part of the Middle Ecca (Kent 1980). This formation has the largest coal reserves in South Africa. The pro-delta sediments are characterised by trace and plants fossils (Snyman 1996).

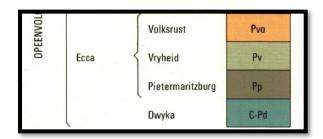


Figure 4: Lithostratigraphic column of the development area (Vryheid).

Coal has always been the main energy source in industrial South Africa. It is in Mpumalanga, south of the N4, that most of the coal-fired power stations are found. Eskom is by far the biggest electricity generator in Africa. Thick layers of coal just below the surface are suited to open-cast mining and where the overlying sediments are too thick, shallow underground mining. In 2003, coal was South Africa's third most valuable mineral commodity and is also used by Sasol for fuel- and chemicals-from-coal (Norman and Whitfield 2006). Grodner and Cairncross (2003) proposed a 3-D model of the Witbank Coalfield to allow easy evaluation of the sedimentary rocks, both through space and time. Through this, one can interpret the environmental conditions present at the time of deposition of the sediments. This can improve mine planning and mining techniques. The Vryheid Formation is underlain by the Dwyka Group and is gradually overlain by mudstones (and shale) and sandstones of the Volksrust Formation. The typical colours for the Vryheid Formation are grey and yellow for the sediments and black for the coal seam. The thickness of the grey shale can vary and this is interlayered with the also variable yellow sandstone and coal seams.

Ecca rocks are stable and lend themselves well to developments. It is only unstable in or directly above mining activities (Snyman 1996). The site itself is partly situated on the flat-lying Vryheid Formation, Ecca Group, Karoo Supergroup. Dolerite dykes occur throughout the Karoo Supergroup. Structural geological features such as dykes and faults can have a measurable influence on ground water flow and mass transport. The Vryheid Formation sediments may attain a thickness of 120 – 140 m. A typical profile includes soil and clay, sandstone and siltstone, shale, 2 upper seam, shale, 2 seam, sandstone, no 1 seam, shale and dolomite at the bottom. The typical colours for the Vryheid Formation are grey and yellow for the sediments and black for the coal seam. The thickness of the grey shale can vary and this is interlayered with the also variable yellow sandstone and coal seams.

The Bushveld Complex (surrounding area) is a massive body of igneous origin and it is intrusive in the Transvaal Supergroup (Kent, 1980). The Bushveld Complex extends over 440 km east-west, from Burgersfort to Nietverdiend; and for nearly 350 km north-south from Villa Nora to Bethal. It covers an area of 65 000 km² and is chrome and platinum rich (Visser, 1989). The age is Vaalian (2,100 – 1,920 Ma). The layered rocks of the Bushveld Complex are generally believed to be the result of crystals settling out of magma during slow cooling. The magmatic events petrogenetically related to and generally considered part of the whole magmatic evolution of the Complex are, the diabase sills and the Rooiberg Group. The Complex consists of three main units or suites of which the Rustenburg Layered Suite is one (Kent, 1980), the other two are the Rashoop Granophyre Suite (Mr) and Lebowa Granite Suite (Visser, 1989). The region will be covered by 'Bushveld' vegetation. The weathering product is known as 'black turf' (Kent, 1980; Visser, 1989). There is a presence of mining past and present with iron ore and the Merensky Reef. Magnesite mines provide magnesium carbonate for making heat-resistant bricks (Norman and Whitfield 2006). The Layered Suite, the source of an immense wealth of platinum, chrome and vanadium, comprises six quite distinct zones.

The <u>Rashoop Granophyre Suite</u> is characterised by sills that occurs throughout the Bushveld Complex. Three formal units are part of the Rashoop Granophyre Suite, namely Stavoren granophyre, Rooikop granophyreporphyri and Zwartbank pseudogranophyre (Kent 1980, Visser 1989). The Stavoren granophyre occurs in the central, western, southern, and eastern part of the basin and is by far the largest and hence the oldest. Sills of the Rooikop granophyreporhyri occurs as intrusion in the Loskop Formation and Rooiberg Group. The Zwartbank pseudogranophyre is present north-east of Rustenburg and north-west of Mokopani. An age for this Suite is estimated at 2,090 ± 40 ma. (Visser 1989). There is a presence of mining past and present.

*Field Observation:* This project is not large and the entire property is accessible, the Vryheid Formation and Bushveld Complex are present. A maize field is present where the new access road will be, the existing road is a gravel road. There are several areas with good sandstone and granophyre outcrops. No fossils were found as they are usually not present in the sandstone or granophyre. A cemetery is present (Figure 5 -11).



Figure 5: View towards entrance of village and road to the south.



Figure 6: Bushveld granophyre boulders on side of road travelling from village.



Figure 7: View of road towards railway line.



Figure 8: View of railway crossing.



Figure 9: The road crosses the maize field here towards the R104 Road.



Figure 10: Area also investigated if due to the cemetery the road moves to the east.




Figure 11: View of R104 Road where the new access road will join.

It is recommended to wait for the response from SAHRA on the Phase 1: Field Study (this report).

## G. Background to Palaeontology of the area

<u>Summary</u>: When rock units of moderate to very high palaeontological sensitivity are present within the development footprint, a desk top and or field scoping (survey) study by a professional palaeontologist is usually warranted. The main purpose of a field scoping (survey) study would be to identify any areas within the development footprint

where specialist palaeontological mitigation during the construction phase may be required (SG 2.2 SAHRA AMPHOB, 2012).

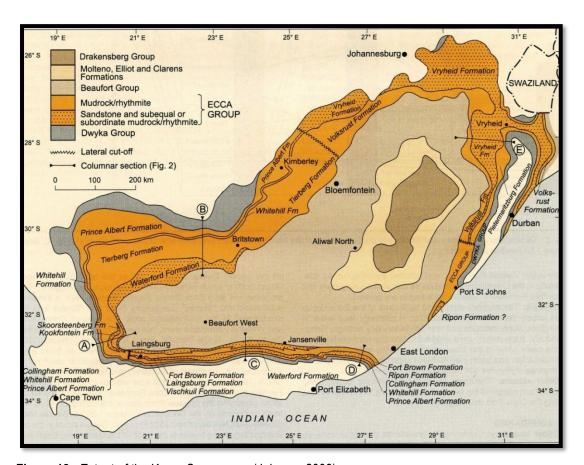


Figure 12: Extent of the Karoo Supergroup (Johnson 2009).

The Ecca Group, <u>Vryheid Formation</u> (Figure 12) may contain fossils of diverse non-marine trace, *Glossopteris* flora, mesosaurid reptiles, palaeoniscid fish, marine invertebrates, insects, and crustaceans (Johnson 2009). *Glossopteris* trees rapidly colonised the large deltas along the northern margin of the Karoo Sea. Dead vegetation accumulated faster than it could decay, and thick accumulations of peat formed, which were ultimately converted to coal. It is only in the northern part of the Karoo Basin that the glossopterids and cordaitales, ferns, clubmosses and horsetails thrived (McCarthy and Rubidge 2005).

The Glossopteris flora is thought to have been the major contributor to the coal beds of the Ecca. These are found in Karoo-age rocks across Africa, South America, Antarctica, Australia and India. This was one of the early clues to the theory of a former unified Gondwana landmass (Norman and Whitfield 2006).

Rocks of Permian age in South Africa are particularly rich in fossil plants (Rayner and Coventry 1985). The fossils are present in the grey shale interlayered with the coal seams. The fossils are not very rare and occur also in other parts of the Karoo stratigraphy. It is often difficult to spot the greyish fossils as they are the same colour as the grey shale in which they are present as these coalified compressions have been weathered to leave surface replicas on the enclosing shale matrix. The pollen of the Greenside Colliery near Witbank also on the Vryheid Formation was the focus of a Ph.D study. A locality close to Ermelo, also Vryheid Formation, has yielded *Scutum, Glossopteris* leaves, *Neoggerathiopsis* leaves, the lycopod *Cyclodendron leslii,* and various seeds and scale leaves (Prevec 2011).

Fossils in South Africa mainly occur in rocks of sedimentary nature and not in rocks from igneous or metamorphic nature. Therefore, if there is the presence of Karoo Supergroup strata the palaeontological sensitivity is generally LOW to VERY HIGH.

Table 1: Taken from Palaeotechnical Report (Groenewald 2012) (1cA).

Vryheid (Pv)	Light grey coarse- to fine- grained sandstone and siltstone. Dark coloured siltstone due to presence of carbon enrichment and coal beds	Abundant plant fossils of Glossopteris and other plants. Trace fossils. The reptile Mesosaurus has been found in the southern part of the Karoo Basin
--------------	---	---

Table 2: Criteria used (Fossil Heritage Layer Browser/SAHRA) (1cB):

Rock Unit	Significance/vulnerability	Recommended Action
Vryheid Formation	Very High	Field assessment and protocol for finds is required
Bushveld Complex	Very Low	No action required

<u>Databases and collections:</u> Ditsong: National Museum of Natural History. Evolutionary Studies Institute, University of the Witwatersrand (ESI).

<u>Impact</u>: **VERY HIGH** for the Vryheid Formation, Karoo Supergroup. There are significant fossil resources that may be impacted by the development (mudstone, shale) and if destroyed are no longer available for scientific research or other public good (Almond, *et al.* 2009). The Bushveld Complex has a **VERY LOW** palaeontological sensitivity.

The Project includes one locality Option (see Figure 2) (**1f,j**) The palaeontological sensitivity is as stated above: Option 1: A rectangular area outlined in red situated approximately 31.6 km west of Middelburg and approximately 38.2 km south-west of Belfast. The new access road will cross the Transnet Railway line. The approximate length of the road is approximately 3,431.17 km (8,69 ha) in total.

All the land involved in the development was assessed (ni,nii) and none of the property is unsuitable for development (see Recommendation B).

### H. Description of the Methodology (1e)

The palaeontological impact assessment field study was undertaken in June and July 2021. A Phase 1: Field Study of the affected portion includes photographs (in 7.1 mega pixels) taken of the site with a digital camera (Canon PowerShot A470). Additionally, Google Maps will be accessed on a cellular phone/ipad for navigation. A Global Positioning System (GPS) (Garmin eTrex 10) is used to record fossiliferous finds and outcrops (bedrock) when the area is not covered with topsoil, subsoil, overburden, vegetation, grassland, trees or waste. The survey did identify the Karoo Supergroup. A literature survey is included and the study relied heavily on geological maps.

SAHRA document 7/6/9/2/1 (SAHRA 2012) requires track records/logs from archaeologists not palaeontologists as palaeontologists concentrate on outcrops which may be recorded with a GPS. Isolated occurrences of rocks usually do not constitute an outcrop. Fossils can occur in dongas, as nodules, in fresh rock exposures, and in riverbeds. Finding fossils require the experience and technical knowledge of the professional palaeontologist, but that does not mean that an amateur can't find fossils. The geology of the region is used to predict what type of fossil and zone will be found in any particular region. Archaeozoologists concentrate on more recent fossils in the quaternary and tertiary deposits.

Assumptions and Limitations (1i):-

The accuracy and reliability of the report may be limited by the following constraints:

- 1. Most development areas have never been surveyed by a palaeontologist or geophysicist.
- 2. Variable accuracy of geological maps and associated information.
- 3. Poor locality information on sheet explanations for geological maps.
- 4. Lack of published data.
- 5. Lack of rocky outcrops.
- 6. Inaccessibility of site.
- 7. Insufficient data from developer and exact lay-out plan for all structures.

### A Phase 2 Palaeontological Impact Assessment: Mitigation will include:

- 1. Recommendations for the future of the site.
- 2. Description of work done (including number of people and their responsibilities.
- 3. A written assessment of the work done, fossils excavated, not removed or collected and observed.
- 4. Conclusion reached regarding the fossil material.
- 5. A detailed site plan.
- 6. Possible declaration as a heritage site or Site Management Plan.

The National Heritage Resources Act No. 25 of 1999 further prescribes.

### Act No. 25 of 1999. National Heritage Resources Act, 1999.

National Estate: 3 (2) (f) archaeological and palaeontological sites,

(i)(1) objects recovered from the soil or waters of South Africa, including archaeological and palaeontological objects and material, meteorites and rare geological specimens,

Heritage assessment criteria and grading: (a) Grade 1: Heritage resources with qualities so exceptional that they are of special national significance;

(b) Grade 2: Heritage resources which, although forming part of the national estate, can be considered to have special qualities which make them significant within the context of a province or a region; and (c) Grade 3: Other heritage resources worthy of conservation.

SAHRA is responsible for the identification and management of Grade 1 heritage resources.

Provincial Heritage Resources Authority (PHRA) identifies and manages Grade 2 heritage resources.

Local authorities identify and manage Grade 3 heritage resources.

No person may damage, deface, excavate, alter, remove from its original position, subdivide or change the planning status of a provincially protected place or object without a permit issued by a heritage resources authority or local authority responsible for the provincial protection.

Archaeology, palaeontology and meteorites: Section 35.

- (2) Subject to the provisions of subsection (8) (a), all archaeological objects, palaeontological material and meteorites are the property of the State.
- (3) Any person who discovers archaeological or palaeontological objects or material or a meteorite in the course of development or agricultural activity must immediately report the find to the responsible heritage resources authority, or to the nearest local authority offices or museum, which must immediately notify such heritage resources authority.

Mitigation involves planning the protection of significant fossil sites, rock units or other palaeontological resources and/or excavation, recording and sampling of fossil heritage that might be lost during development, together with pertinent geological data. The mitigation may take place before and / or during the construction phase of development. The specialist will require a Phase 2 mitigation permit from the relevant Heritage Resources Authority before a Phase 2 may be implemented.

The Mitigation is done in order to rescue representative fossil material from the study area to allow and record the nature of each locality and establish its age before it is destroyed and to make samples accessible for future research. It also interprets the evidence recovered to allow for education of the public and promotion of palaeontological heritage.

Should further fossil material be discovered during the course of the development (*e. g.* during bedrock excavations), this must be safeguarded, where feasible *in situ*, and reported to a palaeontologist or to the Heritage Resources authority. In situations where the area is considered palaeontologically sensitive (*e. g.* Karoo Supergroup Formations, ancient marine deposits in the interior or along the coast) the palaeontologist might need to monitor all newly excavated bedrock. The developer needs to give the palaeontologist sufficient time to assess and document the finds and, if necessary, to rescue a representative sample.

When a Phase 2 palaeontological impact study is recommended, permission for the development to proceed can be given only once the heritage resources authority has received and approved a Phase 2 report and is satisfied that (a) the palaeontological resources under threat have been adequately recorded and sampled, and (b) adequate development on fossil heritage, including, where necessary, *in situ* conservation of heritage of high significance. Careful planning, including early consultation with a palaeontologist and heritage management authorities, can minimise the impact of palaeontological surveys on development projects by selecting options that cause the least amount of inconvenience and delay.

Three types of permits are available; Mitigation, Destruction and Interpretation. The specialist will apply for the permit at the beginning of the process (SAHRA 2012).

## I. Description of significant fossil occurrences

All Karoo Supergroup geological formations are ranked as **LOW** to **VERY HIGH**, and here the impact is potentially **VERY HIGH** for the Vryheid Formation.

Fossils likely to be found are mostly plants (Appendix 1) such as 'Glossopteris flora' of the Vryheid Formation. The aquatic reptile Mesosaurus and fossil fish may also occur with marine invertebrates, arthropods and insects. Trace fossils can also be present. During storms a great variety of leaves, fructifications and twigs accumulated and because they were sandwiched between thin films of mud, they were preserved to bear record of the wealth and the density of the vegetation around the pools. They make it possible to reconstruct the plant life in these areas and wherever they are found, they constitute most valuable palaeobotanical records (Plumstead 1963) and can be used in palaeoenvironmental reconstructions.

Details of the location and distribution of all significant fossil sites or key fossiliferous rock units are often difficult to be determined due to thick topsoil, subsoil, overburden and alluvium. Depth of the overburden may vary a lot.

## The threats are:-

- Earth moving equipment/machinery (front end loaders, excavators, graders, dozers) during construction,
- The sealing-in or destruction of fossils by development, vehicle traffic, and human disturbance. See Description of the Geological Setting (F) above.

#### J. Recommendation

a. There is no objection (see Recommendation B) to the development, it was necessary to request a Phase 1 Palaeontological Impact Assessment: Field Study to determine whether the development will affect fossiliferous outcrops as the palaeontological sensitivity is VERY HIGH. A Phase 2 Palaeontological Mitigation is only required if the Phase 1 Palaeontological Assessment identified a fossiliferous formation (Karoo Supergroup) and fossils, or if fossils are found during construction. Protocol is attached (Appendix 2).

- b. This project may benefit the economy, will create short- and long-term employment, the life expectancy of the community, the growth of the community and social development in general.
- c. Preferred choice: Locality Option 1 is preferred and possible.
- d. The following should be conserved: if any palaeontological material is exposed during clearing, digging, excavating, drilling or blasting SAHRA must be notified. All construction activities must be stopped, a 30 m no-go barrier constructed and a palaeontologist should be called in to determine proper mitigation measures.
- e. Consultation with parties was not necessary (1o,p,q).
- f. This report must be submitted to SAHRA together with the Heritage Impact Assessment Report.

## Sampling and collecting:

Wherefore a permit is needed from the South African Heritage Resources Agency (SAHRA / PHRA).

- a. Objections: Cautious. See heritage value and recommendation.
- b. Conditions of development: See Recommendation.
- c. Areas that may need a permit: Yes.
- d. Permits for mitigation: **Needed from SAHRA/PHRA prior to Mitigation**.

## K. Conclusions

- a. All the land involved in the development was assessed and none of the property is unsuitable for development (see Recommendation B).
- b. All information needed for the Phase 1 Palaeontological Impact Assessment and Field Study was provided by the Consultant. All technical information was provided by JG Afrika (Pty) Ltd.
- c. Areas that would involve mitigation and may need a permit from the South African Heritage Resources Agency are discussed.
- d. The following should be conserved: if any palaeontological material is exposed during clearing, digging, excavating, drilling or blasting, SAHRA must be notified. All development activities must be stopped and a palaeontologist should be called in to determine proper mitigation measures.
- e. Condition in which development may proceed: It is further suggested that a Section 37(2) agreement of the Occupational, Health and Safety Act 85 of 1993 is signed with the relevant contractors to protect the environment (fossils) and adjacent areas as well as for safety and security reasons.

### L. Bibliography

ALMOND, J., PETHER, J, and GROENEWALD, G. 2013. South African National Fossil Sensitivity Map. SAHRA and Council for Geosciences.

CLUVER, M.A. 1978. *Fossil Reptiles of the South African Karoo.* South African Museum, Cape Town, Pp 1-54. GRODNER, M. and CAIRNCROSS, B. 2003. A regional scale 3-D model of the Witbank Coalfield, Northern Karoo Basin, South African *Journal of Geology*, **106(4)**: 249-264.

JOHNSON, M.R. and KINGSLEY, C.S. 1993. Lithostratigraphy of the Ripon Formation (Ecca Group), including the Pluto's Vale Wonderfontein and Trumpeters Members. Lithogstratigraphic Series. South African Committee for Stratigraphy, **26**: 1-8.

KENT, L. E., 1980. Part 1: Lithostratigraphy of the Republic of South Africa, South West Africa/Namibia and the Republics of Bophuthatswana, Transkei and Venda. SACS, Council for Geosciences, *Stratigraphy of South Africa*. 1980. South African Committee for Stratigraphy. Handbook 8, Part 1, pp 690.

KITCHING, J.W. 1977. The distribution of the Karroo Vertebrate Fauna, Memoir 1. Bernard Price Institute for Palaeontological Research (now ESI), University of the Witwatersrand, Pp 1-131.

JOHNSON, M.R. 2009. Ecca Group. Karoo Supergroup. Catalogue of South African Lithostratigraphic Units. SACS, **10:** 5-7.

MCCARTHY, T and RUBIDGE, B. 2005. The Story of Earth Life: A southern African perspective on a 4.6-billion-year journey. Struik. Pp 333.

NORMAN, N. 2013. Geology off the beaten track: exploring South Africa's hidden treasures. De Beers, Struik, Pp 1-256.

NORMAN, N. and WHITFIELD, G., 2006. Geological Journeys. De Beers, Struik, Pp 1-320.

PLUMSTEAD, E.P. 1963. The influence of plants and environment on the developing animal life of Karoo times. *South African Journal of Science*, **59(5)**: 147-152.

PREVEC, R. 2011. A structural re-interpretation and revision of the type material of the glossopterid ovuliferous fructification *Scutum* from South Africa. *Palaeontologia africana*, **46:** 1-19.

RAYNER, R.J. and COVENTRY, M.K. 1985. A *Glossopteris* flora from the Permian of South Africa. *South African Journal of Science*, **81:** 21-32. GROENEWALD, G. and GROENEWALD, D. 2014. AMAFA Palaeontological Heritage of Mpumalanga, SAHRA Palaeotechnical Report, South African Heritage Agency, **1-23.** 

RUBIDGE, B. S. (ed.), 1995. Biostratigraphy of the Beaufort Group (Karoo Supergroup). South African Committee for Biostratigraphy, Biostratigraphic Series No. 1, 46pp. Council for Geoscience, Pretoria.

SAHRA 2012. Compliance to SAHRA Minimum Standards for Phase 1 Archaeological Impact Assessments. Document 7/6/9/2/1. Pp 2.

SG 2.2 SAHRA APMHOB Guidelines, 2012. Minimum standards for palaeontological components of Heritage Impact Assessment Reports, Pp 1-15.

SNYMAN, C. P., 1996. *Geologie vir Suid-Afrika*. Departement Geologie, Universiteit van Pretoria, Pretoria, Volume 1, Pp. 513.

VAN DER WALT, M., DAY, M., RUBIDGE, B. S., COOPER, A. K. & NETTERBERG, I., 2010. Utilising GIS technology to create a biozone map for the Beaufort Group (Karoo Supergroup) of South Africa. *Palaeontologia Africana*. **45**: 1-5.

VISSER, D.J.L. (ed) 1984. Geological Map of South Africa 1:100 000. South African Committee for Stratigraphy. Council for Geoscience, Pretoria.

VISSER, D.J.L. (ed) 1989. *Toeligting: Geologiese kaart (1:100 000)*. *Die Geologie van die Republieke van Suid Afrika, Transkei, Bophuthatswana, Venda, Ciskei en die Koningkryke van Lesotho en Swaziland*. South African Committee for Stratigraphy. Council for Geoscience, Pretoria.

WALRAVEN, F. 1978. 1:250 000 Geological Map 2528 Pretoria, South African Committee for Stratigraphy, Council for Geoscience, Pretoria.

### **Declaration (1b)**

I, Heidi Fourie, declare that I am an independent consultant and have no business, financial, personal or other interest in the proposed development project for which I was appointed to do a palaeontological assessment. There are no circumstances that compromise the objectivity of me performing such work.

I accept no liability, and the client, by receiving this document, indemnifies me against all actions, claims, demands, losses, liabilities, costs, damages and expenses arising from or in connection with services rendered, directly or indirectly by the use of the information contained in this document.


It may be possible that the Phase 1: Field Study may have missed palaeontological resources in the project area as outcrops are not always present or visible while others may lie below the overburden of earth and may only be present once development commences.

This report may not be altered in any way and any parts drawn from this report must make reference to this report.



Heidi Fourie 2021/07/09

Appendix 1: Example of Vryheid Formation Fossils (MacRae 1999)



Appendix 2: Protocol for Chance Finds and Management Plan (1k,I,m)

This section covers the recommended protocol for a Phase 2 Mitigation process as well as for reports where the Palaeontological Sensitivity is **LOW**; this process guides the palaeontologist / palaeobotanist on site and should not be attempted by the layman / developer. As part of the Environmental Authorisation conditions, an Environmental Control Officer (ECO) will be appointed to oversee the construction activities in line with the legally binding Environmental Management Programme (EMPr).

• The EMPr already covers the conservation of heritage and palaeontological material that may be exposed during construction activities.

- For a chance find, the protocol is to immediately cease all construction activities, construct a 30 m no-go barrier, and contact SAHRA for further investigation. Construction workers must be informed that this is a no-go area.
- It is recommended that the EMPr be updated to include the involvement of a palaeontologist for preconstruction training of the ECO or during the digging and excavation phase of the development.
- The ECO must visit the site after clearing, drilling, excavations and blasting and keep a photographic record.
- The developer may be asked to survey the areas affected by the development and indicate on plan where
  the construction / development / mining will take place. Trenches may have to be dug to ascertain how
  deep the sediments are above the bedrock (can be a few hundred metres). This will give an indication of
  the depth of the topsoil, subsoil, and overburden, if need be trenches should be dug deeper to expose
  the interburden.

Mitigation will involve recording, rescue and judicious sampling of the fossil material present in the layers sandwiched between the geological / coal layers. It must include information on number of taxa, fossil abundance, preservational style, and taphonomy. This can only be done during mining or excavations. In order for this to happen, in case of coal mining operations, the process will have to be closely scrutinised by a professional palaeontologist / palaeobotanist to ensure that only the coal layers are mined and the interlayers (siltstone and mudstone) are surveyed for fossils or representative sampling of fossils are taking place.

The palaeontological impact assessment process presents an opportunity for identification, access and possibly salvage of fossils and add to the few good plant localities. Mitigation can provide valuable onsite research that can benefit both the community and the palaeontological fraternity.

A Phase 2 study is very often the last opportunity we will ever have to record the fossil heritage within the development area. Fossils excavated will be stored at a National Repository.

## A Phase 2 Palaeontological Impact Assessment: Mitigation will include (SAHRA) -

- 1. Recommendations for the future of the site.
- 2. Description and purpose of work done (including number of people and their responsibilities).
- 3. A written assessment of the work done, fossils excavated, not removed or collected and observed.
- 4. Conclusion reached regarding the fossil material.
- 5. A detailed site plan and map.
- 6. Possible declaration as a heritage site or Site Management Plan.
- 7. Stakeholders.
- 8. Detailed report including the Desktop and Phase 1 study information.
- 9. Annual interim or progress Phase 2 permit reports as well as the final report.
- 10. Methodology used.

Mitigation involves planning the protection of significant fossil sites, rock units or other palaeontological resources and/or excavation, recording and sampling of fossil heritage that might be lost during development, together with pertinent geological data. The mitigation may take place before and / or during the construction phase of development. The specialist will require a Phase 2 mitigation permit from the relevant Heritage Resources Authority before a Phase 2 may be implemented.

The Mitigation is done in order to rescue representative fossil material from the study area to allow and record the nature of each locality and establish its age before it is destroyed and to make samples accessible for future

research. It also interprets the evidence recovered to allow for education of the public and promotion of palaeontological heritage.

Should further fossil material be discovered during the course of the development (e. g. during bedrock excavations), this must be safeguarded, where feasible *in situ*, and reported to a palaeontologist or to the Heritage Resources authority. In situations where the area is considered palaeontologically sensitive (e. g. Karoo Supergroup Formations, ancient marine deposits in the interior or along the coast) the palaeontologist might need to monitor all newly excavated bedrock. The developer needs to give the palaeontologist sufficient time to assess and document the finds and, if necessary, to rescue a representative sample.

When a Phase 2 palaeontological impact study is recommended, permission for the development to proceed can be given only once the heritage resources authority has received and approved a Phase 2 report and is satisfied that (a) the palaeontological resources under threat have been adequately recorded and sampled, and (b) adequate development on fossil heritage, including, where necessary, *in situ* conservation of heritage of high significance. Careful planning, including early consultation with a palaeontologist and heritage management authorities, can minimise the impact of palaeontological surveys on development projects by selecting options that cause the least amount of inconvenience and delay.

Three types of permits are available; Mitigation, Destruction and Interpretation. The specialist will apply for the permit at the beginning of the process (SAHRA 2012).

The Palaeontological Society of South Africa (PSSA) does not have guidelines on excavating or collecting, but the following is suggested:

- 1. The developer needs to clearly stake or peg-out (survey) the areas affected by the mining/ construction/ development operations and dig representative trenches and if possible supply geological borehole data. When the route is better defined, it is recommended that a specialist undertake a 'walk through' of the entire road as well as construction areas, including camps and access roads, prior to the start of any construction activities, this may be done in sections.
- 2. When clearing vegetation, topsoil, subsoil or overburden, hard rock (outcrop) is found, the contractor needs to stop all work.
- 3. A Palaeobotanist / palaeontologist (contact SAHRIS for list) must then inspect the affected areas and trenches for fossiliferous outcrops / layers. The contractor / developer may be asked to move structures, and put the development on hold.
- 4. If the palaeontologist / palaeobotanist is satisfied that no fossils will be destroyed or have removed the fossils, development and removing of the topsoil can continue.
- 5. After this process the same palaeontologist / palaeobotanist will have to inspect and offer advice through the Phase 2 Mitigation Process. Bedrock excavations for footings may expose, damage or destroy previously buried fossil material and must be inspected.
- 6. When permission for the development is granted, the next layer can be removed, if this is part of a fossiliferous layer, then with the removal of each layer of sediment, the palaeontologist / palaeobotanist must do an investigation (a minimum of once every week).
- 7. At this stage the palaeontologist / palaeobotanist in consultation with the developer / mining company must ensure that a further working protocol and schedule is in place. Onsite training should take place, followed by an annual visit by the palaeontologist / palaeobotanist.

## Fossil excavation if necessary, during Phase 2:

- 1. Photography of fossil / fossil layer and surrounding strata.
- 2. Once a fossil has been identified as such, the task of extraction begins.

- 3. It usually entails the taking of a GPS reading and recording lithostratigraphic, biostratigraphic, date, collector and locality information.
- 4. Using Paraloid (B-72) as an adhesive and protective glue, parts of the fossil can be kept together (not necessarily applicable to plant fossils).
- 5. Slowly chipping away of matrix surrounding the fossil using a geological pick, brushes and chisels.
- 6. Once the full extent of the fossil / fossils are visible, it can be covered with a plaster jacket (not necessarily applicable to plant fossils).
- 7. Chipping away sides to loosen underside.
- 8. Splitting of the rock containing palaeobotanical material should reveal any fossils sandwiched between the layers.

This document forms part of the Environmental Monitoring Programme. For practical reasons a palaeontologist/palaeobotanist may be required to be on site as predetermined. If any fossil material is discovered then a Phase 2 rescue operation may be necessary, and a permit will be required.

# The South African Heritage Resources Agency has the following documents in place:

Guidelines to Palaeontological Permitting policy.

Minimum Standards: Palaeontological Component of Heritage Impact Assessment reports.

Guidelines for Field Reports.

Palaeotechnical Reports (Eastern Cape, North West, Northern Cape, Mpumalanga, Gauteng, Western Cape, Free State, Kwazulu Natal, and Limpopo)

### Appendix 3:

Table 2: Listing points in Appendix 6 of the Act and position in Report (bold in text).

Section in Report	Point in Act	Requirement
В	1(c)	Scope and purpose of report
В	1(d)	Duration, date and season
В	1(g)	Areas to be avoided
D	1(ai)	Specialist who prepared report
D	1(aii)	Expertise of the specialist
F Figure 3	1(h)	Мар
F, B	1(ni)(iA)	Authorisation
F, B	1(nii)	Avoidance, management,
		mitigation and closure plan
G Table 1	1(cA)	Quality and age of base data
G Table 2	1(cB)	Existing and cumulative impacts
G, D	1(f)	Details or activities of assessment
G	1(j)	Description of findings
Н	1(e)	Description of methodology
Н	1(i)	Assumptions
J	1(o)	Consultation
J	1(p)	Copies of comments during
		consultation
J	1(q)	Information requested by authority
Declaration	1(b)	Independent declaration
Appendix 2	1(k)	Mitigation included in EMPr
Appendix 2	1(l)	Conditions included in EMPr
Appendix 2	1(m)	Monitoring included in EMPr
D	2	Protocol or minimum standard

### Appendix 4: Impact Statement

The development footprint is situated on the Vryheid Formation (Pv) of the Ecca Group, Karoo Supergroup with a Very High palaeontological sensitivity. The nature of the impact is the destruction of Fossil Heritage. Loss of fossil heritage will have a negative impact. The extent of the impact only extends in the region of the development activity footprint and may include transport routes. The expected duration of the impact is assessed as potentially permanent. The intensity/magnitude of the impact is high as it is destructive. The probability of the impact occurring will be definite and will occur regardless of preventative measures.

In the absence of mitigation procedures (should fossil material be present within the affected area) the damage or destruction of any palaeontological materials will be irreversible. With Mitigation the impact will be moderate and the cumulative impact is low. Impacts on palaeontological heritage during the construction and preconstruction phase could potentially occur and is regarded as having a high possibility. The significance of the impact occurring will be as below:

Negative Impacts: >4≤5 Very High (4.6) Positive Impacts: >4≤5 Very High (4.6)

S= (2+5+8)5 75 High (>60).