PALAEONTOLOGICAL FIELD ASSESSMENT FOR THE PROPOSED ESTABLISHMENT OF AN EMULSION PLANT ON ERF 1559, HARDUSTRIA, HARRISMITH, FREE STATE.

> Prepared by: BANZAI ENVIRONMENTAL (PTY) LTD 12 January 2020

Declaration of Independence

I, Elize Butler, declare that -

General declaration:

- I act as the independent palaeontological specialist in this application
- I will perform the work relating to the application in an objective manner, even if this results in views and findings that are not favorable to the applicant
- I declare that there are no circumstances that may compromise my objectivity in performing such work;
- I have expertise in conducting palaeontological impact assessments, including knowledge of the Act, Regulations and any guidelines that have relevance to the proposed activity;
- I will comply with the Act, Regulations and all other applicable legislation;
- I will take into account, to the extent possible, the matters listed in section 38 of the NHRA when preparing the application and any report relating to the application;
- I have no, and will not engage in, conflicting interests in the undertaking of the activity;
- I undertake to disclose to the applicant and the competent authority all material information in my possession that reasonably has or may have the potential of influencing - any decision to be taken with respect to the application by the competent authority; and - the objectivity of any report, plan or document to be prepared by myself for submission to the competent authority;
- I will ensure that information containing all relevant facts in respect of the application is distributed or made available to interested and affected parties and the public and that participation by interested and affected parties is facilitated in such a manner that all interested and affected parties will be provided with a reasonable opportunity to participate and to provide comments on documents that are produced to support the application;
- I will provide the competent authority with access to all information at my disposal regarding the application, whether such information is favorable to the applicant or not
- All the particulars furnished by me in this form are true and correct;
- I will perform all other obligations as expected a palaeontological specialist in terms of the Act and the constitutions of my affiliated professional bodies; and
- I realize that a false declaration is an offense in terms of regulation 71 of the Regulations and is punishable in terms of section 24F of the NEMA.

Disclosure of Vested Interest

I do not have and will not have any vested interest (either business, financial, personal or other) in the proposed activity proceeding other than remuneration for work performed in terms of the Regulations;

PALAEONTOLOGICAL CONSULTANT:

CONTACT PERSON:

SIGNATURE:

Banzai Environmental (Pty) Ltd Elize Butler Tel: +27 844478759 Email: elizebutler002@gmail.com The heritage impact assessment report has been compiled considering the National Environmental Management Act 1998 (NEMA) and Environmental Impact Regulations 2014 as amended, requirements for specialist reports, Appendix 6, as indicated in the table below.

		Relevant section in
NEMA	Regs (2014) - Appendix 6	report
1. (1) A	specialist report prepared in terms of these Regulations must	
contain	-	
a)	details of-	Page ii and iii of
	i. the specialist who prepared the report; and	Report – Contact
	ii. the expertise of that specialist to compile a specialist	details and company
	report including a curriculum vitae;	and Appendix B
b)	a declaration that the specialist is independent in a form as	
	may be specified by the competent authority;	Page ii
c)	an indication of the scope of, and the purpose for which, the	Section 4 –
	report was prepared;	Objective
	(cA) an indication of the quality and age of base data used for	Section 5 –
	the specialist report;	Geological and
		Palaeontological
		history
	(B) a description of existing impacts on the site, cumulative	
impacts	s of the proposed development and levels of acceptable	
change	;	Section 10
d)	the date, duration and season of the site investigation and	
	the relevance of the season to the outcome of the	
	assessment;	Section 1 and 9
e)	a description of the methodology adopted in preparing the	
	report or carrying out the specialized process inclusive of	Section 7 Approach
	equipment and modeling used;	and Methodology
f)	details of an assessment of the specifically identified	
	sensitivity of the site related to the proposed activity or	
	activities and its associated structures and infrastructure,	
	inclusive of a site plan identifying site alternatives;	Section 1 and 5
g)	an identification of any areas to be avoided, including	Not identified,
	buffers;	Section 11
h)	a map superimposing the activity including the associated	Section 5 –
	structures and infrastructure on the environmental	Geological and
	sensitivities of the site including areas to be avoided,	Palaeontological
	including buffers;	history

	Relevant section in
NEMA Regs (2014) - Appendix 6	report
i) a description of any assumptions made and any	Section 7.1 -
uncertainties or gaps in knowledge;	Assumptions and
	Limitation
j) a description of the findings and potential implications of	
such findings on the impact of the proposed activity,	
including identified alternatives on the environment or	
activities;	Section 11
k) any mitigation measures for inclusion in the EMPr;	Section 11
I) any conditions for inclusion in the environmental	
authorization;	Section 12
m) any monitoring requirements for inclusion in the EMPr or	N/A
environmental authorization;	
n) a reasoned opinion-	
i. as to whether the proposed activity, activities or portions	
thereof should be authorized;	
(iA) regarding the acceptability of the proposed activity or	
activities; and	
ii. if the opinion is that the proposed activity, activities or	
portions thereof should be authorized, any avoidance,	
management and mitigation measures that should be	
included in the EMPr, and where applicable, the closure plan;	Section 11
o) a description of any consultation process that was	
undertaken during the course of preparing the specialist	
report;	Not applicable.
p) a summary and copies of any comments received during any	
consultation process and where applicable all responses	
thereto; and	Not applicable.
q) any other information requested by the competent authority.	Not applicable.
2) Where a government notice <i>gazetted</i> by the Minister provides for	
any protocol or minimum information requirement to be applied to a	Section 3
specialist report, the requirements as indicated in such notice will	compliance with
apply.	SAHRA guidelines

EXECUTIVE SUMMARY

Banzai Environmental was appointed by Turn 180 Environmental Consultants to conduct the **Palaeontological Field Assessment** to assess the proposed Emulsion Plant on erf 1559, Hardustria, Harrismith, Free State. The National Heritage Resources Act (No 25 of 1999, section 38) (NHRA) declares that a Palaeontological Impact Assessment (PIA) is key to verify the presence of fossil material within the planned development. This Assessment is thus necessary to evaluate the effect of the construction on palaeontological resources.

The proposed Harrismith emulsion development is situated within the Late Permian sedimentary rocks of the Normandien Formation, Adelaide Subgroup, (Beaufort Group of the Karoo Supergroup). According to the PalaeoMap of South African Heritage Resources Information System the Palaeontological Sensitivity of the Normandien Formation is Very High (Almond and Pether 2008, SAHRIS website).

A day site specific field survey of the development footprint was conducted on foot and by motor vehicle on 30 December 2019. No fossiliferous outcrop was found in the proposed development area. For this reason, an overall low palaeontological sensitivity is allocated to the development footprint. The apparent rarity of fossil heritage at the proposed development footprint suggests that the impact of the emulsion plant establishment in Harrismith will be of a low significance in palaeontological terms. It is therefore considered that the proposed development is deemed appropriate and feasible and will not lead to damaging impacts on the palaeontological resources of the area. The construction of the development may thus be permitted in its whole extent, as the development footprint is not considered sensitive in terms of palaeontological resources.

If fossil remains are discovered during any phase of construction, either on the surface or exposed by excavations the **Chance Find Protocol** must be implemented by the ECO/site manager in charge of these developments. These discoveries ought to be protected (if possible *in situ*) and the ECO/site manager must report to SAHRA (Contact details: SAHRA, 111 Harrington Street, Cape Town. PO Box 4637, Cape Town 8000, South Africa. Tel: 021 462 4502. Fax: +27 (0)21 462 4509. Web: <u>www.sahra.org.za</u>) so that mitigation (recording and collection) can be carry out by a paleontologist.

TABLE OF CONTENT

1		1
2	QUALIFICATIONS AND EXPERIENCE OF THE AUTHOR	1
3	LEGISLATION	5
3.1	National Heritage Resources Act (25 of 1999)	5
4	OBJECTIVE	5
5	GEOLOGICAL AND PALAEONTOLOGICAL HISTORY	7
6	GEOGRAPHICAL LOCATION OF THE SITE	14
7	METHODS	15
7.1	Assumptions and Limitations	15
8	ADDITIONAL INFORMATION CONSULTED	15
9	SITE VISIT	15
9 10	SITE VISIT	
-	IMPACT ASSESSMENT METHODOLOGY	
10	IMPACT ASSESSMENT METHODOLOGY	17 21
10 10.1	IMPACT ASSESSMENT METHODOLOGY	17 21 21
10 10.1 11	IMPACT ASSESSMENT METHODOLOGY Summary of Impact Tables FINDINGS AND RECOMMENDATIONS	17 21 21
 10 10.1 11 12 	IMPACT ASSESSMENT METHODOLOGY Summary of Impact Tables FINDINGS AND RECOMMENDATIONS CHANCE FINDS PROTOCOL	17 21 21 21 22
 10 10.1 11 12 12.1 	IMPACT ASSESSMENT METHODOLOGY Summary of Impact Tables FINDINGS AND RECOMMENDATIONS CHANCE FINDS PROTOCOL Legislation	17 21 21 22 22
 10.1 11 12 12.1 12.2 	IMPACT ASSESSMENT METHODOLOGY Summary of Impact Tables FINDINGS AND RECOMMENDATIONS CHANCE FINDS PROTOCOL Legislation Background	 17 21 21 22 22 22

List of Figures

Figure 1: Google Earth Image (2019) of the general location of the proposed Emulsion Plant
on Farm 1559 in Harrismith, Free State is indicated in white
Figure 2: Close-up Google Earth Image (2019) of the location of the proposed Emulsion Plant
on Farm 1559 in Harrismith, Free State is indicated in white
Figure 3: Extract of the 1: 50 000, 22829 AC Harrismith topographical map indicating the
location of the proposed Harrismith emulsion plan indicated in yellow. Map drawn by QGIS
2.18.28
Figure 4: Extract of the 1:250 000 2828 Harrismith Geological map (Council of Geoscience) of
the proposed Harrismith emulsion plant establishment, Free State. The proposed development
is coloured in white and indicated by the blue arrow. The proposed development is located
within the Late Permian sedimentary rocks of the Normandien Formation, Adelaide Subgroup
(Beaufort Group of the Karoo Supergroup). Map drawn by QGIS 2.18.28

 Figure 5: Lithostratigraphic (rock-based) and biostratigraphic (fossil-based) subdivisions of the

 Beaufort Group with rock units and fossil assemblage zones relevant to the present study

 marked in red (Modified from Rubidge 1995). The subdivisions of the Beaufort Group include

 the Adelaide and Tarkastad Subgroups and range in age from Late Permian to Middle Triassic.

 Abbreviations: F. = Formation, M. = Member.

 12

 Figure 6:Skulls of the Dicynodon (A) and Theriognathus (B) from the Daptocephalus

 Assemblage zone. (Image taken from Kitching in Rubidge 1995).

 13

 Figure 7: Extract of the 1 in 250 000 SAHRIS PalaeoMap map (Council of Geosciences).

 Approximate location of the proposed development is indicated in black.

 14

 Figure 8: View towards the south- overlooking the proposed Emulsion Plant development area

 16

 Figure 9: Flat topography with grass covering of the proposed Emulsion footprint

List of Tables

Table 1: Adelaide Subgroup	8
Table 2: The rating system	18

Appendix A: CV

1 INTRODUCTION

Turn 180 Environmental Consultants was employed by the South African Road Binders (Pty) Ltd. as Environmental Assessment Practitioner to manage the required authorisation processes for the proposed Emulsion Plant on erf 1559, Hardustria, Harrismith, Free State. Banzai Environmental was in turn appointed by Turn 180 Environmental Consultants to conduct the **Palaeontological Field Assessment** (PIA) to assess the Palaeontological Heritage on the proposed development footprint.

The South African Road Binders (Pty) Ltd proposes the development of a Macadam preparation Emulsion Plant for which about 0.74 ha vegetation will be cleared (Figure 1-3). The Bitumen emulsion will be sold commercially for the construction and reparation of roads. The operation of the Emulsion Plant includes mixing emulsifiers, chemicals additives and water with the heated raw bitumen in a colloid mill. The product will be stored in cold storage tanks from where it will be sold. The Plant will have the capacity to store approximately 1 102 000 L of hazardous chemicals including 9 000 L Diesel, 23 000 L Paraffin as well as 816 000 L Raw Bitumen and 254 000 L Bitumen Emulsion. Five tons of Caustic Soda and 5 000 L of Hydrochloric Acid will also be stored on site.

Proposed Site Description:

• The Site will be approximate 0.74 ha in extent.

• The Site is presently zoned as "General Industrial" but may be rezoned to allow an Emulsion Plant (Noxious Industrial).

2 QUALIFICATIONS AND EXPERIENCE OF THE AUTHOR

The author (Elize Butler) has an MSc in Palaeontology from the University of the Free State, Bloemfontein, South Africa. She has been working in Palaeontology for more than twenty-six years. She has extensive experience in locating, collecting and curating fossils, including exploration field trips in search of new localities in the Karoo Basin. She has been a member of the Palaeontological Society of South Africa for 14 years and has been conducting PIAs since 2014.



Figure 1: Google Earth Image (2019) of the general location of the proposed Emulsion Plant on Farm 1559 in Harrismith, Free State is indicated in white.

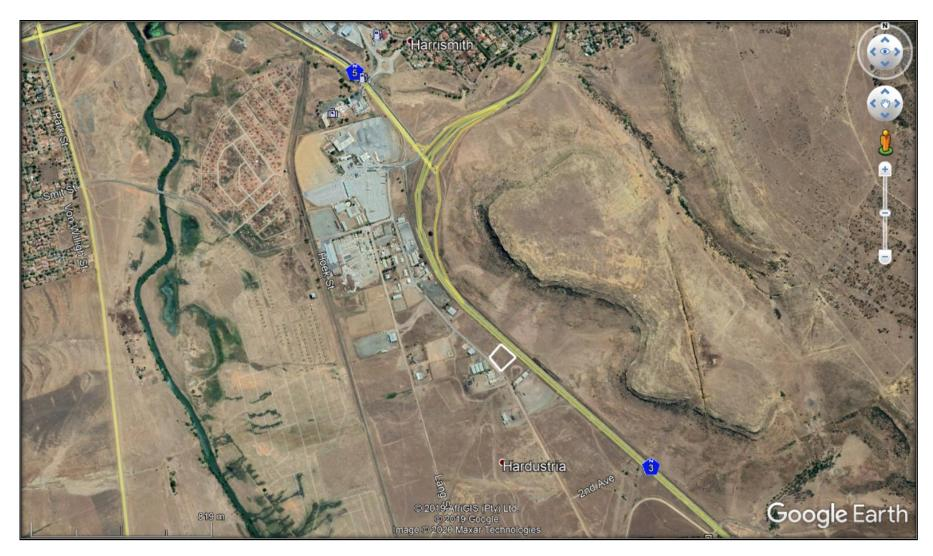
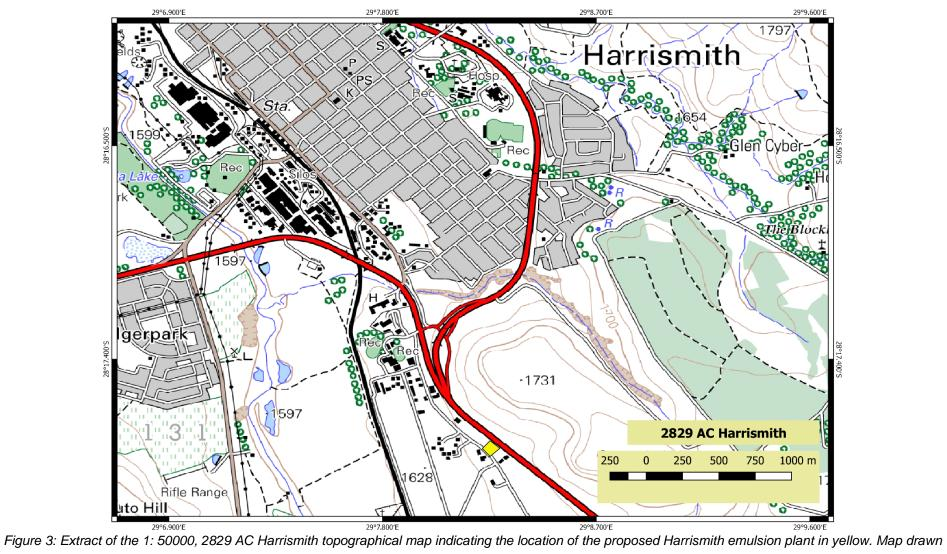


Figure 2: Close-up Google Earth Image (2019) of the location of the proposed Emulsion Plant on Farm 1559 in Harrismith, Free State is indicated in white.

Palaeontological Field Assessment of the proposed emulsion plant establishment in Harrismith Free State

28 January 2020



by QGIS 2.18.28.

3 LEGISLATION

3.1 National Heritage Resources Act (25 of 1999)

National Heritage Resources Act (25 of 1999)

Cultural Heritage includes all heritage resources and is protected by the National Heritage Resources Act (Act 25 of 1999) (NHRA). Heritage resources as defined in Section 3 of the Act comprise "all objects recovered from the soil or waters of South Africa, including archaeological and palaeontological objects and material, meteorites and rare geological specimens".

Palaeontological heritage is exceptional and non-renewable and is protected by the NHRA. Palaeontological resources and may not be unearthed, broken moved, or destroyed by any development without prior assessment and without a permit from the relevant heritage resources authority as per section 35 of the NHRA.

This Palaeontological Impact assessment forms part of the Heritage Impact Assessment (HIA) and adhere to the conditions of the Act. According to **Section 38 (1)**, an HIA is required to assess any potential impacts to palaeontological heritage within the development footprint where:

- the construction of a road, wall, power line, pipeline, canal or other similar form of linear development or barrier exceeding 300 m in length;
- the construction of a bridge or similar structure exceeding 50 m in length;
- any development or other activity which will change the character of a site—
- (exceeding 5 000 m² in extent; or
- involving three or more existing erven or subdivisions thereof; or
- involving three or more erven or divisions thereof which have been consolidated within the past five years; or
- the costs of which will exceed a sum set in terms of regulations by SAHRA or a provincial heritage resources authority
- the re-zoning of a site exceeding 10 000 m² in extent;
- or any other category of development provided for in regulations by SAHRA or a Provincial heritage resources authority.

4 OBJECTIVE

The aim of a Palaeontological Impact Assessment (PIA) is to decrease the effect of the development on potential fossils at the development site.

According to the "SAHRA APM Guidelines: Minimum Standards for the Archaeological and Palaeontological Components of Impact Assessment Reports" the purpose of the PIA are: 1) to **identify** the palaeontological importance of the rock formations in the footprint; 2) to evaluate the palaeontological magnitude of the formations; 3) to determine the **impact** on fossil heritage; and 4) to **recommend** how the property developer should guard against and lessen damage to fossil heritage.

The terms of reference of a PIA are as follows:

General Requirements:

- Adherence to the content requirements for specialist reports in accordance with Appendix
 6 of the EIA Regulations 2014, as amended.
- Adherence to all applicable best practice recommendations, appropriate legislation and authority requirements.
- Submit a comprehensive overview of all appropriate legislation, guidelines.
- Description of the proposed project and provide information regarding the developer and consultant who commissioned the study.
- Description and location of the proposed development and provide geological and topographical maps.
- Provide Palaeontological and geological history of the affected area.
- Identification sensitive areas to be avoided (providing shapefiles/kml's) in the proposed development.
- Evaluation of the significance of the planned development during the Pre-construction, Construction, Operation, Decommissioning Phases and Cumulative impacts. Potential impacts should be rated in terms of the direct, indirect and cumulative:
 - a. **Direct impacts** are impacts that are caused directly by the activity and generally occur at the same time and at the place of the activity.
 - b. **Indirect impacts** of an activity are indirect or induced changes that may occur as a result of the activity.
 - **c. Cumulative impacts** result from the incremental impact of the proposed activity on a common resource when added to the impacts of other past, present or reasonably foreseeable future activities.
- Fair assessment of alternatives (infrastructure alternatives have been provided):
- Recommend mitigation measures to minimise the impact of the proposed development; and

Implications of specialist findings for the proposed development (such as permits, licenses etc).

5 GEOLOGICAL AND PALAEONTOLOGICAL HISTORY

The geology of the Harrismith area is charted on the 1: 250 000 2828 Harrismith Geological Map (Council for Geoscience, Pretoria) with the explanation by Johnson and Verster (1994). The proposed Harrismith emulsion development is underlain by the Late Permian sedimentary rocks of the Normandien Formation, Adelaide Subgroup (Beaufort Group of the Karoo Supergroup) (Fig. 4-5). According to the PalaeoMap of South African Heritage Resources Information System the Palaeontological Sensitivity of the Normandien Formation is Very High (Almond and Pether 2008, SAHRIS website).

The planned development is underlain by a series of Karoo mudstones, sandstones and shales, which were deposited under fluvial environments of the Adelaide Subgroup. The Adelaide Subgroup forms part of the Beaufort Group. The Beaufort Group is the third of the main subdivisions of the Karoo Supergroup. This group overlays the Ecca (Figure 5) and consists essentially of sandstones and shales, deposited in the Karoo Basin from the Middle Permian to the early part of the Middle Triassic periods. The Beaufort Group was deposited on land through alluvial processes. This Group covers a total land surface area of approximately 200 000 km² in South Africa and is the first fully continental sequence in the Karoo Supergroup. The Beaufort Group is divided into the Adelaide and the overlying Tarkastad Subgroup. The Adelaide subgroup rocks are deposited under a humid climate that allowed for the establishment of wet floodplains with high water tables and are interpreted to be fluvio-lacustrine sediments (Johnson *et al* 2006).

In the south eastern portion of the Karoo Basin the Adelaide Subgroup consists of the Koonap, Middleton and Balfour Formations. West of 24° the Adelaide Subgroup is represented by the Abrahamskraal and Teekloof Formations and in the north the Group is represented by the Normandien Formation (Table 1). The Adelaide Subgroup is approximately 5 000 m thick in the southeast, but this decreases to about 800m in the centre of the basin which thinness out to about 100 to 200m in the north. The Balfour Formation is approximately 200 m thick. The Abrahamskraal Formation is about 2 500 m thick and the Teekloof Formation 1 000 m. The Normandien Formation is only about 320 m thick.

The Beaufort Group is subdivided into a series of biostratigraphic units on the basis of its faunal content (Figure 5) (Kitching1977, 1978; Keyser *et al*, 1977, Rubidge 1995). The formation present in the proposed development is the *Daptocephalus* Assemblage Zone (DAZ) (Rubidge 1995, Smith 2012; Viglietti et al 2015).

Period	Supergroup	Group	Subgroup	Formation West of 24 ^o E	Formation East of 24° E	North
<u>, 5</u>	dno	đ	dno		Balfour Formation	Normandien
Aiddle Permian Middle Triassic	Sup	aufort Group	Subgr	Teekloof Formation	Middleton Formation	
Middle Middle	Karoo	Bea	Adelaide	Abrahamskraal Formation	Koonop Formation	

Table 1: Adelaide Subgroup (modified Johnson 2006)

The Adelaide Subgroup contains alternating greyish-red, bluish-grey, or greenish-grey mudrocks in the southern and central parts of the Karoo Basin with very fine to medium grained, grey lithofeldspathic sandstones. In the northern Normandien formation the basin consists of coarse to very coarse sandstones and granulostones. Coarsening–upward cycles are present in the lower part of the Normandien Formation while the mudrocks and sandstone units usually form fining-upward cycles. These cycles are positioned on erosion surfaces which is overlain by thin intraformational mud-pellet conglomerate and vary in thickness from a few meters to tens of meters. Singular sandstone units could vary from 6 meters to 60 meters in the south thinning northwards but thick sandstone units are also present in the northern Normandien Formation (Groenewald1989, 1990).

The thicker sandstones of the Adelaide are usually multi-storey and usually have cut-and fill features. The sandstones are characterized internally by horizontal lamination together with parting lineation and less frequent trough crossbedding as well as current ripple lamination. The bases of the sandstone units are massive beds, while ripple lamination is usually confined to thin sandstones towards the top of the thicker units. The mudrocks of the Adelaide Subgroup usually has massive and blocky weathering apart from in the Normandien and Daggaboersnek Member (Groenewald1989, 1990). Sometimes desiccation cracks and impressions of raindrops are present. In the mudstones of the Beaufort Group calcareous nodules and concretions occur throughout.

The flood plains of the Beaufort Group (Karoo Supergroup) are internationally renowned for the early diversification of land vertebrates and provide the worlds' most complete transition from early "reptiles" to mammals. Biotas of the diverse *Daptocephalus* Assemblage Zone are of special interest because they provide some of the best available information on terrestrial ecosystems immediately preceding the catastrophic end-Permian mass extinction (Gastaldo *et al.* 2005, Rubidge 2005; Smith *et al* 1993, 2001, 2012). Vertebrate fossils are abundantly found in the sediments of the Beaufort Group. Authors describing the *Daptocephalus* Assemblage Zone is characterized by the occurrence of the two therapsids namely *Dicynodon* and *Theriognathus* (Figure 6) and may also include the following specimens: Articulated (as well as isolated bones and

bone fragments) of reptiles like the small millerettids and large pareiasaurs. Examples of dicynodonts include *Aulacephalodon, Diictodon, Dicynodon* and *Oudenodon*. A few Gorgonopsians and Therocephalians (*Theriognathus*) have also been uncovered as well as primitive cynodonts like *Procynosuchus*, and biarmosuchians. Even aquatic vertebrates are represented by temnospondyl amphibians (usually disarticulated *Rhinesuchus*). Palaeoniscoid bony fish (Atherstonia, Namaichthys) have been uncovered as well as freshwater bivalves. Various trace fossils include coprolites, tetrapod burrows and trackways. Vascular plants are rare compared to the vertebrates but include leaves, roots and petrified woods ("Dadoxylon") of the Glossopteris Flora (Bamford 2000, 2004).

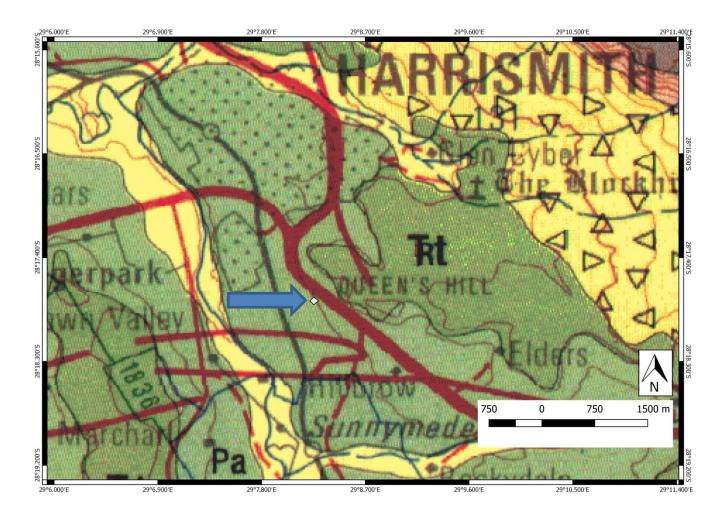
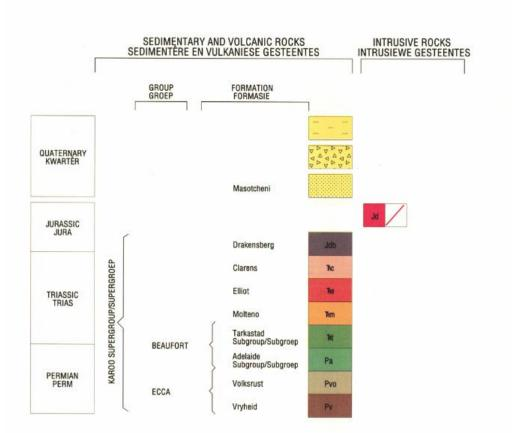


Figure 4: Extract of the 1:250 000 2828 Harrismith Geological map (Council of Geoscience) of the proposed Harrismith emulsion plant establishment, Free State. The proposed development is coloured in white and indicated by the blue arrow. The proposed development is located within the Late Permian sedimentary rocks of the Normandien Formation, Adelaide Subgroup (Beaufort Group of the Karoo Supergroup). Map drawn by QGIS 2.18.28.

Palaeontological Field Assessment of the proposed emulsion plant establishment in Harrismith Free State 28 January 2020



GEOLOGICAL LEGEND GEOLOGIESE LEGENDE

Beaufort Group:

Normandien Formation (**Pa**, pale green) – Adelaide Subgroup (Lower Beaufort Group) Katberg Formation (**TRt**, dark green) – Tarkastad Subgroup (Upper Beaufort Group

AGE			WEST OF 24'E	EAST OF 24' E	FREE STATE/ KWAZULU- NATAL	SACS RECOGNISED ASSEMBLAGE ZONES	PROPOSED BIOSTRATIGRAPHIC SUBDIVISIONS
JURASSIC	3G"			Drakensberg F.	Drakensberg F.		
JURA	"STORMBERG"			Clarens F.	Clarens F.		Massospondylus
	101S"			Elliot F.	Elliot F.		"Euskelosaurus"
SIC				MOLTENO F.	MOLTENO F.		
TRIASSIC		GROUP		BURGERSDORP F.	DRIEKOPPEN F.	Cynognathus	engund III
1.8012.01		D SUB		KATBERG F. Palingkloof M.	VERKYKERSKOP F.	Lystrosaurus	Procolophon
	BEAUFORT GROUP	TARKASTAD SUBGROUP	Steenkamps-	Elandsberg M. Barberskrans M. Daggaboers- nek M.	Schoondraai M. Rooinekke M.	Daptocephalus	
	EAUF		U vlakte M. Oukloof M.	Oudeberg M.	Z Frankfort M.	Cistecephalus	-
z	BI	OUP	Hoedemaker M.	MIDDELTON F.		Tropidostoma	-
PERMIAN		BGRC	Poortjie M.	<u> </u>		Pristerognathus	
PER		ADELAIDE SUBGROUP		100000005	VOLKSRUST F.	Tapinocephalus	UPPER UNIT
		ADEI	ABRAHAMSKRAAL F	KROONAP F.			LOWER UNIT
						Eodicynodon	
			WATERFORD F.	WATERFORD F.			
	GROUP		TIERBERG/ FORT BROWN F.	FORT BROWN F.			
			LAINGSBURG/ RIPON F.	RIPON F.	VRYHEID F.		
	ECCA		COLLINGHAM F.	COLLINGHAM F.	PIETER-		
			WHITEHILL F. PRINCE ALBERT F.	WHITEHILL F. PRINCE ALBERT F.	MARITZBURG F.		"Mesosaurus"
	0				MBIZANE F.		
CARBON- IFEROUS	DWYKA GROUP		ELANDSVLEI F.	ELANDSVLEI F.	ELANDSVLEI F.		

Figure 5: Lithostratigraphic (rock-based) and biostratigraphic (fossil-based) subdivisions of the Beaufort Group with rock units and fossil assemblage zones relevant to the present study marked in red (Modified from Rubidge 1995). The subdivisions of the Beaufort Group include the Adelaide and Tarkastad Subgroups and range in age from Late Permian to Middle Triassic. Abbreviations: F. = Formation, M. = Member.

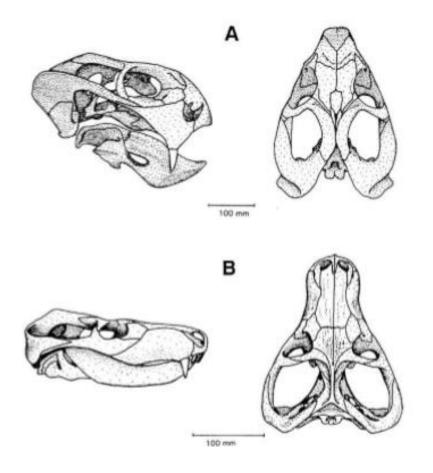


Figure 6: Dicynodon (A) and Theriognathus (B) skulls from the *Daptocephalu*s Assemblage Zone. (Image taken from Kitching in Rubidge 1995).



Figure 7: Extract of the 1 in 250 000 SAHRIS PalaeoMap map (Council of Geosciences). Approximate location of the proposed development is indicated in black.

Colour	Sensitivity	Required Action
RED	VERY HIGH	field assessment and protocol for finds is required
ORANGE/YELLOW	HIGH	desktop study is required and based on the outcome of the desktop study, a field assessment is likely
GREEN	MODERATE	desktop study is required
BLUE	LOW	no palaeontological studies are required however a protocol for finds is required
GREY	INSIGNIFICANT/ZERO	no palaeontological studies are required
WHITE/CLEAR	UNKNOWN	these areas will require a minimum of a desktop study. As more information comes to light, SAHRA will continue to populate the map.

According to the SAHRIS palaeosensitivity map (Figure 7) there is a very high chance of finding fossils in this area.

6 GEOGRAPHICAL LOCATION OF THE SITE

The development will involve erf 1559, Hardustria, Harrismith, Free State. The proposed development is situated at the following coordinates:

28°17'46.80"S and 29° 8'15.25"E

7 METHODS

The aim of a desktop study is to evaluate the risk to palaeontological heritage in the proposed development. This include all trace fossils and fossils. All available information is consulted to compile a desktop study and includes: Palaeontological impact assessment reports in the same area; aerial photos and Google Earth images, topographical as well as geological maps.

7.1 Assumptions and Limitations

When conducting a DIA several factors can affect the accuracy of the assessment. The focal point of geological maps is the geology of the area and the sheet explanations were not meant to focus on palaeontological heritage. Many inaccessible regions of South Africa have not been reviewed by palaeontologists and data is generally based on aerial photographs. Locality and geological information of museums and universities databases have not been kept up to date or data collected in the past have not always been accurately documented.

Comparable Assemblage Zones in other areas is used to provide information on the existence of fossils in an area which was not yet been documented. When similar Assemblage Zones and geological formations for Desktop studies is used it is generally **assumed** that exposed fossil heritage is present within the footprint. A field-assessment is thus necessary to improve the accuracy of the desktop assessment.

8 ADDITIONAL INFORMATION CONSULTED

In compiling this report the following sources were consulted:

- Geological map 1:100 000, Geology of the Republic of South Africa (Visser 1984)
- 1: 250 000 2828 Harrismith Geological map (Council of Geoscience)
- A Google Earth map with polygons of the proposed development was obtained from Turn 180 Environmental Consultants.
- 1:50 000 Topographical Map 2828 AC.
- National Museums Palaeontological Database
- PIAs near the development site consulted include: Almond 2015; Almond 2017; Rubidge 2008; Groenewald 2011a; Groenewald 2011b; Groenewald *et al*, 2010 (See references).

9 SITE VISIT

A one-day site specific field survey of the development footprint was conducted on foot and by motor vehicle on 30 December 2019. No fossiliferous outcrops were identified during the site visit in the development footprint. However, it is important to note that although no surface outcrops

were identified in the development area fossil heritage could be embedded within rocks beneath the surface or covered by surface deposits and vegetation cover. It is thus possible that fossil heritage could be present in the development footprint. The following photographs were taken during the site visit to the proposed development. No fossiliferous outcrop was found on the proposed development.



Figure 8: View towards the south- overlooking the proposed Emulsion Plant development area (GPS 28° 17" 45' S 29° 08" 15'E)



Figure 9: Flat topography with grass covering of the proposed Emulsion footprint

10 IMPACT ASSESSMENT METHODOLOGY

Impact assessment must take account of the nature, scale and duration of impacts on the environment whether such impacts are positive or negative. Each impact is also assessed according to the following project phases:

- Construction
- Operation
- Decommissioning

Where necessary, the proposal for mitigation or optimisation of an impact should be detailed. A brief discussion of the impact and the rationale behind the assessment of its significance should also be included. The rating system is applied to the potential impacts on the receiving environment

and includes an objective evaluation of the mitigation of the impact. In assessing the significance of each impact the following criteria is used:

Table 2: The rating system

NATUR	NATURE				
Include	Include a brief description of the impact of environmental parameter being assessed in the context of				
the pro	ject. This criterion includes a bi	rief written statement of the environmental aspect being			
impacte	ed upon by a particular action or a	ctivity.			
The Nat	ture of the Impact is the possible	descruction of fossil heritage			
GEOGF	RAPHICAL EXTENT				
This is o	defined as the area over which the	e impact will be experienced.			
<mark>1</mark>	Site	The impact will only affect the site.			
2	Local/district	Will affect the local area or district.			
3	Province/region	Will affect the entire province or region.			
4	International and National	Will affect the entire country.			
PROBA	BILITY				
This de	scribes the chance of occurrence	of an impact.			
1	Unlikely	The chance of the impact occurring is extremely low (Less			
		than a 25% chance of occurrence).			
<mark>2</mark>	Possible	The impact may occur (Between a 25% to 50% chance of			
		occurrence).			
3	Probable	The impact will likely occur (Between a 50% to 75%			
		chance of occurrence).			
4	Definite	Impact will certainly occur (Greater than a 75% chance of			
		occurrence).			
DURATION					
This de	scribes the duration of the impacts	s. Duration indicates the lifetime of the impact as a result of			
the prop	bosed activity.				
1	Short term	The impact will either disappear with mitigation or will be			
		mitigated through natural processes in a span shorter			
		than the construction phase $(0 - 1 \text{ years})$, or the impact			
		will last for the period of a relatively short construction			
		period and a limited recovery time after construction,			
		thereafter it will be entirely negated $(0 - 2 \text{ years})$.			
2	Medium term	The impact will continue or last for some time after the			
		construction phase but will be mitigated by direct human			
		action or by natural processes thereafter (2 – 10 years).			
I	1	· · ·			

<mark>3</mark>	Long term	The impact and its effects will continue or last for the
		entire operational life of the development, but will be
		mitigated by direct human action or by natural processes
		thereafter (10 – 30 years).
4	Permanent	The only class of impact that will be non-transitory.
		Mitigation either by man or natural process will not occur
		in such a way or such a time span that the impact can be
		considered indefinite.
INTEN	ISITY/ MAGNITUDE	
Descri	ibes the severity of an impact.	
1	Low	Impact affects the quality, use and integrity of the
		system/component in a way that is barely perceptible.
2	Medium	Impact alters the quality, use and integrity of the
		system/component but system/component still continues
		to function in a moderately modified way and maintains
		general integrity (some impact on integrity).
3	High	Impact affects the continued viability of the system/
		component and the quality, use, integrity and functionality
		of the system or component is severely impaired and may
		temporarily cease. High costs of rehabilitation and
		remediation.
4	Very high	Impact affects the continued viability of the
		system/component and the quality, use, integrity and
		functionality of the system or component permanently
		ceases and is irreversibly impaired. Rehabilitation and
		remediation often impossible. If possible rehabilitation
		and remediation often unfeasible due to extremely high
		costs of rehabilitation and remediation.
REVE	RSIBILITY	
This d	escribes the degree to which an	n impact can be successfully reversed upon completion of the
propos	sed activity.	
1	Completely reversible	The impact is reversible with implementation of minor
		mitigation measures.
2	Partly reversible	The impact is partly reversible but more intense mitigation
		measures are required.
3	Barely reversible	The impact is unlikely to be reversed even with intense
		mitigation measures.
<mark>4</mark>	Irreversible	The impact is irreversible and no mitigation measures
		exist.
IRREF	PLACEABLE LOSS OF RESOU	IRCES
_		sed emulsion plant establishment in Harrismith Free State

Palaeontological Field Assessment of the proposed emulsion plant establishment in Harrismith Free State 28 January 2020

This describes the degree to which resources will be irreplaceably lost as a result of a proposed activity.

1	No loss of resource	The impact will not result in the loss of any resources.
2	Marginal loss of resource	The impact will result in marginal loss of resources.
3	Significant loss of resources	The impact will result in significant loss of resources.
<mark>4</mark>	Complete loss of resources	The impact is result in a complete loss of all resources.

CUMULATIVE EFFECT

This describes the cumulative effect of the impacts. A cumulative impact is an effect which in itself may not be significant but may become significant if added to other existing or potential impacts emanating from other similar or diverse activities as a result of the project activity in question.

1	Negligible cumulative impact	The impact would result in negligible to no cumulative	
		effects.	
2	Low cumulative impact	The impact would result in insignificant cumulative effects.	
<mark>3</mark>	Medium cumulative impact	The impact would result in minor cumulative effects.	
4	High cumulative impact	The impact would result in significant cumulative effects	
SIGNIFICANCE			

Significance is determined through a synthesis of impact characteristics. Significance is an indication of the importance of the impact in terms of both physical extent and time scale, and therefore indicates the level of mitigation required. The calculation of the significance of an impact uses the following formula:

(Extent + probability + reversibility + irreplaceability + duration + cumulative effect) x magnitude/intensity.

The summation of the different criteria will produce a non-weighted value. By multiplying this value with the magnitude/intensity, the resultant value acquires a weighted characteristic which can be measured and assigned a significance rating.

Points	Impact significance rating	Description
<mark>6 to 28</mark>	Negative low impact	The anticipated impact will have negligible negative
		effects and will require little to no mitigation.
6 to 28	Positive low impact	The anticipated impact will have minor positive effects.
29 to 50	Negative medium impact	The anticipated impact will have moderate negative
		effects and will require moderate mitigation measures.
29 to 50	Positive medium impact	The anticipated impact will have moderate positive
		effects.
51 to 73	Negative high impact	The anticipated impact will have significant effects and
		will require significant mitigation measures to achieve an
		acceptable level of impact.
51 to 73	Positive high impact	The anticipated impact will have significant positive
		effects.

74 to 96	Negative very high impact	The anticipated impact will have highly significant effects	
		and are unlikely to be able to be mitigated adequately.	
		These impacts could be considered "fatal flaws".	
74 to 96	Positive very high impact	The anticipated impact will have highly significant positive	

10.1 Summary of Impact Tables

The proposed Harrismith emulsion development is situated within the Late Permian sedimentary rocks of the Normandien Formation, Adelaide Subgroup, (Beaufort Group of the Karoo Supergroup). According to the PalaeoMap of South African Heritage Resources Information System the Palaeontological Sensitivity of the Normandien Formation is Very High (Almond and Pether 2008, SAHRIS website).

The expected duration of the impact is assessed as potentially permanent to long term. In the absence of mitigation procedures (should fossil material be present within the affected area) the damage or destruction of any palaeontological materials will be permanent and irreversible. Impacts on palaeontological heritage during the construction phase could potentially occur but are regarded as having a low possibility. The significance of the impact occurring pre-mitigation will be low.

11 FINDINGS AND RECOMMENDATIONS

The proposed Harrismith emulsion development is situated within the Late Permian sedimentary rocks of the Normandien Formation, Adelaide Subgroup, (Beaufort Group of the Karoo Supergroup). According to the PalaeoMap of South African Heritage Resources Information System the Palaeontological Sensitivity of the Normandien Formation is Very High (Almond and Pether 2008, SAHRIS website).

A day site specific field survey of the development footprint was conducted on foot and by motor vehicle on 30 December 2019. No fossiliferous outcrop was found in the proposed development area. For this reason, an overall low palaeontological sensitivity is allocated to the development footprint. The apparent rarity of fossil heritage at the proposed development footprint suggests that the impact of the emulsion plant establishment in Harrismith will be of a low significance in palaeontological terms. It is therefore considered that the proposed development is deemed appropriate and feasible and will not lead to damaging impacts on the palaeontological resources of the area. Thus, the construction of the development may be permitted in its whole extent, as the development footprint is not considered sensitive in terms of palaeontological resources.

If fossil remains are discovered during any phase of construction, either on the surface or exposed by excavations the **Chance Find Protocol** must be implemented by the ECO/site manager in charge of these developments. These discoveries ought to be protected (if possible *in situ*) and the ECO/site manager must report to SAHRA (Contact details: SAHRA, 111 Harrington Street, Cape Town. PO Box 4637, Cape Town 8000, South Africa. Tel: 021 462 4502. Fax: +27 (0)21 462 4509. Web: <u>www.sahra.org.za</u>) so that suitable mitigation (recording and collection) can be carry out by a paleontologist.

12 CHANCE FINDS PROTOCOL

A following procedure will only be followed if fossils are uncovered during excavation.

12.1 Legislation

Cultural Heritage in South Africa (includes all heritage resources) is protected by the **National Heritage Resources Act (Act 25 of 1999) (NHRA).** According to Section 3 of the Act, all Heritage resources include "all objects recovered from the soil or waters of South Africa, including archaeological and palaeontological objects and material, meteorites and rare geological specimens".

Palaeontological heritage is unique and non-renewable and is protected by the NHRA and are the property of the State. It is thus the responsibility of the State to manage and conserve fossils on behalf of the citizens of South Africa. Palaeontological resources may not be excavated, broken, moved, or destroyed by any development without prior assessment and without a permit from the relevant heritage resources authority as per section 35 of the NHRA.

12.2 Background

A fossil is the naturally preserved remains (or traces) of plants or animals embedded in rock. These plants and animals lived in the geologic past millions of years ago. Fossils are extremely rare and irreplaceable. By studying fossils it is possible to determine the environmental conditions that existed in a specific geographical area millions of years ago.

12.3 Introduction

This informational document is intended for workmen and foremen on construction sites. It describes the actions to be taken when mining or construction activities accidentally uncovers fossil material.

It is the responsibility of the Environmental Officer (EO) or site manager of the project to train the workmen and foremen in the procedure to follow when a fossil is accidentally uncovered. In the absence of the EO, a member of the staff must be appointed to be responsible for the proper implementation of the chance find protocol as not to compromise the conservation of fossil material.

12.4 Chance Find Procedure

- If a chance find is made the person responsible for the find must immediately **stop working** and all work that could impact that finding must cease in the immediate vicinity of the find.
- The person who made the find must immediately report the find to his/her direct supervisor which in turn must report the find to his/her manager and the EO or site manager. The EO or site manager must report the find to the relevant Heritage Agency (South African Heritage Research Agency, SAHRA). (Contact details: SAHRA, 111 Harrington Street, Cape Town. PO Box 4637, Cape Town 8000, South Africa. Tel: 021 462 4502. Fax: +27 (0)21 462 4509. Web: www.sahra.org.za). The information to the Heritage Agency must include photographs of the find, from various angles, as well as the GPS co-ordinates.
- A preliminary report must be submitted to the Heritage Agency within 24 hours of the find and must include the following: 1) date of the find; 2) a description of the discovery and a 3) description of the fossil and its context (depth and position of the fossil), GPS coordinates.
- Photographs (the more the better) of the discovery must be of high quality, in focus, accompanied by a scale. It is also important to have photographs of the vertical section (side) where the fossil was found.

Upon receipt of the preliminary report, the Heritage Agency will inform the EO (or site manager) whether a rescue excavation or rescue collection by a palaeontologist is necessary.

- The site must be secured to protect it from any further damage. **No attempt** should be made to remove material from their environment. The exposed finds must be stabilized and covered by a plastic sheet or sand bags. The Heritage agency will also be able to advise on the most suitable method of protection of the find.
- In the event that the fossil cannot be stabilized the fossil may be collected with extreme care by the ECO (site manager). Fossils finds must be stored in tissue paper and in an appropriate box while due care must be taken to remove all fossil material from the rescue site.

• Once Heritage Agency has issued the written authorization, the developer may continue with the development on the affected area.

13 REFERENCES

ALMOND, J., PETHER, J, and GROENEWALD, G. 2013. South African National Fossil Sensitivity Map. SAHRA and Council for Geosciences.

ALMOND, J.E. 2015. Proposed construction of 11 kV powerlines on the outskirts of Harrismith, Free State. Palaeontological heritage assessment: combined desktop & field-based study, 38 pp

7ALMOND, J. 2017. Proposed new 132/11kv Intabazwe substation and associated power line linking to the existing Harrismiths orata 132kv Line, Harrismith, Free State

BAMFORD, M.K. 2000. Fossil woods of Karoo age deposits in South Africa and Namibia as an aid to biostratigraphical correlation. Journal of African Earth Sciences 31, 119-132.

BAMFORD, M.K. 2004. Diversity of woody vegetation of Gondwanan South Africa. Gondwana Research 7, 153-164.

GASTALDO, R.A., ADENDORFF, R., BAMFORD, M., LABANDEIRA, C.C., NEVELING, J. & SIMS, H. 2005. Taphonomic trends of macrofloral assemblages across the Permian – Triassic boundary, Karoo Basin, South Africa. Palaios 20, 479-497.

GROENEWALD G. H. 1989. Stratigrafie en Sedimentologie van die Groep Beaufort in die Noordoos Vrystaat. Geological Survey of South Africa Bulletin 96.

GROENEWALD G. H. 1990. Gebruik van paleontologie in litostratigrafiese korrelasie in die Beaufort Groep, Karoo Opeenvolging van Suid-Afrika. Palaeontogia africana 27, 21-30.

GROENEWALD, G.H. 2010. Palaeontology and construction - a case study at the Ingula Pumped Storage Scheme – Eskom Holdings (Pty) Ltd. Proceedings of the 16th Conference of the Palaeontological Society of Southern Africa (Howick, August 5-8, 2010), p. 37.

GROENEWALD G. H. 2011a. Palaeontology of the Ingula Pumped Storage Scheme. Internal Report, ESKOM Holdings (Pty) Ltd.

GROENEWALD, G.H. 2011b. Palaeontological impact assessment for the De Beers Pass route and alternatives, Keeversfontein, KwaZulu-Natal to Warden, Free State Province, 17 pp. Metsi Metseng Geological Services cc, Bethlehem.

JOHNSON, M.R. & VERSTER, P.S.J. 1994. Die geologie van die gebied Harrismith. Explanation to 1: 50 000 geology sheet 2828, 24 pp. Council for Geoscience, Pretoria.

JOHNSON, M.R., VAN VUUREN, C.J., VISSER, J.N.J., COLE, D.I., De V. WICKENS, H., CHRISTIE, A.D.M., ROBERTS, D.L. & BRANDL, G. 2006. Sedimentary rocks of the Karoo Supergroup. In: Johnson, M.R., Anhaeusser, C.R. & Thomas, R.J. (Eds.) The geology of South Africa, pp. 461-499. Geological Society of South Africa, Marshalltown.

KEYSER, A.W. & SMITH, R.M.H. 1977-78. Vertebrate biozonation of the Beaufort Group with special reference to the Western Karoo Basin. Annals of the Geological Survey of South Africa 12: 1-36.

KITCHING, J.W. 1977. The distribution of the Karroo vertebrate fauna, with special reference to certain genera and the bearing of this distribution on the zoning of the Beaufort beds. Memoirs of the Bernard Price Institute for Palaeontological Research, University of the Witwatersrand, No. 1, 133 pp (incl. 15 pls).

KITCHING, J.W. 1995. Biostratigraphy of the Dicynodon Assemblage Zone. In: Rubidge, B.S. (ed.) Biostratigraphy of the Beaufort Group (Karoo Supergroup). South African Committee for Stratigraphy, Biostratigraphic Series No. 1, pp. 29-34. Council for Geoscience, Pretoria.

MACRAE, C. 1999. Life etched in stone. Fossils of South Africa, 305 pp. The Geological Society of South Africa, Johannesburg.

MCCARTHY, T. & RUBIDGE, B. 2005. The story of Earth and life: a southern African perspective on a 4.6-billion-year journey. 334pp. Struik, Cape Town.

RETALLACK, G.J., SMITH, R.M.H. & WARD, P.D. 2003. Vertebrate extinction across the Permian-Triassic boundary in the Karoo Basin, South Africa. Geological Society of America Bulletin 115, 1133-1152.

RETALLACK, G.J., METZGER, C.A., GREAVER, T., HOPE JAHREN, A., SMITH, R.M.H. & SHELDON, N.D. 2006. Middle – Late Permian mass extinction on land. GSA Bulletin 118, 1398-1411.

RUBIDGE, B.S. (Ed.) 1995. Biostratigraphy of the Beaufort Group (Karoo Supergroup). South African Committee for Biostratigraphy, Biostratigraphic Series No. 1., 46 pp. Council for Geoscience, Pretoria.

RUBIDGE, B.S. 2008. Harrismith development – junction of N3 and N5 highways. Palaeontological impact assessment, 5 pp.

SMITH, R.M.H. 1993. Vertebrate taphonomy of Late Permian floodplain deposits in the southwestern Karoo Basin of South Africa. Palaios 8: 45-67.

SMITH, R.H.M. & WARD, P.D. 2001. Pattern of vertebrate extinction across an event bed at the Permian-Triassic boundary in the Karoo Basin of South Africa. Geology 29, 1147-1150. SMITH, R.M.H.,

SMITH, R., RUBIDGE, B. & VAN DER WALT, M. 2012. Therapsid biodiversity patterns and paleoenvironments of the Karoo Basin, South Africa. Chapter 2 pp. 30-62 in Chinsamy-Turan, A. (Ed.) Forerunners of mammals. Radiation, histology, biology. xv + 330 pp. Indiana University Press, Bloomington & Indianapolis.

VIGLIETTI, P.A., SMITH, R.M.H., ANGIELCZYK, K.D., KAMMERER, C.F., FRŐBISCH, J. & RUBIDGE, B.S. 2015. The Daptocephalus Assemblage Zone (Lopingian), South Africa: Journal of African Earth Sciences 113, 1-12. THOMAS, R.J.,

RUBIDGE, B., COOPER, A.K. & NETTERBERG, I. 2010. A new GIS-based biozone map of the Beaufort Group (Karoo Supergroup), South Africa. Palaeontologia Africana 45, 1-5.

WARD, P.D., BOTHA, J., BUICK, R., DE KOCK, M.O., ERWIN, D.H., GARRISON, G.H., KIRSCHVINK, J.L. & SMITH, R.M.H. 2005. Abrupt and gradual extinction among Late Permian land vertebrates in the Karoo Basin, South Africa. Science 307, 709-714.

Appendix A – Elize Butler CV

 CURRICULUM VITAE

 ELIZE BUTLER

 PROFESSION:
 Palaeontologist

 YEARS' EXPERIENCE:
 26 years in Palaeontology

 EDUCATION:
 B.Sc Botany and Zoology, 1988 University of the Orange Free State

 B.Sc (Hons) Zoology, 1991 University of the Orange Free State

 Management Course, 1991 University of the Orange Free State

 Management Course, 1991 University of the Orange Free State

 M. Sc. Cum laude (Zoology), 2009

Dissertation title: The postcranial skeleton of the Early Triassic non-mammalian Cynodont *Galesaurus planiceps*: implications for biology and lifestyle

University of the Free State

Registered as a PhD fellow at the Zoology Department of the UFS

2013 to current

Dissertation title: A new gorgonopsian from the uppermost D*aptocephalus Assemblage Zone*, in the Karoo Basin of South Africa

MEMBERSHIP Palaeontological Society of South Africa (PSSA)	2006-currently
EMPLOYMENT HISTORY	
Part-time Laboratory assistant	Department of Zoology & Entomology University of the Free State Zoology 1989-1992
Part-time laboratory assistant	Department of Virology University of the Free State Zoology 1992

Research Assistant

National Museum, Bloemfontein 1993 – 1997

Principal Research Assistant and Collection Manager National Museum, Bloemfontein 1998–currently

TECHNICAL REPORTS

Butler, E. 2014. Palaeontological Impact Assessment for the proposed upgrade of existing water supply infrastructure at Noupoort, Northern Cape Province. 2014. Bloemfontein.

Butler, E. 2015. Palaeontological impact assessment of the proposed consolidation, re-division and development of 250 serviced erven in Nieu-Bethesda, Camdeboo local municipality, Eastern Cape. Bloemfontein.

Butler, E. 2015. Palaeontological impact assessment of the proposed mixed land developments at Rooikraal 454, Vrede, Free State. Bloemfontein.

Butler, E. 2015. Palaeontological exemption report of the proposed truck stops development at Palmiet 585, Vrede, Free State. Bloemfontein.

Butler, E. 2015. Palaeontological impact assessment of the proposed Orange Grove 3500 residential development, Buffalo City Metropolitan Municipality East London, Eastern Cape. Bloemfontein.

Butler, E. 2015. Palaeontological Impact Assessment of the proposed Gonubie residential development, Buffalo City Metropolitan Municipality East London, Eastern Cape Province. Bloemfontein.

Butler, E. 2015. Palaeontological Impact Assessment of the proposed Ficksburg raw water pipeline. Bloemfontein.

Butler, E. 2015. Palaeontological Heritage Impact Assessment report on the establishment of the 65 MW Majuba Solar Photovoltaic facility and associated infrastructure on portion 1, 2 and 6 of the farm Witkoppies 81 HS, Mpumalanga Province. Bloemfontein.

Butler, E. 2015. Palaeontological Impact Assessment of the proposed township establishment on the remainder of portion 6 and 7 of the farm Sunnyside 2620, Bloemfontein, Mangaung metropolitan municipality, Free State, Bloemfontein. **Butler, E. 2015.** Palaeontological Impact Assessment of the proposed Woodhouse 1 photovoltaic solar energy facilities and associated infrastructure on the farm Woodhouse729, near Vryburg, North West Province. Bloemfontein.

Butler, E. 2015. Palaeontological Impact Assessment of the proposed Woodhouse 2 photovoltaic solar energy facilities and associated infrastructure on the farm Woodhouse 729, near Vryburg, North West Province. Bloemfontein.

Butler, E. 2015.Palaeontological Impact Assessment of the proposed Orkney solar energy farm and associated infrastructure on the remaining extent of Portions 7 and 21 of the farm Wolvehuis 114, near Orkney, North West Province. Bloemfontein.

Butler, E. 2015. Palaeontological Impact Assessment of the proposed Spectra foods broiler houses and abattoir on the farm Maiden Manor 170 and Ashby Manor 171, Lukhanji Municipality, Queenstown, Eastern Cape Province. Bloemfontein.

Butler, E. 2016. Palaeontological Impact Assessment of the proposed construction of the 150 MW Noupoort concentrated solar power facility and associated infrastructure on portion 1 and 4 of the farm Carolus Poort 167 and the remainder of Farm 207, near Noupoort, Northern Cape. Prepared for Savannah Environmental. Bloemfontein.

Butler, E. 2016. Palaeontological Impact Assessment of the proposed Woodhouse 1 Photovoltaic Solar Energy facility and associated infrastructure on the farm Woodhouse 729, near Vryburg, North West Province. Bloemfontein.

Butler, E. 2016. Palaeontological Impact Assessment of the proposed Woodhouse 2 Photovoltaic Solar Energy facility and associated infrastructure on the farm Woodhouse 729, near Vryburg, North West Province. Bloemfontein.

Butler, E. 2016. Proposed 132kV overhead power line and switchyard station for the authorised Solis Power 1 CSP project near Upington, Northern Cape. Bloemfontein.

Butler, E. 2016. Palaeontological Impact Assessment of the proposed Senqu Pedestrian Bridges in Ward 5 of Senqu Local Municipality, Eastern Cape Province. Bloemfontein.

Butler, E. 2016. Recommendation from further Palaeontological Studies: Proposed Construction of the Modderfontein Filling Station on Erf 28 Portion 30, Founders Hill, City Of Johannesburg, Gauteng Province. Bloemfontein.

Butler, E. 2016. Recommendation from further Palaeontological Studies: Proposed Construction of the Modikwa Filling Station on a Portion of Portion 2 of Mooihoek 255 Kt, Greater Tubatse Local Municipality, Limpopo Province. Bloemfontein.

Butler, E. 2016. Recommendation from further Palaeontological Studies: Proposed Construction of the Heidedal filling station on Erf 16603, Heidedal Extension 24, Mangaung Local Municipality, Bloemfontein, Free State Province. Bloemfontein.

Butler, E. 2016. Recommended Exemption from further Palaeontological studies: Proposed Construction of the Gunstfontein Switching Station, 132kv Overhead Power Line (Single Or Double Circuit) and ancillary infrastructure for the Gunstfontein Wind Farm Near Sutherland, Northern Cape Province. Bloemfontein.

Butler, E. 2016. Palaeontological Impact Assessment of the proposed Galla Hills Quarry on the remainder of the farm Roode Krantz 203, in the Lukhanji Municipality, division of Queenstown, Eastern Cape Province. Bloemfontein.

Butler, E. 2016. Chris Hani District Municipality Cluster 9 water backlog project phases 3a and 3b: Palaeontology inspection at Tsomo WTW. Bloemfontein.

Butler, E. 2016. Palaeontological Impact Assessment of the proposed construction of the 150 MW Noupoort concentrated solar power facility and associated infrastructure on portion 1 and 4 of the farm Carolus Poort 167 and the remainder of Farm 207, near Noupoort, Northern Cape. Bloemfontein.

Butler, E. 2016. Palaeontological Impact Assessment of the proposed upgrading of the main road MR450 (R335) from the Motherwell to Addo within the Nelson Mandela Bay Municipality and Sunday's river valley Local Municipality, Eastern Cape Province. Bloemfontein.

Butler, E. 2016. Palaeontological Impact Assessment construction of the proposed Metals Industrial Cluster and associated infrastructure near Kuruman, Northern Cape province. Savannah South Africa. Bloemfontein.

Butler, E. 2016. Palaeontological Impact Assessment for the proposed construction of up to a 132kv power line and associated infrastructure for the proposed Kalkaar Solar Thermal Power Plant near Kimberley, Free State, and Northern Cape Provinces. Bloemfontein.

Butler, E. 2016. Palaeontological Impact Assessment of the proposed development of two burrow pits (DR02625 and DR02614) in the Enoch Mgijima Municipality, Chris Hani District, Eastern Cape.

Butler, E. 2016. Ezibeleni waste Buy-Back Centre (near Queenstown), Enoch Mgijima Local Municipality, Eastern Cape. Bloemfontein.

Butler, E. 2016. Palaeontological Impact Assessment for the proposed construction of two 5 Mw Solar Photovoltaic Power Plants on Farm Wildebeestkuil 59 and Farm Leeuwbosch 44, Leeudoringstad, North West Province. Bloemfontein.

Butler, E. 2016. Palaeontological Impact Assessment for the proposed development of four Leeuwberg Wind farms and basic assessments for the associated grid connection near Loeriesfontein, Northern Cape Province. Bloemfontein.

Butler, E. 2016. Palaeontological impact assessment for the proposed Aggeneys south prospecting right project, Northern Cape Province. Bloemfontein.

Butler, E. 2016. Palaeontological impact assessment of the proposed Motuoane Ladysmith Exploration right application, KwaZulu Natal. Bloemfontein.

Butler, E. 2016. Palaeontological impact assessment for the proposed construction of two 5 MW solar photovoltaic power plants on farm Wildebeestkuil 59 and farm Leeuwbosch 44, Leeudoringstad, North West Province. Bloemfontein.

Butler, E. 2016: Palaeontological desktop assessment of the establishment of the proposed residential and mixed-use development on the remainder of portion 7 and portion 898 of the farm Knopjeslaagte 385 Ir, located near Centurion within the Tshwane Metropolitan Municipality of Gauteng Province. Bloemfontein.

Butler, E. 2017. Palaeontological impact assessment for the proposed development of a new cemetery, near Kathu, Gamagara local municipality and John Taolo Gaetsewe district municipality, Northern Cape. Bloemfontein.

Butler, E. 2017. Palaeontological Impact Assessment Of The Proposed Development Of The New Open Cast Mining Operations On The Remaining Portions Of 6, 7, 8 And 10 Of The Farm Kwaggafontein 8 In The Carolina Magisterial District, Mpumalanga Province. Bloemfontein.

Butler, E. 2017. Palaeontological Desktop Assessment for the Proposed Development of a Wastewater Treatment Works at Lanseria, Gauteng Province. Bloemfontein.

Butler, E. 2017. Palaeontological Scoping Report for the Proposed Construction of a Warehouse and Associated Infrastructure at Perseverance in Port Elizabeth, Eastern Cape Province.

Butler, E. 2017. Palaeontological Desktop Assessment for the Proposed Establishment of a Diesel Farm and a Haul Road for the Tshipi Borwa mine Near Hotazel, In the John Taolo Gaetsewe District Municipality in the Northern Cape Province. Bloemfontein.

Butler, E. 2017. Palaeontological Desktop Assessment for the Proposed Changes to Operations at the UMK Mine near Hotazel, In the John Taolo Gaetsewe District Municipality in the Northern Cape Province. Bloemfontein.

Butler, E. 2017. Palaeontological Impact Assessment for the Development of the Proposed Ventersburg Project-An Underground Mining Operation near Ventersburg and Henneman, Free State Province. Bloemfontein.

Butler, E. 2017. Palaeontological desktop assessment of the proposed development of a 3000 MW combined cycle gas turbine (CCGT) in Richards Bay, KwaZulu-Natal. Bloemfontein.

Butler, E. 2017. Palaeontological Impact Assessment for the Development of the Proposed Revalidation of the lapsed General Plans for Elliotdale, Mbhashe Local Municipality. Bloemfontein.

Butler, E. 2017. Palaeontological assessment of the proposed development of a 3000 MW Combined Cycle Gas Turbine (CCGT) in Richards Bay, KwaZulu-Natal. Bloemfontein.

Butler, E. 2017. Palaeontological Impact Assessment of the proposed development of the new opencast mining operations on the remaining portions of 6, 7, 8 and 10 of the farm Kwaggafontein 8 10 in the Albert Luthuli Local Municipality, Gert Sibande District Municipality, Mpumalanga Province. Bloemfontein.

Butler, E. 2017. Palaeontological Impact Assessment of the proposed mining of the farm Zandvoort 10 in the Albert Luthuli Local Municipality, Gert Sibande District Municipality, Mpumalanga Province. Bloemfontein.

Butler, E. 2017. Palaeontological Desktop Assessment for the proposed Lanseria outfall sewer pipeline in Johannesburg, Gauteng Province. Bloemfontein.

Butler, E. 2017. Palaeontological Desktop Assessment of the proposed development of openpit mining at Pit 36W (New Pit) and 62E (Dishaba) Amandelbult Mine Complex, Thabazimbi, Limpopo Province. Bloemfontein. **Butler, E. 2017.** Palaeontological impact assessment of the proposed development of the sports precinct and associated infrastructure at Merrifield Preparatory school and college, Amathole Municipality, East London. PGS Heritage. Bloemfontein.

Butler, E. 2017. Palaeontological impact assessment of the proposed construction of the Lehae training and fire station, Lenasia, Gauteng Province. Bloemfontein.

Butler, E. 2017. Palaeontological Desktop Assessment of the proposed development of the new opencast mining operations of the Impunzi mine in the Mpumalanga Province. Bloemfontein.

Butler, E. 2017. Palaeontological Desktop Assessment of the construction of the proposed Viljoenskroon Munic 132 KV line, Vierfontein substation and related projects. Bloemfontein.
Butler, E. 2017. Palaeontological Desktop Assessment of the proposed rehabilitation of 5 ownerless asbestos mines. Bloemfontein.

Butler, E. 2017. Palaeontological Desktop Assessment of the proposed development of the Lephalale coal and power project, Lephalale, Limpopo Province, Republic of South Africa. Bloemfontein.

Butler, E. 2017. Palaeontological Impact Assessment of the proposed construction of a 132KV powerline from the Tweespruit distribution substation (in the Mantsopa local municipality) to the Driedorp rural substation (within the Naledi local municipality), Free State province. Bloemfontein.

Butler, E. 2017. Palaeontological Desktop Assessment of the proposed development of the new coal-fired power plant and associated infrastructure near Makhado, Limpopo Province. Bloemfontein.

Butler, E. 2017. Palaeontological Impact Assessment of the proposed construction of a Photovoltaic Solar Power station near Collett substation, Middelberg, Eastern Cape. Bloemfontein.

Butler, E. 2017. Palaeontological Impact Assessment for the proposed township establishment of 2000 residential sites with supporting amenities on a portion of farm 826 in Botshabelo West, Mangaung Metro, Free State Province. Bloemfontein.

Butler, E. 2017. Palaeontological Desktop Assessment for the proposed prospecting right project without bulk sampling, in the Koa Valley, Northern Cape Province. Bloemfontein.

Butler, E. 2017. Palaeontological Desktop Assessment for the proposed Aroams prospecting right project, without bulk sampling, near Aggeneys, Northern Cape Province. Bloemfontein.

Butler, E. 2017. Palaeontological Impact Assessment of the proposed Belvior aggregate quarry II on portion 7 of the farm Maidenhead 169, Enoch Mgijima Municipality, division of Queenstown, Eastern Cape. Bloemfontein.

Butler, E. 2017. PIA site visit and report of the proposed Galla Hills Quarry on the remainder of the farm Roode Krantz 203, in the Lukhanji Municipality, division of Queenstown, Eastern Cape Province. Bloemfontein.

Butler, E. 2017. Palaeontological Impact Assessment of the proposed construction of Tina Falls Hydropower and associated power lines near Cumbu, Mthlontlo Local Municipality, Eastern Cape. Bloemfontein.

Butler, E. 2017. Palaeontological Desktop Assessment of the proposed construction of the Mangaung Gariep Water Augmentation Project. Bloemfontein.

Butler, E. 2017. Palaeontological Impact Assessment of the proposed Belvoir aggregate quarry II on portion 7 of the farm Maidenhead 169, Enoch Mgijima Municipality, division of Queenstown, Eastern Cape. Bloemfontein.

Butler, E. 2017. Palaeontological Impact Assessment of the proposed construction of the Melkspruit-Rouxville 132KV Power line. Bloemfontein.

Butler, E. 2017 Palaeontological Desktop Assessment of the proposed development of a railway siding on a portion of portion 41 of the farm Rustfontein 109 is, Govan Mbeki local municipality, Gert Sibande district municipality, Mpumalanga Province. Bloemfontein.

Butler, E. 2017. Palaeontological Impact Assessment of the proposed consolidation of the proposed Ilima Colliery in the Albert Luthuli local municipality, Gert Sibande District Municipality, Mpumalanga Province. Bloemfontein.

Butler, E. 2017. Palaeontological Desktop Assessment of the proposed extension of the Kareerand Tailings Storage Facility, associated borrow pits as well as a stormwater drainage channel in the Vaal River near Stilfontein, North West Province. Bloemfontein.

Butler, E. 2017. Palaeontological Desktop Assessment of the proposed construction of a filling station and associated facilities on the Erf 6279, district municipality of John Taolo Gaetsewe District, Ga-Segonyana Local Municipality Northern Cape. Bloemfontein.

Butler, E. 2017. Palaeontological Desktop Assessment of the proposed of the Lephalale Coal and Power Project, Lephalale, Limpopo Province, Republic of South Africa. Bloemfontein.

Butler, E. 2017. Palaeontological Desktop Assessment of the proposed Overvaal Trust PV Facility, Buffelspoort, North West Province. Bloemfontein.

Butler, E. 2017. Palaeontological Impact Assessment of the proposed development of the H2 Energy Power Station and associated infrastructure on Portions 21; 22 And 23 of the farm Hartebeestspruit in the Thembisile Hani Local Municipality, Nkangala District near Kwamhlanga, Mpumalanga Province. Bloemfontein.

Butler, E. 2017. Palaeontological Impact Assessment of the proposed upgrade of the Sandriver Canal and Klippan Pump station in Welkom, Free State Province. Bloemfontein.

Butler, E. 2017. Palaeontological Impact Assessment of the proposed upgrade of the 132kv and 11kv power line into a dual circuit above ground power line feeding into the Urania substation in Welkom, Free State Province. Bloemfontein.

Butler, E. 2017. Palaeontological Desktop Assessment of the proposed Swaziland-Mozambique border patrol road and Mozambique barrier structure. Bloemfontein.

Butler, E. 2017. Palaeontological Impact Assessment of the proposed diamonds alluvial & diamonds general prospecting right application near Christiana on the remaining extent of portion 1 of the farm Kaffraria 314, registration division HO, North West Province. Bloemfontein.

Butler, E. 2017. Palaeontological Desktop Assessment for the proposed development of Wastewater Treatment Works on Hartebeesfontein, near Panbult, Mpumalanga. Bloemfontein.

Butler, E. 2017. Palaeontological Desktop Assessment for the proposed development of Wastewater Treatment Works on Rustplaas near Piet Retief, Mpumalanga. Bloemfontein.

Butler, E. 2018. Palaeontological Impact Assessment for the Proposed Landfill Site in Luckhoff, Letsemeng Local Municipality, Xhariep District, Free State. Bloemfontein.

Butler, E. 2018. Palaeontological Impact Assessment of the proposed development of the new Mutsho coal-fired power plant and associated infrastructure near Makhado, Limpopo Province. Bloemfontein.

Butler, E. 2018. Palaeontological Impact Assessment of the authorization and amendment processes for Manangu mine near Delmas, Victor Khanye local municipality, Mpumalanga. Bloemfontein.

Butler, E. 2018. Palaeontological Desktop Assessment for the proposed Mashishing township establishment in Mashishing (Lydenburg), Mpumalanga Province. Bloemfontein.

Butler, E. 2018. Palaeontological Desktop Assessment for the Proposed Mlonzi Estate Development near Lusikisiki, Ngquza Hill Local Municipality, Eastern Cape. Bloemfontein.

Butler, E. 2018. Palaeontological Phase 1 Assessment of the proposed Swaziland-Mozambique border patrol road and Mozambique barrier structure. Bloemfontein.

Butler, E. 2018. Palaeontological Desktop Assessment for the proposed electricity expansion project and Sekgame Switching Station at the Sishen Mine, Northern Cape Province. Bloemfontein.

Butler, E. 2018. Palaeontological field assessment of the proposed construction of the Zonnebloem Switching Station (132/22kV) and two loop-in loop-out power lines (132kV) in the Mpumalanga Province. Bloemfontein.

Butler, E. 2018. Palaeontological Field Assessment for the proposed re-alignment and decommissioning of the Firham-Platrand 88kv Powerline, near Standerton, Lekwa Local Municipality, Mpumalanga province. Bloemfontein.

Butler, E. 2018. Palaeontological Desktop Assessment of the proposed Villa Rosa development In the Buffalo City Metropolitan Municipality, East London. Bloemfontein.

Butler, E. 2018. Palaeontological field Assessment of the proposed Villa Rosa development In the Buffalo City Metropolitan Municipality, East London. Bloemfontein.

Butler, E. 2018. Palaeontological desktop assessment of the proposed Mookodi – Mahikeng 400kV line, North West Province. Bloemfontein.

Butler, E. 2018. Palaeontological Desktop Assessment for the proposed Thornhill Housing Project, Ndlambe Municipality, Port Alfred, Eastern Cape Province. Bloemfontein.

Butler, E. 2018. Palaeontological desktop assessment of the proposed housing development on portion 237 of farm Hartebeestpoort 328. Bloemfontein.

Butler, E. 2018. Palaeontological desktop assessment of the proposed New Age Chicken layer facility located on holding 75 Endicott near Springs in Gauteng. Bloemfontein.

Butler, E. 2018 Palaeontological Desktop Assessment for the development of the proposed Leslie 1 Mining Project near Leandra, Mpumalanga Province. Bloemfontein.

Butler, E. 2018. Palaeontological field assessment of the proposed development of the Wildealskloof mixed-use development near Bloemfontein, Free State Province. Bloemfontein.

Butler, E. 2018. Palaeontological Field Assessment of the proposed Megamor Extension, East London. Bloemfontein.

Butler, E. 2018. Palaeontological Impact Assessment of the proposed diamonds Alluvial & Diamonds General Prospecting Right Application near Christiana on the Remaining Extent of Portion 1 of the Farm Kaffraria 314, Registration Division HO, North West Province. Bloemfontein.

Butler, E. 2018. Palaeontological Impact Assessment of the proposed construction of a new 11kV (1.3km) Power Line to supply electricity to a cell tower on farm 215 near Delportshoop in the Northern Cape. Bloemfontein.

Butler, E. 2018. Palaeontological Field Assessment of the proposed construction of a new 22 kV single wood pole structure power line to the proposed MTN tower, near Britstown, Northern Cape Province. Bloemfontein.

Butler, E. 2018. Palaeontological Exemption Letter for the proposed reclamation and reprocessing of the City Deep Dumps in Johannesburg, Gauteng Province. Bloemfontein.
Butler, E. 2018. Palaeontological Exemption letter for the proposed reclamation and reprocessing of the City Deep Dumps and Rooikraal Tailings Facility in Johannesburg, Gauteng Province. Bloemfontein.

Butler, E. 2018. Proposed Kalabasfontein Mine Extension project, near Bethal, Govan Mbeki District Municipality, Mpumalanga. Bloemfontein.

Butler, E. 2018. Palaeontological Desktop Assessment for the development of the proposed Leslie 1 Mining Project near Leandra, Mpumalanga Province. Bloemfontein.

Butler, E. 2018. Palaeontological Desktop assessment of the Proposed New Age Chicken Layer Facility located on Holding 75 Endicott near Springs in Gauteng. Bloemfontein.

Butler, E. 2018. Palaeontological Desktop Assessment of the proposed Mookodi – Mahikeng 400kV Line, North West Province. Bloemfontein.

Butler, E. 2018. Environmental Impact Assessment (EIA) for the Proposed 325 MW Rondekop Wind Energy Facility between Matjiesfontein and Sutherland in the Northern Cape Province.

Butler, E. 2018. Palaeontological Impact Assessment of the proposed construction of the Tooverberg Wind Energy Facility, and associated grid connection near Touws River in the Western Cape Province. Bloemfontein.

Butler, E. 2018. Palaeontological impact assessment of the proposed Kalabasfontein Mining Right Application, near Bethal, Mpumalanga.

E. Butler. 2019. Palaeontological Desktop Assessment of the proposed Westrand Strengthening Project Phase II.

E. Butler. 2019. Palaeontological Field Assessment for the proposed Sirius 3 Photovoltaic Solar Energy Facility near Upington, Northern Cape Province

E. Butler. 2019. Palaeontological Field Assessment for the proposed Sirius 4 Photovoltaic Solar Energy Facility near Upington, Northern Cape Province

E. Butler. 2019. Palaeontological Field Assessement for Heuningspruit PV 1 Solar Energy Facility near Koppies, Ngwathe Local Municipality, Free State Province.

E. Butler. 2019. Palaeontological Field Assessment for the Moeding Solar Grid Connection, North West Province.

E. Butler. 2019. Recommended Exemption from further Palaeontological studies for the Proposed Agricultural Development on Farms 1763, 2372 And 2363, Kakamas South Settlement, Kai! Garib Municipality, Mgcawu District Municipality, Northern Cape Province.

E. Butler. 2019. Recommended Exemption from further Palaeontological studies: of Proposed Agricultural Development, Plot 1178, Kakamas South Settlement, Kai! Garib Municipality

E. Butler. 2019. Palaeontological Desktop Assessment for the Proposed Waste Rock Dump Project at Tshipi Borwa Mine, near Hotazel, Northern Cape Province:

E. Butler. 2019. Palaeontological Exemption Letter for the proposed DMS Upgrade Project at the Sishen Mine, Gamagara Local Municipality, Northern Cape Province

E. Butler. 2019. Palaeontological Desktop Assessment of the proposed Integrated Environmental Authorisation process for the proposed Der Brochen Amendment project, near Groblershoop, Limpopo

E. **Butler. 2019.** Palaeontological Desktop Assessment of the proposed updated Environmental Management Programme (EMPr) for the Assmang (Pty) Ltd Black Rock Mining Operations, Hotazel, Northern Cape

E. Butler. 2019. Palaeontological Desktop Assessment of the proposed Kriel Power Station Lime Plant Upgrade, Mpumalanga Province

E. Butler. 2019. Palaeontological Impact Assessment for the proposed Kangala Extension Project Near Delmas, Mpumalanga Province.

E. Butler. 2019. Palaeontological Desktop Assessment for the proposed construction of an iron/steel smelter at the Botshabelo Industrial area within the Mangaung Metropolitan Municipality, Free State Province.

E. Butler. 2019. Recommended Exemption from further Palaeontological studies for the proposed agricultural development on farms 1763, 2372 and 2363, Kakamas South settlement, Kai! Garib Municipality, Mgcawu District Municipality, Northern Cape Province.

E. Butler. 2019. Recommended Exemption from further Palaeontological Studies for Proposed formalisation of Gamakor and Noodkamp low cost Housing Development, Keimoes, Gordonia Rd, Kai !Garib Local Municipality, ZF Mgcawu District Municipality, Northern Cape Province.

E. Butler. 2019. Recommended Exemption from further Palaeontological Studies for proposed formalisation of Blaauwskop Low Cost Housing Development, Kenhardt Road, Kai !Garib Local Municipality, ZF Mgcawu District Municipality, Northern Cape Province.

E. Butler. 2019. Palaeontological Desktop Assessment of the proposed mining permit application for the removal of diamonds alluvial and diamonds kimberlite near Windsorton on a certain portion of Farm Zoelen's Laagte 158, Registration Division: Barkly Wes, Northern Cape Province.

E. Butler. 2019. Palaeontological Desktop Assessment of the proposed Vedanta Housing Development, Pella Mission 39, Khâi-Ma Local Municipality, Namakwa District Municipality, Northern Cape.

E. Butler. 2019. Palaeontological Desktop Assessment for The Proposed 920 Kwp Groenheuwel Solar Plant Near Augrabies, Northern Cape Province

E. Butler. 2019. Palaeontological Desktop Assessment for the establishment of a Super Fines Storage Facility at Amandelbult Mine, Near Thabazimbi, Limpopo Province

E. Butler. 2019. Palaeontological Impact Assessment for the proposed Sace Lifex Project, Near Emalahleni, Mpumalanga Province

E. Butler. 2019. Palaeontological Desktop Assessment for the proposed Rehau Fort Jackson Warehouse Extension, East London

E. Butler. 2019. Palaeontological Desktop Assessment for the proposed Environmental Authorisation Amendment for moving 3 Km Of the Merensky-Kameni 132KV Powerline

E. Butler. 2019. Palaeontological Impact Assessment for the proposed Umsobomvu Solar PV Energy Facilities, Northern and Eastern Cape

E. Butler. 2019. Palaeontological Desktop Assessment for six proposed Black Mountain Mining Prospecting Right Applications, without Bulk Sampling, in the Northern Cape.

E. Butler. 2019. Palaeontological field Assessment of the Filling Station (Rietvlei Extension 6) on the Remaining Portion of Portion 1 of the Farm Witkoppies 393JR east of the Rietvleidam Nature Reserve, City of Tshwane, Gauteng

E. Butler. 2019. Palaeontological Desktop Assessment Of The Proposed Upgrade Of The Vaal Gamagara Regional Water Supply Scheme: Phase 2 And Groundwater Abstraction

E. Butler. 2019. Palaeontological Desktop Assessment Of The Expansion Of The Jan Kempdorp Cemetry On Portion 43 Of Farm Guldenskat 36-Hn, Northern Cape Province

E. Butler. 2019. Palaeontological Desktop Assessment of the Proposed Residential Development On Portion 42 Of Farm Geldunskat No 36 In Jan Kempdorp, Phokwane Local Municipality, Northern Cape Province

E. Butler. 2019. Palaeontological Impact Assessment of the proposed new Township Development, Lethabo Park, on Remainder of Farm Roodepan No 70, Erf 17725 And Erf 15089, Roodepan Kimberley, Sol Plaatjies Local Municipality, Frances Baard District Municipality, Northern Cape

E. Butler. 2019. Palaeontological Protocol for Finds for the proposed 16m WH Battery Storage System in Steinkopf, Northern Cape Province

E. Butler. 2019. Palaeontological Exemption Letter of the proposed 4.5WH Battery Storage System near Midway-Pofadder, Northern Cape Province

E. Butler. 2019. Palaeontological Exemption Letter of the proposed 2.5ml Process Water Reservoir at Gloria Mine, Black Rock, Hotazel, Northern Cape

E. Butler. 2019. Palaeontological Desktop Assessment for the Establishment of a Super Fines Storage Facility at Gloria Mine, Black Rock Mine Operations, Hotazel, Northern Cape:

E. Butler. 2019. Palaeontological Desktop Assessment for the Proposed New Railway Bridge, and Rail Line Between Hotazel and the Gloria Mine, Northern Cape Province

E. Butler. 2019. Palaeontological Exemption Letter of the Proposed Mixed Use Commercial Development On Portion 17 Of Farm Boegoeberg Settlement Number 48, !Kheis Local Municipality In The Northern Cape Province

E. Butler. 2019. Palaeontological Desktop Assessment of the Proposed Diamond Mining Permit Application Near Kimberley, Sol Plaatjies Municipality, Northern Cape Province

E. Butler. 2019. Palaeontological Desktop Assessment of the Proposed Diamonds (Alluvial, General & In Kimberlite) Prospecting Right Application near Postmasburg, Registration Division; Hay, Northern Cape Province

CONFERENCE CONTRIBUTIONS

NATIONAL

PRESENTATION

Butler, E., Botha-Brink, J., and F. Abdala. A new gorgonopsian from the uppermost *Dicynodon Assemblage Zone*, Karoo Basin of South Africa.18 the Biennial conference of the PSSA 2014.Wits, Johannesburg, South Africa.

INTERNATIONAL

Attended the Society of Vertebrate Palaeontology 73th Conference in Los Angeles, America. October 2012.

CONFERENCES: POSTER PRESENTATION

NATIONAL

- Butler, E., and J. Botha-Brink. Cranial skeleton of *Galesaurus planiceps*, implications for biology and lifestyle. University of the Free State Seminar Day, Bloemfontein. South Africa. November 2007.
- Butler, E., and J. Botha-Brink. Postcranial skeleton of *Galesaurus planiceps*, implications for biology and lifestyle.14th Conference of the PSSA, Matjesfontein, South Africa. September 2008:
- Butler, E., and J. Botha-Brink. The biology of the South African non-mammaliaform cynodont *Galesaurus planiceps*.15th Conference of the PSSA, Howick, South Africa. August 2008.

INTERNATIONAL VISITS

Natural History Museum, London	July 2008
Paleontological Institute, Russian Academy of Science, Moscow	November 2014