## Photos: Vodacom Telecommunication Base Station: Lephalale Army Base




Figure 1: View of the site for the proposed base station. The site consists of natural veld and is used as a game fame. No large trees will be removed.



Figure 2: View from the site to the north and access road to the site.



Figure 3: View from the site to the north-east.





Figure 5: View from the site to the south-east.






Figure 7: View from the site to south-west.






Figure 9: View from the site to the north-west.



Figure 10: View of existing Eskom line in the vicinity of the proposed site.