
SWA382169476 - MORETELE LOCAL MUNICIPALITY

Figure 1: Existing line in the project area



Figure 2: Picture showing the vegetation type in the project area








Figure 4: Picture showing road, fence and houses infrastructure in the project area

Figure 5: Picture showing another proposed pole position



Figure 6: Picture showing existing fence boundaries and electricity




Figure 7: Picture showing existing infrastructure in the project area

