

COMMENTS RECEIVED ON RE-SUBMISSION NOTIFICATION

Comments captured according to date received (as per Comments and Responses Report)

Richards Bay Combined Cycle Power Plant (CCPP)

Our Ref: SAH17/11535

Enquiries: Bernadet Pawandiwa

Tel: 033 394 6543

Email: bernadetp@amafapmb.co.za

CaseID: 11535

Date: Wednesday March 14, 2018

Page No: 1



Interim Comment

In terms of Section 38(8) of the National Heritage Resources Act (Act 25 of 1999) and the KwaZulu-Natal Heritage Act (Act 4 of 2008)

Attention: Eskom Holdings SOC Limited

Limpopo Operating Unit

Land Development and Environment Section

Project Name: Richards Bay Combined Cycle Power Plant (CCPP) Applicant: Eskom Holdings SoC Ltd (Eskom) Location: The development is proposed on Portion 2 and Portion 4 of Erf 11376 which is situated within Phase 1D of the Richards Bay Industrial Development Zone (RIDZ) located approximately 6km south west of Richards Bay and 4km south west of Alton. The project site is situated in the City of uMhlathuze Local Municipality which falls within jurisdiction of the King Cetshwayo District Municipality, KwaZulu-Natal Province. Proposed Activity: The development of a Combined Cycle Power Plant (CCPP) with a generating capacity of up to 3000MW on a project site with an extent of 71ha. The development footprint will be up to 60ha in extent.

Thank you for the opportunity to comment on this development proposal as outlined above. The Archaeological Scoping Report by Jan van der Walt and the field-based Paleontological Report by Elize Butler have been considered. While the Paleontologist did not find any fossiliferrous material on the development footprint, it is noted that both the palontological study and the archaeological desktop study confirm that the area is generally sensitive in terms of heritage values. For this reason a field based Heritage Impact Assessment is required. While the field-based paleontological study did not record any surface finds, the possibility of sub-surface finds cannot be ruled out in the dune area and therefore a protocol for finds should be submitted as part of the Heritage Impact Assessment Report to be conducted during the EIA phase. The field-based survey that covers a comprehensive history of occupation of the area and living heritage aspects should be submitted as part of the HIA report as the general area has yielded such sites.

The HIA Study should cover:

- Identification of all heritage resources in the development area and its surroundings -50m
- Assessment of the impact of the development on such heritage
- Evaluation of the impact of the development on heritage resources relative to the sustainable social and economic benefits to be derived from the development
- Results of consultation with communities affected by the proposed development and other interested and affected parties regarding the impact of the development on heritage resources.
- Consideration of alternatives if heritage resources are affected by the development
- Mitigation plans for any adverse effects during and after completion of the project
- Table of all heritage resources identified .This should show Heritage resource type, description, location, significance and reasons for this rating.



Richards Bay Combined Cycle Power Plant (CCPP)

Our Ref: SAH17/11535

Enquiries: Bernadet Pawandiwa

Tel: 033 394 6543

Email: bernadetp@amafapmb.co.za

CaseID: 11535

Date: Wednesday March 14, 2018

Page No: 2



Please download our list of Heritage Practitioners from our website www.heritagekzn.co.za.

Amafa will therefore provide further comment on the field-based full Heritage Impact Assessment Report once its submitted.

Should you have any further queries, please contact the designated official using the case number quoted above in the case header.

Yours faithfully



Bernadet Pawandiwa Senior Heritage Officer Amafa/Heritage KwaZulu Natal

James van Vuuren

Deputy Director: Support Services, Technical

Amafa/Heritage KwaZulu Natal

ADMIN:

Direct URL to case: http://www.sahra.org.za/node/406986

(DEA, Ref:)

Terms & Conditions:

- 1. This approval does not exonerate the applicant from obtaining local authority approval or any other necessary approval for proposed work.
- 2. If any heritage resources, including graves or human remains, are encountered they must be reported to Amafa immediately.
- 3. Amafa reserves the right to request additional information as required.



Savannah Public Process

From: Sharin Govender <Sharin.Govender@umhlathuze.gov.za>

Sent: Monday, March 4, 2019 2:29 PM

To: nicolene@savannahsa.com; Savannah Public Process; shaun@savannahsa.com

Cc: Almè du Plessis; Diaan Roode; Percy Langa

Subject: Richards Bay Combined Cycle Power Plant Project: IDZ 1D

Good day Savannah colleagues

You may be aware that there is a feasibility study underway for the Oil and Gas development in Richards Bay. In lieu of 1D being of strategic significance in this regard, please provide a link with all the specialist studies that have been released in the public domain.

Regards

Sharin Govender

Projects Manager: Environmental Planning

Department: City Development

City of uMhlathuze

+2735 9075174 Sharin.Govender@umhlathuze.gov.za

>>> Savannah Public Process <publicprocess@savannahsa.com> 2/19/2019 2:31 PM >>>

RICHARDS BAY COMBINED CYCLE POWER PLANT AND ASSOCIATED INFRASTRUCTURE NEAR RICHARDS BAY, KWAZULU-NATAL PROVINCE

DEA Ref.No.: To be issued

Dear Stakeholder,

Eskom Holdings SoC Ltd (Eskom) proposes to develop a Combined Cycle Power Plant (CCPP) and associated infrastructure with a generating capacity of up to 3000MW. The proposed project is to be known as the Richards Bay Combined Cycle Power Plant (CCPP). The Project site is to be located on Portion 2 and Portion 4 of Erf 11376 in the Richards Bay Industrial Development Zone (IDZ) Phase 1D, approximately 6km south west of Richards Bay and 4km south west of Alton which falls within the jurisdiction of the City of uMhlathuze Local Municipality and the King Cetshwayo District Municipality, KwaZulu-Natal Province.

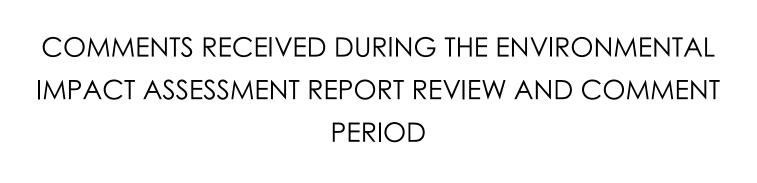
This e-mail serves to inform you as a registered Interested and Affected Party (RI&AP) and/or the organisation which you represent, that it is Eskom's intent to re-submit the application for Environmental Authorisation to continue at the initiation of the Environmental Impact Assessment Phase.

The attached letter will provide you with more information regarding the re-submission of the application for Environmental Authorisation.


Please do not hesitate to contact us should you require any additional information at this stage.

Kind regards,

Nicolene Venter



Comments captured according to date received (as per Comments and Responses Report)



F=: 033 342 8783

DAFF

Mr. T. Sibozana

T : 033 392 7721

Forestry Regulations & Support

01 April 2019

FT ThembalakheS@daff.gov.za

P/Bag X9029

Pietermaritzburg

3200

First Floor Block 2, Woodlands Drive Office Park
Cnr Woodlads Drive & Western Service Park Road
Woodmead
2191

Attention: Ms Nicolene Venter

ENVIRONMENTAL IMPACT ASSESSMENT (EIA) REPORT FOR THE PROPOSED RICHARDS BAY COMBINED CYCLE POWER PLANT (CCPP) AND ASSOCIATED INFRASTRUCTURE NEAR RICHARDS BAY, KWAZULUNATAL.

This letter serves as a notice of receipt for the above document received on the 29th March 2019. Kindly note that this document will be processed within 30 days from the date of receival, provided that all requested information is submitted to the department timeously. Should any further information be required, please do not hesitate to contact this office.

Yours faithfully

Mr. T. Sibozana

Forestry Regulations & Support

KwaZulu-Natal Forestry Management



Private Bag X 447· PRETORIA · 0001· Environment House · 473 Steve Biko, Arcadia· PRETORIA Tel (+ 27 12) 399 9372

DEA Reference: 14/12/16/3/3/2/1123 Enquiries: Mr Thando Booi

Telephone: (012) 399 9387 E-mail: TBooi@environment.gov.za

Jo-Anne Thomas Savannah Environmental (Pty) Ltd P.O. Box 148 SUNNINGHILL 2157

Telephone Number: (011) 656 3237

Email Address: joanne@savannahsa.com

PER E-MAIL / MAIL

Dear Ms Thomas

COMMENTS ON DRAFT ENVIRONMENTAL IMPACT REPORT FOR THE PROPOSED RICHARDS BAY COMBINED CYCLE POWER PLANT AND ASSOCIATED INFRASTRUCTURE IN RICHARDS BAY IN KWAZULU NATAL PROVINCE

The application form and draft Environmental Impact Report (EIR) dated March 2019 as received by this Department on 22 March 2019 refers.

This Department has the following comments on the abovementioned application:

Project description:

- The Department has noted that two components have been added to the project description on page 6 of the application form and page v under the executive summary that were not part of the project description as contained in the project application form that was submitted on 06 October 2017 and final scoping report that was accepted on 20 November 2017 i.e. dirty water retention dam and clean water retention dam as well as waste storage facilities (general and hazardous). The Department submits that the additional components might trigger the NEMWA listed activities which require waste license and were not applied for. On that note, the Department submits that the above mentioned is considered a flaw.
- Taking into consideration the additional information included in the draft EIR, please provide reasons for the
 inclusion of these two components at this stage of the EIA process. In addition the following with regard to
 the retention dams and storage facilities (general and hazardous):must be included in the report:
 - Capacity of the dams:
 - > The composition of the dirty water;
 - > Type of liners to be used
 - > The location of the storage facility;
 - > The duration of storage of the waste:
 - > The design of the storage facility; and
 - > Types of waste to be stored.

Project layout

- Please furnish an amended project lay out plan as discussed in the site inspection meeting of the 17 April 2019 and it must consider inputs from all the specialists.
- Please ensure that the amended project lay out plan clearly illustrates all the components and associated infrastructure of the project.

Alternatives

The Department has noted that Appendix 3, (3) (1) of GN R.982 of 2014, as amended has been complied
with however should there be an amendment of the alternative site, then the scope of the assessment and
the content of environmental impact report must comply with NEMA EIA regulations of 2014 as amended
(Appendix 3).

Other approvals

Please indicate if the process of obtaining an air emission license has been undertaken for this proposed development.

Specialist studies

- The Department has noted that the ecological specialist concluded that the current biodiversity offset area
 does not offer suitable habitat for wetland species, as a result it is not recommended as an offset option but
 other sites must be considered for offsetting.
- It has been noted that option 2 has been preferred by the aquatic specialist taking into consideration the development layout submitted with the draft EIR, therefore, the Department submits that inputs by the specialist be included in the final report which considered the amended layout plan.

Heritage impact assessment

Please explain why only 36 ha of the project footprint was assessed for heritage impacts whereas it stated in section 8 on page 159 of the draft EIR "that the total project footprint that is assessed for this project is 71 ha".

Public Participation Process

- Please ensure that all issues raised and comments received during the circulation of the EIR from the registered I&APs and organs of state which have jurisdiction (including this Department's Biodiversity Section, Air Quality and Climate Change Directorates) in respect of the proposed activity are adequately addressed in the final EIR.
- Proof of correspondence with the various stakeholders must be included in the final EIR, should you be unable to obtain comments, proof of the attempts that were made to obtain comments must be submitted to the Department.
- The Public Participation Process must be conducted in terms of Regulations 39, 40, 41, 42, 43 & 44 of the EIA Regulations 2014, as amended.
- Please note any new information that was not available at the time of the availability of the draft EIR for comments must be made available to both the interested and affected parties and the competent authority for comment prior to the submission of the final EIR to the competent authority for a decision.

General Comments

You are further reminded that the final EIR to be submitted to this Department must comply with all the requirements in terms of the scope of assessment and content of Environment Impact Report in accordance with Appendix 3 and Regulation 23(1) of the amended EIA Regulations, 2014.

Further note that in terms of Regulation 45 of the EIA Regulations 2014, this application will lapse if the applicant fails to meet any of the timeframes prescribed in terms of the these Regulations, unless an extension has been granted in terms of Regulation 3(7).

You are hereby reminded of Section 24F of the National Environmental Management Act, Act No 107 of 1998, as amended, that no activity may commence prior to an environmental authorisation being granted by the Department.

Yours faithfully

Mr Sabelo Malaza

Chief Director: Integrated Environmental Authorisations

Department of Environmental Affairs

Signed by: Ms Olivia Letlalo

Designation; Control Environmental Officer: Strategic Infrastructure Developments

Date: 23 042019

CC:	Deidre Herbst	Eskom Holdings SOC Ltd	Tel: (011) 800 3501	Email: Deidre.herbst@eskom.co.za
0	Mr Siza Sibande	KZN DEDTEA	Tel: (033) 264 2500	Email: siza.sibande@kznedtea.gov.za
7	Nontsundu Ndonga	City of UMhlathuze Local	Tel: (035) 907 5033	Email:Nontsundu.Ndonga@umhlathuze.g
		Municipality		ov.za



F⊒033 342 8783

DAFF

Mr. T. Sibozana

T 6033 392 7721

Forestry Regulations & Support

25 April 2019

ThembalakheS@daff.gov.za

P/Bag X9029

Pietermaritzburg, 3204091

Savannah Environmental

First Floor, Block 2

Woodlands Drive Office Park

Cnr Woodlands Drive & Western Service Park Road

Woodmead

2191

Attention: Nicolene Venter

RICHARDS BAY COMBINED CYCLE POWER PLANT (CCPP) AND ASSOCIATED INFRASTRUCTURE NEAR RICHARDS BAY, KWAZULU-NATAL PROVINCE.

The Department of Agriculture, Forestry and Fisheries (DAFF) appreciates the opportunity given to review and comment on the Draft Basic Assessment Report (DBAR) received on the 1st of April 2019 for the above mentioned project. DAFF through the Sub-Directorate Forestry Regulations and Support is mandated to regulate activities affecting natural forests and tree species protected in terms of the National Forests Act, 1998 (Act No. 84 of 1998) in South Africa.

Based on the information presented on the document received, site visit on the 17th of April 2019 and desktop analysis performed for the above-mentioned project the proposed project will have detrimental impact on wetlands and protected trees such as Sclerocarya birrea and Ficus Trichopoda. The above mentioned trees are protected in terms of National Forest Act. The Richard's Bay CCPP infrastructure will cover 71ha of Maputaland wooded grassland vegetation, however the area does not constitute a natural forest. The department supports alternative one, only if the developmental footprint have been reduced, hence the alternative number 2 is still under discussion for Biodiversity offset for Umhlathuze and Ezemvelo KZN Wild life and a new layout plan be established by Eskom and included on the final report.

Should the project be approved the following conditions should be incorporated in the EMPr and

adhered to:

a) The area should be rehabilitated using 100% indigenous tree species endemic to the area

to retain the ecosystem.

b) Should protected trees be impacted by the proposed project, a licence application be

submitted to DAFF offices in Pietermaritzburg for review and compensation of 1:3 ratio

will apply for every protected tree removed.

c) Trees of conservation importance should be rescued or transplanted to a suitable site or

incorporated to a landscaping plan and this work should be done by an Ecologist or a

vegetation Specialist.

This letter does not exempt you from considering other environmental legislations. Should any

further information be required please do not hesitate to contact this office.

Yours faithfully

Mr. Thembalakhe Sibozana

Forestry Regulations & Support - KZN



Private Bag X 447· PRETORIA · 0001· Environment House · 473 Steve Biko Road, Arcadia, PRETORIA Tel (+ 27 12) 399 9372

Reference: 14/12/16/3/3/2/1123
Enquiries: Seoka Lekota
Telephone: 012-399 9573 E-mail: SLekota@environment.gov.za

Lisa Opperman Savannah Environmental (Pty) Ltd PO Box 148 SUNNINGHILL 2147

Telephone Number: +27 (11) 656 3237
Email Address: lisa.o@savannahsa.com

PER E-MAIL

Dear Sir/Madam

COMMENTS ON THE DRAFT ENVIRONMENTAL IMPACT ASSESSMENT REPORTS OF THE PROPOSED RICHARDS BAY COMBINED CYCLE POWER PLANT (CCPP) AND ASSOCIATED INFRASTRUCTURE NEAR RICHARDS BAY, KWAZULU NATAL PROVINCE

The Directorate: Biodiversity Conservation reviewed and evaluated the above-mentioned reports including its specialist's studies. Based on the information provided in the DEIR, specialist reports and the findings of the site visit that took place on the 17th April 2019. The following recommendations can be regarded as final and must be included in the Environmental Authorisation as conditions:

- The layout plan for the proposed development must be amended to cater for the revised work from Eskom Biodiversity section to reduce the impacts on wetlands found within the plant footprint,
- Search and Rescue of all protected species and species of biodiversity concern must be conducted before vegetation clearance,
- The biodiversity offset area to the north and conservation area to the south of the project site must be regarded as no-go areas,
- A permit must be obtained from the relevant authorities for the removal or destruction of indigenous, protected or endangered plant or animal species,
- All areas with habitat rich and high concentration of flora and fauna must be avoided,
- Rescue operation of all listed species suitable for translocation within the development footprint that cannot be avoided must be conducted. Affected individuals must be trans-located to a similar habitat outside the development footprint and marked for monitoring purposes,
- The Plant Rescue and Protection Plan must be compiled by ecological specialist and be implemented, and
- Recommendations in the Fauna and Flora Specialist Reports must be adhered to during construction and operational phases.

The overall biodiversity objective is to minimize loss to biodiversity as possible. In order to achieve this objective the above mentioned recommendations must be adhered to.

Yours faithfully

Mr Stanley Tshitwamulomoni Acting Director: Biodiversity Conservation **Department of Environmental Affairs**

Date: 26 April 2019

Savannah Public Process

From: Lizell Stroh <StrohL@caa.co.za> Sent: Tuesday, April 30, 2019 8:58 AM

To: Savannah Public Process; nicolene@savannahsa.com; mabel@savannahsa.com RE: EXTENSION OF REVIEW PERIOD: PROPOSED RICHARDS BAY COMBINED CYCLE Subject:

POWER PLAN

Attachments: Development around an Airport.pdf

Kindly note that application have to be send to obstacles@caa.co.za and (Please see "Obstacle Applications, Management & Control" on http://www.caa.co.za/Pages/Contact%20Us/Contact-Us-Midrand.aspx .

The Obstacle Application process & procedure is published on http://www.caa.co.za/Pages/Obstacles/Urgentnotices.aspx. Also see "Obstacle Application Process" under "Important Links" on the right hand side of the page which explains the process. Also see "Guidance documents" (1.Development Around Aerodromes) & "Forms" (CA139-27) published under "Important Links".

When submitting the Obstacle Application Form (CA139-27) please attach all the supporting documents you attached to this email. Please copy myself (strohl@caa.co.za) when submitting the applications.

Please contact me should you have any questions regarding this matter as we will gladly try to assist.

Please correspond with the Airport Management as an effected party.

Kind regards

SOUTH AFRICAN

AUTHORITY

Lizell Stroh Obstacle Inspector

PANS-OPS Section Air Navigation Services Department

Tel: +27 11 545 1232 | Mobile: +27 083 461 6660

Email: Strohl@caa.co.za| www.caa.co.za

Follow us on 📙 🚮



From: Savannah Public Process <publicprocess@savannahsa.com>

Sent: Monday, 29 April 2019 11:52

To: nicolene@savannahsa.com; mabel@savannahsa.com

Subject: EXTENSION OF REVIEW PERIOD: PROPOSED RICHARDS BAY COMBINED CYCLE POWER PLAN

Dear Stakeholders and Interested and Affected Parties,

The public participation process for the above-mentioned project has reference.

Please note that the original review period on the draft EIAr, as communicated, is being extended by 2 weeks until Friday, 10 May 2019 in order to accommodate requests from various parties.

You are kindly requested to please submit your written comments before, but no later than **Friday, 10 May 2019**.

Thank you to those stakeholders and Interested and Affected Parties who submitted their written comments on the draft EIAr.

Kind regards,

Nicolene Venter

Public Participation and Social Consultant | Savannah Environmental (Pty) Ltd Tel: +27 (0)11 656 3237 | Fax: +27 (0)86 684 0547

SAWEA Award for Leading Environmental Consultant for Wind Projects in 2013 & 2015



Confidentiality and Disclaimer Notice: This email contains the South African Civil Aviation Authority (SACAA) confidential information intended only for the person to whom it is addressed and access to this e-mail by anyone else is unauthorized. Any recipient who is not a named addressee is not entitled to read the rest of the email or disclose its contents to any person or take copies. An incorrect addressee is requested to notify SACAA immediately by return email. Whilst all reasonable steps are taken to ensure the accuracy and integrity of information and data transmitted electronically and to preserve the confidentiality thereof, no liability or responsibility whatsoever is accepted if information or data is, for whatever reason, corrupted or does not reach its intended destination. In the event that this e mail is of a personal nature and not business related, the recipient must note that this e-mail is not authorised by, or sent on behalf of the senders employer.

This email has been scanned for email related threats and delivered safely by Mimecast. For more information please visit http://www.mimecast.com

SOUTH AFRICAN



Information Document

Development around Aerodromes

Developers planning developments and more specifically housing developments around aerodromes should take cognisance of the following: -

- The most critical part of flight is the take off. Far less critical but never the less still potentially dangerous is the landing.
- 2. An incident relating to a take off and landing should be rated as probable, i.e. it will happen, sooner or later.
- 3. The noise of any aircraft taking off is in the vicinity of 100 decibel ⁽¹⁾ (dB). At 60 m above the ground, a sound level of more than 100 dBA ⁽²⁾ can be realised. (See SANS standard below).

The extent of existing and future aircraft noise over a proposed development must be determined to ensure that the township layout and land uses are in line with **Chapter 6 of the Draft White Paper on National Civil Aviation Policy** and the applicable laws.

Failure to comply with the above will result in the creation of an environment that is not compatible with residential and associated land uses.

- 4. High levels of exhaust gasses emitted at low levels especially at take off where aircraft engines are at maximum power.
- 5. Risk of chemical pollutants like fuel, lubricants and pesticides (from crop spraying aircraft) etc.
- 6. Navigation equipment of different types, radiating electromagnetic energy in different frequency bands. From the Medium Frequency (MF) band (low hundreds of Kilohertz below the "Broadcast AM band"), to the Very High Frequency (VHF) band (above the "Broadcast FM" band starting at 108 Megahertz), to the Ultra High Frequency (UHF) band (above M-net and e-TV frequencies) and to frequencies in the Microwave bands are used on and around aerodromes. These

⁽¹⁾ The decibel (dB) is used to measure sound level. The dB is a logarithmic unit used to describe a ratio where the log base is 10. 10 dB would represent a 10-fold increase, 20 dB a 100-fold increase, 60 dB a million fold increase etc., in the level.

⁽²⁾ The decibel A-weighted (dBA) relates to the response of the human ear where 0dB is the threshold of hearing, i.e. the smallest sound a human can hear.

facilities are most often placed on the extended centre line of runways. The effects of long term radiation from navigation equipment especially on children that could be playing in the vicinity of such equipment, has not been proven. The only safeguard from electromagnetic radiation is distance.

7. Structures built in the near vicinity of an aerodrome, especially in the approach path to a runway, has the potential to interfere with the proper operation of navigational equipment, both on the ground and on airborne equipment. In addition, expected spin-offs from such developments such as lights, sunlight reflections from roofs, trees that will grow high in time and smoke also have the potential to endanger aviation.

Furthermore, factories in the vicinity of aerodromes emitting large volumes of hot air/gasses can seriously affect the flying conditions of aircraft by producing high velocity ascending airflow being replaced by high velocity descending airflow. This could head to loss of control of aircraft by the rapid succession of down then up and down again forces exerted on aircraft, which in severe cases could also lead to structural damage to aircraft.

It can hence reasonably be deduced that especially the approach areas to an aerodrome are neither safe nor healthy to live in. It is against this background, that the areas in line with a runway was traditionally zoned for "Agriculture" in the immediate proximity of an aerodrome and for "Light industry" in the adjacent area.

SANS Standard 10117

	2
Type of district	Equivalent continuous day/night rating levels (Latery) dBA
RESIDENTIAL DISTRICTS2	-
 a) Low Density (<25 units/hectare) (Schools, churches, educational) 	45
 b) Medium Density (<25 to 100 units/hectare) (Schools, churches, educational) 	50
c) High Density (>100 units/hectare) (Schools, churches, educational, conference) NON-RESIDENTIAL DISTRICTS	, 55
 d) Commercial districts (Retail shopping, offices, consulting rooms) 	80
e) Commercial' industrial districts (Central business, district motor trade, warehousing, etc)	85
f) Agriculture (livestock and breeding) Cemeteries	65
 g) Industrial (Manufacturing, assembly, repairing, packaging, bus depots, builders yards, etc) 	70
h) Agriculture, land tenure, (not livestock), pionic facilities, open	75
spaces (vacant land)	- 66
i) Forbidden areas – no development allowed	>80

Source: SABS 0117 (Ed.2)

The following should be noted: -

It is clear that all legislation effecting such development is seldom properly investigated, especially as far as noise is concerned.

From a national level, noise is regulated by six acts, namely:

- The Constitution of the Republic of South Africa Act, 1996 (Act No. 108 of 1996).
- The Environment Conservation Act, 1989 (Act No 73 of 1989).
- The Standards Act, 1982 (Act No 30 of 1982).
- The Road Traffic Act, 1996 (Act No 93 of 1996). (And attendant Regulations).
- The Civil Aviation Act, 2009, (Act No 13 of 2009).
- The Occupational Health and Safety Act, 1993 (Act No 85 of 1993).

Other relevant legislation is:

EIA Regulations
National/Provincial Noise Control Regulations.
National Policy on Aircraft Noise and Engine Emissions.

Issues

- i) The legal proving of noise impact/noise disturbance/noise nuisance requires that an appropriate scientific and technical approach be applied in any investigation/evaluation of any noise-related problem.
- ii) Requirements placed on new developments/rezoning/consent uses regarding noise impact evaluation require a uniform and scientific approach.

Scope and Details

- Noise measurement and calculations shall be undertaken in accordance with the appropriate standards. Reference to a standard is deemed to be a reference to the latest edition of that standard.
- ii) The procedure set out in **SANS 10328 (SABS 0328),** Methods for Environmental Noise Impact Assessments shall be used as a guide for all noise impact investigations.
- iii) SANS 10103:2003, The Measurement and Rating of Environmental Noise with Respect to Land Use, Health, Annoyance and to Speech Communications is to be used as the specific reference for the acceptable rating levels for noise in districts.

 Also all noise measurement surveys are to be undertaken in accordance with this standard.
- iv) **SANS 10210 (SABS 0210),** Calculating and Predicting Road Traffic Noise is to be used to calculate *supplementary* controlled areas related to road traffic **as** well as any road traffic problem noise levels.

- v) SANS 10117:2003, Calculation and Prediction of Aircraft Noise around Airports for Land Use Purposes is to be used to calculate the noisiness index related to the establishment of supplementary controlled areas around airports and military air bases.

 SANS 10117 specifies that the Integrated Noise Model (INM) which has been developed and issued by the Federal Aviation Administration (FAA) is to be used to calculate the noise contours around airports.
- vi) SANS 10357 (SABS 0357), The Calculation of Sound Propagation by the Concave Method is to be used for the calculation of supplementary controlled areas related to any major noise source(s).
- vii) The procedures set out in SANS 10181 (SABS 0181), The Measurement of Noise Emitted by Road Vehicles when Stationary and SANS 10205 (SABS 0205), The Measurement of Noise Emitted by Motor Vehicles in Motion will be used for the monitoring of individual motor vehicles.
- viii) Procedures are set out in the various SABS ISO Acoustics Codes of Practice.

It is most likely that most, if not all of the development will fall in an area where the noise level would exceed the 55 dBA limit set for residential development.

- Section 24 of the Constitution provides that "everyone has the right ... to an environment that is not harmful to their health or well-being; and ... to have the environment protected for the benefit of present and future generations through reasonable legislative and other measures that
- (i) prevent pollution and ecological degradation;
- (ii) promote conservation; and
- (iii) secure ecologically sustainable development and use of natural resources while promoting justifiable economic and social development."

The Constitution thus, compels government to give effect to people's environmental rights and places government under a legal duty to act as a responsible custodian of the nation's environment. This would apply to developments around airports.

CIVIL AVIATION REGULATIONS, 2011 to the CIVIL AVIATION ACT, 2009 (ACT NO 13 OF 2009)

Regulations from The Civil Aviation Act relating to Obstacles (Extract)

Obstacle limitations and markings outside aerodrome or heliport 139.01.30

- (1) All objects, whether temporary or permanent, which project above the horizontal surface within a specified radius of 8 kilometers as measured from the aerodrome reference point should be marked as specified in Document SA-CATS 139.
- (2) Any other object which projects the horizontal surface beyond these radii or above the conical surface and which constitutes a potential hazard to aircraft must be marked as specified in Document SA-CATS 139.
- (3) Buildings or other objects which will constitute an obstruction or potential hazard to aircraft moving in the navigable air space in the vicinity of an aerodrome, or navigation aid, or which will adversely affect the performance of the radio navigation or instrument lading systems, must not be erected or allowed to come into existence without the prior approval of the Director.
- (4) No buildings or objects higher than 45 meters above the mean level of the landing area, or, in the case of a water aerodrome or heliport, the normal level of the water, must without the approval of the Director be erected within a distance of 8 kilometer measured from the nearest point on the boundary of an aerodrome or heliport.
- (5) No building, structure or object which projects above a slope of 1 in 20 and which is within 3000 meters measured from the nearest point on the boundary of an aerodrome or heliport must, without the prior approval of the Director be erected or be allowed to come into existence.
- (6) No building, structure or other object which will project above the approach, transitional or horizontal surfaces of an aerodrome or heliport must, without the prior approval of the Director, be erected or allowed to come into existence.
- (7) The obstacle limitation surface as prescribed in Document SA-CATS 139 must be clear of any penetration of obstacles temporary or otherwise.
- (8) In the event of a conflict of interest between land use authorities and air space users, air safety must be regarded as predominant and not to be compromised by land development projects or other obstacles.

Protection of radio sites 171.03.3

No structure or object, whether natural or artificial, which have the potential of interfering or degrading radio signals for the purpose of aviation safety, shall be allowed to come in existence or to move or be moved within the surfaces and slopes as prescribed in the Document SA-CATS 171.

Endangering safety 91.01.10

(1) No person shall, through any act or omission -

- (a) endanger the safety of an aircraft or person therein; or
- (b) cause or permit an aircraft to endanger the safety of any person or property.
- (2) No person shall cause, by any means, a beam of light or other energy source, either visible or not, to be emitted towards any aircraft or air traffic control tower or any person therein such that there would be the potential for causing blindness or otherwise adversely affecting the ability of such person to safely carry out his or her duties.

Part 188.00.1 Makes non compliance of the above an offence

- 1. In accordance with the Civil Aviation Regulations (CAR) to the Civil Aviation Act (Act 13 of 2009), the standards of the International Civil Aviation Organisation (ICAO) are applicable.
- 2. ICAO annex 14 stipulates that all new developments in the approach area shall be below 1,6% (slope of 1: 62,5), if a slope of not exceeding 2% (slope of 1:50) does not already exist. In which case this slope (2% or lower) shall be maintained. The approach area starts at a point 60 m beyond the end of the runway and 150 m either side of the extended centre line, diverging by 15% (10 degrees) outwards from this point outwards.

Conclusion

The aerodrome license holder should register safeguarding maps with the Local Planning Authorities and should receive, from the Local Planning Authority, copies of applications for developments in and within the vicinity of the aerodrome.

If against the above background, developers still persist on continuing with development, the existence of mentioned dangers should be reflected in the establishment conditions.



Enquiries: Mr. Muzi Mdamba

lmibuzo :

Navrae

Telephone: 035 780 0313

Ucingo : Telefoon:

Private Bag

: X20018 Isikhwama Seposi: Empangeni

Privaat Sak : 3800

DEA Reference:

Inkomba: N/A Verwysing:

Fax

: 035 780 0315

iFeksi Faks

Date

: 10 May 2019 Usuku Datum

Fax Transmission

Savannah Environmental (Pty) Ltd PO Box 148 Sunninghill 2157 **Johannesburg**

ATT: Nicolene Venter

email: publicprocess@savannahsa.com

Dear Sir

COMMENTS ON THE ENVIRONMENTAL IMPACT ASSESSMENT REPORT FOR THE PROPOSED RICHARDS BAY COMBINED CYCLE POWER PLANT (CCP) AND ASSOCIATED INFRASTRUCTURE NEAR RICHARDS BAY, KWAZULU-NATAL PROVINCE

- 1. The Environmental Impact Assessment report (EIAR) for the aforementioned development received by this department for comments refers.
- 2. This Department recognizes the need for power generation and supply interventions for this area in order to ensure the reliable and desirable supply of electricity at all times. Hence the significance of this project.
- 3. However, while this fact is acknowledged, environmental limits and constraints are also a reality for the development of this nature as the development of the Combined Cycle Power Plant (CCPP) is proposed in an environmentally constrained area. Nevertheless, it is pleasing that the EIAR in the form of specialist studies undertaken has identified and also attempted to address some of the key negating environmental issues that could possible impede the success of the project if not fully considered.

- 4. Notwithstanding the abovementioned milestones in the process, the only concerning aspect of the project is the failure of the applicant in ensuring alignment of the gas supply project and its associated infrastructure with the CCPP. KZNEDTEA would like to encourage that the commissioning of the approval processes for the gas supply project be aligned with the CCPP project or atleast commitments be made on the projected timeframes of commencing and eventually finalizing this project. An idea of running the plant with diesel for a prolonged period will not be supported instead of gas. It is therefore recommended that the applicant provide details on the progress of the approval of the gas supply infrastructure before the issuing of environmental authorization of the CCPP, should it be authorized.
- 5. To this end, the department is satisfied that the EIAR in its current format meet the requirements of the NEMA EIA Regs 2014.

For Head of Department

Yours faithfull

Department of Economic Development, Tourism and Environmental Affairs



P.O. Box 1018, Durban, 4000. 88 Joe Slovo Street, Southern Life Building, Durban, 4001 Tel: (031) 336 2700, Fax: (031) 305 9915, www.dws.gov.za

Savannha Environmental

P. O. Box 148

Sunninghill

2157

10 May 2019

Enq: Ms Lwandle Sibango Ref No: 16/2/7/W12F/D1 DEA Ref: 14/12/16/3/3/2/1027

Tel: 031 336 2760

email: sibangol@dws.gov.za

ATTENTION: Ms Nicolene Venter

Dear Madam

RE: ENVIRONMENTAL IMPACT ASSESSMENT REPORT (EIAR): RICHARDS BAY COMBINED CYCLE POWER PLANT (CCPP) PROJECT WITHIN UMHLATHUZE LOCAL MUNICIPALITY

Reference is made to the Environmental Impact Assessment Report (EIAR) with reference: 14/12/16/3/3/2/1027, received by the Department of Water and Sanitation (Department). This Department has the following comments:

(A) SPECIFIC COMMENTS

- 1. Reference is made to:
- (a) Page 1 of this EIAR which states that the during the impact phase by independent wetland and biodiversity specialist investigations on site, it was concluded that a wetland offset plan would be required to address significant residual impacts ...:
- (b) Page 3 of this EIAR which states that the main infrastructure associated with the facility includes, amongst others,
 - Dirty Water Retention dam and Clean Water Dams;
 - Storm water channels;
 - A water treatment plant...;
- (c) Page 10 of this EIAR which states that some wetland features are located within the project site. The wetlands located within the project site are considered to be in a largely natural state and are ecologically important;
- (d) Page 68 69 of this EIAR (Table 6.3) which lists water uses associated with the proposed project, identified in terms of the National Water Act (NWA) which require authorisation;

- (e) Page 87 103 of this EIAR (Table 6.8): a review of legislative requirements applicable to the proposed development, which identified activities triggered in terms of the National Water Act (NWA).
- 1.1. The Applicant is reminded (as stated in our letter dated 18 Sept 2017) that the above statements clearly confirm that this project must be authorised by this office in terms of Section 21 of the National Water Act (NWA).
- 1.2. It is the responsibility of the Applicant to identify all water uses applicable to the activity in terms of Section 21 of the NWA.
- 1.3. The Applicant is reminded to contact the Department's Licensing Administrator, Ms Zama Hadebe, (031 336 2767/2700) for a Pre- Water Use Authorisation meeting. Such a meeting will assist to determine all water uses requiring authorisation and provide guidance on the requirements in this regard.

2. Reference is made to:

- (a) Page 24 of this EIAR which states that water potable water is to be sourced from the uMhlathuze Municipality Water Works;
- (b) Page 25 of this EIAR which states that water of industrial quality will be provided by the municipality ...;
- (c) Page 24 of this EIAR which states that sanitation during construction and operation of the Richards Bay CCPP a connection to the municipal sewer pipeline will be established for sanitation purposes at the plant;
- (d) Page 25 of this EIAR which states that waste water from the plant will be discharged to the municipal system;
- (e) Page 25 of this EIAR which states that waste water produced from the CCPP will be generated from the demineralised water treatment system, Boiler Blowdown Recovery System and the Condensate Polisher System. The waste water will be neutralised before discharge to the municipality;
- (f) Page 25 of this EIAR which states that waste water containing oil will include waste water from ground-run-offs, and therefore the effluent is expected to contain grit and silt. An oil separator will be installed and a secondary oil water separator will be required to refine the waste water prior to discharging it to the local municipality sewage treatment plant.
- 2.1. This Department reiterates the request indicated in our letter dated 18 Sept 2017 that the Applicant is required to provide this office with a Service Level Agreement (SLA) between the project proponent and the Water Services Authority that will provide the services. Such a SLA should include, amongst others,
- 2.1.1. Confirmation of sustainability of potable and industrial water services i.e. capacity of

the source and supporting infrastructure.

2.1.2. Confirmation of sustainability of waste water services: capacity of supporting

infrastructure (pipelines, manholes, pump stations, etc) to withstand both anticipated

qualities above and additional quantities.

N.B.

The applicant is reminded that since this development, parts of it, and its infrastructure are

located within the regulated area then this project must be authorised by this department prior

to commencement of the activity. Therefore the applicant is required to apply for a Water Use

Licence as the activity will not be a permissible water use as stipulated in Section 22 of the

National Water Act, Act 36 of 1998.

A regulated area is an area within 1:100 year floodline or within a horizontal distance of 100m

(whichever is greatest) of a watercourse in terms of the National Water Act, Act 36 of 1998 and

an area within 500m radius from a boundary of a wetland in terms of the General Authorisation

No 509 of 27 July 2016.

Notwithstanding the above, the responsibility rests with the Applicant to identify any source

or potential source of pollution from his undertaking and to take appropriate measures to

prevent any pollution of the environment. Failure to comply with the requirements of the

National Water Act (Act 36 of 1998) could lead to legal action being instituted against the

Applicant.

10 MAY 2019

For REGIONAL HEAD: KWAZULU NATAL

LLLS/IIIs 16725

Savannah Public Process

From:Savannah Public ProcessSent:Friday, June 21, 2019 7:58 AMTo:Stephanus Petrus Viljoen

Cc: Ross Hoole

Subject: RE: Comment on EIA Report: Richards Bay Combined Cycle Power Plant

Dear Stephanus.

Thank you for the feedback below.

Kind regards,

Nicolene Venter

Public Participation & Social Consultant | Savannah Environmental (Pty) Ltd Tel: +27 (0)11 656 3237 | Cell: +27 (0)60 978 8396 | Fax: +27 (0)86 684 0547 SAWEA Award for Leading Environmental Consultant for Wind Projects in 2013 & 2015

From: Stephanus Petrus Viljoen < Stephanus. Viljoen@drdlr.gov.za>

Sent: Thursday, June 20, 2019 12:33 PM

To: Savannah Public Process <publicprocess@savannahsa.com>

Cc: Ross Hoole <ross.hoole@drdlr.gov.za>

Subject: RE: Comment on EIA Report: Richards Bay Combined Cycle Power Plant

Hi Nicolene,

We were able to download the documentation.

From our side we will only comment on issues related to Land Reform. It is important to note that a land claim was lodged against the property. We are looking into the status of this claim and will provide additional information shortly.

We trust the above to be in order but should you require any further information please do not hesitate to contact our offices on (033) 264 1401 or (033) 264 1419.

Kind Regards

Stephan Viljoen Pr. Pln A/077/2008 (BTRP)

Chief Town and Regional Planner Spatial Planning and Land Use Management (KZN) Dept. of Rural Development & Land Reform

Cell: 072 074 7218 Tel: 033-264 1419 Fax: 033-264 1413

Website: www.ruraldevelopment.gov.za e-mail: stephanus.viljoen@drdlr.gov.za

From: Savannah Public Process [mailto:publicprocess@savannahsa.com]

Sent: 20 June 2019 12:25

To: Stephanus Petrus Viljoen < Stephanus.Viljoen@drdlr.gov.za>

Cc: Ross Hoole < ross.hoole@drdlr.gov.za >

Subject: RE: Comment on EIA Report: Richards Bay Combined Cycle Power Plant

Dear Stephan,

With reference to our e-mail trail below, I am just following up whether your Department was successful with downloading the Report and relevant Appendices.

Would you also please be so kind and inform us whether your Department will be submitting written comments.

Please do not hesitate to contact us should your Department require any additional information.

Kind regards,

Nicolene Venter

Public Participation & Social Consultant | Savannah Environmental (Pty) Ltd Tel: +27 (0)11 656 3237 | Cell: +27 (0)60 978 8396 | Fax: +27 (0)86 684 0547 SAWEA Award for Leading Environmental Consultant for Wind Projects in 2013 & 2015

From: Savannah Public Process

Sent: Wednesday, June 12, 2019 4:35 AM

To: Stephanus Petrus Viljoen <Stephanus.Viljoen@drdlr.gov.za>

Cc: Ross Hoole <ross.hoole@drdlr.gov.za>

Subject: RE: Comment on EIA Report: Richards Bay Combined Cycle Power Plant

Dear Stephan,

Please find herewith the Release Code to access the Report and Appendices on our website: TYFyYd^C8t

I am also sending the documents to you via WeTransfer.

Please do not hesitate to contact us should you experience any problems with downloading the documents.

Kind regards,

Nicolene Venter

Public Participation & Social Consultant | Savannah Environmental (Pty) Ltd Tel: +27 (0)11 656 3237 | Cell: +27 (0)60 978 8396 | Fax: +27 (0)86 684 0547 SAWEA Award for Leading Environmental Consultant for Wind Projects in 2013 & 2015

From: Stephanus Petrus Viljoen < Stephanus.Viljoen@drdlr.gov.za>

Sent: Tuesday, June 11, 2019 12:56 PM

To: Savannah Public Process < publicprocess@savannahsa.com>

Cc: Ross Hoole <ross.hoole@drdlr.gov.za>

Subject: Comment on EIA Report: Richards Bay Combined Cycle Power Plant

Good Day Nicolene,

We have been tasked to comment on the "Proposed Richards Bay Combined Cycle Power Plant (CCPP) And Associated Infrastructure near Richards Bay, Kwazulu Natal Province".

We received the letter requesting comment from our national office but not the CD.

Could you please make the documentation available via Dropbox (or similar method)?

We trust the above to be in order but should you require any further information please do not hesitate to contact our offices on (033) 264 1401 or (033) 264 1419.

Kind Regards

Stephan Viljoen Pr. Pln A/077/2008 (BTRP)

Chief Town and Regional Planner Spatial Planning and Land Use Management (KZN)

Dept. of Rural Development & Land Reform

Cell: 072 074 7218 Tel: 033-264 1419 Fax: 033-264 1413

Website: www.ruraldevelopment.gov.za e-mail: stephanus.viljoen@drdlr.gov.za





Directorate: Spatial Planning and Land Use Management, KwaZulu-Natal, Branch SPLUM, 83 Peter Kerchhoff (Chapel) Street, Pietermaritzburg, Private Bag X9000, Pietermaritzburg, 3200. Tel (033) 264 1400, Fax (033) 264 1413.

Enquires: SP Viljoen File Ref: RBCCPP

Savanah Environmental (Pty) Ltd. First Floor, Block 2 5 Woodlands Drive Office Park **WOODMEAD** 2191

Attention: Nicolene Venter

Dear Madam/Sir

COMMENT ON THE PROPOSED RICHARDS BAY COMBINED CYCLE POWER PLANT

With reference to the above-mentioned matter, the Department of Agriculture, Land Reform and Rural Development (The Department) thank you for the opportunity to comment on the Proposed Development of the Richards Bay Combined Cycle Power Plant (RBCCPP).

From a socio-economic perspective the Department supports in principle the proposed RBCCPP based on the following aspects:

- Number of direct and indirect employment opportunities created during the construction phase (temporary employment) as well as the opportunities created during the operational Phase (Permanent employment),
- The skills development programme during the construction phase which leads to empowerment
 of the neighbouring community, and the long term positive impact this will have on general
 household income.
- The potential increased production capability of the Richards Bay Special Economic Zone (RBSEZ), and the subsequent realisation of the Strategic Plans of the uMhlathuze Local Municipality.
- The limited negative impact the proposed development will have on the surrounding environment, since the site is situated within the area earmarked for the RBSEZ.

It needs to be noted that a Restitution Land Claim was lodged against the property, it is still under investigation and it has not yet been gazetted. The claim covers a large portion of land, and due to the complexity thereof, we can unfortunately not give timeframes for processing and finalisation of this claim.

We trust the above to be in order. Should you require any additional information, please contact us at your earliest convenience.

Yours faithfully

Mr SP Viljoen

Chief Town and Regional Planner

Spatial Planning and Land Use Management (KZN)

Department of Agriculture, Land Reform & Rural Development

Date: 2019 / 06 / 28



5 Mark Strasse Civic Centre Business District Private Bag X1004 R chards Bay 3900 Et reg@umhlathuse gov ra T- 035 907 5000 F- 035 907 5444/5/6/7 Toll Free No. 0800 222 827

www.umhlathuze.gov.za

Your ref:

Contact: Sharin Govender

Our file ref:

In response to DMS

1335580;13420774;1342075;

No: Date: 1342080-90 27 June 2019

Savannah Environmental (Pty) Ltd

PO Box 148

SUNNINGHILL

2157

ATTENTION: Ms Nicolene Venter

Email: publicprocess@savannahsa.com/ nicolene@savannahsa.com/

Dear Madam

COMMENTS ON ENVIRONMENTAL IMPACT ASSESSMENT REPORT FOR ESKOM'S COMBINED CYCLE POWER PLANT ON PORTION 2 11376, PHASE 1D, RICHARDS BAY

Thank you for affording the City of uMhlathuze an extended opportunity to comment on the Environmental Impact Assessment (EIA) for the above project. We have afforded due diligence in reviewing the lengthy documentation provided. In the course of reviewing such, we have had to further engage key affected parties. Our comments are accordingly set out as follows:

1. Background, Policy Framework and Strategic Imperatives

- 1.1. At the outset the Municipality wishes to highlight the strategic nature of the project to meet the country's future energy needs.
- 1.2. The above is particularly significant in the context of being signatory to the Conference of the Parties Paris (Climate Change) Agreement and subsequent



- Nationally Determined Contributions, which South Africa is required to comply with.
- 1.3. Further, Chapter 5 of the National Development plan (NDP) charts a clear path for transitioning into a low carbon economy to avert dangerous levels of climate change. The NDP is explicit on reducing emissions below a baseline of 34 % by 2020 and 42 % by 2025 to align with projections of below 1.5 degrees global temperature increase.
- 1.4. South Africa is currently the 13th highest Greenhouse Gas emitter per capita GDP in the world as a result of coal fired power stations. (uMhlathuze Climate Action Plan 2018). In meeting the above targets, the country would have to diversify its energy mix. Gas to power is in this regard, considered a secure energy source to augment this supply.
- 1.5. Hence, in line with the above and provisions set out in the draft National Resource plan, the Department of Energy has allocated 2000 MG of Gas to Energy development for Richards Bay. The geographic placement is strategic considering supply of natural gas and further transmission to the South Africa's hinterland.
- 1.6. In support of the above and in advancing Government's Operation Phakisa, the uMhlathuze council reserved land for Gas to Power Development. The preferred site, Phase 1 D, was carefully selected based on:
 - proximity to planning a gas import facility at the Port of Richards Bay;
 - o Planning of gas servitudes and electricity transmission lines;
 - o Transport linkages (road, rail and maritime);
 - historic EIA approval for the particular site for a chemically-blended pulp paper mill;
 - the Environmental Management Framework for Richards Bay IDZ and Port Expansion;
 - o Land use and zoning of the property; and
 - o Disaster management considerations.

2. Design Considerations

2.1 The Municipality notes the design capacity of the combined cycle gas plant as 1000 MW above the Department of Energy gas allocation for the region.

- 2.2 Of particular concern to the Municipality however is the use of Diesel as a back-up fuel source. The switch from Gas to Diesel is also not explained in terms of probability, frequency nor duration.
- 2.3 We wish to emphasize that the burning of diesel as a fuel source would be contrary to the policy and strategic objectives mentioned under the above section.
- 2.4 The unbundling of applications relating to the (a) Gas plant, (b) the respective Gas import facility at the Port, and (c) associated transmission lines, is understood and accepted. The granting of this application however must be subject to the availability of natural gas to supply the Gas plant.

3. Climate Change Assessment

- 3.1 The Climate change assessment, based on SANS/an ISO standards, is noted. The expectation however was to further report emission aspects in terms of current reporting protocols by utilizing accepted platforms (eg. the Carbon Disclosure Project).
- 3.2 A further expectation of the specialist scope was to have a baseline assessment of Greenhouse gases based on projected emissions factors. Such would need to expand to transport and even waste emission sources.
- 3.3 Carbon Capture and storage mentioned on Page 12 of the above assessment cannot be considered as greenhouse gas mitigation as its impacts have not been assessed as part of this application.
- 3.4 Use of Biogas as a fuel source as back up is supported and which the Municipality can play a support role on in facilitating discussions around sourcing of biomass.
- 3.5 The position regarding the project not contributing to localized climate impacts on Page 21 contradicts findings in the same report on Page 18 that 0.37 tonnes CO2 equivalent would be produced. The view offered by the municipality is that CO2 is a greenhouse gas contributor and therefore linked to climate change regardless of locality. The municipality can moreover vouch that localized climate change impacts have been experienced. (uMhlathuze Vulnerability Assessment 2010, Climate Change Action Plan 2018).

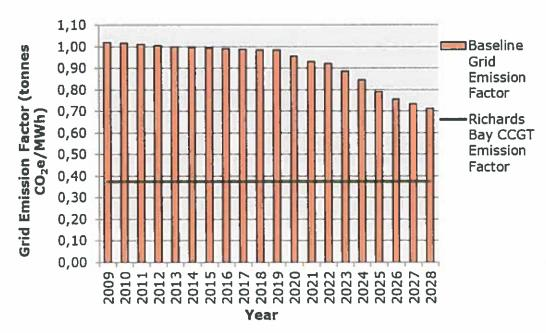


Figure 1: Comparison of annual emissions factors and project case in Page 18 of the Climate Change Assessment

- 3.6 The comparison between Baseline grid emission and the proposed gas to power plant on page 18 is useful. Clarity is however sought as to whether the Baseline Grid Emission Factor refers to CO2 e/ per unit energy from conventional coal fired power stations.
- 3.7 A further expectation of the climate change assessment for this project was to report on climate adaptation actions. This would include amongst others, water; stormwater; biodiversity and landscaping etc.

4. Biodiversity

- 4.1 The ecological and water resource assessment documents potential loss and impact of threatened fauna species as of High Sensitivity. It was not clear in terms of mitigation however, whether there would be a need for translocation and recreation of habitat to offset unavoidable impacts.
- 4.2 The proposed offset proposal of adoption of Portion 1 of 11376, which is Municipal owned and zoned conservation, misrepresents discussions held amongst stakeholders. This is raised following conclusions made by the biodiversity specialist that the adjacent land parcel did not sufficiently meet the offset required to develop Portion 2 of 11376.

- 4.3 The municipality requests that a formal biodiversity offset proposal be drafted, in agreement with the Municipality, EKZN Wildlife and any other relevant party. The agreement must amongst other information contain:
 - Property administration implications (land owner negotiations; alienation etc);
 - Clearly defined roles and responsibilities for the offset, noting that the Municipal mandate is limited in terms of fulfilling the role of a biodiversity management agent for the offset; and
 - Statutory processes, if any, that would need to be followed for formalizing the offset.

5. Air Quality

- 5.1 The air quality assessment confirms the detrimental impact of SO2 from Diesel as a fuel source.
- 5.2 The assessment is silent on compatibility with surrounding land uses, in particular with Mondi Pulp Mill.
- 5.3 A schedule trade permit would be required in terms of Municipal Environmental health bylaws.

6. Transport Planning and Civil Services

- 6.1 The recommendations of the Traffic Impact Assessment are accepted subject to review thereof as further details emerge and project specifics change. Design of intersections, including signaling thereof, must be submitted to the Transportation and Road Planning unit of the Municipality.
- 6.2 A civil engineering report is required for municipal approval, amongst which must include:
 - Water demand, inclusive of a water conservation strategy
 - Energy demand (where applicable). A detailed energy efficiency strategy must also be devised. Such must assess plant operations and design considerations
 - Stormwater management plan, inclusive of details of dewatering and hydrological engineering needed to develop the site.
 - 7.3 A geotechnical investigation is required to establish founding soil conditions. This is imperative considering the high water table evident in specialist reports

7. Spatial Planning and Land Use

- 7.1 The uMhlathuze Spatial Development framework makes reference to gas to power development as a strategic infrastructure imperative to unlock economic growth.
- 7.2 The zoning of portion 2 of 11376 is confirmed as High Impact Industry and suitable for Gas to Power development. The applicant would however be required to consult with the Land use management unit of the Municipality to ensure compliance with the uMhlathuze Spatial Planning and Land use Bylaw and Land use Scheme.
- 7.3 The zoning of Portion 3 of 11376 is confirmed as Conservation.

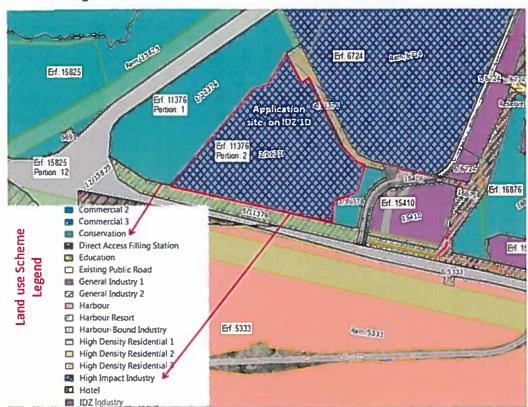


Figure 2: Land Use scheme for the application site/s

7.4 The site layout may be subject to change following building plan submission.

8. Disaster Management

8.1 The handling of LNG is widely accepted to be a significant disaster management risk. Yet, the operational parameters and functioning of the facility is still vague to ascertain exact disaster management implications. It is hence requested that the developer fulfills the obligation of a comprehensive capacity building program/



training to render an efficient emergency response in the event of a gas leak, explosion, fire or any other disaster.

- 8.2 The recommendations of the quantitative risk assessment must be strictly adhered to.
- 8.3 The HAZOP study must amongst other considerations include:
 - Other Major Hazardous installations in the vicinity of the proposed gas to power plant;
 - Cumulative HAZOP assessment with the Gas import Facility and pipeline corridors;
 - Emergency response preparedness of Disaster management teams; and
 - Impact on major transport networks (Road, rail and maritime)

You are welcome to direct further queries regarding the above to Ms. Sharin Govender of the office of the Deputy Municipal Manager: City Development on Tel.: 035 9075174; Mobile: 0824504187; or email: Sharin.Govender@umhlathuze.gov.za.

Yours faithfully

NONTSUNDU'NDONGA Pr Pln A/080/2008

DEPUTY MUNCIPAL MANAGER: CITY DEVELOPMENT

DMS 1341521

Lisa Opperman

From: Sharin Govender < Sharin.Govender@umhlathuze.gov.za>

Sent: Monday, July 8, 2019 9:40 AM

To: Tobile Bokwe; Warren Funston; 'Koogendran Govender'; Tinyiko Masondo; Mpho

Muswubi; 'nelsonpa@eskom.co.za'; 'Anita Rautenbach';

Dominic.wieners@kznwildlife.com; Percy Langa; Jo-Anne Thomas; Lisa Opperman;

Andrew Husted

Cc: Thobeka Dlamini; Neeran Maharaj; Siboniso Zungu; Brenda Strachan

Subject: 000000Re: Richards Bay CCPP Project - Telecon to discuss the Wetland Offset Strategy

Dear Lisa

Unfortunately I am committed on other work engagements and would not be able to participate in the telecon.

As uMhlathuze Municipality, and further to our EIA comment submission relating to the subject matter, we wish to provide the following inputs

- 1. Based on the specialists findings, as well as historic agreements with Ezemvelo re Phase ID, Portion 1 of Erf 11376 does not adequately address the biodiversity offset requirements for the CCPP.
- 2. Additional areas must be investigated. It would be preferred if such area is spatially and ecologically connected to Portion 1.
- 3. We accept there are challenges in fulfilling the previous Pulp United MoA (ie in terms of proclaiming the 3 lakes in question)
- 4. Without preempting resolutions from today's discussion, a biodiversity offset around Lake Nsezi would be a viable option.
- 5. the uMhlathuze water stewardship partnership (uWASP) COULD be a vehicle to implement management actions relating to the above. Details regarding the uWASP can be forwarded on to this committee for further consideration of its appropriateness.
- 6. If agreed, a needs assessment would need to be undertaken to clearly determine net biodiversity gains of the offset, nature of activities to achieve such, roles and responsibilities and even associated capital costs involved

I hope these inputs would assist resolve this matter

Kind regards Sharin



Planning Division: IEM Section

Enquiries: Dominic Wieners

Your Ref: None Provided

Savannah Environmental PO Box 148 Sunninghill 2157

09 July 2019

ATTENTION: NICOLENE VENTER

Dear Ms Venter

PROPOSED RICHARDS BAY COMBINED CYCLE POWER PLANT (CCPP) AND ASSOCIATED INFRASTRUCTURE

District Municipality: King Cetshwayo

The Draft Environmental Impact Assessment Report (EIR), and the associated specialist reports for the abovementioned application has been reviewed by the Ezemvelo KZN Wildlife (Ezemvelo) IEM Planning Committee.

It is submitted that the significance of the cumulative loss of wetlands and associated biodiversity has been adequately assessed, and the recommendation for a plan to consider the cumulative loss for the larger catchment is supported. In addition, the conclusion drawn that the applicant should involve themselves in the conservation of other wetland opportunities is also supported, and Ezemvelo supports the realization of this through an Offset Plan for the project.

It must be noted however that the review of the specialist reports has highlighted some concerns with regards the proposed offset areas. The report refers to an "MOU Offset Area", and additionally to Option 2 receiving areas. It is brought to your attention that through the historical IDZ EIA process (the receiving site falls on an IDZ land parcel), offset areas were agreed to and it was resolved through an MOU between Ezemvelo and the Umhlatuze Municipality which receiving areas would be proclaimed – MOU Attached. It should be noted that progress has been halted since the signing of the MOU. During the initial engagements with stakeholders, the proposal was mooted that, as part of the offset discussions required for developing the proposed Combined Cycle Power Plant (CCPP), that Eskom would be able to assist the Municipality with support for the proclamation of these areas. These discussions were held in absence of the baseline information presented in the EIR, that the wetlands on Portion 1 would not suffice to address the residual impact resulting in the loss of wetlands on Portion 2. In addition, the risk of the CCPP to Portion 1, has been identified to render this as a sub-optimal choice as a wetland offset receiving area.

P O Box 13053, Cascades, 3202 • 1 Peter Brown Drive, Montrose, 3202 • Tel: +27 33 845 1346 Fax: +27 33 845 1499 www.kznwildlife.com

In the context of the above, it is strongly advised that the project team draft an offset management plan, which clearly outlines:

- The objectives of the offset,
- The possible alternatives for offset receiving areas with an assessment of respective positive and negative attributes for each potential alternative. The list should also indicate land ownership and possible constraints, how the area is to be secured, what the outcomes of each alternative would be in terms of contribution to the required offset, what finance mechanisms and controls would be required for the long term provisions and possible liabilities, and what involvement would be required from other stakeholders.
- The best recommended offset receiving alternative.
- Recommended management interventions to achieve best practicable conservation outcomes on the ground, which satisfy the objectives of the offset.
- Recommended programme for offset implementation, with realistic timeframes and measurable stages for auditing purposes.
- Recommended appropriate legal mechanism for securing offset receiving area in perpetuity, or for the length of the impact.
- Recommended members of the Offset Oversight Committee.

It should be noted that programmes such as clearing of alien invasive weeds for a period of 2 years on their own, for example, would not suffice as an acceptable on the ground conservation outcome. It is however, recommended as part of a management approach for rehabilitation of the offset receiving area.

Ezemvelo looks forward to working together with the applicant in securing suitable offset receiving areas which would address the requirements above, and which would satisfy offset principlesⁱ and the specific objectives.

Should you wish to discuss any of the points raised above or should any further biodiversity issues arise please do not hesitate to contact our offices.

Yours sincerely

Coordinator IEM

For CEO: EZEMVELO KZN WILDLIFE

DATE: 09 July 2019

C:\Dom\Alternative Energy\11636_RichardsBayCCPP\11636_RichardsBayCCPP_OfficialComment_090719

cc: Sharin Govender (City of Umhlatuze), Warren Funston (Eskom)

¹ You are referred to Section 2.3 of Ezemvelo KZN Wildlife (2013) Comprehensive Guideline for Biodiversity Offsets: KwaZulu-Natal Province, South Africa for a list of principles guiding biodiversity offsets, adapted and drawn from internationally used principles.



In line with Smart City principles to improve productivity &

City of uMhlathuze is Going Live with SAP ERP in July 2019

>>> Lisa Opperman 7/5/2019 9:20 AM >>>

Good Day,

Please note that the wetland specialist is not available for the call today (05 July) due to a family emergency. Please can we move the call to Monday 08 July @ 11:00?

Kindly accept the calendar invitation for the telecon to be held on Monday 08 July 2019 at 11:00.

The purpose of the call is to discuss the wetland offset strategy of the Richards Bay CCPP project. Please use the dial-in details below:

- 1). Participants to call: **0862 000 000** | +27 862 000 000 (international callers)
- 2). Select option 1
- 3). Dial 19735#

Please let me know should you require any further information.

Kind regards

Lisa




t: +27 (0) 11 656 3237 f: +27 (0) 86 684 0547 Lisa Opperman

Environmental Consultant

e: lisa.o@savannahsa.com c: +27 (0) 84 920 3111

SAWEA Award for Leading Environmental Consultant on Wind Projects in 2013 & 2015

COMMENTS RECEIVED DURING THE <u>REVISED</u> ENVIRONMENTAL IMPACT ASSESSMENT REPORT REVIEW AND COMMENT PERIOD (to be included in Final ElAr)





Eastern Region

58 Van Eck Place, Mkondeni, Pietermaritzburg, 3200 PO Box 100410, Scottsville, South Africa, 3209 Tel +27 (0) 33 3928100 Fax +27 (0) 33 3863365

Offices in Val de Grace – Pretoria (Head Office), Cape Town, Port Elizabeth

Reference:

11/5/3 - 2/29 - Gen

15 August 2017

Your Ref:

Direct Line:

033 3928100

Date: Email:

Website:

www.nra.co.za

Savannah Environmental P O Box 148 **SUNNINGHILL** 2145

Creating

Attention: Gabriele Stein

wealth through

Dear Madam

NATIONAL ROUTE N2/29

infrastructure

ENVIRONMENTAL IMPACT ASSESSMENT PROPOSED DEVELOPMENT OF THE RICHARDS BAY COMBINED CYCLE POWER PLANT (CCPP) AND ASSOCIATED INFRASTRUCTURE ON A SITE NEAR RICHARDS BAY, KWA ZULU NATAL

Your abovementioned EIA refers.

From the drawing supplied it is not clear if you will be near a National Route our comments are set out below in the event that it does traverse or runs parallel to a National Route.

Any powerline and associated infrastructure that crosses or runs parallel to the National Road or placed within SANRAL's (The South African National Roads Agency SOC Ltd) building restriction area which is 60 metres from the Road Reserve Boundary needs SANRAL's approval.

Once a route has been approved and finalised and falls within 60 metres parallel or crosses the National Road will have to be submitted to SANRAL's Eastern Region for approval.

Formal application shall be made to this office on an encroachment form which can be made available at the time of application and must be completed by the service owner.

Yours faithfully

For Regional Manager

Eastern Region

SA National Roads Agency SOC Ltd

From: Futhi Mathebula Transnet Freight Rail JHB <Futhi.Mathebula@transnet.net>

Sent: 21 August 2017 13:23

To: Gonnie Nadasen Transnet Freight Rail DBN

Cc: gabriele@savannahsa.com; Vuyo Keswa Transnet Freight Rail JHB; Benny

Molaba Transnet Freight Rail JHB; Basil Louw Transnet Freight Rail JHB

Subject: FW: EIA PROCESS - RICHARDS BAY COMBINED CYCLE POWER PLANT, KZN -

NOTIFICATION OF AVAILABILITY OF SCOPING REPORT FOR REVIEW AND

INVITATION TO PUBLIC MEETING

Attachments: Reply Form.pdf; Eskom CCPP Scoping Review & PM_21.08.17.pdf

Follow Up Flag: Follow up Flag Status: Completed

Hi Gabriele

Do you have a locality plan depicting the proposed activities versus Transnet Freight Rail properties so that we are able to comment comprehensively? Gonnie, who at Central Region is the area manager of this area. So that they can assist attend public participation if need be?

Futhi

From: Gabriele Stein [mailto:gabriele@savannahsa.com]

Sent: 21 August 2017 12:46 PM

Subject: EIA PROCESS - RICHARDS BAY COMBINED CYCLE POWER PLANT, KZN - NOTIFICATION OF AVAILABILITY OF

SCOPING REPORT FOR REVIEW AND INVITATION TO PUBLIC MEETING

Dear Stakeholder

Eskom Holdings SoC Ltd (Eskom) proposes to develop a Combined Cycle Power Plant (CCPP) and associated infrastructure with a generating capacity of up to 3000MW. The proposed project is to be known as the Richards Bay Combined Cycle Power Plant (CCPP). The Project site is to be located on Portion 2 and Portion 4 of Erf 11376 in the Richards Bay Industrial Development Zone (IDZ) Phase 1D, approximately 6km south west of Richards Bay and 4km south west of Alton which falls within the jurisdiction of the City of uMhlathuze Local Municipality and the King Cetshwayo District Municipality, KwaZulu-Natal Province. The Richards Bay CCPP is approximately 71ha in extent.

The development of the Richards Bay CCPP requires that Environmental Authorisation (EA) be obtained from the National Department of Environmental Affairs (DEA), the Competent Authority (CA), in consultation with the KZN Department of Economic Development, Tourism and Environmental Affairs (EDTEA), the Local Commenting Authority, in accordance with the National Environmental Management Act (No. 107 of 1998) (NEMA) and the provisions of the 2014 Environmental Impact Assessment (EIA) Regulations, as amended on 07 April 2017, published in GNR 324 to GNR 327.

Savannah Environmental (Pty) Ltd has been appointed as the independent Environmental Assessment Practitioner (EAP), responsible for undertaking an Impact Assessment process (Scoping and EIA) to identify and assess all potential environmental impacts associated with the project for the area as identified, and propose appropriate mitigation and management measures in an Environmental Management Programme (EMPr). As part of these environmental studies, Interested and/or Affected Parties (I&APs) will be actively involved through the public participation process.

A Scoping Report is available for review and comment. The report can be viewed at the Richards Bay Public Library, Civic Centre, 05 Mark Strasse, from **21 August 2017** – **20 September 2017**. Please refer to the attached letter for details regarding the availability of the Scoping Report for review and comment and the public meetings details.

Please do not hesitate to contact me if you have any queries in this regard.

Kind regards,

Gabriele Stein

Public Participation and Social Consultant

Savannah Environmental (Pty) Ltd

Tel: 27 11 656 3237

Fax: 086 684 0547

Email: gabriele@savannahsa.com

www.savannahsa.com

From: Gabriele Stein < gabriele@savannahsa.com>

Sent: 24 August 2017 08:58

To: 'Futhi Mathebula Transnet Freight Rail JHB'; 'Gonnie Nadasen Transnet Freight

Rail DBN'

Cc: 'Vuyo Keswa Transnet Freight Rail JHB'; 'Benny Molaba Transnet Freight

Rail JHB'; 'Basil Louw Transnet Freight Rail JHB'

Subject: RE: EIA PROCESS - RICHARDS BAY COMBINED CYCLE POWER PLANT, KZN -

NOTIFICATION OF AVAILABILITY OF SCOPING REPORT FOR REVIEW AND

INVITATION TO PUBLIC MEETING

Attachments: Richards Bay CCGT Project - Landowners Map - 22.08.17.jpg

Hi Futhi,

Please find the landowners map attached as requested. We will be meeting with Vuyo Keswa on 30 August 2017 to discuss the project further.

Kind regards,

Gabriele Stein

Public Participation and Social Consultant | Savannah Environmental (Pty) Ltd

Tel: +27 (0)11 656 3237 | Fax: +27 (0)86 684 0547

SAWEA Award for Leading Environmental Consultant for Wind Projects in 2013 & 2015

From: Futhi Mathebula Transnet Freight Rail JHB [mailto:Futhi.Mathebula@transnet.net]

Sent: 21 August 2017 13:23

To: Gonnie Nadasen Transnet Freight Rail DBN <Gonnie.Nadasen@transnet.net>

Cc: gabriele@savannahsa.com; Vuyo Keswa Transnet Freight Rail JHB ________ Benny Molaba

Transnet Freight Rail JHB Basil Louw Transnet Freight Rail JHB

Subject: FW: EIA PROCESS - RICHARDS BAY COMBINED CYCLE POWER PLANT, KZN - NOTIFICATION OF AVAILABILITY OF SCOPING REPORT FOR REVIEW AND INVITATION TO PUBLIC MEETING

Hi Gabriele

Do you have a locality plan depicting the proposed activities versus Transnet Freight Rail properties so that we are able to comment comprehensively? Gonnie, who at Central Region is the area manager of this area. So that they can assist attend public participation if need be?

Futhi

From: Gabriele Stein [mailto:gabriele@savannahsa.com]

Sent: 21 August 2017 12:46 PM

Subject: EIA PROCESS - RICHARDS BAY COMBINED CYCLE POWER PLANT, KZN - NOTIFICATION OF AVAILABILITY OF

SCOPING REPORT FOR REVIEW AND INVITATION TO PUBLIC MEETING

Dear Stakeholder

Eskom Holdings SoC Ltd (Eskom) proposes to develop a Combined Cycle Power Plant (CCPP) and associated infrastructure with a generating capacity of up to 3000MW. The proposed project is to be known as the Richards Bay Combined Cycle Power Plant (CCPP). The Project site is to be located on Portion 2 and Portion 4 of Erf 11376 in the Richards Bay Industrial Development Zone (IDZ) Phase 1D, approximately 6km south west of Richards Bay and 4km south west of Alton which falls within the jurisdiction of the City

of uMhlathuze Local Municipality and the King Cetshwayo District Municipality, KwaZulu-Natal Province. The Richards Bay CCPP is approximately 71ha in extent.

The development of the Richards Bay CCPP requires that Environmental Authorisation (EA) be obtained from the National Department of Environmental Affairs (DEA), the Competent Authority (CA), in consultation with the KZN Department of Economic Development, Tourism and Environmental Affairs (EDTEA), the Local Commenting Authority, in accordance with the National Environmental Management Act (No. 107 of 1998) (NEMA) and the provisions of the 2014 Environmental Impact Assessment (EIA) Regulations, as amended on 07 April 2017, published in GNR 324 to GNR 327.

Savannah Environmental (Pty) Ltd has been appointed as the independent Environmental Assessment Practitioner (EAP), responsible for undertaking an Impact Assessment process (Scoping and EIA) to identify and assess all potential environmental impacts associated with the project for the area as identified, and propose appropriate mitigation and management measures in an Environmental Management Programme (EMPr). As part of these environmental studies, Interested and/or Affected Parties (I&APs) will be actively involved through the public participation process.

A Scoping Report is available for review and comment. The report can be viewed at the Richards Bay Public Library, Civic Centre, 05 Mark Strasse, from **21 August 2017 – 20 September 2017**. Please refer to the attached letter for details regarding the availability of the Scoping Report for review and comment and the public meetings details.

Please do not hesitate to contact me if you have any queries in this regard.

Kind regards,

Gabriele Stein

Public Participation and Social Consultant

Savannah Environmental (Pty) Ltd

Tel: 27 11 656 3237

Fax: 086 684 0547

Email: gabriele@savannahsa.com

www.savannahsa.com



OFFICE OF THE REGIONAL LAND CLAIMS COMMISSIONER: KWAZULU-NATAL

139 Langalibalele Street, PIETERMARITZBURG, 3200, Private Bag X 9120, PIETERMARITZBURG, 3200 Tel: (033) 341 2600 | Fax: (033) 342 2881

Your Ref:

Enquiries: Lynn Boucher

Savannah Environmental (Pty) Ltd First Floor, Block 2, Woodlands Drive Office Park cnr Woodlands Drive & Western Service Road **WOODMEAD** 2191

Dear Sir/Madam

REQUEST INFORMATION ON PROPERTY: LAND CLAIM

We acknowledge receipt of your enquiry received on 11 August 2017 and advise that our records indicate that no claims for restitution in terms of the provisions of the Restitution of Land Rights Act, 22 of 1994 (as amended) have been lodged in respect of the properties described as **Portion 2 and Portion 4 of Erf 11376, Richards Bay.**

Whilst great care is taken to verify the accuracy of the information regarding all claims, the Regional Land Claims Commission will not be held responsible for any damage or loss suffered as a result of information furnished in this regard as there are claims lodged with the Commission which are not yet captured in our database as they are not yet published in the relevant government gazette.

Regards

MR N. MDLULI

MANAGER: INFORMATION AND RECORDS MANAGEMENT

DATE: 22 August 2017

From: John Geeringh

Sent: 22 August 2017 11:34

To: Gabriele Stein

Subject: RE: EIA PROCESS - RICHARDS BAY COMBINED CYCLE POWER PLANT, KZN -

NOTIFICATION OF AVAILABILITY OF SCOPING REPORT FOR REVIEW AND

INVITATION TO PUBLIC MEETING

Follow Up Flag: Follow up Flag Status: Completed

Please send me the BID or a locality map. I seem to have misplaced previous information I had on this project.

Regards John

From: Gabriele Stein [mailto:gabriele@savannahsa.com]

Sent: 21 August 2017 12:46 PM

Subject: EIA PROCESS - RICHARDS BAY COMBINED CYCLE POWER PLANT, KZN - NOTIFICATION OF AVAILABILITY

OF SCOPING REPORT FOR REVIEW AND INVITATION TO PUBLIC MEETING

Dear Stakeholder

Eskom Holdings SoC Ltd (Eskom) proposes to develop a Combined Cycle Power Plant (CCPP) and associated infrastructure with a generating capacity of up to 3000MW. The proposed project is to be known as the Richards Bay Combined Cycle Power Plant (CCPP). The Project site is to be located on Portion 2 and Portion 4 of Erf 11376 in the Richards Bay Industrial Development Zone (IDZ) Phase 1D, approximately 6km south west of Richards Bay and 4km south west of Alton which falls within the jurisdiction of the City of uMhlathuze Local Municipality and the King Cetshwayo District Municipality, KwaZulu-Natal Province. The Richards Bay CCPP is approximately 71ha in extent.

The development of the Richards Bay CCPP requires that Environmental Authorisation (EA) be obtained from the National Department of Environmental Affairs (DEA), the Competent Authority (CA), in consultation with the KZN Department of Economic Development, Tourism and Environmental Affairs (EDTEA), the Local Commenting Authority, in accordance with the National Environmental Management Act (No. 107 of 1998) (NEMA) and the provisions of the 2014 Environmental Impact Assessment (EIA) Regulations, as amended on 07 April 2017, published in GNR 324 to GNR 327.

Savannah Environmental (Pty) Ltd has been appointed as the independent Environmental Assessment Practitioner (EAP), responsible for undertaking an Impact Assessment process (Scoping and EIA) to identify and assess all potential environmental impacts associated with the project for the area as identified, and propose appropriate mitigation and management measures in an Environmental Management Programme (EMPr). As part of these environmental studies, Interested and/or Affected Parties (I&APs) will be actively involved through the public participation process.

A Scoping Report is available for review and comment. The report can be viewed at the Richards Bay Public Library, Civic Centre, 05 Mark Strasse, from **21 August 2017** – **20 September 2017**. Please refer to the attached letter for details regarding the availability of the Scoping Report for review and comment and the public meetings details.

Please do not hesitate to contact me if you have any queries in this regard.

Kind regards,

Gabriele Stein

Public Participation and Social Consultant

Savannah Environmental (Pty) Ltd

Tel: 27 11 656 3237

Fax: 086 684 0547

Email: gabriele@savannahsa.com

www.savannahsa.com

NB: This Email and its contents are subject to the Eskom Holdings SOC Ltd EMAIL LEGAL NOTICE which can be viewed at http://www.eskom.co.za/Pages/Email_Legal_Spam_Disclaimer.aspx

From: Gabriele Stein < gabriele@savannahsa.com>

Sent: 22 August 2017 11:50 To: 'John Geeringh'

Subject: RE: EIA PROCESS - RICHARDS BAY COMBINED CYCLE POWER PLANT, KZN -

NOTIFICATION OF AVAILABILITY OF SCOPING REPORT FOR REVIEW AND

INVITATION TO PUBLIC MEETING

Attachments: Richards Bay CCPP BID.PDF

Hi John

Please find the BID attached.

Kind regards

Gabriele Stein

Public Participation and Social Consultant | Savannah Environmental (Pty) Ltd

Tel: +27 (0)11 656 3237 | Fax: +27 (0)86 684 0547

SAWEA Award for Leading Environmental Consultant for Wind Projects in 2013 & 2015

From: John Geeringh [mailto:GeerinJH@eskom.co.za]

Sent: 22 August 2017 11:34

To: Gabriele Stein <gabriele@savannahsa.com>

Subject: RE: EIA PROCESS - RICHARDS BAY COMBINED CYCLE POWER PLANT, KZN - NOTIFICATION OF AVAILABILITY

OF SCOPING REPORT FOR REVIEW AND INVITATION TO PUBLIC MEETING

Please send me the BID or a locality map. I seem to have misplaced previous information I had on this project.

Regards

John

From: Gabriele Stein [mailto:qabriele@savannahsa.com]

Sent: 21 August 2017 12:46 PM

Subject: EIA PROCESS - RICHARDS BAY COMBINED CYCLE POWER PLANT, KZN - NOTIFICATION OF AVAILABILITY

OF SCOPING REPORT FOR REVIEW AND INVITATION TO PUBLIC MEETING

Dear Stakeholder

Eskom Holdings SoC Ltd (Eskom) proposes to develop a Combined Cycle Power Plant (CCPP) and associated infrastructure with a generating capacity of up to 3000MW. The proposed project is to be known as the Richards Bay Combined Cycle Power Plant (CCPP). The Project site is to be located on Portion 2 and Portion 4 of Erf 11376 in the Richards Bay Industrial Development Zone (IDZ) Phase 1D, approximately 6km south west of Richards Bay and 4km south west of Alton which falls within the jurisdiction of the City of uMhlathuze Local Municipality and the King Cetshwayo District Municipality, KwaZulu-Natal Province. The Richards Bay CCPP is approximately 71ha in extent.

The development of the Richards Bay CCPP requires that Environmental Authorisation (EA) be obtained from the National Department of Environmental Affairs (DEA), the Competent Authority (CA), in consultation with the KZN Department of Economic Development, Tourism and Environmental Affairs (EDTEA), the Local Commenting Authority, in accordance with the National Environmental Management Act (No. 107 of 1998) (NEMA) and the provisions of the 2014 Environmental Impact Assessment (EIA) Regulations, as amended on 07 April 2017, published in GNR 324 to GNR 327.

Savannah Environmental (Pty) Ltd has been appointed as the independent Environmental Assessment Practitioner (EAP), responsible for undertaking an Impact Assessment process (Scoping and EIA) to identify and assess all potential environmental impacts associated with the project for the area as identified, and propose appropriate mitigation and management measures in an Environmental Management Programme (EMPr). As part of these environmental studies, Interested and/or Affected Parties (I&APs) will be actively involved through the public participation process.

A Scoping Report is available for review and comment. The report can be viewed at the Richards Bay Public Library, Civic Centre, 05 Mark Strasse, from **21 August 2017 – 20 September 2017**. Please refer to the attached letter for details regarding the availability of the Scoping Report for review and comment and the public meetings details.

Please do not hesitate to contact me if you have any queries in this regard.

Kind regards,

Gabriele Stein

Public Participation and Social Consultant

Savannah Environmental (Pty) Ltd

Tel: 27 11 656 3237

Fax: 086 684 0547

Email: <u>gabriele@savannahsa.com</u>

www.savannahsa.com

NB: This Email and its contents are subject to the Eskom Holdings SOC Ltd EMAIL LEGAL NOTICE which can be viewed at http://www.eskom.co.za/Pages/Email Legal Spam Disclaimer.aspx

Lizelle Stroh From:

22 August 2017 12:41 Sent:

Gabriele Stein To:

RE: EIA PROCESS - RICHARDS BAY COMBINED CYCLE POWER PLANT, KZN -Subject:

NOTIFICATION OF AVAILABILITY OF SCOPING REPORT FOR REVIEW AND

INVITATION TO PUBLIC MEETING

Attachments: Pylon Geographic co ordinates.xls; Solar Park footprint corners.xls

Your EIA process notice forms part of our approval from the SACAA with regard to PV farms

There is a SACAA process whereby permission is applied for wrt obstacles which could pose an aviation hazard. More information can be obtained at http://www.caa.co.za. Click on information for industry 'Obstacles' on the LHS. Forms, Part 139-27 and submit on the form itself.

- Kindly provide a .kml (Google Earth) file reflecting the footprint of the proposed development site including the proposed overhead electric power line route that will evacuate the generated power to the national grid.
- Also indicate the **highest** structure of the project & the Overhead electric power transmission line.
- Note that there may be other wind farms and PV farms in the area. Unique names are preferable.
- Please always use the proposed PV farm name in the Subject box when corresponding via email with this office and indicate the name & address which should appear on the CAA approval/decline letter.
- There is an assessment fee of R820 per application.
- For billing purposes: company name VAT nr. and postal details.
- Kindly ensure that all the above data is forwarded. Incomplete data causes unnecessary delays.

Kind regards

Lizell Stroh

Obstacle Inspector

PANS-OPS (Procedures for Air Navigation Services-Aircraft Operations)

Air Navigation Services

Follow us on 📙 🚮 👩



Based on the ICAO USOAP CMA 2017 audit preliminary outcome

The leading CAA in Africa!

We are committed to keeping you safe in the sky!



From: Gabriele Stein [mailto:gabriele@savannahsa.com]

Sent: 21 August 2017 12:46 PM

Subject: EIA PROCESS - RICHARDS BAY COMBINED CYCLE POWER PLANT, KZN - NOTIFICATION OF AVAILABILITY

OF SCOPING REPORT FOR REVIEW AND INVITATION TO PUBLIC MEETING

Dear Stakeholder

Eskom Holdings SoC Ltd (Eskom) proposes to develop a Combined Cycle Power Plant (CCPP) and associated infrastructure with a generating capacity of up to 3000MW. The proposed project is to be known as the Richards Bay Combined Cycle Power Plant (CCPP). The Project site is to be located on Portion 2 and Portion 4 of Erf 11376 in the Richards Bay Industrial Development Zone (IDZ) Phase 1D, approximately 6km south west of Richards Bay and 4km south west of Alton which falls within the jurisdiction of the City of uMhlathuze Local Municipality and the King Cetshwayo District Municipality, KwaZulu-Natal Province. The Richards Bay CCPP is approximately 71ha in extent.

The development of the Richards Bay CCPP requires that Environmental Authorisation (EA) be obtained from the National Department of Environmental Affairs (DEA), the Competent Authority (CA), in consultation with the KZN Department of Economic Development, Tourism and Environmental Affairs (EDTEA), the Local Commenting Authority, in accordance with the National Environmental Management Act (No. 107 of 1998) (NEMA) and the provisions of the 2014 Environmental Impact Assessment (EIA) Regulations, as amended on 07 April 2017, published in GNR 324 to GNR 327.

Savannah Environmental (Pty) Ltd has been appointed as the independent Environmental Assessment Practitioner (EAP), responsible for undertaking an Impact Assessment process (Scoping and EIA) to identify and assess all potential environmental impacts associated with the project for the area as identified, and propose appropriate mitigation and management measures in an Environmental Management Programme (EMPr). As part of these environmental studies, Interested and/or Affected Parties (I&APs) will be actively involved through the public participation process.

A Scoping Report is available for review and comment. The report can be viewed at the Richards Bay Public Library, Civic Centre, 05 Mark Strasse, from **21 August 2017** – **20 September 2017**. Please refer to the attached letter for details regarding the availability of the Scoping Report for review and comment and the public meetings details.

Please do not hesitate to contact me if you have any queries in this regard.

Kind regards,

Gabriele Stein

Public Participation and Social Consultant

Savannah Environmental (Pty) Ltd

Tel: 27 11 656 3237

Fax: 086 684 0547

Email: gabriele@savannahsa.com

www.savannahsa.com

This email has been scanned for email related threats and delivered safely by Mimecast. For more information please visit http://www.mimecast.com

From: Bernadet

Sent: 22 August 2017 15:45

To: 'Gabriele Stein'

Subject: RE: EIA PROCESS - RICHARDS BAY COMBINED CYCLE POWER PLANT, KZN -

NOTIFICATION OF AVAILABILITY OF SCOPING REPORT FOR REVIEW AND

INVITATION TO PUBLIC MEETING

Good day

Thank you for notifying Amafa. Comment will be published on the SAHRIS facility on www.sahra.org.za once we have received proof of payment (currently R700) and site photos/case images. The payment details are on the cover sheet of the Need and Desirability Form J(NID-Notice of Intention to Develop Form) available on the Amafa website www.heritagekzn.co.za.

Kind regards
Bernadet Pawandiwa
Senior Heritage Officer
Archaeology Compliance/Permits
Amafa /Heritage KwaZulu -Natali
P.O. Box 2685
Pietermaritzburg

110001111011020016		
3201		

"Stand up for what is right even if you stand alone."

Suzy Kassem

From: Gabriele Stein [mailto:gabriele@savannahsa.com]

Sent: 21 August 2017 12:46 PM **To:** undisclosed-recipients:

Subject: EIA PROCESS - RICHARDS BAY COMBINED CYCLE POWER PLANT, KZN - NOTIFICATION OF AVAILABILITY

OF SCOPING REPORT FOR REVIEW AND INVITATION TO PUBLIC MEETING

Dear Stakeholder

Eskom Holdings SoC Ltd (Eskom) proposes to develop a Combined Cycle Power Plant (CCPP) and associated infrastructure with a generating capacity of up to 3000MW. The proposed project is to be known as the Richards Bay Combined Cycle Power Plant (CCPP). The Project site is to be located on Portion 2 and Portion 4 of Erf 11376 in the Richards Bay Industrial Development Zone (IDZ) Phase 1D, approximately 6km south west of Richards Bay and 4km south west of Alton which falls within the jurisdiction of the City of uMhlathuze Local Municipality and the King Cetshwayo District Municipality, KwaZulu-Natal Province. The Richards Bay CCPP is approximately 71ha in extent.

The development of the Richards Bay CCPP requires that Environmental Authorisation (EA) be obtained from the National Department of Environmental Affairs (DEA), the Competent Authority (CA), in consultation with the KZN Department of Economic Development, Tourism and Environmental Affairs (EDTEA), the Local Commenting Authority, in accordance with the National Environmental Management Act (No. 107 of 1998) (NEMA) and the provisions of the 2014 Environmental Impact Assessment (EIA) Regulations, as amended on 07 April 2017, published in GNR 324 to GNR 327.

Savannah Environmental (Pty) Ltd has been appointed as the independent Environmental Assessment Practitioner (EAP), responsible for undertaking an Impact Assessment process (Scoping and EIA) to identify and assess all potential environmental impacts associated with the project for the area as identified, and propose appropriate mitigation and management measures in an Environmental Management Programme (EMPr). As part of these environmental studies, Interested and/or Affected Parties (I&APs) will be actively involved through the public participation process.

A Scoping Report is available for review and comment. The report can be viewed at the Richards Bay Public Library, Civic Centre, 05 Mark Strasse, from **21 August 2017 – 20 September 2017**. Please refer to the attached letter for details regarding the availability of the Scoping Report for review and comment and the public meetings details.

Please do not hesitate to contact me if you have any queries in this regard.

Kind regards,

Gabriele Stein

Public Participation and Social Consultant

Savannah Environmental (Pty) Ltd

Tel: 27 11 656 3237

Fax: 086 684 0547

Email: gabriele@savannahsa.com

www.savannahsa.com

From: Jabulisile Zondo (ER Temp)

Subject: RE: EIA PROCESS - RICHARDS BAY COMBINED CYCLE POWER PLANT, KZN -

NOTIFICATION OF AVAILABILITY OF SCOPING REPORT FOR REVIEW AND

INVITATION TO PUBLIC MEETING

Good day Gabriele

Kindly find below circular from SANRAL regarding Draft Basic Assessment Reports.

ENVIRONMENTAL SCOPING AND IMPACT ASSESSMENT REPORT SUBMISSIONS

The South African National Roads Agency SOC Ltd (SANRAL) hereby notifies you that all Scoping Environmental Impact Assessment Reports submitted to this office for comments shall conform to the following requirements:

- 1. All reports must be submitted as a hard copy via courier or normal mail.
- 2. Submissions must be A4 DIN size (210x297mm) and be bound on the left side.
- 3. Cover letter fully describing the purpose of the submission.
- 4. Executive Summary including a description of the proposed development or activity.
- 5. Clearly annotated Locality Map A3-Din size (297x420mm) folded to A4 size.
- 6. Clearly annotated Development/Site Layout plan A3-Din size (297x420mm) folded to A4 size
- 7. Associated Town Planning Proposal.
- 8. Listed Activities.
- 9. Road Infrastructure provision and the associated Traffic Impact Assessment.
- Comments from other relevant Transport Authorities e.g. Provincial Departments of Transport, Municipality etc.
- 11. Storm water management.

All ancillary information must be included on a Compact Disc (CD) for further reference.

- 12. All submissions to be addressed to:
- The Regional Manager Eastern Region

58 Van Eck Place

Mkondeni

Pietermaritzburg

3201

Attention: Statutory Control Department

13. Every effort must be taken by the applicant to ensure that only relevant and concise information is included to prevent unnecessarily large or voluminous submissions.

Your co-operation in this regard will be appreciated and you are to note that any submission in an electronic (soft copy) format or a submission that does not conform to the above standard requirements will not be processed from hereon. Furthermore, SANRAL reserves the right to request any additional information it deems relevant in its consideration of any submission in this regard.

Kind regards

Jabu Zondo

ER stat control

From: Gabriele Stein [mailto:gabriele@savannahsa.com]

Sent: 21 August 2017 12:46 PM

Subject: EIA PROCESS - RICHARDS BAY COMBINED CYCLE POWER PLANT, KZN - NOTIFICATION OF AVAILABILITY OF

SCOPING REPORT FOR REVIEW AND INVITATION TO PUBLIC MEETING

Dear Stakeholder

Eskom Holdings SoC Ltd (Eskom) proposes to develop a Combined Cycle Power Plant (CCPP) and associated infrastructure with a generating capacity of up to 3000MW. The proposed project is to be known as the Richards Bay Combined Cycle Power Plant (CCPP). The Project site is to be located on Portion 2 and Portion 4 of Erf 11376 in the Richards Bay Industrial Development Zone (IDZ) Phase 1D, approximately 6km south west of Richards Bay and 4km south west of Alton which falls within the jurisdiction of the City of uMhlathuze Local Municipality and the King Cetshwayo District Municipality, KwaZulu-Natal Province. The Richards Bay CCPP is approximately 71ha in extent.

The development of the Richards Bay CCPP requires that Environmental Authorisation (EA) be obtained from the National Department of Environmental Affairs (DEA), the Competent Authority (CA), in consultation with the KZN Department of Economic Development, Tourism and Environmental Affairs (EDTEA), the Local Commenting Authority, in accordance with the National Environmental Management Act (No. 107 of 1998) (NEMA) and the provisions of the 2014 Environmental Impact Assessment (EIA) Regulations, as amended on 07 April 2017, published in GNR 324 to GNR 327.

Savannah Environmental (Pty) Ltd has been appointed as the independent Environmental Assessment Practitioner (EAP), responsible for undertaking an Impact Assessment process (Scoping and EIA) to identify and assess all potential environmental impacts associated with the project for the area as identified, and propose appropriate mitigation and management measures in an Environmental Management Programme (EMPr). As part of these environmental studies, Interested and/or Affected Parties (I&APs) will be actively involved through the public participation process.

A Scoping Report is available for review and comment. The report can be viewed at the Richards Bay Public Library, Civic Centre, 05 Mark Strasse, from **21 August 2017 – 20 September 2017**. Please refer to the attached letter for details regarding the availability of the Scoping Report for review and comment and the public meetings details.

Please do not hesitate to contact me if you have any queries in this regard.

Kind regards,

Gabriele Stein

Public Participation and Social Consultant

Savannah Environmental (Pty) Ltd

Tel: 27 11 656 3237

Fax: 086 684 0547

Email: gabriele@savannahsa.com

www.savannahsa.com

Disclaimer:

This message contains confidential information and is intended only for the individual named.

If you are not the named addressee you should not disseminate, distribute or copy this e-mail.

Please notify the sender immediately by e-mail if you have received this e-mail by mistake and delete this e-mail from your system. E-mail transmission cannot be guaranteed to be secure or without errors as information could be intercepted, corrupted, lost, destroyed, arrive late or incomplete, or contain viruses.

The sender therefore does not accept liability for any errors or omissions in the contents of this message, which arise as a result of e-mail transmission. If verification is required please request a hard-copy version. The South African National Roads Agency SOC Ltd, PO Box 415, Pretoria, 0001, South Africa, Tel +27-(0)12 844 8000, www.nra.co.za.

This Disclaimer is deemed to form part of the content of this email in terms of Section 11 of the Electronic Communications and Transactions Act, 25 of 2002.



ENVIRONMENTAL IMPACT ASSESSMENT PROCESS PUBLIC PARTICIPATION PROCESS

DEVELOPMENT OF THE RICHARDS BAY COMBINED CYCLE POWER PLANT (CCPP) AND ASSOCIATED INFRASTRUCTURE ON A SITE NEAR RICHARDS BAY, KWAZULU-NATAL PROVINCE

STAKEHOLDER REPLY FORM			
FOX: 086 684 0547	Gabriele Stein of Savannah Environmental		
Phone: 011 656 3237			
E-mail: gabriele@savannahsa.co			
Postal Address: PO Box 148, Sunn	ninghill, 2157		
Organization a Desire	ontact details: DSCAR NZIMA ENDIZA AIRPORT MONAGEMENT DAN ALDRO R		
Fax:			
Would you like to regis (please tick the relevant box) Note: You are required to register project.	ter as an interested and affected party (I&AP)? YES NO NO r as an I&AP to receive further correspondence regarding the EIA process for the		
Please state vous intorost in the			
Aviation Safety w Richards Bay A	oject (add additional pages if necessary): o. r.t traffic operating with the Irspace.		
Please list your questions, views or	concerns regarding the project (add additional pages if necessary):		
1. Position of the 2. Height of the t	allest structure.		
3. Footprint of +	re ccpp		
Please provide contact details of o	other persons who you regard as a potential interested or affected party:		
inditio & sometime.	MNITHIN BREYTEN BACH		
Organisation & Designation: $\mathcal{T}_{\mathbf{A}}$	IDIZA HIRPORT NONPHEMENT. AIR TRACEIC CONTROL		
Postal Address: Telephone: fax:	THE THE PARTY OF T		

Frans Van Der Walt From: 28 August 2017 15:13 Sent: Gabriele Wood To: Cc: Sandy Camminga; Mike Patterson; Christo Botha; Alen Viljoen; Kevin Seamark (UVS); Retha van Niekerk **Subject:** RE: EIA for Proposed DEVELOPMENT of 300MW GAS POWER PLANT, RICHARDS Importance: High Dear Gabrielle. I noted with surprise in the Zululand Observer (dd: 25/08/2017) that Public Meetings are to be held for what I can only assume to be the same project as this one, but this time round for a facility 10 times the size, ie 3000MW vs. the original 300MW. We have not heard from you whatsoever since the communication hereunder, and also find that curious? I shall be attending the Public Meeting on Thursday, 31/08 at 09h00 at the Richards Bay Public Library. I look forward to receiving substantially more information on this project, as well as the planned routing of the LNG Gas from the source and/or the Port of Richards Bay. I can only assume that this EIA process actually include the route ?! I do have various issues with the deemed locality for the facility and would share that at the Meeting. Please do ensure that we are added to the database on this project to ensure we do receive future correspondence, notices, etc. Regards, Frans van der Walt (B.Sc (QS), Pr.QS (2167), PMAQS, MRICS) **QS2000 Plus** (Quantity Surveyors & Project Managers) QS2000 is a Certified BBBEE level 4 Contributor. Contact numbers: E-mail: Postal: Physical: 282000 Plus Website:

From: Gabriele Wood [mailto:gabriele@savannahsa.com]

Sent: 4 December 2015 09:52 AM

To: Frans Van Der Walt

Subject: RE: EIA for Proposed DEVELOPMENT of 300MW GAS POWER PLANT, RICHARDS BAY

Dear Frans

Public Meetings will be held in the first quarter of 2016. The dates are still to be confirmed. In the meanwhile, please do not hesitate to send me your written comments/concerns regarding the locality of the proposed Power Plant. I will request responses from the developer and/or specialists as required. Your submission will also be included in the Scoping Report which will be submitted to the National Department of Environmental Affairs.

Thanks.

Kind regards

Gabriele Wood

Public Participation and Social Consultant | Savannah Environmental (Pty) Ltd Tel: +27 11 656 3237 | Fax: +27 86 684 0547 | Cell: +27 83 458 5570

From: Frans Van Der Walt [mailto]
Sent: 04 December 2015 09:40

To: Gabriele Wood

Subject: RE: EIA for Proposed DEVELOPMENT of 300MW GAS POWER PLANT, RICHARDS BAY

Thank you Gabriel,

Are there going to be any Public Meetings held? We need to debate the appropriateness of the locality and desirability of establishing a Power Plant within an IDZ.

Regards,

Frans van der Walt (B.Sc (QS), Pr.QS (2167), PMAQS, MRICS) QS2000 Plus (Quantity Surveyors & Project Managers)



Contact numbers : E-mail : Postal : Physical : Web-site : Skype :











From: Gabriele Wood [mailto:gabriele@savannahsa.com]

Sent: 4 December 2015 09:24 AM

To: Frans Van Der Walt

Subject: RE: EIA for Proposed DEVELOPMENT of 300MW GAS POWER PLANT, RICHARDS BAY

Dear Frans Van Der Walt

Apologies for the late response – I was out of the office with limited access to email. Please find the background information document attached as requested. More information on the project can be obtained from the Scoping Report which is available on our website at the following

link: http://www.savannahsa.com/projects/project-411

This also serves to confirm that you have been registered as an I&AP on the project's EIA database.

Please do not hesitate to contact me if you have any queries in this regard.

Kind regards

Gabriele Wood

Public Participation and Social Consultant | Savannah Environmental (Pty) Ltd Tel: +27 11 656 3237 | Fax: +27 86 684 0547 | Cell: +27 83 458 5570

From: Frans Van Der Walt

Sent: 02 December 2015 15:35

To: gabriele@savannahsa.com

Subject: EIA for Proposed DEVELOPMENT of 300MW GAS POWER PLANT, RICHARDS BAY

Hallo Gabrielle Wood,

Further to the recent Notice in the media about the above project, I would appreciate if you could add me as Interested and Affected Party and if I could request all background information.

I look forward to hearing more and being involved in the EIA process going forward.

Regards,

Frans van der Walt (B.Sc (QS), Pr.QS (2167), PMAQS, MRICS) QS2000 Plus (Quantity Surveyors & Project Managers)



Contact numbers : E-mail : Postal : Physical : Web-site : Skype :











Gabriele Wood

Public Participation and Social Consultant Email: gabriele@savannahsa.com

www.savannahSA.com



Tel: +27 11 656 3237 | Fax: +27 86 684 0547 | P.O. Box 148, Sunninghill, 2157 1st Floor, Block 2, 5 Woodlands Drive Office Park, Woodlands Drive, Woodmead, 2191

Awarded Leading Environmental Consultant on Wind Projects in 2013 & 2015 (SAWEA)

Disclaimer

This message and any files transmitted with it may contain information which is privileged, confidential or otherwise protected from disclosure. If you are not the intended recipient of this message, or if you have received it in error, please notify the sender immediately and delete the original and any attachments without making a copy or disclosing its contents.

Ret

From:	Gabriele Stein <gabriele@savannahsa.com></gabriele@savannahsa.com>			
Sent:	28 August 2017 16:02			
To:	'Frans Van Der Walt'			
Cc:	'Sandy Camminga'; 'Mike Patterson'; 'Christo Botha'; 'Alen Viljoen'; 'Kevin Seamark (UVS)'; 'Retha van Niekerk' RE: EIA for Proposed DEVELOPMENT of 300MW GAS POWER PLANT, RICHARDS BAY			
Subject:				
Attachments:	Richards Bay Power Facility - EA Notification Letter 18.10.2016.pdf; 867 cover letter.pdf; 867 ea.pdf; Frans vd Walt_Proof of Correspondence.pdf; Eskom CCPP Scoping Review & PM_21.08.17.pdf; Richards Bay CCPP BID.PDF			
Dear Frans				
Thank you for the email.				
Plant as proposed by Richards Baprevious correspondence related 2) project was completed in 2016 attached the Environmental Authority that you were registered as an Intercords the following correspondence for a record of a EIA Process – Proposed of EIA Report and Public	Gas to Power Plant on a site within the Richards Bay IDZ – Notification of Availability Meeting dated 09 May 2016 ower Facility within the Richards Bay IDZ – Notification of Granting of Environmental			
Eskom. I have attached the back availability of the Scoping Report database for this particular proje August 2017) and a letter announ	e Power Plant (CCPP), is a 3000MW power plant which is being proposed by ground information document (BID) and notification letter announcing the for your reference. I confirm that I have registered your details on the project's ect and that you should have received a letter announcing the EIA process (dated 11 noting the availability of the Scoping Report and public meeting dates (dated 21 d not receive this correspondence, please check your spam filter as it is possible my			
Thank you for confirming your at you with more details throughou	tendance to the public meeting on 31 August 2017. We look forward to providing at the process.			
Kind regards,				
Tel: +27 (0)11 656 3237 Fax: +27 (0)	Itant Savannah Environmental (Pty) Ltd 86 684 0547 Intal Consultant for Wind Projects in 2013 & 2015			
From: Frans Van Der Walt				
Sent: 28 August 2017 15:13				
To: Gabriele Wood <gabriele@sa< td=""><td>vannahsa.com></td></gabriele@sa<>	vannahsa.com>			
Cc:				

Subject: RE: EIA for Proposed DEVELOPMENT of 300MW GAS POWER PLANT, RICHARDS BAY

Importance: High

Dear Gabrielle,

I noted with surprise in the Zululand Observer (dd: 25/08/2017) that Public Meetings are to be held for what I can only assume to be the same project as this one, but this time round for a facility 10 times the size, ie 3000MW vs. the original 300MW. We have not heard from you whatsoever since the communication hereunder, and also find that curious?

I shall be attending the Public Meeting on Thursday, 31/08 at 09h00 at the Richards Bay Public Library. I look forward to receiving substantially more information on this project, as well as the planned routing of the LNG Gas from the source and/or the Port of Richards Bay. I can only assume that this EIA process actually include the route?!

I do have various issues with the deemed locality for the facility and would share that at the Meeting.

Please do ensure that we are added to the database on this project to ensure we do receive future correspondence, notices, etc.

Regards,

Frans van der Walt (B.Sc (QS), Pr.QS (2167), PMAQS, MRICS) QS2000 Plus (Quantity Surveyors & Project Managers)

QS2000 is a Certified BBBEE level 4 Contributor.



Contact numbers : E-mail : Postal : Physical : Website :









From: Gabriele Wood [mailto:gabriele@savannahsa.com]

Sent: 4 December 2015 <u>09:52 AM</u>

To: Frans Van Der Walt

Subject: RE: EIA for Proposed DEVELOPMENT of 300MW GAS POWER PLANT, RICHARDS BAY

Dear Frans

Public Meetings will be held in the first quarter of 2016. The dates are still to be confirmed. In the meanwhile, please do not hesitate to send me your written comments/concerns regarding the locality of the proposed Power Plant. I will request responses from the developer and/or specialists as required. Your submission will also be included in the Scoping Report which will be submitted to the National Department of Environmental Affairs.

Thanks.

Kind regards

Gabriele Wood

Public Participation and Social Consultant | Savannah Environmental (Pty) Ltd Tel: +27 11 656 3237 | Fax: +27 86 684 0547 | Cell: +27 83 458 5570

From: Frans Van Der Walt [mailto

Sent: 04 December 2015 09:40

To: Gabriele Wood

Subject: RE: EIA for Proposed DEVELOPMENT of 300MW GAS POWER PLANT, RICHARDS BAY

Thank you Gabriel,

Are there going to be any Public Meetings held? We need to debate the appropriateness of the locality and desirability of establishing a Power Plant within an IDZ.

Regards,

Frans van der Walt (B.Sc (QS), Pr.QS (2167), PMAQS, MRICS) QS2000 Plus (Quantity Surveyors & Project Managers)



Contact numbers : E-mail : Postal : Physical : Web-site : Skype :











From: Gabriele Wood [mailto:gabriele@savannahsa.com]

Sent: 4 December 2015 09:24 AM

To: Frans Van Der Wal

Subject: RE: EIA for Proposed DEVELOPMENT of 300MW GAS POWER PLANT, RICHARDS BAY

Dear Frans Van Der Walt

Apologies for the late response – I was out of the office with limited access to email. Please find the background information document attached as requested. More information on the project can be obtained from the Scoping Report which is available on our website at the following

link: http://www.savannahsa.com/projects/project.php?project=411

This also serves to confirm that you have been registered as an I&AP on the project's EIA database.

Please do not hesitate to contact me if you have any gueries in this regard.

Kind regards

Gabriele Wood

Public Participation and Social Consultant | Savannah Environmental (Pty) Ltd Tel: +27 11 656 3237 | Fax: +27 86 684 0547 | Cell: +27 83 458 5570

From: Frans Van Der Walt

Sent: 02 December 2015 15:35 **To:** qabriele@savannahsa.com

Subject: EIA for Proposed DEVELOPMENT of 300MW GAS POWER PLANT, RICHARDS BAY

Hallo Gabrielle Wood,

Further to the recent Notice in the media about the above project, I would appreciate if you could add me as Interested and Affected Party and if I could request all background information.

I look forward to hearing more and being involved in the EIA process going forward.

Regards,

Frans van der Walt (B.Sc (QS), Pr.QS (2167), PMAQS, MRICS) QS2000 Plus (Quantity Surveyors & Project Managers)



Contact numbers : E-mail : Postal : Physical : Web-site :

I		
I		
I		
I		
I		
I		
I		
I		
I		
I		



Skype:







Gabriele Wood

Public Participation and Social Consultant Email: gabriele@savannahsa.com





Tel: +27 11 656 3237 | Fax: +27 86 684 0547 | P.O. Box 148, Sunninghill, 2157 1st Floor, Block 2, 5 Woodlands Drive Office Park, Woodlands Drive, Woodmead, 2191

Awarded Leading Environmental Consultant on Wind Projects in 2013 & 2015 (SAWEA)

Disclaimer

This message and any files transmitted with it may contain information which is privileged, confidential or otherwise protected from disclosure. If you are not the intended recipient of this message, or if you have received it in error, please notify the sender immediately and delete the original and any attachments without making a copy or disclosing its contents.

From: George Lotter

Sent: 29 August 2017 16:39
To: gabriele@savannahsa.com

Cc: RBadmin

Subject: Register on database: Development of the RB combined cycle power plant (CCPP)

Follow Up Flag: Follow up Flag Status: Flagged

Good day

Kindly add Motla Consulting Engineers (specifically George Lotter) via email rbadmin@motla.co.za to your database.

We are Electrical Consulting Engineers.

Thank you

Regards

George Lotter (B. Eng) Pr. Eng

Electrical Engineer
Motla Consulting Engineers (Pty) Ltd





www.motla.co.za

Motla is a 125% Level 2 BBBEE Contributor
Please refer to www.motla.co.za for disclaimer
GO GREEN Please consider the environment before printing this e-mail



ENVIRONMENTAL IMPACT ASSESSMENT PROCESS PUBLIC PARTICIPATION PROCESS

DEVELOPMENT OF THE RICHARDS BAY COMBINED CYCLE POWER PLANT (CCPP) AND ASSOCIATED INFRASTRUCTURE ON A SITE NEAR RICHARDS BAY, KWAZULU-NATAL **PROVINCE**

	STAKEHOLDER REPLY FORM
Return completed reply form t	o: Gabriele Stein of Savannah Environmental
Fax: 086 684 0547	
Phone: 011 656 3237	
E-mail: gabriele@savannahsa.	
Postal Address: PO Box 148, Su	nninghill, 2157
Diamas musukda	
Please provide your complete Name & Surname:	FRANZ SCHWIAT
Organisation & Designation:	
Postal Address:	PICHARDS BAT ACCOYS.
rosiai Address.	SHREGE MANAGEL.
Telephone:	
Fax:	
. 67.0	
Would you like to re	gister as an interested and affected party (I&AP)? YES
(please tick the relevant box)	NO NO
Note: You are required to regi	ster as an I&AP to receive further correspondence regarding the EIA process for the
project.	
Please state your interest in the	e project (add additional pages if necessary):
	,
	a.
Please list your questions view	rs or concerns regarding the project (add additional pages if necessary):
Trease har your questions, view	3 of concerns regarding the project (add additional pages it necessary).
Please provide contact details	of other persons who you regard as a potential interested or affected party:
Name & Surname:	
Organisation & Designation:	
Postal Address:	
Telephone:	Cellphone:
Fax:	E-mail:



KZN Department of Agriculture & Rural Development Private Bag X9059, Pietermaritzburg, 3200 Enquiries: Thabede Sthandium (Bed Med real Scientist)

Tel; 033 355 9347 Ref no: 2017/08/4 500 Date: 25 AUGUST 2017

SAVANNAH ENVIRONMENTAL

First Floor, Block 2

5 Woodlands Drive Office Park

Corner Woodlands Drive and Western Service Road

Woodmead. 2191

ATTENTION: GABRIELE STEIN

Email: gabriele@savannahsa.com

RE: DEVELOPMENT OF THE RICHARDS BAY COMBINED CYCLE POWER PLANT (CCPP) AND ASSOCIATED INFRASTRUCTURE ON ERF 11376 (PORTION 2 AND 4), IN RICHARDS BAY, UMHLATHUZE LOCAL MUNICIPALITY, KWAZULU-NATAL PROVINCE, EIA PROCESS.

1. GENERAL

- 1.1. The Provincial Department of Agriculture and Rural Development: Agriculture Resource Management: Land Use Regulatory Unity acknowledges the receipt of the above mentioned application.
- 1.2. The submitted application request that the Provincial Department of Agriculture and Rural Department to provide comments and inputs on the Environmental Impact Assessment Process (EIA).
- 1.3. The EIA is conducted as ESKOM proposes to develop a Combined Cycle Power Plant (CCPP) and associated infrastructure.

2. BACKGROUND

- 2.1. The proposed CCPP will be located on Portion 2 and Portion 4 of Erf 11376 in the Richards Bay Industrial Development Zone (IDZ) Phase 1D.
- 2.2. Portion 2 and 4 are located 6km south west of Richards Bay and 4km south west of Alton.
- 2.3. Portion 2 and 4 are within Umhlathuze Town Planning Scheme and as part of Umhlathuze Local Municipality.
- 2.4. Portion 2 and 4 are 71 hectors in total combined.
- 2.5. The proposed project is aimed at reducing transmission losses from generation facilities supplying KwaZulu Natal.

- 2.6. The project is also aimed at aiding in reducing Eskom's carbon footprint per unit of electricity produced as power plants using natural gas emit approximately half the carbon of coal-fired power plants while using considerably less water.
- 2.7. CCPP will use a gas turbine generator to generate electricity and the waste heat will be used to make steam to generate additional electricity via a steam turbine.
- 2.8. Associated infrastructure will include the following:
 - Gas turbines
 - Heat recovery steam generators
 - Steam turbines for the generation of additional electricity
 - Condensers for conversion of steam back to water
 - Bypass and exhaust stacks
 - Water treatment plant for treatment of portable water and production of demineralized water
 - Water pipeline and tanker
 - Dry cooled systems or once-through cooling system technology
 - Closed fin fan coolers to cool lubrication oil for the gas and steam turbines
 - A gas pipeline and a gas pipeline supply conditions process facility
 - Diesel offloading facility and storage tanks.
 - Ancillary infrastructure including access roads, ware housing and buildings, storage facilities, generators and 132kV and 400kV switchyards.
 - A power line to connect the Richards Bay CCPP to the national grid for the evacuation of generated electricity

3. COMMENTS ON PROPOSAL

- 3.1. The proposed development has limited impact on reducing available agricultural lands within the Province as it is within area that is already been under local municipality control.
- 3.2. Even though, the proposed development is foreseen as the project that will highly have impact on surface and ground water and impact on soil and land capability.
- 3.3. The proposed project is within the well-developed site, which is an area that is permanently transformed so there are no foreseen agricultural activities that will be impacted upon by the proposed development.
- 3.4. Generally, it is important that the available land is enough for all proposed operations to avoid possible negligence of important parts that might lead to greater degradation of natural resources within the area.
- 3.5. Proper mantainance is essential as to meet discharge standards of Water treatment plant
- 3.6. Environmental management plan for such projects is important. The office notes that this is still the beginning of the whole process.
- 3.7. There should be a correct allocation of pipes in terms of distances from the rivers.
- 3.8. Wetlands need also to be observed and delineated as to avoid possible pollutions.

4. RECOMMENDATIONS

- 4.1. A detailed report that is still to be submitted to this office, it is important that the following areas be addressed as to have a sound project view.
 - 4.1.1. Type of dam and method that will be used for construction of a dam for the processed water treatment plant.
 - 4.1.2. Types and construction methods of underground tanks for fuels tanks.
 - 4.1.3. Clarity where the gas will be sourced and its disposal plan.
 - 4.1.4. Water Use License Application is logged and addressed as per National Water Act, 1998 (Act No 36 of 1988) for the proposed development.
 - 4.1.5. Proper mitigation measures are implemented and adhered to.
 - 4.1.6. Proposed development and associated infrastructure is not affecting our Natural Resources which is ground water, surface water and soils.
 - 4.1.7. CONSERVATION OF AGRICULTURAL RESOURCES ACT 43 OF 1983 should be taken into consideration with application to Paragraph 6 and 18 Subsection 1.
 - 4.1.8. Re-vegetating and rehabilitating plan of the areas that will be affected by the construction phase.
 - 4.1.9. Proper storm water management plan is also adhered to as to prevent possible soil erosions.
 - 4.1.10. The office request that detailed information and a report is sent to us with information that will clearly indicates
 - Depth of ground water on site
 - Distance from project site to the coast

5. CONCLUSION.

5.1. Please be advised that the Provincial Department of Agriculture and Rural Development: Land Use Regulatory Component's is in support of the project but the approval is on basis of submission of a detailed report with a detailed environmental management programme.

FOR HEAD OF DEPARTMENT

AGRICULTURE AND RURAL DEVELOPMENT

LETTER SIGNED BY: Mr. P. H. Mans

DESIGNATION: Deputy Director

DATE:

Cc Mashudu Marubini, DAFF, Fax no: 012 329 5938



Private Bag X 447· PRETORIA · 0001· Environment House · 473 Steve Biko, Arcadia · PRETORIA Tel (+ 27 12) 399 9372

DEA Reference: 14/12/16/3/3/2/1027 Enquiries: Mr Thando Booi

Telephone: (012) 399 9387 E-mail: TBooi@environment.gov.za

Jo-Anne Thomas
Savannah Environmental (Pty) Ltd
First Floor, Block 2
5 Woodlands Drive Office Park
C/o Woodland Drive & Western Service Road
Woodmead
JOHANNESBURG
2191

Telephone Number:

(011) 656 3237

Email Address:

joanne@savannahsa.com

PER E-MAIL / MAIL

Dear Madam

COMMENTS ON THE DRAFT SCOPING REPORT FOR THE CONSTRUCTION OF RICHARDS BAY COMBINED CYCLE POWER PLANT AND ASSOCIATED INFRASTRUCTURE NEAR RICHARDS BAY, KWAZULU NATAL

The draft Scoping Report (SR) dated August 2017 and received by this Department on 22 August 2017 refers

This Department has the following comments on the abovementioned application:

Public Participation Process (PPP)

- Please ensure that all issues raised and comments received during the circulation of the SR from registered I&APs and organs of state which have jurisdiction (including this Department's Biodiversity Section and Air Quality Section: Contact person Ms Olga Chauke at 0123999161 ochauke@environment.gov.za or Kent Buchanan at 0123998868 or kbuchanan@environment.gov.za) in respect of the proposed activity are adequately addressed in the final SR.
- Proof of correspondence with the various stakeholders must be included in the final SR, should you be unable to obtain comments, and proof should be submitted to the Department of the attempts that were made to obtain comments.
- The Public Participation Process must be conducted in terms of Regulations 39, 40, 41, 42, 43 & 44
 of the EIA Regulations 2014, as amended.

Description of the identified Alternatives

 Please provide a description of any identified alternatives for the proposed activity that are feasible and reasonable, including the advantages and disadvantages that the proposed activity or alternatives will have on the environment and on the community that may be affected by the activity as per Appendix 2 of GN R.982 of 2014 as amended.

- Alternatively, you should submit written proof of an investigation and motivation if no reasonable or feasible alternatives exist in terms of Appendix 2.
- This Department requests the EAP to familiarise themselves with the requirements of Appendix 2 of GNR 982 of the EIA Regulations, 2014 as amended and ensure that the final SR submitted to this Department for consideration meets the requirements in terms of identifying, assessing and providing mitigation measures of the impacts on the alternative and preferred sites.

In addition to the above, please ensure that the climate change impact assessment study is undertaken and be incorporated in the final SR.

General Comments

- o Please provide three (3) cd copies and one (1) hard copies of the final scoping report.
- O You are further reminded that the final SR to be submitted to this Department must comply with all the requirements in terms of the scope of assessment and content of Scoping reports in accordance with Appendix 2 and Regulation 21(1) of the amended EIA Regulations, 2014 (as amended).
- Further note that in terms of Regulation 45 of the EIA Regulations 2014, this application will lapse if the applicant fails to meet any of the timeframes prescribed in terms of the these Regulations, unless an extension has been granted in terms of Regulation 3(7).

You are hereby reminded of Section 24F of the National Environmental Management Act, Act No 107 of 1998, as amended, that no activity may commence prior to an environmental authorisation being granted by the Department.

Yours faithfully

Mr Sabelo Malaza

Chief Director: Integrated Environmental Authorisations

Department of Environmental Affairs

Signed by: Ms Olivia Letlalo

Designation: Control Environment Officer: Strategic Infrastructure Developments

Date: 15/09/2017

CC:	Deidre Hebst	ESKOM Holding SOC Ltd	Tel: (011) 800 3501	Email: Deidre.herbst@eskom.co.za
	Musi Mdamba	KwaZulu Natal DEDTEA	Tel: (035) 780 0313	Email: musi.mdamba@kzndtea.gov.za
			•	
	Sharin Govender	City of uMhlathuze Local	Tel: (035) 907 5415	Email:Sharin.Govender@umhlathuze.gov.za
		Municipality	·	



Enq: Ms Nokwanda Mkhize
Date: 04 September 2017
File: 16/2/7/W12F/D1

P.O. Box 1018, Durban, 4000. 88 Joe Slovo Street, Southern Life Building, Durban, 4001. Tel: (031) 336 2700. Fax (031) 304 9546. www.dws.gov.za

Gabriele Stein PO Box 148 Sunninghill 2157

Dear Madam

RE: ENVIORNMENTAL IMPACT ASSESSEMENT (EIA) PROCESS: SCOPING REPORT (SR) FOR THE RICHARDS BAY COMBINED CYCLE POWER PLANT (CCPP) AND ASSOCIATED INFRASTRUCTURE NEAR RICHARDS BAY WITHIN UMHLATHUZE LOCAL MUNICIPALITY

Reference is made to the above-mentioned document received by the Department of Water and Sanitation (Department) on 23 August 2017.

This Department has the following comments with regards to the proposed development which must be addressed and form part of subsequent environmental assessment process: The final document inclusive of responses to issues raised must be submitted to this Department for further review and comments.

A) SPECIFIC COMMENTS

(1) Water Uses and Water Use Authorisations

- (1.1) It is indicated on page 3 of the SR that the proposed facility will include the following infrastructure;
 - a) Water Treatment Plant for the treatment of potable water and the production of demineralised water;
 - b) Storage facilities for fuel, gas, diesel and chemicals;
 - c) Water storage facilities for process water and fire fighting purposes;
 - d) A gas pipeline and a gas pipeline supply conditioning process facility;
 - e) Internal roads.

- (1.2) Reference is made to Table 4.1 of the Listed Activities on page 42 of the SR:
 - a) GN 327, Activity 12: The development of infrastructure or structures with a physical footprint of...where such development occurs...within a watercourse..and;
 - b) GN 327, Activity 19: The infilling or depositing of material of more than 5 cubic meters into...a watercourse...

The above statements indicate that the proposed development activities constitute water uses. The Applicant is therefore required to apply for a Water Use Authorisation (WUA) in terms of Section 21 of the National Water Act, No. 36 of 1998 (NWA) prior to commencement.

- (1.3) According to page 31 of the Scoping report it is indicated that the source of water for the proposed development will be from the Umhlathuze Municipal Water Works. It is further indicated that "no agreement or confirmation for the above services has been obtained as yet". This Department would like to request a Service Level Agreement with the Water Service Authority as it is of crucial importance. The Applicant must note that taking water from a water resource constitutes a Section 21 water use and must be authorised accordingly.
- (1.4) It is indicated on page 43 that proposed development will occur within 500m of a wetland feature. In light of this, the Applicant is required to provide this office with a legible color Layout Map for this development (preferable an A2 size or bigger). Such a map should, amongst others;
 - i. Show all water courses within and around the site of interest;
 - ii. Show the 1:100 year floodline of all watercourses (in and around the site) or 100m distance (whichever is greatest);
 - iii. Show all wetlands (in and around the site), their delineated boundaries as well as buffer zone(s) to be applied for this development;
 - iv. Superimpose ALL the activity area/project as well as infrastructure (temporary & permanent) which forms part of this development.

Futhermore...;

- a) The Applicant must note that any activity within a 500m radius from the boundary of a wetland requires a water use licence in terms of Section 21 of the NWA;
- b) A Wetland Delineation study must be conducted for all wetlands occurring on site. The delineations of the watercourse, riparian habitat and wetlands must be done according to this Department's guideline and other applicable

regulatory tools;

- The Applicant must conduct an impact assessment to determine the impacts that will be posed by the proposed development on the wetland of importance;
- d) Mitigation measures must also be included, outlining how the impacts will be mitigated and managed so as to not pose detrimental impact on the wetland.
- (1.5) It is the responsibility of the Applicant to identify all water uses applicable to the activity in terms of Section 21 of the NWA and to ensure that all applicable water uses are authorised as such. Should the Applicant engage in any water use activity without the necessary Water Use Authorisation, it will be regarded as an unlawful water use. The Applicant will thus be guilty of an offence and liable for a fine or imprisonment as stipulated in Section 151 of the NWA. It is therefore advised that a Pre-Water Use Authorisation Application meeting be scheduled with Ms. Zamashenge Hadebe of the Water Use Authorisation Unit on (031) 336 2700/2767.

(2) Other issues to be addressed

- (2.1) It is indicated on page 31 of the SR that "all waste material generated from the development will be collected by a contractor and that the waste will be disposed of at a licensed waste disposal site off site. This service will be arranged with the municipality when required". This Department would like to request a Services Level Agreement (SLA) with the said Water Service Authority and proof of such disposal must be recorded and safe disposal certificates must be kept on record and made available to this Department when required.
- (2.2) It is further indicated on Page 31 of the SR that "during construction, all sewage waste will be collected by a contractor to be disposed of at a licensed waste disposal site. This service will be arranged with the municipality when required. During operation, the facility will be connected to the municipal sewer system". This Department would like to emphasize that temporal or permanent toilet facilities must not be situated within 100m of a watercourse or within the 1:100 year floodline (whichever is the greatest). Furthermore, no form of secondary pollution should arise from the disposal of refuse or sewage from temporal or permanent toilets. Any pollution problems arising from the above are to be addressed immediately by the Applicant.

(3) GENERAL COMMENTS

(3.1) Solid Waste

- (3.1.1) The requirements of this Department with respect to solid waste must be strictly enforced and complied with.
- (3.1.2) The applicant should note that contaminated soil or other hazardous material must be disposed of at a permitted hazardous landfill site that is authorized to accept the said material and proof of this must be made available to this Department when required.
- (3.1.3) Should private contractors be used, all solid waste must be disposed of at a permitted landfill site and proof of this must be made available to this Department when required.
- (3.1.4) This Department would like to put an emphasis that bins and/or skips should be provided at convenient intervals for disposal of waste within the construction camp. Furthermore, these refuse bins must be stored in a designated storage /or collection area prior to being safely disposed of and must not cause any surface and groundwater pollution, or pose any health hazards.
- (3.1.5) The recycling of suitable material is encouraged by this Department, provided it is properly managed.

(3.2) Sewage and Wastewater Management

- (3.2.1) Washing, refuelling, maintaining of vehicles or the transfer of hazardous substances must be conducted within a bunded area. All drainage arising from the bunded area must be treated as a water containing waste and disposed of safely.
- (3.2.2) The following is applicable should wastewater be generated during the construction phase:
 - Water containing waste must not be discharged into the natural environment and;
 - Measures to contain the water containing waste and safe dispose of thereof must be implemented.

(3.3) Stormwater Management

- (3.3.1) It is imperative that there is proper management of storm water at the project site.
- (3.3.2) The Engineer or Contractor must ensure that only clean stormwater runoff enters the environment.

(3.3.3) Drainage must be controlled to ensure that runoff from the project area does not culminate in off-site pollution, flooding or result in any damage to properties downstream of any stormwater discharge point(s).

(3.4) Erosion Control

- (3.4.1) This Department therefore recommends that erosion control measures must be put in place to minimise erosion along the proposed construction areas. Extra precautions must be taken in areas where the soils are deemed highly erodible.
- (3.4.2) Soil erosion onsite must be prevented at all times, i.e. pre, during and post construction activities. Erosion control measures must be implemented in areas prone to erosion such as near water supply points, edges of slopes, etc. These measures could include the use of sand bags, hessian sheets, bidim, retention or replacement of vegetation.
- (3.4.3) Where the land has been disturbed during construction it must be re-habilitated and re-vegetated back to an acceptable state after construction.
- (3.4.4) Stockpiling of soil or any other materials used during the construction phase must not be allowed on or near steep slopes, near a watercourse or water body. This is to prevent pollution or the impediment of surface run-off. The applicant must control and establish suitable mitigation measures to prevent the erosion of residue stockpiles.

(3.5) Spillages Management

- (3.5.1) There must be no unacceptable impact on the quality of both surface and groundwater in the area. If pollution of any surface or groundwater occurs, it must be immediately reported to this Department and the appropriate mitigation measures must be employed. In addition, should the proposed development impact on any groundwater and/or surface water users, then water of equal quality and quantity must be provided to the affected users.
- (3.5.2) Storage of material, chemicals, fuels etc. must not pose a risk to the surrounding environment, and this includes surface and groundwater. Temporary bunds must also be constructed around chemical or fuel storage areas to contain possible spillages. Such storage areas must be located outside the 1:100 year flood-line of the water source and must be fenced to prevent unauthorized access into the area.

- (3.5.3) It is important that any significant spillage of chemicals, fuels, etc. during the construction phase and/or operational phase is reported to this Office and other relevant authorities. In the event of a spill, the following steps can be taken:
 - Stop the source of the spill;
 - Contain the spill;
 - All significant spills must be reported to this Department and other relevant authorities;
 - Remove the spilled product for treatment and authorised disposal;
 - Determine if there is any soil, groundwater or other environmental impact;
 - If necessary, remedial action must be taken in consultation with this Department and;
 - Incident must be documented.
- (3.6) This Department notes the content and recommendations made on the following studies:
 - The Wetland and Aquatic Ecology, dated 28 April 2017, prepared by The Biodiversity Company;
 - Hydrology and Flood Line Study, dated 15 February 2017, prepared by Raws Consulting Engineers;
 - Geo-Hydrology Study, dated 02 May 2017, prepared by Geo Hydraulic and Environmental Technology (Pty) Ltd
- (3.7) Adequate measures must be put in place to protect all water resources that flow adjacent to, as well as through the proposed project area, from being polluted and/or degraded. Visible markings showing/demarcating the buffers must be provided on site during the construction phase. If pollution of any surface or groundwater occurs, it must be immediately reported to this Department and the appropriate mitigation measures must be employed.
- (3.8) Ecological sensitive areas and their appropriate buffers must be protected and should not be degraded by the activities arising from the proposed development.
- (3.9) No form of secondary pollution should arise from the disposal of sewage and refuse.

 The contractor must be clearly briefed on the method of disposal of such waste and

compliance must be ensured/or monitored. Any pollution problems arising from the

above project is to be addressed immediately by the Applicant.

(3.10) This Office reserves the right to inspect the site without prior notice in order to ensure

that its requirements, as mentioned above, are adhered to. Should any problems be

noted, measures must be undertaken immediately to rectify the situation.

(3.11) This Department reserves the right to revise/withdraw these comments and request

further information from the applicant should any other information that contradicts

the above comes to light.

(3.12) Notwithstanding the above, the responsibility rests with the Applicant to identify all

sources or potential sources of pollution from the undertaking of the proposed

development and to take appropriate measures to prevent any pollution of the

environment. Failure to comply with the requirements of the NWA could lead to legal

action being instituted against the Applicant.

Please do not hesitate to call this Office should you have any concerns, comments or

queries.

Yours faithfully

For Director: Institutional Establishment

NM/nm/14574



P O Box 10299, Meerensee, 3901 Tel: +27 (35) 7892471 or +27 (83) 515 2384 Office A6-A7, Smart Plan Building, 95 Dollar Drive, Richards Bay

27 September 2017

Savannah Environmental P.O.Box 148 Sunninghill 2157

Attention: Gabriele Stein

RICHARDS BAY COMBINED CYCLE POWER PLANT (CCPP) AND ASSOCIATED INFRASTRUCTURE

Applicant: Eskom Holdings SoC Ltd

COMMENT ON DRAFT SCOPING REPORT (DSR)

The comments provided below are based on the Richards Bay Clean Air Association's (RBCAA) review of the Draft Scoping Report (DSR), prepared by Savannah Environmental, dated August 2017, and Appendices.

PROJECT INFORMATION:

Eskom Holdings SoC Ltd proposes to develop a Combined Cycle Power Plant (CCPP) and associated infrastructures, with a generating capacity of up to 3000MW. The Project site is located in Richards Bay Industrial Development Zone (IDZ) Phase 1D.

The purported purpose of the project is to;

- Reduce transmission losses from generation facilities supplying KwaZulu-Natal, by having a generation center in Kwazulu-Natal.
- b) Aid in reducing Eskom's carbon footprint per unit of electricity produced, as power plants using natural gas emit approximately half the carbon of coal-fired power plants while using considerable less water.

Registration Number 96/13031/08

The DSR lists the main infrastructure associated with the facility to include the following;

- ✓ Gas Turbines for generation of electricity through the use of natural gas or diesel.
- ✓ Heat recovery steam generators (HRSG) to produce steam.
- ✓ Steam turbines for the generation of additional electricity through the use of steam generated by the HRSG.
- ✓ Condensers for the conversion of steam back to water.
- ✓ Bypass stacks associated with each gas turbine.
- ✓ Exhaust stacks.
- ✓ A water treatment plant for the treatment of potable water and the production of demineralized water.
- ✓ A water pipeline and water tank.
- ✓ Dry-cooled system or Once-Through-Cooling system technology.
- ✓ Closed Fin-fan coolers to cool lubrication oil for the gas and steam turbines.
- ✓ A gas pipeline and a gas pipeline supply conditioning process facility.
- ✓ Diesel off-loading facility and storage tanks.
- ✓ Ancillary infrastructure including access roads, warehousing and buildings, storage facilities, generators and 132kV and 400 kV switchyards.
- ✓ A power line to connect the Richards Bay CCPP to the national grid for the evacuation of the generated facility. (Note* The DSR states that "The development of the power line does not form part of this EIA process")

The DSR goes on to state that;

- ✓ The Richards Bay CCPP will be a baseload or mid-merit plant.
- ✓ The natural gas is to be supplied via a gas pipeline to the CCPP from the supply take-off point at the Richards Bay Harbour, and that;
- ✓ The LNG Terminal at the Port does not form part of this assessment.

3. COMMENT

3.1 Site Alternatives:

It is the opinion of the RBCAA that, from an environmental perspective, 3 of the 4 sites considered were unfeasible from the outset. The site selection process is therefore automatically skewed in favour of the preferred site. This issue was raised and discussed at the presentation made to the Industrial Development Zone Environmental Review Committee (IDZ ERC), of which the RBCAA is a member. The response given to the Forum was that "The sites had been assessed from a technical perspective and not an EIA perspective". This assertion appears to be contradicted on page 32, Section 3.4.1 which states that "..., 4 sites were taken forward into an environmental screening study."

3.2 Preferred Site 7:

It is noted with extreme concern that the selected preferred site, located in IDZ 1D, has been deemed to be not acceptable from an air quality perspective.

3.3 Gas Pipeline:

The gas pipeline is listed in the report as forming part of the main infrastructure associated with the facility; however the construction of the pipeline does not form part of this application.

The RBCAA does not support this approach. The location and construction of the pipeline will contribute directly to the impacts of the proposed facility, and can therefore not be excluded from the current process.

3.4 Gas Pipeline Supply Conditioning Process Facility (LNG Facility)

While references are made to a possible LNG facility within the Port of Richards Bay, there is no commitment to the construction of such a facility.

Section 2.2.10 (page 15) of the report states that; "It is envisaged that by the time construction of the proposed development is complete, more gas infrastructure will be available, such as the LNG import terminal at the Richards Bay Port." And goes on to say "....the gas-fired power station in Richards Bay could acquire local gas cheaply if the infrastructure to obtain it is developed. However, as identified, the lack of said infrastructure is currently a constraint."

Section 3.3 (page 29) of the DSR states that; "The natural gas is to be supplied via a gas pipeline to the CCPP from a supply take-off point at Richards Bay Harbour. The LNG terminal infrastructure at the port does not form part of the scope of this assessment."

Clarity is requested regarding the above statement, as the IDZ ERC was informed that the source of the natural gas is still unknown.

The RBCAA does not support the approach of proceeding with the application for a CCPP, without an established and confirmed source of natural gas.

3.5 Effluent Discharge:

The impact of discharging effluent into the marine outfall pipeline must be quantified.

3.6 Traffic Impact Assessment:

The report is silent on traffic impacts. A Traffic Impact Assessment must be included in the scope of Specialist Studies.

3.7 Diesel Storage Tanks:

The report speaks of "storage tanks" which will hold a capacity for eight (8) hours operation. It is unclear as to how many tanks will be constructed, and whether the 8 hour capacity is per tank or the cumulative holding capacity. Please may we request clarification in this regard.

3.8 Climate Change:

The RBCAA notes and supports the statement on page 105 that "A Climate Change Impact Assessment will be undertaken as during the EIA phase."

<u>However</u> we note with concern that Table 4.3 (Page 52) which lists the Specialist Consultants does not include a Specialist Consultant on Climate Change.

3.7 Air Quality Impact Assessment - Scoping Report (Airshed Planning Professionals):

Terms of Reference for the EIA Phase should include the assessment of;

- a) <u>Worst Case Scenario</u>. Dispersion simulations for worst case scenario, which would be the plant operating solely on diesel.
- b) Fugitive Emissions.
- c) Odour.

4. RECOMMENDATIONS:

The RBCAA strongly recommends that;

- 1. The Gas Pipeline form part of this application.
- CCPP application not proceed until a guaranteed source and supply of natural gas is confirmed.
- **3.** The Air Quality Impact Assessment (AQIA) include worst case scenario, which is the plant operating solely on diesel.
- 4. The AQIA include the assessment of fugitive emissions and odour during operation.
- 5. A Climate Change Specialist be included in the list of Specialist Consultants.
- **6.** A Specialist Traffic Impact Assessment be undertaken.

Thank you for affording the Richards Bay Clean Air Association (RBCAA) the opportunity to comment on the above proposed project.

The RBCAA reserves the right to amend and\or provide further comment.

Yours faithfully,

amh ID 90

MS S CAMMINGA
CHAIRMAN EIA COMMITTEE

Gabriele Stein

From: Percy Langa

Sent: 27 September 2017 13:03

To: Gabriele Stein

Cc: Simphiwe Mbonambi

Subject: RE: UPDATE: EIA PROCESS - RICHARDS BAY COMBINED CYCLE POWER PLANT,

KZN - NOTIFICATION OF AVAILABILITY OF SCOPING REPORT FOR REVIEW AND

INVITATION TO PUBLIC MEETING

Dear Gabriele,

I am aware the commenting period for the Scoping Report closed on the 20th of Sep, nonetheless I would like to submit the following input –

- 1. The RBIDZ welcomes the proposed gas-to-power plant in the Richards Bay area. We are equally excited about future arrival LNG and its benefits for industry, businesses and households in the Zululand area, and to the rest of Province.
- 2. I would urge Eskom to work closely with the local municipality and Transnet as hosts of the natural gas project for R Bay.
- 3. I would also urge Eskom to work closely with Ezemvelo KZN Wildlife and the Department of Water and Sanitation on ecological/biodiversity and wetland issues in the R Bay area, respectively.
- 4. Having attended the 2nd public meeting held at the public library and later hosting your team at our ERC meeting on the same day, the Impact Assessment phase will need to address the following matters:
 - a. The need and desirability of diesel as a backup fuel for the CCGT (the ambient air quality in R Bay has challenges due to existing heavy industries)
 - Related matter: Traffic impact of diesel supply to the CCGT
 - **b.** Given that that the CCGT will be a mid-merit power plant (16 hours-a-day, 5 days-a-week), is there a justified need for a diesel backup component?
 - i. It makes sense that Eskom needs to manage the risk of associated with the reality that, for whatever reason, LNG or natural gas supply to the CCGT could be unavailable or affected and therefore resulting in the CCGT standing idle until the gas supply is restored. Would additional storage tanks for natural gas (either at the CCGT or the LNG Import Terminal at the Port) not provide mitigation against this?
 - c. Incorporate a summary of the Site Selection study for the CCGT into the Impact Assessment Report.
 - d. Key missing pieces in the current EIA: transmission powerlines for power evacuation and incoming natural gas pipeline.
 - e. Other pieces in the current EIA:
 - i. Incoming bulk infrastructure/services (water, whether it be portable, raw or industrial)
 - ii. Outgoing bulk infrastructure/services (wastewater, effluent?, hazardous waste?, etc.)
 - f. The transfer of CCGT-related and LNG-related knowledge and skills (technical and other) to the local communities, in particular youth and women.
 - g. The current EIA process must also undertake to educate the general public on safety, health and environmental benefits of natural gas.
 - h. Lastly, we would be happy to engage with your environmental specialists to either provide information or discuss any other relevant matter.

I think that is it for now.

Feel free to contact me should you require additional information.

Regards,





Percy Langa SHEQ Manager

Richards Bay Industrial Development Zone Company SOC Ltd 4 Harbour Arterial Rd, Alton, Richards Bay, 3900

ISO 9001 certified organisation

This e-mail and its contents are subject to the RBIDZ SOC Ltd.

E-mail legal notice Disclaimer



From: Gabriele Stein [mailto:gabriele@savannahsa.com]

Sent: 29 August 2017 01:44 PM

Subject: UPDATE: EIA PROCESS - RICHARDS BAY COMBINED CYCLE POWER PLANT, KZN - NOTIFICATION OF

AVAILABILITY OF SCOPING REPORT FOR REVIEW AND INVITATION TO PUBLIC MEETING

Dear Stakeholder

Further to the correspondence below, please be advised that the venue for the **Public Meeting** to be held on **31 August 2017 at 09:00** is:

Richards Bay Library 03 Krugerrand Grove, Richards Bay 3900

The library is not located in Mark Strasse as was initially communicated to us by the Municipality. Apologies for the confusion caused in this regard.

Kind regards, Gabriele Stein

> From: Gabriele Stein < gabriele@savannahsa.com>

> Date Sent: 21/08/2017 12.46

> To: > Cc:

> Subject: FW: EIA PROCESS - RICHARDS BAY COMBINED CYCLE POWER PLANT, KZN - NOTIFICATION OF AVAILABILITY OF SCOPING REPORT FOR REVIEW AND INVITATION TO PUBLIC MEETING

>

Dear Stakeholder

Eskom Holdings SoC Ltd (Eskom) proposes to develop a Combined Cycle Power Plant (CCPP) and associated infrastructure with a generating capacity of up to 3000MW. The proposed project is to be known as the Richards Bay Combined Cycle Power Plant (CCPP). The Project site is to be located on Portion 2 and Portion 4 of Erf 11376 in the Richards Bay Industrial Development Zone (IDZ) Phase 1D, approximately 6km south west of Richards Bay and 4km south west of Alton which falls within the jurisdiction of the City of uMhlathuze Local Municipality and the King Cetshwayo District Municipality, KwaZulu-Natal Province. The Richards Bay CCPP is approximately 71ha in extent.

The development of the Richards Bay CCPP requires that Environmental Authorisation (EA) be obtained from the National Department of Environmental Affairs (DEA), the Competent Authority (CA), in consultation with the KZN Department of Economic Development, Tourism and Environmental Affairs (EDTEA), the Local Commenting Authority, in accordance with the National Environmental Management Act (No. 107 of 1998) (NEMA) and the provisions of the 2014 Environmental Impact Assessment (EIA) Regulations, as amended on 07 April 2017, published in GNR 324 to GNR 327.

Savannah Environmental (Pty) Ltd has been appointed as the independent Environmental Assessment Practitioner (EAP), responsible for undertaking an Impact Assessment process (Scoping and EIA) to identify and assess all potential environmental impacts associated with the project for the area as identified, and propose appropriate mitigation and management measures in an Environmental Management Programme (EMPr). As part of these environmental studies, Interested and/or Affected Parties (I&APs) will be actively involved through the public participation process.

A Scoping Report is available for review and comment. The report can be viewed at the Richards Bay Public Library, Civic Centre, 05 Mark Strasse, from **21 August 2017** – **20 September 2017**. Please refer to the attached letter for details regarding the availability of the Scoping Report for review and comment and the public meetings details.

Please do not hesitate to contact me if you have any queries in this regard.

Kind regards,

Gabriele Stein

Public Participation and Social Consultant

Savannah Environmental (Pty) Ltd

Tel: 27 11 656 3237

Fax: 086 684 0547

Email: gabriele@savannahsa.com

www.savannahsa.com

Disclaimer

The information contained in this communication from the sender is confidential. It is intended solely for use by the recipient and others authorized to receive it. If you are not the recipient, you are hereby notified that any disclosure, copying, distribution or taking action in relation of the contents of this information is strictly prohibited and may be unlawful.

This email has been scanned for viruses and malware, and may have been automatically archived by **Mimecast Ltd**, an innovator in Software as a Service (SaaS) for business. Providing a **safer** and **more useful** place for your human generated data. Specializing in; Security, archiving and compliance. To find out more <u>Click Here</u>.