
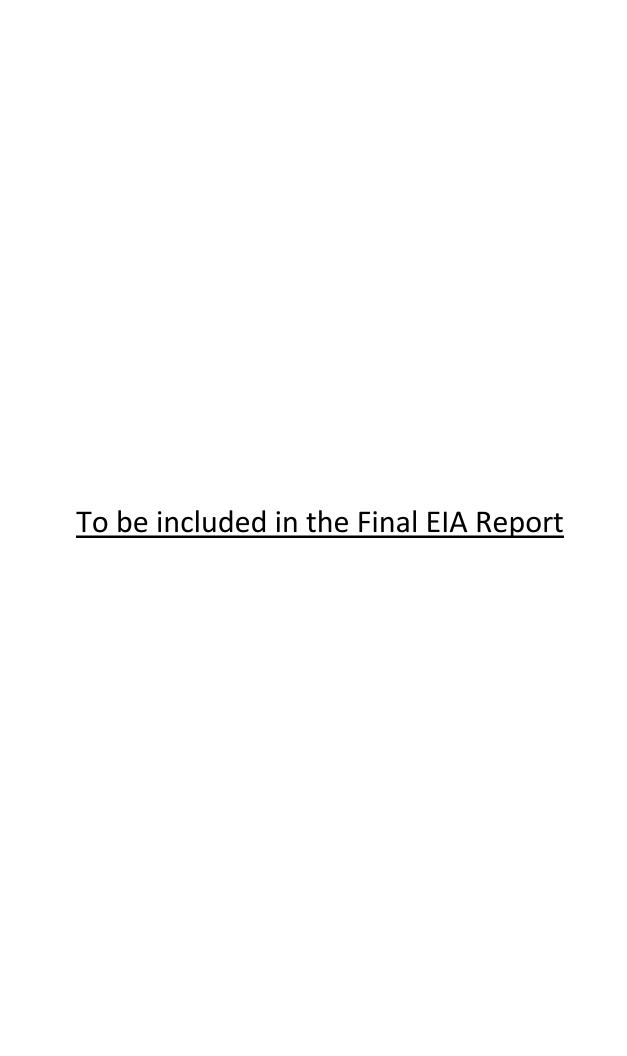
# APPENDIX C9 COMMENTS AND RESPONSES REPORT





## **SCOPING PHASE**

### DEVELOPMENT OF THE UMMBILA EMOYENI ELECTRICAL GRID INFRASTRUCTURE, MPUMALANGA PROVINCE (DFFE Ref. No.: 14/12/16/3/3/2/2162)

#### **COMMENTS AND RESPONSES REPORT**

#### TABLE OF CONTENTS

			rAG	1
1.	CON	MMENTS SUBMITTED DURING THE SCOPING PHASE (INTIAL CONSULTATION & 30-DAY REVIEW PERIOD OF THE SCOPING REPORT)	1	
			1	
	1.1.	Organs of State	I	
	1.2.	Kev Stakeholders and I&APs	11	

Emoyeni Renewable Energy Farm (Pty) Ltd proposes the development of Electrical Grid Infrastructure (EGI) ~6km southeast of Bethal and ~1km east of Morgenzon in the Mpumalanga Province. The project was announced on **Thursday**, **12 May 2022** via distribution of a notification letter. The notification letter served to invite Interested and Affected Parties (I&APs) to register their interest in the project and to submit any comments / queries that they might have.

The Scoping Report was made available for a 30-day review and comment period from **Thursday**, **12 May 2022** until **Monday**, **13 June 2022**, and all written comments received during the Scoping and Environmental Impact Assessment (S&EIA) process to date have been included within this Comments and Responses Report (C&RR) attached as **Appendix C8** to the Final Scoping Report.

The Comments and Reponses Report (C&RR) is included as a separate document to the final Scooping Report as **Appendix C9**.

#### NOTE:

All comments captured in the C&RR are verbatim and have not been summarised or corrected for grammatical errors.

#### LIST OF ABBREVIATIONS / ACRONYMS

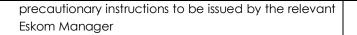
BID	Background Information Document	KSW	Key Stakeholder Workshop
СВА	Critical Biodiversity Area	OoS	Organs of State
C&RR	Comments and Response Report	SAHRA	South African Heritage Resources Agency
EIA	Environmental Impact Assessment	SR	Scoping Report
FGM	Focus Group Meeting	S&EIR	Scoping & Environmental Impact Report
I&AP	Interested and Affected Parties		

#### 1. COMMENTS SUBMITTED DURING THE SCOPING PHASE (INTIAL CONSULTATION & 30-DAY REVIEW PERIOD OF THE SCOPING REPORT)

#### 1.1. Organs of State

No.	Comment	Raised by	Response
1.	Please send me a KMZ file of the affected properties.	John Geeringh	The requested .KMZ file was e-mailed to Mr Geeringh on 17 May
	Please find attached Eskom general requirements for	Senior Consultant	2022 (refer to <b>Appendix C6</b> of the final Scoping Report).
	works at or near Eskom infrastructure, as well as the Eskom	Environmental Management	
	setbacks guideline for renewable energy developments.	Grid Planning: Land & Rights	
	Renewable Energy Generation Plant Setbacks to Eskom	Eskom	
	Infrastructure included in Appendix C8 of the final Scoping		
	Report	E-mail: 12 May 2022	
	Eskom requirements for work in or near Eskom servitudes.		The requirements for development at or near Eskom infrastructure servitudes are noted. These requirements have been submitted to
	1. Eskom's rights and services must be acknowledged		the developer for their attention and consideration for the
	and respected at all times.		development.
	2. Eskom shall at all times retain unobstructed access to		
	and egress from its servitudes.		In addition, the need to comply with Eskom requirements (as
	3. Eskom's consent does not relieve the developer from		applicable) will be included into the EMPr for the project.
	obtaining the necessary statutory, land owner or		
	municipal approvals.		
	4. Any cost incurred by Eskom as a result of non-		
	compliance to any relevant environmental legislation		
	will be charged to the developer.		
	5. If Eskom has to incur any expenditure in order to		
	comply with statutory clearances or other regulations		
	as a result of the developer's activities or because of		
	the presence of his equipment or installation within the		
	servitude restriction area, the developer shall pay such		
	costs to Eskom on demand.		
	6. The use of explosives of any type within 500 metres of		
	Eskom's services shall only occur with Eskom's previous		
	written permission. If such permission is granted the		

- developer must give at least fourteen working days prior notice of the commencement of blasting. This allows time for arrangements to be made for supervision and/or precautionary instructions to be issued in terms of the blasting process. It is advisable to make application separately in this regard.
- 7. Changes in ground level may not infringe statutory ground to conductor clearances or statutory visibility clearances. After any changes in ground level, the surface shall be rehabilitated and stabilised so as to prevent erosion. The measures taken shall be to Eskom's satisfaction.
- 8. Eskom shall not be liable for the death of or injury to any person or for the loss of or damage to any property whether as a result of the encroachment or of the use of the servitude area by the developer, his/her agent, contractors, employees, successors in title, and assignees. The developer indemnifies Eskom against loss, claims or damages including claims pertaining to consequential damages by third parties and whether as a result of damage to or interruption of or interference with Eskom's services or apparatus or otherwise. Eskom will not be held responsible for damage to the developer's equipment.
- 9. No mechanical equipment, including mechanical excavators or high lifting machinery, shall be used in the vicinity of Eskom's apparatus and/or services, without prior written permission having been granted by Eskom. If such permission is granted the developer must give at least seven working days' notice prior to the commencement of work. This allows time for arrangements to be made for supervision and/or



Note: Where and electrical outage is required, at least fourteen work days are required to arrange it.

- 10. Eskom's rights and duties in the servitude shall be accepted as having prior right at all times and shall not be obstructed or interfered with.
- 11. Under no circumstances shall rubble, earth or other material be dumped within the servitude restriction area. The developer shall maintain the area concerned to Eskom's satisfaction. The developer shall be liable to Eskom for the cost of any remedial action which has to be carried out by Eskom.
- 12. The clearances between Eskom's live electrical equipment and the proposed construction work shall be observed as stipulated by Regulation 15 of the Electrical Machinery Regulations of the Occupational Health and Safety Act, 1993 (Act 85 of 1993).
- 13. Equipment shall be regarded electrically live and therefore dangerous at all times.
- 14. In spite of the restrictions stipulated by Regulation 15 of the Electrical Machinery Regulations of the Occupational Health and Safety Act, 1993 (Act 85 of 1993), as an additional safety precaution, Eskom will not approve the erection of houses, or structures occupied or frequented by human beings, under the power lines or within the servitude restriction area.
- 15. Eskom may stipulate any additional requirements to highlight any possible exposure to Customers or Public to coming into contact or be exposed to any dangers of Eskom plant.

	<ul> <li>16. It is required of the developer to familiarise himself with all safety hazards related to Electrical plant</li> <li>17. Any third party servitudes encroaching on Eskom servitudes shall be registered against Eskom's title deed at the developer's own cost. If such a servitude is brought into being, its existence should be endorsed on the Eskom servitude deed concerned, while the third party's servitude deed must also include the rights of the affected Eskom servitude.</li> </ul>		
2.	This letter serves to inform you that the following information must be included to the Final Scoping Report:  a) Layout & Sensitivity Maps The layout map submitted under appendix of the SR does not show the location of the proposed Grid infrastructure and only shows the project area to be covered by the proposed Umbila Emoyeni Renewable Energy Project. Appendix 2 (1) (c) (i) requires that the SR must include a plan which locates the proposed activity or activities applied for at an appropriate scale, or, if it is a linear	Juliet Mahlangu Case Officer DFFE Letter: 08 June 2022	At this stage of the process, the detail of the grid layout has not been finalised as the location of the 400/132kV Main Transmission Substation (MTS) associated with the Ummbila Emoyeni EGI still needs to be confirmed with Eskom. The location of the MTS will be included in the EIA Report. The sensitivities identified during the Scoping Phase will also be considered in the location of the MTS within the project area. The 300m corridors associated with the 132kV power lines from the Wind and Solar Energy Facilities, as well as the 300m corridor associated with the two 400kV loop-in loopout power lines from the MTS will be included in the layout and sensitivity map as part of the EIA Report.
	activity, a description and coordinates of the corridor in which the proposed activity or activities is to be undertaken. You are therefore requested to provide a layout map which indicates the following:  • location of the proposed grid infrastructure  • All supporting onsite infrastructure e.g. roads (existing and proposed);  • The location of sensitive environmental features on site e.g. CBAs, heritage sites, wetlands, drainage lines etc. that will be affected;  • Buffer areas; and  • All "no-go" areas.		The layout and sensitivity map will include the information as detailed in the Department's comment.

- The above map must be overlain with a sensitivity map and a cumulative map which shows neighbouring renewable energy developments and existing grid infrastructure.
- Google maps will not be accepted.

#### b) Public Participation Process

• Please ensure that all issues raised and comments received during the circulation of the SR from registered I&APs and organs of state which have jurisdiction (including this Department's Biodiversity Section) in respect of the proposed activity are adequately addressed in the Final SR. Proof of correspondence with the various stakeholders must be included in the Final SR. Should you be unable to obtain comments, proof should be submitted to the Department of the attempts that were made to obtain comments. The Public Participation Process must be conducted in terms of Regulation 39, 40 41, 42, 43 & 44 of the EIA Regulations 2014, as amended.

The Public Participation Process has been conducted in terms of Regulation 39, 40, 41, 42, 43 & 44 of the EIA Regulations 2014, as amended (GNR 326), as follows:

#### • Project database:

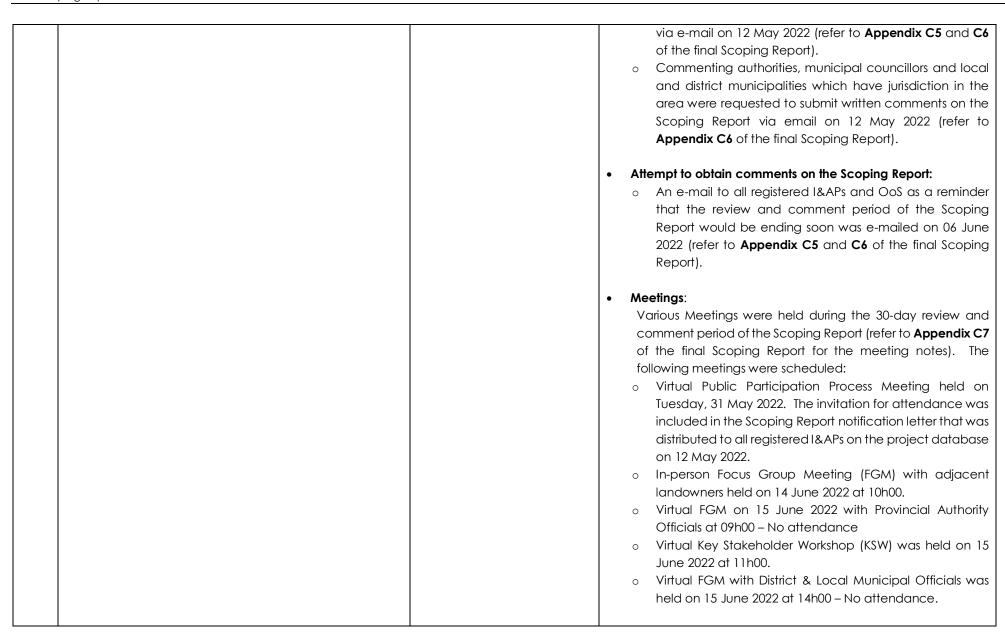
 A register of I&APs has been compiled and will be updated throughout the EIA process (Appendix C1).

#### • S&EIA and Public Participation Process announcements:

- o The Background Information Document (BID), accompanied by a cover letter inviting I&APs to register on the project database, was distributed via email to identified I&APs and relevant Organs of State (OoS) on 12 May 2022 (refer to Appendices C3, C5 & C6 of the final Scoping Report.)
- An advertisement was placed in the Ridge Times Newspaper on Friday, 13 May 2022 (refer to **Appendix C4** of the final Scoping Report).
- Site notices announcing the EIA process were placed at visible points the along the boundary of the proposed project area in accordance with the requirements of the EIA Regulations on 29 April 2022 (refer to **Appendix C2** of the final Scoping Report).
- Process notices were placed at various public places in Bethal and Morgenzon (refer to **Appendix C2** of the final Scoping Report).

#### • Scoping Report available for review and comment:

Registered I&APs were notified of the availability of the Scoping Report for a 30-day review and comment period



• A comments and response trail report (C&R) must be submitted with the final SR. The C&R report must incorporate all historical comments for this development. The C&R report must be a separate document from the main report and the format must be in the table format as indicated in Annexure 1 of this comments letter. Please refrain from summarising comments made by I&APs. All comments from I&APs must be copied verbatim and responded to clearly. Please note that a response such as "Noted" is not regarded as an adequate response to I&AP's comments.

The final SR must provide evidence that all identified and relevant competent authorities have been given an opportunity to comment on the proposed development; particularly the South African Astronomical Observatory, the Mpumalanaa

#### Consultation:

 Proof of consultation with I&APs and OoS throughout the scoping phase is included in **Appendix C5** and **C6** of the final Scoping Report.

#### • Comments & Responses Report:

 All comments received from the announcement of the S&EIA process and those submitted during the 30-day review and comment period of the Scoping Report have been captured in this C&RR which is attached as Appendix C9 to the final Scoping Report.

All comments received during the Scoping Phase (included in **Appendix C7**), including those received during the 30-day review and comment period of the Scoping Report, have been captured and addressed, as applicable, in the C&RR (**Appendix C9**) and submitted with the final Scoping Report to the DFFE for the review and acceptance.

The DFFE: Directorate Biodiversity Conservation informed the project team during the Key Stakeholder Workshop held on Wednesday, 15 June 2022, from 11:00 – 12:30 that they will be submitting their comments on the final Scoping Report. Comments received from the DFFE: Directorate Biodiversity Conservation will be included in the EIA Report.

Correspondence with the various stakeholders, including Organs of State (OoS), has been included in **Appendix C5** and **Appendix C6** of the final Scoping Report.

All identified and relevant competent authorities were given an opportunity to comment on the proposed development, including the South African Astronomical Observatory & Mpumalanga Environmental Department, the District and Local Municipal Officials. Evidence that all identified and relevant competent

Environmental Department, the District and Local Municipalities.

#### c) Specialist Assessments

- Specialist studies to be conducted must provide a detailed description of their methodology, as well as indicate the locations and descriptions of turbine positions, and all other associated infrastructures that they have assessed and are recommending for authorisations.
- The specialist studies must also provide a detailed description of all limitations to their studies. All specialist studies must be conducted in the right season and providing that as a limitation, will not be accepted
- Should the appointed specialists specify contradicting recommendations, the EAP must clearly indicate the most reasonable recommendation and substantiate this with defendable reasons; and were necessary, include further expertise advice
- It is further brought to your attention that Procedures for the Assessment and Minimum Criteria for Reporting on identified Environmental Themes in terms of Sections 24(5)(a) and (h) and 44 of the National Environmental Management Act, 1998, when applying for Environmental Authorisation, which were promulgated in Government Notice No. 320 of 20 March 2020 (i.e. "the Protocols"), and in Government Notice No. 1150 of 30 October 2020 (i.e. protocols for terrestrial plant and animal species), have come into effect. Please note that specialist assessments must be conducted in accordance with these protocols.

authorities were given an opportunity to comment on the proposed development is included in **Appendix C6** of the final Scoping Report.

It should be noted that this project entails the development of Electrical Grid Infrastructure to connect the proposed Wind and Solar Energy Facilities to the national grid and not the development of a Wind Energy Facility. The specialist studies compiled in support of this project provide detailed descriptions of the different methodologies followed (refer to **Appendix D - J**). The locations of the infrastructure proposed as part of the Ummbila Emoyeni EGI will be included and assessed in the EIA Report.

All specialist studies, with the exception of the heritage screener, provide a detailed description of the limitations to the studies. The full Heritage Impact Assessment (HIA) to be submitted as part of the EIA Report will however include limitations to the study (refer to **Appendix D – J**).

This comment is noted and will be taken into consideration during the EIA Phase of the process.

The specialist studies have been conducted in accordance with Government Notice No. 320 of 20 March 2020 (i.e., "the protocols"), and Government Notice No. 1150 of 30 October 2020 (i.e., protocols for terrestrial plant and animal species).

#### d) Cumulative Assessment

- Should there be any other similar projects within a 30km radius of the proposed development site, the cumulative impact assessment for all identified and assessed impacts must be refined to indicate the following:
  - Identified cumulative impacts must be clearly defined, and where possible the size of the identified impact must be quantified and indicated, i.e. hectares of cumulatively transformed land.
  - ➤ Detailed process flow and proof must be provided, to indicate how the specialist's recommendations, mitigation measures and conclusions from the various similar developments in the area were taken into consideration in the assessment of cumulative impacts and when the conclusion and mitigation measures were drafted for this project.
  - > The cumulative impacts significance rating must also inform the need and desirability of the proposed development.
  - > A cumulative impact environmental statement on whether the proposed development must proceed.

#### General

You are further reminded to comply with Regulation 21(1) of the NEMA EIA Regulations 2014, as amended, which states that:

"If S&EIR must be applied to an application, the applicant must, within 44 days of receipt of the application by the

Three (3) authorised renewable energy facilities, including their associated grid connection infrastructure, have been identified within a 30km radius of the proposed development as detailed in Section 8.4 of the Scoping Report. An evaluation of potential cumulative impacts will be undertaken during the EIA Phase of the process in accordance with these requirements.

All timeframes as per regulations Regulation 21(1) of the NEMA EIA Regulations 2014, as amended, will be adhered to.

	competent authority, submit to the competent authority a scoping report which has been subjected to a public participation process of at least 30 days and which reflects the incorporation of comments received, including any comments of the competent authority"  You are are further reminded that the final SR to be submitted to this Department must comply with all the requirements in terms of the scope of assessment and content of Scoping reports in accordance with Appendix 2 and Regulation 21(1) of the EIA Regulations 2014, as amended.		
	Further note that in terms of Regulation 45 of the EIA Regulations 2014, as amended, this application will lapse if the applicant fails to meet any of the timeframes prescribed in terms of these Regulations, unless an extension has been granted in terms of Regulation 3(7).		
	You are hereby reminded of Section 24F of the National Environmental Management Act, Act No. 107 of 1998, as amended, that no activity may commence prior to an Environmental Authorisation being granted by the Department.		
3.	Interim Comment	Natasha Higgitt Heritage Officer	As part of the Scoping Phase, a heritage screener was produced for the proposed development which indicated the project area
	The SAHRA Archaeology, Palaeontology and Meteorites	SAHRA	and the area more broadly have not been subjected to many HIAs
	(APM) Unit notes the pending assessment of the impact to heritage resources. The HIA must comply with section 38(3) of the NHRA as required by section 38(8) of the NHRA. The HIA must include an archaeological and palaeontological	Letteer: 10 June 2022	and therefore substantial gaps in knowledge exist. The specialist has recommended that a full HIA with a detailed field component be undertaken.
	component.		The full HIA will be submitted as part of the EIA Report during the EIA Phase of the process. As per this requirement, the HIA will

	comply with section 38(3) of the NHRA as required by section 38(8) of the NHRA and include an archaeological and palaeontological component.
The archaeological component of the HIA must be conducted by a qualified archaeologist and must comply with the SAHRA 2007 Minimum Standards: Archaeological	The archaeological component of the HIA will be prepared in accordance with the SAHRA 2007 Minimum Standards: Archaeological and Palaeontological Components of Impact
and Palaeontological Components of Impact Assessment Reports.	Assessment Report and will be undertaken by a qualified by archaeologist.
The proposed development footprint is located in areas of moderate and very high sensitivity as per the SAHRIS PalaeoSensitivity Map. Therefore, a field-based Palaeontological Impact Assessment must be undertaken by a qualified palaeontologist. The report must comply with the 2012 Minimum Standards: Palaeontological Components of Heritage Impact Assessments.	The palaeontological component of the HIA will be prepared I accordance with the 2012 Minimum Standards: Palaeontological Components of Heritage Impact Assessments. The field-based Palaeontological Impact Assessment will be undertaken by a qualified palaoentologist.
Any other heritage resources as defined in section 3 of the NHRA that may be impacted, such as built structures over 50 years old, sites of cultural significance associated with oral histories, burial grounds and graves, graves of victims of conflict, and cultural landscapes or viewscapes must assessed.	Should any of the heritage resources listed in this comment be identified within the development footprint of the Wind Energy Facility, impacts on these heritage resources will be assessed in the HIA and included in the EIA Report.
Further comments will be issued upon receipt of the draft EIA documents inclusive of appendices and the above pending heritage specialist reports.	The draft EIA Report and HIA will be uploaded on the South African Heritage Resources Information System (SAHRIS) for comment by SAHRA.

#### 1.2. Key Stakeholders and I&APs

No.	Comment	Raised by	Response
1.	I saw a post notice on our fence Vaalbank and wanted to	Joseph Masego	There was a discussion on what the project entails and the
	find out more on the project.	Land Occupier of Vaalbank	activities that will be undertaken as part of the S&EIA process.
		Telephonic Call: 11 May 2022	