ELEVATIONS OF EX PUMPHOUSE




NORTH ELEVATION (NTS)





SOUTH ELEVATION (NTS)





SOUTH EAST ELEVATION (NTS)


ADJACENT STRUCTURES





SOUTH WEST ELEVATION (NTS)

EX PUMPHOUSE EXTERNAL VIEWS



EAST ELEVATION (NTS)




EAST ELEVATION (NTS)



EAST ELEVATION (NTS)



EAST ELEVATION (NTS)



EAST ELEVATION (NTS)



WEST ELEVATION (NTS)

PUMPHOUSE EX INTERNAL STAIRWAY






TOP OF INTERNAL STAIR TO BASEMENT (NTS)

TOP OF INTERNAL STAIR TO BASEMENT (NTS)



INTERNAL STAIR TO BASEMENT (NTS)



ADJACENT BUILDINGS (NTS)

EX ROOF STRUCTURE OF PUMPHOUSE



INTERNAL VIEW OF ROOF STRUCTURE (NTS)





INTERNAL WEST FACE (NTS)



INTERNAL EAST FACE (NTS)



INTERNAL EAST FACE (NTS)

PROPOSED ROOF AND PUMP REPLACEMENT TO **EXISTING PUMPHOUSE AT 122033 STREET ON** PORTION 1 OF ERF 10019 **DURBAN FOR TRANSNET**

OCCUPANCY CLASSIFICATION:

LOW RISK COMMERCIAL - B3

PHOTOS OF EXISTING **BUILDING & ADJOINING BUILDINGS**





2 LORRAINE AVENUE, UMBILO, DURBAN,4001

(PROF SNR ARCH TECHNOLOGIST)
REG NO - ST 2083
CELL: 0611 979 070

PLAN NO: SCALE: DATE: DRAWN BY: REV NO: **R600** (NTS)(31/08/2022)(R. MISSER