

HERITAGE IMPACT ASSESSMENT: FOR THE PROPOSED CONSTRUCTION OF THE 2 KM LONG HOLSDAM BARKLEY RIVER FARMERS 11KV POWERLINE



P. O. Box 2311, Westville, 3630

7. Box 2311, Westville, 3630 Tel: 073 2366 529

Contact: Adila Gafoor

Email: adila@1world.co.za







Postal Address: P.O Box 2311, Westville, 3630 Tel: 031 262 8327

Fax: 086 726 3619

HERITAGE IMPACT ASSESSMENT

(REQUIRED UNDER SECTION 38(1) OF THE NHRA (No. 25 OF 1999)

FOR THE PROPOSED CONSTRUCTION OF THE 2 KM LONG HOLSDAM BARKLEY RIVER FARMERS 11KV POWERLINE MOVE.

Type of development:

Powerline

Developer:

ESKOM SOC LTD

Beyond Heritage

Private Bag X 1049 Suite 34 Modimolle 0510

Tel: 082 373 8491 Fax: 086 691 6461

E-Mail: jaco@heritageconsultants.co.za

Report Author: Mr. J. van der Walt Project Reference: Project number 2284 Report date: June 2022



Environmental & Engineering Consultants
Postal Address: P.O Box 2311, Westville, 3630
Tel: 031 262 8327
Fax: 086 726 3619

APPROVAL PAGE

Project Name	Holsdam Barkley 11 kV Powerline, Northern Cape Province
Report Title	Heritage Impact Assessment for the Holsdam Barkley 11 kV Powerline, Northern Cape Province
Authority Reference Number	TBC
Report Status	Final Report
Applicant Name	Eskom SOC LTD

Responsibility	Name	Qualifications and Certifications	Date
Fieldwork and reporting	Jaco van der Walt - Archaeologist	MA Archaeology ASAPA #159 APHP #114	June 2022



Environmental & Engineering Consultants
Postal Address: P.O Box 2311, Westville, 3630
Tel: 031 262 8327
Fax: 086 726 3619

DOCUMENT PROGRESS

Distribution List

Date	Report Reference Number	Document Distribution	Number of Copies
01 June 2022	2284	1World Consultants	Electronic Copy
02 June 2022	2284	Eskom	Electronic Copy
08 June 2022	2284	1World Consultants	Electronic Copy
08 June 2022	2284	Eskom	Electronic Copy
22 July 2022	2284	Eskom	Electronic Copy

Amendments on Document

Date	Report Reference Number	Description of Amendment
8 June 2022	2284	Technical amendment
22 July 2022	2284	Technical amendment
03 November 2022	2284	Incorporation of Visual Impact Assessment Findings



1 world

Postal Address: P.O Box 2311, Westville, 3630 Tel: 031 262 8327 Fax: 086 726 3619

INDEMNITY AND CONDITIONS RELATING TO THIS REPORT

The findings, results, observations, conclusions and recommendations given in this report are based on the author's best scientific and professional knowledge as well as available information. The report is based on survey and assessment techniques which are limited by time and budgetary constraints relevant to the type and level of investigation undertaken. Beyond Heritage reserves the right to modify aspects of the report including the recommendations if and when new information becomes available from ongoing research or further work in this field or pertaining to this investigation.

Although Beyond Heritage exercises due care and diligence in rendering services and preparing documents Beyond Heritage accepts no liability, and the client, by receiving this document, indemnifies Beyond Heritage against all actions, claims, demands, losses, liabilities, costs, damages and expenses arising from or in connection with services rendered, directly or indirectly by Beyond Heritage and by the use of the information contained in this document.

This report must not be altered or added to without the prior written consent of the author. This also refers to electronic copies of this report which are supplied for the purposes of inclusion as part of other reports, including main reports. Similarly, any recommendations, statements or conclusions drawn from or based on this report must make reference to this report. If these form part of a main report relating to this investigation or report, this report must be included in its entirety as an appendix or separate section to the main report.

COPYRIGHT

Copyright on all documents, drawings and records, whether manually or electronically produced, which form part of the submission and any subsequent report or project document, shall vest in Beyond Heritage.

The client, on acceptance of any submission by Beyond Heritage and on condition that the client pays to Beyond Heritage the full price for the work as agreed, shall be entitled to use for its own benefit:

- The results of the project;
- · The technology described in any report; and
- Recommendations delivered to the client.

Should the applicant wish to utilise any part of, or the entire report, for a project other than the subject project, permission must be obtained from Beyond Heritage to do so. This will ensure validation of the suitability and relevance of this report on an alternative project.



1 World

Tel: 031 262 8327 Fax: 086 726 3619

Postal Address: P.O Box 2311, Westville, 3630

REPORT OUTLINE

Appendix 6 of the GNR 326 EIA Regulations published on 7 April 2017 provides the requirements for specialist reports undertaken as part of the environmental authorisation process. In line with this, Table 1 provides an overview of Appendix 6 together with information on how these requirements have been met.

Table 1. Specialist Report Requirements.

Requirement from Appendix 6 of GN 326 EIA Regulation 2017	Chapter
(a) Details of -	Section a
(i) the specialist who prepared the report; and	
(ii) the expertise of that specialist to compile a specialist report including a	
curriculum vitae	
(b) Declaration that the specialist is independent in a form as may be specified by the	Declaration of
competent authority	Independence
(c) Indication of the scope of, and the purpose for which, the report was prepared	Section 1
(cA)an indication of the quality and age of base data used for the specialist report	Section 3.4
(cB) a description of existing impacts on the site, cumulative impacts of the proposed	9
development and levels of acceptable change;	
(d) Duration, Date and season of the site investigation and the relevance of the season	Section 3.4
to the outcome of the assessment	
(e) Description of the methodology adopted in preparing the report or carrying out the	Section 3
specialised process inclusive of equipment and modelling used	
(f) details of an assessment of the specific identified sensitivity of the site related to	Section 8 and 9
the proposed activity or activities and its associated structures and infrastructure,	
inclusive of site plan identifying site alternatives;	
(g) Identification of any areas to be avoided, including buffers	Section 8 and 9
(h) Map superimposing the activity including the associated structures and	Section 8
infrastructure on the environmental sensitivities of the site including areas to be	
avoided, including buffers	
(I) Description of any assumptions made and any uncertainties or gaps in knowledge	Section 3.7
(j) a description of the findings and potential implications of such findings on the impact	Section 1.3
of the proposed activity including identified alternatives on the environment or	
activities;	
(k) Mitigation measures for inclusion in the EMPr	Section 10.1
(I) Conditions for inclusion in the environmental authorisation	Section 10. 1.
(m) Monitoring requirements for inclusion in the EMPr or environmental authorisation	Section 10. 5.
(n) Reasoned opinion -	Section 10.3
(i) as to whether the proposed activity, activities or portions thereof should be	
authorised;	
(iA) regarding the acceptability of the proposed activity or activities; and	
(ii) if the opinion is that the proposed activity, activities or portions thereof	
should be authorised, any avoidance, management and mitigation measures	
that should be included in the EMPr, and where applicable, the closure plan	
(o) Description of any consultation process that was undertaken during the course of	NA
preparing the specialist report	
(p) A summary and copies of any comments received during any consultation process	NA
and where applicable all responses thereto; and	
(q) Any other information requested by the competent authority	NA



1 world

Postal Address: P.O Box 2311, Westville, 3630 Tel: 031 262 8327 Fax: 086 726 3619

Executive Summary

1World Consultants was appointed by Eskom to facilitate the required heritage studies for the proposed construction of the 2 km long, Holsdam Barkley River Farmers 11 kV powerline move, near Kimberley, in the Northern Cape Province. Beyond Heritage was appointed to conduct a Heritage Impact Assessment (HIA) for the project and the study area was assessed on desktop level and by a non-intrusive pedestrian field survey. Key findings of the assessment include:

- The project entails a 2km line deviation for an existing 11kV powerline;
- The proposed powerline is located at its closest point, approximately 500 m from the graded Wildebeeskuil Rock Art site. The project is in line with the existing powerline infrastructure in the area and will not alter the associated cultural landscape;
- Heritage finds were limited to low-density Stone Age scatters of low significance;
- According to the South African Heritage Resource Information System (SAHRIS) the study area
 is of low to very high moderate palaeontological sensitivity. This aspect is addressed by the EAP.

The impact of the project on heritage resources can be mitigated to an acceptable level and the project can commence provided that the recommendations in this report are adhered to, based on the South African Heritage Resource Authority (SAHRA) 's approval.

Recommendations:

- Implementation of a Chance Find Procedure for the project.
- Monitoring of the project during construction.



1 world

Postal Address: P.O Box 2311, Westville, 3630 Tel: 031 262 8327 Fax: 086 726 3619

Declaration of Independence

Specialist Name	Jaco van der Walt		
Declaration of Independence Signature	declare, as a specialist appointed in terms of the National Environmental Management Act (Act No 108 of 1998) and the associated 2014 Environmental Impact Assessment (EIA) Regulations, that I: I act as the independent specialist in this application; I will perform the work relating to the application in an objective manner, even if this results in views and findings that are not favourable to the applicant; I declare that there are no circumstances that may compromise my objectivity in performing such work; I have expertise in conducting the specialist report relevant to this application, including knowledge of the Act, Regulations and any guidelines that have relevance to the proposed activity; I will comply with the Act, Regulations and all other applicable legislation; I have no, and will not engage in, conflicting interests in the undertaking of the activity; I undertake to disclose to the applicant and the competent authority all material information in my possession that reasonably has or may have the potential of influencing - any decision to be taken with respect to the application by the competent authority; and - the objectivity of any report, plan or document to be prepared by myself for submission to the competent authority; All the particulars furnished by me in this form are true and correct; and I realise that a false declaration is an offence in terms of regulation 48 and is punishable in terms of section 24F of the Act.		
	08 June 2022		

a) Expertise of the specialist

Jaco van der Walt has been practising as a CRM archaeologist for 15 years. He obtained an MA degree in Archaeology from the University of the Witwatersrand focussing on the Iron Age in 2012 and is a PhD candidate at the University of Johannesburg focussing on Stone Age Archaeology with specific interest in the Middle Stone Age (MSA) and Later Stone Age (LSA). Jaco is an accredited member of ASAPA (#159) and have conducted more than 500 impact assessments in Limpopo, Mpumalanga, North West, Free State, Gauteng, KZN as well as the Northern and Eastern Cape Provinces in South Africa. Jaco has worked on various international projects in Zimbabwe, Botswana, Mozambique, Lesotho, DRC Zambia, Guinea and Tanzania. Through this, he has a sound understanding of the IFC Performance Standard requirements, with specific reference to Performance Standard 8 – Cultural Heritage.



Ве	Environmental & Engineering Consultants Postal Address: P.O Box 2311, Westville, 3630 Tel: 031 262 8327 Fax: 086 726 3619
TABL	E OF CONTENTS
REP	ORT OUTLINE6
EXE	CUTIVE SUMMARY7
DEC	LARATION OF INDEPENDENCE8
A)	EXPERTISE OF THE SPECIALIST8
ΔRR	REVIATIONS11
	SSARY11
1 1	NTRODUCTION AND TERMS OF REFERENCE12
1.1	TERMS OF REFERENCE
1.2	PROJECT DESCRIPTION
1.3	ALTERNATIVES
2 I	EGISLATIVE REQUIREMENTS17
3 I	METHODOLOGY19
3.1	LITERATURE REVIEW
3.2	GENEALOGICAL SOCIETY AND GOOGLE EARTH MONUMENTS
3.3	Public Consultation and Stakeholder Engagement:
3.4	SITE INVESTIGATION
3.5	IMPACT ASSESSMENT METHODOLOGY21
3.6	SITE SIGNIFICANCE AND FIELD RATING
3.7	LIMITATIONS AND CONSTRAINTS OF THE STUDY
4 I	DESCRIPTION OF SOCIO-ECONOMIC ENVIRONMENT23
5 I	RESULTS OF PUBLIC CONSULTATION AND STAKEHOLDER ENGAGEMENT:24
6 I	
6.1	LITERATURE REVIEW (SAHRIS)24
6.2	
6.3	
	DESCRIPTION OF THE PHYSICAL ENVIRONMENT26
8 I	FINDINGS OF THE SURVEY27
8.1	Paleontological Heritage
9 1	/ISUAL IMPACT





Ве			11, Westville, 3630 Tel: 031 262 8327 Fax: 086 726 3619
10	РО	TENTIAL IMPACT	31
11	СО	NCLUSION AND RECOMMENDATIONS	32
11	.1	RECOMMENDATIONS FOR CONDITION OF AUTHORISATION	33
11	.2	Chance Find Procedures	33
11	.3	REASONED OPINION	33
11	.4	POTENTIAL RISK	33
11	.5	MONITORING REQUIREMENTS	34
11	.6	MANAGEMENT MEASURES FOR THE PROJECT.	35
11	.7	Knowledge Gaps	36
12	REI	FERENCES	37
		FIGURES	14
		GIONAL SETTING (1: 250 000 TOPOGRAPHICAL MAP) OF THE PROJECT	
		RIAL IMAGE OF THE DEVELOPMENT FOOTPRINT	
		ACKLOG OF THE SURVEY PATH IN GREEN.	
		ISTING POWERLINE IN THE SOUTHERN SECTION OF THE STUDY AREA	
		ALLOW SOILS WITH A CALCRETE SUBSTRATA THAT IS REGULARLY VISIBLE CHARACTERIZES THE STUDY AREA.	_
		ISTING POWERLINE INFRASTRUCTURE IN THE STUDY AREA.	
FIGUR	RE 8: EX	ISTING POWERLINES, DIRT TRACKS AND FENCES ARE THE ONLY INFRASTRUCTURE IN THE STUDY AREA	26
	OF TA	BLES CIALIST REPORT REQUIREMENTS	6
TABLE	2: Pro	DECT DESCRIPTION	13
TABLE	3: INFF	RASTRUCTURE AND PROJECT ACTIVITIES	13
TABLE	4: SITE	Investigation Details	19
TABLE	5. HER	ITAGE SIGNIFICANCE AND FIELD RATINGS	23
TABLE	6. STU	DIES CONDUCTED IN THE GREATER AREA	24
TABLE	7: Visi	JAL COMPARISON OF OPTIONS	30
TABLE	8. IMP	ACT ASSESSMENT OF THE PROPOSED PROJECT ON HERITAGE RESOURCES	32
TABLE	9. HER	ITAGE MONITORING REQUIRED FOR THE PROJECT	34
TABLE	10. HE	RITAGE MANAGEMENT PLAN FOR THE PROJECT	35



1 World

Postal Address: P.O Box 2311, Westville, 3630

Tel: 031 262 8327 Fax: 086 726 3619

ABBREVIATIONS

ASAPA: Association of South African Professional Archaeologists		
BGG Burial Ground and Graves		
BIA: Basic Impact Assessment		
CFPs: Chance Find Procedures		
CMP: Conservation Management Plan		
CRR: Comments and Response Report		
CRM: Cultural Resource Management		
DEA: Department of Environmental Affairs		
EA: Environmental Authorisation		
EAP: Environmental Assessment Practitioner		
ECO: Environmental Control Officer		
EIA: Environmental Impact Assessment*		
EIA: Early Iron Age*		
EIA Practitioner: Environmental Impact Assessment Practitioner		
EMPr: Environmental Management Programme		
ESA: Early Stone Age		
ESIA: Environmental and Social Impact Assessment		
GIS Geographical Information System		
GPS: Global Positioning System		
GRP Grave Relocation Plan		
HIA: Heritage Impact Assessment		
LIA: Late Iron Age		
LSA: Late Stone Age		
MEC: Member of the Executive Council		
MIA: Middle Iron Age		
MPRDA: Mineral and Petroleum Resources Development Act, 2002 (Act No. 28 of 2002)		
MSA: Middle Stone Age		
NEMA National Environmental Management Act, 1998 (Act No. 107 of 1998)		
NHRA National Heritage Resources Act, 1999 (Act No. 25 of 1999)		
NID Notification of Intent to Develop		
NoK Next-of-Kin		
PRHA: Provincial Heritage Resource Agency		
SADC: Southern African Development Community		
SAHRA: South African Heritage Resources Agency		

^{*}Although EIA refers to both Environmental Impact Assessment and the Early Iron Age both are internationally accepted abbreviations and must be read and interpreted in the context it is used.

GLOSSARY

Archaeological site (remains of human activity over 100 years old) Early Stone Age (~ 2.6 million to 250 000 years ago)

Middle Stone Age (~ 250 000 to 40-25 000 years ago)

Later Stone Age (~ 40-25 000, to recently, 100 years ago)

The Iron Age (~ AD 400 to 1840)

Historic (~ AD 1840 to 1950)

Historic building (over 60 years old)



1 World

Postal Address: P.O Box 2311, Westville, 3630 Tel: 031 262 8327 Fax: 086 726 3619

1 Introduction and Terms of Reference

Beyond Heritage was appointed to conduct a HIA for the 2km line deviation for an existing 11kV powerline project known as the Holsdam Barkley River Farmers 11kV powerline (Figure 1 to 3). The aim of the study is to survey the proposed development footprint to identify cultural heritage sites, document, and assess their importance within local, provincial and national context. It serves to assess the impact of the proposed project on non-renewable heritage resources, and to submit appropriate recommendations with regard to the responsible cultural resources management measures that might be required to assist the developer in managing the discovered heritage resources in a responsible manner. It is also conducted to protect, preserve and develop such resources within the framework provided by the National Heritage Resources Act of 1999 (Act No 25 of 1999). The report outlines the approach and methodology utilized before and

during the survey, which includes Phase 1, review of relevant literature; Phase 2, the physical surveying of

the area on foot and by vehicle; Phase 3, reporting the outcome of the study.

During the survey, low-density Stone Age scatters were recorded. General site conditions and features on sites were recorded by means of photographs, GPS locations and site descriptions. Possible impacts were identified and mitigation measures are proposed in the following report. SAHRA as a commenting authority under section 38(8) of the National Heritage Resources Act, 1999 (Act No. 25 of 1999) require all environmental documents to be submitted to SAHRA for commenting. Upon submission to SAHRA the project will be automatically given a case number as reference.

1.1 Terms of Reference

Field study

Conduct a field study to: (a) locate, identify, record, photograph and describe sites of archaeological, historical or cultural interest; b) record GPS points of sites/areas identified as significant areas; c) determine the levels of significance of the various types of heritage resources affected by the proposed development.

Reporting

Report on the identification of anticipated and cumulative impacts the operational units of the proposed project activity may have on the identified heritage resources for all 3 phases of the project; i.e., construction, operation and decommissioning phases. Consider alternatives, should any significant sites be impacted adversely by the proposed project. Ensure that all studies and results comply with the relevant legislation, SAHRA minimum standards and the code of ethics and guidelines of ASAPA.

To assist the developer in managing the discovered heritage resources in a responsible manner, and to protect, preserve, and develop them within the framework provided by the National Heritage Resources Act of 1999 (Act No 25 of 1999).



1 world

Postal Address: P.O Box 2311, Westville, 3630 Tel: 031 262 8327 Fax: 086 726 3619

1.2 Project Description

Eskom has applied for a proposed 11kv powerline to be constructed close to Kimberley in the Northern Cape Province. Project components and the location is outlined under Table 2 and 3.

Table 2: Project Description

Property Details	TBC
Magisterial District	Sol Plaatje Local Municipality
Central co-ordinate of the development	28°39'21.21"S and 24°38'55.73"E
Topographic Map Number	2824DA

Table 3: Infrastructure and project activities

Type of development	Powerline
Size of development	2 km
Project Components	The project comprises a 11 kV powerline

1.3 Alternatives

The proposed powerline is situated in an area that does not allow for alternatives due to the large amounts of water that have accumulated in the area. The selected route was chosen because it was the most feasible as it is on high ground, away from potential submerging. It was also important to select a route that will not traverse further into greenfield areas minimising potential impacts by the project. Due to environmental constraints no feasible alternatives are available, the extent of the area assessed however allows for micro siting of pylons to minimise impacts to heritage resources.

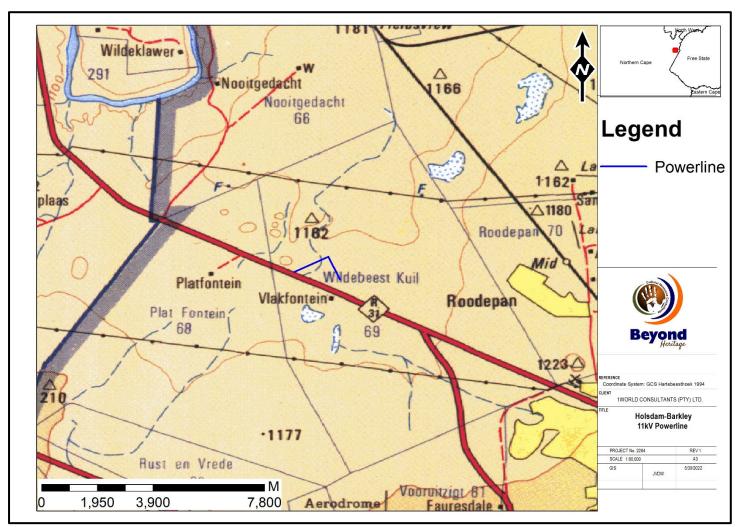


Figure 1: Regional setting (1: 250 000 topographical map) of the project.

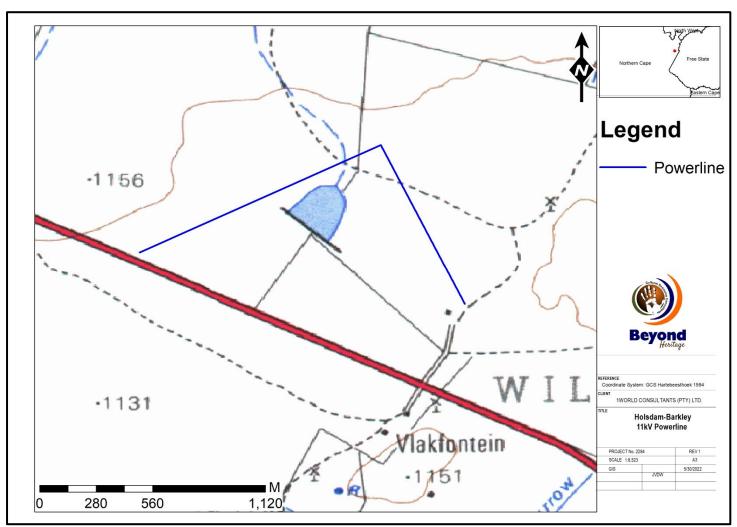


Figure 2: Local Setting (1: 50 000 topographical map) of the project.

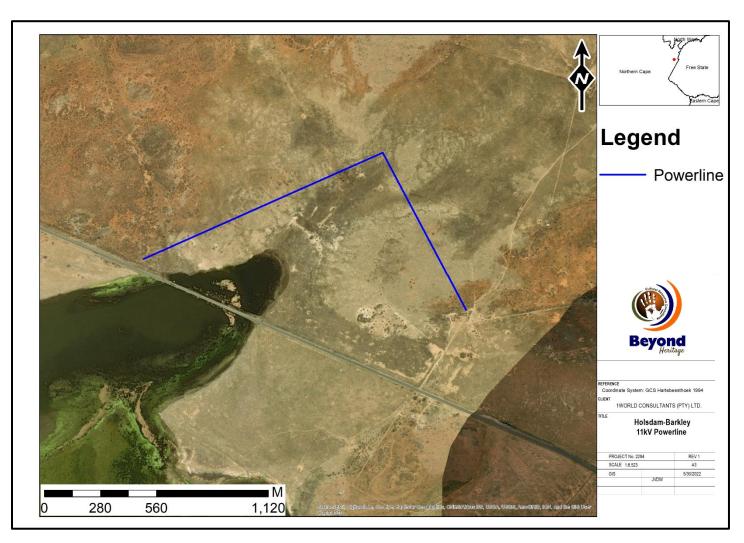


Figure 3: Aerial image of the development footprint.



Postal Address: P.O Box 2311, Westville, 3630

Tel: 031 262 8327 Fax: 086 726 3619

2 Legislative Requirements

The HIA, as a specialist sub-section of the EIA, is required under the following legislation:

- National Heritage Resources Act (NHRA), Act No. 25 of 1999)
- National Environmental Management Act (NEMA), Act No. 107 of 1998 Section 23(2)(b)
- Mineral and Petroleum Resources Development Act (MPRDA), Act No. 28 of 2002 Section 39(3)(b)(iii)

A Phase 1 HIA is a pre-requisite for development in South Africa as prescribed by SAHRA and stipulated by legislation. The overall purpose of heritage specialist input is to:

- Identify any heritage resources, which may be affected;
- Assess the nature and degree of significance of such resources;
- Establish heritage informants/constraints to guide the development process through establishing thresholds of impact significance;
- Assess the negative and positive impact of the development on these resources; and
- Make recommendations for the appropriate heritage management of these impacts.

The HIA should be submitted to the PHRA if established in the province or to SAHRA. SAHRA will ultimately be responsible for the evaluation of Phase 1 HIA reports upon which review comments will be issued. 'Best practice' requires Phase 1 HIA reports and additional development information to be submitted in duplicate to SAHRA after completion of the study. SAHRA accepts Phase 1 HIA reports authored by professional archaeologists, accredited with ASAPA or with a proven ability to do archaeological work.

Minimum accreditation requirements include an Honours degree in archaeology or related discipline and 3 years post-university CRM experience (field supervisor level). Minimum standards for reports, site documentation and descriptions are set by ASAPA in collaboration with SAHRA. ASAPA is based in South Africa, representing professional archaeology in the SADC region. ASAPA is primarily involved in the overseeing of ethical practice and standards regarding the archaeological profession. Membership is based on proposal and secondment by other professional members.

Phase 1 HIA's are primarily concerned with the location and identification of heritage sites situated within a proposed development area. Identified sites should be assessed according to their significance. Relevant conservation or Phase 2 mitigation recommendations should be made. Recommendations are subject to evaluation by SAHRA.

Conservation or Phase 2 mitigation recommendations, as approved by SAHRA, are to be used as guidelines in the developer's decision-making process.

Phase 2 archaeological projects are primarily based on salvage/mitigation excavations preceding development destruction or impact on a site. Phase 2 excavations can only be conducted with a permit, issued by SAHRA to the appointed archaeologist. Permit conditions are prescribed by SAHRA and includes (as minimum requirements) reporting back strategies to SAHRA and deposition of excavated material at an accredited repository.

In the event of a site conservation option being preferred by the developer, a site management plan, prepared by a professional archaeologist and approved by SAHRA, will suffice as minimum requirement.

After mitigation of a site, a destruction permit must be applied for with SAHRA by the applicant before development may proceed.





Postal Address: P.O Box 2311, Westville, 3630 Tel: 031 262 8327

Fax: 086 726 3619

Human remains older than 60 years are protected by the National Heritage Resources Act, with reference to Section 36. Graves older than 60 years, but younger than 100 years fall under Section 36 of Act 25 of 1999 (National Heritage Resources Act), as well as the Human Tissues Act (Act 65 of 1983) and are the jurisdiction of SAHRA. The procedure for Consultation Regarding Burial Grounds and Graves (Section 36[5]) of Act 25 of 1999) is applicable to graves older than 60 years that are situated outside a formal cemetery administrated by a local authority. Graves in this age category, located inside a formal cemetery administrated by a local authority, require the same authorisation as set out for graves younger than 60 years, in addition to SAHRA authorisation. If the grave is not situated inside a formal cemetery, but is to be relocated to one, permission from the local authority is required and all regulations, laws and by-laws, set by the cemetery authority, must be adhered to.

Human remains that are less than 60 years old are protected under Section 2(1) of the Removal of Graves and Dead Bodies Ordinance (Ordinance No. 7 of 1925), as well as the Human Tissues Act (Act 65 of 1983) and are the jurisdiction of the National Department of Health and the relevant Provincial Department of Health and must be submitted for final approval to the office of the relevant Provincial Premier. This function is usually delegated to the Provincial MEC for Local Government and Planning; or in some cases, the MEC for Housing and Welfare. Authorisation for exhumation and reinternment must also be obtained from the relevant local or regional council where the grave is situated, as well as the relevant local or regional council to where the grave is being relocated. All local and regional provisions, laws and by-laws must also be adhered to. To handle and transport human remains, the institution conducting the relocation should be authorised under Section 24 of Act 65 of 1983 (Human Tissues Act).



Postal Address: P.O Box 2311, Westville, 3630 Tel: 031 262 8327

Fax: 086 726 3619

3 METHODOLOGY

3.1 Literature Review

A brief survey of available literature was conducted to extract data and information on the area in question to provide general heritage context into which the development would be set. This literature search included published material, unpublished commercial reports and online material, including reports sourced from the South African Heritage Resources Information System (SAHRIS).

3.2 Genealogical Society and Google Earth Monuments

Google Earth and 1:50 000 maps of the area were utilised to identify possible places where sites of heritage significance might be located; these locations were marked and visited during the fieldwork phase. The database of the Genealogical Society was consulted to collect data on any known graves in the area.

3.3 Public Consultation and Stakeholder Engagement:

No public consultation was conducted by the author of this report.

3.4 Site Investigation

The aim of the site visit was to:

- a) survey the proposed project area to locate, identify, record, photograph and describe sites of archaeological, historical or cultural interest;
- b) record GPS points of sites/areas identified as significant areas;
- c) determine the levels of significance of the various types of heritage resources recorded in the project area.

Table 4: Site Investigation Details

	Site Investigation
Date	12 May 2022
Season	Autumn – The land is fallow, and the grass cover is dense and slightly hindered archaeological visibility. The project area was however sufficiently covered to understand the heritage character of the area. (Figure 4).



1world

Environmental & Engineering Consultants

Postal Address: P.O Box 2311, Westville, 3630
Tel: 031 262 8327

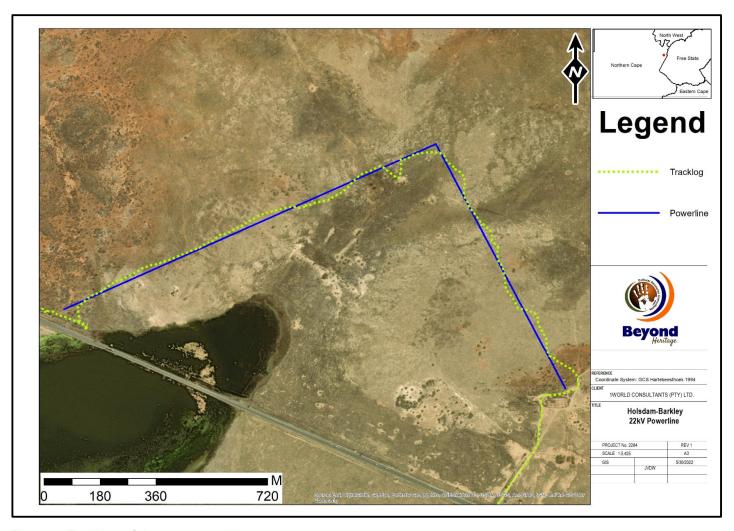


Figure 4: Tracklog of the survey path in green.



1 World

Postal Address: P.O Box 2311, Westville, 3630

Tel: 031 262 8327 Fax: 086 726 3619

3.5 Impact Assessment Methodology

The criteria below are used to establish the impact rating on sites:

- The nature, which shall include a description of what causes the effect, what will be affected and how
 it will be affected.
- The **extent**, wherein it will be indicated whether the impact will be local (limited to the immediate area or site of development) or regional, and a value between 1 and 5 will be assigned as appropriate (with 1 being low and 5 being high):
- The **duration**, wherein it will be indicated whether:
 - * the lifetime of the impact will be of a very short duration (0-1 years), assigned a score of 1;
 - * the lifetime of the impact will be of a short duration (2-5 years), assigned a score of 2;
 - medium-term (5-15 years), assigned a score of 3;
 - * long term (> 15 years), assigned a score of 4; or
 - * permanent, assigned a score of 5;
 - The **magnitude**, quantified on a scale from 0-10 where; 0 is small and will have no effect on the environment, 2 is minor and will not result in an impact on processes, 4 is low and will cause a slight impact on processes, 6 is moderate and will result in processes continuing but in a modified way, 8 is high (processes are altered to the extent that they temporarily cease), and 10 is very high and results in complete destruction of patterns and permanent cessation of processes.
 - The **probability of occurrence**, which shall describe the likelihood of the impact actually occurring. Probability will be estimated on a scale of 1-5 where; 1 is very improbable (probably will not happen), 2 is improbable (some possibility, but low likelihood), 3 is probable (distinct possibility), 4 is highly probable (most likely) and 5 is definite (impact will occur regardless of any prevention measures).
 - The **significance**, which shall be determined through a synthesis of the characteristics described above and can be assessed as low, medium or high; and
 - the status, which will be described as either positive, negative or neutral.
 - the degree to which the impact can be reversed.
 - the degree to which the impact may cause irreplaceable loss of resources.
 - the degree to which the impact can be mitigated.

The **significance** is calculated by combining the criteria in the following formula:

S=(E+D+M)P

S = Significance weighting

E = Extent

D = Duration

M = Magnitude

P = Probability

The **significance weightings** for each potential impact are as follows:

- < 30 points: Low (i.e., where this impact would not have a direct influence on the decision to develop in the area),
- 30-60 points: Medium (i.e., where the impact could influence the decision to develop in the area unless it is effectively mitigated),
- 60 points: High (i.e., where the impact must have an influence on the decision process to develop in the area).



1 World

Postal Address: P.O Box 2311, Westville, 3630 Tel: 031 262 8327 Fax: 086 726 3619

3.6 Site Significance and Field Rating

Section 3 of the NHRA distinguishes nine criteria for places and objects to qualify as 'part of the national estate' if they have cultural significance or other special value. These criteria are:

- Its importance in/to the community, or pattern of South Africa's history;
- Its possession of uncommon, rare or endangered aspects of South Africa's natural or cultural heritage;
- Its potential to yield information that will contribute to an understanding of South Africa's natural or cultural heritage;
- Its importance in demonstrating the principal characteristics of a particular class of South Africa's natural or cultural places or objects;
- Its importance in exhibiting particular aesthetic characteristics valued by a community or cultural group;
- Its importance in demonstrating a high degree of creative or technical achievement at a particular period;
- Its strong or special association with a particular community or cultural group for social, cultural or spiritual reasons;
- Its strong or special association with the life or work of a person, group or organisation of importance in the history of South Africa;
- Sites of significance relating to the history of slavery in South Africa.

•

The presence and distribution of heritage resources define a 'heritage landscape'. In this landscape, every site is relevant. In addition, because heritage resources are non-renewable, heritage surveys need to investigate an entire project area, or a representative sample, depending on the nature of the project. In the case of the proposed project the local extent of its impact necessitates a representative sample and only the footprint of the areas demarcated for development were surveyed. In all initial investigations, however, the specialists are responsible only for the identification of resources visible on the surface. This section describes the evaluation criteria used for determining the significance of archaeological and heritage sites. The following criteria were used to establish site significance with cognisance of Section 3 of the NHRA:

- The unique nature of a site;
- The integrity of the archaeological/cultural heritage deposits;
- The wider historic, archaeological and geographic context of the site;
- The location of the site in relation to other similar sites or features;
- The depth of the archaeological deposit (when it can be determined/is known);
- The preservation condition of the sites; and
- Potential to answer present research questions.

In addition to this criteria field ratings prescribed by SAHRA (2006), and acknowledged by ASAPA for the SADC region, were used for the purpose of this report (Table 5). The recommendations for each site should be read in conjunction with section 10 of this report.



1 World

Postal Address: P.O Box 2311, Westville, 3630

Tel: 031 262 8327 Fax: 086 726 3619

Table 5. Heritage significance and field ratings

FIELD RATING	GRADE	SIGNIFICANCE	RECOMMENDED		
			MITIGATION		
National Significance (NS)	Grade 1	-	Conservation; national site		
			nomination		
Provincial Significance (PS)	Grade 2	-	Conservation; provincial site		
			nomination		
Local Significance (LS)	Grade 3A	High significance	Conservation; mitigation not		
			advised		
Local Significance (LS)	Grade 3B	High significance	Mitigation (part of site should		
			be retained)		
Generally Protected A (GP.	-	High/medium	Mitigation before destruction		
A)		significance			
Generally Protected B (GP.	-	Medium significance	Recording before destruction		
B)					
Generally Protected C (GP.C)	-	Low significance	Destruction		

3.7 Limitations and Constraints of the study

The authors acknowledge that the brief literature review is not exhaustive on the literature of the area. Due to the nature of heritage resources and pedestrian surveys, the possibility exists that some features or artefacts may not have been discovered/recorded and the possible occurrence of graves and other cultural material cannot be excluded. Similarly, the depth of cultural deposits and the extent of heritage sites cannot be accurately determined due its subsurface nature. This report only deals with the footprint area of the proposed development and consisted of non-intrusive surface surveys. This study did not assess the impact on medicinal plants and intangible heritage as it is assumed that these components would have been highlighted through the public consultation process if relevant. It is possible that new information could come to light in future, which might change the results of this Impact Assessment.

4 Description of Socio-Economic Environment

According to Census 2011, Sol Plaatje Local Municipality has the largest population (248 041) in the municipal district. The black African population constitutes 151 919, followed by the coloured population with 67 293. The people are diverse and speak an array of languages, including Afrikaans (110 535), English (19 636), Setswana (81 156) and Xhosa (13 574). There are 94 males for every 100 females in the municipality, and 66,2% of the population is aged between 15 and 64 years. In 2011, 28,8% of the population had matric, while 7% of the population had no schooling.

The economic activities consist of retailers and industries, as well as mining and farming. Agricultural land is mostly used for game, sheep and cattle farming, and cash crops such as lucerne, grapes, cotton and soybeans. Mining is still an integral part of the economy. The municipality has an employable population of 63 049 people and a total of 64 250 people that are not economically active in the local municipality. The unemployment rate stands at 31,9% with the youth unemployment rate standing at 41,7%.



Postal Address: P.O Box 2311, Westville, 3630 Tel: 031 262 8327

Fax: 086 726 3619

Results of Public Consultation and Stakeholder Engagement:

5.1.1 Stakeholder Identification

No stakeholder engagement was conducted as part of this HIA. The author consulted with Dr David Morris Head of Archaeology at McGregor Museum and Extraordinary Professor at Sol Plaatje University, Kimberley on 7 June 2022 (personal communication) on whether the proposed powerline will have an impact on the Wildebeeskuil site and surrounding heritage sites. Dr Morris confirmed that another heritage sensitive area (koppie with engravings) is located approximately 1,4 km to the northeast of the proposed project and the project will not affect these resources.

Literature / Background Study:

6.1 Literature Review (SAHRIS)

The area under investigation was not previously covered by heritage surveys and few HIA's was conducted in the immediate area. Studies conducted in the general area that were consulted is listed in Table 6.

Table 6. Studies conducted in the greater area.

Author	Year	Project	Findings
Rossouw, L	2006	A Preliminary Evaluation of Archaeological and	The study indicated that
		Palaeontological Impact regarding the Application for	the area is
		Prospecting Rights on the Farms Doornfontein 12, Grasbult	archaeologically rich
		5, Schoolplaats 3, Schoolplaats Annex 4 and Pontdrift 2 in	and paleontologically
		Warrenton, Northern Cape	sensitive, but no sites
			were recorded.
Dreyer, C.	2008	First Phase Archaeological and Cultural Heritage	No sites
		Investigation of The Proposed Hlangana Groot Rivier Estate,	
		Boshof, Free State	
Morris, D.	2010	Archaeological Impact Assessment on Windsorton Erf 1,	A cemetery outside of
		Northern Cape (Mahatalle)	the study area.
Fourie, W.	2012	Mainstream Renewable Power South Africa Concentrated	Stone Age findspots.
		Solar Power EIA – Droogfontein 3 Heritage Impact	
		Assessment	
Van der Walt,	2012	Archaeological Impact Assessment	No Sites
J.		For the proposed Murgenzon PV 2 Solar Solar Energy	
		Facility on the farm Morgenzon No 35, Northern Cape	
		Province	
Van	2014	A report on a heritage impact assessment for the proposed	Historical mining site
Vollenhoven,		Eskom Kimberley strengthening phase 4 project between	
A. C.		the boundary and Ulco substations in the Northern Cape	
		Province	
Tomose, N.G.	2016	Heritage Impact Assessment for Proposed Construction of a	Isolated MSA sites
		15,5km single-circuit BPBH and KDLO Interconnector 22kV	
		powerline near Boshof	
Van	2018	A Report on An Archaeological Impact Assessment for Two	No sites
Vollenhoven,		Proposed 22 Kv Power Lines Close to Christiana, North	
A.C.		West Province	
Van der Walt,	2022	Heritage Impact Assessment for the development of a new	No sites
J.		piggery on the Remainder of farm De Hoop 65, east of	
		Barkley West, Frances Baard District, Northern Cape.	

Genealogical Society and Google Earth Monuments 6.2

No known grave sites are indicated in the study area.



1 World

Postal Address: P.O Box 2311, Westville, 3630 Tel: 031 262 8327

Fax: 086 726 3619

6.3 Background to the general area

Southern African archaeology is broadly divided into the Early, Middle and Later Stone Ages; Early, Middle and Later Iron Ages; and Historical or Colonial Periods.

6.3.1 Stone Age

South Africa has a long and complex Stone Age sequence of more than 2 million years. The broad sequence includes the Later Stone Age, the Middle Stone Age and the Earlier Stone Age. Each of these phases contain sub-phases or industrial complexes, and within these we can expect regional variation regarding characteristics and time ranges. The three main phases can be divided as follows;

- * Later Stone Age; associated with Khoi and San societies and their immediate predecessors. Recently to ~30 thousand years ago
- * Middle Stone Age; associated with Homo sapiens and archaic modern humans. 30-300 thousand years ago.
- * Earlier Stone Age (ESA); associated with early Homo groups such as Homo habilis and Homo erectus. 400 000-> 2 million years ago.

Since there are no caves in the study area, no LSA or MSA sites of high significance is expected, although isolated finds or background scatter (Orton 2016) can occur anywhere on the landscape. Of importance to the Project area is the occurrence of significant ESA sites located in the Vaal River gravel terraces to the west of the Project area, including Canteen Kopje, Pniel 1 and 6, Power's Site, Riverview Estate and Rietputs 15 (Chazan et al (2013) and Beaumont and Morris (1990)). The study area is located in close proximity to the rock engraving site of Wildebeeskuil, containing more than 200 images and many further pecked or rubbed markings are spread over a small hill

6.3.2 The Iron Age

The Iron Age as a whole represents the spread of Bantu speaking people and includes both the pre-Historic and Historic periods. It can be divided into three distinct periods:

- The Early Iron Age: Most of the first millennium AD.
- The Middle Iron Age: 10th to 13th centuries AD
- The Late Iron Age: 14th century to colonial period.

No Sites dating to the Early or Middle Iron Age have been recorded or is expected for the study area. The same goes for the Later Iron Age period where the study area is situated outside the southern periphery of distribution of Late Iron Age stone walled settlements in the greater area.

6.3.3 Anglo-Boer War

The Anglo-Boer War, which took place between 1899 and 1902 in South Africa, was one of the most turbulent times in South Africa's history. Even before the outbreak of war in October 1899 British politicians, including Sir Alfred Milner and Mr. Chamberlain, had declared that should Britain's differences with the Z.A.R. result in violence, it would mean the end of republican independence. This decision was not immediately publicized, and subsequently republican leaders based their assessment of British intentions on the more moderate public utterances of British leaders. Consequently, in March 1900, they asked Lord Salisbury to agree to peace on the basis of the status quo ante bellum. Salisbury's reply was; however, a clear statement of British war aims. (Du Preez 1977)



Postal Address: P.O Box 2311, Westville, 3630 Tel: 031 262 8327

Fax: 086 726 3619

Cultural Landscape 6.4

Historical land use and the cultural landscape are linked since the cultural landscape is shaped to some extent by the history of the area. The general area is associated with agriculture and mining developments with widespread Stone Age occurrences.

7 **Description of the Physical Environment**

The farm is situated within the Kimberley Thornveld vegetation type, with a conservation status of "Least Threatened" (Mucina & Rutherford, 2006). The project area is currently fallow but was used for grazing in the past, with fences, water reservoirs and a few dirt tracks that bisect the area. An existing powerline is found to the south and the east of the project area and the site is marked by shallow soils with a calcrete substrata. General site conditions are indicated in Figures 5 to 8.



Figure 5: Existing powerline in the southern section of the study area.



Figure 6: Shallow soils with a calcrete substrata that is regularly visible characterizes the study area



Figure 7: Existing powerline infrastructure in the study area.



Figure 8: Existing powerlines, dirt tracks and fences are the only infrastructure in the study area.



1worlo

Postal Address: P.O Box 2311, Westville, 3630 Tel: 031 262 8327

Fax: 086 726 3619

Findings of the Survey

It is important to note that only the proposed alignment was surveyed over one day by a professional archaeologist. The environment in which the proposed powerline is located is fallow and was used for grazing in the past. A very sparse distribution of Stone Age artefacts, referred to as background scatter (Orton 2016) were recorded as observations. Raw material is mostly on quartzite comprising Middle Stone Age or Fauresmith artefacts. No densities were observed, and all artefacts occur as isolated finds. One artefact that is typologically characteristic (small hand axe) of the Fauresmith were recorded at 24.652183 -28.661318. The artefacts are scattered too sparsely to be of significance apart from mentioning them in this report and no further mitigation is required. The observation has a heritage field rating of GP C. The proposed powerline is located at its closest point, approximately 500 m (from the closest point of the powerline) from the graded Wildebeeskuil Rock Art site. The site distribution and finds are illustrated in Figure 9 and 10.

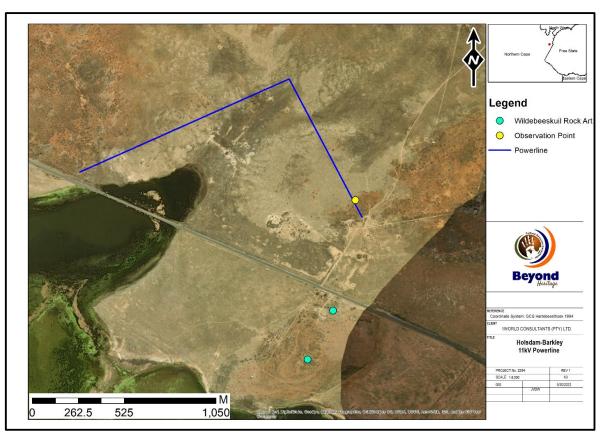


Figure 9: Recorded features in relation to the project.



Environmental & Engineering Consultants
Postal Address: P.O Box 2311, Westville, 3630
Tel: 031 262 8327
Fax: 086 726 3619



Figure 10: Fauresmith hand axe.

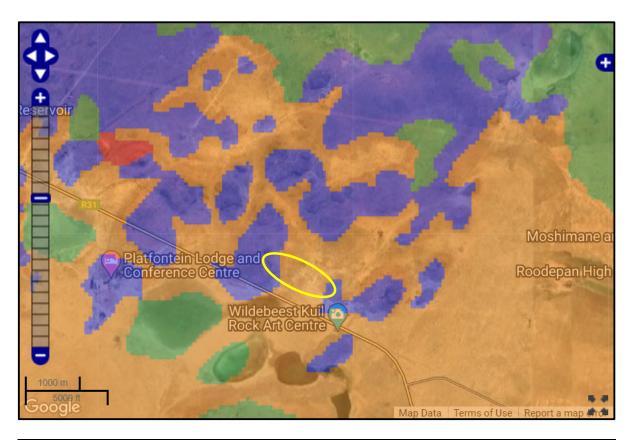


1 World

Postal Address: P.O Box 2311, Westville, 3630 Tel: 031 262 8327 Fax: 086 726 3619

8.1 Paleontological Heritage

Based on the SAHRA Paleontological map the study area is of low to high sensitivity (Figure 11). This aspect is addressed by the EAP.



Colour	Sensitivity	Required Action		
RED	VERY HIGH	Field assessment and protocol for finds is required		
ORANGE/YELLOW	HIGH	Desktop study is required and based on the outcome of the desktop study, a field assessment is likely		
GREEN	MODERATE	Desktop study is required		
BLUE	LOW	No palaeontological studies are required however a protocol for finds is required		
GREY	INSIGNIFICANT/ZERO	No palaeontological studies are required		
WHITE/CLEAR UNKNOWN		These areas will require a minimum of a desktop study. As more information comes to light, SAHRA will continue to populate the map		

Figure 11: Paleontological sensitivity of the approximate study area as indicated on the SAHRA Palaeontological sensitivity map.



1 World

Postal Address: P.O Box 2311, Westville, 3630

Tel: 031 262 8327 Fax: 086 726 3619

9 Visual Impact

A Visual Impact Assessment (VIA) was conducted in October 2022. The study shows that the modelled visual impact is predominantly very low and ranges from very low to moderate. A viewshed analysis was completed, as part of the VIA, wherein it was found that at a distance of more than 2 000m the poles will not likely be visible. The results are shown in Figure 12 below.

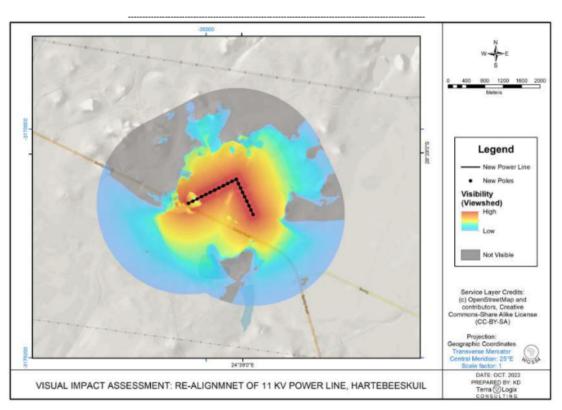


Figure 12: Visibility (Viewshed)

The VIA assessed two options:

Option 01: Construct new poles, leaving old poles standing, and/or

Option 02: Construct new poles, removing the old poles

A visual comparison was completed and the results for the abovementioned options are summarised in the table below.

Table 7: Visual comparison of options

	Not visible /	Visual Impact Score (ha)						
Option	by removal of old poles	Very Low	Low	Moderate	High	Very High		
1	550.63	972.88	397.85	65.69	0	0		
2	1016.66	761.76	207.42	1.21	0	0		



1 world

Postal Address: P.O Box 2311, Westville, 3630 Tel: 031 262 8327

Fax: 086 726 3619

The results proved that in terms of a visual impact, it would be advisable to remove the old poles as opposed to leaving them standing. This would be beneficial in terms of the heritage site.

10 Potential Impact

The isolated Stone Age artefacts are of low significance and powerlines have a relatively small impact on heritage features due to the small footprint of the pylons as shown by Sampson (1985). Therefore, the project is expected to have a low impact on heritage resources.

Any additional impacts to subsurface heritage resources can be successfully mitigated by implementing a chance find procedure. Mitigation measures as recommended in this report should be implemented during all phases of the project. Impacts of the project on heritage resources is expected to be low with the implementation of the mitigation measures in this report during all phases of the development (Table 7).

10.1.1 Pre-Construction phase

It is assumed that the pre-construction phase involves the removal of topsoil and vegetation as well as the establishment of infrastructure. These activities can have a negative and irreversible impact on heritage features if any occur. Impacts include destruction or partial destruction of non-renewable heritage resources.

10.1.2 Construction Phase

During this phase, the impacts and effects are similar in nature but more extensive than the pre-construction phase. Potential impacts include destruction or partial destruction of non-renewable heritage resources.

10.1.3 Operation Phase

No impacts are expected during this phase.



1 World

Postal Address: P.O Box 2311, Westville, 3630

Tel: 031 262 8327 Fax: 086 726 3619

10.1.4 Impact Assessment for the Project

Table 8. Impact assessment of the proposed project on heritage resources.

Nature: During the construction phase activities resulting in disturbance of surfaces and/or sub-surfaces may destroy, damage, alter, or remove from its original position archaeological and paleontological material or objects.

	Without mitigation	With mitigation (Preservation/ excavation of site)	
Extent	Local (2)	Local (2)	
Duration	Permanent (5)	Permanent (5)	
Magnitude	Minor (2)	Minor (2)	
Probability	Probable (3)	Improbable (2)	
Significance	27 (Low)	18 (Low)	
Status (positive or negative)	Negative	Negative	
Reversibility	Not reversible	Not reversible	
Irreplaceable loss of resources?	Yes	Yes	
Can impacts be mitigated?	NA	NA	

Mitigation:

- · Implementation of a chance find procedure for the project.
- Monitoring of the project during construction.

Cumulative impacts:

The proposed project will have a low cumulative impact since these sites will not be directly impacted and due to the disturbed nature of the surrounding area the impact area is considered to be of low heritage potential.

Residual Impacts:

Although surface sites can be avoided or mitigated, there is a chance that completely buried sites would still be impacted on, but this cannot be quantified.

11 Conclusion and recommendations

Important Early Stone Age sites are located in the Vaal River gravel terraces to the north of the Project area, including Canteen Kopje, Pniel 1 and 6 but no gravels were noted in the study area and no ESA artefacts recorded. A very sparse distribution of Stone Age artefacts, referred to as background scatter (Orton 2016) were recorded as observations. Raw material is mostly on quartzite comprising Middle Stone Age or Fauresmith artefacts. No densities were observed, and all artefacts occur as isolated finds. The artefacts are scattered too sparsely to be of significance apart from mentioning them in this report and no further mitigation is required. The study area is in proximity (about 500m from the closest point of the powerline) to the Wildebeeskuil Rock Art site but is separated from the site by a provincial road and two existing powerlines. The project is in line with existing powerline infrastructure in the area and will not alter the associated cultural landscape.

According to the SAHRA Paleontological sensitivity map the study area is of moderate paleontological significance, and this aspect is addressed by the EAP.

The impact of the proposed project on heritage resources is low and it is recommended that the proposed project can commence on the condition that the following recommendations (Section 10.1) are implemented and based on approval from SAHRA:



1 World

Postal Address: P.O Box 2311, Westville, 3630 Tel: 031 262 8327 Fax: 086 726 3619

11.1 Recommendations for condition of authorisation

The following recommendations apply, and the project may only proceed based on approval from SAHRA:

Recommendations:

- Implementation of a Chance Find Procedure for the project.
- Monitoring of the project during construction.

11.2 Chance Find Procedures

11.2.1 Heritage Resources

The possibility of the occurrence of subsurface finds cannot be excluded. Therefore, if during construction any possible finds such as stone tool scatters, artefacts or bone and fossil remains are made, the operations must be stopped, and a qualified archaeologist must be contacted for an assessment of the find and therefor chance find procedures should be put in place as part of the EMP. A short summary of chance find procedures is discussed below.

This procedure applies to the developer's permanent employees, its subsidiaries, contractors and subcontractors, and service providers. The aim of this procedure is to establish monitoring and reporting procedures to ensure compliance with this policy and its associated procedures. Construction crews must be properly inducted to ensure they are fully aware of the procedures regarding chance finds as discussed below.

- If during the pre-construction phase, construction, operations or closure phases of this project, any
 person employed by the developer, one of its subsidiaries, contractors and subcontractors, or
 service provider, finds any artefact of cultural significance or heritage site, this person must cease
 work at the site of the find and report this find to their immediate supervisor, and through their
 supervisor to the senior on-site manager.
- It is the responsibility of the senior on-site Manager to make an initial assessment of the extent of the find and confirm the extent of the work stoppage in that area.
- The senior on-site Manager will inform the EO of the chance find and its immediate impact on operations. The EO will then contact a professional archaeologist for an assessment of the finds who will notify the SAHRA.

11.3 Reasoned Opinion

The overall impact of the project with the correct implementation of the mitigation measures in this report is considered to be low and the project can commence with the implementation of the recommendations made in this report. The socio-economic benefits also outweigh the possible impacts of the development if the correct mitigation measures are implemented for the project.

11.4 Potential risk

Potential risks to the proposed project are the occurrence of intangible features and unrecorded cultural resources (of which graves are the highest risk). This can cause delays during construction, as well as additional costs involved in mitigation and possible layout changes.



Postal Address: P.O Box 2311, Westville, 3630

Tel: 031 262 8327 Fax: 086 726 3619

11.5 Monitoring Requirements

Ideally, site monitoring should be conducted by an experienced archaeologist or heritage specialist. Monitoring can be conducted by the Environmental Control Officers (ECO). The EO or other responsible persons should be trained along the following lines:

- Induction training: Responsible staff identified by the developer should attend a short course on heritage management and identification of heritage resources.
- Site monitoring and watching brief. As most heritage resources occur below surface, all earth-moving activities need to be routinely monitored in case of accidental discoveries. The greatest potential impacts are the initial soil removal and subsequent earthworks during construction. The EO should monitor all such activities daily. If any heritage resources are found, the chance finds procedure must be followed as outlined above.

Monitoring requirements for the project is outlined in Table 8.

Table 9. Heritage monitoring required for the project.

Heritage Monitoring						
Aspect	Area	Responsible for monitoring and measuring	Frequency	Proactive or reactive measurement	Method	
Clearing activities and construction	Entire project area	EO	Weekly (Pre construction and construction phase)	Proactively	If risks are manifested (accidental discovery of heritage resources) the chance find procedure should be implemented: Cease all works immediately; Report incident to the Sustainability Manager; Contact an archaeologist/ palaeontologist to inspect the site; Report incident to the competent authority; and Employ reasonable mitigation measures in accordance with the requirements of the relevant authorities. Only recommence operations once impacts have been mitigated.	



Environmental & Engineering Consultants

Postal Address: P.O Box 2311, Westville, 3630
Tel: 031 262 8327

Fax: 086 726 3619

11.6 Management Measures for the project.

Table 10. Heritage Management Plan for the project

Area	Mitigation measures	Phase	Timeframe	Responsible party for implementation	Target	Performance indicators (monitoring tool)
General project area	Implement chance find procedures in case possible heritage finds are uncovered	Pre- Construction and construction	Throughout the project	Applicant ECO	Ensure compliance with relevant legislation and recommendations from SAHRA under Section 35, 36 and 38 of NHRA	EO Checklist/Report



1 World

Postal Address: P.O Box 2311, Westville, 3630 Tel: 031 262 8327 Fax: 086 726 3619

11.7 Knowledge Gaps

Due to the often ephemeral nature of heritage resources and the limitations of a pedestrian survey, the possibility of discovery of heritage resources during the construction phase cannot be excluded. This limitation is successfully mitigated with the implementation of a chance find procedure.



1 World

Postal Address: P.O Box 2311, Westville, 3630 Tel: 031 262 8327 Fax: 086 726 3619

12 References

- Beaumont, P.B. and Morris, D. 1990. *Guide to the Archaeological Sites in the Northern Cape*. Kimberley: McGregor Museum.
- Chazan, M., Porat, N., Sumner, A. T. and Horwitz, L. K. 2013. "The use of OSL dating in
- unstructured sands: the archaeology and chronology of the Hutton Sands at Canteen Kopje (Northern Cape Province, South Africa)." *Archaeological and Anthropological Sciences* 5(4): 351–363.
- Dreyer, C. 2004. Archaeological and Historical Investigation of The Proposed Residential Area at Boshof, Free State. Unpublished report.
- Dreyer, C. 2008. First Phase Archaeological and Cultural Heritage Assessment of The Proposed Leisure Residential Developments at The Farms Serfonteinshoop 43, Napier 662 & Garvoch 367, Boshof, Free State. Unpublished report.
- Du Preez, S. J. 1977. Peace attempts during the Anglo Boer War until March 1901. Magister Artium thesis in History. Pretoria: University of Pretoria.
- Geskiedenisatlas van Suid-Afrika. Die vier noordelike provinsies. Edited by J. S. Bergh. 1999. Pretoria: J. L. van Schaik Uitgewers
- Huffman, T.N. 2007. Handbook to the Iron Age. The archaeology of pre-colonial farming societies in Southern Africa. Pietermaritzburg: University of KwaZulu-Natal Press.
- Mucina, L. & Rutherford, M.C. 2006. The vegetation map of South Africa, Lesotho and Swaziland. SANBI, Pretoria.
- Orton, J. 2016. Prehistoric cultural landscapes in South Africa: a typology and discussion. *South African Archaeological Bulletin* 71: 119-129.
- Pretorius, F. 2010. The A to Z of the Anglo-Boer War. Lanham, Md: Scarecrow Press.
- Readers Digest. 1992. Illustrated history of South Africa. The Real Story. Expanded second edition: completely updated. Cape Town: Readers Digest Association.
- Roberts, B. 1985. Kimberley: turbulent city. Cape Town: Philip.
- Ross, R. 2002. A concise history of South Africa. Cambridge: Cambridge University Press.
- SAHRA Report Mapping Project Version 1.0, 2009
- Van Jaarsveld, A. 2006. Hydra-Perseus And Beta-Perseus 765kv Transmission Power Lines Environmental Impact Assessment Impact on Cultural Heritage Resources. An Unpublished Report
- Van Schalkwyk, J.A. 2003. Mercury Perseus 400 Kv Transmission Line Cultural Heritage Resources. Unpublished Report.
- Van Wyk, A. J. 1982. 'n Kerkdorp op Grasbult : die geskiedenis van die Ned. Geref. Kerk Warrenton, 1882-1982. Stellenbosch: The author.