# **Phase 1 Cultural Heritage Impact Assessment:**

# THE DEVELOPMENT OF THE PROPOSED NAOS SOLAR PV PROJECT ONE NEAR VILIOENSKROON, FREE STATE PROVINCE

# Prepared for:

Environamics: Ms L de Lange

PO Box 6484, Baillie Park, 2526; Tel: 086 762 8336; E-mail: lisa@environamics.co.za

# Prepared by:

J A van Schalkwyk (D Litt et Phil),

- Heritage Consultant: ASAPA Registration No.: 164 Principal Investigator: Iron Age, Colonial Period, Industrial Heritage.
- Postal Address: 62 Coetzer Avenue, Monument Park, 0181; Tel: 076 790 6777; E-mail: jvschalkwyk@mweb.co.za

Report No: 2022/JvS/049

Status: Final
Date: August 2022
Revision No: Date: -

### Submission of the report:

It remains the responsibility of the client to submit the report to the South African Heritage Resources Agency (SAHRA) or relevant Provincial Heritage Resources Agency (PHRA) by means of the online SAHRIS System.















#### Copyright:

This report is intended solely for the use of the individual or entity to whom it is addressed or to whom it was meant to be addressed. It is provided solely for the purposes set out in it and may not, in whole or in part, be used for any other purpose or by a third party, without the author's prior written consent.

The copyright of all photographs used for background illustration purposes, unless otherwise indicated, is retained by the author of this report. This does not include photographs that resulted as a direct consequence of the project, which is available for use by the client, but only in relation to the current project.

# **Specialist competency:**

Johan A van Schalkwyk, D Litt et Phil, heritage consultant, has been working in the field of heritage management for more than 40 years. Originally based at the National Museum of Cultural History, Pretoria, he has actively done research in the fields of anthropology, archaeology, museology, tourism and impact assessment. This work was done in Limpopo Province, Gauteng, Mpumalanga, North West Province, Eastern Cape Province, Northern Cape Province, Botswana, Zimbabwe, Malawi, Lesotho and Swaziland. Based on this work, he has curated various exhibitions at different museums and has published more than 70 papers, most in scientifically accredited journals. During this period, he has done more than 2000 impact assessments (archaeological, anthropological, historical and social) for various government departments and developers. Projects include environmental management frameworks, roads, pipeline-, and power line developments, dams, mining, water purification works, historical landscapes, refuse dumps and urban developments.

J A van Schalkwyk Heritage Consultant August 2022

Behalkong k















#### **SPECIALIST DECLARATION**

I, J A van Schalkwyk, as the appointed independent specialist, in terms of the 2014 EIA Regulations (as amended), hereby declare that I:

- I act as the independent specialist in this application;
- I perform the work relating to the application in an objective manner, even if this results in views and findings that are not favourable to the applicant;
- regard the information contained in this report as it relates to my specialist input/study to be true and correct, and do not have and will not have any financial interest in the undertaking of the activity, other than remuneration for work performed in terms of the NEMA, the Environmental Impact Assessment Regulations, 2014 (as amended) and any specific environmental management Act.
- I declare that there are no circumstances that may compromise my objectivity in performing such work:
- I have expertise in conducting the specialist report relevant to this application, including knowledge
  of the Act, Regulations and any guidelines that have relevance to the proposed activity;
- I will comply with the Act, Regulations and all other applicable legislation;
- I have no, and will not engage in, conflicting interests in the undertaking of the activity;
- I have no vested interest in the proposed activity proceeding;
- I undertake to disclose to the applicant and the competent authority all material information in my possession that reasonably has or may have the potential of influencing any decision to be taken with respect to the application by the competent authority; and the objectivity of any report, plan or document to be prepared by myself for submission to the competent authority;
- I have ensured that information containing all relevant facts in respect of the specialist input/study was distributed or made available to interested and affected parties and the public and that participation by interested and affected parties was facilitated in such a manner that all interested and affected parties were provided with a reasonable opportunity to participate and to provide comments on the specialist input/study;
- I have ensured that the comments of all interested and affected parties on the specialist input/study were considered, recorded and submitted to the competent authority in respect of the application:
- all the particulars furnished by me in this specialist input/study are true and correct; and
- I realise that a false declaration is an offence in terms of regulation 48 and is punishable in terms of section 24F of the Act.

Signature of the specialist

Kehalknyk

J A van Schalkwyk August 2022

#### **EXECUTIVE SUMMARY**

# Phase 1 Cultural Heritage Impact Assessment: THE DEVELOPMENT OF THE PROPOSED NAOS SOLAR PV PROJECT ONE NEAR VILIOENSKROON, FREE STATE PROVINCE

*Environamics* was appointed to conduct the basic assessment process for the development of the proposed Naos Solar PV Project One on Portion 1 of the Farm Waterford No. 573, in the Fezile Dabi District Municipality, Free State Province.

The project entails the generation of electrical power through photovoltaic (PV) panels. The total footprint of the project will be up to 550 hectares, including supporting infrastructure on site. Connection to the National Grid will be by a 132kV power line with a 200 wide grid corridor.

In accordance with Section 38 of the NHRA, an independent heritage consultant was appointed by *Environamics* to conduct a cultural heritage assessment to determine if the development of the solar power plant, associated infrastructure and power line corridor would have an impact on any sites, features or objects of cultural heritage significance.

This report describes the methodology used, the limitations encountered, the heritage features that were identified and the recommendations and mitigation measures proposed relevant to this. The investigation consisted of a desktop study (archival sources, database survey, maps and aerial imagery) and a physical survey that also included the interviewing of relevant people. It should be noted that the implementation of the mitigation measures is subject to SAHRA/PHRA's approval.

The cultural landscape qualities of the region are made up of a pre-colonial element consisting of very limited Stone Age and Iron Age occupation, as well as a much later colonial (farmer) component, which also gave rise to an urban and industrial (mining) component.

#### **Identified sites**

No sites, features or objects of cultural significance were identified within the project area.

#### Impact assessment and proposed mitigation measures

Impact analysis of cultural heritage resources under threat of the proposed development, is based on the present understanding of the development:

• For the current study, as no sites, features or objects of cultural significance were identified, and therefore no mitigation measures are proposed.

#### <u>Cumulative assessment</u>

Heritage resources are sparsely distributed in the wider landscape with highly significant (Grade 1) sites being rare. Because of the low likelihood of finding further significant heritage resources in the area of the proposed development and the generally low density of sites in the wider landscape the overall impacts to heritage are expected to be of generally low significance before mitigation.

For the project area, the impacts to heritage sites are expected to be of medium significance. However, this can be ameliorated by implementing mitigation measures, include isolating sites, relocating sites (e.g. burials) and excavating or sampling any significant archaeological material found to occur within the project area. The chances of further such material being found, however, are considered to be negligible. After mitigation, the overall impact significance would therefore be low.

#### Legal requirements

The legal requirements related to heritage specifically are specified in Section 3 of this report.

- For this proposed project, the assessment has determined that no sites, features or objects of cultural heritage significance occur in the project area, therefore no permits are required from SAHRA or the PHRA.
- If heritage features are identified during construction, as stated in the management recommendation, these finds would have to be assessed by a specialist, after which a decision will be made regarding the application for relevant permits.

#### Reasoned opinion as to whether the proposed activity should be authorised:

• From a heritage point of view, it is recommended that the Proposed Project be allowed to continue on acceptance of the conditions proposed below.

#### Conditions for inclusion in the environmental authorisation:

- The Palaeontological Sensitivity Map (http://www.sahra.org.za/sahris/map/palaeo) indicate that the southern part of the project area has a very high sensitivity of fossil remains to be found and therefore a field assessment and protocol for finds is required.
- Should archaeological sites or graves be exposed during construction work, it must immediately be reported to a heritage practitioner so that an investigation and evaluation of the finds can be made. The appropriate steps to take are indicated in Section 9 of the report, as well as in the Management Plan: Burial Grounds and Graves, with reference to general heritage sites, in the Addendum, Section 13.5.

J A van Schalkwyk Heritage Consultant

Behalkmy k

August 2022

# **TECHNICAL SUMMARY**

Project description	
Description	Development of a solar power plant and associated infrastructure
Project name	Naos Solar PV Project One

Applicant	
Naos Solar PV Project One (Pty) Ltd	

Environmental assessment practitioner		
Ms L de Lange		
Environamics		

Property details						
Province	Free	Free State				
Magisterial district	Viljoe	nskroon				
Local Municipality	Moqhaka					
Topo-cadastral map	2626DD					
Farm name	Portion 1 of the Farm Waterford No. 573					
Closest town	Orkney					
Coordinates	Centre point (approximate)					
	No Latitude Longitude No Latitude Longitude					
	1 S 26,96019 E 26,86374					
	.kml 1	iles¹	Naos PV 1,2 and 3 - reconfigured.kmz			

Development criteria in terms of Section 38(1) of the NHR Act		
Construction of road, wall, power line, pipeline, canal or other linear form of development	Yes	
or barrier exceeding 300m in length		
Construction of bridge or similar structure exceeding 50m in length	No	
Development exceeding 5000 sq m	Yes	
Development involving three or more existing erven or subdivisions	No	
Development involving three or more erven or divisions that have been consolidated	No	
within past five years		
Rezoning of site exceeding 10 000 sq m	No	
Any other development category, public open space, squares, parks, recreation grounds	No	

Land use			
Previous land use	Grazing/Cultivation		
Current land use	Grazing/Cultivation		

 $^{1}$  Left click on the coloured icon to open the file in Google Earth, if installed on the computer. Alternatively, right click on the icon. In dialog box, select "Save Embedded File to Disk" and save to folder of choice.

٧

# TABLE OF CONTENTS

	Page
SPECIALIST DECLARATION	II
EXECUTIVE SUMMARY	III
TECHNICAL SUMMARY	V
COMPLIANCE WITH APPENDIX 6 OF THE 2014 EIA REGULATIONS (AS AMENDED)	X
1. INTRODUCTION	
2. LEGISLATIVE FRAMEWORK	13
3. HERITAGE RESOURCES	14
4. PROJECT DESCRIPTION	15
5. STUDY APPROACH AND METHODOLOGY	18
6. DESCRIPTION OF THE AFFECTED ENVIRONMENT	21
7. SURVEY RESULTS	26
8. IMPACT ASSESSMENT RATINGS AND MITIGATION MEASURES	27
8.2 Geographic area of evaluation	28
8.3 Temporal boundary of evaluation	29
8.4 Other projects in the area	29
9. MANAGEMENT MEASURES	32
10. CONSIDERATION OF ALTERNATIVES	33
11. CONCLUSIONS AND RECOMMENDATIONS	2
12. REFERENCES	_
13. ADDENDUM	7
1. Indemnity and terms of use of this report	7
2. Assessing the significance of heritage resources	
3. Method of Environmental Assessment	10
4. Mitigation measures	13
5. Management Plan: Burial Grounds and Graves, with reference to general heritage sites	
6. Chance find procedures	19
7. Curriculum vitae	21

# LIST OF FIGURES

Page
Figure 1: Location of the project area in regional context
Figure 2: Internal grid connection solution, with two collector substation alternative locations, for Naos
Solar PV Project One (red lines = Naos 1 132kV Eskom power line connecting to the main grid
connection corridor for each collector substation alternative, blue lines = Naos 2 & 3 132kV power
lines crossing over the Naos Solar PV Project One)17
18
Figure 3: Six grid connection corridor alternatives proposed for the three Naos PV projects 18
Table 1: Pre-Feasibility Assessment
Figure 4: Location of known heritage sites and features in relation to the project area20
(Circles spaced at a distance of 2km: heritage sites = coded green dots)20
Figure 5: Map indicating the track log of the field survey for Naos Solar 1, 2 and 321
(Site = purple polygon; track log = green line)21
Figure 6: The Palaeontological sensitivity of the project area22
Figure 7: Views over the project area23
Figure 8: The project area on the 1943 version of the 1:50 000 topographic map25
Figure 9: Aerial view of the project area dating to 1961
(CS-G photograph: 425_024_01423) (red wheel=crosses = calibration points)25
Figure 10: Aerial view of the project area dating to 2022
(Image: Google Earth)
Figure 11: Location of heritage sites in the project area
(Please note, as no sites of cultural significance were identified, nothing is shown on the map)27
Figure 12: Geographic area of evaluation with utility-scale renewable energy generation sites and
power lines (Map supplied by Environamics)28
Figure 13: Six grid connection corridor alternatives proposed for the three Naos PV projects 35
Figure 14: Main access route alternatives proposed for the three Naos PV projects
LIST OF TABLES
Table 1: Pre-Feasibility Assessment   19
Table 2: A summary of related facilities, that may have a cumulative impact, in a 30 km radius of the
solar energy facility29
Table 3: Impact assessment
Table 4: Construction Phase: Environmental Management Programme for the project33
Table 5: Operation Phase: Environmental Management Programme for the project33

#### **GLOSSARY OF TERMS AND ABBREVIATIONS**

#### **TERMS**

**Bioturbation:** The burrowing by small mammals, insects and termites that disturb archaeological deposits.

**Cumulative impacts:** In relation to an activity, means the past, current and reasonably foreseeable future impact of an activity, considered together with the impact of activities associated with that activity, that in itself may not be significant, but may become significant when added to existing and reasonably foreseeable impacts eventuating from similar or diverse activities.

**Debitage:** Stone chips discarded during the manufacture of stone tools.

**Factory site:** A specialised archaeological site where a specific set of technological activities has taken place – usually used to describe a place where stone tools were made.

Historic Period: Since the arrival of the white settlers - c. AD 1830 - in this part of the country.

Holocene: The most recent time period, which commenced c. 10 000 years ago.

**Iron Age** (also referred to as **Early Farming Communities**): Period covering the last 1800 years, when new people brought a new way of life to southern Africa. They established settled villages, cultivated domestic crops such as sorghum, millet and beans, and herded cattle, sheep and goats. As they produced their own iron tools, archaeologists call this the Iron Age.

 Early Iron Age
 AD 200 - AD 900

 Middle Iron Age
 AD 900 - AD 1300

 Later Iron Age
 AD 1300 - AD 1830

Midden: The accumulated debris resulting from human occupation of a site.

**Mitigation**, means to anticipate and prevent negative impacts and risks, then to minimise them, rehabilitate or repair impacts to the extent feasible.

National Estate: The collective heritage assets of the Nation.

**Pleistocene:** Geological time period of 3 000 000 to 20 000 years ago.

**Stone Age:** The first and longest part of human history is the Stone Age, which began with the appearance of early humans between 3-2 million years ago. Stone Age people were hunters, gatherers and scavengers who did not live in permanently settled communities. Their stone tools preserve well and are found in most places in South Africa and elsewhere.

Early Stone Age 2 500 000 - 250 000 Before Present

Middle Stone Age 250 000 - 40-25 000 BP Later Stone Age 40-25 000 - until c. AD 200

**Tradition:** As used in archaeology, it is a seriated sequence of artefact assemblages, particularly ceramics.

# **ACRONYMS and ABBREVIATIONS**

AD Anno Domini (the year 0)

ASAPA Association of Southern African Professional Archaeologists

BC Before the Birth of Christ (the year 0)
BCE Before the Common Era (the year 0)

BP Before Present (calculated from 1950 when radio-carbon dating was established)

CE Common Era (the year 0)

CRM Cultural Resources Management

CS-G Chief Surveyor-General

DMRE Department of Mineral Resources and Energy EAP Environmental Assessment Practitioner

ECO Environmental Control Officer

EIA Early Iron Age

EIA Environmental Impact Assessment
EMPr Environmental Management Programme

ESA Early Stone Age

HIA Heritage Impact Assessment
I & AP's Interested and Affected Parties

ICOMOS International Council on Monuments and Sites

LIA Late Iron Age
LSA Later Stone Age
MIA Middle Iron Age
MSA Middle Stone Age

NASA National Archives of South Africa

NEMA National Environmental Management Act 107 of 1998

NHRA National Heritage Resources Act
PHRA Provincial Heritage Resources Agency
SAHRA South African Heritage Resources Agency

SAHRIS South African Heritage Resources Information System

WUL Water Use Licence

# COMPLIANCE WITH APPENDIX 6 OF THE 2014 EIA REGULATIONS (AS AMENDED)

Requirements of Appendix 6 – GN R982	Addressed in the Specialist Report
1. (1) A specialist report prepared in terms of these Regulations must contain-	<u> </u>
a) details of-	
i. the specialist who prepared the report; and	Front page
ii. the expertise of that specialist to compile a specialist report including a	Page i
curriculum vitae;	Addendum Section 7
b) a declaration that the specialist is independent in a form as may be specified by	Page ii
the competent authority;	
c) an indication of the scope of, and the purpose for which, the report was	Section 1
prepared;	
(cA) an indication of the quality and age of base data used for the specialist report;	Section 4
(cB) a description of existing impacts on the site, cumulative impacts of the proposed	Section 8
development and levels of acceptable change;	5550.5.1.5
d) the duration, date and season of the site investigation and the relevance of the	Section 4
season to the outcome of the assessment;	Section
e) a description of the methodology adopted in preparing the report or carrying	Section 4
out the specialised process inclusive of equipment and modelling used;	Section 4
f) details of an assessment of the specific identified sensitivity of the site related to	Section 7;
the proposed activity or activities and its associated structures and	Figure 10
infrastructure, inclusive of a site plan identifying site alternatives;	rigure 10
	Section 8
g) an identification of any areas to be avoided, including buffers;	Figure 10
h) a map superimposing the activity including the associated structures and	_
infrastructure on the environmental sensitivities of the site including areas to be	Section 7 & 8
avoided, including buffers;  i) a description of any assumptions made and any uncertainties or gaps in	Coction 2
	Section 2
knowledge;	Section 7
j) a description of the findings and potential implications of such findings on the	Section /
impact of the proposed activity or activities;	Continue 0 0 11
k) any mitigation measures for inclusion in the EMPr;	Section 8 & 11
l) any conditions for inclusion in the environmental authorisation;	Section 11
m) any monitoring requirements for inclusion in the EMPr or environmental	Section 9
authorisation;	
n) a reasoned opinion-	
i. whether the proposed activity, activities or portions thereof should be	Section 11
authorised;	
(iA) regarding the acceptability of the proposed activity or activities; and	
ii. if the opinion is that the proposed activity, activities or portions thereof	Section 8, 9 & 10
should be authorised, any avoidance, management and mitigation	
measures that should be included in the EMPr, and where applicable, the	
closure plan;	
o) a description of any consultation process that was undertaken during the course	-
of preparing the specialist report;	
p) a summary and copies of any comments received during any consultation	-
process and where applicable all responses thereto; and	
q) any other information requested by the competent authority.	-
(2) Where a government notice by the Minister provides for any protocol or minimum	-
information requirement to be applied to a specialist report, the requirements as	
indicated in such notice will apply.	

# Phase 1 Cultural Heritage Impact Assessment: THE DEVELOPMENT OF THE PROPOSED NAOS SOLAR PV PROJECT ONE NEAR VILIOENSKROON, FREE STATE PROVINCE

#### 1. INTRODUCTION

#### 1.1 Background

*Environamics* was appointed to conduct the basic assessment process for the development of the proposed Naos Solar PV Project One on Portion 1 of the Farm Waterford No. 573, in the Fezile Dabi District Municipality, Free State Province.

The project entails the generation of electrical power through photovoltaic (PV) panels (300MW). The total footprint of the project will be up to 550 hectares, including supporting infrastructure on site. Connection to the National Grid will be by a 132kV power line with a 200 wide grid corridor.

South Africa's heritage resources, also described as the 'national estate', comprise a wide range of sites, features, objects and beliefs. However, according to Section 27(18) of the National Heritage Resources Act, No. 25 of 1999 (NHRA), no person may destroy, damage, deface, excavate, alter, remove from its original position, subdivide or change the planning status of any heritage site without a permit issued by the heritage resources authority responsible for the protection of such site.

In accordance with Section 38 of the NHRA, an independent heritage consultant was appointed by *Environamics* to conduct a cultural heritage assessment to determine if the development of the solar power plant, associated infrastructure and power line corridor would have an impact on any sites, features or objects of cultural heritage significance.

This report forms part of the Basic Assessment as required by the EIA Regulations in terms of the National Environmental Management Act, 1998 (Act No. 107 of 1998) as amended and is intended for submission to the South African Heritage Resources Agency (SAHRA).

#### 1.2 Terms and references

The aim of a full heritage impact assessment (HIA) investigation is to provide an informed heritage-related opinion about the proposed development by an appropriate heritage specialist. The objectives are to identify heritage resources (involving site inspections, existing heritage data and additional heritage specialists if necessary); assess their significances; assess alternatives in order to promote heritage conservation issues; and to assess the acceptability of the proposed development from a heritage perspective.

The result of this investigation is a HIA report indicating the presence / absence of heritage resources and how to manage them in the context of the proposed development.

Depending on SAHRA's acceptance of this report, the developer may receive permission to proceed with the proposed development, on condition of successful implementation of proposed mitigation measures.

#### 1.2.1 Scope of work

The aim of this study is to determine the cultural heritage significance of the area where the solar power plant, associated infrastructure and various (6) grid connection corridors, with a width of 200m wide, has been identified for the assessment and placement of the power line. This included:

- Conducting a desk-top investigation of the project area; and
- A visit to the proposed project area.

The project area includes the following properties:

Solar Power Plant: Portion 1 of the Farm Waterford No. 573.

# Power Line Alternatives 1A, 1B and 1C (1B is the technically preferred alternative)

Portion 1 of the Farm Waterford No. 573

Portion 1 La Reys Kraal Zuid No. 165

Portion 2 of the Farm Kleinfontein No. 369

Remaining Extent of the Farm Kleinfontein No. 369

Portion 2 of the Farm Zaaiplaats No. 190

Portion 3 of the Farm Zaaiplaats No. 190

Portion 2 of the Farm Biesiefontein No. 173

Farm Doornplaats 599

#### **Power Line Alternative 2**

Portion 1 of the Farm Waterford No. 573

Portion 1 La Reys Kraal Zuid No. 165

Portion 2 of the Farm Kleinfontein No. 369

Remaining Extent of the Farm Kleinfontein No. 369

Portion 2 of the Farm Zaaiplaats No. 190

Portion 3 of the Farm Zaaiplaats No. 190

Portion 2 of the Farm Biesiefontein No. 173

#### **Power Line Alternative 3**

Portion 1 of the Farm Waterford No. 573

Portion 1 La Reys Kraal Zuid No. 165

Portion 1 of the Farm Kleinfontein No. 369

Portion 2 of the Farm Kleinfontein No. 369

Remaining Extent of the Farm Kleinfontein No. 369

Portion 3 of the Farm Zaaiplaats No. 190

Portion 2 of the Farm Biesiefontein No. 173

#### **Power Line Alternative 4**

Portion 1 of the Farm Waterford No. 573

Portion 2 of the Farm Waterford No. 573

Portion 2 of the Farm Biesiefontein No. 173

Portion 4 of the Farm Biesiefontein No. 173

Remaining Extent of the Farm Biesiefontein No. 173

Portion 1 of the Farm Kleinfontein No. 369

Portion 3 of the Farm Zaaiplaats No. 190

#### The objectives were to:

- Evaluate the potential impacts of construction, operation and maintenance of the proposed development on archaeological, cultural and historical resources;
- Recommend mitigation measures to ameliorate any negative impacts on areas of archaeological, cultural or historical importance; and
- Provide guideline measures to manage any impacts that might occur during the proposed project's construction and implementation phases.

# 1.2.2 Assumptions and Limitations

The investigation has been influenced by the following:

- It is assumed that the description of the proposed project, provided by the client, is accurate;
- It is assumed that the public consultation process undertaken as part of the Basic Assessment is sufficient and that it does not have to be repeated as part of the HIA;
- It is assumed that the information contained in existing databases, reports and publications is correct;
- The unpredictability of buried archaeological remains;
- No subsurface investigation (i.e. excavations or sampling) were undertaken, since a permit from SAHRA is required for such activities;
- The vegetation cover encountered during a site visit can have serious limitations on ground visibility, obscuring features (artefacts, structures) that might be an indication of human settlement.

#### 2. LEGISLATIVE FRAMEWORK

#### 2.1 Background

HIAs are governed by national legislation and standards and International Best Practise. These include:

- South African Legislation
  - o National Heritage Resources Act, 1999 (Act No. 25 of 1999) (NHRA);
  - Mineral and Petroleum Resources Development Act, 2002 (Act No. 22 of 2002) (MPRDA);
  - National Environmental Management Act 1998 (Act No. 107 of 1998) (NEMA); and
  - o National Water Act, 1998 (Act No. 36 of 1998) (NWA).
- Standards and Regulations
  - South African Heritage Resources Agency (SAHRA) Minimum Standards;
  - Association of Southern African Professional Archaeologists (ASAPA) Constitution and Code of Ethics;
  - Anthropological Association of Southern Africa Constitution and Code of Ethics.
- International Best Practise and Guidelines
  - ICOMOS Standards (Guidance on Heritage Impact Assessments for Cultural World Heritage Properties); and
  - The UNESCO Convention concerning the Protection of the World Cultural and Natural Heritage (1972).

# 2.2 Heritage Impact Assessment Studies

South Africa's unique and non-renewable archaeological and palaeontological heritage sites are 'generally' protected in terms of the NHRA (Section 35) and may not be disturbed at all without a permit from the relevant heritage resources authority, subject to the provisions of Section 38(8) of the NHRA.

The NHRA, Section 38, contains requirements for Cultural Resources Management and prospective developments:

"38 (1) Subject to the provisions of subsections (7), (8) and (9), any person who intends to undertake a development categorised as:

- (a) the construction of a road, wall, powerline, pipeline, canal or other similar form of linear development or barrier exceeding 300m in length;
- (b) the construction of a bridge or similar structure exceeding 50m in length;
- (c) any development or other activity which will change the character of a site:
  - (i) exceeding 5 000 m2 in extent; or
  - (ii) involving three or more existing erven or subdivisions thereof; or
  - (iii) involving three or more erven or divisions thereof which have been consolidated within he past five years; or
  - (iv) the costs of which will exceed a sum set in terms of regulations by SAHRA or a provincial heritage resources authority;
- (d) the re-zoning of a site exceeding 10 000 m<sub>2</sub> in extent; or

(e) any other category of development provided for in regulations by SAHRA or a provincial heritage resources authority, must at the very earliest stages of initiating such a development, notify the responsible heritage resources authority and furnish it with details regarding the location, nature and extent of the proposed development."

#### And:

- "38 (3) The responsible heritage resources authority must specify the information to be provided in a report required in terms of subsection (2)(a): Provided that the following must be included:
  - (a) The identification and mapping of all heritage resources in the area affected;
  - (b) an assessment of the significance of such resources in terms of the heritage assessment criteria set out in section 6(2) or prescribed under section 7;
  - (c) an assessment of the impact of the development on such heritage resources;
  - (d) an evaluation of the impact of the development on heritage resources relative to the sustainable social and economic benefits to be derived from the development;
  - (e) the results of consultation with communities affected by the proposed development and other interested parties regarding the impact of the development on heritage resources;
  - (f) if heritage resources will be adversely affected by the proposed development, the consideration of alternatives; and
  - (g) plans for mitigation of any adverse effects during and after the completion of the proposed development."

#### 3. HERITAGE RESOURCES

#### 3.1 The National Estate

The NHRA defines the heritage resources of South Africa which are of cultural significance or other special value for the present community and for future generations that must be considered part of the national estate to include:

- places, buildings, structures and equipment of cultural significance;
- places to which oral traditions are attached or which are associated with living heritage;
- historical settlements and townscapes;
- landscapes and natural features of cultural significance;
- geological sites of scientific or cultural importance;
- archaeological and palaeontological sites;
- graves and burial grounds, including-
  - ancestral graves;
  - royal graves and graves of traditional leaders;
  - o graves of victims of conflict;
  - o graves of individuals designated by the Minister by notice in the Gazette;
  - historical graves and cemeteries; and
  - other human remains which are not covered in terms of the Human Tissue Act, 1983 (Act No. 65 of 1983);
- sites of significance relating to the history of slavery in South Africa;
- movable objects, including
  - objects recovered from the soil or waters of South Africa, including archaeological and palaeontological objects and material, meteorites and rare geological specimens;
  - objects to which oral traditions are attached or which are associated with living heritage;
  - ethnographic art and objects;
  - military objects;
  - objects of decorative or fine art;
  - objects of scientific or technological interest; and

 books, records, documents, photographic positives and negatives, graphic, film or video material or sound recordings, excluding those that are public records as defined in section 1(xiv) of the National Archives of South Africa Act, 1996 (Act No. 43 of 1996).

# 3.2 Cultural significance

In the NHRA, Section 2 (vi), it is stated that "cultural significance" means aesthetic, architectural, historical, scientific, social, spiritual, linguistic or technological value or significance. This is determined in relation to a site or feature's uniqueness, condition of preservation and research potential.

According to Section 3(3) of the NHRA, a place or object is to be considered part of the national estate if it has cultural significance or other special value because of

- its importance in the community, or pattern of South Africa's history;
- its possession of uncommon, rare or endangered aspects of South Africa's natural or cultural heritage;
- its potential to yield information that will contribute to an understanding of South Africa's natural or cultural heritage;
- its importance in demonstrating the principal characteristics of a particular class of South Africa's natural or cultural places or objects;
- its importance in exhibiting particular aesthetic characteristics valued by a community or cultural group;
- its importance in demonstrating a high degree of creative or technical achievement at a particular period;
- its strong or special association with a particular community or cultural group for social, cultural or spiritual reasons:
- its strong or special association with the life or work of a person, group or organisation of importance in the history of South Africa; and
- sites of significance relating to the history of slavery in South Africa.

A matrix (see Section 2 of Addendum) was developed whereby the above criteria were applied for the determination of the significance of each identified site. This allowed some form of control over the application of similar values for similar identified sites.

#### 4. PROJECT DESCRIPTION

# 4.1 Site location

The development of the photovoltaic solar facility and associated infrastructure will be on Portion 1 of the Farm Waterford No. 573 in the Fezile Dabi District Municipality, Free State Province. The town of Viljoenskroon is located approximately 24km southeast of the proposed development and Orkney approximately 8km to the northwest (Fig. 1). For more information, see the Technical Summary on p. V above.

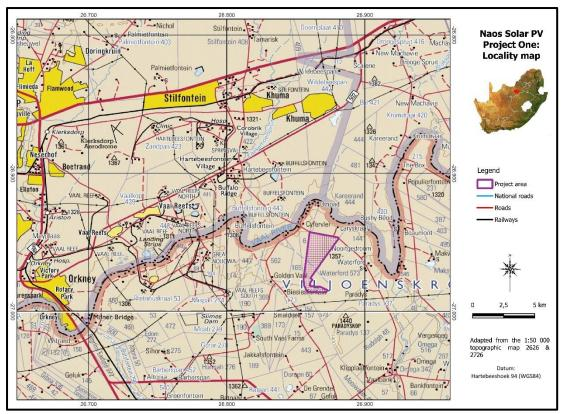


Figure 1: Location of the project area in regional context

#### 4.2 Development proposal

The information presented below was taken from a technical document for Naos Solar PV Project One prepared by Environamics (2022).

The term photovoltaic describes a solid-state electronic cell that produces direct current electrical energy from the radiant energy of the sun through a process known as the Photovoltaic Effect. This refers to light energy placing electrons into a higher state of energy to create electricity. Each PV cell is made of silicon (i.e. semiconductors), which is positively and negatively charged on either side, with electrical conductors attached to both sides to form a circuit. This circuit captures the released electrons in the form of an electric current (direct current). The key components of the proposed projects are described below:

- <u>PV Panel Array</u> To produce up to 300MW, each proposed facility will require numerous linked cells placed behind a protective glass sheet to form a panel. Multiple panels will be required to form the solar PV arrays which will comprise the PV facility.
- <u>Battery Energy Storage System (BESS)</u> The battery energy storage system will make use of Lithium-ion (Lithium Iron Phosphate / Sodium Sulphur) or Vanadium Redox technology and will have a capacity of up to 4.5GWh. The extent of the system will be ~4.57ha. It must be noted that should the facility layout not require the development and operation of a BESS, the area allocated for the placement of the BESS will be used for panel placement within the development footprint.
- <u>Inverters</u> Sections of the PV array will be wired to inverters. The inverter is a pulse width mode inverter that converts direct current (DC) electricity to alternating current (AC) electricity at grid frequency.
- Connection to the grid Connecting the array to the electrical grid requires the transformation of the voltage from 33kV to 132kV. The normal components and dimensions of a distribution-rated electrical substation will be required. A collector substation with a capacity of 132kV will also be required.

The onsite substation will be required on each site to step the voltage up to 132kV, after which the power will be evacuated into the national grid via the new proposed power line from the proposed collector substation to the 400kV Mercury Main Transmission Substation (MTS).

Each facility layout for the three respective projects will include two collector substation alternative locations that must be assessed and the preferred location indicated in the respective specialist reports. The developer has also indicated specific internal power lines to connect the collector substation to the main grid connection corridor which will ultimately evacuate the generated power into the national grid. Should the three developments (i.e. Naos Solar PV Project One, Two and Three) all be developed then there would be an overlap of the internal 132kV power lines that will be shared between the facilities to reduce the extent of linear infrastructure required).

It must be noted that for each respective project Collector Substation Option 1 is put forward as the technically preferred option for the respective project layouts. The capacity of the collector substation will be 132kV and the capacity of the internal power lines will be 132kV.



**Figure 2**: Internal grid connection solution, with two collector substation alternative locations, for Naos Solar PV Project One (red lines = Naos 1 132kV Eskom power line connecting to the main grid connection corridor for each collector substation alternative, blue lines = Naos 2 & 3 132kV power lines crossing over the Naos Solar PV Project One)

The power line route to connect each of the respective facilities to the 400kV Mercury Main Transmission Substation will be assessed within a 200m wide grid connection corridor. Six alternative routes are being considered.

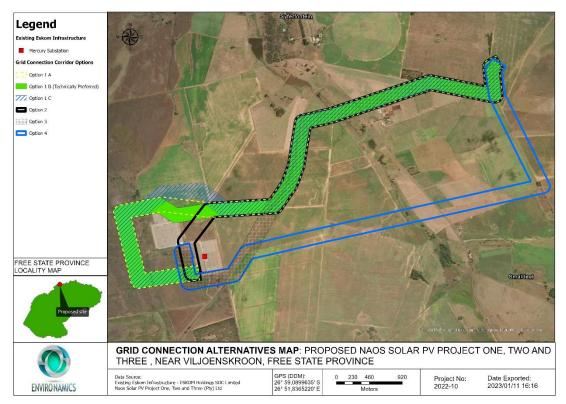


Figure 3: Six grid connection corridor alternatives proposed for the three Naos PV projects

- <u>Supporting Infrastructure</u> The following auxiliary buildings with basic services including water and electricity will be required on the sites for each project:
  - Operations & Maintenance Building / Office (~2510m²);
  - Switch gear and relay room (~800m²);
  - Staff lockers and changing room (~200m²);
  - Security control (~60m²);
  - o Permanent Laydown Area (~10ha); and
  - o Temporary batching plant
- Roads Access will be obtained via the existing R59, R501 and S643 roads. An internal site road network
  will also be required to provide access to each respective solar field and associated infrastructure. Access
  roads will be up to 12m in width. The main access road providing direct access to the project will be up to
  8m wide and 6km long.
- <u>Fencing</u> For health, safety and security reasons, the facilities will be required to be fenced off from the surrounding farms.

### 5. STUDY APPROACH AND METHODOLOGY

# 5.1 Extent of the Study

This survey and impact assessment cover all facets of cultural heritage located in the project area, including the 200m wide power line corridors, as presented in Section 4 above and illustrated in Figures 1 & 2.

# 5.2 Methodology

#### 5.2.1 Pre-feasibility assessment

The objectives of this review were to:

- Gain an understanding of the cultural landscape within which the project is located;
- Inform the field survey.

#### 5.2.1.1 Survey of the literature

A survey of the relevant literature was conducted with the aim of reviewing the previous research done and determining the potential of the area. In this regard, various anthropological, archaeological and historical sources were consulted – see list of references in Section 12.

Information on events, sites and features in the larger region were obtained from these sources.

### 5.2.1.2 Survey of heritage impact assessments (HIAs)

A survey of HIAs done for projects in the region by various heritage consultants was conducted with the aim of determining the heritage potential of the area – see list of references in Section 12.

• Information on sites and features in the larger region were obtained from these sources.

#### 5.2.1.3 Data bases

The Heritage Atlas Database, various SAHRA databases, the Environmental Potential Atlas, the Chief Surveyor General and the National Archives of South Africa were consulted.

Database surveys produced a number of sites located in the larger region of the proposed development.

#### 5.2.1.4 Other sources

Aerial photographs and topocadastral and other maps were also studied - see the list of references below.

• Information of a very general nature were obtained from these sources.

# 5.2.1.5 Results

The results of the above investigation are presented in Table 1 and Figure 3 below – see list of references in Section 12 – and can be summarised as follows:

- Reports indicate that Stone Age tools occur in very limited numbers sporadically across the larger region;
- Stone walled sites dating to the Late Iron Age occur some distance to the east and the north of the project area;
- Historic structures, inclusive of buildings, monuments and bridges, occur sporadically across the larger region;
- Formal and informal burial sites occur sporadically throughout the region.

Based on the above assessment, the probability of cultural heritage sites, features and objects occurring in the project area is predicted to be **low**.

Table 1: Pre-Feasibility Assessment

	1 6461611111 7 1866661116111		
Category	Period	Probability	Reference
Landscapes			
Natural/Cultural		Low	Historic maps & aerial photographs
Early hominin	Pliocene – Lower Pleistocene		
	Early hominin	None	-
Stone Age	Lower Pleistocene – Holocene		
	Early Stone Age	Low	-
	Middle Stone Age	Low	Henderson & Koortzen (2007); Heritage
			Atlas Database

_		_	
	Later Stone Age	Low	Heritage Atlas Database
	Rock Art	Low	Heritage Atlas Database
Iron age	Holocene		
	Early Iron Age	None	-
	Middle Iron Age	None	-
	Late Iron Age	Low	Heritage Atlas Database; Huffman (2007); Maggs (1976); Vorster (1981)
Colonial period	Holocene		
	Contact period/Early historic	Possible	Heritage Atlas Database
	Recent history	Possible	Heritage Atlas Database; Huffman (2005); Van Schalkwyk (2022b)
	Industrial heritage	Low	Heritage Atlas Database
20260C011 2026 20260C011 20260C011 20260C011 20260C011 20260C017 20260C017 20260C017 20260C017 20260C017	* 26260000 * 26260000 * 27268A007 * 27268A007 * 27268A007	2260000 26760000 26760000 26760000 277688001	\$2,527C031

**Figure 4**: Location of known heritage sites and features in relation to the project area (Circles spaced at a distance of 2km: heritage sites = coded green dots)

# 5.2.2 Field survey

The field survey was done according to generally accepted archaeological practices, and was aimed at locating all possible heritage sites, objects and structures. The area that had to be investigated was identified by *Environamics* by means of maps and .kml files indicating the project area, including the power line corridor alternatives. This was loaded onto a Samsung digital device and used in Google Earth during the field survey to access the project area.

The project area was visited on 22 and 24 August 2022 and was investigated by accessing it by means of the various farm tracks and then walking tracks and inspecting sites and features identified during the preliminary investigation (Fig. 4).



**Figure 5**: Map indicating the track log of the field survey for Naos Solar 1, 2 and 3 (Site = purple polygon; track log = green line)

#### 5.2.3 Documentation

All sites, objects and structures that were identified are documented according to the general minimum standards accepted by the archaeological profession. Coordinates of individual localities are determined by means of the *Global Positioning System* (GPS) and plotted on a map. This information is added to the description to facilitate the identification of each locality. Map datum used: Hartebeeshoek 94 (WGS84).

The track log and identified sites were recorded by means of a Garmin Oregon 550 handheld GPS device. Photographic recording was done by means of a Canon EOS 550D digital camera. Geo-rectifying of the aerial photographs and historic maps was done by means of a professional software package: ExpertGPS.

# 6. DESCRIPTION OF THE AFFECTED ENVIRONMENT

#### **6.1 Natural Environment**

The Palaeontological Sensitivity Map (http://www.sahra.org.za/sahris/map/palaeo) indicate that the southern part of the project area (Fig. 5) has a very high sensitivity of fossil remains to be found and therefore a field assessment and protocol for finds is required.

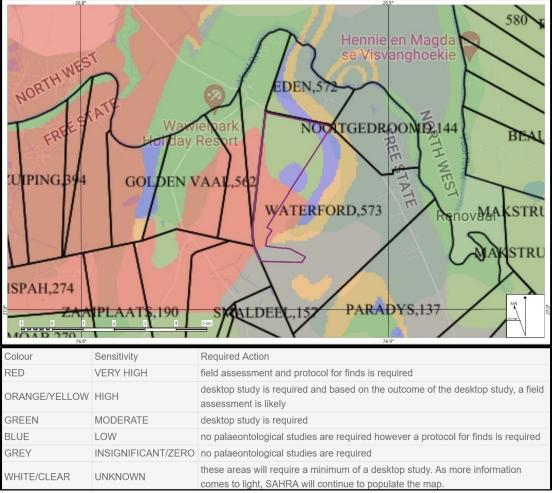


Figure 6: The Palaeontological sensitivity of the project area

The geology of the region is made up of fine- to coarse-grained sandstone, shale, coal seams of the Vryheid Formation of the Ecca Group of the Karoo Supergroup. The topography of the region is classified as plains and pans and low hills and outcrops are known to exist on the southern boundary of the project area. The Vaal River is located a short distance to the north of the project area.

The original vegetation is classified as Rand Highveld Grassland, a grassland biome, forming part of the Mesic Highveld Grassland Bioregion. However, in the project area, most of this has been transformed due to agricultural activities (Fig. 7).







Figure 7: Views over the project area

#### 6.2 Cultural Landscape

The aim of this section is to present an overview of the history of the larger region in order to eventually determine the significance of heritage sites identified in the project area, within the context of their historic, aesthetic, scientific and social value, rarity and representivity.

#### 6.2.1 Stone Age

Very little habitation of the highveld area took place during Stone Age times. Tools dating to the Early Stone Age period are mostly found in the vicinity of larger watercourses, e.g. the Vaal River, or in sheltered areas such as the mountainous regions north of Klerksdorp and as far east as the Vredefort Dome area. During Middle Stone Age (MSA) times (c.  $150\,000-30\,000$  BP), people became more mobile, occupying areas formerly avoided. The MSA is a technological stage characterized by flakes and flake-blades with faceted platforms, produced from prepared cores, as distinct from the core tool-based ESA technology. Open sites were still preferred near watercourses.

Late Stone Age (LSA) people had even more advanced technology than the MSA people and therefore succeeded in occupying even more diverse habitats. Also, for the first time we get evidence of people's activities derived from material other than stone tools. Ostrich eggshell beads, ground bone arrowheads, small bored stones and wood fragments with incised markings are traditionally linked with the LSA. The LSA people have also left us with a rich legacy of rock art, which is an expression of their complex social and spiritual believes. A number of sites containing rock engravings are known to exist to the east and south of the project area.

# 6.2.2 Iron Age

Iron Age people started to settle in southern Africa c. AD 300, with one of the oldest known sites at Broederstroom south of Hartebeespoort Dam dating to AD 470. Having only had cereals (sorghum, millet) that need summer rainfall, Early Iron Age (EIA) people did not move outside this rainfall zone, and neither did they occupy the central interior highveld area. Because of their specific technology and economy, Iron Age people preferred to settle on the alluvial soils near rivers for agricultural purposes, but also for firewood and water.

As far as is known, no Early Iron Age sites have yet been identified in the Free State Province. The occupation of the larger geographical area (including the study area) did not start much before the 1500s. By the 16th century things changed, with the climate becoming warmer and wetter, creating conditions that allowed Late Iron Age (LIA) farmers to occupy areas previously unsuitable, for example the treeless plains of the Free State and the Mpumalanga highveld.

This wet period came to a sudden end sometime between 1800 and 1820 by a major drought lasting 3 to 5 years. The drought must have caused an agricultural collapse on a large, subcontinent scale.

The stone walled settlements dating to the Late Iron Age occur on a wide front over much of the central interior plateau area. In the larger vicinity of the project area, these sites conform to Maggs' (1976) type Z settlements.

Such site consists mostly of a number of large primary enclosures clustered together, with, associated but on the outside, smaller primary enclosures.

This was also a period of great military tension. Military pressure from Zululand spilled onto the highveld by at least 1821. Various marauding groups of displaced Sotho-Tswana moved across the plateau in the 1820s. Mzilikazi raided the plateau extensively between 1825 and 1837. The Boers trekked into this area in the 1830s. And throughout this time settled communities of Tswana people also attacked each other.

As a result of this troubled period, Sotho-Tswana people concentrated into large towns for defensive purposes. Because of the lack of trees, they built their settlements in stone. These stone-walled villages were almost always located near cultivatable soil and a source of water. Such sites are known to occur north of Klerksdorp and in the Vredefort Dome area.

#### 6.2.3 Historic period

White settlers moved into the area during the first half of the 19<sup>th</sup> century. They were largely self-sufficient, basing their survival on cattle/sheep farming and hunting. Pretoria was started in 1850, but Johannesburg only dates to the 1880s, after the discovery of gold.

In 1837 the establishment of a trekker settlement at Klerksdorp marked the beginning of a new phase in the history of the region. Originally twelve trekker families settled on the farm Elandsheuvel, belonging to C.M. du Plooy. This settlement, known as 'Oude Dorp', had its first landdros Jacob de Clercq, after which the settlement was then named. In 1853, the name was changed to Klerksdorp. With the discovery of gold in 1886 on the farm Rietpoort, the gold rush gave rise to a new settlement called 'Nieuwe Dorp'. In 1897 the railway line from Krugersdorp reached Klerksdorp. The railway line from Fourteen Streams (Warden region), on the main line from Kimberley to Zimbabwe (Then Rhodesia) was completed in 1906 (SESA 1973).

The town of Orkney was established in 1940 at the junction of the various railway lines. It was named after the old gold mine opened by Thomas Leask, who came from the Orkney Islands, in 1880 (SESA 1973).

# 6.3 Site specific review

Although landscapes with cultural significance are not explicitly described in the NHRA, they are protected under the broad definition of the National Estate (Section 3): Section 3(2)(c) and (d) list "historical settlements and townscapes" and "landscapes and natural features of cultural significance" as part of the National Estate.

The examination of historical maps and aerial photographs help us to reconstruct how the cultural landscape has changed over time as is show how humans have used the land.

From a review of the available old maps and aerial photographs it can be seen that the project area has always been open space, with the main activity being grazing or the making of agricultural fields. No built structures are visible in the project area (Fig. 7 - 9).

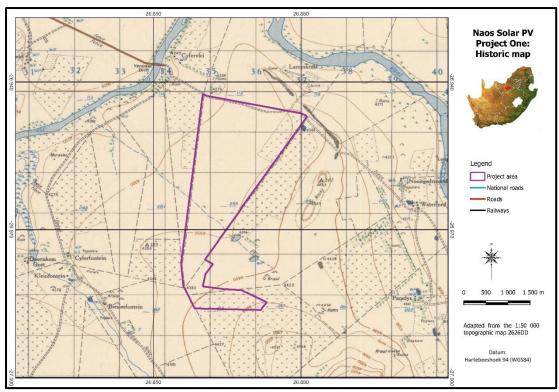
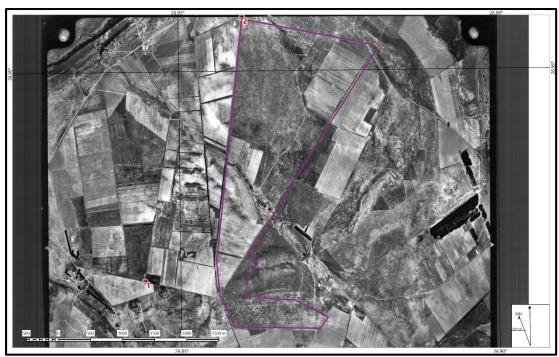
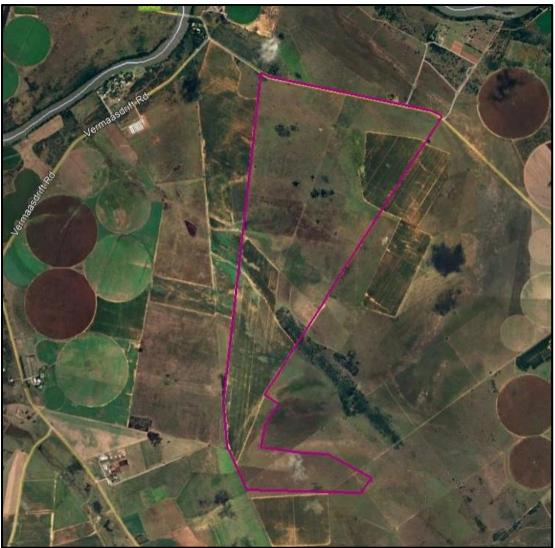


Figure 8: The project area on the 1943 version of the 1:50 000 topographic map



**Figure 9:** Aerial view of the project area dating to 1961 (CS-G photograph: 425\_024\_01423) (red wheel=crosses = calibration points)



**Figure 10:** Aerial view of the project area dating to 2022 (Image: Google Earth)

# 7. SURVEY RESULTS

During the survey, the following sites, features and objects of cultural significance were identified in the project area (Fig. 10).

# 7.1 Stone Age

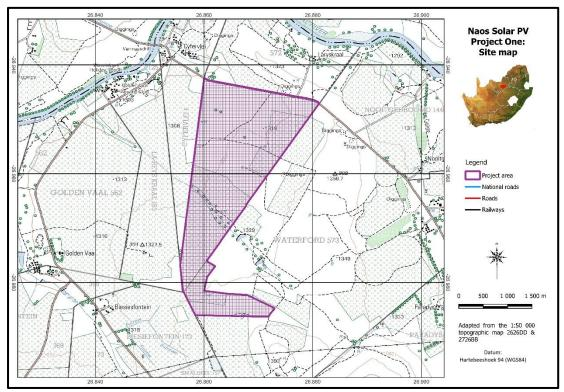
 No sites, features or objects of cultural significance dating to the Stone Age were identified in the project area.

# 7.2 Iron Age

 No sites, features or objects of cultural significance dating to the Iron Age were identified in the project area.

# 7.3 Historic period

 No sites, features or objects of cultural significance dating to the historic period were identified in the project area.



**Figure 11**: Location of heritage sites in the project area (Please note, as no sites of cultural significance were identified, nothing is shown on the map)

In addition, no sites of cultural significance were identified in the various grid connection corridors.

# 8. IMPACT ASSESSMENT RATINGS AND MITIGATION MEASURES

# 8.1 Impact assessment

Heritage impacts are categorised as:

- Direct or physical impacts, implying alteration or destruction of heritage features within the project boundaries;
- Indirect impacts, e.g. restriction of access or visual intrusion concerning the broader environment;
- Cumulative impacts that are combinations of the above.

The EIA Regulations (as amended in 2017) determine that cumulative impacts, "in relation to an activity, means the past, current and reasonably foreseeable future impact of an activity, considered together with the impact of activities associated with that activity, that in itself may not be significant, but may become significant when added to the existing and reasonably foreseeable impacts eventuating from similar or diverse activities." Cumulative impacts can be incremental, interactive, sequential or synergistic. EIAs have traditionally failed to come to terms with such impacts, largely as a result of the following considerations:

- Cumulative effects may be local, regional or global in scale and dealing with such impacts requires coordinated institutional arrangements;
- Complexity dependent on numerous fluctuating influencing factors which may be completely independent of the controllable actions of the proponent or communities; and

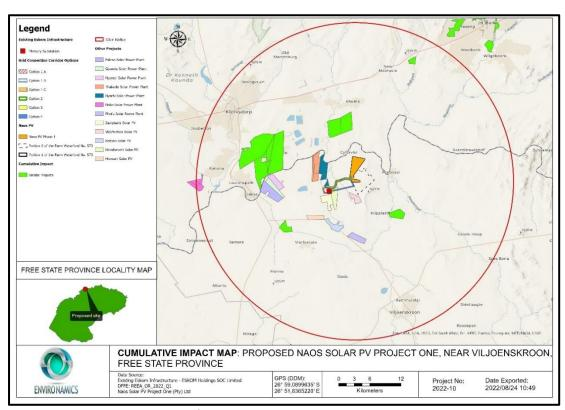
Project level investigations are ill-equipped to deal with broader biophysical, social and economic
considerations.

Despite these challenges, cumulative impacts have been afforded increased attention and for each impact, a separate section has been added which discusses any cumulative issues, and where applicable, draws attention to other issues that may contextualise or add value to the interpretation of the impact. This chapter analyses the proposed project's potential cumulative impacts in more detail by: (1) defining the geographic area considered for the cumulative effects analysis; (2) providing an overview of relevant past and present actions in the project vicinity that may affect cumulative impacts; (3) presenting the reasonably foreseeable actions in the geographic area of consideration; and (4) determining whether there are adverse cumulative effects associated with the resource areas analysed.

The term "Cumulative Effect" has for the purpose of this report been defined as: the summation of effects over time which can be attributed to the operation of the project itself, and the overall effects on the ecosystem of the site that can be attributed to the project and other existing and planned future projects.

#### 8.2 Geographic area of evaluation

The geographic area of evaluation is the spatial boundary in which the cumulative effects analysis was undertaken. The spatial boundary evaluated in this cumulative effects analysis generally includes an area of a 30km radius surrounding the proposed development.



**Figure 12:** Geographic area of evaluation with utility-scale renewable energy generation sites and power lines (Map supplied by Environamics)

The geographic spread of PV solar projects, administrative boundaries and any environmental features (the nature of the landscape) were considered when determining the geographic area of investigation. It was argued that a radius of 30km would generally confine the potential for cumulative effects within this particular environmental landscape. The geographic area includes projects located within the Free State Province. A larger geographic area may be used to analyse cumulative impacts based on the specific temporal or spatial impacts of a resource. For example, the socioeconomic cumulative analysis may include a larger area, as the construction workforce may draw from a much wider area. The geographic area of analysis is specified in the discussion of the cumulative impacts for that resource where it differs from the general area of evaluation described above.

# 8.3 Temporal boundary of evaluation

A temporal boundary is the timeframe during which the cumulative effects are reasonably expected to occur. The temporal parameters for these cumulative effects analysis is the anticipated lifespan of the Proposed Project, beginning in 2024 and extending out at least 20 years, which is the minimum expected project life of the proposed project. Where appropriate, particular focus is on near-term cumulative impacts of overlapping construction schedules for proposed projects in the area of evaluation.

# 8.4 Other projects in the area

The following section provides details on existing and project being proposed in the geographical area of evaluation.

**Table 2:** A summary of related facilities, that may have a cumulative impact, in a 30 km radius of the solar energy facility

Site name	Distance from study area	Proposed generating capacity	DEFF reference	EIA process	Project status
Paleso SPP <sup>2</sup>	11km	150MW	14/12/16/3/3/1/2365	Basic Assessment	Approved
Siyanda SPP	10km	150MW	14/12/16/3/3/1/2369	Basic Assessment	Approved
Thakadu SPP	4km	150MW	14/1216/3/3/1/2476	Basic Assessment	Approved
Ngwedi SPP	9km	150MW	14/12/16/3/3/1/2535	Basic Assessment	In process
Nyarhi SPP	3km	150MW	14/12/16/3/3/1/2533	Basic Assessment	In process
Kabi Vaalkop PV 3	13km	75 MW	12/12/20/2513/3	Scoping and EIA	Approved
Kabi Vaalkop PV 2	12km	75 MW	12/12/20/2513/2	Scoping and EIA	Approved
Kabi Vaalkop PV <sup>3</sup>	11km	75 MW	12/12/20/2513/4	Scoping and EIA	Approved

<sup>&</sup>lt;sup>2</sup> Environamics was the EAP responsible for the Basic Assessments for the Paleso, Siyanda, Ngwedi, Nyarhi and Thakadu Solar Power Plants.

 $<sup>^3</sup>$  The application was only for transmission infrastructure (i.e. substation and power lines) and not a PV solar power plant.

Kabi Vaalkop PV 1	11km	75 MW	12/12/20/2513/1	Scoping and EIA	Approved
Buffels Solar PV 1	8km	100MW	14/12/16/3/3/2/777	Scoping and EIA	Approved
Buffels Solar PV 2	8km	100 MW	14/12/16/3/3/2/778	Amendment	Approved
Rietvlei solar	16 km	-	14/12/16/3/3/2/450	Scoping and EIA	Withdrawn/ Lapsed
Genesis Orkney Solar (Pty) Ltd	24 km	100MW	14/12/16/3/3/2/954	Scoping and EIA	Approved
Afropulse 538 Pty Ltd	7 km	50MW	12/12/20/2280	BAR	Withdrawn/ Lapsed
Mulilo Renewable Project Development s (Pty) Ltd (Cluster Development): Vlakfontein Solar PV1 (Pty) Ltd Biesiefontein Solar PV1 (Pty) Ltd Kleinfontein Solar PV1 (Pty) Ltd Zaaiplaats Solar PV1 (Pty) Ltd Hormah Solar PV1 (Pty) Ltd Ratpan Solar PV1 (Pty) Ltd Ratpan Solar PV2 (Pty) Ltd Ratpan Solar PV2 (Pty) Ltd	2.78	75 – 100MW	Projects only in commencement phase with no Applications for EA submitted as yet	BAR	In process (commencement Phase)

It is unclear whether other projects not related to renewable energy is or has been constructed in this area, and whether other projects are proposed. In general, development activity in the area is focused on agriculture and mining. It is quite possible that future solar farm development may take place within the general area.

Meaningful assessment of cumulative impacts requires a comprehensive review of all developments in the larger region of the project area and not only those involving renewable energy.

From a review of available databases, publications, as well as available<sup>4</sup> heritage impact assessments done for the purpose of developments in the region, see list of references in Section 12.2 below, it was determined that the Naos Solar PV Project One project is located in an area with a very low presence of heritage sites and features.

Heritage resources are sparsely distributed on the wider landscape with highly significant (Grade 1) sites being rare. Because of the low likelihood of finding further significant heritage resources in the area of the proposed

 $<sup>^{\</sup>rm 4}$  Only reports that were available on the SAHRIS database were consulted.

for development and the generally low density of sites in the wider landscape the overall impacts to heritage are expected to be of generally low significance before mitigation.

• The cultural heritage profile of the larger region is very low. Most frequently found are stone artefacts, mostly dating to the Middle Stone Age. Sites containing such material are usually located along the margins of water features (pans, drainage lines), small hills and rocky outcrops. Such surface scatters or 'background scatter' is usually viewed to be of limited significance (Orton 2016). In addition to the Stone Age profile, there is also the Iron Age element. However, this is located well outside the 30km radius, in the Vredefort Dome area and north of Klerksdorp. The colonial period manifests largely as individual farmsteads, in all its complexity, burial sites and infrastructure features such as roads, railways and power lines. For the purpose of this review, heritage sites located in urban areas have been excluded.

For the project area, the impacts to heritage sites are expected to be of medium significance. However, this can be ameliorated by implementing mitigation measures, include isolating sites, relocating sites (e.g. burials) and excavating or sampling any significant archaeological material found to occur within the project area. The chances of further such material being found, however, are considered to be negligible. After mitigation, the overall impact significance would therefore be low.

• The potential impact that the proposed development might have, has been calculated and is presented in Table 3 below.

Table 3: Impact assessment

Table 3: Impact assessment						
	Naos Solar PV Project One: Construction Phase					
Impact assessment: As	Impact assessment: As no sites, features or objects of cultural historic significance have been					
identified in the project area, there would be no impact as a result of the proposed development.						
		Without mitigation	With mitigation			
Geographical Extent		Site (1)	Site (1)			
Probability		Unlikely (1)	Unlikely (1)			
Duration		Short term (1)	Short term (1)			
Intensity/Magnitude		Low (1)	Low (1)			
Reversibility		Completely reversible (1)	Completely reversible (1)			
Irreplaceable loss of resource	ces?	No loss of resources (1)	No loss of resources (1)			
Cumulative Effect		Negligible (1)	Negligible (1)			
Significance						
Site type	NHRA category	Field rating	Impact rating:			
			Before/After mitigation			
n/a	n/a	n/a	Positive Low (6)			
	Naos Colar DV D	roject One: Operation Phase	Positive Low (6)			
Impact accessment: Ac		or objects of cultural histori	s significance have been			
identified in the project a	area, there would b	e no impact as a result of the				
		Without mitigation	With mitigation			
Geographical Extent		Site (1)	Site (1)			
Probability		Unlikely (1)	Unlikely (1)			
Duration		Short term (1)	Short term (1)			
Intensity/Magnitude		Low (1)	Low (1)			
Reversibility		Completely reversible (1)	Completely reversible (1)			
Irreplaceable loss of resource	ces?	No loss of resources (1)	No loss of resources (1)			
Cumulative Effect		Negligible (1)	Negligible (1)			
Significance						
Site type	NHRA category	Field rating	Impact rating:			
	,	,	Before/After mitigation			
n/a	n/a	n/a	Positive Low (6)			
1			Positive Low (6)			

#### 8.2 Mitigation measures

Mitigation: means to anticipate and prevent negative impacts and risks, then to minimise them, rehabilitate or repair impacts to the extent feasible.

• For the current study, as no sites, features or objects of cultural significance were identified, and therefore no mitigation measures are proposed.

# 9. MANAGEMENT MEASURES

Heritage sites are fixed features in the environment, occurring within specific spatial confines. Any impact upon them is permanent and non-reversible. Those resources that cannot be avoided and are directly impacted by the proposed development can be excavated/recorded and a management plan can be developed for future action. Those sites that are not impacted on can be written into the management plan, whence they can be avoided or cared for in the future.

Sources of risk were considered with regards to development activities defined in Section 2(viii) of the NHRA that may be triggered and are summarised in Table 4A and 4B below. These issues formed the basis of the impact assessment described. The potential risks are discussed according to the various phases of the project below.

#### 9.1 Objectives

- Protection of archaeological, historical and any other site or land considered being of cultural value within the Project Area against vandalism, destruction and theft.
- The preservation and appropriate management of new discoveries in accordance with the NHRA, should these be discovered during construction activities.

The following shall apply:

- The contractors and workers should be notified that archaeological sites might be exposed during the construction activities;
- Should any heritage artefacts be exposed during excavation, work on the area where the artefacts were discovered, shall cease immediately and the Environmental Control Officer (ECO) shall be notified as soon as possible;
- All discoveries shall be reported immediately to a heritage practitioner so that an investigation and evaluation of the finds can be made. Acting upon advice from these specialists, the ECO will advise the necessary actions to be taken;
- Under no circumstances shall any artefacts be removed, destroyed or interfered with by anyone on the site
  other than by the ECO under the instructions of a qualified heritage specialists as per the protocols required
  by NHRA; and
- Contractors and workers shall be advised of the penalties associated with the unlawful removal of cultural, historical, archaeological or palaeontological artefacts, as set out in the NHRA, Section 51(1).

#### 9.2 Control

In order to achieve this, the following should be in place:

 A person or entity, e.g. the ECO, should be tasked to take responsibility for the maintenance of heritage sites. Any newfound heritage features shall be reported immediately to a heritage practitioner so that an investigation and evaluation of the finds can be made. Acting upon advice from these specialists, the ECO will advise the necessary actions to be taken. • In areas where the vegetation is threatening the heritage sites, e.g. growing trees pushing walls over, it should be removed, but only after permission for the methods proposed has been granted by the SAHRA. A heritage official should be part of the team executing these measures.

Table 4: Construction Phase: Environmental Management Programme for the project

Action required	Protection of heritage sites, features and objects				
Potential Impact	The identified risk is damage or changes to resources that are generally protected in terms of Sections 27, 28, 31, 32, 34, 35, 36 and 37 of the NHRA that may occur in the Project Area.				
Risk if impact is not mitigated	Loss or damage to sites, features or objects of cultural heritage significance				
Activity / issue	Mitigation: Action/control	Responsibility	Timeframe		
Removal of     Vegetation     Construction of     required infrastructure,     e.g. access roads, water     pipelines	See discussion in Section 9.1 above	Environmental Control Officer & the Contractor	During construction only		
Monitoring	See discussion in Section 9.2 above				

Table 5: Operation Phase: Environmental Management Programme for the project

Action required	Protection of heritage sites, features and objects				
Potential Impact	It is unlikely that the negative impacts identified for pre-mitigation will occur if the				
	recommendations are followed.				
Risk if impact is not	Loss or damage to sites, features or objects of cultural heritage significance				
mitigated					
Activity / issue	Mitigation: Action/control	Responsibility	Timeframe		
1. Additional	See discussion in Section 9.1	Environmental	During construction		
construction /	above	Control Officer	only		
development of					
required					
infrastructure, e.g.					
access roads, water					
pipelines					
2. Maintenance of					
infrastructure					
Monitoring	onitoring See discussion in Section 9.2 above				

# 9.3 Legal requirements

The legal requirements related to heritage specifically are specified in Section 3 of this report.

- For this proposed project, the assessment has determined that no sites, features or objects of heritage significance occur in the project area. Therefore, no permits are required from SAHRA or the PHRA.
- If heritage features are identified during construction, as stated in the management recommendations, these finds would have to be assessed by a specialist, after which a decision will be made regarding the application for relevant permits.

#### **10. CONSIDERATION OF ALTERNATIVES**

• The information presented below was taken from a technical document for Naos Solar PV Project One prepared by Environamics (2022):

The DEAT 2006 guidelines on 'assessment of alternatives and impacts' proposes the consideration of four types of alternatives namely, the no-go, location, activity, and design alternatives. It is however, important to note that the regulation and guidelines specifically state that only 'feasible' and 'reasonable' alternatives should be

explored. It also recognizes that the consideration of alternatives is an iterative process of feedback between the developer and EAP, which in some instances culminates in a single preferred project proposal. An initial site assessment was conducted by the developer the affected properties and the farm portions were found favorable due to its proximity to grid connections, solar radiation, ecology and relative flat terrain. These factors were then taken into consideration and avoided as far as possible.

The following alternatives were considered in relation to the proposed activity and all specialists should also make mention of these:

#### No-go alternative

This alternative considers the option of 'do nothing' and maintaining the status quo. The site is currently zoned for agricultural land uses. Should the proposed activity not proceed, the site will remain unchanged and will continue to be used for agricultural purposes. The potential opportunity costs in terms of alternative land use income through rental for energy facility and the supporting social and economic development in the area would be lost if the status quo persist.

#### **Location alternatives**

No other possible sites were identified on the affected property(ies) for the developments. This site is referred to as the preferred site. Some limited sensitive features occur on the site. The size of the site makes provision for the exclusion of any sensitive environmental features that may arise through the BA process to enable the appropriate placement of the infrastructure within the development footprint.

#### Technical alternatives: Powerlines

Connecting the array to the electrical grid requires transformation of the voltage from 33kV to 132kV. The normal components and dimensions of a distribution rated electrical substation will be required. A collector substation with a capacity of 132kV will also be required.

The onsite substation will be required on each site to step the voltage up to 132kV, after which the power will be evacuated into the national grid via the new proposed power line from the proposed collector substation to the 400kV Mercury Main Transmission Substation (MTS).

The power line route to connect each of the respective facilities to the 400kV Mercury Main Transmission Substation will be assessed within a 200m wide grid connection corridor. Six alternative routes are being considered.

Refer to the Figure 13 below.

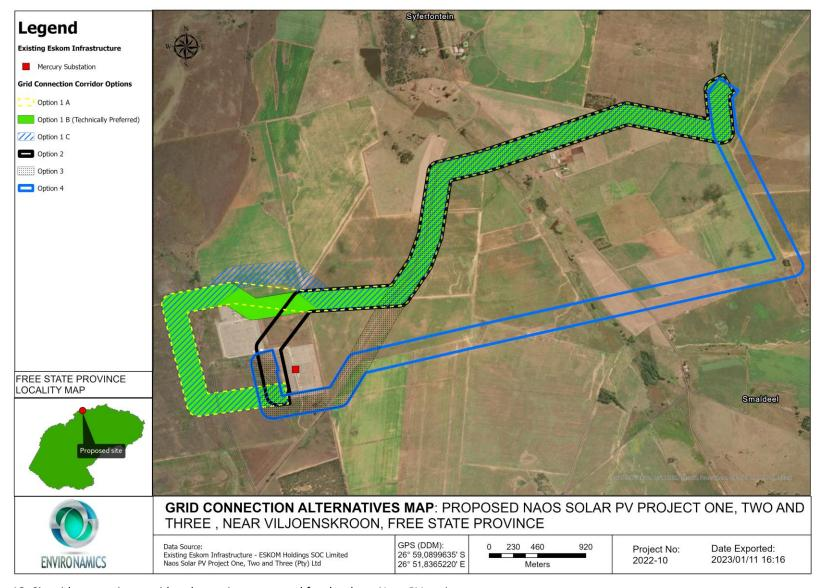


Figure 13: Six grid connection corridor alternatives proposed for the three Naos PV projects.

The lengths of the six power line alternatives are as follow:

- Power Line Alternative 1A up to 8km
- Power Line Alternative 1B (technically preferred) up to 8km
- Power Line Alternative 1C up to 8km
- Power Line Alternative 2 up to 7km
- Power Line Alternative 3 up to 7km
- Power Line Alternative 4 up to 7.5km

No sites of cultural significance were found in the proposed grid corridors. As such, the preferred alternative (Option 1B), is supported from a heritage point of view.

#### Technical alternatives: Main Access

In order to gain access to the site four alternative main access routes are being proposed for the development. These include the following:

- Preferred Access Road (Main Road) 12.6km
- Alternative 1 25.6km
- Alternative 2 27.5km
- Alternative 3 14.6km

The Preferred Access Road (Main Road) follows the S643, where it then crosses over the Vaal River via the Vermaasdrift Bridge and provides direct access to the projects via an existing gravel farm road. Upgrading of sections of the road to accommodate the construction traffic will be undertaken where required. This route is considered to be the shortest route to the site from the R502 regional road and is therefore considered to be the ideal route for the delivery of equipment.

Alternative 1 provides access to the sites from the south via the R76 regional road, which connects to a gravel farm road which further leads to the existing Vermaasdrift Road. This road is ideal for the delivery of equipment and specifically the transformers. Upgrading of sections of the road to accommodate the construction traffic will be undertaken where required.

Alternative 2 provides access to the sites from the south via the R76 regional road, which connects to a gravel farm road which provides direct access to the sites. This road is ideal for the delivery of equipment and specifically the transformers. Upgrading of sections of the road to accommodate the construction traffic will be undertaken where required.

Alternative 3 provides access to the sites from the west via the R76 regional road, which connects to a gravel farm road which crosses over the existing Vermaasdrift Road and provides direct access to the sites. This road is ideal for the delivery of equipment and specifically transformers. Upgrading of sections of the road to accommodate the construction traffic will be undertaken where required, and a section of new road of about 5km long and 8m wide will need to be undertaken.

The preferred alternatives are the use of the Main Road and Alternative 2 collectively for the projects as these two options provide the most technically sensible solution for the transportation of goods and services to and from the sites. It is therefore requested that the Main Road and Alternative 2 both be authorised for the developments.

Refer to the Figure below.

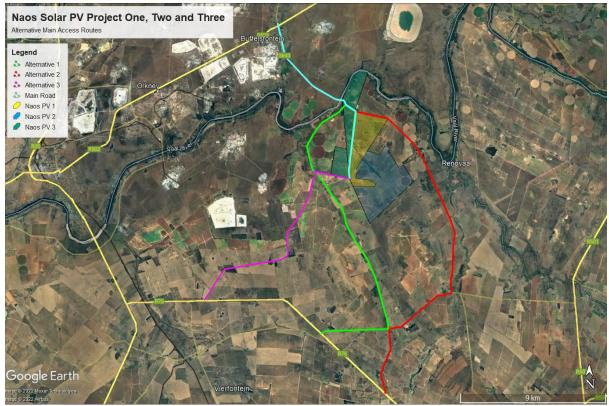


Figure 14: Main access route alternatives proposed for the three Naos PV projects.

No sites of cultural significance were found at one of the proposed access sites. As such, the preferred alternative (the use of the Main Road and Alternative 2 collectively), is supported from a heritage point of view.

# Design and layout alternatives

Design alternatives will be considered throughout the planning and design phase and specialist studies are expected to inform the final layout of the proposed development.

# **Technology alternatives**

There are several types of semiconductor technologies currently available and in use for PV solar panels. Two, however, have become the most widely adopted, namely crystalline silicon (Mono-facial and Bi-facial) and thin film. The technology that (at this stage) proves more feasible and reasonable with respect to the proposed solar facility is crystalline silicon panels, due to it being non-reflective, more efficient, and with higher durability. However, due to the rapid technological advances being made in the field of solar technology the exact type of technology to be used, such as bifacial panels, will only be confirmed at the onset of the project.

In terms of the type of panel to be installed, the panels will either be fixed tilt or tracking (single axis / dual axis).

# 11. CONCLUSIONS AND RECOMMENDATIONS

*Environamics* was appointed to conduct the basic assessment process for the development of the proposed Naos Solar PV Project One on Portion 1 of the Farm Waterford No. 573, in the Fezile Dabi District Municipality, Free State Province.

The project entails the generation of electrical power through photovoltaic (PV) panels. The total footprint of the project will be up to 550 hectares, including supporting infrastructure on site. Connection to the National Grid will be by a 132kV power line with a 200 wide grid corridor.

This report describes the methodology used, the limitations encountered, the heritage features that were identified and the recommendations and mitigation measures proposed relevant to this. The investigation consisted of a desktop study (archival sources, database survey, maps and aerial imagery) and a physical survey that also included the interviewing of relevant people. It should be noted that the implementation of the mitigation measures is subject to SAHRA/PHRA's approval.

The cultural landscape qualities of the region are made up of a pre-colonial element consisting of very limited Stone Age and Iron Age occupation, as well as a much later colonial (farmer) component, which also gave rise to an urban and industrial (mining) component.

## **Identified sites**

• No sites, features or objects of cultural significance were identified within the project area.

### Impact assessment and proposed mitigation measures

Impact analysis of cultural heritage resources under threat of the proposed development, is based on the present understanding of the development:

• For the current study, as no sites, features or objects of cultural significance were identified, and therefore no mitigation measures are proposed.

### Cumulative assessment

Heritage resources are sparsely distributed on the wider landscape with highly significant (Grade 1) sites being rare. Because of the low likelihood of finding further significant heritage resources in the area of the proposed for development and the generally low density of sites in the wider landscape the overall impacts to heritage are expected to be of generally low significance before mitigation.

For the project area, the impacts to heritage sites are expected to be of medium significance. However, this can be ameliorated by implementing mitigation measures, include isolating sites, relocating sites (e.g. burials) and excavating or sampling any significant archaeological material found to occur within the project area. The chances of further such material being found, however, are considered to be negligible. After mitigation, the overall impact significance would therefore be low.

# Legal requirements

The legal requirements related to heritage specifically are specified in Section 3 of this report.

- For this proposed project, the assessment has determined that no sites, features or objects of cultural heritage significance occur in the project area, therefore no permits are required from SAHRA or the PHRA.
- If heritage features are identified during construction, as stated in the management recommendation, these finds would have to be assessed by a specialist, after which a decision will be made regarding the application for relevant permits.

## Reasoned opinion as to whether the proposed activity should be authorised:

• From a heritage point of view, it is recommended that the Proposed Project be allowed to continue on acceptance of the conditions proposed below.

## Conditions for inclusion in the environmental authorisation:

- The Palaeontological Sensitivity Map (http://www.sahra.org.za/sahris/map/palaeo) indicate that the southern part of the project area has a very high sensitivity of fossil remains to be found and therefore a field assessment and protocol for finds is required.
- Should archaeological sites or graves be exposed during construction work, it must immediately be
  reported to a heritage practitioner so that an investigation and evaluation of the finds can be made.
  The appropriate steps to take are indicated in Section 9 of the report, as well as in the Management
  Plan: Burial Grounds and Graves, with reference to general heritage sites, in the Addendum,
  Section 13.5.

# 12.1 Data bases

Chief Surveyor General
Environmental Potential Atlas, Department of Environmental Affairs and Tourism.
Heritage Atlas Database, Pretoria
National Archives of South Africa
SAHRA Archaeology and Palaeontology Report Mapping Project (2009)
SAHRIS Database

### 12.2 Literature

Coetzee, F.P. 2012a. *Cultural Heritage Scoping (Predictive) Survey of the Proposed Kabi Vaalkop Solar Facility near Orkney, Dr Kenneth Kaunda District, North West Province*. Pretoria: Unpublished report.

Coetzee, F.P. 2012b. Cultural Heritage Scoping (Predictive) Survey of the Proposed Kabi Witkop Solar Facility near Orkney, Dr Kenneth Kaunda District, North West Province. Pretoria: Unpublished report.

Coetzee, F.P. 2012c. Cultural Heritage Survey of the Proposed Kabi Vaalkop Solar Facility near Orkney, Dr Kenneth Kaunda District, North West Province. Pretoria: Unpublished report.

Dreyer, J.J. 2005. Archaeological and historical investigation of the proposed residential developments on Subdivision 13 of the farm Pretoriuskraal 53, Viljoenskroon, Free State. Bloemfontein: Unpublished report.

Environamics, 2022. Project Description Document: The development of the proposed Naos Solar PV Project One, Naos Solar PV Project Two and Naos Solar PV Project Three, near Viljoenskroon, Free State Province.

Henderson, Z. & Koortzen, C. 2007. *Heritage assessment report mercury substation expansion, Zaaiplaats 190/3, Fezile Dabi (DC20) District, Free State, South Africa*. Bloemfontein: Unpublished report.

Huffman, T.N. 2005. *Archaeological assessment of the Mispah Tailings Dam expansion*. Johannesburg: Unpublished report.

Huffman, T.N. 2007. Handbook to the Iron Age. Scottsville: University of KwaZulu-Natal Press.

Mason, R.J. 1969. The Prehistory of the Transvaal. Johannesburg: Witwatersrand University Press.

Muncina, L. & Rutherford, M.C. 2006. *The Vegetation Map of South Africa, Lesotho and Swaziland*. Pretoria: SANBI.

Orton, J. 2016. Prehistoric cultural landscapes in South Africa: a typology and discussion. *South African Archaeological Bulletin* 71:119-129.

Standard Encyclopaedia of Southern Africa1973. Cape Town: Nasou Limited.

Van der Walt, J. 2007. Archaeological impact assessment: Township development on Subdivision of AH 19, Pretoriuskraal, Orkney, North West Province. Unpublished report: Johannesburg

Van der Walt, J. 2015. Archaeological Scoping Report for the Proposed Buffels Solar 1 SEF, Klerksdorp, North West Province. Modimole: Unpublished report.

Van der Walt, J. 2015. Archaeological Scoping Report for the Proposed Buffels Solar 2 SEF, Klerksdorp, North West Province. Modimole: Unpublished report.

Van Schalkwyk, J.A. 2003. *Mercury - Perseus 400 kV transmission line cultural heritage resources*. Pretoria: Unpublished report 2003/KH/008.

Van Schalkwyk, J.A. 2021. *Phase 1 Cultural Heritage Impact Assessment: The proposed Thakadu Solar Power Plant near Viljoenskroon, Free State Province*. Pretoria: Unpublished report 2021/JvS/093.

Van Schalkwyk, J.A. 2022a. *Phase 1 Cultural Heritage Impact Assessment: The proposed Phofu Solar Power Plant near Viljoenskroon, Free State Province*. Pretoria: Unpublished report 2022/JvS/013.

Van Schalkwyk, J.A. 2022b. *Phase 1 Cultural Heritage Impact Assessment: The proposed Nyarhi Solar Power Plant near Viljoenskroon, Free State Province*. Pretoria: Unpublished report 2022/JvS/014.

Vorster, L.P. 1981. *Grondbesit en grondgebruik by die Bakwena-Bamare-a-Phogole*. Ungepubliseerde D.Phil Proefskrif. Potchefstroom: Potchefstroomse Universiteit vir Christelike Höer Onderwys.

## 12.3 Archival sources, maps and aerial photographs

1: 50 000 Topographic maps Google Earth Aerial Photographs: Chief Surveyor-General http://artefacts.co.za http://www.adu.org.za http://www.sahra.org.za/sahris/map/palaeo

## 1. Indemnity and terms of use of this report

The findings, results, conclusions and recommendations given in this report are based on the author's best scientific and professional knowledge as well as available information. The report is based on survey and assessment techniques which are limited by time and budgetary constraints relevant to the type and level of investigation undertaken and the author reserve the right to modify aspects of the report including the recommendations if and when new information may become available from ongoing research or further work in this field, or pertaining to this investigation.

Although all possible care is taken to identify all sites of cultural importance during the investigation of study areas, it is always possible that hidden or sub-surface sites could be overlooked during the study. The author of this report will not be held liable for such oversights or for costs incurred as a result of such oversights.

Although the author exercises due care and diligence in rendering services and preparing documents, he accepts no liability and the client, by receiving this document, indemnifies the author against all actions, claims, demands, losses, liabilities, costs, damages and expenses arising from or in connection with services rendered, directly or indirectly by the author and by the use of the information contained in this document.

This report must not be altered or added to without the prior written consent of the author. This also refers to electronic copies of this report which are supplied for the purposes of inclusion as part of other reports, including main reports. Similarly, any recommendations, statements or conclusions drawn from or based on this report must make reference to this report. If these form part of a main report relating to this investigation or report, this report must be included in its entirety as an appendix or separate section to the main report.

## 2. Assessing the significance of heritage resources

A system for site grading was established by the NHRA and further developed by the South African Heritage Resources Agency (SAHRA 2007) and has been approved by ASAPA for use in southern Africa and was utilised during this assessment.

# 2.1 Significance of the identified heritage resources

According to the NHRA, Section 2(vi) the **significance** of a heritage sites and artefacts is determined by it aesthetic, architectural, historical, scientific, social, spiritual, linguistic or technical value in relation to the uniqueness, condition of preservation and research potential. It must be kept in mind that the various aspects are not mutually exclusive, and that the evaluation of any site is done with reference to any number of these.

# Matrix used for assessing the significance of each identified site/feature

4 CIT	F FVALUATION				
	E EVALUATION				
	storic value				
	nportant in the community, or pattern of history				
	it have strong or special association with the life or work of a person,	group or o	rganisation		
	portance in history				
	it have significance relating to the history of slavery				
	esthetic value				
	nportant in exhibiting particular aesthetic characteristics valued by a	community	or cultural		
group					
	ientific value				
Does	it have potential to yield information that will contribute to an under	standing of	f natural or		
	al heritage				
Is it ir	nportant in demonstrating a high degree of creative or technical achie	vement at	a particular		
perio					
	ocial value				
	it have strong or special association with a particular community or cu	Itural group	o for social,		
cultur	ral or spiritual reasons				
1.5 Ra	arity				
Does	it possess uncommon, rare or endangered aspects of natural or cultur	al heritage			
1.6 R	epresentivity				
Is it important in demonstrating the principal characteristics of a particular class of natural or					
cultural places or objects					
	tance in demonstrating the principal characteristics of a rang		dscapes or		
	onments, the attributes of which identify it as being characteristic of it				
Impo	tance in demonstrating the principal characteristics of human activitie	s (including	way of life,		
•	sophy, custom, process, land-use, function, design or technique) in the	ne environn	nent of the		
	n, province, region or locality.				
2. Spł	nere of Significance	High	Medium	Low	
Interr	national				
Natio	nal				
Provi	Provincial				
Regio	nal				
Local					
Speci	fic community				
3. Fie	d Register Rating				
1.	National/Grade 1: High significance - No alteration whatsoever without permit from SAHRA				
2.					
	provincial heritage authority.				
3.	Local/Grade 3A: High significance - Mitigation as part of development process not advised.				
4.	Local/Grade 3B: High significance - Could be mitigated and (part) retained as heritage				
	register site		<b>0</b> -		
5.	Generally protected 4A: High/medium significance - Should be mitiga	ted before	destruction		

6.	Generally protected 4B: Medium significance - Should be recorded before destruction	
7.	Generally protected 4C: Low significance - Requires no further recording before destruction	

#### 3. Method of Environmental Assessment

The environmental assessment aims to identify the various possible environmental impacts that could results from the proposed activity. Different impacts need to be evaluated in terms of its significance and in doing so highlight the most critical issues to be addressed.

Significance is determined through a synthesis of impact characteristics which include context and intensity of an impact. Context refers to the geographical scale i.e. site, local, national or global whereas intensity is defined by the severity of the impact e.g. the magnitude of deviation from background conditions, the size of the area affected, the duration of the impact and the overall probability of occurrence. Significance is calculated as shown in the Table below.

Significance is an indication of the importance of the impact in terms of both physical extent and time scale, and therefore indicates the level of mitigation required. The total number of points scored for each impact indicates the level of significance of the impact.

## **Impact Rating System**

Impact assessment must take account of the nature, scale and duration of impacts on the environment whether such impacts are positive or negative. Each impact is also assessed according to the project phases:

- planning
- construction
- operation
- decommissioning

Where necessary, the proposal for mitigation or optimisation of an impact should be detailed. A brief discussion of the impact and the rationale behind the assessment of its significance should also be included. The rating system is applied to the potential impacts on the receiving environment and includes an objective evaluation of the mitigation of the impact. In assessing the significance of each impact the following criteria is used:

**Table 1:** The rating system

NATURE				
Include a brief description of the impact of environmental parameter being assessed in the context				
of the project. This criterion includes a brief written statement of the environmental aspect being				
impacte	impacted upon by a particular action or activity.			
GEOGRA	PHICAL EXTENT			
This is de	efined as the area over which the	impact will be experienced.		
1	Site	The impact will only affect the site.		
2	Local/district	Will affect the local area or district.		
3	Province/region	Will affect the entire province or region.		
4	International and National	Will affect the entire country.		
PROBABILITY				
This describes the chance of occurrence of an impact.				
1	Unlikely	The chance of the impact occurring is extremely low (Less than a 25% chance of occurrence).		
2	Possible	The impact may occur (Between a 25% to 50% chance of occurrence).		
3	Probable	The impact will likely occur (Between a 50% to 75% chance of occurrence).		
4	Definite	Impact will certainly occur (Greater than a 75% chance of occurrence).		
DURATION				

This J	occribes the duration of the in	to Duration indicatos the lifetime of the impact as a small
	-	ts. Duration indicates the lifetime of the impact as a result
1	proposed activity. Short term	The impact will either disappear with mitigation or will be mitigated through natural processes in a span shorter than the construction phase $(0-1 \text{ years})$ , or the impact will last for the period of a relatively short construction period and a limited recovery time after construction, thereafter it will be entirely negated $(0-2 \text{ years})$ .
2	Medium term	The impact will continue or last for some time after the construction phase but will be mitigated by direct human action or by natural processes thereafter $(2 - 10 \text{ years})$ .
3	Long term	The impact and its effects will continue or last for the entire operational life of the development, but will be mitigated by direct human action or by natural processes thereafter (10 – 30 years).
4	Permanent	The only class of impact that will be non-transitory. Mitigation either by man or natural process will not occur in such a way or such a time span that the impact can be considered indefinite.
	SITY/ MAGNITUDE	
	pes the severity of an impact.	T
1	Low	Impact affects the quality, use and integrity of the system/component in a way that is barely perceptible.
2	Medium	Impact alters the quality, use and integrity of the system/component but system/component still continues to function in a moderately modified way and maintains general integrity (some impact on integrity).
3	High	Impact affects the continued viability of the system/ component and the quality, use, integrity and functionality of the system or component is severely impaired and may temporarily cease. High costs of rehabilitation and remediation.
4	Very high	Impact affects the continued viability of the system/component and the quality, use, integrity and functionality of the system or component permanently ceases and is irreversibly impaired. Rehabilitation and remediation often impossible. If possible rehabilitation and remediation often unfeasible due to extremely high costs of rehabilitation and remediation.
REVER	SIBILITY	
This de	escribes the degree to which an in	npact can be successfully reversed upon completion of the
propos	sed activity.	
1	Completely reversible	The impact is reversible with implementation of minor mitigation measures.
2	Partly reversible	The impact is partly reversible but more intense mitigation measures are required.
3	Barely reversible	The impact is unlikely to be reversed even with intense mitigation measures.
4	Irreversible	The impact is irreversible and no mitigation measures exist.
	ACEABLE LOSS OF RESOURCES	
This de	<i>.</i>	ources will be irreplaceably lost as a result of a proposed
1	No loss of resource	The impact will not result in the loss of any resources.
2	Marginal loss of resource	The impact will result in marginal loss of resources.
3	Significant loss of resources	The impact will result in significant loss of resources.

4	Complete loss of resources	The impact is result in a complete loss of all resources.		
CUMULATIVE EFFECT				
This des	This describes the cumulative effect of the impacts. A cumulative impact is an effect which in itself			
may not be significant but may become significant if added to other existing or potential impacts				
emanating from other similar or diverse activities as a result of the project activity in question.				
1	Negligible cumulative impact	The impact would result in negligible to no cumulative		
		effects.		
2	Low cumulative impact	The impact would result in insignificant cumulative		
		effects.		
3	Medium cumulative impact	The impact would result in minor cumulative effects.		
4	High cumulative impact	The impact would result in significant cumulative effects		
SIGNIFICANCE				

Significance is determined through a synthesis of impact characteristics. Significance is an indication of the importance of the impact in terms of both physical extent and time scale, and therefore indicates the level of mitigation required. The calculation of the significance of an impact uses the following formula: (Extent + probability + reversibility + irreplaceability + duration + cumulative effect) x magnitude/intensity.

The summation of the different criteria will produce a non-weighted value. By multiplying this value with the magnitude/intensity, the resultant value acquires a weighted characteristic which can be measured and assigned a significance rating.

Points	Impact significance rating	Description	
6 to 28	Negative low impact	The anticipated impact will have negligible negative	
		effects and will require little to no mitigation.	
6 to 28	Positive low impact	The anticipated impact will have minor positive effects.	
29 to 50	Negative medium impact	The anticipated impact will have moderate negative	
		effects and will require moderate mitigation measures.	
29 to 50	Positive medium impact	The anticipated impact will have moderate positive	
		effects.	
51 to 73	Negative high impact	The anticipated impact will have significant effects and	
		will require significant mitigation measures to achieve an	
		acceptable level of impact.	
51 to 73	Positive high impact	The anticipated impact will have significant positive	
		effects.	
74 to 96	Negative very high impact	The anticipated impact will have highly significant effects	
		and are unlikely to be able to be mitigated adequately.	
		These impacts could be considered "fatal flaws".	
74 to 96	Positive very high impact	The anticipated impact will have highly significant	
		positive effects.	

## 4. Mitigation measures

• Mitigation: means to anticipate and prevent negative impacts and risks, then to minimise them, rehabilitate or repair impacts to the extent feasible.

Impacts can be managed through one or a combination of the following mitigation measures:

- Avoidance
- Investigation (archaeological)
- Rehabilitation
- Interpretation
- Memorialisation
- Enhancement (positive impacts)

For the current study, the following mitigation measures are proposed, to be implemented only if any of the identified sites or features are to be impacted on by the proposed development activities:

- (1) Avoidance/Preserve: This is viewed to be the primary form of mitigation and applies where any type of development occurs within a formally protected or significant or sensitive heritage context and is likely to have a high negative impact. This measure often includes the change / alteration of development planning and therefore impact zones in order not to impact on resources. The site should be retained *in situ* and a buffer zone should be created around it, either temporary (by means of danger tape) or permanently (wire fence or built wall). Depending on the type of site, the buffer zone can vary from
  - o 10 metres for a single grave, or a built structure, to
  - o 50 metres where the boundaries are less obvious, e.g. a Late Iron Age site.
- (2) Archaeological investigation/Relocation of graves: This option can be implemented with additional design and construction inputs. This is appropriate where development occurs in a context of heritage significance and where the impact is such that it can be mitigated. Mitigation is to excavate the site by archaeological techniques, document the site (map and photograph) and analyse the recovered material to acceptable standards. This can only be done by a suitably qualified archaeologist.
  - This option should be implemented when it is impossible to avoid impacting on an identified site or feature.
  - This also applies for graves older than 60 years that are to be relocated. For graves younger than 60 years a permit from SAHRA is not required. However, all other legal requirements must be adhered to.
    - Impacts can be beneficial e.g. mitigation contribute to knowledge
- (3) Rehabilitation: When features, e.g. buildings or other structures are to be re-used. Rehabilitation is considered in heritage management terms as an intervention typically involving the adding of a new heritage layer to enable a new sustainable use.
  - The heritage resource is degraded or in the process of degradation and would benefit from rehabilitation.
  - Where rehabilitation implies appropriate conservation interventions, i.e. adaptive reuse, repair and maintenance, consolidation and minimal loss of historical fabric.
    - Conservation measures would be to record the buildings/structures as they are (at a particular point in time). The records and recordings would then become the 'artefacts' to be preserved and managed as heritage features or (movable) objects.
    - This approach automatically also leads to the enhancement of the sites or features that are re-used.

- (4) Mitigation is also possible with additional design and construction inputs. Although linked to the previous measure (rehabilitation) a secondary though 'indirect' conservation measure would be to use the existing architectural 'vocabulary' of the structure as guideline for any new designs.
  - o The following principle should be considered: heritage informs design.
    - This approach automatically also leads to the enhancement of the sites or features that are re-used.
- (5) No further action required: This is applicable only where sites or features have been rated to be of such low significance that it does not warrant further documentation, as it is viewed to be fully documented after inclusion in this report.
  - Site monitoring during development, by an ECO or the heritage specialist are often added to this recommendation to ensure that no undetected heritage/remains are destroyed.

#### 5. Management Plan: Burial Grounds and Graves, with reference to general heritage sites

## 1. Background

Burial grounds and graves are viewed as having high emotional and sentimental value and accordingly always carry a high cultural heritage significance rating. Best practice principles dictate that they should preferably be preserved *in situ*. It is only when it is unavoidable and the site cannot be retained, that the graves should be exhumed and relocated after all due processes had been successfully implemented.

For retaining the burial sites and graves, the SAHRA Burial Grounds and Graves (BGG) unit requires a detailed Heritage Management Plan (HMP) clearly outlining a grave management plan that provides details of grave management and access protocols. In addition, the HMP should also provide detailed change finds protocol or procedures in the case of the identification human remains.

The primary aim of the Burial Grounds and Graves Management Plan therefore is to assist in the implementation of mitigation measures to reduce potential negative impacts through the modification of the proposed project development design.

## 2. Legal Implications

South Africa's unique and non-renewable archaeological and palaeontological heritage sites, inclusive of burial grounds and graves, are 'generally' protected in terms various laws and by-laws:

Nationally: National Heritage Resources Act, No. 25 of 1999;

In addition, the following also refer specifically to burial grounds and graves:

- Human Tissue Act, No. 65 of 1983;
- Section 46 of the National Health Act, No. 61 of 2003;
- Removal of Graves and Dead Bodies Ordinance (Ordinance No. 7 of 1925)
- By-laws:
  - o R363 of 2013: Regulations Relating to the Management of Human Remains
  - Local Authorities Notice 34 of 2017, Cemeteries, Crematoria and Funeral Undertakers By-Laws as per Provincial Gazette of 7 April 2017 No. 2800.

In terms of the National Heritage Resources Act, No. 25 of 1999, graves and burial grounds are divided into the following categories:

- Ancestral graves;
- Royal graves and graves of traditional leaders;
- Graves of victims of conflict;
- Graves of individuals designated by the Minister by notice in the Gazette;
- Historical graves and cemeteries; and
- Other human remains which are not covered in terms of the Human Tissue Act, 1983 (Act No. 65 of 1983);

In terms of Section 36(3) of the National Heritage Resources Act, no person may, without a permit issued by the relevant heritage resources authority:

- Destroy, damage, alter, exhume or remove from its original position of otherwise disturb the grave of a victim of conflict, or any burial ground or part thereof which contains such graves;
- Destroy, damage, alter, exhume or remove from its original position or otherwise disturb any grave or burial ground older than 60 years which is situated outside a formal cemetery administered by a local authority; or
- Bring onto or use at a burial ground or grave referred to in paragraph (a) or (b) any excavation, or any equipment which assists in the detection or recovery of metals.

Marked graves younger than 60 years do not fall under the protection of the NHRA (Act No. 25 of 1999) with the result that exhumation, relocation and reburial can be conducted by a register undertaker. This will include logistical aspects such as social consultation, purchasing of plots in cemeteries, procurement of coffins, etc.

Marked graves older than 60 years are protected by the NHRA (Act No. 25 of 1999) an as a result an archaeologist must be in attendance to assist with the exhumation and documentation of the graves. Unmarked graves are by default regarded as older than 60 years and therefore also falls under the NHRA (Act No. 25 of 1999, Section 36).

## 3. Management Plan

### 3.1 Definitions

Heritage Site Management: Heritage site management is the control of the elements that make up physical and social environment of a site, its physical condition, land use, human visitors, interpretation, etc. Management may be aimed at preservation or, if necessary, at minimizing damage or destruction or at presentation of the site to the public. A site management plan is designed to retain the significance of the place. It ensures that the preservation, enhancement, presentation and maintenance of the place/site is deliberately and thoughtfully designed to protect the heritage values of the place (from: SAHRA Site management plans: guidelines for the development of plans for the management of heritage sites or places).

*Mitigation:* means to anticipate and prevent negative impacts and risks, then to minimise them, rehabilitate or repair impacts to the extent feasible.

3.2 Heritage management plan (HMP)

# 3.2.1 Phase 1: Site identification and verification

This part of the process usually take place during the Phase 1 heritage impact assessment and is discussed in Section 7 of the main body of the HIA.

Locality and identification:

- The location of the identified site (e.g. farm name, GPS coordinates) is given;
- Determination of the number of graves and the date range of the burials.

The physical condition of the site is also described in terms of:

- The condition of the burial grounds and graves, e.g. has the headstones been pushed over;
- The approximate number of graves and the date range of the graves;
- Is the site fenced off;
- Is there access to the site, in the case it is fenced off;
- Has the site recently been visited by next of kin or other individuals;
- The status of the vegetation cover on the site.

### 3.2.2 Phase 2: Determination of the potential impact on the identified sites

Identified impacts on the graves and burial sites are calculated and discussed in Section 8.1 of the main body of the HIA.

The second phase consists of information that should be collected in order to develop the conservation management plan. This includes:

- The needs of the client;
- External needs, i.e. the next of kin;
- Requirements for the maintenance of the cultural significance.

From the above an evaluation is made of the impact of the proposed development project on the status of each of the identified burial grounds and graves.

## 3.2.3 Phase 3: Mitigation measures

Proposed mitigation measures for each identified burial ground or graves are developed and is discussed in the main body of the HIA (Section 8.2).

The main aim of the mitigation measures, as far as is feasible, is to remove any physical, direct impacts on the burial grounds and graves.

- A minimum buffer of 20m must be established around known burial grounds and graves for the
  duration of the mining/construction phase. This is relevant where the burial site has been static for
  a considerable period of time and has already been fenced off;
- In cases the burial site is still in use and might expand in the future and is not fenced off, a minimum buffer of 100m should be implemented;
- In the case where blasting takes place during mining activities, the buffers should increase correspondingly to 200m;
- The buffers must be clearly demarcated, and signage placed during the construction/mining period;
- Access to the graves should be allowed to the descendants. However, they should adhere to the
  managing authorities' conditions regarding permissions, appointments, health, environment and
  safety.
- The areas with graves should be kept clean and the grass short so that visitors may enter it without any concerns.
  - However, this might create problems as in many cases not all graves are well-marked, carrying the possibility that they might inadvertently be damaged and therefore contractors/landowners might not be will to accept this responsibility. The descendants should therefore be held responsible for the maintenance of the site.
- Sites that are located close to access/haul roads might need additional mitigation. All personnel and especially drivers of heavy haul vehicles should be informed where these sites are, and they should keep to the speed limits (usually 30km/h on mining sites);
- Any change in the development layout, future development plans, condition of the grave sites and individual graves should immediately be reported to the heritage inspector/SAHRA for guidance;
- Relevant strategies should be put in place for the managing of the burial grounds and graves after
  the closure of the mine or the completion of the project. It needs to be stated that the land-owner
  or developer always will be responsible for the preservation of the site. Therefore, measures
  should be put in place to ensure that the site is handled appropriately after closure, which, in
  essence would entail the continuation measures already put in place;

## 3.3 Management strategy

A general approach to this is set out in Section 9 of the main body of the HIA report and is equally applicable to general heritage sites and feature as well as to burial grounds and graves.

A strategy for the implementation of the conservation plan is developed:

- A heritage practitioner should be appointed to develop a heritage induction program and conduct training for the ECO, as well as team leaders, in the identification of heritage resources and artefacts;
- Known sites must be demarcated and fenced off and signage placed during the construction/mining period;
- This management strategy should be applicable to the construction, operation as well as the post operation phases of the development/mining activities.
- Relevant strategies should be put in place for the managing of the burial grounds and graves after the closure of the mine or the completion of the project. It needs to be stated that the land-owner or developer always will be responsible for the preservation of the site. Therefore, measures should be put in place to ensure that the site is handled appropriately after closure, which, in essence would entail the continuation measures already put in place;
- The managing authority should be able to regularly inspect the sites in order to ensure that construction and other such activities do not damage the graves;
  - SAHRA and the relevant PHRA are the competent authorities responsible for the regulation of the HMP in terms of the national legislative framework. The NHRA states:
    - 36(1) Where it is not the responsibility of any other authority, SAHRA must conserve and generally care for burial grounds and graves protected in terms of this section, and it may make the necessary arrangement for their conservation as they see fit.

## 4. Relocation of graves

Once it has been decided to relocate particular graves, the following steps should be taken:

- Notices of the intention to relocate the graves need to be put up at the burial site for a period of 60 days. This should contain information where communities and family members can contact the developer/archaeologist/public-relations officer/undertaker. All information pertaining to the identification of the graves needs to be documented for the application of a SAHRA permit. The notices need to be in at least 3 languages, English, and two other languages. This is a requirement by law.
- Notices of the intention needs to be placed in at least two local newspapers and have the same information as the above point. This is a requirement by law.
- Local radio stations can also be used to try contact family members. This is not required by law, but is helpful in trying to contact family members.
- During this time (60 days) a suitable cemetery need to be identified close to the development area or otherwise one specified by the family of the deceased.
- An open day for family members should be arranged after the period of 60 days so that they can gather to discuss the way forward, and to sort out any problems. The developer needs to take the families requirements into account. This is a requirement by law.
- Once the 60 days has passed and all the information from the family members have been received, a permit can be requested from SAHRA. This is a requirement by law.
- Once the permit has been received, the graves may be exhumed and relocated.
- All headstones must be relocated with the graves as well as any items found in the grave.

Information needed for the SAHRA permit application:

- The permit application needs to be done by an archaeologist.
- A map of the area where the graves have been located.
- A survey report of the area prepared by an archaeologist.
- All the information on the families that have identified graves.
- If graves have not been identified and there are no headstones to indicate the grave, these are then unknown graves and should be handled as if they are older than 60 years. This information also needs to be given to SAHRA.
- A letter from the landowner giving permission to the developer to exhume and relocate the graves.
- A letter from the new cemetery confirming that the graves will be reburied there.

Details of the farm name and number, magisterial district and GPS coordinates of the gravesite.

## 5. Defining next of kin

An extensive Burial Grounds and Graves Consultation process must be implemented in accordance with NHRA Regulations to identify bona fide next of kin and reach agreement regarding relocation of graves.

Anthropologically speaking three type of kin are distinguished: patrilineal (called *agnates*), maternal (*uterine* kin) and kin by marriage (*affines*). All three categories have their important part to play in social life

In terminologies used in the west the close-knit group of family members is clearly marked off from other kin - family terms, such as 'father', 'mother', 'brother' and 'sister' are never used for aunts, uncles and cousins.

In many non-western societies this is not the case and the family is merged with the wider group of kin and the family terms are applied much more widely. Next of kin for the Southern Bantu-language speakers is based on a classificatory system where a man uses a term to refer to three significant relatives – his father, his father's brother and his mother's brother.

For example, a man (A) may call his father's brother (i.e. uncle) also a father. All of that latter person's children will then also be called his (A) brothers and sisters, prohibiting him from marrying any of them (however, *vide* preferred marriages). In Anthropology this system is referred to as the Iroquois system (with reference to the North American Indian tribe where it was first described). When a man calls his father's brother 'father' a suffix is usually added to indicate whether he is an elder or junior brother (e.g. (*ra*)*mogolo* = elder brother; (*ra*)*ngwane* = junior brother; also (*ra*)*kgadi* = younger sister; (*ma*)*lome* = mother's brother)(SePedi terminology is used).

Consultants having to relocate graves might find it confusing if they do not have insight into this complex system of kinship, where, for example a single individual can have more than one father or mother.

# 6. Chance find procedures

A general approach to this is set out in Section 9 of the main body of the HIA report and is equally applicable to general heritage sites and features as to burial grounds and graves.

- A heritage practitioner should be appointed to develop a heritage induction program and conduct training for the ECO, as well as team leaders, in the identification of heritage resources and artefacts;
- An appropriately qualified heritage consultant should be identified to be called upon if any possible heritage resources or artefacts are identified;
- Should an archaeological site or cultural material be discovered during construction (or operation), the area should be demarcated, and construction activities be halted;
- The qualified archaeologist will then need to come out to the site and evaluate the extent and importance of the heritage resources and make the necessary recommendations for mitigating the find and impact on the heritage resource;
- The contractor therefore should have some sort of contingency plan so that operations could move elsewhere temporarily while the material and data are recovered;
- Should the heritage consultant conclude that the find is a heritage resource protected in terms of the NHRA (1999) Sections 34, 35, 37 and NHRA (1999) Regulations (Regulation 38, 39, 40), he or she should notify SAHRA and/or the relevant PHRA;

- Based on the comments received from SAHRA and/or the PHRA, the heritage consultant would present the relevant terms of reference to the client for implementation;
- Construction/Operational activities can commence as soon as the site has been cleared and signed off by the archaeologist.

#### 7. Curriculum vitae

# Johan Abraham van Schalkwyk

# **Personal particulars**

Date of birth: 14 April 1952
Identity number: 520414 5099 08 4
Marital status: Married; one daughter

Nationality: South African

#### **Current address: home**

62 Coetzer Ave, Monument Park, Pretoria, 0181

Mobile: 076 790 6777; E-mail: jvschalkwyk@mweb.co.za

## Qualifications

1995	DLitt et Phil	(Anthropology).	University	of South Africa

1985 MA (Anthropology), University of Pretoria

1981 BA (Hons), Anthropology, University of Pretoria

1979 Post Graduate Diploma in Museology, University of Pretoria

1978 BA (Hons), Archaeology, University of Pretoria

1976 BA, University of Pretoria

### Non-academic qualifications

12th HSRC-School in Research Methodology - July 1990

Dept. of Education and Training Management Course - June 1992

Social Assessment Professional Development Course - 1994

Integrated Environmental Management Course, UCT - 1994

# **Professional experience**

**Private Practice** 

2017 - current: Professional Heritage Consultant

## National Museum of Cultural History

- 1992 2017: Senior researcher: Head of Department of Research. Manage an average of seven researchers in this department and supervise them in their research projects. Did various projects relating to Anthropology and Archaeology in Limpopo Province, Mpumalanga, North West Province and Gauteng. Headed the Museum's Section for Heritage Impact Assessments.
- 1978 1991: Curator of the Anthropological Department of the Museum. Carried out extensive fieldwork in both anthropology and archaeology

# Department of Archaeology, University of Pretoria

1976 - 1977: Assistant researcher responsible for excavations at various sites in Limpopo Province and Mpumalanga.

## Awards and grants

- 1. Hanisch Book Prize for the best final year Archaeology student, University of Pretoria 1976.
- 2. Special merit award, National Cultural History Museum 1986.
- 3. Special merit award, National Cultural History Museum 1991.
- 4. Grant by the Department of Arts, Culture, Science and Technology, to visit the various African countries to study museums, sites and cultural programmes 1993.
- 5. Grant by the USA National Parks Service, to visit the United States of America to study museums, sites, tourism development, cultural programmes and impact assessment programmes 1998.
- 6. Grant by the USA embassy, Pretoria, under the Bi-national Commission Exchange Support Fund, to visit cultural institutions in the USA and to attend a conference in Charleston 2000.
- 7. Grant by the National Research Foundation to develop a model for community-based tourism 2001.
- 8. Grant by the National Research Foundation to develop a model for community-based tourism 2013. In association with RARI, Wits University.

### **Publications**

Published more than 70 papers, mostly in scientifically accredited journals, but also as chapters in books.

#### **Conference Contributions**

Regularly presented papers at conferences, locally as well as internationally, on various research topics, ranging in scope from archaeology, anthropological, historical, cultural historical and tourism development.

## **Heritage Impact Assessments**

Since 1992, I have done more than 2000 Phase 1 and Phase 2 impact assessments (archaeological, anthropological, historical and social) for various government departments and developers. Projects include environmental management frameworks, roads, pipeline-, and power line developments, dams, mining, water purification works, historical landscapes, refuse dumps and urban developments.

### **Latest publications**

Van Schalkwyk, J.A. 2020. A cognitive approach to ordering of the world: some case studies from the Sotho- and Tswana-speaking people of South Africa. In Whitley, D.S., Loubser, J.H.N. & Whitelaw, G. (eds.) *Cognitive Archaeology. Mind, Ethnography, and the Past in South African and Beyond.* London: Routledge. Pp. 184-200.

Namono, C. & Van Schalkwyk, J.A. 2020. Appropriating colonial dress in the rock art of the Makgabeng plateau, South Africa. In Wingfield, C., Giblin, J. & King, R. (eds) *The pasts and presence of art in South Africa: Technologies, Ontologies and Agents*. University of Cambridge: McDonald Institute for Archaeological Research. Pp. 51-62.