

P.O. Box 12910 BRANDHOF 9324 Bloemfontein dreyerj@telkomsa.net

Tel: 051-444 1187 Fax: 051-444 4395 Cell: 083 357 7982

24 MARCH 2007

ARCHAEOLOGICAL AND CULTURAL HERITAGE ASSESSMENT OF THE PROPOSED RESIDENTIAL DEVELOPMENTS AT CLOCOLAN, FREE STATE

EXECUTIVE SUMMARY

Residential developments are planned at Clocolan, Free State. The area of development lies adjacent to the existing township of Hlohloloane. There is a cemetery in the area and the surroundings are clearly disturbed by refuse dumping and trenching activities.

No archaeological or any cultural remains were found at the site.

Mitigation measures are not necessary and I recommend that the proposed developments and planning of the site may proceed.

INTRODUCTION AND DESCRIPTION

INVESTIGATION

The site for the proposed residential developments at Hlohloloane at Clocolan was visited on 23 February 2007. Mr Piet de Bie from Phethogo Consultants, Bloemfontein, gave directions to the site.

The area was examined for possible archaeological and historical material and to establish the potential impact on any cultural material that might be found. The Heritage Impact Assessment (HIA) is done in terms of the National Heritage Resources Act (NHRA), (25 of 1999) and under the Environmental Conservation Act, (73 of 1989).

LOCALITY

The proposed residential developments are planned at the township of Hlohloloane, at Clocolan, Free State (Map 1). The placing of the residential developments at Hlohloloane, will be located to the south east of the existing township bordering on the cemetery (Map 2).

The following GPS coordinates (Cape scale) were taken (Surveyor-General 1973):

A	28°55'12"S. 027°33'32"E Altitude 1592m (Figs.1&2).
В	28°55'19"S. 027°33'25"E Altitude 1592m (Figs.3&4).
С	(Figs.5&6).

RESULTS

The planned developments will extend the township of Hlohloloane, at Clocolan, Free State.

The area covers open fields which are used as grazing fields by the stock keeping people of the township.

Rubbish dumps and refuse trenches occur in the area proposed for development. It is not clear how this situation is going to be handled by the planners and the authorities.

No archaeological or any cultural remains were found at the site during the investigation.

IMPACT ASSESSMENT

No indication of any archaeological or historical material was found in the proposed area.

The residential developments at Hohloloane, Clocolan, will have no impact on any archaeological or cultural heritage remains at the site.

RECOMMENDATIONS

There are no obvious reasons to delay the commencement of further planning and development of the site and I recommend that the proposed residential developments should proceed.

MITIGATION

Concerning the area for the proposed developments, no mitigation measures will be required.

ACKNOWLEDGEMENTS

I thank Mr Piet de Bie of Phethogo Consulting, Bloemfontein, for involving me in the project.

SELECT BIBLIOGRAPHY:

DEACON, J. 1992. Archaeology for Planners, Developers and Local Authorities. Cape Town: National Monuments Council.

DREYER, J. 1996. Introduction to Free State Iron Age Archaeology. In: Guide to archaeological sites in the Free State and Lesotho. Southern African Association of Archaeologists (SA3), 14th Biennial Conference, Bloemfontein, Post-conference tour 5-8 July 1996. Bloemfontein: National Museum.

DREYER, J. 2000. Mountains and Rivers of the Free State - Manual for field research / Berge en Riviere van die Vrystaat – Handleiding vir veldnavorsing. Bloemfontein: University of the Free State, Department of Anthropology, Occasional Paper No. 2.

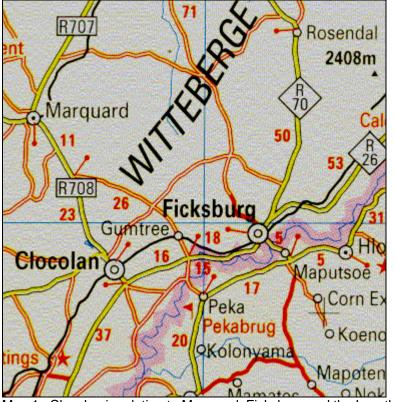
HUMPHREYS, A.J.B. 1986. Searching for the past. Cape Town: David Philip.

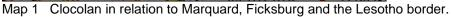
MAGGS, T.M. 1976. Iron Age Communities of the Southern Highveld. Pietermaritzburg: Natal Museum.

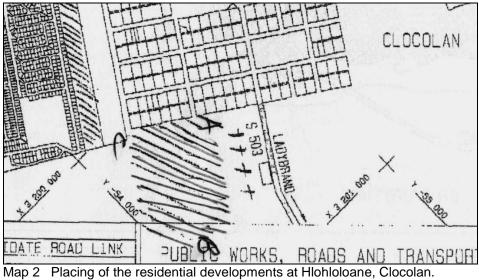
PISTORIUS, J.C.C. 1994. Eskom Archaeological Site Identification Guide. Johannesburg: Eskom.

SURVEYOR-GENERAL O.F.S. 1973. Index of Orange Free State Farms. Bloemfontein.

LIST OF ILLUSTRATIONS:







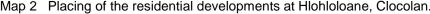




Fig.1 Point A at the eastern position adjacent to the cemetery.



Fig.2 View of the proposed area at Point A facing west.



Fig.3 View from point B facing south.



Fig.4 View from point B facing towards the cemetery.



Fig.5 View from point C facing west.



Fig.6 View from point C.



Fig.7 Refuse dumps occur in the area of development.



Fig.8 The rubbish dump in the area of development.



Fig.9 Another trench for refuse disposal in the proposed area of development.