

AFRICAN HERITAGE CONSULTANTS CC

2001/077745/23

DR. UDO S KÜSEL

Tel/fax: (012) 567 6046 P.O. Box 652 Cell: 082 498 0673 Magalieskruin

E-mail: udo.heritage@absamail.co.za 0150

18 October 2007

CULTURAL HERITAGE RESOURCES IMPACT ASSESSMENT OF PORTION 11 (A PORTION OF PORTION 2) OF THE FARM EVERT 5 JU HAZYVIEW MPUMALANGA

1. **DEFINITION**

The broad generic term *Cultural Heritage Resources* refers to any physical and spiritual property associated with past and present human use or occupation of the environment, cultural activities and history. The term includes sites, structures, places, natural features and material of palaeontological, archaeological, historical, aesthetic, scientific, architectural, religious, symbolic or traditional importance to specific individuals or groups, traditional systems of cultural practice, belief or social interaction.

2. PROTECTED SITES IN TERMS OF THE NATIONAL HERITAGE RESOURCES ACT, ACT NO. 25 OF 1999

The following are the most important sites and objects protected by the National Heritage Act:

- a. Structures or parts of structures older than 60 years.
- b. Archaeological sites and objects.
- c. Palaeontological sites.
- d. Meteorites.
- e. Ship wrecks.
- f. Burial grounds.
- g. Graves of victims of conflict.
- h. Public monuments and memorials.

- i. Structures, places and objects protected through the publication of notices in the Gazette and Provincial Gazette.
- j. Any other places or object, which are considered to be of interest or of historical or cultural significance.
- k. Geological sites of scientific or cultural importance.
- 1. Sites of significance relating to the history of slavery in South Africa.
- m. Objects to which oral traditions are attached.
- n. Sites of cultural significance or other value to a community or pattern of South African history.

3. METHODOLOGY

All relevant maps and documents on the site were studied. The site was visited and visually inspected.

4. RESULTS

The proposed development area is at present used as a holiday resort. The original farm settlement with its outbuildings was built some fifty years ago according to the present owner. The rest of the farm has to a large extent been intensively farmed. This would have destroyed any possible heritage sites.

No important cultural heritage resources could be found on Portion 11 of the farm Evert 5 JU

The grave of the previous owner Coenraad Vlietstra was found at S25° 01' 52.4" and E31° 03' 02.9" (see photograph). He died on the 22 October 1989. The family will apply for a permit to rebury the remains in an existing cemetery.

5. CONCLUSION

There are no important cultural heritage resources on Portion 11 of the farm Evert 5 JU Hazyview.

6. RECOMMENDATIONS

There is no objection to the proposed development from a cultural heritage resources point of view. The one grave on the property should be moved to an existing cemetery in accordance with the legislation concerning human remains (see annexure attached).

If during construction any cultural heritage resources or graves are unearthed all work has to be stopped until the site has been inspected and mitigated by a cultural heritage practitioner.

7. SITE INFORMATION

Owners contact details:

Gatekeeper Asset Management Ltd.

Developers contact details:

Johan Hooper Tel: (021) 863 4481 Fax: (021) 863 2741

E-mail: johan@gatekeeperltd.co.za

Consultants contact details:

African EPA Tel: (012) 366 0100 P.O. Box 13776 Fax: (012) 366 0111

Hatfield E-mail: zvw@aepa.co.za

0028

Type of development (e.g. low cost housing project, mining etc.)

Residential

Whether rezoning and/or subdivision of land is involved:

No

Full location of Province, Magisterial District/Local Authority, property (e.g. farm, erf name and number:

Portion 11 (a Portion of Portion 2) of the Farm Evert 5 JU Hazywiew Mbombela Local Municipality

Location map must have the polygon of the area to be surveyed on it and full geographical coordinates for all relevant points and where applicable indication of the area to be developed (footprint):

Attached

8. REFERENCES

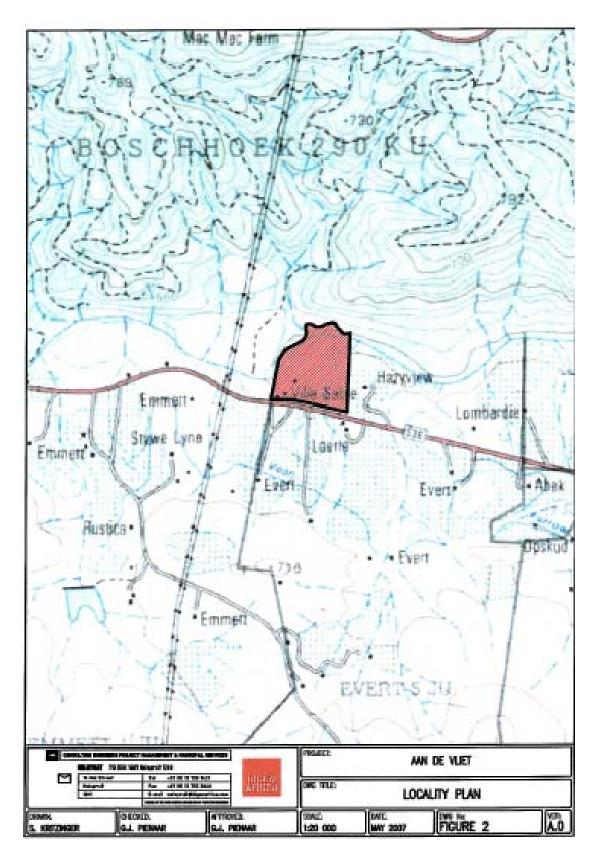
- Archaeological database of the National Cultural History Museum Pretoria.
- Map 1/50 000 2531 AA Kiepersol.

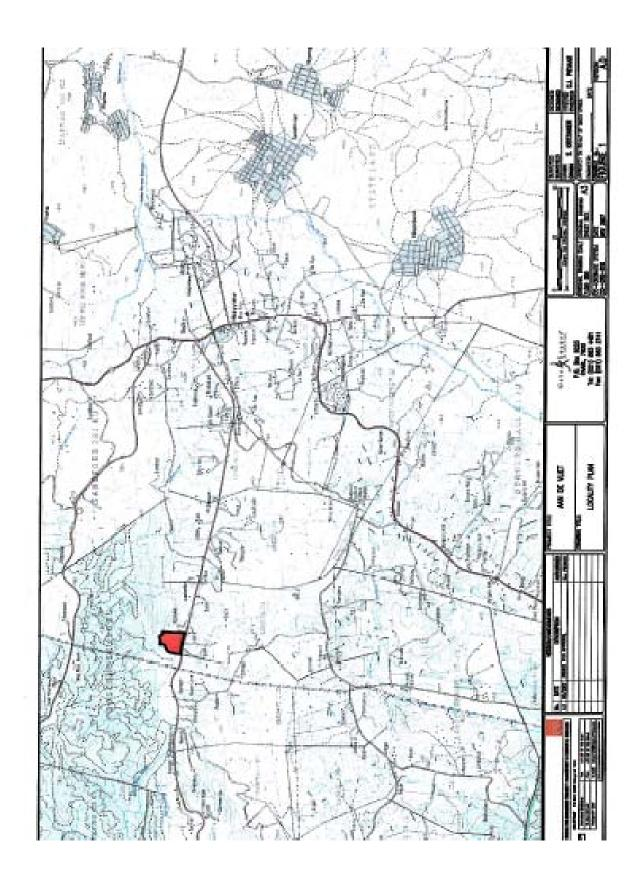
PHOTOGRAPH

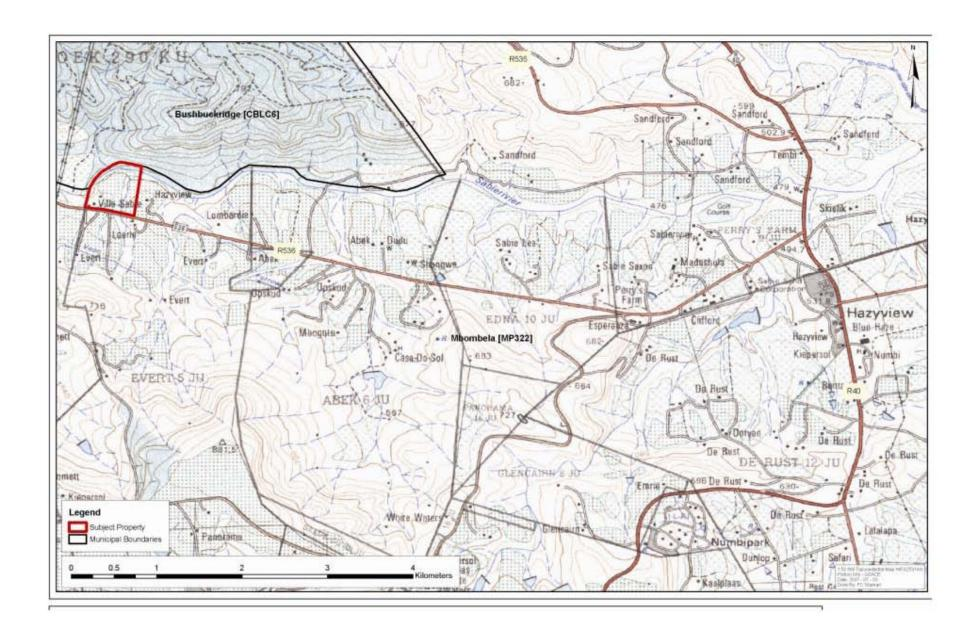


The tombstone of Coenraad Vlietsta

MAPS







ANNEXURE A

ARCHAEOLOGY, GRAVES AND THE LAW

- In terms of Section 36(3) of the National Heritage Resources Act, no person may, without a permit issued by the relevant heritage resources authority:
 - (a) destroy, damage, alter, exhume or remove from its original position of otherwise disturb the grave of a victim of conflict, or any burial ground or part thereof which contains such graves;
 - (b) destroy, damage, alter, exhume or remove from its original position or otherwise disturb any grave or burial ground older than 60 years which is situated outside a formal cemetery administered by a local authority; or
 - (c) bring onto or use at a burial ground or grave referred to in paragraph (a) or (b) any excavation, or any equipment which assists in the detection or recovery of metals.
- Human remains that are less than 60 years old are subject to provisions of the Human Tissue Act (Act 65 of 1983) and to local regulations.
- Exhumation of graves must conform to the standards set out in the Ordinance on Excavations (Ordinance no. 12 of 1980) (replacing the old Transvaal Ordinance no. 7 of 1925). Permission must also be gained from the descendants (where known), the National Department of Health, Provincial Department of Health, Premier of the Province and local police. Furthermore, permission must also be gained from the various landowners (i.e. where the graves are located and where they are to be relocated) before exhumation can take place.
- A registered undertaker can only handle human remains or an institution declared under the Human Tissues Act (Act 65 of 1983 as amended).
- Unidentified/unknown graves are also handled as older than 60 until proven otherwise

THE PROCESS/STEPS THAT ARE TAKEN

SITE VISIT: WHAT IS DONE DURING THIS SITE VISIT?

Physical documentation of graves prior to exhumation: Photographic, GPS, Site Maps, Final counting etc...

Determining context of graves: If any, are they associated with other sites such as farmhouses/structures etc...

SITE SIGNS AND ADVERTISEMENTS

Notices (in compliance with the National Heritage Resources Act) must be placed on the site/s, indicating the intent of relocation. This must be in at least 3 languages and has to be up for a minimum of 60 days.

As part of the preliminary social consultation, newspaper ads as well as radio announcements has to be made as well

This is in order that family members/descendants, if any, can reply/come forward to indicate if any of the graves belong to them

SOCIAL CONSULTATION

If any individuals responded during initial consultation/public participation, then full social consultation undertaken. This will include speaking to individuals regarding graves, their family wishes, getting consent for relocation/reburial etc...

It could also include an Open Day/Traditional Ceremony (or more than one if necessary)

PERMIT APPLICATIONS

Undertakers permits applied for and obtained during social consultation Only after all necessary documents, family consent obtained, landowner letter, can SAHRA Permit be applied for and obtained. A few weeks should be budgeted for this

EXHUMATION & RELOCATION

When permits obtained physical exhumation, investigation and reburial commences

THE ARCHAEOLOGICAL INVESTIGATION OF BURIALS: DOCUMENTATION FORM

This form contains the following information for each burial:

Feature/Burial No Site Name/No GPS Reading Farm Name/No

Province Location of new cemetery

It also includes information on the

Burial Type

Burial Dimensions

Grave Type

Grave Dimensions

Associated sites/features

Specimens or grave goods found

The state of preservation and percentage completeness of the human skeletal material

Sex and Age of the individual

Further Remarks

Information on the headstone and grave dressing (if any)

Photographs of each grave, headstone (if any), the skeletal remains, grave goods etc... are also taken and used in the final documentation