ANNEXURE 5 – HISTORIC IMAGERY

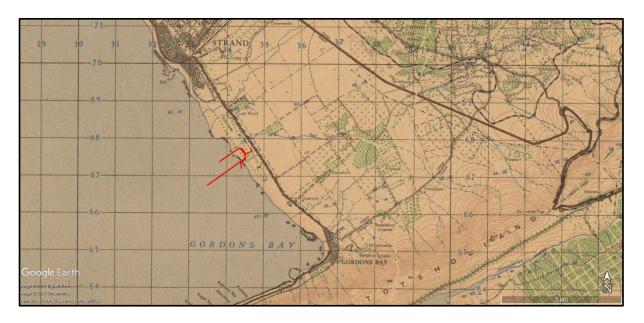


Figure 5.1: Harmony Park site and associated infrastructure (red lines) in context 1944 (Source: Chief Directorate National Geo-spatial Information. Somerset West 3418BB 1: 50 000 Edition 1).

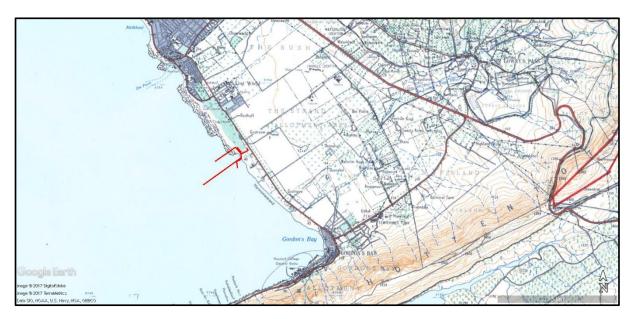


Figure 5.2: Harmon Park site and associated infrastructure (red lines) in context 1959 (Source: Chief Directorate National Geo-spatial Information. Somerset West 3418BB 1: 50 000 Edition 2).



Figure 5.3: Harmon Park site and associated infrastructure (red lines) in context 1979 (Source: Chief Directorate National Geo-spatial Information. Somerset West 3418BB 1: 50 000 Edition 3).

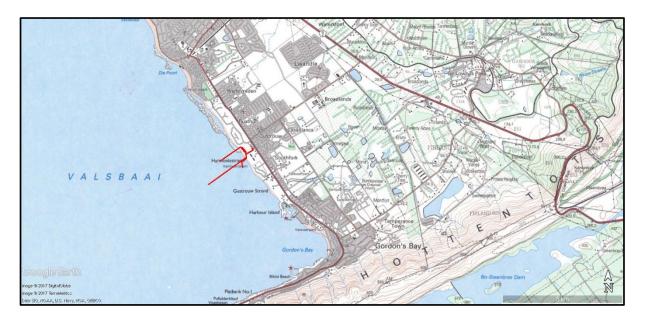


Figure 5.4: Harmon Park site and associated infrastructure (red lines) in context 1995 (Source: Chief Directorate National Geo-spatial Information. Somerset West 3418BB 1: 50 000 Edition 4).

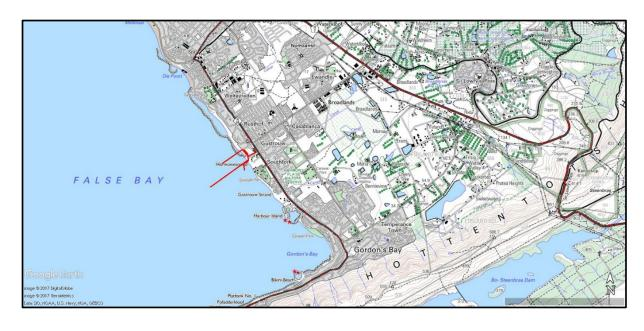


Figure 5.5: Harmony Park site and associated infrastructure (red lines) in context 2000 (Source: Chief Directorate National Geo-spatial Information. Somerset West 3418BB 1: 50 000 Edition 5).

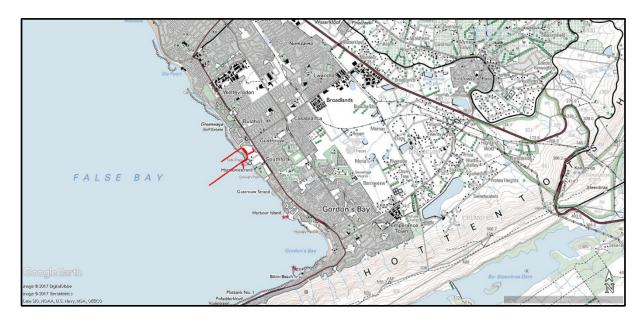


Figure 5.6: Harmony Park site and associated infrastructure (red lines) in context 2010 (Source: Chief Directorate National Geo-spatial Information. Somerset West 3418BB 1: 50 000 Edition 6).