A PHASE 1 ARCHAEOLOGICAL IMPACT ASSESSMENT (AIA) FOR THE FOR THE PROPOSED NELSON MANDELA BAY MUNICIPALITY (NMBM) SEAVIEW LOW INCOME HOUSING DEVELOPMENT, SEAVIEW, NELSON MANDELA BAY METROPOLITAN, EASTERN CAPE PROVINCE.

Prepared for: SRK Consulting

1a Humewood Rd,

Humerail

Port Elizabeth,

6001

P O Box 21842 Port Elizabeth

6000

South Africa

T: +27 (0) 41 509 4800 F: +27 (0) 41 509 4850 Email: NRump@srk.co.za

Contact person: Mrs Nicola Rump

**Compiled by:** Ms Celeste Booth

t/a Booth Heritage Consulting

5 Queens Terrace 12 Chapel Street Grahamstown

6139

Tel: 082 062 4655

Email: cbooth670@gmail.com Contact person: Ms Celeste Booth

Date: March 2017

# **CONTENTS**

| <ol> <li>EXECUTIVE SUMMARY</li> <li>Purpose of the Study</li> <li>Brief Summary of Findings</li> <li>Recommendations</li> <li>Declaration of Independence and Qualifications</li> </ol>   | 3.<br>3.<br>4.<br>6.                 |
|---|--------------------------------------|
| <ol> <li>BACKGROUND INFORMATION</li> <li>Applicant</li> <li>Consultant</li> <li>Terms of Reference</li> </ol>   | 6.<br>8.<br>8.<br>9.                 |
| <ol> <li>ARCHAEOLOGICAL BACKGROUND</li> <li>Early Stone Age (ESA) - 1.5 million to 250 000 years ago</li> <li>Middle Stone Age (MSA) - 250 000 - 30 000 years ago</li> <li>Later Stone Age (LSA) - 30 000 years ago - recent (100 years ago)</li> <li>Last 2 000 years - Khoekhoen Pastoralism</li> <li>Human Remains</li> <li>Rock Art (Paintings and Engravings)</li> </ol> | 9.<br>9.<br>10.<br>12.<br>13.<br>14. |
| 4. DESCRIPTION OF THE PROPERTY 4.1. Location data 4.2. Map  | 15.<br>15.<br>16.                    |
| <ul><li>5. ARCHAEOLOGICAL INVESTIGATION</li><li>5.1. Methodology</li><li>5.2. Results of the Archaeological Investigation</li><li>5.2.1. Development Option 1</li></ul>   | 22.<br>22.<br>22.<br>22.             |
| 5.2.2. Development Option 2   |                                      |
| 6. DESCRIPTION AND GRADING OF SITES 6.1. Marine Shell Occurrences (SV2_MS1 AND SV2_MS2)   | 32.<br>32.                           |
| 7. COORDINATES AND SITES FOR THE PROPOSED NELSON MANDELA BAY MUNICIPALITY (NMBM) SEA LOW INCOME HOUSING DEVELOPMENT, SEAVIEW, NELSON MANDELA BAY METROPOLITAN, EASTERN PROVINCE.  |                                      |
| 8. CULTURAL LANDSCAPE 8.1. Concept of Cultural Landscape 8.2. Archaeological Landscape  | 36.<br>36.<br>39.                    |
| 9. RECOMMENDATIONS  | 39.                                  |
| 10. CONCLUSION  | 41.                                  |
| 11. REFERENCES  | 42.                                  |
| 12. RELEVANT ARCHAEOLOGICAL AND HERITAGE IMPACT ASSESSMENTS   | 45.                                  |
| 13. GENERAL REMARKS AND CONDITIONS  | 47.                                  |
| LIST OF APPENDICES  |                                      |
| APPENDIX A: HERITAGE LEGISLATIVE REQUIREMENTS   | 49.                                  |
| APPENDIX B: GRADING SYSTEM  | 57.                                  |

| APPENDIX C: IDENTIFICATION OF ARCHAEOLOGICAL    | FEATURES AND | ) MATERIAL F | ROM COASTAL | and inland |
|---|--------------|--------------|-------------|------------|
| AREAS: guidelines and procedures for developers |              |              |             | 58.        |

# LIST OF FIGURES

| Figure 1. 1:50 000 topographic map 3325 CD & 3425 AB UITENHAGE (2006 edition) showing to the area proposed for the NMBM Seaview Low Income Housing Development. | 17.                 |
|---|---------------------|
| Figure 2. Aerial view showing the location of the proposed area proposed for the NMBM Seaview Housing Development (red block).                                  | Low Income 18.      |
| Figure 3. Aerial view showing the general area of the two development options (1 and 2) for Seaview Low Income Housing Development.                             | the proposed 19.    |
| Figure 4. Close up aerial view showing the layout of the two development options (1 and 2) for  |                     |
| Seaview Low Income Housing Development.   | 20.                 |
| Figure 5. View of the layout of the two development options (1 and 2) for the proposed Seaview  |                     |
| Housing Development (courtesy of SRK Consulting).   | 21.                 |
| Figure 6. Aerial view showing the Development Option 1 areas proposed for the Low Inc Development.  | ome Housing<br>22.  |
| Figure 7. View of Erf 10/28 facing north.   | 23.                 |
| Figure 8. View of Erf 10/28 in the background facing north from Penguin Way, Seaview.   | 24.                 |
| Figure 9. View of Erf 240 facing north-west from Seaview Road.  | 24.                 |
| Figure 10. View of Erf 240 facing north-east from Seaview Road.   | 25.                 |
| Figure 11. View of Erf 590 facing south from Seaview Road, showing the existing dwellings of Location (red circle).   | the New Rest<br>25. |
| Figure 12. View of the remaining existing roads allowing access along the proposed road leading to  | o Erf 10/28.<br>26. |
| Figure 13. View of the service road leading from Seaview Road and Clarendon Marine along boundary of Erven 240, 31/28 and 10/28.                                | the northern 26.    |
| Figure 14. Aerial view showing the Development Option 2 area proposed for the Low Inc   |                     |
| Development as well as the built environment, wooden features and marine shell scatters record  | _                   |
| survey.   | 27.                 |
| Figure 15. View of the airstrip and adjacent hangar on Portion 1 of Farm 28 facing east.  | 28.                 |
| Figure 16. View of the equestrian area and buildings on Portion 1 of Farm 28 facing north.  | 28.                 |
| Figure 17. View of the western half of Portion 1 of Farm 28 showing the dense dune vegetati   | on cover and        |
| Zwelendinga Location to the left of the image and Clarendon Marine suburb to the left facing south  |                     |
| Figure 18. View of the eastern half of Portion 1 of Farm 28 facing west showing the cleared   |                     |
| exposed sand deflation area.  Figure 19. View of the eastern half of Portion 1 of Farm 28 facing east showing the exposed dune                                  | 29.                 |
| cleared area.   | 30.                 |
| Figure 20. View of the eastern half of Portion 1 of Farm 28 showing the dense dune vegetation   |                     |
| west.   | 30.                 |
| Figure 21. View of the exposed surface area revealing occurrences of <i>Donax serra</i> marine shell.   | 31.                 |
| Figure 22. View of the exposed surface area revealing occurrences of <i>Donax serra</i> marine shell.   | 31.                 |
| Figure 23. Example of <i>Donax serra</i> marine shell documented within Portion 1 of Farm 28.   | 32.                 |
| LIST OF TABLES  |                     |
| Table 1: Farm name and property portions comprising the study area  | 16.                 |
| Table 2. Coordinates And Cites for the proposed Nolson Mandela Day Municipality (NMDM) Coordin  | I a Imaamaa         |

| Table 1: Farm name and property portions comprising the study area                                | 16.           |
|---|---------------|
| Table 2: Coordinates And Sites for the proposed Nelson Mandela Bay Municipality (NMBM) Seavie     | w Low Income  |
| Housing Development, Seaview, Nelson Mandela Bay Metropolitan, Eastern Cape Province.             | 33.           |
| Table 3: Impact on the archaeological heritage resources for Development Option 1 and Development | opment Option |
| 2.  | 35.           |

A PHASE 1 ARCHAEOLOGICAL IMPACT ASSESSMENT (AIA) FOR THE FOR THE PROPOSED NELSON MANDELA BAY MUNICIPALITY (NMBM) SEAVIEW LOW INCOME HOUSING DEVELOPMENT, SEAVIEW, NELSON MANDELA BAY METROPOLITAN, EASTERN CAPE PROVINCE.

**NOTE:** An archaeological impact assessment is required as a requisite of the National Heritage Resources Act 25 of 1999, Section 38 (1)(c)(i):

- 38. (1) Subject to the provisions of subsections (7), (8) and (9), any person who intends to undertake a development categorized as –
- (a) the construction of a road, wall, power line, pipeline, canal or other similar form of linear development or barrier exceeding 300 m in length;
- (c) any development or other activity which will change the character of the site -
  - (i) exceeding 5000 m<sup>2</sup> in extent

ECPHRA has been notified of the proposed housing project as per the requirements of the National Resources Heritage Act. A Phase 1 Archaeological Impact Assessment (AIA) has been conducted for Portion 1 of Farm 28 (Binneman 2009).

This report follows the minimum standard guidelines required by the South African Heritage Resources Agency (SAHRA) and the Eastern Cape Provincial Heritage Resources Agency (ECPHRA) for compiling a Phase 1 Archaeological Impact Assessment. The AIA has been prepared as part of the Environmental Impact Assessment process.

#### 1. EXECUTIVE SUMMARY

# 1.1. Purpose of the Study

The purpose of the study was to conduct a phase 1 archaeological impact assessment (AIA) for the proposed Nelson Mandela Bay Municipality (NMBM) Seaview Low Income Housing Development, Seaview, Nelson Mandela Bay Metropolitan, Eastern Cape Province.

The survey was conducted to establish the range and importance of the exposed and *in situ* archaeological heritage material remains, sites and features; to establish the potential impact of the development; and to make recommendations to minimize possible damage to the archaeological heritage.

# 1.2. Brief Summary of Findings

No archaeological heritage remains were observed within the areas proposed for Development Option 1. This is mainly due to the areas being covered in dense forest and transformed vegetation cover. However, it is not unlikely that coastal archaeological heritage remains and sites would be uncovered during bush clearing and excavation activities.

A few scatters of *Donax serra* were observed within two exposed surface areas on the property proposed for Development Option 2. Most of the landscape has been transformed or disturbed and the remaining is covered in dense dune vegetation cover.

Archaeological visibility was mostly impossible during most of the survey except in instances of exposed surface area including surface disturbances and internal roads. It must be noted that portions of the proposed project could not be accessed owing to dense dune thicket vegetation cover and lack of cleared access roads. Mitigation measures for these areas have been recommended. It is suffice to assume that stone artefacts will occur between the surface and 50 cm – 80 cm below the surface.

#### 1.3. Recommendations

On observation the overall area is considered as having a *low archaeological heritage significance*, however, it must be noted that the proposed development areas fall within the very sensitive archaeological coastal area and it is highly likely that archaeological coastal occupation remains and sites will be uncovered during bush clearing and excavation activities. Development may proceed as planned however the following recommendations must be considered before development continues:

- 1. Development Option 2 is the preferred area for development of the Low Income Housing Project owing to the area already have been disturbed and transformed over the majority of the area over time. There is a higher likelihood that *in situ* archaeological sites may occur within the areas proposed for Development Option 1, especially within the undisturbed forested and densely vegetated areas.
- 2. If the current layout is changed, an archaeological walk-through survey of the changes must be conducted and further mitigatory recommendations may be made if necessary.
- 3. Portions of the proposed area for development are covered in dense vegetation and sites/features may be covered by soil and vegetation and will only be located once this has been removed. It would be preferred that a professional archaeologist be appointed to monitor the vegetation clearing to identify the extent of the occurrence of archaeological coastal remains and sites. The responsibility of the archaeologist will be to guide the developers and construction managers on the preferred method of vegetation clearing and monitor the vegetation clearing and record any archaeological scatters and sites that may be uncovered. The decision for collection and possible test-pitting and phase 2 mitigation will be the decision of the appointed archaeologist after assessment of significance. The archaeologist on assessment of the activities and the findings make further recommendations such as monitoring

during excavations. The cost of appointment will be the responsibility of the developer.

- 4. If concentrations pre-colonial archaeological heritage material and/or human remains (including graves and burials) are uncovered during construction, all work must cease immediately and be reported to the Albany Museum (046 622 2312) and/or the Eastern Cape Provincial Heritage Resources Agency (ECPHRA) (043 745 0888) so that systematic and professional investigation/excavation can be undertaken. Phase 2 mitigation in the form of test-pitting/sampling or systematic excavations and collections of the pre-colonial shell middens and associated artefacts will then be conducted to establish the contextual status of the sites and possibly remove the archaeological deposit before development activities continue.
- 5. A person must be trained as a site monitor to report any archaeological sites found during the development. Construction managers/foremen and/or the Environmental Control Officer (ECO) should be informed before construction starts on the possible types of heritage sites and cultural material they may encounter and the procedures to follow when they find sites.
- 6. The recommendation from Binneman 2009 for Portion 1 of Farm 28 (Option 2) recommended that:
  - "Each home owner and visitor to the proposed development must be made aware of the importance, sensitivity, conservation and protection of the cultural heritage of the region to avoid possible damage to heritage features or removal of material from heritage sites anywhere in the region. This should include:
    - Terms of Conditions, in the form of a 'management strategy' should be included in the any other relevant legal organisation associated with the proposed development. The purpose of this 'management strategy' would be to inform the home owners and visitors to the development of possible heritage resources on the properties and surrounds, and to prevent, or at best minimize possible damage of sites to prevent the collecting of material by residents and/or visitors. This 'management strategy' document (Terms of Conditions) can be compiled by the Eastern Cape Provincial Heritage Resources Authority (ECPHRA) in cooperation with the Home Owners Association or relevant organisation. The information must also be displayed on information boards in public places and along paths to the coast."

As the current proposed development differs vastly from the original reason for subdivision of Portion 1 of the Farm 28, from residential to low income housing, no Home Owners Association will be established. It is therefore suggested that the developer, Nelson Mandela Bay Municipality, erect signage that informs the residents and visitors to the Seaview housing project of the archaeological heritage of the area.

#### **Motivation for 6**

Archaeological heritage resources are non-renewable and also protected by the National Heritage Resources Act (NHRA 25 of 1999). The immediate and adjacent areas to the proposed development are rich in archaeological heritage sites, i.e. open-air sites with valuable and unique archaeological deposits. These sites and others will be 'discovered' by landowners and visitors during their stay/visit to the housing development and region. The main concern is to protect and conserve these sites and their contents. There is no doubt that the development will have an impact and ripple effect on the archaeological heritage resources of the region. The impact will be indirect, but will increase over time. It is therefore the responsibility of the developers to inform potential home owners and visitors to the development of the importance of the archaeological heritage of the area. In this way, the developers will make a contribution to the potential protect and preservation of these archaeological resources of the region.

# 1.4. Declaration of Independence and Qualifications

This section confirms a declaration of independence that archaeological heritage specialist, Ms Celeste Booth, has no financial or any other personal interests in the project for the proposed NMBM Seaview Low Income Housing Development. Ms Celeste Booth was appointed on a strictly professional basis to conduct a Phase 1 Archaeological Impact Assessment in line with the South African national heritage legislation, the National Heritage Resources Act 25 of 1999 (NHRA 25 of 1999) and in response to the recommendations provided by the Department of Environmental Affairs and according to the environmental impact assessment regulations.

Ms Celeste Booth (BSc Honours: Archaeology) is an archaeologist who has had eight years of full time experience in Cultural Resource Management in the Eastern Cape and sections of the Northern Cape and Western Cape. Ms Booth has conducted several Archaeological Desktop Studies and Phase 1 Archaeological Impact Assessments within the Eastern Cape and in the Karoo region across the Eastern Cape, Northern Cape and Western Cape.

# 2. BACKGROUND INFORMATION (from the Scoping Report prepared by SRK Consulting, 2014)

SRK Consulting (SRK) has been appointed by the NMBM, as the independent consultants, to conduct the Environmental Impact Assessment (EIA) in terms of NEMA, as amended, and the EIA Regulations, 2010, for the proposed Seaview Housing Development, within the NMBM.

The Nelson Mandela Bay Municipality (NMBM) proposes to construct a low income housing development and associated facilities in Seaview, Port Elizabeth. The project includes the construction of approximately 400 to 1000 residential units (depending on

the development option) and associated infrastructure to provide housing and facilities primarily to cater for the communities currently living in Zwelendinga and New Rest informal settlements in Seaview. Non-forested portions of five properties in the area, namely erf 590, 238, 240, farm 28 portion 10 and 28 portion 1, making up two development options, are proposed for development.

An environmental authorisation was issued to the NMBM under the Environmental Conservation Act (Act 73 of 1989), for the proposed development of erf 590, Clarendon Marine, for low income housing. This authorisation however lapsed prior to the commencement of the development, and subsequent attempts to renew authorisation were suspended due to limitations on development posed by the National Forest Act.

An application for rezoning and subdivision of portion 1 of Farm 28, Seaview, in support of the development of a middle / high income residential development had also been lodged by CEN, an environmental consulting firm, on behalf of the private developer in 2009 (DEADEAT ref ECm1/387/M/09-17). While it is understood that the EIA process was suspended by the developer prior to obtaining authorisation, various specialist studies were completed in the process and where applicable the findings of these will be used to inform the current EIA process, with updates as required. The layout currently proposed for this site (Development Option 2) is also based on the development footprint proposed and assessed as part of the previous EIA process.

Environmental authorisation for the proposed Seaview bulk water supply project was issued by DEDEAT to the NMBM in 2009 (DEDEAT ref ECm1/386/1k/09-47). The development was however not pursued at the time and the authorisation subsequently lapsed. An application for the development, which is intended to provide water supply to the broader Seaview and Kini Bay area (including the proposed development) is therefore currently under way. It is therefore understood that authorisation of the proposed housing development may be dependent on authorisation of the abovementioned water supply project, and water supply has therefore not been included in the scope of this assessment.

In December 2013 an application to commence the current EIA process (covering two layout options over a total of five sites) was submitted to the Department of Economic Development, Environmental Affairs and Tourism (DEDEAT). A reference number was issued by DEDEAT on 13 February 2014. The project has subsequently gone through several unforeseen delays relating to planning, and on 20 November 2015 DEDEAT agreed to a final six-month extension for submission of a Draft Scoping Report.

# **Motivation for the Proposed Activity**

Housing and service delivery is also a key challenge facing the Nelson Mandela Bay Municipality (NMBM). Their aim is to upgrade and eliminate all informal settlements by 2018, and provide basic sanitation to all communities in the NMBM by 2016. The proposed provision of housing for residents of informal settlements in the Seaview area is also listed as one of the priority projects for Ward 40 in the IDP.

The NMBM has identified five potential sites to provide housing for the informal settlements of Zwelendinga and New Rest which are located to the north and north-west of Seaview. The municipality is focused on the provision of sustainable integrated human settlements, which means the provision of housing must be accompanied by the provision of other services and amenities required to improve the socio-economic conditions of the residents of that area (i.e. access to community facilities such as educational entertainment, cultural, health, sports and welfare services). Therefore, the focus of this project is on creating integrated sustainable settlements which reflects the vision of new initiatives in the NMBM.

# **Detailed Description of the Proposed Project**

The Nelson Mandela Bay Municipality (NMBM) proposes to develop low income residential units and associated infrastructure in Seaview. Two development options are provided, option 1 entailing development of approximately 400 units on non-forested patches on erf 590, 238 and 240 as well as portion 10 of farm 28 and option 2 involving development of up to approximately 1000 units on portion 1 of farm 28, Seaview, and The development will provide formal housing for the residents of Zwelendinga and New Rest informal settlements located on erven 590, 238 and 240. The NMBM proposed to undertake the development on municipal and state-owned land (farms 590, 238, 240 and 10/28 – Development Option 1) and in the instance that this is not feasible to consider development on alternative land parcels (Development Option 2). Access to the developable area of farm 28/10 is proposed via the access track through erf 237 and far, 28/31, connecting onto Aliwal Road in Clarendon Marine.

## 2.1. Applicant

Nelson Mandela Bay Municipality PO Box 116 Port Elizabeth 6000

Contact person: Mr Schalk Potgieter

Tel: 041 506 2168 Fax: 041 506 3469

Email: spotgiet@mandelametro.gov.za

#### 2.2. Consultant

SRK Consulting 1a Humewood Rd, Humerail
Port Elizabeth,
6001
P O Box 21842
Port Elizabeth
6000
South Africa

T: +27 (0) 41 509 4800 F: +27 (0) 41 509 4850 Email: NRump@srk.co.za

Contact person: Mrs Nicola Rump

## 2.3. Terms of reference

The purpose of the study was to conduct a phase 1 archaeological impact assessment (AIA) for the proposed Nelson Mandela Bay Municipality (NMBM) Seaview Low Income Housing Development, Seaview, Nelson Mandela Bay Metropolitan, Eastern Cape Province.

The survey was conducted to:

- Identify and map all heritage resources in the area affected;
- Assess of the significance of such resources in terms of the heritage assessment criteria;
- Assess the impact of development on such heritage resources;
- Evaluate the impact of the development on heritage resources relative to the sustainable social and economic benefits to be derived from the development;
- Make recommendations to minimize possible damage to the archaeological heritage.

## 3. ARCHAEOLOGICAL BACKGROUND

Little systematic archaeological research has been conducted within the immediate area of the proposed area for the Seaview Low Income Housing Development. However, several relevant archaeological and heritage impact assessments have been conducted within the immediate surrounding vicinity and along the wider coastal region between the Van Stadens River to the west and Beachview, Seaview and Kini Bay (proposed development area) and further east towards Marine Drive and Kings Beach (Binneman 2008, 2009, 2010, 2011, 2012; Binneman & Booth 2010; Webley 2005, 2007). These impact assessments have identified several Early, Middle, and Later Stone Age stone artefacts distributed along the coastline as well as evidence of Khoekhoen pastoralist occupation and/or interaction by the presence of broken earthenware pot sherds. Archaeological sites in the form of shell middens and scatters have also been reported along this coastline and within the 5 km archaeologically sensitive coastal zone.

# 3.1. Early Stone Age (ESA) - 1.5 million to 250 000 years ago

The Early Stone Age from between 1.5 million and 250 000 years ago refers to the earliest that *Homo sapiens sapiens* predecessors began making stone tools. The earliest stone tool industry was referred to as the Olduwan Industry originating from stone artefacts recorded at Olduvai Gorge, Tanzania. The Acheulian Industry, the predominant southern African Early Stone Age Industry, replaced the Olduwan Industry approximately 1.5 million years ago, is attested to in diverse environments and over wide geographical areas. The hallmark of the Acheulian Industry is its large cutting tools (LCTs or bifaces), primarily handaxes and cleavers. Bifaces emerged in East Africa more than 1.5 million years ago (mya) but have been reported from a wide range of areas, from South Africa to northern Europe and from India to the Iberian coast. The end products were similar across the geographical and chronological distribution of the Acheulian techno-complex: large flakes that were suitable in size and morphology for the production of handaxes and cleavers perfectly suited to the available raw materials (Sharon 2009).

One of the most well-known Early Stone Age sites in southern Africa is Amanzi Springs (Deacon 1970), situated about 10 km north-east of Uitenhage and 45 km south east of the WEF site. The site is situated on a north-facing hill overlooking the Coega River. The earliest reference to the spring was made by an early traveller, Barrow (1801). FitzPatrick first reported stone artefacts in the area in 1924. Ray Inskeep (Inskeep 1965) conducted a small-scale excavation of the site in 1963. It was only in 1964 and 1965 that large scale excavations were conducted by Hilary Deacon. In a series of spring deposits a large number of stone tools were found *in situ* to a depth of 3-4 m. Wood and seed material preserved remarkably very well within the spring deposits, and possibly date to between 800 000 to 250 000 years old.

Other Early Stone Age sites that contained preserved bone and plant material include Wonderwerk Cave in the Northern Province, near Kimberly and Montagu Cave in the Western Cape, near the small town of Montagu (Mitchell 2007). Early Stone Age sites have also been reported in the foothills of the Sneeuberge Mountains (in Prins 2011).

Early Stone Age tools is the earliest evidence for human ancestors occupying the Sundays River Valley and surrounding area and occur throughout the region in river gravels that cap hilltops and slopes and on the palaeosols / calcrete floors in the dune systems like those at Geelhoutboom and Brandewynkop (Butzer 1978; Deacon & Geleijnse 1988). Large hand axes have been reported from Coega Kop and along the Coega and Sundays Rivers. Archaeological research has been recently been carried out near Kirkwood and Addo.

Early Stone Age stone artefacts have been documented near Theescombe in the underlying calcrete layers (Binneman 2010).

# 3.2. Middle Stone Age (MSA) - 250 000 - 30 000 years ago

The Middle Stone Age spans a period from 250 000 - 30 000 years ago and focuses on the emergence of modern humans through the change in technology, behaviour, physical appearance, art and symbolism. Various stone artefact industries occur during this time period, although less is known about the time prior to 120 000 years ago, extensive systemic archaeological research is being conducted on sites across southern Africa dating within the last 120 000 years (Thompson & Marean 2008). The large handaxes and cleavers were replaced by smaller stone artefacts called the Middle Stone Age flake and blade industries. Surface scatters of these flake and blade industries occur widespread across southern Africa although rarely with any associated botanical and faunal remains. It is also common for these stone artefacts to be found between the surface and approximately 50-80 cm below ground. Fossil bone may in rare cases be associated with Middle Stone Age occurrences (Gess 1969). These stone artefacts, like the Earlier Stone Age handaxes are usually observed in secondary context with no other associated archaeological material.

The Middle Stone Age is distinguished from the Early Stone Age by the smaller-sized and distinctly different stone artefacts and *chaîne opératoire* (method) used in manufacture, the introduction of other types of artefacts and evidence of symbolic behaviour. The prepared core technique was used for the manufacture of the stone artefacts which display a characteristic facetted striking platform and includes mainly unifacial and bifacial flake blades and points. The Howiesons Poort Industry (80 000 - 55 000 years ago) is distinguished from the other Middle Stone Age stone artefacts: the size of tools are generally smaller, the range of raw materials include finer-grained rocks such as silcrete, chalcedony, quartz and hornfels, and include segments, backed blades and trapezoids in the stone toolkit which were sometimes hafted (set or glued) onto handles. In addition to stone artefacts, bone was worked into points, possibly hafted, and used as tools for hunting (Deacon & Deacon 1999).

Other types of artefacts that have been encountered in archaeological excavations include tick shell (*Nassarius kraussianus*) beads, the rim pieces of ostrich eggshell (OES) water flasks, ochre-stained pieces of ostrich eggshell and engraved and scratched ochre pieces, as well as the collection of materials for purely aesthetic reasons. Although Middle Stone Age artefacts occur throughout the Eastern Cape, the most well-known Middle Stone Age sites include the type-site for the Howiesons Poort stone tool industry, Howiesons Poort (HP) rock shelter, situated close to Grahamstown and Klasies River Mouth Cave (KRM), situated along the Tsitsikamma coast. Middle Stone Age sites are located both at the coast and in the interior across southern Africa.

The Klasies River Cave complex (caves 1-5), situated 55 km west of Jeffreys Bay, is the most significant archaeological site with evidence of occupation and human development over the last 120 000 years. Previous excavations at the Klasies River main site exposed anatomically modern human remains dating to about 110 000 years old (Singer & Wymer 1982; Rightmire & Deacon 1991; Deacon 1992, 1993, 1995, 2001; Deacon, H.J. & Shuurman, R. 1992; Henderson 1992; Deacon & Deacon 1999).

Archaeological sites excavated within the wider region have revealed evidence of occupation during the Middle Stone Age period. Scatters of Middle Stone Age stone artefacts are also known to occur within the surrounding area where these have been recorded in archaeological and heritage impact assessments within the region.

Middle Stone Age stone artefacts have been documented near Theescombe and along the Sardinia Bay – Schoenmakerskop coastline (Binneman 2010, Webley 2005).

# 3.3. Later Stone Age (LSA) - 30 000 years ago - recent (100 years ago)

The Later Stone Age (LSA) spans the period from about 20 000 years ago until the colonial era, although some communities continue making stone tools today. The period between 30 000 and 20 000 years ago is referred to as the transition from the Middle Stone Age to Later Stone Age; although there is a lack of crucial sites and evidence that represent this change. By the time of the Later Stone Age the genus *Homo*, in southern Africa, had developed into *Homo sapiens sapiens*, and in Europe, had already replaced *Homo neanderthalensis*.

The Later Stone Age is marked by a series of technological innovations, new tools and artefacts, the development of economic, political and social systems, and core symbolic beliefs and rituals. The stone toolkits changed over time according to time-specific needs and raw material availability, from smaller microlithic Robberg (20/18 000-14 000 ya), Wilton (8 000-the last 500 years) Industries and in between, the larger Albany/Oakhurst (14 000-8 000ya) and the Kabeljous (4 500-the last 500 years) Industries. Bored stones were used as part of digging sticks, grooved stones for sharpening and grinding and stone tools fixed to handles with mastic also become more common. Fishing equipment such as hooks, gorges and sinkers also appear within archaeological excavations. Polished bone tools such as eyed needles, awls, linkshafts and arrowheads also become a more common occurrence. Most importantly bows and arrows revolutionized the hunting economy. It was only within the last 2 000 years that earthenware pottery was introduced, before then tortoiseshell bowls were used for cooking and ostrich eggshell (OES) flasks were used for storing water. Decorative items like ostrich eggshell and marine/fresh water shell beads and pendants were made.

Hunting and gathering made up the economic way of life of these communities; therefore, they are normally referred to as hunter-gatherers. Hunter-gatherers hunted both small and large game and gathered edible plantfoods from the veld. For those that lived at or close to the coast, marine shellfish and seals and other edible marine resources were available for gathering. The political system was mainly egalitarian, and socially, hunter-gatherers lived in bands of up to twenty people during the scarce resource availability dispersal seasons and aggregated according to kinship relations during the abundant resource availability seasons. Symbolic beliefs and rituals are evidenced by the deliberate burial of the dead and in the rock art paintings and engravings scattered across the southern African landscape.

The majority of archaeological sites found in the area would date from the past 10 000 years where San hunter-gatherers inhabited the landscape living in rock shelters and caves as well as on the open landscape. These latter sites are difficult to find because they are in the open veld and often covered by vegetation and sand. Sometimes these sites are only represented by a few stone tools and fragments of bone. The preservation of these sites is poor and it is not always possible to date them (Deacon and Deacon 1999). Caves and rock shelters, however, in most cases, provide a more substantial preservation record of pre-colonial human occupation.

Later Stone Age sites occur both at the coast (caves, rock shelters, open sites and shell middens) and in the interior (caves, rock shelters and open sites) across southern Africa. There are more than a few significant Later Stone Age sites in the Eastern Cape. The most popular are the type sites for the above-mentioned stone artefact industries, namely Wilton (for the Wilton Industry), Melkhoutboom (for the Albany Industry), both rock shelters situated to the west of Grahamstown, and Kabeljous Rock Shelter (for the Kabeljous Industry) situated just north of Jeffreys Bay. There are many San huntergatherers sites in the interior mountainous region north of the study site. Here, caves and rock shelters were occupied by the San during the Later Stone Age and contain numerous paintings along the walls.

Extensive Later Stone Age research has been conducted along the coastline south of the proposed development site and it is thought that these past communities may have moved between the mountainous areas and the coast according to excavated remains. Later Stone Age stone artefact scatters and sites are known to occur within region, along the coastal areas, Uitenhage and Port Elizabeth, as well as within the Greater Addo Elephant National Park and towards Jansenville where these have been recorded in archaeological and heritage impact assessments.

Several Later Stone Age shell midden sites as well as scatters situated on the surface of the loose dune sand with associated stone and other artefacts have been documented along Marine Drive and the Van Stadens River - Noordhoek coastline and further west, possibly dating between 6 000 – 8 000 years ago and younger than 4 500 years (Binneman 2008, 2010, 2011; Binneman & Booth 2010; Webley 2005).

# 3.4. Last 2 000 years - Khoekhoen Pastoralism

Until 2 000 years ago, hunter-gatherer communities traded, exchanged goods, encountered and interacted with other hunter-gatherer communities. From about 2 000 years ago the social dynamics of the southern African landscape started changing with the immigration of two 'other' groups of people, different in physique, political, economic and social systems, beliefs and rituals. Relevant to the study area, one of these groups, the Khoekhoen pastoralists or herders entered southern Africa with domestic animals, namely fat-tailed sheep and goats, travelling through the south towards the coast. Khoi pastoralist sites are often found close to the banks of large streams and rivers. They also introduced thin-walled pottery common in the interior and along the coastal regions of southern Africa. Their economic systems were directed by the accumulation of wealth in domestic stock numbers and their political make-up was more hierarchical than that of the hunter-gatherers.

The most significant Khoekhoen pastoralist sites in the Eastern Cape include Scott's Cave near Patensie (Deacon 1967), Goedgeloof shell midden along the St. Francis coast (Binneman 2007) and Oakleigh rock shelter near Queenstown (Derricourt 1977). Often, these archaeological sites are found close to the banks of large streams and rivers. Many sites were found along the Cape St Francis coast during archaeological and heritage impact assessments, with the oldest dating to 1 500 years old (Binneman 1996, 2001, 2005).

Khoekhoen groups who lived in the wider region during the seventeenth and eighteenth centuries include the Inqua around the Aberdeen area, the Damaqua between the Gamtoos and Swartkops Rivers and the Gonaqua extending from the Sundays River to the Fish River by the middle of the eighteenth century. Many of these communities were eventually absorbed into the eighteenth century colonial lifestyle and several became farmworkers for the Dutch and British or clients of the amaXhosa engages in elephant hunting. A few groups settled at Mission Stations such as Enon, Bethelsdorp and Theopolis.

Coastal middens and scatters are differentiated from the Later Stone Age sites and scatters by the occurrence of earthenware pottery and the faunal remains of domesticated stock such as cattle and sheep. Sites with the occurrence of pottery and other artefacts have been documented along Marine Drive and Van Stadens River - Noordhoek coastline (Binneman & Booth 2010).

## 3.5. Human Remains

It is difficult to detect the presence of archaeological human remains on the landscape as these burials, in most cases, are not marked at the surface. Human remains are usually observed when they are exposed through erosion or construction activities for development. Several human remains have been rescued eroding out of the dunes along this coastline. In some instances packed stones or rocks may indicate the presence of informal pre-colonial burials.

Cultural Resource Management practitioners whilst conducting archaeological heritage impact assessments have also recorded formal historical cemeteries and informal burials. Archaeological human remains were uncovered in the village of Blue Horizon Bay, near the Van Stadens River mouth, in 2006.

# 3.6. Rock Art (Paintings and Engravings)

Rock art is generally associated with the Later Stone Age period mostly dating from the last 5 000 years to the historical period. It is difficult to accurately date the rock art without destructive practices. The southern African landscape is exceptionally rich in the distribution of rock art which is determined between paintings and engravings. Rock paintings occur on the walls of caves and rock shelters across southern Africa. Rock engravings, however, are generally distributed on the semi-arid central plateau, with most of the engravings found in the Orange-Vaal basin, the Karoo stretching from the Eastern Cape (Cradock area) into the Northern Cape as well as the Western Cape, and Namibia. At some sites both paintings and engravings occur in close proximity to one another especially in the Karoo and Northern Cape. The greatest concentrations of engravings occur on the andesite basement rocks and the intrusive Karoo dolerites, but sites are also found on about nine other rock types including dolomite, granite, gneiss, and in a few cases on sandstone (Morris 1988). Substantial research has also been conducted in the Western Cape Karoo area around Beaufort West (Parkington 2008). Rock paintings are prolific in the inland mountainous regions situated north of the site.

No rock art sites are known to occur along the coastal areas of Port Elizabeth.

#### 4. DESCRIPTION OF THE PROPERTY

#### 4.1. Location data

Various site alternatives for the development proposal were identified during an initial pre-screening exercise in 2010, based on current land use, presence of natural forest, proximity to current informal settlements and presence of degraded / transformed land. Of these sites, five were selected based on land ownership (municipal) and landowner support, for further assessment.

The landowners of the privately owned properties had all been consulted by the NMBM regarding their willingness to sell their properties for the purpose of the proposed development, and indicated in-principle support to proceed with the EIA with their property as a site alternative.

Using the five sites proposed, two development options were identified. The combined development of erven 590, 240 and 238 and Portion 10 of Farm 28, is proposed as Development Option 1. These properties are largely municipally owned however the development is too large to be accommodated on one property alone (as a result of limited developable areas due to forest of the properties. This will result in a yield that slightly exceeds the latest demand estimates (as per NMBM's 2014 Social Development Education and Administration survey) but could not accommodate future expansion of these communities. Development Option 2 can accommodate the entire development (and will allow for future expansion) on Portion 1 of Farm 28, however, this will require the municipality to purchase the land which will increase the development cost of the project.

The general area of the proposed development is situated north of Seaview Village and around the suburb of Clarendon Marine. The development area is situated within 2 km of the coastline falling within the generally accepted archaeologically sensitive and significant coastal zone (usually up to 5 km inland).

# 4.2. Map

1:50 000 topographic map: 3325CD & 3425 AB UITENHAGE (2006 Edition) (Figure 1)

Table 1: Farm name and property portions comprising the study area

| Farm number      | Property portion | Landowner     | Size (ha) –<br>transformed | Size (ha) -<br>development | Layout option # |
|------------------|------------------|---------------|----------------------------|----------------------------|-----------------|
|                  | •                |               | area                       | footprint                  |                 |
| Erf 590,         | N/A              | NMBM          | 3.964                      | 3.271                      | 1               |
| Clarendon Marine |                  |               |                            |                            |                 |
| (Location of     |                  |               |                            |                            |                 |
| Zwelendinga      |                  |               |                            |                            |                 |
| settlement)      |                  |               |                            |                            |                 |
| Erf 238,         | N/A              | NMBM          | 4.481                      | 0.43                       | 1               |
| Clarendon Marine |                  |               |                            |                            |                 |
| Erf 240,         | N/A              | NMBM          | 18.031                     | 13.545                     | 1               |
| Clarendon Marine |                  |               |                            |                            |                 |
| (Location of New |                  |               |                            |                            |                 |
| Rest settlement) |                  |               |                            |                            |                 |
| Farm 28, Seaview | Portion 10       | NMBM          | 11.365                     | 3.578                      | 1               |
| Farm 28, Seaview | Portion 1        | Stu Davidson  | 75.279                     | 66.11                      | 2               |
| Farm 28, Seaview | Portion 31       | James Shamley | 2.87                       | 0.74                       | 1 (access road) |
| Erf 237          | N/A              | NMBM          | 0.546                      | 0.048                      | 1 (access road) |

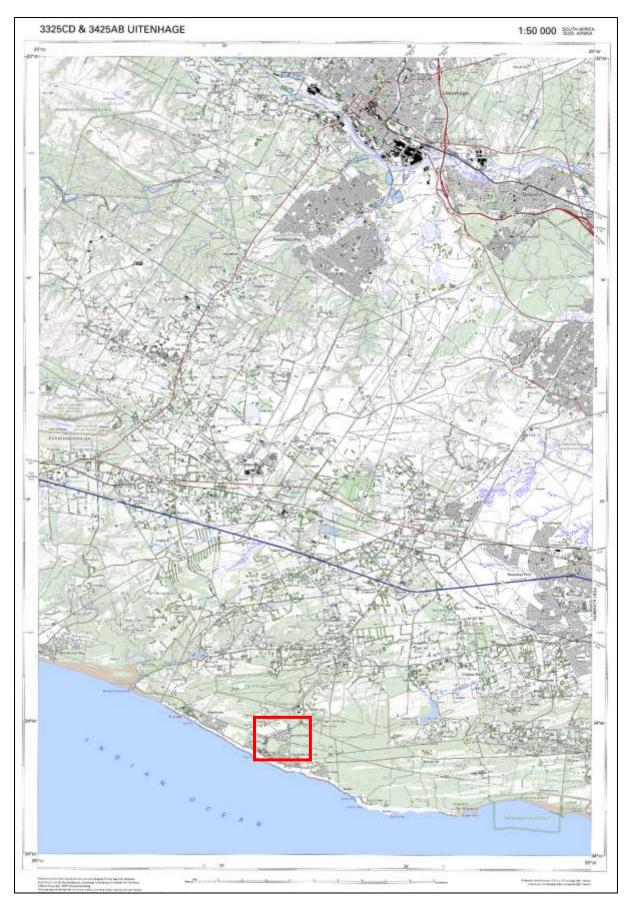


Figure 1. 1:50 000 topographic map 3325 CD & 3425 AB UITENHAGE (2006 edition) showing the location of the area proposed for the NMBM Seaview Low Income Housing Development (red block).



Figure 2. Aerial view showing the location of the proposed area proposed for the NMBM Seaview Low Income Housing Development (red block).



Figure 3. Aerial view showing the general area of the two development options (1 and 2) for the proposed Seaview Low Income Housing Development.

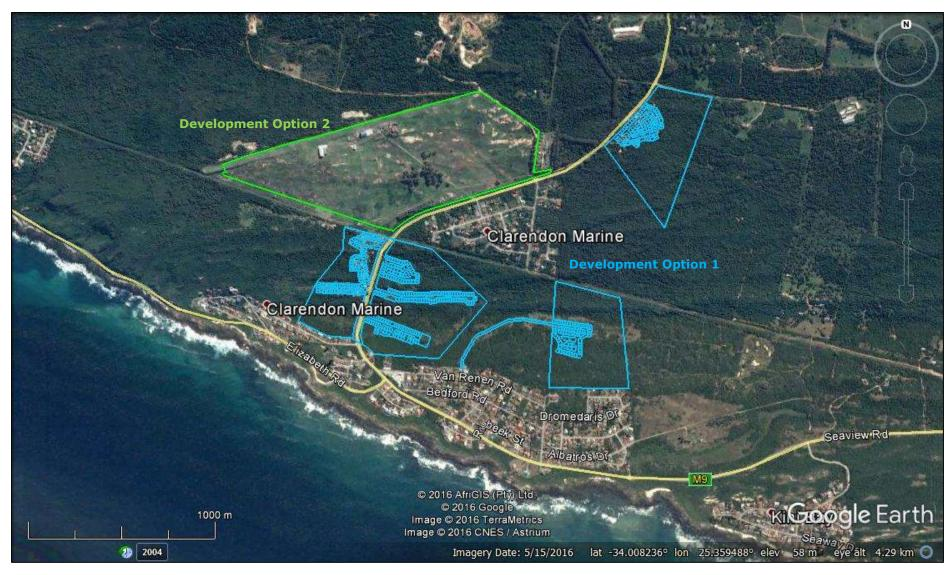


Figure 4. Close up aerial view showing the layout of the two development options (1 and 2) for the proposed Seaview Low Income Housing Development.

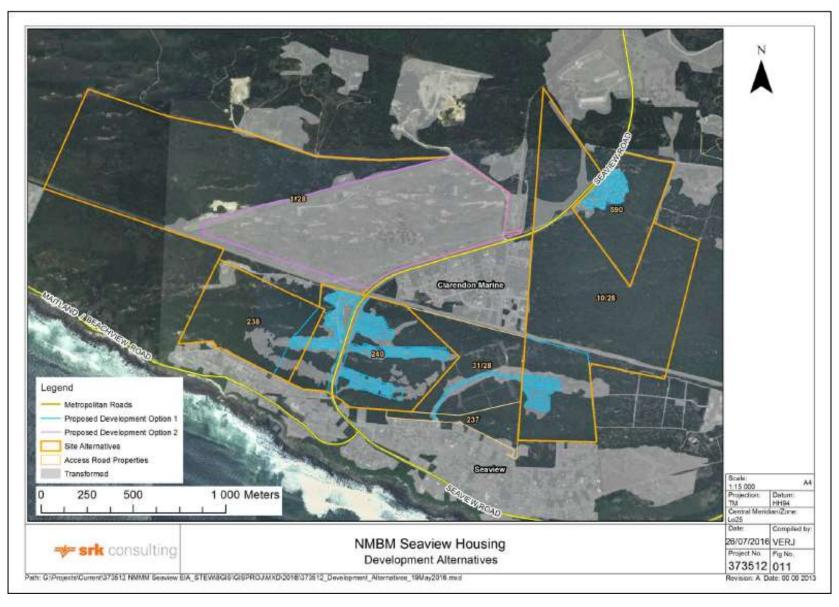


Figure 5. View of the layout of the two development options (1 and 2) for the proposed Seaview Low Income Housing Development (courtesy of SRK Consulting).

#### 5. ARCHAEOLOGICAL INVESTIGATION

## 5.1. Methodology

The proposed Development Option 2 area was surveyed on foot and owing to the impenetrable vegetation of Development Option 1 the accessible roads were followed and spot checks conducted along the existing internal gravel roads where exposed surface areas allowed for investigation, these were very few over most of the area. Photographs and the GPS co-ordinates were taken using a Garmin Oregon 650. The relevant GPS coordinates have been plotted on Google Earth generated maps.

A brief overview of archaeological research within the wider region and relevant archaeological, heritage, and cultural impact assessments have been included as an overview to the possible archaeological, historical and other heritage resources that may occur within the proposed mining area.

# 5.2. Results of the Archaeological Survey

# 5.2.1. Development Option 1



Figure 6. Aerial view showing the Development Option 1 areas proposed for the Low Income Housing Development.

The combined development of erven 590, 240 and 238 and Portion 10 of Farm 28, is proposed as Development Option 1 (Figure 6). The areas chosen for the positioning of the proposed development have in the past been disturbed by quarrying and agricultural activities. These areas have, however, within the last few years not been frequented and the vegetation cover has almost covered any evidence of previous human activities.

The proposed sites could not be thoroughly survey on foot owing to the mostly impenetrable dense forest and transformed vegetation cover. Attempts were made to follow the access roads that are clearly visible on older maps, however, most these internal roads are overgrown and/or have been closed off with vegetation growth (Figure 7-13).

Despite the area not being conducive to the walk-though survey and previous disturbances it is likely that coastal archaeological heritage resources and sites will be uncovered, especially within the undisturbed areas. Mitigation measures have been included in the recommendations sections of this report.



Figure 7. View of Erf 10/28 facing north.



Figure 8. View of Erf 10/28 in the background facing north from Penguin Way, Seaview.



Figure 9. View of Erf 240 facing north-west from Seaview Road.



Figure 10. View of Erf 240 facing north-east from Seaview Road.



Figure 11. View of Erf 590 facing south from Seaview Road, showing the existing dwellings of the New Rest Location (red circle).



Figure 12. View of the remaining existing roads allowing access along the proposed road leading to Erf 10/28.



Figure 13. View of the service road leading from Seaview Road and Clarendon Marine along the northern boundary of Erven 240, 31/28 and 10/28.

## 5.2.2. Development Option 2



Figure 14. Aerial view showing the Development Option 2 area proposed for the Low Income Housing Development as well as the built environment, wooden features and marine shell scatters recorded during the survey.

Development Option 2 can accommodate the entire development (and will allow for future expansion) on Portion 1 of Farm 28, however, this will require the municipality to purchase the land which will increase the development cost of the project.

The proposed development area was surveyed on foot, however, the area has been heavily disturbed by bush clearing and the establishment of pastures for equestrian purposes as well as buildings and a landing strip bordering the north of the property (Figures 15-17). The exposed surface and dune deflation areas were investigated for possible archaeological heritage resources (Figures 18-20).

The area comprises several buildings (SV2\_BE1-SV2\_BE7) including the main house, associated dwellings and two hangars. These structures are likely younger than 60 years and are of no historical significance. Two wooden features (SV2\_F1 and SV2\_F2) were identified on the eastern half of the property. These may have been feeding structures and are of no archaeological or historical significance.

Two areas yielded isolated scatters of *Donax serra* marine shell (SV2\_MS1 and SV2\_MS2) Figures 21-23). The *Donax serra* (white mussel) scatters may indicate the presence of archaeological coastal occupation usually collected along sandy beach areas, the closest being towards the Maitlands River mouth area.



Figure 15. View of the airstrip and adjacent hangar on Portion 1 of Farm 28 facing east.



Figure 16. View of the equestrian area and buildings on Portion 1 of Farm 28 facing north.



Figure 17. View of the western half of Portion 1 of Farm 28 showing the dense dune vegetation cover and Zwelendinga Location to the left of the image and Clarendon Marine suburb to the left facing south west.



Figure 18. View of the eastern half of Portion 1 of Farm 28 facing west showing the cleared area from an exposed sand deflation area.



Figure 19. View of the eastern half of Portion 1 of Farm 28 facing east showing the exposed dune deflation and cleared area.



Figure 20. View of the eastern half of Portion 1 of Farm 28 showing the dense dune vegetation facing north west.



Figure 21. View of the exposed surface area revealing occurrences of *Donax serra* marine shell.



Figure 22. View of the exposed surface area revealing occurrences of *Donax serra* marine shell.



Figure 23. Example of *Donax serra* marine shell documented within Portion 1 of Farm 28.

#### 6. DESCRIPTION AND HERITAGE GRADING OF SITES

# 6.1. Marine Shell Occurrences (SV2\_MS1 AND SV2\_MS2)

Two areas yielded isolated scatters of *Donax serra* marine shell (SV2\_MS1 and SV2\_MS2). The *Donax serra* (white mussel) scatters may indicate the presence of archaeological coastal occupation usually collected along sandy beach areas, the closest being towards the Maitlands River mouth area.

No grading has been allocated to the isolated scatters of *Donax serra* as the material documented is not a holistic representation of archaeological heritage resources that would occur below the vegetation cover and which may be uncovered during bush clearing and excavation activities. Therefore, it is recommended that an archaeologist be appointed to monitor the vegetation clearing and excavation activities of the proposed development to identify any potential sites and assess the sites' significance.

7. COORDINATES AND SITES FOR THE PROPOSED NELSON MANDELA BAY MUNICIPALITY (NMBM) SEAVIEW LOW INCOME HOUSING DEVELOPMENT, SEAVIEW, NELSON MANDELA BAY METROPOLITAN, EASTERN CAPE PROVINCE.

Table 2: Coordinates And Sites for the proposed Nelson Mandela Bay Municipality (NMBM) Seaview Low Income Housing Development, Seaview, Nelson Mandela Bay Metropolitan, Eastern Cape Province.

| REFERENCE            | DESCRIPTION                                       | COORDINATE                    | HERITAGE GRADING                            |  |  |  |  |  |
|----------------------|---|-------------------------------|---|--|--|--|--|--|
| Development Option 1 |   |                               |   |  |  |  |  |  |
| SV1_590              | Erf 590, existing New Rest<br>Location settlement | 34°00′04.02″S; 25°22′11.56″E  | N/A   |  |  |  |  |  |
| SV1_238              | Erf 238   | 34°00′27.21″S; 25°21′07.10″E  | N/A   |  |  |  |  |  |
| SV1_240              | Erf 240, existing<br>Zwelendinga Location         | 34°00′32.60″S; 25°21′23.21″E  | N/A   |  |  |  |  |  |
| SV1_10/28            | Erf 10/28   | 34°00′39.12″S; 25°21′57.40″E  | N/A   |  |  |  |  |  |
| Development          | Option 2  |                               |   |  |  |  |  |  |
| SV2                  | Portion 1 of Farm 28                              | 34°00′08.03″S; 25°21′19.08″E  | N/A   |  |  |  |  |  |
| SV2_MS1              | Donax serra marine shell scatter                  | 34°00′10.90″S; 25°21′10.68″E  | Not graded<br>(see 6.1. for<br>explanation) |  |  |  |  |  |
| SV2_MS2              | Donax serra marine shell scatter                  | 34°00′10.34″S; 25°21′13.44″E  | Not graded<br>(see 6.1. for<br>explanation) |  |  |  |  |  |
| SV2_F1               | Wooden feature                                    | 34°00′04.823″S; 25°21′34.91″E | N/A   |  |  |  |  |  |
| SV2_F2               | Wooden feature                                    | 34°00′08.89″S; 25°21′44.43″E  | N/A   |  |  |  |  |  |
| SV2_MH               | Main house  | 34°00′02.79″S; 25°21′17.40″E  | N/A   |  |  |  |  |  |
| SV2_BE1              | Associated building                               | 34°00′03.35″S; 25°21′12.08″E  | N/A   |  |  |  |  |  |
| SV2_BE2              | Associated building                               | 34°00′03.62″S; 25°21′10.77″E  | N/A   |  |  |  |  |  |
| SV2_BE3              | Associated building                               | 34°00′05.02″S; 25°21′09.30″E  | N/A   |  |  |  |  |  |
| SV2_BE4              | Associated building                               | 34°00′05.88″S; 25°21′08.95″E  | N/A   |  |  |  |  |  |
| SV2_BE5              | Associated building                               | 34°00′05.85″S; 25°21′02.55″E  | N/A   |  |  |  |  |  |
| SV2_BE6              | Associated building                               | 34°00′06.69″S; 25°21′02.37″E  | N/A   |  |  |  |  |  |
| SV2_BE7              | Associated building                               | 34°00′06.52″S; 25°21′03.11″E  | N/A   |  |  |  |  |  |

Table 3: Impact on the archaeological heritage resources for Development Option 1 and Development Option 2

| Impact on He<br>Resources | ritage | Mitigation            | Extent | Intensity | Duration  | Consequence | Probability | Significance | Status | Confidence |
|---------------------------|--------|-----------------------|--------|-----------|-----------|-------------|-------------|--------------|--------|------------|
| Construction              | Dev 1  | With<br>mitigation    | Local  | Low       | Long-term | Low         | Probable    | Low          | +ve    | High       |
|                           | Dev 2  | With mitigation       | Local  | Low       | Long-term | Low         | Probable    | Low          | +ve    | High       |
|                           | Dev 1  | Without<br>mitigation | Local  | Low       | Long-term | Low         | Probable    | Low          | -ve    | High       |
|                           | Dev 2  | Without<br>mitigation | Local  | Low       | Long-term | Low         | Probable    | Low          | -ve    | High       |
| Operation                 | Dev 1  | With mitigation       | Local  | Low       | Long-term | Low         | Possible    | Very Low     | +ve    | High       |
|                           | Dev 2  | With mitigation       | Local  | Low       | Long-term | Low         | Possible    | Very Low     | +ve    | High       |
|                           | Dev 1  | Without<br>mitigation | Local  | Low       | Long-term | Low         | Possible    | Very Low     | -ve    | High       |
|                           | Dev 2  | Without<br>mitigation | Local  | Low       | Long-term | Low         | Possible    | Very Low     | -ve    | High       |

## 8. CULTURAL LANDSCAPE

Cultural landscapes are increasingly becoming a significant considering factor when conducting various archaeological and heritage impact assessments for proposed developments. The areas investigated for the proposed Nelson Mandela Bay Municipality (NMBM) Seaview Low Income Housing Development, Seaview, Nelson Mandela Bay Metropolitan, Eastern Cape Province, is considered as having a low cultural heritage significance rated on the observation of archaeological heritage resources documented during the survey. In general the area 5 km within the coastline is considered highly archaeologically sensitive owing to the presence of pre-colonial occupation sites occurring within this stretch. The proposed development is situated within 2 km of the coastline and should therefore be viewed as being highly archaeologically sensitive which can be protected and conversed by following the appropriate mitigation measures.

This section gives a brief introduction to the concept of cultural landscape and its relation to various aspects of the dynamic interaction of humans as cultural agents and the landscape as a medium. A description of the interwoven relationships of humans with the landscape over time will be given including the archaeological, historical, and contemporary connections. Lastly, the living heritage makes up a small part of the study undertaken, its significance will be highlighted in relation to the communities who still identify with the area and retain a sense of identity to the landscape.

## 8.1. Concept of Cultural Landscape

Cultural landscapes can be interpreted as complex and rich extended historical records conceptualised as organisations of space, time, meaning, and communication moulded through cultural process. The connections between landscape and identity and, hence, memory are fundamental to the understanding of landscape and human sense of place. Cultural landscapes are the interface of culture and nature, tangible and intangible heritage, and biological and cultural diversity. They represent a closely woven net of relationships, the essence of culture and people's identity. They are symbol of the growing recognition of the fundamental links between local communities and their heritage, human kind, and its natural environment. In contemporary society, particular landscapes can be understood by taking into consideration the way in which they have been settled and modified including overall spatial organisation, settlement patterns, land uses, circulation networks, field layout, fencing, buildings, topography, vegetation, and structures. The dynamics and complex nature of cultural landscapes can be regarded as text, written and read by individuals and groups for very different purposes and with very many interpretations. The messages embedded in the landscape can be read as signs about values, beliefs, and practices from various perspectives. Most cultural landscapes are living landscapes where changes over time result in a montage effect or series of layers, each layer able to tell the human story and relationships between people and the natural processes.

The impact of human action of the landscape occurs over time so that a cultural landscape is the result of a complex history and creates the significance of place in shaping historical identities by examining a community's presence or sense of place. The deeply social nature of relationships to place has always mediated people's understanding of their environment and their movements within it, and is a process which continues to inform the construction of people's social identity today. Social and spatial relationships are dialectically interactive and interdependent. Cultural landscape reflects social relations and institutions and they shape subsequent social relations.

Cultural landscapes tell the story of people, events, and places through time, offering a sense of continuity, a sense of the stream of time. Landscapes reflect human activity and are imbued with cultural values. They combine elements of space and time, and represent political as well as social and cultural constructs. Culture shapes the landscape through day-to-day routine and these practices become traditions incorporated with a collective memory the ultimate embodiments of memorial consciousness', examples such as monuments, annual events and, archives. As they have evolved over time, and as human activity has changed, they have acquired many layers of meaning that can be analysed through archaeological, historical, geographical, and sociological study.

Indigenous people, European explorers, missionaries, pastoralists, international and domestic travellers all looked or look at similar landscapes and experience different versions of reality. Regardless of the power of different cultural groups, however, all groups create cultural landscape and interpret them from their own perspectives. This gives rise to tensions and contradictions between groups, invariably expressed in landscape forms as well.

The dynamics and complex nature of cultural landscapes can be regarded as text, written and read by individuals and groups for very different purposes and with very many interpretations. The messages embedded in the landscape can be read as signs about values, beliefs, and practices from various perspectives.

Most cultural landscapes are living landscapes where changes over time result in a montage effect or series of layers, each layer able to tell the human story and relationships between people and the natural processes. A common theme underpinning the concept of ideology of landscape itself it the setting for everything we do is that of the landscape as a repository of intangible values and human meaning that nurture our very existence. Intangible elements are the foundation of the existence of cultural landscapes, and that are still occupied by contemporary communities, Landscape, culture and collective memory of a social group are intertwined and that this binds the individuals to their community. Culture shapes their everyday life, the values bind gradually, change slowly, and transfer from generation to generation –

culture is a form of memory. We see landscapes as a result of our shared system of beliefs and ideologies. In this way landscape is a cultural construct, a mirror of our memories and myths encoded with meanings which can be read and interpreted. Pivotal to the significance of cultural landscapes and the ideas of the ordinarily sacred is the realisation that it is the places, traditions, and activities of ordinary people that create a rich cultural tapestry of life, particularly through our recognition of the values people attach to their everyday places and concomitant sense of place and identity.

Living heritage means cultural expressions and practices that form a body of knowledge and provide for continuity, dynamism, and meaning of social life to generations of people as individuals, social groups, and communities. It also allows for identity and sense of belonging for people as well as an accumulation of intellectual capital current and future generation in the context of mutual respect for human, social and cultural rights.

Protection of these cultural landscapes involves some management issues such as successful conservation is based on the continuing vital link between people and their landscapes. This link can be disrupted or affected by for instance economic reasons. Other threats can also be attributed to urban expansion and development, tourism, war and looting and something beyond our human intervention: natural disasters and climate change. Cultural landscape management and conservation processes bring people together in caring for their collective identity and heritage, and provide a shared local vision within a global context. Local communities need, therefore, to be involved in every aspect of identification, planning and management of the areas as they are the most effective guardians of landscape heritage.

Most elements of living heritage are under threat of extinction due to neglect, modernisation, urbanisation, globalisation, and environmental degradation. Living heritage is at the centre of people's culture and identity, it is important to provide space for its continued existence. Living heritage must not be seen as merely safeguarding the past, but it must be seen as safeguarding the logic of continuity of what all communities or social groups regard as their valuable heritage, shared or exclusive.

In some instances, villages may capitalise on local landscape assets in order to promote tourism. Travel and tourism activities are built around the quest for experience, and the experience of place and landscape is a core element of that quest. It is a constant desire for new experiences that drives tourism, rather than a quest for authenticity. It is, therefore, important to engage actively with the tourism industry so that aspects of life and landscape important to cultural identity, including connection with place are maintained.

# 8.2. Archaeological Landscape

The pre-colonial human activity and occupation within the proposed area for development cannot be viewed in isolation with the immediate surrounds and wider region of Port Elizabeth and stretch of coastline to the Groenvlei Mountains to the north. The archaeological resources identified during heritage impact assessment and general recording and observation shows that the area has been inhabited by early humans, *Homo erectus* (Early Stone Age) and *Homo sapiens* (Middle Stone Age) as well as modern humans, *Homo sapiens sapiens* (Later Stone Age). The only remains dating to the Early and Middle Stone Ages are stone artefacts as the organic evidence and sites have not been preserved. The influence of climatic conditions and the rising and falling of the sea levels may also attribute to much archaeological site information being lost.

It is however evidence of occupation within the last 10 000 years including the presence Khoekhoen pastoralists / herders that is marked within the proposed development and immediate surrounds. Shell middens occur all along this coastline, now mostly covered in dense dune vegetation or eroding out of the road cuttings along Marine Drive to Maitlands River mouth. These sites yield an abundance of information mostly owing to this area not being systematically researched in the past as well as continuous coastal development that destroys traces of these sites. Developments like these allow heritage managers to identify the extent of the archaeological occupation as well assist in the protection and conservation of these sites as well as informing the public on the significance of these heritage resources. It is, unfortunately, the smaller developments (construction of a house or area not included the NHRA) that destroys these sites one plot at a time.

Coastal areas / shell middens were also used as burial areas for the deceased. This is evidenced by several human remains being exposed by eroding dunes / shell middens and development. Pre-colonial human remains are mostly unmarked and invisible on the landscape, however, in some instances, they may be marked by organised piles of stones.

## 9. RECOMMENDATIONS

On observation the overall area is considered as having a *low archaeological heritage significance*, however, it must be noted that the proposed development areas fall within the very sensitive archaeological coastal area and it is highly likely that archaeological coastal occupation remains and sites will be uncovered during bush clearing and excavation activities. Development may proceed as planned however the following recommendations must be considered before development continues:

1. Development Option 2 is the preferred area for development of the Low Income Housing Project owing to the area already have been disturbed and transformed over

the majority of the area over time. There is a higher likelihood that *in situ* archaeological sites may occur within the areas proposed for Development Option 1, especially within the undisturbed forested and densely vegetated areas.

- 2. If the current layout is changed, an archaeological walk-through survey of the changes must be conducted and further mitigatory recommendations may be made if necessary.
- 3. Portions of the proposed area for development are covered in dense vegetation and sites/features may be covered by soil and vegetation and will only be located once this has been removed. It would be preferred that a professional archaeologist be appointed to monitor the vegetation clearing to identify the extent of the occurrence of archaeological coastal remains and sites. The responsibility of the archaeologist will be to guide the developers and construction managers on the preferred method of vegetation clearing and monitor the vegetation clearing and record any archaeological scatters and sites that may be uncovered. The decision for collection and possible test-pitting and phase 2 mitigation will be the decision of the appointed archaeologist after assessment of significance. The archaeologist on assessment of the activities and the findings make further recommendations such as monitoring during excavations. The cost of appointment will be the responsibility of the developer.
- 4. If concentrations pre-colonial archaeological heritage material and/or human remains (including graves and burials) are uncovered during construction, all work must cease immediately and be reported to the Albany Museum (046 622 2312) and/or the Eastern Cape Provincial Heritage Resources Agency (ECPHRA) (043 745 0888) so that systematic and professional investigation/excavation can be undertaken. Phase 2 mitigation in the form of test-pitting/sampling or systematic excavations and collections of the pre-colonial shell middens and associated artefacts will then be conducted to establish the contextual status of the sites and possibly remove the archaeological deposit before development activities continue.
- 5. A person must be trained as a site monitor to report any archaeological sites found during the development. Construction managers/foremen and/or the Environmental Control Officer (ECO) should be informed before construction starts on the possible types of heritage sites and cultural material they may encounter and the procedures to follow when they find sites.
- 6. The recommendation from Binneman 2009 for Portion 1 of Farm 28 (Option 2) recommended that:
  - "Each home owner and visitor to the proposed development must be made aware of the importance, sensitivity, conservation and protection of the cultural heritage of the region to avoid possible damage to heritage features or removal of material from heritage sites anywhere in the region. This should include:

• Terms of Conditions, in the form of a 'management strategy' should be included in the any other relevant legal organisation associated with the proposed development. The purpose of this 'management strategy' would be to inform the home owners and visitors to the development of possible heritage resources on the properties and surrounds, and to prevent, or at best minimize possible damage of sites to prevent the collecting of material by residents and/or visitors. This 'management strategy' document (Terms of Conditions) can be compiled by the Eastern Cape Provincial Heritage Resources Authority (ECPHRA) in cooperation with the Home Owners Association or relevant organisation. The information must also be displayed on information boards in public places and along paths to the coast."

As the current proposed development differs vastly from the original reason for subdivision of Portion 1 of the Farm 28, from residential to low income housing, no Home Owners Association will be established. It is therefore suggested that the developer, Nelson Mandela Bay Municipality, erect signage that informs the residents and visitors to the Seaview housing project of the archaeological heritage of the area.

#### Motivation for 6

Archaeological heritage resources are non-renewable and also protected by the National Heritage Resources Act (NHRA 25 of 1999). The immediate and adjacent areas to the proposed development are rich in archaeological heritage sites, i.e. open-air sites with valuable and unique archaeological deposits. These sites and others will be 'discovered' by landowners and visitors during their stay/visit to the housing development and region. The main concern is to protect and conserve these sites and their contents. There is no doubt that the development will have an impact and ripple effect on the archaeological heritage resources of the region. The impact will be indirect, but will increase over time. It is therefore the responsibility of the developers to inform potential home owners and visitors to the development of the importance of the archaeological heritage of the area. In this way, the developers will make a contribution to the potential protect and preservation of these archaeological resources of the region.

#### 10. CONCLUSION

Two proposed Development Options (option 1 and Option 2) have been proposed for the NMBM Seaview Low Income Housing Development, Seaview. The combined development of erven 590, 240 and 238 and Portion 10 of Farm 28, is proposed as Development Option 1. Development Option 2 can accommodate the entire development (and will allow for future expansion) on Portion 1 of Farm 28, however, this will require the municipality to purchase the land which will increase the development cost of the project. Development Option 2 is the preferred area for development of the Low Income Housing Project owing to the area already have been disturbed and transformed over the majority of the area over time. There is a higher likelihood that in situ archaeological

sites may occur within the areas proposed for Development Option 1, especially within the undisturbed forested and densely vegetated areas. This in turn will require largescale Phase 2 mitigation excavations.

The proposed development would have negative implications on the archaeological heritage remains documented within the proposed area during the bush clearing and excavation activities of the development. The negative implications include the destruction unseen coastal archaeological heritage resources and further occurrences that are not immediately visible. The recommendations must be considered as appropriate mitigation measures to protect and conserve the archaeological heritage remains observed within the proposed development area and further archaeological remains that may occur and are not immediately visible on the surface.

#### 11. REFERENCES

- Beinart, W. 2003. The rise of conservation in South Africa. Oxford University Press.
- Binneman, JNF. 1996. The symbolic construction of communities during the Holocene Later Stone Age in the south-eastern Cape. Unpublished D.Phil. thesis: University of the Witwatersrand.
- Binneman, JNF. 1997. Results from a test excavation at The Havens Cave, Cambria, south-Eastern Cape. *Southern African Field Archaeology* 6: 93-105.
- Binneman, JNF. 1998. Results from a test excavation at Kleinpoort Shelter in the Baviaanskloof, Eastern Cape Province. *Southern African Field Archaeology* 7: 90-97.
- Binneman, JNF. 1999a. Results from a test excavation at Groot Kommandokloof Shelter in the Baviaanskloof / Kouga region, Eastern Cape Province. *Southern African Field Archaeology* 8: 100-107.
- Binneman, JNF. 1999b. Mummified human remains from the Kouga Mountains, Eastern Cape. *The Digging Stick* 16: 1-12.
- Binneman, JNF. 2000. Results from two test excavations in the Baviaanskloof Mountains, Eastern Cape Province. *Southern African Field Archaeology* 9: 81-92.
- Binneman, JNF. 2001. An introduction to a Later Stone Age coastal research project along the south-eastern Cape coast. *Southern African Field Archaeology* 10: 75-87.
- Binneman, JNF. 2005. Archaeological research along the south-eastern Cape coat part 1: open-air shell middens. *Southern African Field Archaeology* 13 & 14: 49-77. 2004 / 2005.
- Binneman, JNF. 2007. Archaeological research along the south-eastern Cape Coast part 2, caves and shelters: Kabeljous River Shelter 1 and associated stone tool industries. *Southern African Field Archaeology* 15 & 16: 57-74.
- Binneman, J. & Hall, S. 1993. The context of four painted stones from the southeastern Cape and Eastern Cape. *Southern African Field Archaeology*, 2:89-95.

- Cairns, P. 1975. A report on the circular stone features associated with coastal shell middens at Cape St Francis. *The Southern African Archaeological Bulletin*, 30 (117/118): 36-39.
- Deacon, H.J. 1995. Two late Pleistocene-Holocene Archaeological Depositories from the Southern Cape, South Africa. *Southern African Archaeological Bulletin*, 5:121131.
- Deacon, J. 1965. Part 1: Cultural Material from the Gamtoos Valley Shelter (Andrieskraal). *The Southern African Archaeological Bulletin*, 20(80): 193-200.
- Deacon, H.J. 2008. The Context of the 1967-68 sample of human remains from Cave 1 KRM Main Site. *South African Archaeological Society*, Goodwin Series, 10: 143149.
- De Villiers, H. 1974. Human Skeletal Remains from Cape St Francis, Cape Province. The South African Archaeological Bulletin, 29(115/116): 89-91.
- Dewar, G. & Pfeiffer, S. 2004. Postural Behaviour of Later Stone Age People in South Africa. *The South African Archaeological Bulletin*, 59(180): 52-58.
- Francheschini, G. & Compton, J.S. 2006. Holocene Evolution of the 16 Mile Beach Complex, Western Cape, South Africa. *Journal of Coastal Research*, 22(5): 11581166.
- Gess, W.H.R. 1969. Excavations of a Pleistocene bone deposit at Aloes near Port Elizabeth. South African Archaeological Bulletin 24:31-32.
- Hall, S. & Binneman, J. 1987. Later Stone Age Burial Variability in the Cape: A Social Interpretation. *The South African Archaeological Bulletin*, 42(146): 140-142.
- Henderson, Z. 1992. The context of some MSA hearths at Klasies River Shelter 1 B:

  Implications for understanding human behaviour. *Southern African Field Archaeology*, 1:14-26.
- Hine, P. Sealy, J. Halkett, D. & Hart, T. 2010. Antiquity of Stone Walled Tidal Fish Traps on the Cape Coast, South Africa. *The South African Archaeological Bulletin*, 65 (191): 35-44.
- Hollman, J. 2005. Using Behavioural Postures and Morphology to Identify Hunter-gatherer Rock Paintings of Therianthropes in Western and Eastern Cape Provinces, South Africa. *The Southern African Archaeological Bulletin*, 60(182): 84-95.
- Klein, R. 1986. A provisional statements on terminal Pleistocene Mammalian extinctions in the Cape Biotic Zone, Southern Cape Province, South Africa. *Goodwin Series*, No. 2, Progress in Later Cenozoic Studies in South Africa, pp 39-45.
- Klein, R.G. 1986. The Prehistory of the Stone Age Herders in the Cape province of South Africa. *Goodwin Series*, Vol. 5, Prehistoric Pastoralism in Southern Africa, pp 5-12.
- Maggs, T. 1977. Some recent radiocarbon dates from Eastern and Southern Africa. *The Journal of African History*, 18(2): 161-191.
- Mitchell, P.J. 1996.Prehistoric Exchange and Interaction in South-Eastern Southern Africa: Marine Shells and Ostrich Eggshell. *The African Archaeological Review*, 13(1): 36-76.

- National Heritage Resources Act 25 of 1999.
- Nienaber, G.S. & Raper, P.E. 19n. Toponomylca Hottentotica. HSRC: Pretoria.
- Parkington, J. & Hall, M. 1987. Patterning in recent radiocarbon dates from Southern Africa as a reflection of prehistoric settlement and interaction. *The Journal of African History*, 28(1): 1-25.
- Pearce, D.G. 2005. Iconography and Interpretation of the Tierkloof Painted Stone. Goodwin Series, 9, Further Approaches to Southern African Rock Art, pp 45-53.
- Pfeiffer, S. & Harrington, L. 2011. Bioarchaeological evidence for the basis of small adult stature in Southern Africa. *Growth, mortality and small stature*. Current Anthropology, 52(3).
- Phillips, A. 1998. The nature of cultural landscapes a nature conservation perspective. Landscape Research 23:1, 21-38.
- Rapoport, A. 1992. On cultural landscapes. TDSR 3:3, 33-47.
- Rudner I J. 1968. Strandloper pottery from South and South West Africa. Annals of the South African Museum 49(2). Cape Town.
- Rudner, J. 1979. The use of stone artefacts and pottery among the Khoisan peoples in historic and protohistoric times. *The South African Archaeological Bulletin*, 34(129): 3-17.
- Sealy, J. & Pfeiffer, S. 2000. Diet, Body Size, and Landscape Use among Holocene People in the Southern Cape, South Africa. *Current Anthropology* 41(4): 642-655.
- Steyn, M.; Binneman, J & Loots, M. 2007. The Kouga Mummified Human Remains. South African Archaeological Bulletin, 62(185): 3-8.
- South African Heritage Resources Agency (SAHRA): Minimum Standards for Archaeological Impact Assessments.
- Sparrman, A. 1785. A voyage to the Cape of Good Hope towards the Antarctic polar circle and around the world, but chiefly into the country of the Hottentots and Caffres, from the year 1772 to 1776. Vol. 1. London: Robinson.
- SRK Consulting, 2016. NMBM Seaview Low Income Housing Development, Final Scoping Report. Prepared for Nelson Mandela Bay Municipality (Report No. 373512/4) (DEDEAT Ref No. ECm1/C/LN2/M/01-2014)
- Tankard, A.J. & Roger, J. 1978. Late Cenozoic palaeoenvironments on the west coast of Southern Africa. *Journal of Biogeography*, 5: 319-337.
- Taylor, K. 2008. Landscape and Memory: cultural landscapes, intangible values and some thoughts on Asia. In: 16<sup>th</sup> ICOMOS General Assembly and International Symposium: 'Finding the spirit of place between the tangible and intangible', 29 September 4 October 2008, Quebec, Canada.
- Thackeray, F. & Feast, E.C. 1974. A Midden Burial from Cape St Francis, Eastern Cape Province. *The South African Archaeological Bulletin*, 29(115/116): 92.
- Theal, G.M. 1896. Historische Dokumenten. Reis van den Vaandrig Beutler in 1752. Van de Sandt de VHliers &. Co (Spk) Drukkers: Kaapstad.
- Turner, M. 1970. A Search for the Tsitsikamma Shelters. *The South African Archaeological Bulletin*, 28(98): 67-70.

Wurz, S. 2008. Modern Behaviour at Klasies River. *Goodwin Series*, 10, Current Themes in MSA Research, pp 150-156.

#### 12. RELEVANT ARCHAEOLOGICAL AND HERITAGE IMPACT ASSESSMENTS

- Aikman, H. 2010. Proposed Private Burial Portions 36, 37 and 38 of Farm No. 18 Goedemoedsfontein: Port Elizabeth.
- Bennie, J. 2008a. Heritage Impact Assessment: Portion 87 of Farm Cragga Kamma No. 23.
- Bennie, J. 2008b. Heritage Impact Assessment: Parsons Vlei, Port Elizabeth.
- Binneman, J. 2007. A Phase 1 Archaeological Heritage Impact Assessment of the proposed construction of the chicken broiler houses of the Farm Rooihoogte Erf 328, Portions 25 and 26, Uitenhage District, Nelson Mandela Bay Municipality, Eastern Cape. Albany Museum: Grahamstown.
- Binneman, J. 2008a. A Letter of Recommendation (with conditions) for the Exemption of a Full Phase 1 Archaeological and Heritage Impact Assessment for the Proposed Residential Development on Erven 18 and 20 Parsons Vlei, Port Elizabeth, Nelson Mandela Bay Municipality, District of Port Elizabeth, Eastern Cape Province.
- Binneman, J. 2008b. A phase 1 archaeological heritage impact assessment of the proposed Amanzi Country Estate, Uitenhage District, Nelson Mandela Metropolitan Municipality, Eastern Cape.
- Binneman, J. 2008c. A phase 1 archaeological impact assessment for the proposed agricultural village on Portion 22 and 40 of the Farm Witteklip No. 466, Port Elizabeth District, Eastern Cape.
- Binneman, J. 2008d. Phase 1 archaeological impact assessment of the proposed development of a sand quarry on Erf 429, Theescombe, Port Elizabeth, Nelson Mandela Bay Municipality, Eastern Cape Province.
- Binneman, J. 2009a. A phase 1 archaeological heritage impact assessment for the proposed subdivision and rezoning of portion 1 of the Farm Seaview 28, Port Elizabeth, Eastern Cape for the establishing of a residential development.
- Binneman, J. 2009b. A phase 1 archaeological heritage impact assessment of the proposed rezoning and subdivision of portion 30 of the Farm Maitland Mines No. 478, Port Elizabeth District, Eastern Cape Province.
- Binneman, J. 2009c. A phase 1 archaeological heritage impact assessment for the proposed subdivision and rezoning of portion 10070, 409 and the remainder of Erf 385, Theescombe, Port Elizabeth, Eastern Cape, for the establishing of a residential development.
- Binneman, J.2010a. A phase 1 archaeological impact assessment for the proposed subdivision of portion 12 of the Farm Kragga Kamma No. 23, Port Elizabeth, Nelson Mandela Bay Municipality, Eastern Cape Province, for the development of an agrivillage and the necessary services infrastructure.
- Binneman, J. 2010b. A phase 1 archaeological heritage impact assessment for the proposed rezoning and subdivision of portion 1 and 118 of the Farm Chelsea No.

- 25 (Kragga Kamma Game Park), Port Elizabeth, Nelson Mandela Bay Municipality, to establish a resort development.
- Binneman, J. 2010c. A phase 1 archaeological heritage impact assessment for the proposed Seaview Eco-Cemetery extension on portions 38/18, 37/18 and 36/18, Goedemoedsfontein, Port Elizabeth, Eastern Cape province.
- Binneman, J. 2011. A letter of recommendation (with conditions) for the exemption of a full phase 1 archaeological heritage impact assessment for the proposed development of a Skid Pad on portion 13 (a portion of portion 3) of the Farm Gedults River No. 411, St Albans, Port Elizabeth, Eastern Cape Province.
- Binneman, J. 2012. A letter of recommendation (with conditions) for the exemption of a full phase 1 archaeological heritage impact assessment for the proposed construction of a petroport and associated infrastructure on portions 86, 147 and 148 of Farm Gedults River No. 411, Division Uitenhage, Eastern Cape Province.
- Binneman, J. & Booth, C. 2009a. A letter of recommendation for the exemption of a full phase 1 archaeological heritage impact assessment for the proposed sand mine on portion 1 (Lemoenfontein) of the Farm Die Woud No. 500, District of Humansdorp, Eastern Cape Province.
- Binneman, J.N.F. & Booth, C. 2009b. A Phase 1 Archaeological Impact Assessment (AIA) for the Proposed Installation of a 132kv Electricity Supply Line, Bloemendal to Tembani T-Off, Nelson Mandela Metropolitan Municipality, Port Elizabeth, Eastern Cape Province. Prepared for SRK Consulting.
- Binneman, J. & Booth, C. 2010. A phase 1 archaeological impact assessment for the proposed 20MW wind farm on three alternatives: Erf 121 Driftsands (site alternative 1), Bushy Park Farm, Remainder of Erf 26, as well as portions 5, 6, 7 thereof (site alternative 2) and Rietfontein Farm, Erf 594, Van Staden East (site alternative 3), Nelson Mandela Metropolitan Municipality, Eastern Cape Province.
- Binneman, J.; Booth, C. & Higgitt, N. 2010. A phase 1 archaeological impact assessment for the proposed Coega Ridge Nu-Way Housing Development, Farms Welbadachtsfontein 300, Coega Kop 313, Coegas Kop 316, Coegas Kop 314, Nelson Mandela Metropolitan Municipality, Port Elizabeth, Eastern Cape Province.
- Binneman, J.; Booth, C. & Higgitt, N. 2010. An archaeological desktop study and phase 1 archaeological impact assessment for the proposed Clidet Data Cable between Bloemfontein, Orange Free State and Graaff Reinet, Eastern Cape Province; Colesburg, Orange Free State and Port Elizabeth, Eastern Cape; George, Western Cape province and Port Elizabeth, Eastern Cape province and Aliwal North and East London, Eastern Cape Province.
- Booth, C. 2012. An archaeological 'ground-truthing' survey of the footprint for the proposed Metrowind Wind Energy Facility on the Farm Rietfontein, Van Stadens, Nelson Mandela Bay Municipality, Port Elizabeth, Eastern Cape Province.
- Booth, C. 2013. A Phase 1 Archaeological Impact Assessment for The Proposed Witteklip Waste Water Treatment Works and Connecting Sewer Line, Van Stadens, Nelson Mandela Bay Municipality, Eastern Cape Province. Prepared for SRK Consulting.
- Booth, C. 2014a. A letter of recommendation (with conditions) for the exemption of a full phase 1 archaeological impact assessment for the proposed Langbos Bulk

- Water Supply Service and Waste Water Service Pipelines, Sundays River Valley Municipality, Cacadu District Municipality, Eastern Cape Province.
- Booth, C. 2014b. A Letter of Recommendation (with conditions) for the Exemption of a Full Phase 1 Archaeological Impact Assessment for the Proposed Mining Permit Application on the Farm Altondale 408, Nelson Mandela Metropolitan Municipality (NMMM), Eastern Cape Province.
- Booth, C. & Sanker, S. 2012. An Archaeological Ground-Truthing Survey for the Proposed Power Line Corridor for the Metrowind Wind Energy Facility (WEF), Van Staden's, Nelson Mandela Metropolitan Municipality, Eastern Cape Province. Prepared for SRK Consulting.
- Van Ryneveld, K. 2007. Phase 1 archaeological impact assessment: The Hopewell Conservation Project, Greenbushes, Port Elizabeth, Eastern Cape, South Africa.
- Webley, L. E. 2009. Phase 1 Heritage Impact Assessment: Caravan Park Development At Van Stadens River Mouth, Cacadu District, Eastern Cape.
- Wahl, E. & Van Schalkwyk, L. 2013b. Phase 1 Archaeological Impact Assessment Report: Proposed 132kV power line and substation infrastructure, Melkhout – Patensie, Kouga Road Municipality, Cacadu District, Eastern Cape Province.

#### 13. GENERAL REMARKS AND CONDITIONS

**NOTE:** This report is a phase 1 archaeological impact assessment (AIA) only and does not include or exempt other required specialist assessments as part of the heritage impact assessments (HIAs).

The National Heritage Resources Act (Act No. 25 of 1999, Section 35 [Brief Legislative Requirements]) requires a full Heritage Impact Assessment (HIA) in order that all heritage resources including all places or objects of aesthetics, architectural, historic, scientific, social, spiritual, linguistic, or technological value or significance are protected. Thus any assessment should make provision for the protection of all these heritage components including archaeology, shipwrecks, battlefields, graves, and structures older than 60 years, living heritage, historical settlements, landscapes, geological sites, palaeontological sites and objects.

It must be emphasized that the conclusions and recommendations expressed in this phase 1 archaeological impact assessment (AIA) are based on the visibility of archaeological remains, features and, sites and may not reflect the true state of affairs. Many archaeological remains, features and, sites may be covered by soil and vegetation and will only be located once this has been removed. In the event of such archaeological heritage being uncovered (such as during any phase of construction activities), archaeologists or the relevant heritage authority must be informed immediately so that they can investigate the importance of the sites and excavate or collect material before it is destroyed. The onus is on the developer to ensure that this agreement is honoured in accordance with the National Heritage Resources Act No. 25 of 1999 (NHRA 25 of 1999).

Archaeological Specialist Reports (desktops and AIA's) will be assessed by the relevant heritage resources authority. The final comment/decision rests with the heritage resources authority that may confirm the recommendations in the archaeological specialist report and grant a permit or a formal letter of permission for the destruction of any cultural sites.

# **APPENDIX A: HERITAGE LEGISLATIVE REQUIREMENTS**

Sections 3, 34, 35, 36, 38, 48, 49 and 51 of the National Heritage Resources Act 25 of 1999 apply:

#### S3. National estate

- (1) For the purposes of this Act, those heritage resources of South Africa which are of cultural significance or other special value for the present community and for future generations must be considered part of the national estate and fall within the sphere of operations of heritage resources authorities.
- (2) Without limiting the generality of subsection (1), the national estate may include -
  - (a) places, buildings, structures and equipment of cultural significance;
  - (b) places to which oral traditions are attached or which are associated with living heritage;
  - (c) historical settlements and townscapes;
  - (d) landscapes and natural features of cultural significance;
  - (e) geological sites of scientific or cultural importance;
  - (f) archaeological and palaeontological sites;
  - (g) graves and burial grounds, including -
    - (i) ancestral graves;
    - (ii) royal graves and graves of traditional leaders;
    - (iii) graves and victims of conflict;
    - (iv) graves of individuals designated by the Minister by notice in the Gazette;
    - (v) historical graves and cemeteries; and
    - (vi) other human remains which are not covered in terms of the Human Tissue Act, 1983 (Act No. 65 of 1983);
  - (h) sites of significance relating to the history of slavery in South Africa;
  - (i) movable objects, including -
    - (i) objects recovered from the soil or waters of South Africa, including archaeological and palaeontological specimens;
    - (ii) objects to which oral traditions are attached or which are associated with living heritage;
    - (iii) ethnographic art and objects;
    - (iv) military objects;
    - (v) objects of decorative or fine art;
    - (vi) objects of scientific or technological interest; and
    - (vii) books, records, documents, photographic positives and negatives, graphic, film or video material or sound recordings, excluding those that are public records as defined in section 1(xiv) of the National Archives of South Africa Act (Act No. 43 of 1996).
- (3) Without limiting the generality of subsections (1) and (2), a place or object is to be considered part of  $^{19}$  national estate if it has cultural significance or other special value because of
  - (a) its importance in the community, or pattern of South Africa's history;
  - (b) its possession of uncommon, rare or endangered aspects of South Africa's natural or cultural heritage;
  - (c) its potential to yield information that will contribute to an understanding of South Africa's natural or cultural heritage;
  - (d) its importance in demonstrating the principal characteristics of a particular class of South Africa's natural or cultural places or objects;
  - (e) its importance in exhibiting particular aesthetic characteristics valued by a community or cultural group;
  - (f) its importance in demonstrating a high degree of creative or technical achievement at a particular period:
  - (g) its strong or special association with the life or work of a person, group or organisation of importance in the history of South Africa; and
  - (i) sites of significance relating to the history of slavery in South Africa.

#### S34. Structures

- (1) No person may alter or demolish any structure or part of a structure which is older than 60 years without a permit issued by the relevant provincial heritage resources authority.
- (2) Within three months of the refusal of the provincial heritage resources authority to issue a permit, consideration must be given to the protection of the place concerned in terms of one of the formal designations provided for in Part 1 of this Chapter.
- (3) The provincial heritage resources authority may at its discretion, by notice in the Provincial Gazette, make an exemption from the requirements of subsection (1) within a defined geographical area, provided that it is satisfied that heritage resources falling into the defined area or category have been identified and adequately provided for in terms of the provisions of Part 1 of this Chapter.
- (4) Should the provincial heritage resources authority believe it to be necessary if by, following a threemonth notice period published in the Provincial Gazette, withdraw or amen a notice under subsection (3).

#### S35. Archaeology, palaeontology and meteorites

- (1) Subject to the provisions of section 8, the protection of archaeological and palaeontological sites and material and meteorites is the responsibility of a provincial heritage resources authority: Provided that the protection of any wreck in the territorial waters and maritime cultural zone shall be the responsibility of SAHRA.
- (2) Subject to the provisions of subsection (8)(a), all archaeological objects, palaeontological material and meteorites are the property of the State. The responsible heritage authority must, on behalf of the State, at its discretion ensure that such objects are lodged with a museum or other public institution that has a collation policy acceptable to the heritage resources authority and may in doing so establish such terms and conditions as it sees fit for the conservation of such objects.
- (3) Any person who discovers archaeological or palaeontological objects or material or a meteorite in the course of development or agricultural activity must immediately report the find to the responsible heritage resources authority, or to the nearest local authority or museum, which must immediately notify such heritage resources authority.
- (4) No person may, without a permit issued by the responsible heritage resources authority—
  - (a) destroy, damage, excavate, alter, deface or otherwise disturb any archaeological or palaeontological site or any meteorite;
  - (b) destroy, damage, excavate, remove from its original position, collect or own any archaeological or palaeontological material or object or any meteorite;
  - (c) trade in, sell for private gain, export or attempt to export from the Republic any category of archaeological or palaeontological material or object, or any meteorite; or
  - (d) bring onto or use at an archaeological or palaeontological site any excavation equipment or any equipment which assist in the detection or recovery of metals or archaeological and palaeontological material or objects, or use such equipment for the recovery of meteorites.
- (5) When the responsible heritage resources authority has reasonable cause to believe that any activity or development which will destroy, damage or alter any archaeological or palaeontological site is under way, and where no application for a permit has been submitted and not heritage resources management procedure in terms of section 38 has been followed, it may
  - (a) Serve on the owner or occupier of the site or on the person undertaking such development an order for the development to cease immediately for such period as is specified in the order;
  - (b) Carry out and investigation for the purpose of obtaining information on whether or not an archaeological or palaeontological site exists and whether mitigation is necessary;
  - (c) If mitigation is deemed by the heritage resources authority to be necessary, assist the person on whom the order has been served under paragraph (a) to apply for a permit as required in subsection (4); and
  - (d) Recover the costs of such investigation from the owner or occupier of the land on which it is believed an archaeological or palaeontological site is located or from the person proposing to undertake the development if no application for a permit is received within two weeks of the order being served.

- (5) The responsible heritage resources authority may, after consultation with the owner of the land on which archaeological or palaeontological site or a meteorite is situated, serve a notice on the owner or any other controlling authority, to prevent activities within a specified distance from such site or meteorite.
- (6)(a) Within a period of two years from the commencement of this Act, any person in possession of any archaeological or palaeontological material or object or any meteorite which was acquired other than in terms of a permit issued in terms of this Act, equivalent provincial legislation or the National Monuments Act, 1969 (Act No. 28 of 1969), must lodge with the response heritage resources authority lists of such objects and other information prescribed period shall be deemed to have been recovered after the date on which this Act came into effect.
  - (b) Paragraph (a) does not apply to any public museum or university.
  - (c) The responsible authority may at its discretion, by notice in the Gazette or the Provincial Gazette, as the case may be, exempt any institution from the requirements of paragraph (a) subject to such conditions as may be specified in the notice, and may by similar notice withdraw or amen such exemption.
- (8) and object or collection listed under subsection (7) -
  - (a) remains in the ownership of the possessor for the duration of his or her lifetime, and SAHRA must be notified who the successor is; and
- (9) must be regularly monitored in accordance with regulations by the responsible heritage authority.

#### S36. Burial grounds and graves

- (1) Where it is not the responsibility of any other authority, SAHRA must conserve and generally care for burial grounds and graves protected in terms of this section, and it may make such arrangements for their conservation as it sees fit.
- (2) SAHRA must identify and record the graves of victims of conflict and any other graves which it deems to be of cultural significance and may erect memorials associated with the grave referred to in subsection (1), and must maintain such memorials.
- (3)(a) No person may, without a permit issued by SAHRA or a provincial heritage resources authority—
  - (a) destroy, damage, alter, exhume or remove from its original position or otherwise disturb the grave of a victim of conflict, or any burial ground or part thereof which contains such graves;
  - (b) destroy, damage, alter, exhume, remove from its original position or otherwise disturb any grave or burial ground older than 60 years which is situated outside a formal cemetery administered by a local authority; or
  - (c) bring onto or use at a burial ground or grave referred to in paragraph (a) or (b) any excavation equipment, or any equipment which assists in the detection or recovery of metals.
- (3) SAHRA or provincial heritage resources authority may not issue a permit for the destruction or damage of any burial ground or grave referred to in subsection (3)(a) unless it is satisfied that the applicant has made satisfactory arrangements for the exhumation and re-interment of the contents of such graves, at the cost of the applicant and in accordance with any regulations made by the responsible heritage resources authority.
- (4) SAHRA or a provincial heritage resources authority may not issue a permit for any activity under subsection (3)(b) unless it is satisfied that the applicant has, in accordance with regulations made by the responsible heritage resources authority -
  - (a) Made a concerted effort to contact and consult communities and individuals who by tradition have an interest in such grave or burial ground; and
  - (b) Reached agreements with such communities and individuals regarding the future of such grave or burial ground.
- (5) Subject to the provision of any other law, any person who in the course of development or any other activity discovers the location of a grave, the existence of which was previously unknown, must immediately cease such activity and report the discovery to the responsible heritage resources authority which must, in co-operation with the South African Police Service and in accordance with regulations of the responsible heritage resources authority –
  - (a) Carry out an investigation for the purpose of obtaining information on whether or not such grave is protected in terms of this Act or is of significance to any community; and

- (b) If such grave is protected or is of significance, assist any person who or community which is the direct descendant to make arrangements for the exhumation and re-interment of the contents of such grave or, in the absence of such person or community, make any such arrangements as it deems fit.
- (6)(a) SAHRA must, over a period of five years from the commencement of this Act, submit to Minister for his or her approval lists of graves and burial grounds of persons connected with the liberation struggle and who died in exile or as a result of the action of State security forces or agents provocateur and which, after a process of public consultation, it believes should be included among those protected under this section.
  - (c) The Minister must publish such lists as he or she approved in the Gazette.
- (6) Subject to section 56(2), SAHRA has the power, with respect to the graves of victims of conflict outside the Republic, to perform any function of a provincial heritage resources authority in terms of this section.
- (7) SAHRA must assists other State Departments in identifying graves in a foreign country of victims of conflict connected with the liberation struggle and, following negotiations with the next of kin, or relevant authorities, it may re0inter the remains of that person in a prominent place in the capital of the Republic.

#### S.37 Public monuments and memorials

Public monuments and memorials must, without the need to publish a notice to this effect, be protected in the same manner as places which are entered in a heritage register referred to in section 30.

#### S38. Heritage resources management

- (1) Subject to the provisions of subsections (7), (8) and (9), any person who intends to undertake a development categorized as
  - (a) the construction of a road, wall, power line, pipeline, canal or other similar form of linear development or barrier exceeding 300 m in length;
  - (b) the construction of a bridge or similar structure exceeding 50 m in length;
  - (c) any development or other activity which will change the character of the site -
    - (i) exceeding 5 000 m<sup>2</sup> in extent, or
    - (ii) involving three or more erven or subdivisions thereof; or
    - (iii) involving three or more erven or divisions thereof which have been consolidated within the past five years: or
    - (iv) the costs of which will exceed a sum set in terms of regulations by SAHRA, or a provincial resources authority;
  - (d) the re-zoning of a site exceeding 10 000 m<sup>2</sup> in extent; or
  - (e) any other category of development provided for in regulations by SAHRA or a provincial heritage resources authority, must as the very earliest stages of initiating such a development, notify the responsible heritage resources authority and furnish it with details regarding the location, nature and extent of the proposed development.
- (2) The responsible heritage resources authority must, within 14 days of receipt of a notification in terms of subsection (1)
  - (a) if there is a reason to believe that heritage reso8rces will be affected by such development, notify the person who intends to undertake the development to submit an impact assessment report. Such report must be compiled at the cost of the person proposing the development, by a person or persons approved by the responsible heritage resources authority with relevant qualifications and experience and professional standing in heritage resources management; or
  - (b) notify the person concerned that this section does not apply.
- (3) The responsible heritage resources authority must specify the information to be provided in a report required in terms of subsection (2)(a): Provided that the following must be included:
  - (a) The identification and mapping of all heritage resources in the area affected;
  - (b) An assessment of the significance of such resources in terms of the heritage assessment criteria set out in section 6(2) or prescribed under section 7;
  - (c) An assessment of the impact of development on such heritage resources;
  - (d) An evaluation of the impact of the development on heritage resources relative to the sustainable social and economic benefits to be derived from the development;

- (e) The results of consultation with communities affected by the proposed development and other interested parties regarding the impact of the development on heritage resources;
- (f) If heritage resources will be adversely affected by the proposed development, the consideration of alternative; and
- (g) Plans for mitigation of any adverse effects during and after the completion of the proposed development.
- (4) The report must be considered timeously by the responsible heritage resources authority which must, after consultation with the person proposing the development, decide
  - (a) whether or not the development may proceed;
  - (b) any limitations or conditions to be applied to the development;
  - (c) what the general protections in terms of this Act apply, and what formal protections may be applied, to such heritage resources;
  - (d) whether compensatory action is required in respect of any heritage resources damaged or destroyed as a result of development; and
  - (e) whether the appointment of specialists is required as a condition of approval of the proposal.
- (5) A provincial heritage resources authority may not make any decision under subsection
- (4) with respect to any development with impacts on a heritage resource protected at national level unless it has consulted SAHRA.
- (6) The applicant may appeal against the decision of the provincial heritage resources authority to the MEC, who
  - (a) must consider the views of both parties; and
  - (b) may at his or her discretion -
    - (i) appoint a committee to undertake an independent review of the impact assessment report and the decision of the responsible heritage resources authority;

And

- (ii) consult SAHRA; and
- (c) must uphold, amend or overturn such decision.
- (7) The provisions of this section do not apply to a development described in subsection
- (1) affecting any heritage resource formally protected by SAHRA unless the authority concerned decides otherwise.
- (8) The provisions of this section do not apply to a development as described in subsection (1) if an evaluation of the impact of such development on heritage resources is required in terms in terms of the impact of such development of heritage resources is required in terms of the Environment Conservation Act, 1989 (Act No. 73 of 1989), or the integrated environmental management guidelines issued by the Department of Environmental Affairs and Tourism, or the Mineral Act, 1991 (Act No. 50 of 1991), or any other legislation: Provided that the consenting authority must ensure that the evaluation fulfils the requirements of the relevant heritage resources authority in terms of subsection (3), and any comments and recommendations of the relevant heritage resources authority with regards to such development have been taken into account prior to the granting of the consent.
- (9) The provincial heritage resources authority, with the approval of the MEC, may, by the notice in the Provincial Gazette, exempt from the requirements of this section any place specified in the notice.
- (10) Any person who has complied with the decision of a provincial heritage resources authority in subsection (4) or of the MEC in terms of subsection (6) or other requirements referred to in subsection (8), must be exempted from compliance with all other protections in terms of this part, but any existing heritage agreements made in terms of section 42 continue to apply.

#### S48. Permits

- (1) A heritage resources authority may prescribe the manner in which an application is made to it for any permit in terms of this Act and other requirements for permit applications, including
  - (a) any particulars or information to be furnished in the application and any documents, drawings, plans, photographs and fees which should accompany the application;
  - (b) minimum qualifications and standards of practice required of persons making application for a permit to perform specified actions in relation to particular categories of protected heritage resources;

- (c) standards and conditions for the excavation and curation of archaeological and palaeontological objects and material and meteorites recovered by authority of a permit;
- (d) the conditions under which, bore a permit is issued, a financial deposit must be lodged and held in trust for the duration of the permit or such period as the heritage resources authority may specify, and conditions of forfeiture of such deposit;
- (e) conditions for the temporary export and return of objects under section 32 or section 35;
- (f) the submission of reports on work done under authority of a permit; and
- (g) the responsibilities of the heritage resources authority regarding monitoring of work done under authority of a permit.
- (2) On application by any person in the manner prescribed under subsection (1), a heritage resources authority may in its discretion issue to such person a permit to perform such actions at such time and subject to such terms, conditions and restrictions or directions as may be specified in the permit, including a condition
  - (a) that the applicant give security in such form and such amount determined by the heritage resources authority concerned, having regard to the nature and extent of the work referred to in the permit, to ensure the satisfactory completion of such work or the curation of objects and material recovered during the course of the work; or
  - (b) providing for the recycling or deposit in a materials bank of historical building materials; or
  - (c) stipulating that design proposals be revised; or
  - (d) regarding the qualifications and expertise required to perform that actions for which the permit is issued.
- (3) A heritage resources authority may at its discretion, in respect of any heritage resource protected by it in terms of the provisions of Chapter II, by notice in the Gazette or the Provincial Gazette, as the case may be, grant an exemption from the requirement to obtain a permit from it for such activities or class of activities by such persons or class of persons in such circumstances as are specified in the notice.

#### S49. Appeals

- (1) Regulations by the Minister and the MEC must provide for a system of appeal to the SAHRA Council for a provincial heritage resources council against a decision of a committee or other delegated representative of SAHRA or a provincial heritage resources body authority.
- (2) Anybody wishing to appeal against a decision of the SAHRA Council or the council of a provincial heritage resources authority must notify the Minister or MEC in writing within 30 days. The Minister or MEC, must have due regards to
  - (a) the cultural significance of the heritage resources in question;
  - (b) heritage conservation principles; and
  - (c) any other relevant factor which is brought to its attention by the appellant or the heritage resources authority.

## S51. Offences and penalties

- (1) Notwithstanding the provisions of any other law, any person who contravenes -
  - (a) sections 27(18), 29(10), 32(13) OR 32(19) is guilty of an offence and liable to a fine or imprisonment or both such fine and imprisonment as set out in item 1 of the Schedule;
  - (b) sections 33(2), 35(4) is guilty of an offence and liable to a fine or imprisonment or both such fine and imprisonment as set out in item 2 of the Schedule;
  - (c) sections 28(3) or 34(1) is guilty of an offence and liable to a fine or imprisonment or both such fine and imprisonment as set out in item 3 of the Schedule;
  - (d) sections 27(22), 32(15), 35(6), or 44(3) is guilty of an offence and liable to a fine or imprisonment or both such fie and imprisonment as set out in item 4 of the Schedule;
  - (e) sections 27(23)(b), 32(17), 35(3) or 51(8) is guilty of an offence and liable to a fine or imprisonment or both such fine and imprisonment as set out in item 5 of the Schedule;
  - (f) sections 32(13), 32(16), 32(20), 35(7)(a), 44(2), 50(5) or 50(12) is guilty of an offence and liable to a fine or imprisonment or both such fine and imprisonment as set out in item 6 of the Schedule.

- (2) The Minister, with the concurrence of the relevant MEC, may prescribe a penalty of a fine or of imprisonment for a period not exceeding six months for any contravention or failure to comply with regulations by heritage resources authorities or by-laws by local authorities.
- (3) The Minister or the MEC, as the case may be, may make regulations in terms of which the magistrate of the district concerned may
  - (a) levy admission of guild fines up to a maximum amount of R10 000 for infringement of the terms of this Act for which such heritage resources authority is responsible; and
  - (b) serve a notice upon a person who is contravening a specified provision of this Act or has not complied with the terms of a permit issued by such authority, imposing a daily fine of R50 for the duration of the contravention, subject to a maximum period of 365 days.
- (4) The Minister may from time to time by regulation adjust the amounts referred to in subsection (3) in order to account for the effect of inflation.
- (5) Any person who-
  - (a) fails to provide any information that is required to be given, whether or not on the request of a heritage resources authority, in terms of this Act;
  - (b) for the purpose of obtaining, whether for himself or herself or for any other person, any permit, consent or authority in terms of this Act, makes any statement or representation knowing it to be false or not knowing or believing it to be true;
  - (c) fails to comply with or perform any act contrary to the terms, conditions, restrictions or directions subject to which any permit, consent or authority has been issued to him or her in terms of this Act;
  - (d) obstructs the holder of a permit in terms of this Act in exercising a right granted to him or her by means of such a permit;
  - (e) damages, takes, or removes, or causes to be damaged, taken or removed from a place protected in terms of this Act any badge or sign erected by a heritage authority or a local authority under section 25(2)(j) or section 27(17), any interpretive display or any other property or thing.
  - (f) receives any badge, emblem or any other property or thing unlawfully taken or removed from a place protected in terms of this Act; and
  - (g) within the terms of this Act, commits or attempts to commit any other unlawful act, violates any prohibition or fails to perform any obligation imposed upon him or by its terms, or who counsels, procures, solicits or employs any other person to do so.

shall be guilty of an offence and upon conviction shall be liable to such maximum penalties, in the form of a fine or imprisonment or both such fine and such imprisonment, as shall be specified in the regulations under subsection (3).

- (6) Any person who believes that there has been an infringement of any provision of this Act, may lay a charge with the South African Police Service or notify a heritage resources authority.
- (7) A magistrate's court shall, notwithstanding the provisions of any other law, be competent to impose any penalty under this Act.
- (8) When any person has been convicted of any contravention of this Act which has resulted in damage or to alteration of a protected heritage resource the court may
  - (a) order such person to put right the result of the act of which he or she was guilty, in the manner so specified and within such period as may be so specified, and upon failure of such person to comply with the terms of such order, order such person to pay to the heritage resources authority responsible for the protection of such resource a sum equivalent to the cost of making good; or
  - (b) when it is of the opinion that such a person is not in a position to make good damage done to a heritage resources by virtue of the offender not being the owner or occupier of a heritage resources or for any other reason, or when it is advised by the heritage resources authority responsible for the protection of such resource that it is unrealistic or undesirable to require that the results of the act be made good, order such person to pay the heritage resources authority a sum equivalent to the cost of making good.
- (9) In addition to other penalties, if the owner of a place has been convicted of an offence in terms of this Act involving the destruction of, or damage to, the place, the Minister on the advice of SAHRA or the MEC on the advice of a provincial heritage resources authority, may serve on the owner an order that no development of such place may be undertaken, except when making good the damage and maintaining the cultural value of the place, or for a period not exceeding 10 years specified in the order.

- (10) Before making the order, the local authority and any person with a registered interest in the land must be given a reasonable period to make submissions on whether the order should be made and for how long.
- (11) An order of no development under subsection (9) attaches to the land and is binding not only on the owner as at the date of the order, but also on any person who becomes an owner of the place while the order remains in force.
- (12) The Minister on the advice of SAHRA, may reconsider an order of no development and may in writing amend or repeal such order.
- (13) In any case involving vandalism, and whenever else a court deems it appropriate, community service involving conservation of heritage resources may be substituted for, or instituted in addition to, a fine or imprisonment.
- (14) Where a court convicts a person of an offence in terms of this Act, it may order for forfeiture to SAHRA or the provincial heritage resources authority concerned, as the case may be, of a vehicle, craft, equipment or any other thing used or otherwise involved in the committing of the offence.
- (15) A vehicle, craft, equipment or other thing forfeited under subsection (14) may be sold or otherwise disposed of as the heritage resources authority concerned deems fit.

### **APPENDIX B: GRADING SYSTEM**

The National Heritage Resources Act 25 of 1999 stipulates the assessment criteria and grading of archaeological sites. The following categories are distinguished in Section 7 of the Act and the South African Heritage Resources Agency:

- National: This site is suggested to be considered of Grade 1 significance and should be nominated as such. Heritage resources with qualities so exceptional that they are of special national significance.
- Provincial: This site is suggested to be considered of Grade II significance and should be nominated as such. Heritage resources which, although forming part of the national estate, can be considered to have special qualities which make them significant within the context of a province or a region
- Local: This site is suggested to be Grade IIIA significance. This site should be retained as a heritage register site (High significance) and so mitigation as part of the development process is not advised.
- Local: This site is suggested to be Grade IIIB significance. It could be mitigated and (part) retained as a heritage register site (High significance).
- 'General' Protection A (Field Rating IV A): This site should be mitigated before destruction (usually High/Medium significance).
- 'General' Protection B (Field Rating IV B): This site should be recorded before destruction (usually Medium significance).
- 'General' Protection C (Field Rating IV C): This site has been sufficiently recorded (in the Phase 1). It requires no further recording before destruction (usually Low significance).

# APPENDIX C: IDENTIFICATION OF ARCHAEOLOGICAL FEATURES AND MATERIAL FROM COASTAL AND INLAND AREAS: guidelines and procedures for developers

# 1. Stone artefacts

Stone artefacts are the most common and identifiable precolonial artefacts occurring on the South Africa landscape. Early Stone Age, Middle Stone Age and Later Stone Age stone artefacts occur in various concentrations on the South Africa landscape. Stone artefacts are very commonly found occurring on flat floodplains in a mostly secondary or disturbed context. However, they can be also be found in an *in situ* or undisturbed context in areas where little human or animal impact happens such as open sites mostly near rocky outcrops, amongst boulders and caves.

These may be difficult for the layman to identify. However, large accumulations of flaked stones which do not appear to have been distributed naturally should be reported. If the stone tools are associated with bone remains, development should be halted immediately and archaeologists notified.



Early Stone Age (ESA) stone artefact (1.5 million years ago – 250 000 years ago)



Middle Stone Age stone artefacts (250 000 – 30 000 years ago)



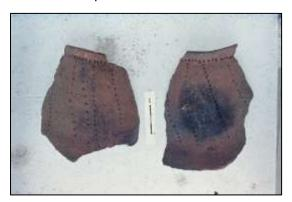


Later Stone Age stone artefacts (30 000 years ago – historical times)

# 2. Pottery scatters

Pottery scatters can be associated with either Khoekhoen pastoralists, the Nguni first farming communities (referred to as the South African Iron Age) or colonial settlement and can be dated to within the last 2 000 years which occur both at the coast and inland. Pottery associated with Bushmen / hunter-gatherers is generally thought to occur in the Karoo region. The most obvious difference between Khoekhoen and Nguni pottery are the decorations, shapes, sizes and wall thickness. Khoekhoen pottery is generally thinner than the thicker walled and robust Nguni pottery. Colonial ceramics ranges from earthenware, stoneware, porcelain and European glazed and unglazed ceramics.

Precolonial pottery and Colonial ceramics are more easily identifiable by the layman and should be reported.



Khoekhoen earthenware pottery (last 2 000 years)



Iron Age earthenware pottery (last 2 000 years)





# 3. <u>Historical artefacts and features</u>

These are easy to identify and include colonial artefacts (such as ceramics, glass, metal, etc.), foundations of buildings or other construction features and items from domestic and military activities associated with early travellers' encounters on the landscape and European settlement.



Example of a Fortified Structure (Fort Double Drift)

Ruin of stone packed dwelling



**Glass artefacts** 

# 4. Shell middens (marine and freshwater)

Shell middens can be defined as an accumulation of marine or freshwater shell deposited by past human populations rather than the result of natural or animal activity. Marine shell middens occur all along the coast and may extend within 5 km of the coastline. This area is generally regarded as being archaeologically sensitive. The shells are concentrated in a specific locality above the high-water mark and frequently contain various edible and sometimes inedible marine shells, stone tools, pottery, bone (fish and animal) and occasionally also human remains. Shell middens may be of various sizes and depths, but an accumulation which exceeds 1 m² in extent, should be reported to an archaeologist. Freshwater shell middens occur along river banks and comprise freshwater shell, fish and animal bone, stone tools, pottery, and sometimes human remains.









Examples of the occurrence of coastal shell middens

# 5. <u>Large stone features</u>

They come in different forms and sizes, but are easy to identify. The most common are roughly circular stone walls (mostly collapsed) and may represent stock enclosures, remains of wind breaks or cooking shelters. Others consist of large piles of stones of different sizes and heights and are known as *isisivane*. They are usually near river and mountain crossings. Their purpose and meaning is not fully understood, however, some are thought to represent burial cairns while others may have symbolic value.






**Examples of stone packed features** 

# 6. Graves, Burials and Human Skeletal material

Formal historical graves are easily identifiable as they are in most cases fenced off or marked with engraved headstones. Informal stone packed graves in several instances also occur within these fenced off areas.

It is difficult to detect the presence of archaeological human remains on the landscape as these burials, in most cases, are not marked at the surface. Human remains are usually observed when they are exposed through erosion or construction activities for development. Several human remains have been rescued eroding out of the dunes along this coastline and dongas in inland areas. In some instances packed stones or rocks may indicate the presence of informal pre-colonial burials.

Human remains, whether the complete remains of an individual buried during the past, or scattered human remains resulting from disturbance of the grave, should be reported. In general the remains are buried in a flexed position on their sides, but are also found buried in a sitting position with a flat stone capping and developers are requested to be on the alert for this.



Exposed human remains eroding out a coastal shell midden.



Exposed human remains eroding out an inland donga

# 7. Identification of Precolonial and Historical Iron Age Occupation

- 7.1. Circular hollows / sunken soil: may indicate storage pits and possible hut floors.
- 7.2. Ash heaps / middens that contain cultural material and food waste.
- 7.3. Khaki green soils / dung accumulations that would indicate the kraal area.
- 7.4. Baked clay blocks that would indicate the remains of hut structures.
- 7.5. Pitted upper and lower grindstones that show evidence of utilisation. These artefacts may be whole or broken.
- 7.6. Thick walled decorated and undecorated pot sherds.
- 7.7. Iron slag / blow pipes (tuyeres) that would indicate iron working.
- 7.8. Metal artefacts and ornaments.