# HERITAGE IMPACT ASSESSMENT

REQUIRED UNDER SECTION 38(8) OF THE NHRA (No. 25 OF 1999)

## The Proposed Development of Vehicle Dealerships And Facilities On Portion 59 Of The Farm Bultfontein 533 JQ, Lanseria, Gauteng

**Type of development:** Car and Truck Dealership Development

**Client:** 

Prism EMS

Client info:

Vanessa Stippel

E - mail: vanessa@prismems.co.za

Applicant:

4 Wheel Drive Property Holdings (Pty) Ltd.



Report Author: Mr. J. van der Walt <u>Project Reference:</u> HCAC Project number 21914 <u>Report date:</u> March 2019 Revised July 2020

#### **HCAC - Heritage Consultants**

Private Bag X 1049 Suite 34 Modimolle 0510 Tel: 082 373 8491 Fax: 086 691 6461 E-Mail: jaco.heritage@gmail.com

### APPROVAL PAGE

Project Name	The Proposed Development of Vehicle Dealerships And Facilities On Portion 59 Of The Farm Bultfontein 533 JQ, Lanseria, Gauteng
Report Title	Heritage Impact Assessment for the Proposed Development of Vehicle Dealerships And Facilities On Portion 59 Of The Farm Bultfontein 533 JQ, Lanseria, Gauteng
Authority Reference Number	GAUT 002/20-21/E2591
Report Status	Final report
Applicant Name	4 Wheel Drive Properties (Pty) Ltd

	Name	Qualifications and Certifications	Date
Archaeologist	Jaco van der Walt	MA Archaeology PhD Candidate ASAPA #159 APHP # 114	March 2019
Archival Specialist	Liesl Bester	BHCS Honours	March 2019



### **DOCUMENT PROGRESS**

### **Distribution List**

Date	Report Reference Number	Document Distribution	Number of Copies
18 March 2019	21914	Prism EMS	Electronic Copy
8 July 2020	21914	Prism EMS	Electronic Copy

### Amendments on Document

Date	Report Reference Number	Description of Amendment	
8 July 2020	21914	Addressed comments from client.	



#### INDEMNITY AND CONDITIONS RELATING TO THIS REPORT

The findings, results, observations, conclusions and recommendations given in this report are based on the author's best scientific and professional knowledge as well as available information. The report is based on survey and assessment techniques which are limited by time and budgetary constraints, relevant to the type and level of investigation undertaken. Therefore, HCAC reserves the right to modify aspects of the report including the recommendations if and when new information becomes available from ongoing research or further work in this field or pertaining to this investigation.

Although HCAC exercises due care and diligence in rendering services and preparing documents, HCAC accepts no liability, and the client, by receiving this document, indemnifies HCAC against all actions, claims, demands, losses, liabilities, costs, damages and expenses arising from or in connection with services rendered, directly or indirectly by HCAC and by the use of the information contained in this document.

This report must not be altered or added to without the prior written consent of the author. This also refers to electronic copies of this report which are supplied for the purposes of inclusion as part of other reports, including main reports. Similarly, any recommendations, statements or conclusions drawn from or based on this report must make reference to this report. If these form part of a main report relating to this investigation or report, this report must be included in its entirety as an appendix or separate section to the main report.

#### COPYRIGHT

Copyright on all documents, drawings and records, whether manually or electronically produced, which form part of the submission and any subsequent report or project document, shall vest in HCAC.

The client, on acceptance of any submission by HCAC and on condition that the client pays to HCAC the full price for the work as agreed, shall be entitled to use for its own benefit:

- The results of the project;
- The technology described in any report; and
- Recommendations delivered to the client.

Should the applicant wish to utilise any part of, or the entire report, for a project other than the subject project, permission must be obtained from HCAC to do so. This will ensure validation of the suitability and relevance of this report on an alternative project.



Appendix 6 of the GNR 982 EIA Regulations, 2014 [as amended] provides the requirements for specialist reports undertaken as part of the environmental authorisation process. In line with this, Table 1 provides an overview of Appendix 6 together with information on how these requirements have been met.

Requirement from Appendix 6 of GNR 982 EIA Regulations, 2014 [as amended]	Chapter
(a) Details of -	Section a
(i) the specialist who prepared the report; and	Section 12
(ii) the expertise of that specialist to compile a specialist report including a	
curriculum vitae	
(b) Declaration that the specialist is independent in a form as may be specified by the	Declaration of
competent authority	Independence
(c) Indication of the scope of, and the purpose for which, the report was prepared	Section 1
(cA)an indication of the quality and age of base data used for the specialist report	Section 3.4 and 7.1.
(cB) a description of existing impacts on the site, cumulative impacts of the proposed	9
development and levels of acceptable change;	
(d) Duration, Date and season of the site investigation and the relevance of the season	Section 3.4
to the outcome of the assessment	
(e) Description of the methodology adopted in preparing the report or carrying out the	Section 3
specialised process inclusive of equipment and modelling used	
(f) details of an assessment of the specific identified sensitivity of the site related to	Section 8 and 9
the proposed activity or activities and its associated structures and infrastructure,	
inclusive of a site plan identifying site alternatives;	
(g) Identification of any areas to be avoided, including buffers	Section 9
(h) Map superimposing the activity including the associated structures and	Section 8
infrastructure on the environmental sensitivities of the site including areas to be	
avoided, including buffers	
(I) Description of any assumptions made and any uncertainties or gaps in knowledge	Section 3.7
(j) a description of the findings and potential implications of such findings on the impact	Section 9
of the proposed activity including identified alternatives on the environment or	
activities;	
(k) Mitigation measures for inclusion in the EMPr	Section 9 and 10
(I) Conditions for inclusion in the environmental authorisation	Section 9 and 10
(m) Monitoring requirements for inclusion in the EMPr or environmental authorisation	Section 9 and 10
(n) Reasoned opinion -	Section 10.2
(i) as to whether the proposed activity, activities or portions thereof should be	
authorised:	
(iA) regarding the acceptability of the proposed activity or activities; and	
(ii) if the opinion is that the proposed activity, activities or portions thereof	
should be authorised, any avoidance, management and mitigation measures	
that should be included in the EMPr, and where applicable, the closure plan	
(o) Description of any consultation process that was undertaken during the course of	Section 6
preparing the specialist report	
(p) A summary and copies of any comments received during any consultation process	Refer to BA report
and where applicable all responses thereto; and	



#### **Executive Summary**

Prism EMS was appointed to conduct a Basic Assessment for the proposed development of the Bultfontein Car and Truck dealership. The project is located on Portion 59 of the Farm Bultfontein 533 JQ, situated off the N14 Highway on the north-eastern corner of the Pelindaba Road (R512) and Elandsdrift Road (R552) intersection, Lanseria, Mogale City Local Municipality. HCAC was appointed to conduct a Heritage Impact Assessment of the proposed project to determine the presence of cultural heritage sites and the impact of the proposed development on these non-renewable resources. The study area was assessed both on desktop level and by a field survey. The field survey was conducted as a non-intrusive pedestrian survey to cover the extent of the study area as development plans were not yet available at the time of the survey.

One isolated Early Stone Age stone tool was found during the survey; the artefact is out of context, broken by ploughing activities and is of no significance apart from noting its presence in this report. Based on the SAHRIS Paleontological Sensitivity Map, the area is of insignificant paleontological sensitivity and no further mitigation prior to construction is recommended in terms of Section 35 for the proposed development to proceed. In terms of the built environment, one structure (Feature 1) was recorded that could be older than 60 years and would then be protected by the NHRA. If the structure is older than 60 years and impacted on a destruction permit will be required from the PHRAG.

In terms of Section 36 of the Act no burial sites were recorded. However, if any graves are identified in future they should ideally be preserved *in-situ* or alternatively relocated according to existing legislation. No public monuments are located within or close to the study area. The study area is surrounded by industrial, residential and road infrastructure developments and will not impact negatively on significant cultural landscapes or viewscapes. During the public participation process conducted for the project no heritage concerns were raised.

Due to the lack of significant heritage resources in the study area the impact of the proposed project on heritage resources is considered low and impacts can be mitigated to an acceptable level. It is therefore recommended that the proposed project can commence on the condition that the following recommendations are implemented as part of the EMPr and based on approval from SAHRA:

- Implementation of a chance find procedure;
- If impacted on the age of Feature 1 should be confirmed and if greater than 60 years of age a destruction permit will be required from the PHRAG.



### **Declaration of Independence**

Specialist Name	Jaco van der Walt	
Declaration of Independence	<ul> <li>I declare, as a specialist appointed in terms of the National Environmental Management Act (Act No 108 of 1998) and the associated 2014 Environmental Impact Assessment (EIA) Regulations, that I: <ul> <li>I act as the independent specialist in this application;</li> <li>I will perform the work relating to the application in an objective manner, even if this results in views and findings that are not favourable to the applicant;</li> <li>I declare that there are no circumstances that may compromise my objectivity in performing such work;</li> <li>I have expertise in conducting the specialist report relevant to this application, including knowledge of the Act, Regulations and any guidelines that have relevance to the proposed activity;</li> <li>I will comply with the Act, Regulations and all other applicable legislation;</li> <li>I have no, and will not engage in, conflicting interests in the undertaking of the activity;</li> <li>I undertake to disclose to the applicant and the competent authority all material information in my possession that reasonably has or may have the potential of influencing - any decision to be taken with respect to the application by the competent authority; and - the objectivity of any report, plan or document to be prepared by myself for submission to the competent authority;</li> <li>All the particulars furnished by me in this form are true and correct; and</li> <li>I realise that a false declaration is an offence in terms of regulation 48 and is punishable in terms of section 24F of the Act.</li> </ul> </li> </ul>	
Signature	Alalt.	
Date	14/03/2019	

#### a) Expertise of the specialist

Jaco van der Walt has been practising as a CRM archaeologist for 15 years. He obtained an MA degree in Archaeology from the University of the Witwatersrand focussing on the Iron Age in 2012 and is a PhD candidate at the University of Johannesburg focussing on Stone Age Archaeology with specific interest in the Middle Stone Age (MSA) and Later Stone Age (LSA). Jaco is an accredited member of ASAPA (#159) and have conducted more than 500 impact assessments in Limpopo, Mpumalanga, North West, Free State, Gauteng, KZN as well as he Northern and Eastern Cape Provinces in South Africa.

Jaco has worked on various international projects in Zimbabwe, Botswana, Mozambique, Lesotho, DRC Zambia and Tanzania. Through this he has a sound understanding of the IFC Performance Standard requirements, with specific reference to Performance Standard 8 – Cultural Heritage.



### TABLE OF CONTENTS

R	EPO	RT OUTLINE	4
E	XECI	JTIVE SUMMARY	5
D	ECLA	ARATION OF INDEPENDENCE	1
	A)	EXPERTISE OF THE SPECIALIST	1
Δ	BBRI	EVIATIONS	
G		SARY	
1	IN	TRODUCTION AND TERMS OF REFERENCE:	7
	1.1	TERMS OF REFERENCE	7
2	LE	GISLATIVE REQUIREMENTS	12
3	М	ETHODOLOGY	12
3			
	3.1		
	3.2	GENEALOGICAL SOCIETY AND GOOGLE EARTH MONUMENTS	_
	3.3	PUBLIC CONSULTATION AND STAKEHOLDER ENGAGEMENT:	
	3.4	SITE INVESTIGATION	
	3.5	SITE SIGNIFICANCE AND FIELD RATING	
	3.6		
	3.7	LIMITATIONS AND CONSTRAINTS OF THE STUDY	18
4	DE	ESCRIPTION OF SOCIO ECONOMIC ENVIRONMENT	18
5	DE	ESCRIPTION OF THE PHYSICAL ENVIRONMENT:	19
6	RE	ESULTS OF PUBLIC CONSULTATION AND STAKEHOLDER ENGAGEMENT:	19
7	Lľ	TERATURE / BACKGROUND STUDY:	20
	7.1	LITERATURE REVIEW	20
	7.2	GENERAL HISTORY OF THE AREA	21
	7.3	CULTURAL LANDSCAPE	22
8	FII	NDINGS OF THE SURVEY	28
9	DE	ESCRIPTION OF IDENTIFIED HERITAGE RESOURCES (NHRA SECTION 34 - 36):	28
	9.1	BUILT ENVIRONMENT (SECTION 34 OF THE NHRA)	28
	9.2	ARCHAEOLOGICAL AND PALEONTOLOGICAL RESOURCES (SECTION 35 OF THE NHRA)	
	9.3	BURIAL GROUNDS AND GRAVES (SECTION 36 OF THE NHRA)	32
	9.4	CULTURAL LANDSCAPES, INTANGIBLE AND LIVING HERITAGE.	33
	9.5	BATTLEFIELDS AND CONCENTRATION CAMPS	33
	9.6	POTENTIAL IMPACT	33



	HIA – Bultfontein	July 2020
10	RECOMMENDATIONS AND CONCLUSION	
10.1	1 CHANCE FIND PROCEDURES	
10.2	2 REASONED OPINION	
11	REFERENCES	
12	APPENDICES:	



#### LIST OF FIGURES

FIGURE 1. PROVINCIAL LOCALITY MAP (1: 250 000 TOPOGRAPHICAL MAP)
FIGURE 2: REGIONAL LOCALITY MAP (1:50 000 TOPOGRAPHICAL MAP)
FIGURE 3. SATELLITE IMAGE INDICATING THE STUDY AREA (GOOGLE EARTH 2018).
FIGURE 4: TRACK LOGS OF THE SURVEY IN GREEN
FIGURE 5. 1943 TOPOGRAPHICAL MAP OF THE SITE UNDER INVESTIGATION. THE APPROXIMATE STUDY AREA IS INDICATED WITH A YELLOW
BORDER. A MINOR ROAD FORMED THE WESTERN BOUNDARY OF THE SITE, AND ONE CAN SEE A BRIDGE OVER A WATER PIPE LINE THAT
WENT THROUGH THE STUDY AREA. ONE BUILDING IS VISIBLE IN THE NORTHERN PART OF THE PROPERTY, AND THE SOUTHERN PART OF
THE SITE WAS USED AS CULTIVATED LANDS. (TOPOGRAPHICAL MAP 1943)23
FIGURE 6. 1969 TOPOGRAPHICAL MAP OF THE SITE UNDER INVESTIGATION. THE APPROXIMATE STUDY AREA IS INDICATED WITH A YELLOW
BORDER. A SECONDARY ROAD FORMED THE WESTERN BOUNDARY OF THE SITE, AND A MINOR ROAD WENT THROUGH THE NORTHERN
PART OF THE STUDY AREA. ONE BUILDING IS VISIBLE IN THE STUDY AREA, AND TWO MORE BUILDINGS CAN BE SEEN DIRECTLY TO THE
SOUTH OF THE SITE. AN ORCHARD CAN BE SEEN DIRECTLY TO THE NORTH EAST OF THE SITE. (TOPOGRAPHICAL MAP 1969)
FIGURE 7. 1985 TOPOGRAPHICAL MAP OF THE SITE UNDER INVESTIGATION. THE APPROXIMATE STUDY AREA IS INDICATED WITH A YELLOW
BORDER. A MAIN ROAD FORMED THE WESTERN BOUNDARY OF THE SITE, A SECONDARY ROAD FORMED ITS SOUTHERN BOUNDARY AND
A MINOR ROAD WENT THROUGH THE NORTHERN PART OF THE STUDY AREA. ORCHARDS AND CULTIVATED LANDS CAN BE SEEN IN THE
NORTHERN HALF OF THE PROPERTY, AND TWO BUILDINGS ARE ALSO VISIBLE. (TOPOGRAPHICAL MAP 1985)25
FIGURE 8. 1996 TOPOGRAPHICAL MAP OF THE SITE UNDER INVESTIGATION. THE APPROXIMATE STUDY AREA IS INDICATED WITH A YELLOW
BORDER. A MAIN ROAD FORMED THE WESTERN BOUNDARY OF THE SITE, A SECONDARY ROAD FORMED ITS SOUTHERN BOUNDARY AND
A MINOR ROAD FORMED ITS NORTHERN AND EASTERN BOUNDARIES. FIVE BUILDINGS CAN BE SEEN IN THE STUDY AREA.
(TOPOGRAPHICAL MAP 1996)
FIGURE 9. 2001 TOPOGRAPHICAL MAP OF THE SITE UNDER INVESTIGATION. THE APPROXIMATE STUDY AREA IS INDICATED WITH A YELLOW
BORDER. NO NEW DEVELOPMENTS ARE INDICATED ON THIS MAP. (TOPOGRAPHICAL MAP 2001)
FIGURE 10. 2020 GOOGLE EARTH IMAGE SHOWING THE STUDY AREA IN RELATION TO LANSERIA, DIEPSLOOT, PELINDABA ROAD, THE N14
and other sites. (Google Earth 2020)
FIGURE 11. GENERAL SITE CONDITIONS
FIGURE 12. GENERAL SITE CONDITIONS
FIGURE 13. GENERAL SITE CONDITIONS – FEATURE 1
FIGURE 14. GENERAL SITE CONDITIONS – FEATURE 1
FIGURE 15. GENERAL SITE CONDITIONS- FEATURE 1
FIGURE 16. GENERAL SITE CONDITIONS- FEATURE 1
FIGURE 17. LOCATION OF STRUCTURE THAT COULD BE OLDER THAN 60 YEARS
FIGURE 18. STONE TOOL IN STUDY AREA
FIGURE 19. SAHRA PALEONTOLOGICAL SENSITIVITY MAP INDICATING THE APPROXIMATE STUDY AREA (BLUE POLYGON) AS OF
INSIGNIFICANT PALEONTOLOGICAL SENSITIVITY

### LIST OF TABLES



HIA – Bultfontein

TABLE 2: PROJECT DESCRIPTION	8
Fable 3: Infrastructure and project activities	8
Fable 4: Site Investigation Details	14
Fable 5. Impact Assessment of the project on heritage resources	34



#### ABBREVIATIONS

AIA: Archaeological Impact Assessment
ASAPA: Association of South African Professional Archaeologists
BGG Burial Ground and Graves
BIA: Basic Impact Assessment
CFPs: Chance Find Procedures
CMP: Conservation Management Plan
CRR: Comments and Response Report
CRM: Cultural Resource Management
DEA: Department of Environmental Affairs
EA: Environmental Authorisation
EAP: Environmental Assessment Practitioner
ECO: Environmental Control Officer
EIA: Environmental Impact Assessment*
EIA: Early Iron Age*
EIA Practitioner: Environmental Impact Assessment Practitioner
EMP: Environmental Management Programme
ESA: Early Stone Age
ESIA: Environmental and Social Impact Assessment
GIS Geographical Information System
GPS: Global Positioning System
GRP Grave Relocation Plan
HIA: Heritage Impact Assessment
LIA: Late Iron Age
LSA: Late Stone Age
MEC: Member of the Executive Council
MIA: Middle Iron Age
MPRDA: Mineral and Petroleum Resources Development Act
MSA: Middle Stone Age
NEMA National Environmental Management Act, 1998 (Act No. 107 of 1998)
NHRA National Heritage Resources Act, 1999 (Act No. 25 of 1999)
NID Notification of Intent to Develop
NoK Next-of-Kin
PRHA: Provincial Heritage Resource Agency
SADC: Southern African Development Community
SAHRA: South African Heritage Resources Agency
*Although EIA refers to both Environmental Impact Assessment and the E

\*Although EIA refers to both Environmental Impact Assessment and the Early Iron Age both are internationally accepted abbreviations and must be read and interpreted in the context it is used.

### GLOSSARY

Archaeological site (remains of human activity over 100 years old) Early Stone Age (~ 2.6 million to 250 000 years ago) Middle Stone Age (~ 250 000 to 40-25 000 years ago) Later Stone Age (~ 40-25 000, to recently, 100 years ago) The Iron Age (~ AD 400 to 1840) Historic (~ AD 1840 to 1950) Historic building (over 60 years old)



#### 1 Introduction and Terms of Reference:

Heritage Contracts and Archaeological Consulting CC (**HCAC**) has been contracted by Prism to conduct a heritage impact assessment of the proposed infrastructure for a car and truck dealership development with associated uses. The report forms part of the Environmental Impact Report and Environmental Management Programme Report (EMPR) for the development on Portion 59 of the Farm Bultfontein 533 JQ.

The aim of the study is to survey the proposed development footprint to identify cultural heritage sites, document, and assess their importance within local, provincial and national context. It serves to assess the impact of the proposed project on non-renewable heritage resources, and to submit appropriate recommendations with regard to the responsible cultural resources management measures that might be required to assist the developer in managing the discovered heritage resources in a responsible manner. It is also conducted to protect, preserve, and develop such resources within the framework provided by the National Heritage Resources Act of 1999 (Act No 25 of 1999). The report outlines the approach and methodology utilized before and during the survey, which includes: Phase 1, review of relevant literature; Phase 2, the physical surveying of the area on foot and by vehicle; Phase 3, reporting the outcome of the study.

During the survey, no heritage sites were recorded but it is possible that a structure in the project footprint could be older than 60 years and is then protected by the NHRA Act. General site conditions and features on sites were recorded by means of photographs, GPS locations, and site descriptions. Possible impacts were identified, and mitigation measures are proposed in the following report. SAHRA as a commenting authority under section 38(8) of the National Heritage Resources Act, 1999 (Act No. 25 of 1999) require all environmental documents, compiled in support of an Environmental Authorisation application as defined by NEMA EIA Regulations section 40 (1) and (2), to be submitted to SAHRA. As such the Environmental Impact Report and its appendices must be submitted to the case officer as well as the EMPr, once it's completed by the Environmental Assessment Practitioner (EAP).

#### 1.1 Terms of Reference

#### **Field study**

Conduct a field study to: (a) locate, identify, record, photograph and describe sites of archaeological, historical or cultural interest; b) record GPS points of sites/areas identified as significant areas; c) determine the levels of significance of the various types of heritage resources affected by the proposed development.

#### Reporting

Report on the identification of anticipated and cumulative impacts the operational units of the proposed project activity may have on the identified heritage resources for all 3 phases of the project; i.e., construction, operation and decommissioning phases. Consider alternatives, should any significant sites be impacted adversely by the proposed project. Ensure that all studies and results comply with the relevant legislation, SAHRA minimum standards and the code of ethics and guidelines of ASAPA.

To assist the developer in managing the discovered heritage resources in a responsible manner, and to protect, preserve, and develop them within the framework provided by the National Heritage Resources Act of 1999 (Act No 25 of 1999).



### **Table 2: Project Description**

Size of farm and portions	16.7 Hectares on Portion 59 of the Farm Bultfontein 533 JQ,
Magisterial District	Mogale City Local Municipality
1: 50 000 map sheet number	2527DD
Central co-ordinate of the development	-25.964852° 27.924301°

### Table 3: Infrastructure and project activities

Type of development         Car and Truck Dealership	
Project size Approximately 16.17 ha	
Project ComponentsCar and Truck Dealership development with associated uses.	





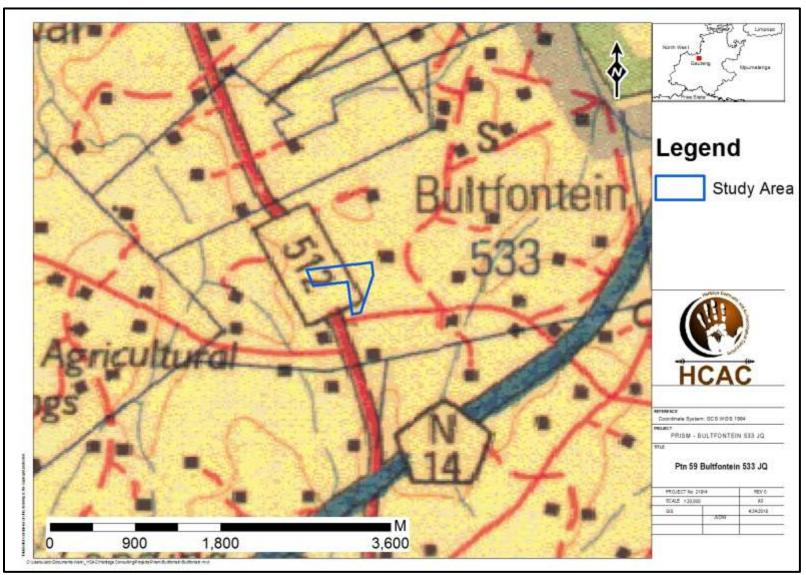


Figure 1. Provincial locality map (1: 250 000 topographical map)





July 2020

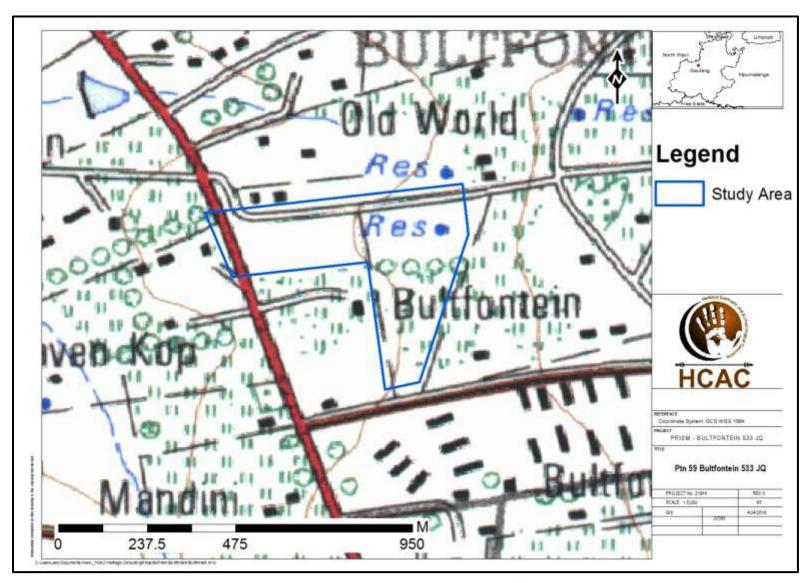


Figure 2: Regional locality map (1:50 000 topographical map).





Figure 3. Satellite image indicating the study area (Google Earth 2018).



#### 2 Legislative Requirements

The HIA, as a specialist sub-section of the EIA, is required under the following legislation:

- National Heritage Resources Act (NHRA), Act No. 25 of 1999)
- National Environmental Management Act (NEMA), Act No. 107 of 1998 Section 23(2)(b)
- Mineral and Petroleum Resources Development Act (MPRDA), Act No. 28 of 2002 Section 39(3)(b)(iii)

A Phase 1 HIA is a pre-requisite for development in South Africa as prescribed by SAHRA and stipulated by legislation. The overall purpose of heritage specialist input is to:

- Identify any heritage resources, which may be affected;
- Assess the nature and degree of significance of such resources;
- Establish heritage informants/constraints to guide the development process through establishing thresholds of impact significance;
- Assess the negative and positive impact of the development on these resources; and
- Make recommendations for the appropriate heritage management of these impacts.

The HIA should be submitted, as part of the impact assessment report or EMPr, to the PHRA if established in the province or to SAHRA. SAHRA will ultimately be responsible for the professional evaluation of Phase 1 reports upon which review comments will be issued. 'Best practice' requires Phase 1 reports and additional development information, as per the impact assessment report and/or EMPr, to be submitted in duplicate to SAHRA after completion of the study. SAHRA accepts Phase 1 AIA reports authored by professional archaeologists, accredited with ASAPA or with a proven ability to do archaeological work.

Minimum accreditation requirements include an Honours degree in archaeology or related discipline and 3 years postuniversity CRM experience (field supervisor level). Minimum standards for reports, site documentation and descriptions are set by ASAPA in collaboration with SAHRA. ASAPA is based in South Africa, representing professional archaeology in the SADC region. ASAPA is primarily involved in the overseeing of ethical practice and standards regarding the archaeological profession. Membership is based on proposal and secondment by other professional members.

Phase 1 AIA's are primarily concerned with the location and identification of heritage sites situated within a proposed development area. Identified sites should be assessed according to their significance. Relevant conservation or Phase 2 mitigation recommendations should be made. Recommendations are subject to evaluation by SAHRA.

Conservation or Phase 2 mitigation recommendations, as approved by SAHRA, are to be used as guidelines in the developer's decision-making process.

Phase 2 archaeological projects are primarily based on salvage/mitigation excavations preceding development destruction or impact on a site. Phase 2 excavations can only be conducted with a permit, issued by SAHRA to the appointed archaeologist. Permit conditions are prescribed by SAHRA and includes (as minimum requirements) reporting back strategies to SAHRA and deposition of excavated material at an accredited repository.

In the event of a site conservation option being preferred by the developer, a site management plan, prepared by a professional archaeologist and approved by SAHRA, will suffice as minimum requirement.

After mitigation of a site, a destruction permit must be applied for with SAHRA by the applicant before development may proceed.



Human remains older than 60 years are protected by the National Heritage Resources Act, with reference to Section 36. Graves older than 60 years, but younger than 100 years fall under Section 36 of Act 25 of 1999 (National Heritage Resources Act), as well as the Human Tissues Act (Act 65 of 1983) and are the jurisdiction of SAHRA. The procedure for Consultation Regarding Burial Grounds and Graves (Section 36[5]) of Act 25 of 1999) is applicable to graves older than 60 years that are situated outside a formal cemetery administrated by a local authority. Graves in this age category, located inside a formal cemetery administrated by a local authority. Graves in this age category, located inside a formal cemetery administrated by a local authority, require the same authorisation as set out for graves younger than 60 years, in addition to SAHRA authorisation. If the grave is not situated inside a formal cemetery, but is to be relocated to one, permission from the local authority is required and all regulations, laws and by-laws, set by the cemetery authority, must be adhered to.

Human remains that are less than 60 years old are protected under Section 2(1) of the Removal of Graves and Dead Bodies Ordinance (Ordinance No. 7 of 1925), as well as the Human Tissues Act (Act 65 of 1983) and are the jurisdiction of the National Department of Health and the relevant Provincial Department of Health and must be submitted for final approval to the office of the relevant Provincial Premier. This function is usually delegated to the Provincial MEC for Local Government and Planning; or in some cases, the MEC for Housing and Welfare. Authorisation for exhumation and reinternment must also be obtained from the relevant local or regional council where the grave is situated, as well as the relevant local or regional council to where the grave is being relocated. All local and regional provisions, laws and by-laws must also be adhered to. To handle and transport human remains, the institution conducting the relocation should be authorised under Section 24 of Act 65 of 1983 (Human Tissues Act).

### 3 METHODOLOGY

#### 3.1 Literature Review

A brief survey of available literature was conducted to extract data and information on the area in question to provide general heritage context into which the development would be set. This literature search included published material, unpublished commercial reports and online material, including reports sourced from the South African Heritage Resources Information System (SAHRIS).

#### 3.2 Genealogical Society and Google Earth Monuments

Google Earth and 1:50 000 maps of the area were utilised to identify possible places where sites of heritage significance might be located; these locations were marked and visited during the field work phase. The database of the Genealogical Society was consulted to collect data on any known graves in the area.



н	A – Bultfontein	July 2020
H	A – Bultfontein	July 2020

### 3.3 Public Consultation and Stakeholder Engagement:

Stakeholder engagement is a key component of any EIA process, it involves stakeholders interested in, or affected by the proposed development. Stakeholders are provided with an opportunity to raise issues of concern (for the purposes of this report only heritage related issues will be included). The aim of the public consultation process was to capture and address any issues raised by community members and other stakeholders during key stakeholder and public meetings. The process involved:

14

- Placement of advertisements and site notices;
- Stakeholder notification (through the dissemination of information and meeting invitations);
- Stakeholder meetings undertaken with I&APs;
- Authority Consultation;
- The compilation of a Basic Assessment Report and opportunity for I&Aps to comment on the draft reports.
- The compilation of a Comments and Response Report (CRR).

#### 3.4 Site Investigation

Conduct a field study to: a) systematically survey the proposed project area to locate, identify, record, photograph and describe sites of archaeological, historical or cultural interest; b) record GPS points of sites/areas identified as significant areas; c) determine the levels of significance of the various types of heritage resources recorded in the project area.

#### **Table 4: Site Investigation Details**

	Site Investigation
Date	6 Feb 2019
Season	Summer- vegetation in the study area is low and archaeological visibility is high. The impact area was sufficiently covered (Figure 4) to adequately record the presence of heritage resources.





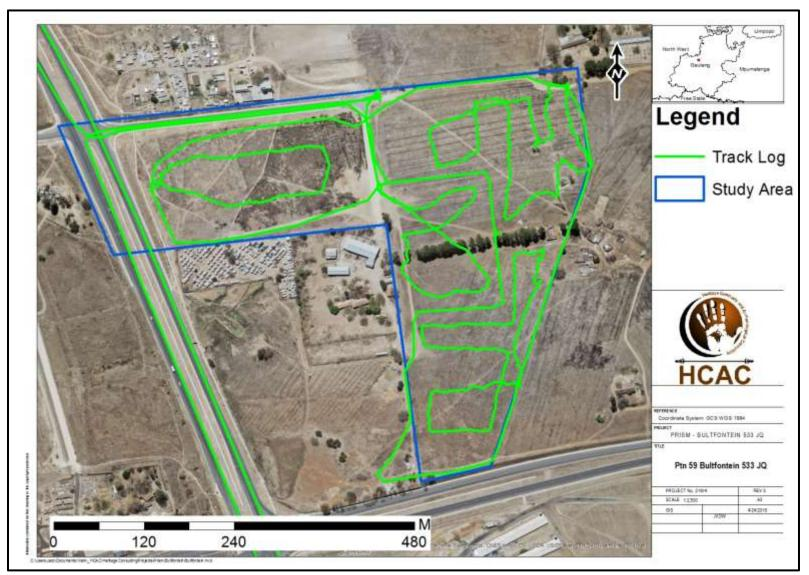


Figure 4: Track logs of the survey in green.



### 3.5 Site Significance and Field Rating

Section 3 of the NHRA distinguishes nine criteria for places and objects to qualify as 'part of the national estate' if they have cultural significance or other special value. These criteria are:

- Its importance in/to the community, or pattern of South Africa's history;
- Its possession of uncommon, rare or endangered aspects of South Africa's natural or cultural heritage;
- Its potential to yield information that will contribute to an understanding of South Africa's natural or cultural heritage;
- Its importance in demonstrating the principal characteristics of a particular class of South Africa's natural or cultural places or objects;
- Its importance in exhibiting particular aesthetic characteristics valued by a community or cultural group;
- Its importance in demonstrating a high degree of creative or technical achievement at a particular period;
- Its strong or special association with a particular community or cultural group for social, cultural or spiritual reasons;
- Its strong or special association with the life or work of a person, group or organisation of importance in the history of South Africa;
- Sites of significance relating to the history of slavery in South Africa.

The presence and distribution of heritage resources define a 'heritage landscape'. In this landscape, every site is relevant. In addition, because heritage resources are non-renewable, heritage surveys need to investigate an entire project area, or a representative sample, depending on the nature of the project. In the case of the proposed project the local extent of its impact necessitates a representative sample and only the footprint of the areas demarcated for development were surveyed. In all initial investigations, however, the specialists are responsible only for the identification of resources visible on the surface. This section describes the evaluation criteria used for determining the significance of archaeological and heritage sites. The following criteria were used to establish site significance with cognisance of Section 3 of the NHRA:

- The unique nature of a site;
- The integrity of the archaeological/cultural heritage deposits;
- The wider historic, archaeological and geographic context of the site;
- The location of the site in relation to other similar sites or features;
- The depth of the archaeological deposit (when it can be determined/is known);
- The preservation condition of the sites; and
- Potential to answer present research questions.

In addition to this criteria field ratings prescribed by SAHRA (2006), and acknowledged by ASAPA for the SADC region, were used for the purpose of this report. The recommendations for each site should be read in conjunction with section 10 of this report.

FIELD RATING	GRADE	SIGNIFICANCE	RECOMMENDED MITIGATION	
National Significance (NS)	Grade 1	-	Conservation; national site	
			nomination	
Provincial Significance (PS)	Grade 2	-	Conservation; provincial site	
			nomination	
Local Significance (LS)	Grade 3A	High significance	Conservation; mitigation not advised	
Local Significance (LS)	Grade 3B	High significance	Mitigation (part of site should be	
			retained)	
Generally Protected A (GP. A)	-	High/medium significance	Mitigation before destruction	
Generally Protected B (GP. B)	-	Medium significance	Recording before destruction	
Generally Protected C (GP.C)	-	Low significance	Destruction	



#### 3.6 Impact Assessment Methodology

The criteria below are used to establish the impact rating on sites:

• The nature, which shall include a description of what causes the effect, what will be affected and how it will be affected.

17

- The **extent**, wherein it will be indicated whether the impact will be local (limited to the immediate area or site of development) or regional, and a value between 1 and 5 will be assigned as appropriate (with 1 being low and 5 being high):
- The duration, wherein it will be indicated whether:
  - \* the lifetime of the impact will be of a very short duration (0-1 years), assigned a score of 1;
  - \* the lifetime of the impact will be of a short duration (2-5 years), assigned a score of 2;
  - \* medium-term (5-15 years), assigned a score of 3;
  - \* long term (> 15 years), assigned a score of 4; or
  - \* permanent, assigned a score of 5;
  - The **magnitude**, quantified on a scale from 0-10 where; 0 is small and will have no effect on the environment, 2 is minor and will not result in an impact on processes, 4 is low and will cause a slight impact on processes, 6 is moderate and will result in processes continuing but in a modified way, 8 is high (processes are altered to the extent that they temporarily cease), and 10 is very high and results in complete destruction of patterns and permanent cessation of processes.
  - The **probability of occurrence**, which shall describe the likelihood of the impact actually occurring. Probability will be estimated on a scale of 1-5 where; 1 is very improbable (probably will not happen), 2 is improbable (some possibility, but low likelihood), 3 is probable (distinct possibility), 4 is highly probable (most likely) and 5 is definite (impact will occur regardless of any prevention measures).
  - The **significance**, which shall be determined through a synthesis of the characteristics described above and can be assessed as low, medium or high; and
  - the status, which will be described as either positive, negative or neutral.
  - the degree to which the impact can be reversed.
  - the degree to which the impact may cause irreplaceable loss of resources.
  - the *degree* to which the impact can be mitigated.

The **significance** is calculated by combining the criteria in the following formula:

- S=(E+D+M) P
- S = Significance weighting
- E = Extent
- D = Duration
- M = Magnitude
- P = Probability



The significance weightings for each potential impact are as follows:

- < 30 points: Low (i.e., where this impact would not have a direct influence on the decision to develop in the area),
- 30-60 points: Medium (i.e., where the impact could influence the decision to develop in the area unless it is effectively mitigated),
- 60 points: High (i.e., where the impact must have an influence on the decision process to develop in the area).

### 3.7 Limitations and Constraints of the study

The authors acknowledge that the brief literature review is not exhaustive on the literature of the area. Due to the subsurface nature of archaeological artefacts, the possibility exists that some features or artefacts may not have been discovered/recorded during the survey and the possible occurrence of unmarked graves and other cultural material cannot be excluded. Similarly, the depth of the deposit of heritage sites cannot be accurately determined due its subsurface nature. This report only deals with the footprint area of the proposed development and consisted of non-intrusive surface surveys. This study did not assess the impact on medicinal plants and intangible heritage as it is assumed that these components would have been highlighted through the public consultation process if relevant. It is possible that new information could come to light in future, which might change the results of this Impact Assessment.

### 4 Description of Socio Economic Environment

Stats SÁ provides the following information: According to Census 2011, Mogale City Local Municipality has a total population of 820 995 of people, of which 75,6% are black African, 21,0% are white, 0,8% are coloured, and 2,2% are Indian/Asian. Of those aged 20 years and older, 4,0% have completed primary school, 35,0% have some secondary education, 32,6% have completed matric, and 14,2% have some form of higher education. 134 635 people are economically active (employed or unemployed but looking for work), and of these, 24,6% are unemployed. Of the 60 706 economically active youth (15–34 years) in the area, 32,3% are unemployed.



#### 5 Description of the Physical Environment:

The proposed Bultfontein Car and truck dealership development will be situated on Portion 59 of the Farm Bultfontein 533 JR. It is situated within the Mogale City Local Municipality in the West Rand District Municipality within the Gauteng Province. The site is approximately 18km north-east of Krugersdorp which is the seat of the local municipality and also a commercial hub in the region.

The farm Bultfontein and surrounding properties were at first commercial farms with their main focus on the production of crops and the raising of live-stock. Most of these farms were later sub-divided into small holdings which supported a wide range of businesses and activities. The previous farming activities are still evident as most of the property is still devoid of trees as it was cleared for fields to be ploughed and planted. These old fields are now covered with a lush presence of various grass types.

The prevailing vegetation type and landscape features of the area form part of the Egoli Granite Grassland. It is described as moderately undulating plains and low hills supporting tall, usually *Hyparrhenia hirta*-grassland (Thatching grass), with some woody species on rocky outcrops or rock sheets. The rocky habitats show a high diversity of woody species, which occur in the form of scattered shrub groups or solitary small trees (Mucina & Rutherford, 2006). The site shows little of the original prevailing vegetation types as it has been intensively cultivated and altered over an extended period of time.

The study area measures approximately 16.17 hectares in size and is situated approximately 2km south of Lanseria Airport and approximately 1,5km north of the N14 Highway from Krugersdorp to Pretoria. It is situated on the north-eastern corner of the intersection of Elandsdrift Road (R552) and the Pelindaba Road (R512). Elandsdrift Road forms the southern boundary of the proposed site and Pelindaba Road forms the western boundary of the site. The site is bordered with open farm land, or just open, small holdings to the north and to the east.

The site slopes gently down to the south-west east. A few clusters of trees are situated on the site but for most the site is devoid of trees and is covered with a lush layer of grass after the recent spate of good rains.

### 6 Results of Public Consultation and Stakeholder Engagement:

Adjacent landowners and the public at large were informed of the proposed activity as part of the BA process. Site notices and advertisements notifying interested and affected parties were placed at strategic points and in local newspapers as part of the process.



#### 7 Literature / Background Study:

#### 7.1 Literature Review

Twenty-four sites are on record for the larger geographical area at the Wits database. These sites consist of Stone Age (ESA & LSA), Late Iron Age, engraving sites and cemeteries. None of these sites are located within or close to the project area but provide a background of to the sites that can be expected.

Author	Year	Project	Findings
Kusel, U. 2007 Cultural Heri		Cultural Heritage Resources Impact Assessment of Portion	No Sites were recorded
		29 Of the Farm Lindley 528 JQ Lanseria Gauteng	
Pelser, A. 2011		A Report on A Heritage Impact Assessment for The	Informal cemeteries were
		Proposed Lanseria Commercial Crossing Development on	identified
		Various Portions of Bultfontein 533 JQ, Nooitgedacht 534	
		JQ And Nietgedacht 535 JQ, Near Lanseria Gauteng	
Kitto, J.	2013	Proposed Establishment of a New Industrial Township on	Modern Structures and
		Portions 38 And 39 Of the Farm Bultfontein No. 533-JQ,	graves were recorded
		Lanseria, City of Johannesburg Metropolitan Municipality,	
		Gauteng Province Heritage Impact Assessment Report.	
Van Schalkwyk	2013	Basic Cultural Heritage Assessment for The Proposed Bulk	No Sites were recorded
		Water Supply Pipeline Between Lanseria And Cosmos City,	
		Gauteng Province. Unpublished Report.	
		Archaeological Impact Assessment for The Proposed Kya	No Sites were recorded
		Sand Extension 104 Township Development, Gauteng	
Van der Walt, J. 2015b		Archaeological Impact Assessment for The Proposed	No Sites were recorded
		Township Development on Portion 96 Of the Farm Lindley	
		528 J.Q. Lanseria, Gauteng Province.	
Van der Walt, J.	2016	Archaeological impact assessment for the proposed	No Sites recorded
		Nietgedacht building waste storage, handling and	
		distribution facility, Gauteng Province	
Van der Walt, J. 2017		Heritage Impact Assessment HeronBridge Sports Field	No Sites were recorded.
		Development, Gauteng Province.	
<b>3</b>		Heritage Impact Assessment for the proposed Cedar Road	No sites were recorded
		Development. Gauteng Province.	
Van der Walt, J. 2019 Heritage Impact Assessment for the propos		Heritage Impact Assessment for the proposed Bultfontein	Historical Structures
		Portion 168 Car Dealership Development, Gauteng	
		Province.	

The following CRM reports were consulted:

#### 7.1.1 Genealogical Society and Google Earth Monuments

No known grave sites are on record close to the study area.



### 7.2 General History of the area

### 7.2.1 Archaeology of the area

The archaeological record for the greater study area consists of the Stone Age and Iron Age.

### 7.2.1.1 The Stone Age

Excavations by Mason (1997) at the Boulders shopping centre (approximately 20 km to the east of the current study area) was aimed at interpreting the cultural layering of the Midrand area and provides a good platform for understanding the cultural use of the wider landscape. He identified 7 occupational layers in his excavations that can be broadly divided into Stone Age, Iron Age and historical occupations.

The Stone Age can be divided in three main phases as follows;

Later Stone Age; associated with Khoi and San societies and their immediate predecessors. Recently to ~30 thousand years ago

Middle Stone Age; associated with Homo sapiens and archaic modern humans. 30-300 thousand years ago.

Earlier Stone Age; associated with early Homo groups such as Homo habilis and Homo erectus. 400 000- > 2 million years ago.

Remains dating to all three of these phases were identified by Mason at the Boulders shopping Centre site, MSA and LSA material was also recorded at Glenn Ferness cave.

### 7.2.1.2 Iron Age

The Iron Age of the region consists of Tswana speaking people who settled in the area from the early 16th century. Interestingly, it seems that the study area is located about 32 km north of the Melville Koppies, which is a Middle Stone-Age site. (Bergh 1999: 4) This area was also important to Iron Age communities, since these people had smelted and worked iron ore at the Melville Koppies site since the year 1060, by approximation. (Bergh 1999: 7, 87)

Regarding the Iron Age, the Smelting Site at Melville Koppies requires further mention. The site was excavated by Professor Mason from the Department of Archaeology of WITS in the 1980's. Extensive Stone walled sites are also recorded further South at Klipriviers Berg Nature reserve belonging to the Late Iron Age period. A large body of research is available on this area. These sites (Taylor's Type N, Mason's Class 2 & 5) are now collectively referred to as Klipriviersberg (Huffman 2007). These settlements are complex in that aggregated settlements are common, the outer wall sometimes includes scallops to mark back courtyards, there are more small stock kraals, and straight walls separate households in the residential zone. These sites date to the 18th and 19th centuries and was built by people in the Fokeng cluster.

In this area, the Klipriviersberg walling would have ended at about AD 1823, when Mzilikazi entered the area (Rasmussen 1978). This settlement type may have lasted longer in other areas because of the positive interaction between Fokeng and Mzilikazi.

The Difaqane (Sotho), or Mfekane ("the crushing" in Nguni) was a time of bloody upheavals in Natal and on the Highveld, which occurred around the early 1820's until the late 1830's. (Bergh 1999: 10). It came about in response to heightened competition for land and trade and caused population groups like guncarrying Griquas and Shaka's Zulus to attack other tribes. (Bergh 1999: 14; 116-119) It seems that, in 1827, Mzilikazi's Ndebele started moving through the area where Johannesburg is located today. This group went on raids to various other areas in order to expand their area of influence. (Bergh 1999: 11).



During the time of the Difaqane, a northwards migration of white settlers from the Cape was also taking place. Some travellers, missionaries and adventurers had gone on expeditions to the northern areas in South Africa, some already as early as the 1720's. It was however only by the late 1820's that a mass-movement of Dutch speaking people in the Cape Colony started advancing into the northern areas. This was due to feelings of mounting dissatisfaction caused by economical and other circumstances in the Cape. This movement later became known as the Great Trek.

This migration resulted in a massive increase in the extent of that proportion of modern South Africa dominated by people of European descent. (Ross 2002: 39) By 1939 to 1940, farm boundaries were drawn up in an area that includes the present-day Johannesburg and Krugersdorp. (Bergh 1999: 15).

The first settlers moved in the Midrand area in the 1820s, this included hunters, traders, missionaries and other travellers. Voortrekker farmers such as Frederik Andries Strydom and Johannes Elardus Erasmus established the farms Olifantsfontein and Randjesfontein respectively around the 1840's and this indicated permanent occupation of the area by white settlers. These early white settlers and their descendants were often buried on their farms and formal and informal graves and graveyards can be expected anywhere on the landscape (Van Schalkwyk 1998).

### 7.2.1.3 Battles close to the study area

The Anglo-Boer War (1899-1902) had an impact on the Midrand area, and for a short period the area was a key focus of the British war effort, when the British forces under Lord Roberts advanced through Midrand from Johannesburg en route to Pretoria. Pretoria was occupied on 5 June 1900. Some British military units were stationed close to the study area this includes the Escom Training Centre as well as Bibury Grange. No major battles took place in Midrand. Conflict in the area was defined by the Boer attempts to sabotage the railway line as well as attacks on troop trains. A notable incident was the successful Boer demolition of the railway culvert near the Pinedene Station. The railway had to be completely rebuilt by the Imperial Military Railways in 1901(Van Schalkwyk 1998).

### 7.3 Cultural Landscape

The site under investigation is located about 2 km south of Lanseria Airport and 8 km south west of Diepsloot in Gauteng Province.



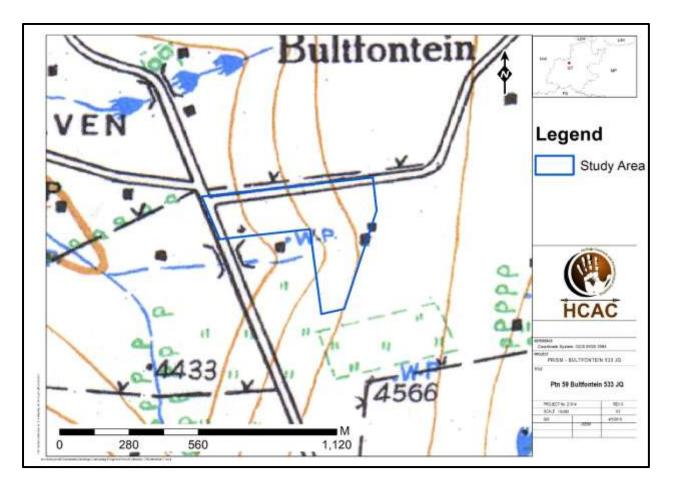


Figure 5. 1943 Topographical map of the site under investigation. The approximate study area is indicated with a yellow border. A minor road formed the western boundary of the site, and one can see a bridge over a water pipe line that went through the study area. One building is visible in the northern part of the property, and the southern part of the site was used as cultivated lands. (Topographical Map 1943)



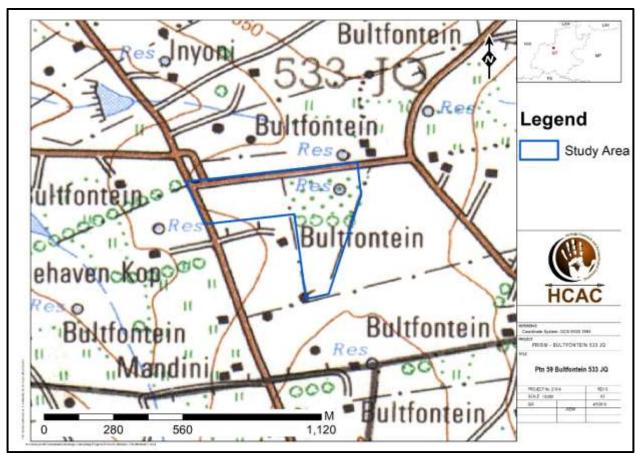


Figure 6. 1969 Topographical map of the site under investigation. The approximate study area is indicated with a yellow border. A secondary road formed the western boundary of the site, and a minor road went through the northern part of the study area. One building is visible in the study area, and two more buildings can be seen directly to the south of the site. An orchard can be seen directly to the north east of the site. (Topographical Map 1969)



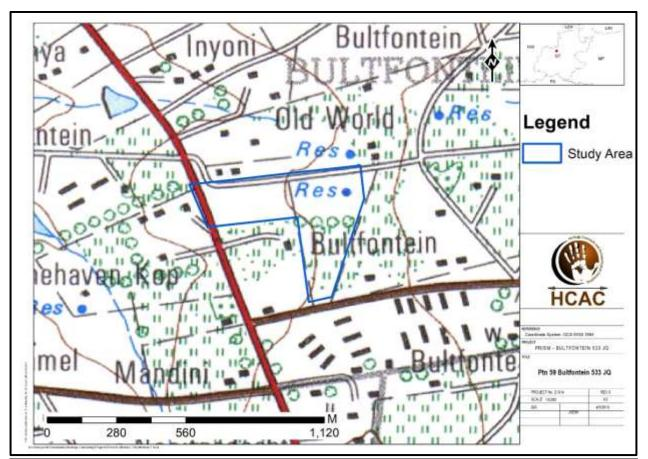


Figure 7. 1985 Topographical map of the site under investigation. The approximate study area is indicated with a yellow border. A main road formed the western boundary of the site, a secondary road formed its southern boundary and a minor road went through the northern part of the study area. Orchards and cultivated lands can be seen in the northern half of the property, and two buildings are also visible. (Topographical Map 1985)



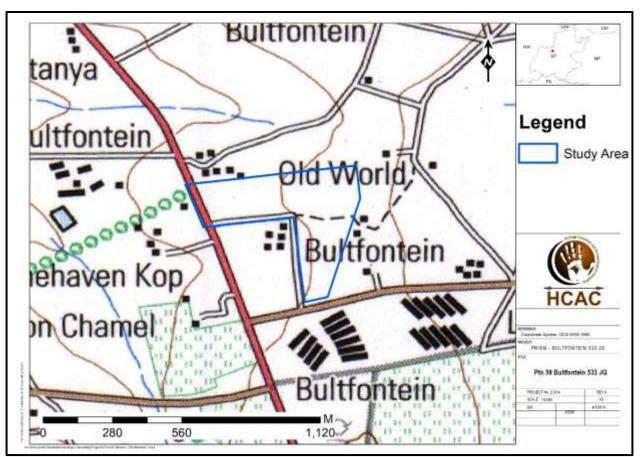


Figure 8. 1996 Topographical map of the site under investigation. The approximate study area is indicated with a yellow border. A main road formed the western boundary of the site, a secondary road formed its southern boundary and a minor road formed its northern and eastern boundaries. Five buildings can be seen in the study area. (Topographical Map 1996)



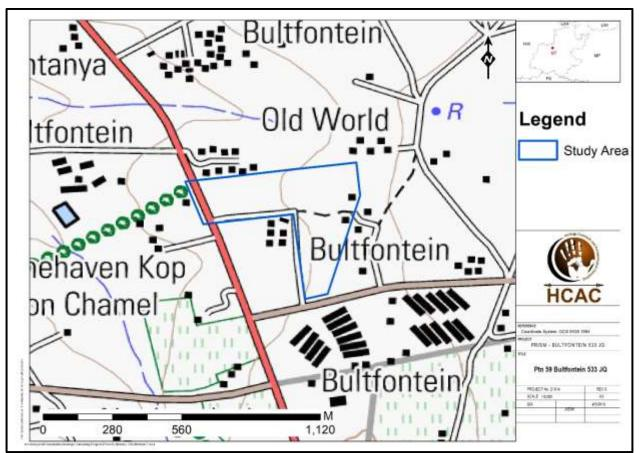


Figure 9. 2001 Topographical map of the site under investigation. The approximate study area is indicated with a yellow border. No new developments are indicated on this map. (Topographical Map 2001)



Figure 10. 2020 Google Earth image showing the study area in relation to Lanseria, Diepsloot, Pelindaba Road, the N14 and other sites. (Google Earth 2020).



### 8 Findings of the Survey

The site is fenced off and access had to be arranged. A few dumping sites of soil were identified across the site, but these did not seem to be a major influence about the condition of the site from a heritage point of view. The site was previously altered mechanically in several places marked by levelled and cleared areas. The succession of the previous agricultural activities, and the later small holding diverse activities, resulted that most of the proposed site was disturbed and damaged from a heritage point of view.



Figure 11. General Site conditions



Figure 12. General site conditions

### 9 Description of Identified Heritage Resources (NHRA Section 34 - 36):

### 9.1 Built Environment (Section 34 of the NHRA)

One structure (Feature 1) was identified that could be a farm labourer dwelling associated with the farmstead located on the adjacent property. Feature 1 has been added on to and altered over the years and it is not certain how much of the original structure remains. The feature is currently occupied and a portion of the structure has a sandstone foundation. The farmstead is indicated on historical maps dating back to 1943 (Figure 5 and 6). The structures' potential to contribute to aesthetic, historic, scientific and social aspects are non-existent and it is therefore of no heritage significance apart from its age. Feature 1 could be older than 60 years and would then be protected by the NHRA.





Figure 15. General site conditions- Feature 1

Figure 16. General site conditions- Feature 1



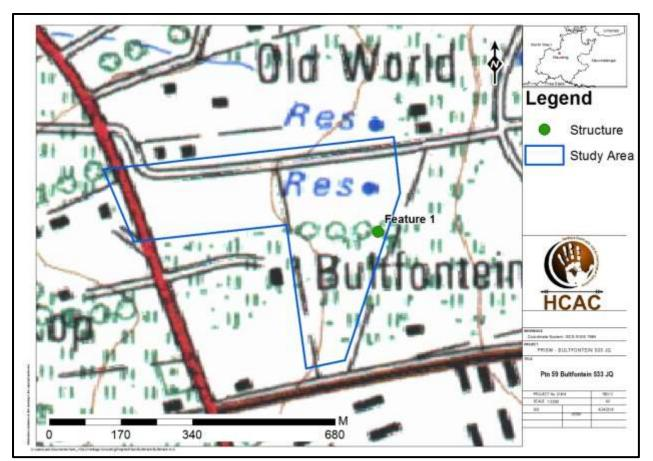


Figure 17. Location of structure that could be older than 60 years.



### 9.2 Archaeological and paleontological resources (Section 35 of the NHRA)

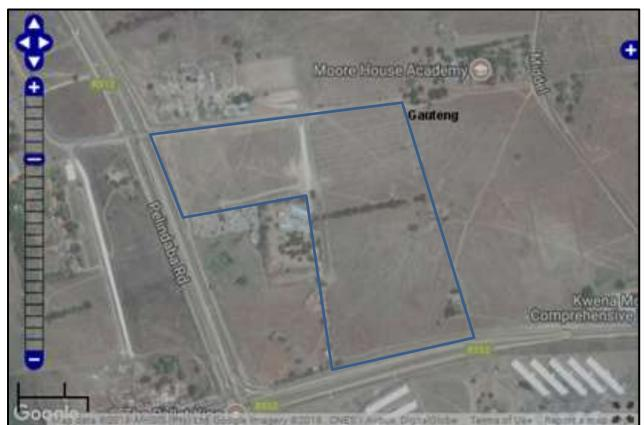
No archaeological sites or material of significance was recorded during the survey. A single broken Early Stone Age flake was recorded (Figure 18) – this artefact is out of context and of no significance apart from noting its presence in this report.



Figure 18. Stone tool in study area



Based on the SAHRIS Paleontological Sensitivity Map (Figure 19) the area is of insignificant paleontological significance. Therefore, no further mitigation prior to construction is recommended in terms of Section 35 for the proposed development to proceed.



THE OTHER PARTY IN THE OTHER PARTY.	COMPANY OF THE PARTY OF THE PARTY OF THE PARTY	The second se
Colour	Sensitivity	Required Action
RED	VERY HIGH	Field assessment and protocol for finds is required
ORANGE/YELLOW	HIGH	Desktop study is required and based on the outcome of the desktop study, a field assessment is likely
GREEN	MODERATE	Desktop study is required
BLUE	LOW	No palaeontological studies are required however a protocol for finds is required
GREY	INSIGNIFICANT/ZERO	No palaeontological studies are required
WHITE/CLEAR	UNKNOWN	These areas will require a minimum of a desktop study. As more information comes to light, SAHRA will continue to populate the map.

Figure 19. SAHRA Paleontological Sensitivity map indicating the approximate study area (blue polygon) as of insignificant paleontological sensitivity.

### 9.3 Burial Grounds and Graves (Section 36 of the NHRA)

In terms of Section 36 of the Act no burial sites were recorded. However, if any graves are located in future they should ideally be preserved *in-situ* or alternatively relocated according to existing legislation.



### 9.4 Cultural Landscapes, Intangible and Living Heritage.

Long term impact on the cultural landscape is considered to be negligible as the surrounding area consists of a developed area that was developed from prior to 1943 (Figure 5). Visual impacts to scenic routes and sense of place are also considered to be low due to the extensive developments in the area.

### 9.5 Battlefields and Concentration Camps

There are no battlefields or related concentration camp sites located in the study area.

### 9.6 Potential Impact

The chances of impacting unknown archaeological sites in the study area is considered to be negligible. Any direct impacts that did occur would be during the construction phase only and would be of very low significance. Cumulative impacts occur from the combination of effects of various impacts on heritage resources. The importance of identifying and assessing cumulative impacts is that the whole is greater than the sum of its parts. In the case of the development, it will, with the recommended mitigation measures and management actions, not impact any heritage resources directly. However, this and other projects in the area could have an indirect impact on the heritage landscape. The lack of any heritage resources in the immediate area minimises additional impact on the landscape.

### 9.6.1 Pre-Construction phase:

It is assumed that the pre-construction phase involves the removal of topsoil and vegetation as well as the establishment of infrastructure needed for the construction phase. These activities can have a negative and irreversible impact on heritage sites. Impacts include destruction or partial destruction of non-renewable heritage resources.

It is unclear whether the structures would be demolished or incorporated within the proposed development. However, the assessment assumes total demolition. It has very low heritage significance which means that the extent of the impact can be regarded as site-specific. The impact significance is low but if the structure is retained and incorporated in the development then it would be very low.

### 9.6.2 Construction Phase

During this phase, the impacts and effects are similar in nature but more extensive than the pre-construction phase. These activities can have a negative and irreversible impact on heritage sites. Impacts include destruction or partial destruction of non-renewable heritage resources.

### 9.6.3 Operation Phase

No impact is envisaged for the recorded heritage resources during this phase.



#### Table 5. Impact Assessment of the project on heritage resources

*Nature:* During the construction phase activities resulting in disturbance of surfaces and/or sub-surfaces may destroy, damage, alter, or remove from its original position archaeological material or objects.

	Without mitigation	With mitigation (Preservation/ excavation of site)
Extent	Local (3)	Local (3)
Duration	Permanent (5)	Permanent (5)
Magnitude	Low (2)	Low (2)
Probability	Probable (3)	Not probable (2)
Significance	30 (Medium)	20 (Low)
Status (positive or negative)	Negative	Negative
Reversibility	Not reversible	Not reversible
Irreplaceable loss of resources?	Yes	Yes
Can impacts be mitigated?	Yes, a chance find procedure should be implemented.	Yes

### Mitigation:

It is recommended that the age of Feature 1 is determined, if older than 60 years, it will be protected by the NHRA (Section 34) and a destruction permit will have to be obtained from the PHRA-G.

#### Cumulative impacts:

Since the surrounding area is densely developed and due to the lack of significant heritage resources in the study area cumulative impacts are considered to be low.

### **Residual Impacts:**

If sites are destroyed this results in the depletion of archaeological record of the area. However, if sites are recorded and preserved or mitigated this adds to the record of the area.



### 10 Recommendations and conclusion

HCAC was appointed to conduct a Heritage Impact Assessment of the proposed project to determine the presence of cultural heritage sites and the impact of the proposed development on these non-renewable resources. The study area was assessed both on desktop level and by a field survey. The field survey was conducted as a non-intrusive pedestrian survey to cover the extent of the study area as development plans were not yet available at the time of the survey.

No significant archaeological sites or material was recorded during the survey. One isolated stone tool was found during the survey, the artefact is out of context and is of no significance apart from noting its presence in this report. Based on the SAHRIS Paleontological Sensitivity Map, the area is of insignificance paleontological sensitivity. Therefore, no further mitigation prior to construction is recommended in terms of Section 35 for the proposed development to proceed.

In terms of the built environment, one structure that could be older than 60 years was identified. The structure (Feature 1) could be a farm labourer dwelling associated with a farmstead located on the adjacent property. Feature 1 has been added on to and altered over the years and it is not certain how much of the original structure remains. The feature is currently occupied and a portion of the structure has a sandstone foundation. The associated farmstead is indicated on historical maps dating back to 1943 (Figure 6 and 7). The structures' potential to contribute to aesthetic, historic, scientific and social aspects are non-existent and it is therefore of no heritage significance apart from its age. Feature 1 could be older than 60 years and would then be protected by the NHRA.

In terms of Section 36 of the Act no burial sites were recorded. However, if any graves are identified they should ideally be preserved *in-situ* or alternatively relocated according to existing legislation. No public monuments are located within or close to the study area. The study area is surrounded by industrial and residential developments and road infrastructure developments and the proposed residential development will not impact negatively on significant cultural landscapes or viewscapes. During the public participation process conducted for the project no heritage concerns were raised.

Due to the lack of significant heritage resources in the study area the impact of the proposed project on heritage resources is considered low and impacts can be mitigated to an acceptable level. It is therefore recommended that the proposed project can commence on the condition that the following recommendations are implemented as part of the EMPr and based on approval from SAHRA:

- Implementation of a chance find procedure as outlined below;
- If impacted on the age of Feature 1 should be confirmed and if greater than 60 years of age a destruction permit will be required from the PHRAG.



### **10.1 Chance Find Procedures**

The possibility of the occurrence of subsurface finds cannot be excluded. Therefore, if during construction any possible finds such as stone tool scatters, artefacts or bone and fossil remains are made, the operations must be stopped and a qualified archaeologist must be contacted for an assessment of the find and therefor chance find procedures should be put in place as part of the EMP. A short summary of chance find procedures is discussed below.

This procedure applies to the developer's permanent employees, its subsidiaries, contractors and subcontractors, and service providers. The aim of this procedure is to establish monitoring and reporting procedures to ensure compliance with this policy and its associated procedures. Construction crews must be properly inducted to ensure they are fully aware of the procedures regarding chance finds as discussed below.

- If during the pre-construction phase, construction, operations or closure phases of this project, any person employed by the developer, one of its subsidiaries, contractors and subcontractors, or service provider, finds any artefact of cultural significance or heritage site, this person must cease work at the site of the find and report this find to their immediate supervisor, and through their supervisor to the senior on-site manager.
- It is the responsibility of the senior on-site Manager to make an initial assessment of the extent of the find and confirm the extent of the work stoppage in that area.
- The senior on-site Manager will inform the ECO of the chance find and its immediate impact on operations. The ECO will then contact a professional archaeologist for an assessment of the finds who will notify the SAHRA.

### 10.2 Reasoned Opinion

From a heritage perspective, the proposed project is acceptable. If the above recommendations are adhered to and based on approval from SAHRA, HCAC is of the opinion that the development can continue as the development will not impact negatively on the heritage record of the area.



Archaeological Database Wits University Referenced 2009

Bergh, J.S., (ed.) Geskiedenisatlas van Suid-Afrika.Die vier noordelike provinsies. Pretoria: J. L. van Schaik Uitgewers. 1999.

37

Huffman, T.N. 2007. Handbook to the Iron Age: The Archaeology of Pre-Colonial Farming Societies in Southern Africa. University of KwaZulu-Natal Press, Scotsville.

Kitto, J. 2013. Proposed Establishment Of A New Industrial Township On Portions 38 And 39 Of The Farm Bultfontein No. 533-JQ, Lanseria, City Of Johannesburg Metropolitan Municipality, Gauteng Province Heritage Impact Assessment Report. Unpublished report.

Kusel, U. 2007. Cultural Heritage Resources Impact Assessment Of Portion 29 Of The Farm Lindley 528 JQ Lanseria Gauteng. Unpublished report

Pelser, A. 2011. A Report On A Heritage Impact Assessment For The Proposed Lanseria Commercial Crossing Development On Various Portions Of Bultfontein 533 JQ, Nooitgedacht 534 JQ And Nietgedacht 535 JQ, Near Lanseria Gauteng. Unpublished report.

Rasmussen, R.K. 1978 Migrant kingdom: Mzilikaqzi's Ndebele in South Africa. London: Rex Collings Ross, R. A concise history of South Africa. Cambridge University Press. Cambridge. 1999.

SAHRA Report Mapping Project Version 1.0, 2009

SAHRIS (Cited 2018)

Van Schalkwyk, J .2013. Basic Cultural Heritage Assessment for The Proposed Bulk Water Supply Pipeline Between Lanseria And Cosmos City, Gauteng Province. Unpublished Report.

Van der Walt, J. 2015. Archaeological Impact Assessment for The Proposed Kya Sand Extension 104 Township Development, Gauteng

Van der Walt, J. 2015b. Archaeological Impact Assessment for The Proposed Township Development on Portion 96 Of the Farm Lindley 528 J.Q. Lanseria, Gauteng Province.

Van der Walt, J. 2016. Archaeological impact assessment for the proposed Nietgedacht building waste storage, handling and distribution facility, Gauteng Province

Van der Walt, J.2017. Heritage Impact Assessment HeronBridge Sports Field Development, Gauteng Province.

Van der Walt, J. 2018. Heritage Impact Assessment for the proposed Cedar Road Development. Gauteng Province.

### MAPS

Topographical map. 2001. South Africa. 1:50 000 Sheet. 2527DD Broederstroom. Fifth Edition. Pretoria: Government Printer.

Topographical map. 1996. South Africa. 1:50 000 Sheet. 2527DD Broederstroom. Fourth Edition. Pretoria: Government Printer.

Topographical map. 1985. South Africa. 1:50 000 Sheet. 2527DD Broederstroom. Third Edition. Pretoria: Government Printer.

Topographical map. 1969. South Africa. 1:50 000 Sheet. 2527DD Broederstroom. Second Edition. Pretoria: Government Printer.

Topographical map. 1943. South Africa. 1:50 000 Sheet. 2527DD Pelindaba. First Edition. Pretoria: Government Printer.

Electronic Sources:

Google Earth. 2015. 25°57'59.88" S 27°55'17.66" *E elev* 1372 *m.* [Online]. [Cited 20 April 2018]. Google Earth. 2017. 25°58'12.94" S 27°55'07.83" *E elev* 1366 *m.* [Online]. [Cited 20 April 2018].

July 2020

### 12 Appendices:

### Curriculum Vitae of Specialist

Jaco van der Walt Archaeologist

jaco.heritage@gmail.com +27 82 373 8491 +27 86 691 6461

#### Education:

38

Particulars of degrees/diplomas and Name of University or Institution: Degree obtained Year of graduation	l/or othe : :	r <b>qualifications:</b> University of Pretoria BA Heritage Tourism & Archaeology 2001
Name of University or Institution: Degree obtained Year of graduation	:	University of the Witwatersrand BA Hons Archaeology 2002
Name of University or Institution Degree Obtained Year of Graduation	:	University of the Witwatersrand MA Archaeology 2012
Name of University or Institution Degree Year	: : :	University of Johannesburg PhD Currently Enrolled

### **EMPLOYMENT HISTORY:**

2011 – Present: 2007 – 2010 :	Owner – HCAC (Heritage Contracts and Archaeological Consulting CC). CRM Archaeologist, Managed the Heritage Contracts Unit at the
	University of the Witwatersrand.
2005 - 2007:	CRM Archaeologist, Director of Matakoma Heritage Consultants
2004:	Technical Assistant, Department of Anatomy University of Pretoria
2003:	Archaeologist, Mapungubwe World Heritage Site
2001 - 2002:	CRM Archaeologists, For R & R Cultural Resource Consultants,
	Polokwane
2000:	Museum Assistant, Fort Klapperkop.



### Countries of work experience include:

Republic of South Africa, Botswana, Zimbabwe, Mozambique, Tanzania, The Democratic Republic of the Congo, Lesotho and Zambia.

### SELECTED PROJECTS INCLUDE:

#### Archaeological Impact Assessments (Phase 1)

Heritage Impact Assessment Proposed Discharge Of Treated Mine Water Via The Wonderfontein Spruit Receiving Water Body Specialist as part of team conducting an Archaeological Assessment for the Mmamabula mining project and power supply, Botswana

Archaeological Impact Assessment Mmamethlake Landfill

Archaeological Impact Assessment Libangeni Landfill

### Linear Developments

Archaeological Impact Assessment Link Northern Waterline Project At The Suikerbosrand Nature Reserve Archaeological Impact Assessment Medupi – Spitskop Power Line, Archaeological Impact Assessment Nelspruit Road Development

### Renewable Energy developments

Archaeological Impact Assessment Karoshoek Solar Project

### **Grave Relocation Projects**

Relocation of graves and site monitoring at Chloorkop as well as permit application and liaison with local authorities and social processes with local stakeholders, Gauteng Province.

Relocation of the grave of Rifle Man Maritz as well as permit application and liaison with local authorities and social processes with local stakeholders, Ndumo, Kwa Zulu Natal.

Relocation of the Magolwane graves for the office of the premier, Kwa Zulu Natal

Relocation of the OSuthu Royal Graves office of the premier, Kwa Zulu Natal

### **Phase 2 Mitigation Projects**

Field Director for the Archaeological Mitigation For Booysendal Platinum Mine, Steelpoort, Limpopo Province. Principle investigator Prof. T. Huffman

Monitoring of heritage sites affected by the ARUP Transnet Multipurpose Pipeline under directorship of Gavin Anderson.

Field Director for the Phase 2 mapping of a late Iron Age site located on the farm Kameelbult, Zeerust, North West Province. Under directorship of Prof T. Huffman.

Field Director for the Phase 2 surface sampling of Stone Age sites effected by the Medupi – Spitskop Power Line, Limpopo Province

#### Heritage management projects

Platreef Mitigation project - mitigation of heritage sites and compilation of conservation management plan.



 $\circ$   $\,$  Association of Southern African Professional Archaeologists. Member number 159  $\,$ 

Accreditation:

• Field Director

 $\cap$ 

Iron Age Archaeology

- Field Supervisor Colonial Period Archaeology, Stone Age
- Archaeology and Grave Relocation

40

- Accredited CRM Archaeologist with SAHRA
- Accredited CRM Archaeologist with AMAFA
- Co-opted council member for the CRM Section of the Association of Southern African Association Professional Archaeologists (2011 – 2012)

### PUBLICATIONS AND PRESENTATIONS

- A Culture Historical Interpretation, Aimed at Site Visitors, of the Exposed Eastern Profile of K8 on the Southern terrace at Mapungubwe.
  - J van der Walt, A Meyer, WC Nienaber
  - Poster presented at Faculty day, Faculty of Medicine University of Pretoria 2003
- 'n Reddingsondersoek na Anglo-Boereoorlog-ammunisie, gevind by Ifafi, Noordwes-Provinsie. South-African Journal for Cultural History 16(1) June 2002, with A. van Vollenhoven as co-writer.
- Fieldwork Report: Mapungubwe Stabilization Project.
  - WC Nienaber, M Hutten, S Gaigher, J van der Walt
  - Paper read at the Southern African Association of Archaeologists Biennial Conference 2004
- A War Uncovered: Human Remains from Thabantšho Hill (South Africa), 10 May 1864.
  - M. Steyn, WS Boshoff, WC Nienaber, J van der Walt
  - Paper read at the 12<sup>th</sup> Congress of the Pan-African Archaeological Association for Prehistory and Related Studies 2005
- Field Report on the mitigation measures conducted on the farm Bokfontein, Brits, North West Province .
  - J van der Walt, P Birkholtz, W. Fourie
  - Paper read at the Southern African Association of Archaeologists Biennial Conference 2007
- Field report on the mitigation measures employed at Early Farmer sites threatened by development in the Greater Sekhukhune area, Limpopo Province. J van der Walt
  - Paper read at the Southern African Association of Archaeologists Biennial Conference 2008
- Ceramic analysis of an Early Iron Age Site with vitrified dung, Limpopo Province South Africa.
  - J van der Walt. Poster presented at SAFA, Frankfurt Germany 2008

- Bantu Speaker Rock Engravings in the Schoemanskloof Valley, Lydenburg District, Mpumalanga (*In Prep*)
  - J van der Walt and J.P Celliers
- Sterkspruit: Micro-layout of late Iron Age stone walling, Lydenburg, Mpumalanga. W. Fourie and J van der Walt. A Poster presented at the Southern African Association of Archaeologists Biennial Conference 2011
- Detailed mapping of LIA stone-walled settlements' in Lydenburg, Mpumalanga. J van der Walt and J.P Celliers
  - Paper read at the Southern African Association of Archaeologists Biennial Conference 2011
- Bantu-Speaker Rock engravings in the Schoemanskloof Valley, Lydenburg District, Mpumalanga. J.P Celliers and J van der Walt
  - Paper read at the Southern African Association of Archaeologists Biennial Conference 2011
- Pleistocene hominin land use on the western trans-Vaal Highveld ecoregion, South Africa, Jaco van der Walt.
  - J van der Walt. Poster presented at SAFA, Toulouse, France. Biennial Conference 2016

	REFERENCES:				
1.	Prof Marlize Lombard	Senior Lecturer, University of Johannesburg, South Africa			
		E-mail: mlombard@uj.ac.za			
2.	2. Prof TN Huffman Department of Archaeology Tel: (011) 717 6040				
		University of the Witwatersrand			
3.	Alex Schoeman	University of the Witwatersrand			
		E-mail:Alex.Schoeman@wits.ac.za			

