Heritage scoping assessment for the PROPOSED 1 GW UPINGTON SOLAR PARK DEVELOPMENT ON PORTIONS OF THE FARM KLIPKRAAL, GORDONIA MAGISTERIAL DISTRICT, NORTHERN CAPE PROVINCE

HERITAGE SCOPING ASSESSMENT FOR THE PROPOSED 1 GW UPINGTON SOLAR PARK DEVELOPMENT ON PORTIONS OF THE FARM KLIPKRAAL, GORDONIA MAGISTERIAL DISTRICT, NORTHERN CAPE PROVINCE

Report No: 2014/JvS/003

Status: Final Revision No: 0

Date: January 2014

Prepared for:

Lidwala Consulting Engineers Representative: Mr M Boon

Postal Address: P O Box 32497, Waverley, Pretoria, 0135

Tel: 0861 5439252

E-mail: MBoon@lidwala.com

Prepared by:

J van Schalkwyk (D Litt et Phil), Heritage Consultant

ASAPA Registration No.: 168

Principal Investigator: Iron Age, Colonial Period, Industrial Heritage

Postal Address: 62 Coetzer Avenue, Monument Park, 0181

Mobile: 076 790 6777 Fax: 012 347 7270

E-mail: jvschalkwyk@mweb.co.za

Declaration:

I, J.A. van Schalkwyk, declare that I do not have any financial or personal interest in the proposed development, nor its developers or any of their subsidiaries, apart from the provision of heritage assessment and management services.

J A van Schalkwyk (D Litt et Phil)

Heritage Consultant

January 2014

EXECUTIVE SUMMARY

HERITAGE SCOPING ASSESSMENT FOR THE PROPOSED 1 GW UPINGTON SOLAR PARK DEVELOPMENT ON PORTIONS OF THE FARM KLIPKRAAL, GORDONIA MAGISTERIAL DISTRICT, NORTHERN CAPE PROVINCE

Arup (Pty) Ltd has been appointed by the CEF (SOC) Ltd and the Department of Energy (DOE) (the Clients), to undertake a feasibility study for the 1GW Upington Solar Park for the Phase 2 of the broader 5GW solar corridor programme.

In accordance with Section 38 of the NHRA, an independent heritage consultant was appointed by Lidwala Consulting Engineers to conduct a Scoping Assessment to determine if any sites, features or objects of cultural heritage significance occur within the boundaries of the area where it is planned to develop the solar power facilities and associated infrastructure which might prevent the project from proceeding to the next level of investigation.

The cultural landscape qualities of the region essentially consist of a two components. The first is a rural area in which the human occupation is made up of a pre-colonial (Stone Age) occupation and a much later colonial (farmer) component. This rural landscape has always been sparsely populated. The second component is an urban one consisting of a number of smaller towns, most of which developed during the last 150 years or less.

The following heritage sites were identified in the larger region:

 A low density of stone tools was identified on the site. It is evaluated to have a very low significance and therefore does not warrant any further action with regards to the proposed development. As no other sites, features or objects of cultural heritage significance were identified in the study area there would be no impact from the proposed development.

Therefore, from a heritage point of view there are no sites, features or objects of cultural heritage significance occur within the boundaries of the area where it is planned to develop the solar power facilities and associated infrastructure which might prevent the project from proceeding to the next level of investigation.

J A van Schalkwyk Heritage Consultant January 2014

TECHNICAL SUMMARY

| Property details | | |
|----------------------|----------------|--|
| Province | Northern Cape | |
| Magisterial district | Gordonia | |
| Local municipality | //Khara Hais | |
| Topo-cadastral map | 2821AC, 2821CA | |
| Closest town | Upington | |
| Farm name | Klipkraal 451 | |

| Development criteria in terms of Section 38(1) of the NHR Act | | |
|---|----|--|
| Construction of road, wall, power line, pipeline, canal or other linear form of development or | | |
| barrier exceeding 300m in length | | |
| Construction of bridge or similar structure exceeding 50m in length | No | |
| Development exceeding 5000 sq m | | |
| Development involving three or more existing erven or subdivisions | | |
| Development involving three or more erven or divisions that have been consolidated within past five years | | |
| Rezoning of site exceeding 10 000 sq m | | |
| Any other development category, public open space, squares, parks, recreation grounds | | |

| Land use | |
|-------------------|-------------------|
| Previous land use | Farming – grazing |
| Current land use | Farming – grazing |

TABLE OF CONTENTS

| | | Page |
|-----------------|--|------|
| EXECUTIVE | SUMMARY | II |
| TECHNICAL | SUMMARY | IV |
| TABLE OF C | ONTENTS | ν |
| LIST OF FIGI | JRES | ν |
| 1. INTRODU | JCTION | 1 |
| 2. TERMS C | F REFERENCE | 1 |
| 3. HERITAG | E RESOURCES | 2 |
| 4. STUDY A | PPROACH AND METHODOLOGY | 3 |
| 5. DESCRIP | TION OF THE AFFECTED ENVIRONMENT | 4 |
| 6. SITE SIG | NIFICANCE AND ASSESSMENT | 10 |
| 7. CONCLU | SIONS | 11 |
| 8. REFERE | NCES | 13 |
| APPENDIX 2 | . RELEVANT LEGISLATION | 16 |
| APPENDIX 3 | : ILLUSTRATIONS | 17 |
| LIST OF FIG | URES | |
| | | Page |
| _ | on of the study areas in regional context. | |
| | quarry probably dating to MSA times (left) | |
| Fig. 3. Sheep | herder camp and water point | 7 |
| Fig. 4. Typica | I informal cemetery, located west of Upington | 7 |
| Fig. 5. Heritaç | ge elements found in the urban environment | 8 |
| Fig. 6. The st | udy area showing the location of the identified sites | 9 |
| Fig. 7. Examp | oles of type of sites and the flakes found in the study area | 10 |
| Fig. 8. Aerial | view of the study area | 17 |
| Fig. 9. View o | ver the "hardeveld" region of the study area looking north | 18 |
| Fig. 10. View | over the "duineveld" region of the study area, looking south | 18 |

GLOSSARY OF TERMS AND ABBREVIATIONS

TERMS

Study area: Refers to the entire study area as indicated by the client in the accompanying Fig. 1 - 2.

Stone Age: The first and longest part of human history is the Stone Age, which began with the appearance of early humans between 3-2 million years ago. Stone Age people were hunters, gatherers and scavengers who did not live in permanently settled communities. Their stone tools preserve well and are found in most places in South Africa and elsewhere.

Early Stone Age 2 000 000 - 150 000 Before Present (BP)

Middle Stone Age 150 000 - 30 000 BP Later Stone Age 30 000 - until c. AD 200

Iron Age: Period covering the last 1800 years, when new people brought a new way of life to Southern Africa. They established settled villages, cultivated domestic crops such as sorghum, millet and beans, and they herded cattle as well as sheep and goats. These people, according to archaeological evidence, spoke early variations of the Bantu Language. Because they produced their own iron tools, archaeologists call this the Iron Age.

Early Iron Age AD 200 - AD 900
Middle Iron Age AD 900 - AD 1300
Late Iron Age AD 1300 - AD 1830

Historical Period: Since the arrival of the white settlers - c. AD 1840 - in this part of the country

ABBREVIATIONS

ADRC Archaeological Data Recording Centre

ASAPA Association of Southern African Professional Archaeologists

CS-G Chief Surveyor-General

EIA Early Iron Age
ESA Early Stone Age
LIA Late Iron Age
LSA Later Stone Age

HIA Heritage Impact Assessment

MSA Middle Stone Age

NASA National Archives of South Africa NHRA National Heritage Resources Act

PHRA Provincial Heritage Resources Agency
SAHRA South African Heritage Resources Agency

HERITAGE SCOPING ASSESSMENT FOR THE PROPOSED 1 GW UPINGTON SOLAR PARK DEVELOPMENT ON PORTIONS OF THE FARM KLIPKRAAL, GORDONIA MAGISTERIAL DISTRICT, NORTHERN CAPE PROVINCE

1. INTRODUCTION

Arup (Pty) Ltd has been appointed by the CEF (SOC) Ltd and the Department of Energy (DOE) (the Clients), to undertake a feasibility study for the 1GW Upington Solar Park for the Phase 2 of the broader 5GW solar corridor programme.

South Africa's heritage resources, also described as the 'national estate', comprise a wide range of sites, features, objects and beliefs. According to Section 27(18) of the National Heritage Resources Act (NHRA), Act 25 of 1999, no person may destroy, damage, deface, excavate, alter, remove from its original position, subdivide or change the planning status of any heritage site without a permit issued by the heritage resources authority responsible for the protection of such site.

In accordance with Section 38 of the NHRA, an independent heritage consultant was appointed by Lidwala Consulting Engineers to conduct a Scoping Assessment to determine if any sites, features or objects of cultural heritage significance occur within the boundaries of the area where it is planned to develop the solar power facilities and associated infrastructure which might prevent the project from proceeding to the next level of investigation.

2. TERMS OF REFERENCE

This report does not deal with development projects outside of or even adjacent to the study area as is presented in Section 5 of this report. The same holds true for heritage sites, except in a generalised sense where it is used to create an overview of the heritage potential in the larger region.

2.1 Scope of work

The scope of work for this study consisted of:

- Conducting of a desk-top investigation of the area, in which all available literature, reports, databases and maps were studied;
- A visit to the proposed development area.

The objectives were to

- Identify possible archaeological, cultural and historic sites within the proposed development area;
- Evaluate the potential impacts of construction, operation and maintenance of the proposed development on archaeological, cultural and historical resources;
- Recommend mitigation measures to ameliorate any negative impacts on areas of archaeological, cultural or historical importance.

2.2 Limitations

- The unpredictability of archaeological remains occurring below the surface.
- This report does not consider the palaeontological potential of the site.

3. HERITAGE RESOURCES

3.1 The National Estate

The NHRA (No. 25 of 1999) defines the heritage resources of South Africa which are of cultural significance or other special value for the present community and for future generations that must be considered part of the national estate to include:

- places, buildings, structures and equipment of cultural significance;
- places to which oral traditions are attached or which are associated with living heritage;
- historical settlements and townscapes;
- landscapes and natural features of cultural significance;
- geological sites of scientific or cultural importance;
- archaeological and palaeontological sites;
- · graves and burial grounds, including-
 - ancestral graves;
 - o royal graves and graves of traditional leaders;
 - o graves of victims of conflict;
 - o graves of individuals designated by the Minister by notice in the Gazette;
 - historical graves and cemeteries; and
 - other human remains which are not covered in terms of the Human Tissue Act, 1983 (Act No. 65 of 1983);
- sites of significance relating to the history of slavery in South Africa;
- movable objects, including-
 - objects recovered from the soil or waters of South Africa, including archaeological and palaeontological objects and material, meteorites and rare geological specimens;
 - objects to which oral traditions are attached or which are associated with living heritage;
 - ethnographic art and objects;
 - o military objects;
 - o objects of decorative or fine art;
 - o objects of scientific or technological interest; and
 - books, records, documents, photographic positives and negatives, graphic, film or video material or sound recordings, excluding those that are public records as defined in section 1(xiv) of the National Archives of South Africa Act, 1996 (Act No. 43 of 1996).

3.2 Cultural significance

In the NHRA, Section 2 (vi), it is stated that "cultural significance" means aesthetic, architectural, historical, scientific, social, spiritual, linguistic or technological value or significance. This is determined in relation to a site or feature's uniqueness, condition of preservation and research potential.

According to Section 3(3) of the NHRA, a place or object is to be considered part of the national estate if it has cultural significance or other special value because of

• its importance in the community, or pattern of South Africa's history;

- its possession of uncommon, rare or endangered aspects of South Africa's natural or cultural heritage;
- its potential to yield information that will contribute to an understanding of South Africa's natural or cultural heritage;
- its importance in demonstrating the principal characteristics of a particular class of South Africa's natural or cultural places or objects;
- its importance in exhibiting particular aesthetic characteristics valued by a community or cultural group;
- its importance in demonstrating a high degree of creative or technical achievement at a particular period;
- its strong or special association with a particular community or cultural group for social, cultural or spiritual reasons;
- its strong or special association with the life or work of a person, group or organisation of importance in the history of South Africa; and
- sites of significance relating to the history of slavery in South Africa.

A matrix was developed whereby the above criteria were applied for the determination of the significance of each identified site (see Appendix 1). This allowed some form of control over the application of similar values for similar identified sites.

4. STUDY APPROACH AND METHODOLOGY

4.1 Extent of the Study

This survey and impact assessment covers the area as presented in Section 5 and as illustrated in Figures 1 - 2.

4.2 Methodology

4.2.1 Preliminary investigation

4.2.1.1 Survey of the literature

A survey of the relevant literature was conducted with the aim of reviewing the previous research done and determining the potential of the area. In this regard, various anthropological, archaeological, historical sources and heritage impact assessment reports were consulted (Couzens 2004; De Beer 1992; De Jong 2010; Dreyer 2010; Lange 2006; Morris 1995; Morris & Beaumont 1991; Parsons 2007; Richardson 2001; Rudner 1953; Rudner & Rudner 1968; Van der Waal-Braaksma & Ferreira 1986).

 Information on the prehistory as well as the history of the area was obtained from these sources. It also produced information on the location of known heritage sites in the larger region.

4.2.1.2 Data bases

The Heritage Atlas Database, the Environmental Potential Atlas (ENPAT), the Chief Surveyor General (CS-G) and the National Archives of South Africa (NASA) were consulted.

• Database surveys produced information on a number of heritage sites located in the larger region.

4.2.1.3 Other sources

Aerial photographs and topocadastral and other maps were also studied - see the list of references below.

Information of a very general nature was obtained from these sources.

5. DESCRIPTION OF THE AFFECTED ENVIRONMENT

The aim of this section is to present an overview of the history of the larger region in order to eventually determine the significance of heritage sites identified in the study area, within the context of their historic, aesthetic, scientific and social value, rarity and representivity – see Section 3.2 and Appendix 1 for more information.

5.1 Site location and description

The property where the development is to take place consists of different portions of the farm Klipkraal 451. It is located to the west of the town of Upington and north of the N14 going towards Keimoes. The locality of the study area can be determined from Figs. 1, 2 and 3 in this report. For more information, please see the Technical Summary presented above.

The study area for the HIA involves a vacant section of land to the west of the town of Upington. The geology is made up of schist, which is a metamorphic rock characterized by strong foliation so that it readily split into thin flakes – in other words, material not suitable for the making of stone tools. The morphology of the region is described dune hills and lowlands. The vegetation is classified as Orange River Broken Veld (ENPAT). A number of streams (mostly dry) cut through the area from west to east.

Local farmers describe the biggest section of the study area as "Hardeveld", which is basically flat with grass and shrubs and a few small trees. The eastern section is described as "Duineveld", consisting of a number of parallel dunes (roughly aligned north/south) covered with grass and shrubs, with very little trees.

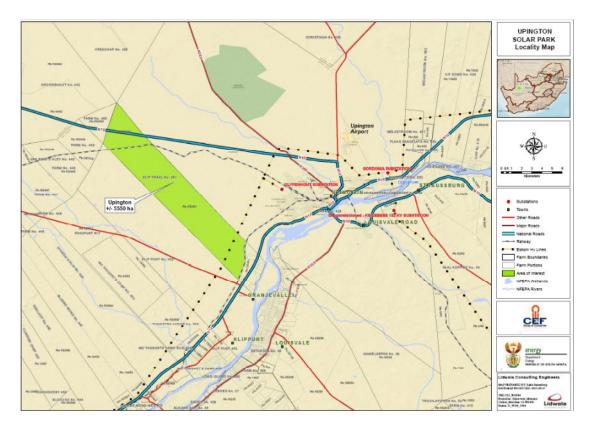


Fig. 1. Location of the study areas in regional context. (Map 2820: Chief Surveyor-General)

5.2 Overview of the region

The cultural landscape qualities of the region essentially consist of two components. The first is a rural area in which the human occupation is made up of a pre-colonial element (Stone Age) as well as a much later colonial (farmer) component. The second component is an urban landscape dating to the colonial period and which can also be linked to the rural colonial landscape.

5.2.2 Rural landscape

The rural landscape has always been sparsely populated and it was only in a few areas such as in the vicinity of sustainable water sources or through the application of specific economic strategies such as the development of irrigation systems, that people succeeded to occupy a section of the region for any length of time.

Archaeological sites

Very little research has been done on the Stone Age archaeology of the larger region and only a few published papers and studies are available. The most significant contribution is that of P Beaumont and D Morris, both of the McGregor Museum, as well as a number of other researchers e.g. Humphreys, Lange, Rudner & Rudner and Parsons.

| NHRA Category | Archaeological and palaeontological sites |
|-------------------|---|
| Protection status | |

General Protection - Section 35: Archaeology, palaeontology and meteorites





Fig. 2. Stone quarry probably dating to MSA times (left). The stone tools (right) are not from the region and are only used to illustrate the difference between Early (left), Middle (middle) and Later Stone Age (right) technology.

Archaeological sites in this area predominantly date to the Stone Age as early farmer communities, also referred to as Iron Age communities, did not settle this far west (Humphreys 1976).

Occupation of the larger region took place since the Early Stone Age, with occurrences of Middle Stone Age more frequent than the Early Stone Age. However, it is mostly during the Later Stone Age when population density increased. Later, with the arrival of stock herders this increased even more, resulting in competition for resources such as access to water and shelter. Settlement mostly took place at small hills where rock shelters might occur or in the vicinity of the Orange River.

The type of heritage sites encountered in the region are settlement sites, e.g. those studied by Parsons (2008), burial sites on the banks of the Orange River (Morris 1995), rock paintings and engraving sites south and northwest of Upington (Rudner & Rudner 1986; Lange 2006) and stone quarries (van Schalkwyk 2010).

Farmsteads

Farmsteads are complex features in the landscape, being made up of different yet interconnected elements. Typically these consist of a main house, gardens, outbuildings, sheds and barns, with some distance from that labourer housing and various cemeteries. In addition roads and tracks, stock pens and wind mills complete the setup. An impact on one element therefore impacts on the whole.

Not many farmsteads occur in the region as most of the original farms were very large, requiring few of these to be developed. However, in the vicinity of the river, with the development of intensive irrigation farming, many farmsteads and other features were developed. These were usually adapted to accommodate the specific farming requirements of the specialised agricultural activities. Others are more transient, belonging to sheep herders who either look after their own small flocks or those of more wealthy farmers who, as is the situation in this particular case, rent large tracts of land.




Fig. 3. Sheep herder camp and water point.

Cemeteries

Apart from the formal cemeteries that occur in municipal areas (towns or villages), some quite informal, i.e. without fencing, can be expected to occur anywhere.

Most of these cemeteries, irrespective of the fact that they are for land owner or farm labourers (with a few exceptions where they were integrated), are family orientated. They therefore serve as important 'documents' linking people directly by name to the land.

| NHRA Category | ory Graves, cemeteries and burial grounds | | |
|---|---|--|--|
| Protection status | | | |
| General Protection - Section 36: Graves or burial grounds | | | |



Fig. 4. Typical informal cemetery, located west of Upington.

5.3.3 Urban landscape

Upington:

The town of Upington, originally known as Olijvenhoutsdrift, was founded in 1871 as part of a mission station by the German missionary Rev Schröder. The town was renamed in 1884

after Sir Thomas Upington, who was the Prime Minister of the Cape Colony and who visited the town in 1884.

An irrigation canal was started by Rev Schröder in 1883 and was completed in 1885. By 1884 there were already 77 irrigation farms. Nowadays, it is disputed that Schröder was the original builder of the canal, and it is claimed that he only carried on with an idea that was started by a local inhabitant by the name of Abraham September.

According to the various databases that were consulted it has approximately 10 buildings and features that are listed as provincial heritage sites or are viewed to be of conservation worthy status. In addition a number of cemeteries are also located in various places around the town.

| NHRA Category | Buildings, structures, places and equipment of cultural significance |
|--------------------|--|
| Protection status | |
| General Protection | - Section 34: Structures older than 60 years |

| NHRA Category | A Category Graves, cemeteries and burial grounds | | |
|---|--|--|--|
| Protection status | | | |
| General Protection - Section 36: Graves or burial grounds | | | |

| NHRA Category | Buildings, structures, places and equipment of cultural significance | |
|---|--|--|
| Protection status | | |
| General Protection - Section 37: Public Monuments and Memorials | | |









Fig. 5. Heritage elements found in the urban environment.

An old house in one of the townships, a Catholic Church, a cemetery on the southern side of the town and a monument dedicated to one of the founding fathers.

5.3 Identified sites

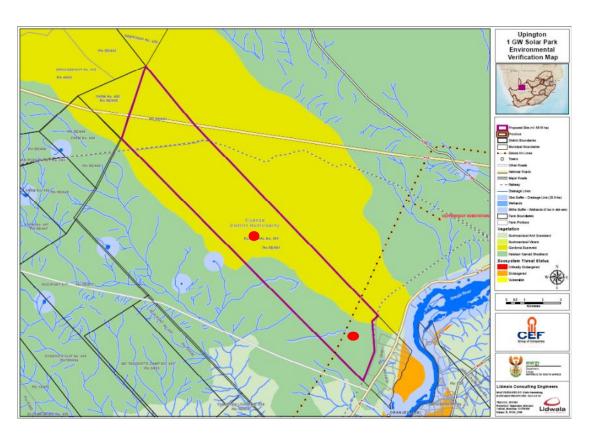


Fig. 6. The study area showing the location of the identified sites.

5.3.1 Stone Age

Archaeological sites

| NHRA Category | | |
|--|--|--|
| Protection status | | |
| General Protection - Section 35: Archaeology, palaeontology and meteorites | | |

| Location | No. 1 | S 28.50736 | E 21.45792 |
|-------------|-------|------------|------------|
| | No. 2 | S 28.15132 | E 21.11451 |
| Description | | | |

Two pans were identified in the study area. The southern one (No. 1) is quite large, covering an area of at least 100 x 50 metres and is located on a granite outcrop that is being exposed by a non-perennial stream that passes over it. As the rocks help to retain the water, it is possibly the only open water in the region for quite a while after the rains. This would result in people visiting the pan, not only for water but possibly also to hunt game that might come to drink water. The tools identified date to the Later stone and contain cores and flakes. The density of the tools is estimated to be approximately 1/5m².

Site No. 2 is located further north. Here there is no outcrop to retain the water, but the streambed probably carries some water in the rainy reason, making it attractive for people to visit the area.

The identified material consists of three tools dating to the Middle Stone Age and therefore

the overall density is viewed to be very low, probably less than 1/20m². All the tools were made from quartzite.

Significance Medium on a regional level – Grade III

Mitigation

Both of these sites are located in areas that probably would be impacted on by any development that is to take place in the region. However, as the sites are viewed to have low significance on a regional level, no further mitigation action is required.





Fig. 7. Examples of type of sites and the flakes found in the study area.

5.3 2 Iron Age

• No sites, features or objects dating to the Iron Age were identified in the study area.

5.3.3 Historic period

 No sites, features or objects dating to the historic period were identified in the study areas.

6. SITE SIGNIFICANCE AND ASSESSMENT

6.1 Heritage assessment criteria and grading

The NHRA stipulates the assessment criteria and grading of archaeological sites. The following categories are distinguished in Section 7 of the Act:

- **Grade I**: Heritage resources with qualities so exceptional that they are of special national significance;
- Grade II: Heritage resources which, although forming part of the national estate, can be considered to have special qualities which make them significant within the context of a province or a region; and
- Grade III: Other heritage resources worthy of conservation on a local authority level.

The occurrence of sites with a Grade I significance will demand that the development activities be drastically altered in order to retain these sites in their original state. For Grade II and Grade III sites, the applicable of mitigation measures would allow the development activities to continue.

6.2 Statement of significance

A matrix was developed whereby the above criteria, as set out in Sections 3(3) and 7 of the NHRA, No. 25 of 1999, were applied for each identified site (see Appendix 1). This allowed some form of control over the application of similar values for similar sites. Three categories of significance are recognized: low, medium and high. In terms of Section 7 of the NHRA, all the sites currently known or which are expected to occur in the study area are evaluated to have a grading as identified in the table below.

Table 2. Summary of identified heritage resources in the study area.

| Identified heritage resources | | |
|--|---|--|
| Category, according to NHRA | Identification/Description | |
| Formal protections (NHRA) | | |
| National heritage site (Section 27) | None | |
| Provincial heritage site (Section 27) | None | |
| Provisional protection (Section 29) | None | |
| Place listed in heritage register (Section 30) | None | |
| General protections (NHRA) | | |
| structures older than 60 years (Section 34) | None | |
| archaeological site or material (Section 35) | Low density of scattered surface material | |
| palaeontological site or material (Section 35) | None | |
| graves or burial grounds (Section 36) | None | |
| public monuments or memorials (Section 37) | None | |
| Other | | |
| Any other heritage resources (describe) | None | |

7. CONCLUSIONS

The aim of the survey was to evaluate potential heritage resources that would occur within the boundaries of a proposed solar field and to determine if there are any fatal flaws that would prevent the proposed development from taking place.

The cultural landscape qualities of the region essentially consist of a two components. The first is a rural area in which the human occupation is made up of a pre-colonial (Stone Age) occupation and a much later colonial (farmer) component. This rural landscape has always been sparsely populated. The second component is an urban one consisting of a number of smaller towns, most of which developed during the last 150 years or less.

The following heritage sites were identified in the larger region:

 A low density of stone tools was identified on the site. It is evaluated to have a very low significance and therefore does not warrant any further action with regards to the proposed development. As no other sites, features or objects of cultural heritage significance were identified in the study area there would be no impact from the proposed development. Therefore, from a heritage point of view there are no sites, features or objects of cultural heritage significance occur within the boundaries of the area where it is planned to develop the solar power facilities and associated infrastructure which might prevent the project from proceeding to the next level of investigation.

8. REFERENCES

8.1 Data bases

Chief Surveyor General

Environmental Potential Atlas, Department of Environmental Affairs and Tourism.

Heritage Atlas Database, Pretoria.

National Archives of South Africa

SAHRA Archaeology and Palaeontology Report Mapping Project (2009)

8.2 Literature

Acocks, J.P.H. 1975. *Veld Types of South Africa*. Memoirs of the Botanical Survey of South Africa, No. 40. Pretoria: Botanical Research Institute.

Beaumont, P.B. 2006a. Phase 1 Heritage Impact Assessment Report on a Planned Extension of the Louisvaleweg Township, //Khara Hais Municipality, Northern Cape Province.

Beaumont, P.B. 2006b. On a Planned Extension of the Leerkrantz Township, Siyanda District Municipality, Northern Cape.

Beaumont, P.B. 2006c. On a Planned Extension of the Karos Township, Siyanda District Municipality, Northern Cape.

Beaumont, P.B. 2006d. On a Planned Extension of the Lambrechtsdrift Township, Siyanda District Municipality, Northern Cape.

Couzens, T. 2004. Battles of South Africa. Cape Town: David Philip.

De Jong, R.C. 2010. Draft heritage impact assessment report: proposed land use change to provide for a medicinal waste incinerator on Erf 12943, Upington, Kai! Garib Municipality, Northern Cape Province. Unpublished report 2010/36. Pretoria.

Dreyer, J. 2010. Heritage impact assessment for a proposed concentrated solar thermal power plant in the Siyanda district, Northern Cape. Unpublished report.

Humphreys, A.J.B. 1976. Note on the southern limits of Iron Age settlement in the Northern Cape. *South African Archaeological Bulletin* 31(121/122): 54-57

Morris, A.G. 1995. The Einiqua: an analysis of the Kakamas skeletons. In Smith, A.B. (ed) 1995, *Einiqualand: studies of the Orange River frontier*. Cape Town: University of Cape Town Press.

Parsons, I. 2003. Lithic expressions of Later Stone Age lifeways in the Northern Cape. *South African Archaeological Bulletin* 58(177): 33-37.

Parsons, I. 2008. Five Later Stone Age artefact assemblages from the interior Northern Cape province. *South African Archaeological Bulletin* 63(187):51-60.

Raper, P.E. 2004. South African place names. Johannesburg: Jonathan Ball Publishers.

Rudner, I. 1953. Decorated ostrich egg-shell and stone implements from the Upington area. *South African Archaeological Bulletin*. 8(31): 82-84.

Rudner, J. & Rudner, I. 1968. Rock-art in the Thirstland areas. *South African Archaeological Bulletin* 23:75-89.

8.3 Maps and aerial photographs

1: 50 000 Topocadastral maps: 2821AC, 2821CA

Google Earth

8.4 Interviews

Regina Kasper Hermanus Neels Jan Freeman Gert Bezuidenhout Hendrik Visagie

APPENDIX 1: CONVENTIONS USED TO ASSESS THE SIGNIFICANCE OF HERITAGE RESOURCES

Significance

According to the NHRA, Section 2(vi) the **significance** of heritage sites and artefacts is determined by it aesthetic, architectural, historical, scientific, social, spiritual, linguistic or technical value in relation to the uniqueness, condition of preservation and research potential. It must be kept in mind that the various aspects are not mutually exclusive, and that the evaluation of any site is done with reference to any number of these.

Matrix used for assessing the significance of each identified site/feature

| 1. Historic value | | | |
|--|-------------|--------|-----|
| | | | |
| Is it important in the community, or pattern of history | | | |
| Does it have strong or special association with the life or w | ork of a pe | erson, | |
| group or organisation of importance in history | | | |
| Does it have significance relating to the history of slavery | | | |
| 2. Aesthetic value | | _ | |
| It is important in exhibiting particular aesthetic characteris | tics valued | by a | |
| community or cultural group | | | |
| 3. Scientific value | | | |
| Does it have potential to yield information that will of | ontribute t | o an | |
| understanding of natural or cultural heritage | | | |
| Is it important in demonstrating a high degree of creat | ive or tech | nnical | |
| achievement at a particular period | | | |
| 4. Social value | | | |
| Does it have strong or special association with a particular community or | | | |
| cultural group for social, cultural or spiritual reasons | | | |
| 5. Rarity | | | |
| Does it possess uncommon, rare or endangered aspects of natural or cultural | | | |
| heritage | | | |
| 6. Representivity | | | |
| Is it important in demonstrating the principal characteristics of a particular | | | |
| class of natural or cultural places or objects | | | |
| Importance in demonstrating the principal characteristics of a range of | | | |
| landscapes or environments, the attributes of which identify it as being | | | |
| characteristic of its class | | | |
| Importance in demonstrating the principal characteristics of human activities | | | |
| (including way of life, philosophy, custom, process, land-use, | | | |
| or technique) in the environment of the nation, province, region | | | , |
| 7. Sphere of Significance | High | Medium | Low |
| International | | | |
| National | | | |
| Provincial | | | |
| Regional | | | |
| Local | | | |
| Specific community | | | |
| 8. Significance rating of feature | | | |
| 1. Low | | | |
| 2. Medium | | | |
| 3. High | | | |
| 1. Low | | | |

APPENDIX 2. RELEVANT LEGISLATION

All archaeological and palaeontological sites and meteorites are protected by the National Heritage Resources Act (Act no 25 of 1999) as stated in Section 35:

- (1) Subject to the provisions of section 8, the protection of archaeological and palaeontological sites and material and meteorites is the responsibility of a provincial heritage resources authority: Provided that the protection of any wreck in the territorial waters and the maritime cultural zone shall be the responsibility of SAHRA.
- (2) Subject to the provisions of subsection (8)(a), all archaeological objects, palaeontological material and meteorites are the property of the State. The responsible heritage authority must, on behalf of the State, at its discretion ensure that such objects are lodged with a museum or other public institution that has a collection policy acceptable to the heritage resources authority and may in so doing establish such terms and conditions as it sees fit for the conservation of such objects.
- (3) Any person who discovers archaeological or palaeontological objects or material or a meteorite in the course of development or agricultural activity must immediately report the find to the responsible heritage resources authority, or to the nearest local authority offices or museum, which must immediately notify such heritage resources authority.
- (4) No person may, without a permit issued by the responsible heritage resources authority-
 - (a) destroy, damage, excavate, alter, deface or otherwise disturb any archaeological or palaeontological site or any meteorite;
 - (b) destroy, damage, excavate, remove from its original position, collect or own any archaeological or palaeontological material or object or any meteorite;
 - (c) trade in, sell for private gain, export or attempt to export from the Republic any category of archaeological or palaeontological material or object, or any meteorite; or
 - (d) bring onto or use at an archaeological or palaeontological site any excavation equipment or any equipment which assist in the detection or recovery of metals or archaeological and palaeontological material or objects, or use such equipment for the recovery of meteorites.

In terms of cemeteries and graves the following (Section 36):

- (1) Where it is not the responsibility of any other authority, SAHRA must conserve and generally care for burial grounds and graves protected in terms of this section, and it may make such arrangements for their conservation as it sees fit.
- (2) SAHRA must identify and record the graves of victims of conflict and any other graves which it deems to be of cultural significance and may erect memorials associated with the grave referred to in subsection (1), and must maintain such memorials.
- (3) No person may, without a permit issued by SAHRA or a provincial heritage resources authority-
 - (a) destroy, damage, alter, exhume or remove from its original position or otherwise disturb the grave of a victim of conflict, or any burial ground or part thereof which contains such graves;
 - (b) destroy, damage, alter, exhume, remove from its original position or otherwise disturb any grave or burial ground older than 60 years which is situated outside a formal cemetery administered by a local authority; or
 - (c) bring onto or use at a burial ground or grave referred to in paragraph (a) or (b) any excavation equipment, or any equipment which assists in the detection or recovery of metals.
- (4) SAHRA or a provincial heritage resources authority may not issue a permit for the destruction or damage of any burial ground or grave referred to in subsection (3)(a) unless it is satisfied that the applicant has made satisfactory arrangements for the exhumation and reinterment of the contents of such graves, at the cost of the applicant and in accordance with any regulations made by the responsible heritage resources authority.

APPENDIX 3: ILLUSTRATIONS

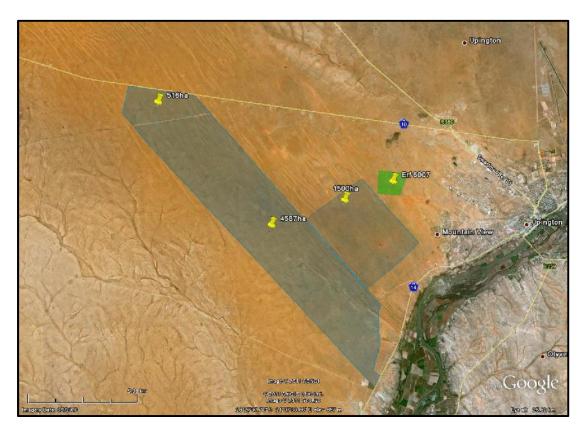


Fig. 8. Aerial view of the study area. (Photo: Google Earth)



Fig. 9. View over the "hardeveld" region of the study area looking north.



Fig. 10. View over the "duineveld" region of the study area, looking south.